

New biostratigraphic data from the northern Canadian Cordillera, British Columbia and Yukon - an update on the Mesozoic Stratigraphy activity of the GEM-GeoNorth Program

Martyn L Golding, Manuel Bringué, Fabrice Cordey, J Z X Lei

▶ To cite this version:

Martyn L Golding, Manuel Bringué, Fabrice Cordey, J Z X Lei. New biostratigraphic data from the northern Canadian Cordillera, British Columbia and Yukon - an update on the Mesozoic Stratigraphy activity of the GEM-GeoNorth Program. 2023, pp.ISSN 2816-7155 ISBN 978-0-660-68803-9. 10.4095/332305. hal-04806418

HAL Id: hal-04806418 https://hal.science/hal-04806418v1

Submitted on 27 Nov 2024

HAL is a multi-disciplinary open access archive for the deposit and dissemination of scientific research documents, whether they are published or not. The documents may come from teaching and research institutions in France or abroad, or from public or private research centers. L'archive ouverte pluridisciplinaire **HAL**, est destinée au dépôt et à la diffusion de documents scientifiques de niveau recherche, publiés ou non, émanant des établissements d'enseignement et de recherche français ou étrangers, des laboratoires publics ou privés.

Public Domain



Canada

Natural Resources Ressources naturelles Canada

GEOLOGICAL SURVEY OF CANADA OPEN FILE 9069

New biostratigraphic data from the northern Canadian Cordillera, British Columbia and Yukon — an update on the Mesozoic Stratigraphy activity of the **GEM-GeoNorth program**

M.L. Golding, M. Bringué, F. Cordey, and J.Z.X. Lei



GEOLOGICAL SURVEY OF CANADA OPEN FILE 9069

New biostratigraphic data from the northern Canadian Cordillera, British Columbia and Yukon — an update on the Mesozoic Stratigraphy activity of the GEM-GeoNorth program

M.L. Golding¹, M. Bringué², F. Cordey³, and J.Z.X. Lei⁴

¹Geological Survey of Canada, 1500-605 Robson Street, Vancouver, British Columbia

²Geological Survey of Canada, 3303-33rd Street N.W., Calgary, Alberta

³Université Claude Bernard, Lyon 1, Laboratoire de Géologie de Lyon : Terre, Planètes, Environnement,

LGLTPE, CNRS-UMR 5276, 69622 Villeurbanne, France

⁴School of Earth and Ocean Sciences, University of Victoria, 3800 Finnerty Road, Bob Wright Centre A405, Victoria, British Columbia

2023

© His Majesty the King in Right of Canada, as represented by the Minister of Natural Resources, 2023

Information contained in this publication or product may be reproduced, in part or in whole, and by any means, for personal or public non-commercial purposes, without charge or further permission, unless otherwise specified.

You are asked to:

- exercise due diligence in ensuring the accuracy of the materials reproduced;
- indicate the complete title of the materials reproduced, and the name of the author organization; and
- indicate that the reproduction is a copy of an official work that is published by Natural Resources Canada (NRCan) and that the reproduction has not been produced in affiliation with, or with the endorsement of, NRCan.

Commercial reproduction and distribution is prohibited except with written permission from NRCan. For more information, contact NRCan at <u>copyright-droitdauteur@nrcan-rncan.gc.ca</u>.

Permanent link: https://doi.org/10.4095/332305

This publication is available for free download through GEOSCAN (https://geoscan.nrcan.gc.ca/).

Recommended citation

Golding, M.L., Bringué, M., Cordey, F., and Lei, J.Z.X., 2023. New biostratigraphic data from the northern Canadian Cordillera, British Columbia and Yukon — an update on the Mesozoic Stratigraphy activity of the GEM-GeoNorth program; Geological Survey of Canada, Open File 9069, 1 .zip file. https://doi.org/10.4095/332305

Publications in this series have not been edited; they are released as submitted by the author.

ISSN 2816-7155 ISBN 978-0-660-68803-9 Catalogue No. M183-2/9069E-PDF New biostratigraphic data from the northern Canadian Cordillera, British Columbia and Yukon — an update on the Mesozoic Stratigraphy activity of the GEM-GeoNorth program

Golding, M.L.¹, Bringué, M.², Cordey, F.³ and Lei, J.Z.X.⁴

1 – Geological Survey of Canada – Pacific Division, 1500-605 Robson Street, Vancouver, British Columbia, V6B 5J3, Canada; 2 – Geological Survey of Canada – Calgary Division, 3303-33 Street NW, Calgary, Alberta, T2L 2A7, Canada; 3 –Université Claude Bernard Lyon 1, Laboratoire de Géologie de Lyon: Terre, Planètes, Environnement, LGLTPE, CNRS-UMR 5276, 69622 Villeurbanne, France; 4 - School of Earth and Ocean Sciences, University of Victoria, 3800 Finnerty Road, Bob Wright Centre A405, Victoria, British Columbia, V8P 5C2, Canada.

Introduction

The Mesozoic Stratigraphy Activity of the Western Priority Area of the GEM GeoNorth Program was initiated in 2020 to provide new stratigraphic data for the Mesozoic of the northern Canadian Cordillera. The GEM GeoNorth Program itself aims to increase the level of baseline geological knowledge in Canada's north, and to provide geoscience data for sustainable resource development in the context of a changing climate. As such, the Mesozoic Stratigraphy Activity provides new paleontological and geochronological data for a crucial time period in the tectonic and metallogenic history of the northern Canadian Cordillera.

The Late Triassic-Early Jurassic was an important time in the history of the northern Cordillera, as widespread ore deposits developed within volcano-sedimentary strata on the allochthonous terranes prior to their accretion onto the Laurentian margin. However, the exact timing of many of these metallogenic and tectonic events are poorly constrained to date, due to the limitations of previous lowresolution stratigraphic data; thus, efforts to better understand the age and environments of ore body emplacement are severely hampered. The development of a stratigraphic framework for the northern

Cordillera for this time period will help to constrain the age of host strata of Late Triassic-Early Jurassic ore deposits, elucidate the relationship between the ore deposits and the surrounding rocks, and inform future studies of prospectivity elsewhere in the Cordillera.

The present report summarizes the results of three completed studies that were conducted under the auspices of the ongoing Mesozoic Stratigraphy Activity. The locations of these studies are indicated in Figure 1. Several studies are ongoing, and will be reported on when the Activity concludes in 2025.

New Data

1 – Summary of new and existing conodont data from the northern Stikine Terrane (Golding and Lei)

The most recent summary of conodont data from the northern Stikine Terrane was presented by Golding et al. (2017), encompassing 357 archival samples from the Laberge (105 E), Whitehorse (105 D), Teslin (105 C), Skagway (104 M), Atlin (104 N), Tulsequah (104 K), Dease Lake (104 J), Cry Lake (104 I), Telegraph Creek (104 G), Spatsizi River (104 H), Iskut River (104 B), and Bowser Lake (104 A) map sheets of northwestern British Columbia and southwestern Yukon. Since the publication of this dataset, 48 new productive conodont samples from the northern Stikine terrane have been collected by the authors of this report and collaborators at the British Columbia Geological Survey and the Yukon Geological Survey. The conodont faunas from these samples are shown in Table 1. The samples come from the Lewes River Group in the Laberge and Whitehorse map areas; from the Stikine assemblage in the Dease Lake map area; and from the Sinwa Formation in the Cry Lake, Skagway, and Tulsequah map areas. Some of the samples collected from the Sinwa Formation at Mt. Sinwa have previously been reported by Mihalynuk et al. (2017) and Lei et al. (2022), those from the Lewes River Group in the Laberge map area were reported by Bordet (2018), and the conodont data from the Stikine assemblage in the Dease Lake map area were incorporated in the BCGS map of the area by van Straaten et al. (2022). However, many of the new samples have yet to be fully reported. In addition to these samples, the conodont data set for the northern Stikine Terrane has been expanded to include new and archival samples from the Nass River (103 P) map area. The data from this map area is presented in Table 2. These samples are derived from the Stuhini Group, the Hazelton Group, and the Bowser Lake Group. Some of these samples have previously been referenced in publications (Cordey et al., 1992); however, many have only been described in internal paleontological reports (herein prefaced MJO- or OF-) and lab processing records. Re-examination of the archival conodont samples has in many instances necessitated the revision of species identifications and stratigraphic age assignments, reflecting developments in conodont taxonomy and biostratigraphy since the time of writing of the original paleontological reports by M.J. Orchard. The revised conodont faunas and stratigraphic ages are also recorded in Table 2.

The revised stratigraphic ages from in situ limestone beds confirm a Late Triassic (late Norian – Rhaetian) age for part of the Hazelton Group (C-178052; C-210400; C-211185) in the Nass River area, as proposed previously in the Iskut River area by Nelson et al. (2018). The revision of conodont taxonomy and stratigraphic ranges has led to the first recognition of Rhaetian strata in the Nass River area (C-178198); this sample was considered to come from the Hazelton Group by Cordey et al. (1992), although Miller et al. (2020, 2023) suggest that rocks in this region may belong to megaclasts of the newly defined Kinskuch conglomerate. Older Triassic ages recorded within the Hazelton Group (Carnian – middle Norian) may come from samples that were actually collected from an older stratigraphic unit; comments by the original collectors of these samples, recorded in unpublished paleontological reports, suggest that this may be the case, although they do not name the older unit(s). The Permian age (Artinskian) within the Hazelton Group results from the processing of cobbles within conglomerate, which contained conodonts older than the depositional age of the group.

The Late Triassic (late Carnian – Rhaetian) age of conodonts from the Stuhini Group in the Nass River area is consistent with previous estimates for the age of this unit (Golding et al., 2017). However,

taxonomic re-assessment has allowed the age of some samples to be determined more precisely. For example, the newly recognized species *Ancyrogondolella diakowi* and *Ancyrogondolella transformis* in sample C-210381 date this sample to the early part of the middle Norian (~217 – 217.5 Ma; Ogg et al., 2020), rather than more broadly middle Norian (~214 – 217.5 Ma; Ogg et al., 2020). Conodonts from clasts in the Bowser Lake Group (C-057732; C-087732; C-087742) are primarily Permian, except for one sample which is late Carnian – Rhaetian in age.

New species recovered from the Sinwa Formation include a rich fauna dominated by *Mockina englandi*, *Mockina carinata*, *Mockina bidentata*, and morphotypes of *Mockina mosheri*, indicating an age range for this formation of middle Norian to Rhaetian. Ages for some of these collections have been further supported by carbon isotope measurements (Lei et al., 2022), although the ages recorded herein are consistent with previous estimates for the age of the formation (e.g. Gabrielse, 1998; Mihalynuk et al. 2017). The Rhaetian conodont *Misikella posthernsteini*, proposed as the index species for defining the base of the Rhaetian stage (Krystyn et al., 2007; Rigo et al., 2016) has been recovered for the first time in the Stikine Terrane; this represents only the fourth occurrence of this species in North America (Carter and Orchard, 2007). Contemporaneous faunas from the Aksala Formation of the Lewes River Group in Yukon are less diverse than those of the Sinwa Formation, and are restricted to late Norian – Rhaetian ages, which is also consistent with previous estimates for the age of these rocks (e.g. Hart, 1997; Lowey et al., 2009; Bordet, 2018).

2 – New radiolarian data from the Blackwater River Section (Cordey)

Archival radiolarian samples have been processed from the Blackwater River section in the Prince George (093 G) map area (Cordey, 2020). This section is part of a grey ribbon chert succession exposed along the banks of the Blackwater River at the intersection with the Blackwater Road linking Punchaw Lake to Quesnel (Fig. 2). The cherts have been sampled along the north bank of the river.

Previous test samples revealed that a ~ 20 m succession (estimated thickness without folds, Fig. 3), starting under the Blackwater bridge and continuing to the east, contained Middle Triassic and Early Jurassic radiolarian faunas (Cordey and Struik, 1996; Cordey, 2020). This suggested that a Triassic-Jurassic boundary was present in the section, leading to a more detailed sampling. This report documents the radiolarian faunas extracted and identified from a selection of 15 samples (Table 3). The biostratigraphic correlations are based on the Mesozoic catalogue of O'Dogherty et al. (2009) and the biozonation of Carter et al. (2010).

The results confirm that Middle-Late Triassic, Late Triassic, and Early Jurassic radiolarian cherts are present in the section (Fig. 3). The Triassic ages are found in the first 8 meters while the Early Jurassic ages are present in the remaining 12 meters. However, the chronological succession of the radiolarian faunas is not entirely consistent: some ages are inverted, in both the Triassic (ex: 21 and 23 are younger than 25 and 28) and the Jurassic (41 is older than 36) segments. Also, neither Rhaetian nor strictly Hettangian faunas have been found. Although the Triassic-Jurassic boundary may be present between samples 29 and 30, the results suggest that the section underwent some tectonic disruption (e.g., cryptic flat 'chevron' folding, faulting).

The chert succession exposed further east along the northern riverbank has not been dated yet and could be the target of future investigations.

3 – New biostratigraphic data from the Bowser and Sustut basins (Golding and Bringué)

The activity has investigated the potential palynological (dinoflagellate cyst) and micropaleontological (conodont) content of archival samples collected from the Bowser and Sustut basins (British Columbia) and adjacent areas for improved age constraints and correlations with existing macrofossil (ammonite, bivalve) biostratigraphic data. Samples were selected from existing collections at GSC-Calgary and GSC-Vancouver, and obtained from the sedimentary matrix associated with macrofossil specimens to

optimize direct correlation. For palynological samples, we targeted localities with the lowest thermal maturity documented in the area (Evenchick, pers. comm.; Stasiuk et al. 2005).

Samples come from several sections throughout and adjacent to the Bowser and Sustut basins, including: Snippaker Mountain (C-101262, C-101284, C-177387); Treaty Ridge (C-201610, C-201611); Argillite Creek (C-201434, C-201435); Eskay Creek (C-201622); and Jurassic Ridge (O-85376); as well as from several unnamed sections and isolated spot collections.

The Snippaker Mountain section (Fig. 4) is located in the northwest corner of the Iskut River (104 B) map area, near to the Alaska border (Fig. 1). It was first logged during regional mapping of the Iskut area (Lefebure and Gunning, 1989; Anderson and Thorkelson, 1990; Alldrick et al., 1990) by Metcalfe and Moors (1993), who noted the presence of a fossiliferous wacke within the Stuhini Group exposed on the mountain. This unit has been dated using ammonoid fossils as Rhaetian, encompassing the Amoenum and Crickmayi ammonoid zones (Nadaraju and Smith 1992a, b; Nadaraju, 1993; Nadaraju and Lewis, 2001), and was recently re-assigned to the Snippaker unit of the Jack Formation (Hazelton Group) by Nelson et al. (2018). A total of three conodont samples were collected from the matrix of macrofossil samples from the Rhaetian part of the section; however, all of these samples were barren.

The Treaty Ridge section (not to be confused with the Treaty Glacier section of Nelson and Kyba, 2014), located in the vicinity of Treaty Glacier in the Iskut River Map area, exposes Toarcian to Bathonian sediments of the Hazelton Group. First investigated by Lewis et al. (1993), the section has yielded abundant macrofossils (Nadaraju and Smith, 1992a, b; Nadaraju, 1993; Nadaraju and Lewis, 2013). The Eskay Creek section, also located in the Iskut River map area, has been part of numerous studies of the Au-Ag-rich Eskay Creek volcanogenic massive sulphide deposit (e.g. Barresi et al., 2005; Barrett and Sherlock, 1996; Bartsch, 1993; Childe, 1996; Ettlinger, 1992; Roth et al., 1999; Roth, 2002; Sherlock et al., 1994, 1999; MacDonald et al., 1996; Gagnon et al., 2012). The oldest part of the section consists of

Pliensbachian volcanics, overlain by a mudstone unit that has previously yielded Aalenian to Early Bajocian radiolaria (Nadaraju, 1993). Higher parts of the section contain Early Bajocian bivalves (in the Quock Formation; Roth, 2002) and late Bathonian to early Callovian ammonoids (Bowser Lake Group; Evenchick et al., 2001; Roth, 2002).

The palynological material recovered from the Treaty Glacier and Eskay Creek sections and other locations in the Bowser and Sustut basins was highly degraded and thermally mature, and only one confirmed dinoflagellate cyst specimen was observed on the 37 slides (19 samples) analysed (Table 4). The dinoflagellate cyst in the sample from the Eaglenest Creek area is likely Bathonian to Oxfordian, which is consistent with previous estimates for the age of this sample (late Oxfordian), based on unpublished macrofossil determinations. However, dinoflagellate cyst-based age determinations overall are inconclusive, even in these carefully selected samples, which confirms the limited potential for dinoflagellate cyst recovery in the Bowser and Sustut basins. Some pollen grains and spores are, however, better represented and/or preserved in some samples and might show better potential for future study.

Acknowledgements

We acknowledge the efforts of the workers responsible for collecting many of the samples discussed herein, both new and archival. These workers include: E. Bordet, S. Carroll, P. Danberg, C.A. Evenchick, F. Ferri, H. Gabrielse, J.F. Gagnon, C. Greig, J.W. Haggart, M. McMechan, M. Mihalynuk, D. Milidragovic, E. Miller, G. Nadaraju, J.F. Psutka, P.B. Read, P.L. Smith, H.W. Tipper, and B. van Straaten. Thanks are due to H. Taylor (GSC-Pacific), L. Komaromi, and J. McQuarrie (both GSC-Calgary) for processing conodont and palynology samples, and to C.A. Evenchick (GSC-Pacific) and T. Poulton (GSC-Calgary) for helping to select palynology samples for analysis from the Bowser and Sustut basins. Comments from B. van Straaten (BCGS) and the review by J. Haggart (GSC-Pacific) helped to improve the quality of this

manuscript. Financial support was provided by the GEM Geo-North Program of the Geological Survey of Canada.

References

- Alldrick, D.J., Britton, J.M., Maclean, M.E., Hancock, K.D., Fletcher, B.A. and Hiebert, S.M., 1990. Geology and mineral deposits – Snippaker area (NTS 104B/6E, 7W, 10W, 11E). British Columbia Ministry of Energy, Mines and Petroleum Resources, Open File, 1990-16.
- Anderson, R.G. and Thorkelson, D.J., 1990. Mesozoic stratigraphy and setting for some mineral deposits in the Iskut River map area, northwestern British Columbia. Current Research, Part E, Geological Survey of Canada, Paper 90-1E, p. 131-139.
- Barresi, T., Nelson, J.L., Alldrick, D.J. and Dostal, J., 2005. Pillow Basalt Ridge Facies: detailed mapping of
 Eskay Creek-equivalent stratigraphy in northwestern British Columbia. Geological Fieldwork
 2004. British Columbia Ministry of Energy, Mines and Petroleum Resources, Paper 2005-1, pp.
 31–38.
- Barrett, T.J. and Sherlock, R.L., 1996. Geology, lithogeochemistry and volcanic setting of the Eskay Creek Au-Ag-Cu-Zn deposit, northwestern British Columbia. Exploration and Mining Geology, 5: 339– 368.
- Bartsch, R.D., 1993. A rhyolite flow dome in the upper Hazelton Group, Eskay Creek area (104B/9, 10), British Columbia. In Geological Fieldwork 1992. Ministry of Energy, Mines and Petroleum Resources, Paper 1993-1, pp. 331–334.
- Bordet, E., 2018. Bedrock geology map of the Teslin Mountain and east Lake Laberge areas. Yukon Geological Survey Open File 2018-1. 2 sheets.

- Carter, E.S. and Orchard, M.J., 2007. Radiolarian conodont ammonoid intercalibration around the Norian-Rhaetian boundary and implications for trans-Panthalassan correlation. Albertiana 36, 149–173.
- Carter, E.S., Goričan, Š., Guex, J., O'Dogherty, L., De Wever, P., Dumitrica, P., Hori, R.S., Matsuoka, A. and Whalen, P., 2010. Global radiolarian zonation for the Pliensbachian, Toarcian and Aalenian. Palaeogeography, Palaeoclimatology, Palaeoecology, 297: 401–419. doi.org/10.3986/9789612545192
- Childe, F.C., 1996. U-Pb geochronology and Nb and Pb isotope characteristics of the Au-Ag-rich Eskay Creek volcanogenic massive sulfide deposit, British Columbia. Economic Geology and the Bulletin of the Society of Economic Geologists, 91(7): 1209–1224.
- Colpron, M. and Nelson, J.L., 2011. A digital atlas of terranes for the northern Cordillera. British Columbia Ministry of Energy and Mines, GeoFile 2011-11.
- Cordey, F., 2020. Timing of Cache Creek Ocean closure: insights from new Jurassic radiolarian ages in British Columbia and Yukon and their significance for Canadian Cordillera tectonics. Canadian Journal of Earth Sciences, 57, pp. 1167-1179.
- Cordey, F. and Struik, L.C., 1996. Scope and preliminary results of radiolarian biostratigraphic studies, Fort Fraser and Prince George map areas, central British Columbia. Current Research 1996-A, Geological Survey of Canada, p. 83-90.
- Cordey, F., Greig, C.J. and Orchard, M.J., 1992. Permian, Triassic, and Middle Jurassic microfaunal associations, Stikine terrane, Oweegee and Kinskuch areas, northwestern British Columbia. In Current Research. Geological Survey of Canada, Paper 92-1E, pp. 107–116.

- Ettlinger, A.D., 1992. Hydrothermal alteration and brecciation underlying the Eskay Creek polymetallic massive sulphide deposit (104B/9W), British Columbia. In Geological Fieldwork 1991. Ministry of Energy, Mines and Petroleum Resources, Report 1992- 1, pp. 535–542.
- Evenchick, C.A., Poulton, T.P., Tipper, H.W. and Braidek, I., 2001. Fossils and facies of the northern twothirds of the Bowser Basin, British Columbia. Geological Survey of Canada, Open File 3956.

Gabrielse, H., 1998. Geology, Dease Lake, British Columbia. Geological Survey of Canada, Map 1908A.

- Gagnon, J.F., Barresi, T., Waldron, J.W.F., Nelson, J.L., Poulton, T.P. and Cordey F., 2012. Stratigraphy of the upper Hazelton Group and the Jurassic evolution of the Stikine terrane, British Columbia. Canadian Journal of Earth Sciences, 49, pp. 1027-1052.
- Golding, M.L., Orchard, M.J. and Zagorevski, A., 2017. Conodonts from the Stikine Terrane in northern British Columbia and southern Yukon. Geological Survey of Canada Open File 8278, 23 p.
- Hart, C.J.R., 1997. A transect across northern Stikinia: geology of the northern Whitehorse map area, southern Yukon Territory (105D/13-16). Exploration and Geological Services Division, Yukon, Indian and Northern Affairs Canada, Bulletin 8, 112 p.
- Krystyn, L., Bouquerel, H., Kuerschner, W., Richoz, S. and Gallet, Y., 2007. Proposal for a Candidate GSSP for the base of the Rhaetian Stage. New Mexico Museum of Natural History and Science Bulletin 41, 189–199.
- Lefebure, D.V. and Gunning, M.H., 1989. Geological compilation map of the Atlin area. British Columbia Ministry of Energy, Mines and Petroleum Resources, Open File Map 1989-24.
- Lei, J.Z.X., Golding, M.L. and Husson, J.M., 2022. Paleoenvironmental interpretation of the Late Triassic Norian – Rhaetian boundary interval in the Whitehorse Trough (Stikine Terrane, northern Canadian Cordillera). Palaeogeography, Palaeoclimatology, Palaeoecology, 608, 111306.

- Lewis, P.D., Thompson, J.F.H., Nadaraju, G., Anderson, R.G. and Johannson, G.G., 1993. Lower and Middle Jurassic stratigraphy in the Treaty Glacier area and geological setting of the Treaty Glacier alteration system, northwestern British Columbia. In Current Research. Geological Survey of Canada, Paper 93-1A, pp. 75–86.
- Lowey, G.W., Long, D.G.F., Fowler, M.G., Sweet, A.R. and Orchard, M.J., 2009. Petroleum source rock potential of Whitehorse trough: a frontier basin in south-central Yukon. Bulletin of Canadian Petroleum Geology, 57, 350–386.
- Macdonald, A.J., Lewis, P.D., Thomson, J.F.H., Nadaraju, G., Bartsch, R.D., Bridge, D.J., et al., 1996. Metallogeny of an Early to Middle Jurassic arc, Iskut River area, northwestern British Columbia. Economic Geology and the Bulletin of the Society of Economic Geologists, 91(6): 1098–1114.
- Metcalfe, P. and Moors, J.G., 1993. Refinement and local correlation of the upper Snippaker Ridge section, Iskut River area, B.C. (104B/10W and 11E). In Geological Fieldwork 1992, British Columbia Ministry of Energy and Mines, British Columbia Geological Survey Paper 1993-1, p.335-339.
- Mihalynuk, M.G., Zagorevski, A., English, J.M., Orchard, M.J., Bidgood, A.K., Joyce, N. and Friedman,
 R.M., 2017. Geology of the Sinwa Creek area, northwest BC (104K/14). In Geological Fieldwork
 2016, British Columbia Ministry of Energy and Mines, British Columbia Geological Survey Paper
 2017-1, pp. 153–178.
- Miller, E.A., Kennedy, L.A. and van Straaten, B.I., 2020. Geology of the Kinskuch Lake area and Big Bulk porphyry prospect: syndepositional faulting and local basin formation during the Rhaetian (latest Triassic) transition from the Stuhini to Hazelton Group. In Geological Fieldwork 2019, British Columbia Ministry of Energy, Mines and Petroleum Resources, British Columbia Geological Survey Paper 2020-01, pp. 77-99.

- Miller, E.A., van Straaten, B.I. and Hunter, R.C., 2023. Update on bedrock mapping in the Kitsault River area, northwestern British Columbia. In Geological Fieldwork 2022, British Columbia Ministry of Energy, Mines and Low Carbon Innovation, British Columbia Geological Survey Paper 2023-1, pp. 23-32.
- Nadaraju, G., 1993. Triassic-Jurassic biochronology of the eastern Iskut River map area, northwestern British Columbia. M.Sc. thesis, Department of Earth and Ocean Sciences, University of British Columbia, Vancouver, B.C.
- Nadaraju, G.T. and Lewis, P.D., 2001. Biochronology data set. In Metallogenesis of the Iskut River area, northwestern B.C. Mineral Deposit Research Unit Special Publication Number 1, p. 85-88.
- Nadaraju, G.T. and Smith, P.L., 1992a. Jurassic biochronology in the Iskut River map area, British Columbia: a progress report. Current Research, Part A, Geological Survey of Canada, Paper 92-1A, p. 333-335.
- Nadaraju, G.T. and Smith, P.L., 1992b. Triassic-Jurassic biochronology of the Iskut River map area, northwestern British Columbia. Abstracts, Canadian Paleontology Conference II, Ottawa, Ontario, September 26th – 28th, 1992.
- Nelson, J. and Kyba, J., 2014. Structural and stratigraphic control of porphyry and related mineralization in the Treaty Glacier – KSM – Brucejack – Stewart trend of western Stikinia. In Geological Fieldwork 2013, British Columbia Ministry of Energy and Mines, British Columbia Geological Survey Paper 2014-1, pp. 111-140.
- Nelson, J. Waldron, J., van Straaten, B., Zagorevski, A. and Rees, C., 2018. Revised stratigraphy of the Hazelton Group in the Iskut River region, northwestern British Columbia. In Geological Fieldwrok

2017, British Columbia Ministry of Energy, Mines and Petroleum Resources, British Columbia Geological Survey Paper 2018-1, pp. 15-38.

- O'Dogherty, L., Carter, E.S., Dumitrica, P., Goričan, S., De Wever, P., Bandini, N., Baumgartner, P.O. and Matsuoka, A., 2009. Catalogue of Mesozoic radiolarian genera: Part 2. Jurassic–Cretaceous. Geodiversitas, 31: 271–356. doi.org/10.5252/g2009n2a4
- Ogg, J.G., Chen, Z.-Q., Orchard, M.J. and Jiang, H.S., 2020. The Triassic Period. Geologic Time Scale 2020. Elsevier, pp. 903–953.
- Rigo, M., Bertinelli, A., Concheri, G., Gattolin, G., Godfrey, L., Katz, M.E., Maron, M., Mietto, P., Muttoni, G., Sprovieri, M., Stellin, F. and Zaffani, M., 2016. The Pignola-Abriola section (southern Apennines, Italy): a new GSSP candidate for the base of the Rhaetian Stage. Lethaia 49, 287– 306.
- Roth, T., 2002. Physical and chemical constraints on mineralization in the Eskay Creek deposit, northwestern British Columbia; evidence from petrography, mineral chemistry, and sulfur isotopes. Ph.D. thesis, Department of Earth and Ocean Sciences, University of British Columbia, Vancouver.
- Roth, T., Thompson, J.F.H. and Barrett, T.J., 1999. The precious metal-rich Eskay Creek deposit, northwestern British Columbia. In Volcanic-Associated Massive Sulfide Deposits: Processes and Examples in Modern and Ancient Settings. Edited by C.T. Barrie and M.D. Hannington. Reviews in Economic Geology 8, pp. 357–373.
- Sherlock, R.L., Barrett, T.J., Roth, T., Childe, F.C., Thomson, J.F.H., Kuran, D., Marsden, H. and Allen, R., 1994. Geological investigations of the 21B deposit, Eskay Creek, northwestern British Columbia

(104B/9W). In Geological Fieldwork 1993. British Columbia Ministry of Energy, Mines and Petroleum Resources, Paper 1994-1, pp. 357–364.

- Sherlock, R.L., Roth, T., Spooner, E.T.C. and Bray, C.J., 1999. Origin of the Eskay Creek precious metal-rich volcanogenic massive sulphide deposit: fluid inclusion and stable isotope evidence. Economic Geology and the Bulletin of the Society of Economic Geologists, 94(6): 803–824.
- Stasiuk, L.D., Evenchick, C.A., Osadetz, K.G., Ferri, F., Ritcey, D., Mustard, P.S. and McMechan, M., 2005.
 Regional thermal maturation and petroleum stage assessment using vitrinite reflectance,
 Bowser and Sustut basins, north-central British Columbia, Geological Survey of Canada, Open
 File 4945; BC Ministry of Energy and Mines, Petroleum Geology Open File 2005-2; 13 p.
- van Straaten, B.I., Logan, J.M., Nelson, J.L., Moynihan, D.P., Diakow, L.J., Gibson, R., Bichlmaier, S.J., Wearmouth, C.D., Friedman, R.M., Golding, M.L., Miller, E.A. and Poulton, T.P., 2022. Bedrock geology of the Dease Lake area, British Columbia Ministry of Energy, Mines and Low Carbon Innovation, British Columbia Geological Survey, Geoscience Map 2022-01, 1:100,000 scale.

Tables are available separately and are included in the .zip file.

 Table 1 – Sample table recording new conodont collections from the northern Stikine terrane.

Table 2 – Sample table recording the reported and revised conodont faunas and stratigraphic ages of archival samples from the northern Stikine terrane in the Nass River (103 P) map area.

Table 3 – Sample table recording radiolarian faunas recovered from the Blackwater section in the Prince George (093 G) map area and their stratigraphic ages.

Table 4 – Sample table recording palynological samples from the Bowser and Sustut basins, and the age estimates based on dinoflagellate cysts.

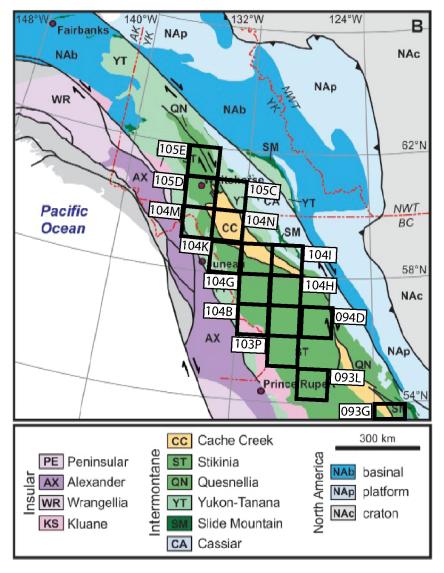


Figure 1 – Terrane map of northern British Columbia and southern Yukon, showing the locations of the map sheets from which the samples discussed in this report are derived: Laberge (105 E), Whitehorse (105 D), Teslin (105 C), Skagway (104 M), Atlin (104 N), Tulsequah (104 K), Dease Lake (104 J), Cry Lake (104 I), Telegraph Creek (104 G), Spatsizi River (104 H), Iskut River (104 B), Bowser Lake (104 A), Nass River (103 P), McConnell Creek (094 D), Smithers (093 L), and Prince George (093 G). Modified from Colpron and Nelson (2011).

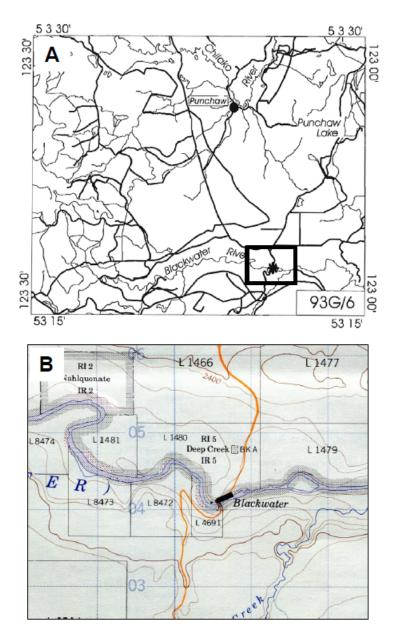


Figure 2 – Location of the Blackwater section (UTM 490518.55E; 5904281.50N). **A**: extract of Punchaw Lake map area (93G/8) reproduced from Cordey and Struik (1996); the section (star) is located at the intersection between the Blackwater River and the road from Punchaw Lake to Quesnel. **B**: enlargement (rectangle in **A**) and location of section along the north bank of the Blackwater River, starting from the bridge.

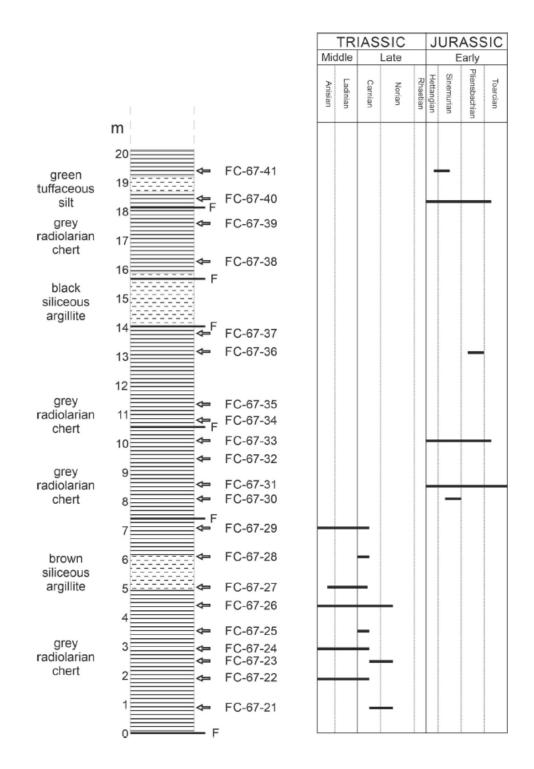


Figure 3 – Middle-Late Triassic to Early Jurassic segment of the Blackwater section (UTM 490518.55E; 5904281.50N), with samples and ages based on radiolarians.

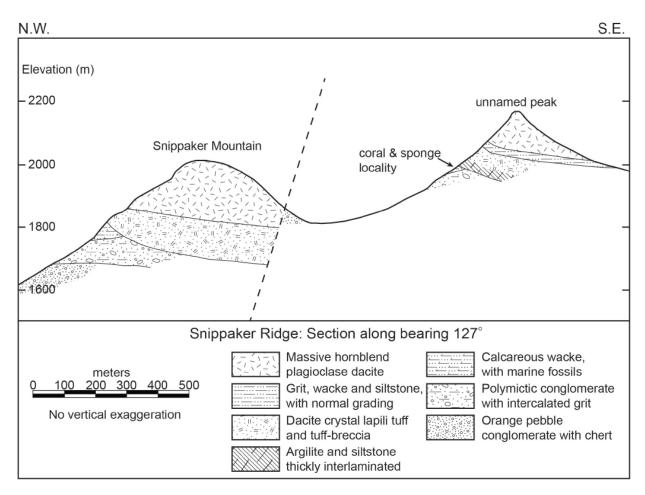


Figure 4 – Profile of Snippaker Mountain, showing the location of conodont samples discussed in this report, and the macrofossil samples described by Nadaraju (1993). Modified from Metcalfe and Moors (1993).