# HOW TO MODIFY THE TREE OF SHAPES OF AN IMAGE: CONNECTED OPERATORS WITHOUT GRADIENT INVERSION

## Julien Mendes Forte $^1$ , Nicolas Passat $^2$ , Yukiko Kenmochi $^1$

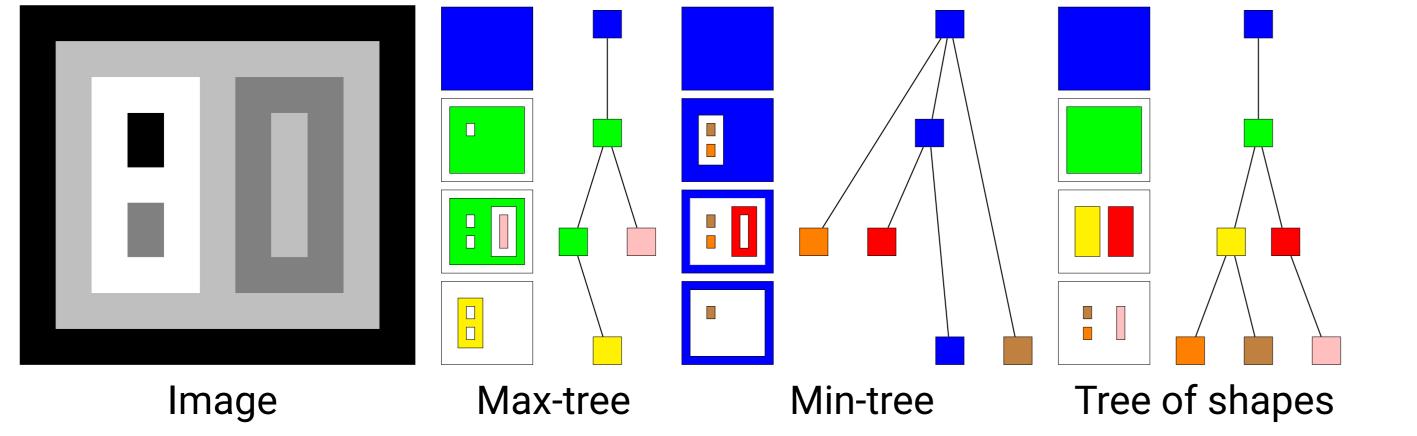
Normandie Univ, UNICAEN, ENSICAEN, CNRS, GREYC, F-14050 Caen, France <sup>2</sup> Université de Reims Champagne-Ardenne, CRESTIC, Reims, France

julien.mendes-forte@unicaen.fr



## Motivations

The tree of shapes (ToS) [1] is a **hierarchical data structure** that models a grey-level image via the inclusion of its **level lines**. It is often described as the self-dual version of the min- and max-trees.



Long range altitude shifting

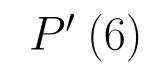
Long range shift: modify the altitude of a node to any target altitude within the grey level range of the image.

- Gradually progress toward the target altitude by applying successive short range shifts until the target altitude is reached.
- Results in the progressive flattening of the surrounding regions.

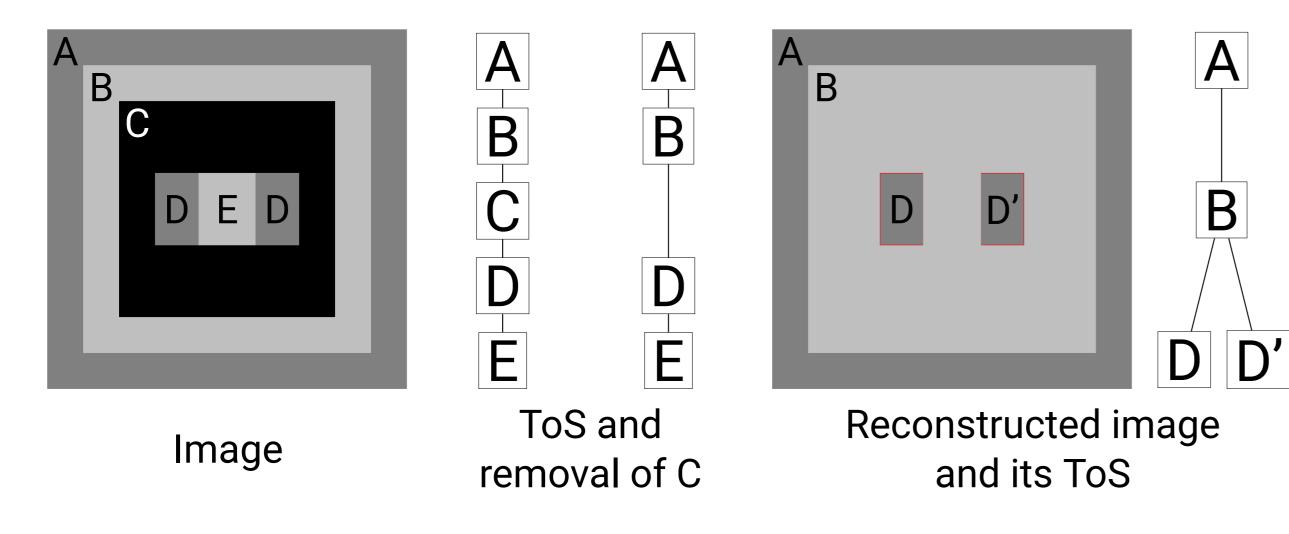
P'(6)







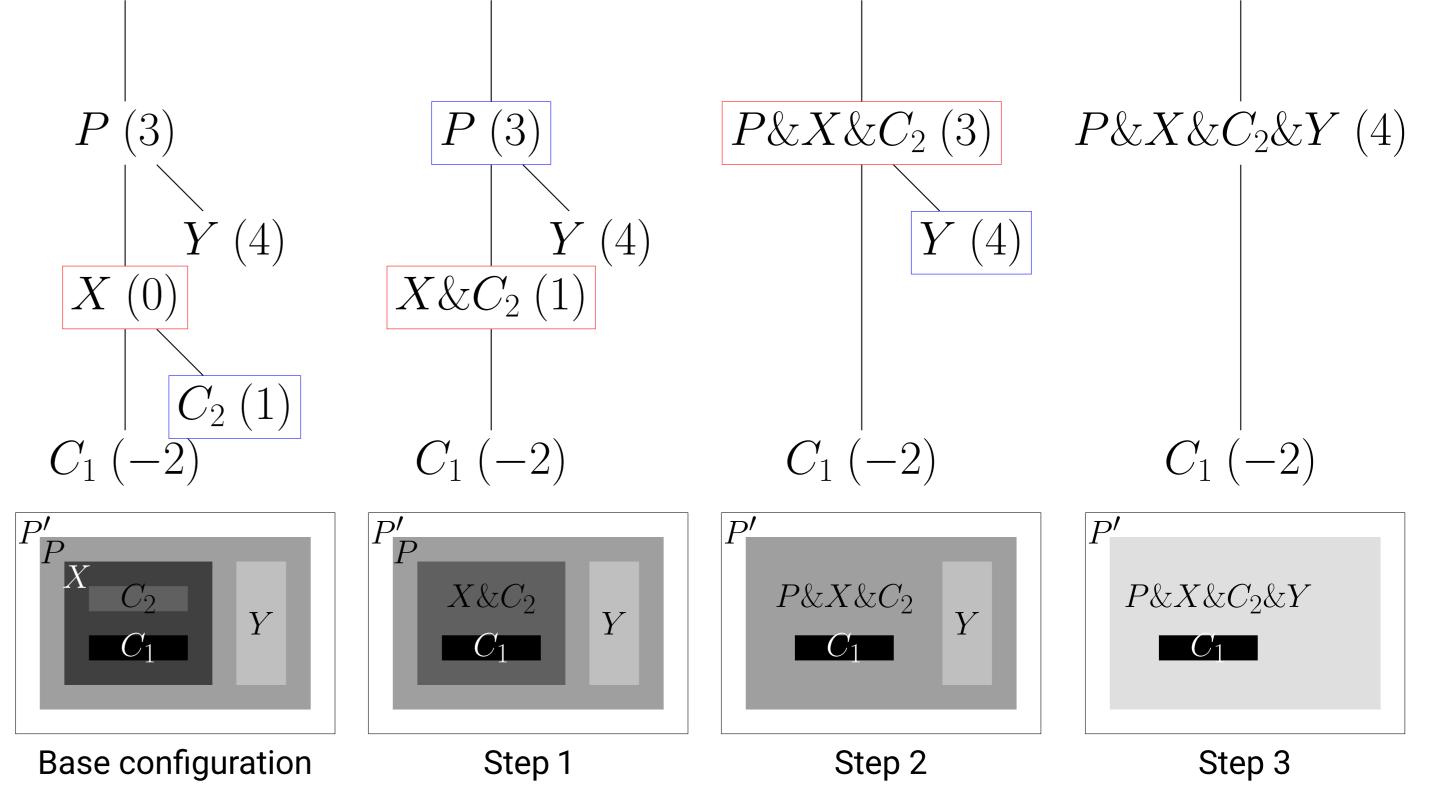
- The **modification** (shifting of the altitude of one or several nodes) of the tree of shapes allows to design **connected operators**.
- If carried out uncarefully, the resulting structure may not be the ToS of the modified image and this image may present differential inconsistencies.



The proposed modifications rules guarantee that:

• the modified tree of shapes is still the tree of shapes of the modified image; • the signs of the gradients of the resulting image are not inverted.

## Short range altitude shifting



## Tree filtering

A tree of shapes can be **filtered** by selecting unwanted nodes with respect to a **criterion** and modifying them following a **modification policy**.

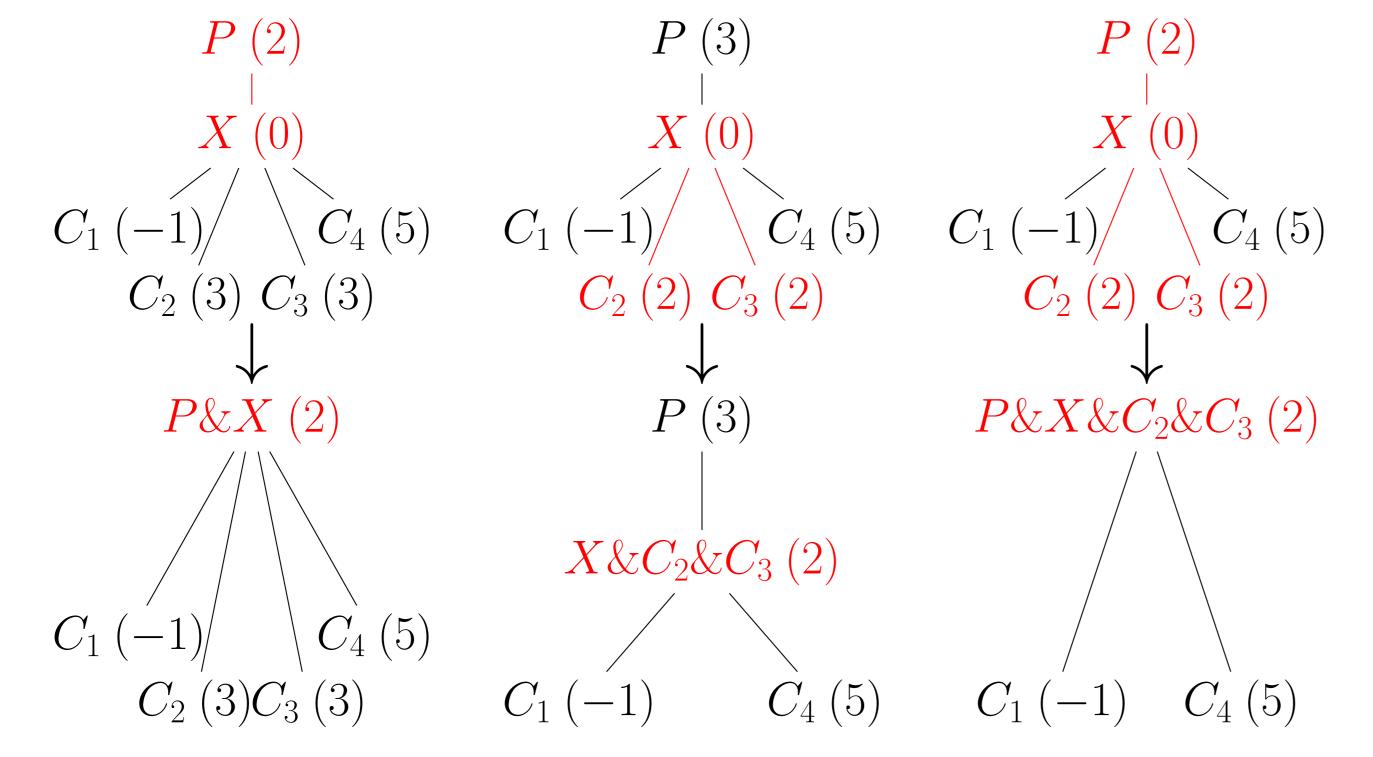
**Algorithm 1:** Generic tree of shapes modification

#### **Input:** $\mathfrak{T}(Nodes, Relations), Alt$

The *Discard* function is the **atomic operation** merging a node to its parent. The **pixels** of the discarded node are assigned to its parent and its **children** become children of the parent.

**Short range shift**: modify the altitude of a node to a target altitude within that of its **nearest neighbouring** nodes (parent and children).

The short range shifting of node X with a target altitude of 2 can lead to the following configurations:



**Parameters:** Criterion : Node  $\rightarrow$  {True, False}, Policy : Node  $\rightarrow$  Value **Output:**  $\mathfrak{T}(Nodes, Relations), Alt$ **foreach**  $X \in Nodes$  such that Criterion(X) = True do

- v := Policy(X)
- Apply Long range shift (Nodes, Relations, Alt, X, v)

### Applications

This filtering strategy allows the definition of various **connected filters**, for example: Area opening, removing nodes of the image with small proper part.

• Criterion: Proper part lower than n.

• Policy: take the altitude of the parent through a long rang shift.



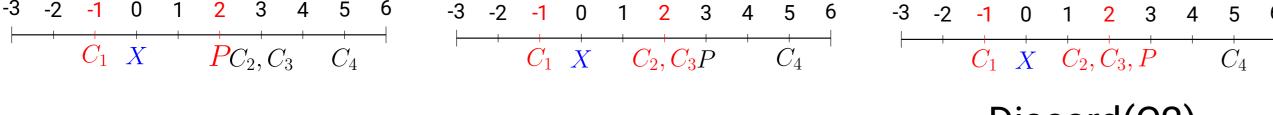
Satellite image

n = 10

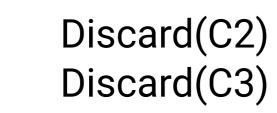
**Tree simplification**, to alleviate the impact of the **noise** in the structure.

• Criterion: True for any node of the tree.

• **Policy**: take the **mean altitude** of the node's neighborhood (parent and children).



Discard(X)



Discard(C2) Discard(C3) Discard(X)

#### References

[1] Caselles, V., Coll, B., Morel, J. : Topographic maps and local contrast changes in natural images. International Journal of Computer Vision, 33:5–27 (1999)

[2] Synchrotron microtomography, SOLEIL ANATOMIX, project #20211303, courtesy S. Almagro Work funded by Région Normandie (thesis grant RIN), Partenariats Hubert Curien (Sakura, 49674RK) and Agence Nationale de la Recherche (ANR-20-CE45-0011, ANR-22-CE45-0034, ANR-23-CE45-0015). ANATOMIX is an EQUIPEX funded by the Investments for the Future program of the Agence Nationale de la Recherche (ANR-11-EQPX-0031).

Biological image [2] n = 5n = 10 $4.2 \cdot 10^{6}$  pixels, SSIM = 0.981**SSIM**= 0.910 ToS:  $4.7 \cdot 10^5$  nodes ToS:  $1.2 \cdot 10^6$  nodes **ToS** :  $2.3 \cdot 10^{5}$  **nodes** 

ENS 

(JU)

NEDIN

Normandie Univ

