15/04/2024 Séminaire So-MSH!

Zhu Ni Chargée de Recherche AME-GEOLOC-UGE





« Zhu, N., Ortiz, M., Renaudin, V., Ichard, C., & Ricou, S. (2021). Dataset of the intermediate competition in challenge malin: Indoor—outdoor inertial navigation system data for pedestrian and vehicle with high accuracy references in a context of firefighter scenario. *Data in brief*, *34*, 106626. »

Summary of the data

Context

- Intermediate competition of the Challenge MALIN (MAîtrise de la Localisation Indoor), aiming at designing a real-time positioning system for the military or the first response emergency services.
- Multisensor-data equipped on a human subject;
- Firefighter scenario







Type of data

- Table, Figure, Map, Video, Rosbag, from which the following sensor data can be extracted:
 - Ublox-M8N GNSS receiver: GPS and GLONASS data;
 - Realsense D435i: tri-axis accelerometer, tri-axis gyroscope, compressed infrared stereo images, compressed depth image;
 - Xsens MTi-300: tri-axis accelerometer, tri-axis gyroscope, triaxis magnetometer, barometer, thermometer;
 - PERSY: tri-axis accelerometer, tri-axis gyroscope, tri-axis magnetometer, GNSS receiver: GPS and GLONASS data





Ublox NEO-M8N

Gnss receiver, deported antenna on right shoulder.



Realsense D435i

IR Stereo camera with embedded 6-degreesof-freedom inertial unit (3-axis gyrometer, 3axis accelerometer). On left shoulder, facing backward.



Xsens MTi-300 (3X)

9 DOF IMU (3-axis gyrometer, 3-axis accelerometer, 3-axis magnetometer), barometer and temperature sensor. On right shoulder, under the sternum and on left foot.



PERSY

State-of-the-art 9 DOF Inertial Navigation System and gnss receiver. On right foot.



Data accessibility

- Repository name: Zenodo
- Data identification number: 10.5281/zenodo.3785046
- Direct URL to data: https://zenodo.org/record/3785046



Structure of the Zenodo repository

Structure of the Zenodo repository

Published November 25, 2020 | Version 1.1





Datasets and Supporting Materials for the MALIN-ANR 2019 Competition (French national research agency)

Ortiz, Miguel¹ (b); Renaudin, Valérie¹ (b); Zhu, Ni¹ (b); Ichard, Cécile²; Ricou, Sander²; Kone, Yacouba¹ (b) Hide affiliations 1. Univ. Eiffel, AME, GEOLOC 2. SGME

This "ZENODO deposit" provides a multiple sensor dataset collected by the CyborgLOC team during the intermediate competition of the Challenge MALIN (MAîtrise de la Localisation INdoor), which is a competition for indoor/outdoor real-time positioning. The sensors, including a GNSS receiver Ublox NEO-M8N, a Realsense D435i stereo camera, three Xsens MTi-300 and one PERSY (PEdestrian Reference SYstem), are mounted on different parts of the subject's body. The PERSY is a foot-mounted positioning device with a tri-axial accelerometer, a tri-axial gyroscope, a tri-axial magnetometer as well as a GNSS receiver Ublox M8T. The two scenarios are designed in a training center of firefighters CFIS (Fire and Rescue Training Center) in Blois, France to simulate the situation of firefighters during interventions. With total distances around 2 km for each scenario, the travelled trajectories passed through challenging environments including indoor, outdoor, urban canyon. The indoor part contains different stair levels, from the underground up to the 6th floor. The travel modes are vehicles and pedestrians. Several classical activities of firefighters are realized such as walking, running, stair-climbing, side-walking, crawling, passing above/below obstacles, carrying a stretcher, ladder climbing, etc. High accurate ground truth of stationary points and enclosing volumes are provided by the organizers of the competition, i.e., the French Ministry of Defense (DGA: Direction Générale de l'Armement). Provided with raw data, they allow the evaluation of the positioning performances.

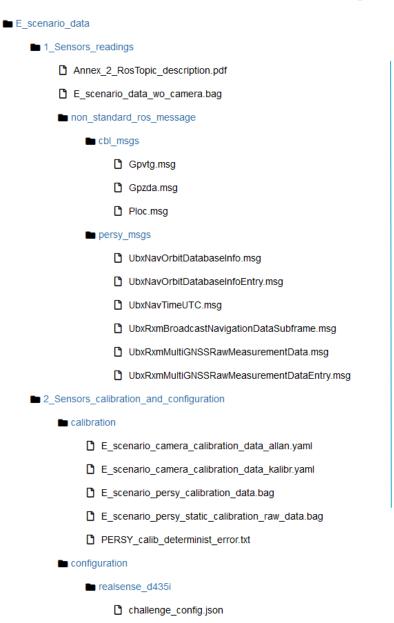
To facilitate the use of our dataset under Rosbag format, a toolkit of python scripts named MALIN Data Processing Tools is provided on GitHub (https://github.com/4g-group/ malin data processing tools). It allows merging Rosbags, converting Rosbag files to CSV files as well as republishing camera's topics as decompressed data. Details about these processing tools could be found in the Readme file on the Github page.

Notes

v1.1: minor changes in ZENODO Repo1 wo camera.zip (folders 4 CyborqLocTeam output) v1.0: initial version



Structure of the Zenodo repository



3_Ground_truth
Annex_3_Ground_truth_file_description.pdf
E_scenario_BASE_3D_CFIS41.xml
□ E_scenario_TimeStamp.txt
■ maps
BASE_PLAN_CFIS41.xml
E_scenario_level1.kml
E_scenario_level_0.kml
E_scenario_level_1.kml
E_scenario_level_2.kml
□ E_scenario_level_3.kml
E_scenario_level_4.kml
E_scenario_level_5.kml
E_scenario_level_6.kml
sdis1.png
sdis_0.png
sdis_1.png
sdis_2.png
sdis_3.png
sdis_4.png
sdis_5.png
d sdis_6.png
■ video
10 GYROPHARE MALIN CyborgLOC BLUR.mp4

11_PODIUM_MALIN_CyborgLOC_BLUR.mp4

¹_DEBARQUEMENT_MALIN_CyborgLOC_BLUR.mp4²_2 BRANCARD_MALIN_CyborgLOC_BLUR.mp4

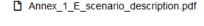
4 CyborgLocTeam output Annex_4_PLOC_description.pdf ☐ E scenario cyborgloc output.bag ☐ E scenario cyborgloc output.ploc ☐ E scenario cyborgloc_output_PLOC_Altitude.png E_scenario_cyborgloc_output_PLOC_Displacement.png ☐ E_scenario_cyborgloc_output_PLOC_Environment.png E_scenario_cyborgloc_output_PLOC_ErrorThirdQuartile.png E scenario cyborgloc output PLOC Error Scoring.txt E scenario cyborgloc output PLOC WGS.png E scenario cyborgloc output PLOC orientation.png □ E_scenario_cyborgloc_output_PLOC_orientation_error.png ☐ E scenario_cyborgloc_output_PLOC_topological.png E scenario cyborgloc output PLOC trace.kml E scenario cyborgloc output PLOC trace level -1.kml E scenario cyborgloc output PLOC trace level 0.kml E_scenario_cyborgloc_output_PLOC_trace_level_1.kml E_scenario_cyborgloc_output_PLOC_trace_level_2.kml

E scenario cyborgloc output PLOC trace level 3.kml

□ E_scenario_cyborgloc_output_PLOC_trace_level_4.kml

E_scenario_cyborgloc_output_PLOC_trace_level_5.kml

E_scenario_cyborgloc_output_PLOC_trace_level_6.kml





Structure of the data paper

Paper structure

Data in Brief 34 (2021) 106626



Contents lists available at ScienceDirect

Data in Brief

journal homepage: www.elsevier.com/locate/dib



Data Article

Dataset of the intermediate competition in challenge MALIN: Indoor-outdoor inertial navigation system data for pedestrian and vehicle with high accuracy references in a context of firefighter scenario



Ni Zhu ^{a,*}, Miguel Ortiz ^a, Valérie Renaudin ^a, Cécile Ichard ^b, Sander Ricou ^{b,*}

^a AME-GEOLOC, Université Gustave Eiffel, IFSTTAR, 44344 Bouguenais, France ^b SGME, France

ARTICLE INFO

Article history: Received 14 October 2020 Revised 27 November 2020 Accepted 2 December 2020 Available online 8 December 2020

Keywords:
Pedestrian navigation
Inertial sensors
GNSS
Indoor & outdoor positioning
Infra-red stereo

ABSTRACT

This paper provides a multiple sensor dataset collected by the CyborgLOC team during the intermediate competition of the Challenge MALIN (MAîtrise de la localisation INdoor), which is a competition for indoor/outdoor real-time positioning. The sensors, including a GNSS receiver Ublox NEO-M8N, a Realsense D435i stereo camera, three Xsens MTi-300 and one PERSY (PEdestrian Reference SYstem), are mounted on different parts of the subject's body. The PERSY is a footmounted positioning device with a tri-axial accelerometer, a tri-axial gyroscope, a tri-axial magnetometer as well as a GNSS receiver Ublox M8T. The two scenarios are designed in a training centre of firefighters CFIS (Fire and Rescue Training Centre) in Blois, France to simulate the situation of firefighters during interventions. With total distances around 2 km for each scenario, the travelled trajectories passed through challenging environments including indoor, outdoor, urban canyon. The indoor part contains different stair levels, from the underground up to the 6th floor. The travel modes are

DATA DESCRIPTION

- ⊕ 1.1 General description and structure of the repository
- 1.2 Experimental setup

EXPERIMENTAL SCENARIOS

- Scenarios
- 1.4 Sensors reading
- 1.6 Ground Truth

EVALUATION METRICS

- 1.7 Proposed evaluation metrics
 - Location accuracy scoring geometric criterion
 - Location accuracy scoring topological criterion
 - Orientation accuracy scoring
- 1.8 CyborgLOC Team output
- Acknowledgment
- + Reference



Some statistics

Some statistics

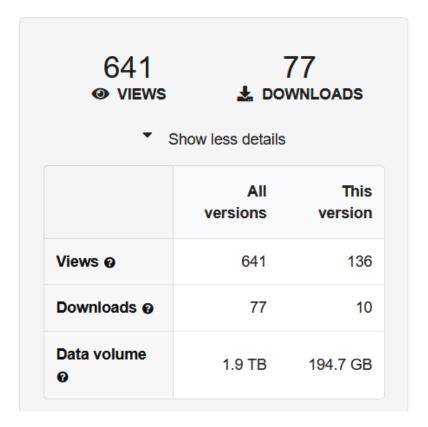
Article submitted in October 2020, accepted in December 2020 after one revision

From Zenodo:

- 641 Data views
- 77 data downloads

From Google scholar:

5 paper citations



Statistics provided by Zenodo



Motivations of publishing data papers

- Research visibility: enable benchmark research using the shared data
- Reproducibility
- Increase citation
- Diversify the research results
- Sustainability: avoid duplicative efforts for data collection





Ni Zhu

ni.zhu@univ-eiffel.fr

