

Conflicts Between Humans and Endangered Barbary Macaques (Macaca sylvanus) at the Edge of an Agricultural Landscape in Morocco

Elisa Neves, Sidi Imad Cherkaoui, Zouhair Amhaouch, Coline Duperron, Nelly Ménard, Pascaline Le Gouar

▶ To cite this version:

Elisa Neves, Sidi Imad Cherkaoui, Zouhair Amhaouch, Coline Duperron, Nelly Ménard, et al.. Conflicts Between Humans and Endangered Barbary Macaques (Macaca sylvanus) at the Edge of an Agricultural Landscape in Morocco. International Journal of Primatology, in Press, $10.1007/\mathrm{s}10764-024-00422-\mathrm{w}$. hal-04518091

HAL Id: hal-04518091

https://hal.science/hal-04518091

Submitted on 23 Mar 2024

HAL is a multi-disciplinary open access archive for the deposit and dissemination of scientific research documents, whether they are published or not. The documents may come from teaching and research institutions in France or abroad, or from public or private research centers.

L'archive ouverte pluridisciplinaire **HAL**, est destinée au dépôt et à la diffusion de documents scientifiques de niveau recherche, publiés ou non, émanant des établissements d'enseignement et de recherche français ou étrangers, des laboratoires publics ou privés.



- 1 Conflicts between humans and Endangered Barbary macaques
- 2 (Macaca sylvanus) at the edge of an agricultural landscape in Morocco
- 3 Elisa Neves¹, Sidi Imad Cherkaoui^{2,3}, Zouhair Amhaouch⁴, Coline Duperron^{1,5}, Nelly
- 4 Ménard^{1*}, Pascaline Le Gouar ^{1*}
- ¹ UMR 6553, ECOBIO: Ecosystems, Biodiversity, Evolution, CNRS/University of
- 6 Rennes 1, Biological Station of Paimpont, Paimpont, France.
- 7 ² AAP Morocco, Animal Advocacy and Protection, Kemphaanpad 1, Almere, the
- 8 Netherlands.

18

19

21

- 9 ³ University of Ibn Tofail, B.P 242, Kénitra, Morocco.
- 10 ⁴ Département des Eaux et Forêts, Rabat-Agdal, Morocco.
- ⁵ University of Bourgogne, Esplanade Erasme, Dijon, France.
- 13 Corresponding author: Elisa Neves, UMR 6553 ECOBIO laboratory, CNRS/University
- of Rennes Biological Station of Paimpont, 35380 Paimont, France. ORCID ID: 0000-
- 15 0002-2901-8613.
- E-mail address: elisa.neves@univ-rennes.fr; elisa.neves7@gmail.com
- 17 Phone number: 00 (33) 623857907

* Nelly Ménard and Pascaline Le Gouar should be considered joint senior author.

22 Abstract

23

24

25

26

27

28

29

30

31

32

33

34

35

36

37

38

39

40

41

42

43

44

45

The expansion of shared spaces between humans and wildlife, particularly resulting from agricultural encroachment on natural habitats, leads to increasing interactions between humans and non-human primates (hereafter "primates"). We explored how crop-foraging Barbary macaques adapt their behavior to anthropogenic disturbances and identified deterrents implemented by farmers and their effectiveness. We observed three groups of crop-foraging Barbary macaques in Aïn Leuh, Morocco, in 2021-2022. We estimated their activity-budgets from 7185 scan records and tested whether they were influenced by habitat (forest, fruit orchard and cereal field). Additionally, we examined the impact of time of day, month, and age-sex class (adult female, adult male, immature) on macaque presence in cultivated areas. We also analyzed macaque responses to encounters with humans and dogs. Macaques primarily focused on feeding in cultivated areas while allocating more time to resting and socializing in forested areas. They used cultivated areas extensively during periods of human activity. Cereal fields, but not orchards, were predominantly visited by adult females rather than males or immatures. Macaques experienced 0.34 to 0.67 anthropogenic encounters per hour, with variation across months, and high rates of aggression from humans and dogs. Preemptive deterrence measures, such as using slingshots before macaques entered the crops, were more effective than confrontations inside the cultivated areas. While crop-guarding with slingshots was effective, it poses risks to the macaques. This study highlights the high risk of crop-foraging for Endangered Barbary macaques and the need to develop safer and more sustainable cropguarding strategies to mitigate conflicts and promote human-Barbary macaque cohabitation.

47

48

49

50

51

52

53

54

55

56

57

58

59

60

61

62

63

64

65

66

67

68

Key-words: Crop-foraging; Activity-budgets; Deterrents; Behavioral responses; Anthropogenic disturbances.

Résumé

L'expansion d'espaces partagés entre humains et animaux sauvages, due notamment à l'empiètement des zones agricoles sur les habitats naturels, entraîne une augmentation des interactions entre humains et primates non-humains (ci-après « primates »). Nous explorons comment des magots se nourrissant dans des cultures adaptent leurs comportements face aux perturbations anthropiques. Nous identifions les moyens de dissuasion utilisés par les agriculteurs et leur efficacité. Nous avons observé trois groupes de magots se nourrissant dans des cultures à Aïn Leuh au Maroc en 2021-2022. Nous avons testé l'influence du type d'habitat (forêt, vergers et champs) sur leurs budgets-temps à partir de 7185 observations scans. Nous avons testé l'influence du moment de la journée, du mois et de la classe d'âge-sexe (femelle adulte, mâle adulte, immature) sur la présence des magots dans les cultures. Nous avons aussi analysé les réponses des magots aux rencontres avec des humains et des chiens. Les magots passaient plus de temps en alimentation et moins de temps en repos et interactions sociales dans les zones cultivées que dans les zones forestières. Ils utilisaient les cultures lors de périodes de forte activité humaine. Les champs, contrairement aux vergers, étaient majoritairement utilisés par les femelles adultes. Les magots ont subi chaque mois 0,34 à 0,67 perturbations anthropiques par heure, avec de forts taux d'agression par les humains et les chiens. Les mesures de dissuasion préventives, telles que l'utilisation de frondes contre les magots avant qu'ils entrent dans les cultures, se montraient plus efficaces que les confrontations à l'intérieur des cultures. Bien que les frondes soient efficaces pour protéger les cultures des magots, elles représentent des risques pour les magots. Cette étude met en évidence la forte tendance des magots à prendre des risques et la nécessité de développer des stratégies de dissuasion plus sûres et plus pérennes pour mitiger les conflits et permettre une cohabitation durable entre humains et magots.

The publisher did not copy edit the abstract translation.

75

Introduction

With the rapid expansion of human populations and anthropogenic areas encroaching on wildlife habitat, contact zones and subsequent interactions between humans and wildlife are increasing (Anand & Radhakrishna, 2017; Bloomfield et al., 2020; Nyhus, 2016). The conversion of natural habitats into agricultural lands leads to a loss of natural resources for wildlife, but it also brings new resources to species which are able to exploit them (Fehlmann et al., 2021). However, because the use of agricultural resources by animals negatively impacts human livelihoods, it can lead to human-wildlife conflicts which can represent a real threat to the long-term survival of species (Strum, 2010; Woodroffe et al., 2005).

Non-human primates (hereafter "primates"), especially macaques, baboons and vervets, with their high dietary and behavioral flexibility, are particularly successful at exploiting agricultural food resources, and are commonly considered as agricultural pests (Hill, 2017; McLennan et al., 2017). Farmers employ various methods to deter primates from foraging on crops. The most commonly used deterrents include barriers and fences, crop-guarding techniques, alarm systems, and chasing (Findlay & Hill, 2020; Hill & Wallace, 2012; Strum, 2010). Some of these methods can be violent, for instance chasing primates with packs of dogs or with weapons, and can result in lethal injuries (Strum, 2010). Crop-foraging primates exhibit a range of strategies to avoid such interactions. These strategies may involve shifting their activity periods to visit crops at times of low human activity (chimpanzees, *Pan troglodytes*: Krief et al., 2014) and minimizing risks of detection by reducing resting and social time in cultivated areas (chimpanzees: Bryson-Morrison et al., 2017; geladas, *Theropithecus gelada*: Caselli et al., 2021). In several species, adult or subadult males are more likely to forage in crops

than other age and sex classes, as they appear to be more willing to engage in risky activities (chimpanzees: Hockings et al., 2007; Buton macaques, *Macaca ochreata brunnescens*: Priston, 2005; vervets, *Chlorocebus aethiops pygerthus*: Saj et al., 1999; olive baboons, *Papio anubis*: Strum, 1994).

Given the projected increase in human-primate conflicts, it is imperative to identify effective solutions for managing these conflicts (Campbell-Smith et al., 2010; Marchal & Hill, 2009). Achieving this goal first requires understanding the behavior of crop-foraging primates, which may be both species-specific and location-specific and thus requires case-by-case analyses (Hill, 2017). By gaining insights into crop-foraging primates' behavioral patterns, one can develop targeted and informed strategies to mitigate these conflicts successfully (Hill, 2017).

The Endangered Barbary macaque (*Macaca sylvanus*; Wallis et al., 2020) inhabits temperate mountainous forests in Morocco and Algeria. The Middle-Atlas Mountains of Morocco host about 75% of the global Barbary macaque population (Fa, 1984; Taub, 1977) and are under increasing anthropogenic pressure, with intense livestock grazing and progressive conversion of forest-adjacent lands into agricultural lands (Kouba et al., 2018). With their high behavioral and dietary flexibility, Barbary macaques have colonized anthropogenic habitats such as peri-urban and agricultural areas where they are able to forage on human food resources (Maibeche et al., 2015). While macaques are particularly efficient crop-foragers due to their behavioral flexibility, aptitude for social learning and semiterrestrial locomotion (Hill, 2017), the specific behaviors exhibited by crop-foraging Barbary macaques have not yet been studied.

In this study, we examined the behavioral adaptations of Barbary macaque groups to anthropogenic disturbances at the interface between an evergreen cedar-oak forest and agricultural areas in the Middle-Atlas in Morocco. We also quantified their agonistic and non-agonistic interactions with local people. Because crop-foraging primates considered as agricultural pests, like macaques, are typically the targets of (Hill, 2017; Strum, 2010), we assumed that humans display human aggression aggressive behaviors towards crop-foraging Barbary macaques, and we hypothesized that the macaques use strategies to mitigate the resulting risk. Specifically, we predicted that they minimize the risks of encounters with humans by minimizing the time spent in the riskiest areas (i.e. cultivated areas), which should be devoted mainly to cropforaging, while resting and socializing are preferentially performed in safer areas (i.e. forests). To test this prediction, we examined how the groups' activity-budgets vary between cultivated and forested areas. Because two different types of agrosystems are present at the study site (fruit orchards and cereal field), we also examined activitybudget variations between those habitats. We also predicted that the macaques will predominantly visit risky areas when human activity is low and that adult males will spend more time in cultivated areas than adult females and immatures. Finally, we identified the strategies used by the local human population to deter macaques from crop-foraging, and assessed which, if any, are effective. To that end, we quantified human behaviors during encounters with the macaques and the macaques' responses to those different types of behaviors, especially regarding their movements away or towards the cultivated areas.

146

147

124

125

126

127

128

129

130

131

132

133

134

135

136

137

138

139

140

141

142

143

144

145

Methods

Site and subjects

148

149

150

151

152

153

154

155

156

157

158

159

160

161

162

163

164

165

166

167

168

169

170

We conducted the study in the Middle-Atlas Mountains in the Ifrane Province of Morocco, at the interface of an evergreen cedar-oak forest (Quercus rotundifolia and Cedrus atlantica) and agricultural lands (Figure 1) near the rural village of Aïn Leuh (5° 20'W, 33° 18'N; 1400-1700 m altitude; mean annual temperatures: minimum 9.5, maximum 21.1°C; mean annual rainfall: 830 mm). The evergreen cedar-oak forest encompassed about 80% of mature forest and 20% of pure oak coppices < 5 m high (Sogreah-Ttoba, 2004). Over the past decade, the area has undergone agricultural development, with the conversion of open areas traditionally used as extensive pastures into crops. The study site encompassed 14.2 ha of cherry and walnut orchards, and one 0.2 ha cereal field where wheat was grown (Figure 1). Humans were present daily in the study area, both in agricultural and forested zones. Humans in agricultural areas were mainly agricultural workers, mostly present from 9am to 6pm. Humans in the forest were mainly shepherds leading sheep and goats to graze. We studied three groups of macaques during three observation seasons, in the fall (October-November) of 2021, and in the spring (May-June) and summer (July-August) of 2022. We followed the primary focal group (Depog) during all three seasons. This group consisted of 28 individuals in 2021. Three adult females and two immatures disappeared and three infants were born, resulting in a total of 26 individuals in 2022. We could identify all members of Depog group individually. We followed Houpette group (37 individuals) only in the fall of 2021, as we could not locate it in the following spring. We followed Felix group (about 35 individuals) only in 2022. We could not identify all members of Houpette and Felix groups individually.

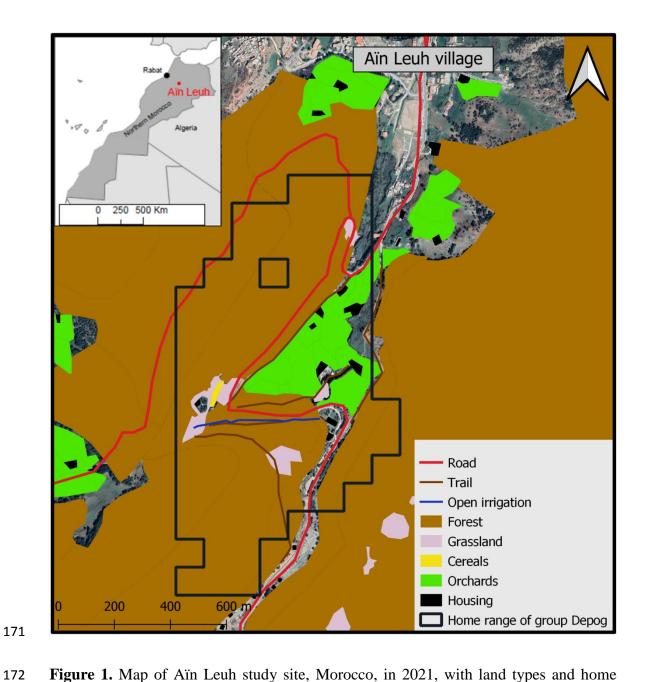


Figure 1. Map of Aïn Leuh study site, Morocco, in 2021, with land types and home range of the focal Barbary macaque group, Depog. We estimated home range size using the kernel density estimation method (Supporting Information and Neves et al., 2023a).

Data collection

Every 15 minutes, we used instantaneous scan sampling (Altmann, 1974) to record the activity of five individuals, excluding infants <1-year-old. We chose the first individual haphazardly among all individuals in sight, then observed the others from right to left from the first individual. We divided activities into five mutually exclusive categories: foraging (*i.e.* searching for food items, including turning over stones, digging into the ground, searching beneath litter, hunting insects, and cleaning plant items), feeding (*i.e.* actually eating food items), moving (*i.e.* any type of locomotion that was not associated with another activity), resting (*i.e.* all inactive postures not associated with another activity), and socializing (*i.e.* all inter-individual affiliative or agonistic interactions). We recorded 6007 scans for Depog group in 705 hours of observation, 732 scans for Houpette group in 94 hours of observation, and 446 scans for Felix group in 88 hours of observation.

177

178

179

180

181

182

183

184

185

186

187

188

189

190

191

192

193

194

195

196

197

198

199

We recorded all occurrences when Barbary macaques experienced anthropogenic disturbances, which we define as encounters with humans and domestic animals, including dogs and livestock (referred to as 'disturbers'). For each encounter, we recorded the behavior of the disturber (Table 1), its distance to the closest macaques, and the duration of the encounter. We also recorded the reaction of the macaques (Table 1), the distance they fled if they fled, and the time it took them to resume their previous activity or engage in a new activity that was not vigilance, fleeing, or interacting with the disturber. During observation sessions, we recorded the location of the groups every 30 minutes using a GPS Trimble TERMINAL JUNO 5B, with an uncertainty of about 5m, as estimated by the manufacturer. Additionally, we recorded the macaques' location at the time of each anthropogenic encounter and again one hour later.

Table 1. Ethogram for humans, dogs and livestock ('disturbers') and Barbary macaques during encounters in Aïn Leuh, Morocco, in 2021-2022.

Human, dog and livestock	
Neutral	Passing by without interacting with the macaques
Human	
Projectile	Throwing projectiles with slingshots or by hand
Noise	Directing loud noises at the macaques (shouting, hitting objects)
Non-agonistic interaction	Approaching the macaques to take pictures, calling them or trying to feed them
Dog	
Barking	Barking at the macaques
Chasing	Running after the macaques
Macaque	
Defense	Holding its ground and facing the disturber, or chasing the disturber
Fleeing	Moving away on the ground, or climbing up (or higher up) in trees
Alarm call	Specific call signaling potential danger
No visible reaction	No visible change in activity

Data analysis

Activity patterns

We estimated the daily activity-budgets of each group from the scans. The activity-budgets of Barbary macaques differ between age and sex classes (Ménard & Vallet, 1997). To account for those differences, we calculated mean daily activity-budgets for each group as the weighted mean of three age-sex classes, based on group compositions observed at several other study sites (Ménard, 2002), which are ¼ adult females (>4 years-old), ¼ adult males (>5 years-old), and ½ immatures (excluding infants <1 year-old). We present activity-budgets as a percentage of daylight time (*i.e.* between sunrise and sunset) spent in each activity. Daylight time varies between 10 and 14 hours depending on the season. We tested the effects of habitat (forest, orchard or cereal field) and group ID (Depog, Houpette and Felix) on the groups' activity-budgets

using generalized linear mixed models (GLMM, Baayen et al., 2008). "Forested areas" encompass high forests and oak coppices and a few grassland formations. Because the response variables are continuous percentages, we used a beta error structure with logit link function (Salinas Ruíz et al., 2023). We ran five models, one for each activity (*i.e.* foraging, feeding, moving, resting and socializing). In each model, we included the month and observation day as random effects. When a model showed a significant effect, we ran post-hoc Tukey's tests to determine between which habitats the activity-budgets differed. We performed all analyses using the R software (R Core Team, 2020). We built the GLMMs using the "glmmTMB" R package (Brooks et al., 2017) and performed Tukey's tests using the "lsmeans" R package (Lenth, 2016). We ran residual diagnostics for all GLMMs using the "DHARMa" R package (Hartig, 2021) to ensure that all model assumptions were met.

Use of cultivated areas

To assess differences in the presence of the different age-sex classes in cultivated areas, we calculated the proportion of scans made each day for each of three age-sex classes (adult females, adult males and immatures) in the three habitats (forest, orchard and cereal field). We used those proportions as a proxy for relative presence of the three age-sex classes in the cultivated areas. We used binomial GLMMs (one for each age-sex class) to test the effect of habitat and group ID on the proportion of scans. We added the month and observation day as random effects to the models. When a model showed a significant effect, we ran post-hoc Tukey's tests to determine between which habitats the relative presence of an age-sex class differed. To determine whether

the macaques visited cultivated areas more frequently at specific times of day, we divided the day into five periods from sunrise to sunset: 6am-9am; 9am-12pm; 12pm-3pm; 3pm-6pm; and 6pm-9pm. Using binomial GLMMs, we assessed the effects of the period of the day, the month and group ID on the macaques' presence in cultivated areas. Again, we added the observation day as a random effect. We then ran post-hoc Tukey's tests to determine between which periods of the day and between which months the percentage of time spent by macaques in cultivated areas differed.

Human-macaque interactions

For each month, we calculated hourly rates of anthropogenic encounters as the number of encounters between macaques and humans or domestic animals divided by the number of hours of observation. Observation sessions lasted a mean of 9 hours (min: 1h, max: 14h). We defined encounters as any interaction with a human or domestic animal, regardless of whether it was aggressive or not. We defined aggressive encounters as those including physical aggression such as chasing or throwing projectiles, or non-physical aggression such as shouting/barking or directing loud noises at the macaques. We included instances where humans or domestic animals passed close enough to be visible by the macaques, but the macaques did not exhibit a visible reaction to their presence. We assumed that when humans or domestic animals were visible to the researchers (positioned within 30 m of the macaques), they were also visible to the macaques, and vice versa.

To investigate the effectiveness of the various strategies implemented by the local human population to keep the macaques out of the cultivated areas, we used a co-

inertia analysis (COA). COA identifies relationships between two sets of variables, based on separate standard multivariate analyses on each of the datasets, which are then connected (Dolédec & Chessel, 1994). In this case, one of the two datasets contained data on the nature of the anthropogenic encounters, and the other contained data on the macaques' reactions. Both tables share the same rows, each representing one encounter event (N = 485), and gather binary variables with values being either "yes" or "no". The first table contains three variables regarding the identity of the disturber (either human, dog, or human accompanied by dog) and six regarding the type of behavior towards the macaques: neutral, projectile, noise, non-agonistic interaction, barking, or chasing (Table 1). The second dataset contains four variables regarding the macaques' reactions to the encounters: defense, fleeing, alarm call or no visible reaction (Table 1). The standard analyses made on each dataset were multiple correspondence analyses (MCA) which detect underlying structures in a dataset containing categorical variables, bringing out a principal axis which is the vector direction maximizing the inertia in each dataset (Dolédec & Chessel, 1994). COA then identifies dimensions in both MCAs which are maximally correlated with each other. It thus identifies similar associations present in both datasets which explain their relationships. We assessed whether there was a significant correlation between the tables using Monte Carlo random permutation tests with 1000 permutations. We assessed the correlation between each variable and each co-inertia axis graphically via the angle between the axis and the arrow from the origin of the COA factorial plan to the variable: an acute angle indicates a positive correlation, an obtuse angle a negative correlation, and a 90° angle indicates no correlation. Variables which display the same type of correlation with the axes are considered as associated. The normed scores of the statistical individuals (i.e. the encounter events)

261

262

263

264

265

266

267

268

269

270

271

272

273

274

275

276

277

278

279

280

281

282

283

provide insight into how the individuals relate to the variables in each dataset. Individuals with higher scores on a particular axis are more influenced by the variables associated with that axis. We tested whether those scores explained variation in three additional variables: the distances fled by the macaques (in meters), the proportion of time they spent in cultivated areas that day, and the time before resuming a normal activity (in seconds). To do this, we regressed, on each axis of the COA, the normed scores of the statistical individuals with the three variables using linear regression. We performed the COA analysis using the "ade4" R package (Thioulouse et al., 2018).

To evaluate the impact of aggression by humans or dogs on the presence of macaques in cultivated areas, we estimated the distance of the groups from the cultivated areas at the time of each aggression by humans or dogs, and one hour later, using GPS locations of the groups. We considered that a group had moved closer to the cultivated areas if its distance to these areas had decreased by at least 20 m one hour later. Conversely, we considered a group as having moved away if its distance from the cultivated areas had increased by more than 20 m. This minimum distance of 20 m accounts for the uncertainty in GPS accuracy. We tested whether the location of the aggression (in cultivated or forested areas) influenced the closeness of the groups to the cultivated areas in the next hour using a Chi-square test with Monte Carlo simulation.

Ethical statement

Our research complied with Moroccan laws, followed the IPS Code of Best Practices for Field Primatology, and was conducted in close partnership with Moroccan Forestry authorities, under DLCDPN permits n°385 and 1367. All data collection was non-invasive. The authors declare no conflict of interest.

Data availability statement

The datasets generated and analyzed during the current study are available in an online

OSF repository accessible at https://osf.io/v2j7c/.

Results

Activity patterns

Activity-budgets varied between habitats with macaques spending two to three times more time feeding in cultivated areas than in forested areas (Figure 2, Table 2). The macaques moved less when they were in the field than in the orchards or the forest (Figure 2, Table 2). Resting time was highest in the forest and was twice as high in the orchards compared to the field (Figure 2, Table 2). Socializing time was higher in the forest than in both types of cultivated areas (Figure 2, Table 2). Group ID had no effect on time spent on any activity (Table 2).

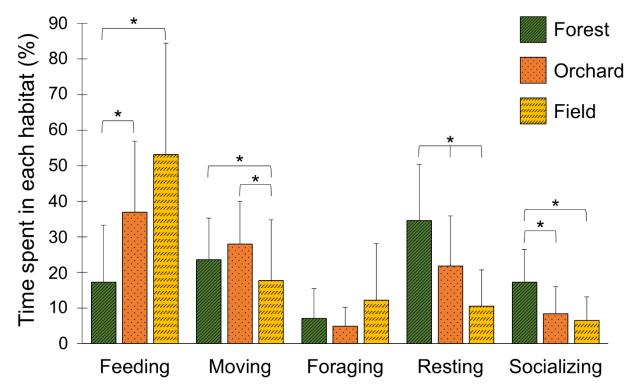


Figure 2. Mean and standard deviation time spent in different activities in different habitats by Barbary macaques in Aïn Leuh, Morocco, in the fall of 2021 and spring-summer of 2022. Asterisks indicate significant differences based on post-hoc Tukey tests following generalized linear mixed models (Table 2).

Table 2. Results of generalized linear mixed models comparing the time spent in different activities in different habitats by Barbary macaques in Aïn Leuh, Morocco, in the fall of 2021 and spring-summer of 2022, and effect of group ID on each activity. Numbers in bold indicate significant p-values.

Activity	Likelihood ratio chi², df = 2	p	Time (%) in each habita		abitat
	ciir-, ui = 2		Forest	Orchard	Field
Feeding	60.89	<0.001	17.3	36.9	53.1
		0.12			

Group ID	4.20				
Moving	29.69	<0.001	23.6	28	17.7
Group ID	0.34	0.84			
Foraging	3.51	0.17	7.1	4.9	12.2
Group ID	0.32	0.85			
Resting	72.92	<0.001	34.6	21.8	10.5
Group ID	4.14	0.13			
Socializing	90.85	< 0.001	17.3	8.4	6.5
Group ID	0.37	0.83			

Use of cultivated areas

The macaques visited cultivated areas on 89 of 98 observation days (91%). They spent 35.9% of observation time (N = 887 hours) in cultivated areas, with 279.9 hours in the orchards and 38.9 hours in the cereal field. The mean duration of visits was $128 \pm SD$ 151 minutes in orchards, and $68 \pm SD$ 44 minutes in the cereal field, with high variability across visits and months. Minimum mean visit durations were $28 \pm SD$ 22 minutes (June) in orchards, and 9 minutes in the field (May, only one visit). Maximum mean durations were $321 \pm SD$ 208 minutes in orchards (August) and $102 \pm SD$ 73 minutes in the field (November). The relative presence of adult males and immatures was similar in the three habitats (Figure 3, Table 3). Adult females represented a greater proportion of the group in the cereal field than the forest (Figure 3, Table 3). Group ID had no effect on the relative presence of either age-sex class in the three habitats (Table 3).

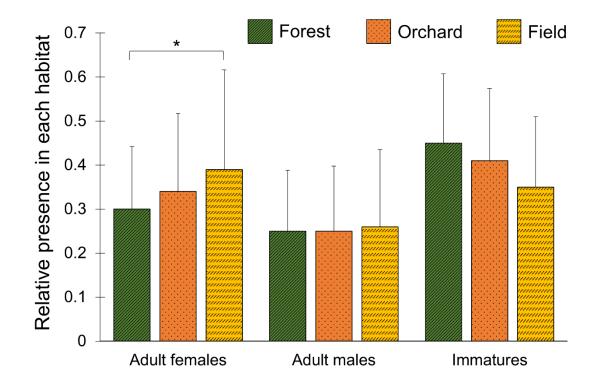


Figure 3. Mean (and standard deviation) for the relative presence of three Barbary macaque age-sex classes in each habitat in Aïn Leuh, Morocco, in the fall of 2021 and spring-summer of 2022. Asterisks indicate significant differences based on post-hoc Tukey tests following generalized linear mixed models (Table 3).

Table 3. Results of generalized linear mixed models comparing the relative presence of three Barbary macaque age-sex classes in three habitats in Aïn Leuh, Morocco, in the fall of 2021 and spring-summer of 2022, and effect of group ID. Numbers in bold show significant p-values.

Age-sex class	Likelihood ratio	p	Relative	presence in each habitat		
	chi^2 , $df = 2$					
			Forest	Orchard	Field	
Adult females	7.07	0.03	0.30	0.34	0.39	

Group ID	2.08	0.35				
Adult males	2.87	0.24	0.25	0.25	0.26	
Group ID	0.40	0.82				
Immatures	1.51	0.47	0.45	0.41	0.35	
Group ID	0.14	0.93				

The period of the day and the month both had significant effects on the presence of macaques in cultivated areas (period of the day: GLMM, $Chi^2 = 147.95$, df = 4, p < 0.001; month: GLMM, $Chi^2 = 81.2$, df = 5, p < 0.001). Group ID had no effect on macaque presence in cultivated areas between periods of the day (GLMM, $Chi^2 = 0.03$, df = 2, p = 0.98) or between months (GLMM, $Chi^2 = 1.05$, df = 2, p = 0.59). The macaques spent little time inside the cultivated areas before 9am (Figure 4a), less than in any other period (post-hoc Tukey tests p < 0.001, Table S1). The percentage of time spent in cultivated areas then increased until it reached 50-60% between 12pm and 6pm (Figure 4a), higher than in any other period (post-hoc Tukey tests p < 0.001, Table S1). The macaques moved from the cultivated areas to their sleeping sites in the forest quite late in the day, as they still spent 25% of the time inside cultivated areas between 6pm and 9pm. They spent most of the daytime in cultivated areas in July, August and November (≥ 5 hours per day, *i.e.* $\geq 50\%$ of their time, Figure 4b). They spent significantly less time in cultivated areas in May, June and October (< 3 hours per day, *i.e.* < 25% of their time, Figure 4b, post-hoc Tukey tests $p \leq 0.01$, Table S2).

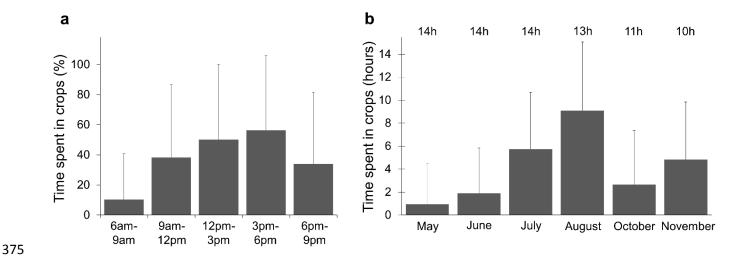


Figure 4. a) Mean percentage (and standard deviations) of daytime that Barbary macaques spent in cultivated areas for each period of the day in Aïn Leuh, Morocco, in the fall of 2021 and spring-summer of 2022; b) Mean daily time spent by the macaques in cultivated areas each month. Mean day length (in hours) for each month in shown above each bar.

Human-macaque interactions

Mean hourly rates of anthropogenic encounters varied between 0.34/h in November and 0.67/h in July (Figure 5). The encounters were with four types of disturbers: humans and dogs, who often displayed aggression towards the macaques, livestock, who never displayed aggression towards the macaques, and passing vehicles (Figure 5). Patterns of human aggression towards the macaques varied over the six months of observation. Systematic guarding of cultivated areas occurred solely in May and early June, after which the guards were no longer present at the site. The guards employed various methods to deter macaques from crops, including throwing rocks

using slingshots, shouting, and creating loud noises by hitting the metal guardrails along the road that separated the orchards from the forest (Figure 1). In July, August, October and November, human aggression primarily came from people living or working near the orchards, throwing projectiles (rocks and sticks), shouting at the macaques, and encouraging domestic dogs to chase them. We never observed macaque aggression towards humans. We observed macaque aggression towards dogs only once, when two adult males lunged towards a dog after it had chased a juvenile.

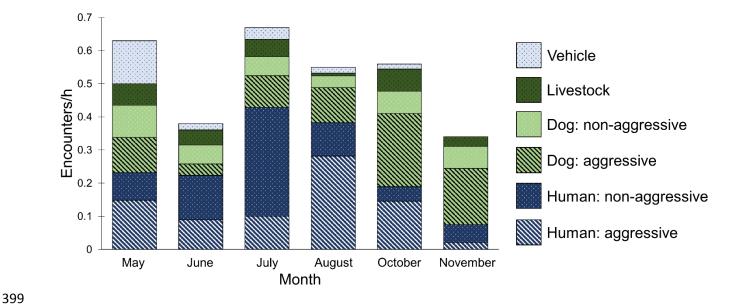


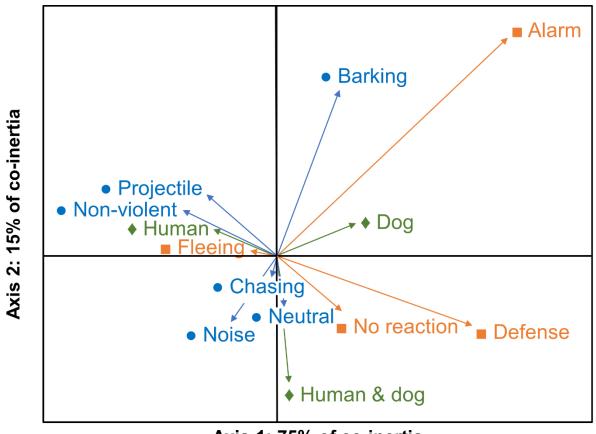
Figure 5. Mean monthly rates of encounters between Barbary macaques and humans, dogs, livestock and vehicles each month, and behaviors of humans and dogs in Aïn Leuh, Morocco, in the fall of 2021 and spring-summer of 2022.

We retained the first two axes of the COA between anthropogenic encounters and macaques' reactions (Figure 6). The first axis accounted for 75% of the total covariance between the two tables, while the second axis accounted for 15%. The

correlation between the two tables was highly significant (Monte Carlo simulation, p = 0.001). The first axis opposes the encounters with dogs alone on the positive part, and with humans alone on the negative part (Figure 6). Fleeing was associated with the first axis on the negative part, as well as projectiles and non-violent interactions, although projectiles contributed more to the axis than non-violent interactions. This means that humans alone induced fleeing reactions when displaying overtly aggressive behaviors such as throwing projectiles, but also, to a lesser extent, when displaying non-aggressive behaviors such as trying to feed the macaques. By contrast, dogs alone tended to induce alarm calls, defense postures, or no visible reactions from the macaques. The second axis characterizes macaque reactions to noises, opposing barking dogs on the positive part to human noises on the negative part. Human noises, associated with neutral encounters, induced little reaction from the macaques, while barking dogs were strongly associated with alarm calls.

The linear regressions on the normed scores of the encounter events showed that distances fled were significantly negatively correlated with human encounters on the first axis (Linear regression: $F_{1,205} = 43.69$, $R^2_{adj} = 0.17$, p < 0.001) but showed no significant correlation on the second axis ($F_{1,205} = 0.003$, $R^2_{adj} = -0.005$, p = 0.95). This means that individual macaques fled further when encountering humans than dogs (when fleeing humans, mean: 17 m, range: 1-60 m; when fleeing dogs, mean: 9 m, range: 2-30 m), but that fleeing distance was not correlated with the types of anthropogenic noise. Time spent in cultivated areas by macaques also increased on the negative part of the first axis ($F_{1,486} = 29.52$, $R^2_{adj} = 0.05$, p < 0.001), which confirms that when macaques spend more time in those areas, they receive more aggression from humans. Time spent by macaques in cultivated areas was not significantly correlated

with the second axis ($F_{1,486} = 0.05$, $R^2_{adj} = -0.002$, p = 0.82) which means that time spent in cultivated areas was not significantly correlated with barking dogs or human noises. Time before resuming a normal activity after a disturbance (mean: 102 seconds, range: 5-3240 seconds) was not significantly correlated with any of the COA axes (Axis 1: $F_{1,96} = 2.38$, $R^2_{adj} = 0.01$, p = 0.13; Axis 2: $F_{1,96} = 0.17$, $R^2_{adj} = 0.009$, p = 0.68), meaning that the type of anthropogenic disturbance did not influence the duration of macaque responses.



Axis 1: 75% of co-inertia

Figure 6. Graphical representation of a co-inertia analysis for Barbary macaque responses to anthropogenic disturbances in Aïn Leuh, Morocco, in the fall of 2021 and spring-summer of 2022. In green (♦) are the types of disturbers: Human: humans only;

Dog: dogs only; Human & dog: humans and dogs together. In blue (●) are the disturbers' behaviors: Projectile: humans throwing projectiles; Noise: humans directing loud noises at macaques; Non-violent: humans interacting non-agonistically with the macaques; Chasing: dogs chasing macaques; Barking: dogs barking at macaques; Neutral: humans and/or dogs passing by. In orange (■) are the macaques' reactions.

The macaques' distance to the cultivated areas one hour after receiving aggression from humans and/or dogs depended on their location at the time of the aggression (Chi-square test with Monte Carlo simulation: N=117, χ^2 = 32.95, p < 0.001). When the macaques were in cultivated areas at the time of aggression, they were more likely to have remained in those areas one hour later than to have moved away from them (Figure 7). By contrast, when they were in forested areas at the time of aggression, they were more likely to have moved farther away from cultivated areas one hour later (mean: 97 m, range: 29-325 m) than to have moved closer. Human aggression towards macaques in forested rather than cultivated areas occurred mainly in May, when guards were monitoring the crops (percentage of human aggression in forested areas: 100% in May; 50% in June; 23% in July, 8% in August; 37% in October; 50% in November).

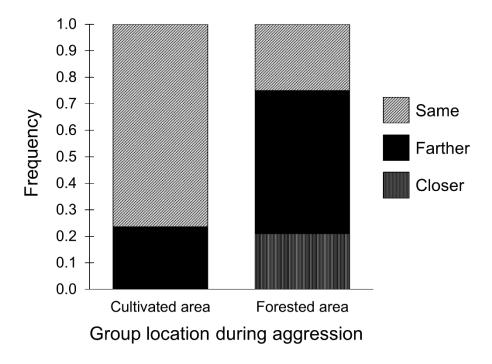


Figure 7. Frequency with which Barbary macaques were closer, farther, or at the same distance from cultivated areas one hour after aggression compared to the time of the aggression in Aïn Leuh, Morocco, in the fall of 2021 and spring-summer of 2022.

Discussion

Barbary macaques living at the edge of an agricultural landscape in Aïn Leuh, Morocco, spent a large portion of their time in cultivated areas, particularly orchards. They frequently encountered anthropogenic disturbers and received aggression from both humans and dogs. They showed different activity patterns in the cultivated areas compared to the forest. Contrary to our predictions, they did not avoid cultivated areas when humans were present, and males did not use those risky areas more than females or immatures. The macaques seemed more afraid of humans than dogs, as shown by

their greater fleeing responses. However, they generally did not leave the cultivated areas when attacked by either humans or dogs, but they did tend to move back into the forest when attacked before they entered the cultivated areas.

Macaque behavior in cultivated areas

Barbary macaques in Aïn Leuh used cultivated areas extensively, where they did not allocate as much time to resting and socializing as in the forest. This suggests that the macaques perceive cultivated areas as more dangerous than the forest, as minimizing the time devoted to activities which do not need to be performed in risky areas could be a strategy to reduce the risk of detection by humans. However, when in the orchards, they did spend a significant portion of their time resting (21.8%), which indicates that those areas are not used exclusively as foraging and feeding grounds. Macaques spent half as much time resting in the cereal field as they did in the orchards, which is unsurprising considering that Barbary macaques usually rest in trees, which were absent in the field.

Macaques used cultivated areas frequently and for long periods, especially orchards. While few studies have quantified the use of orchards by primates, our results are similar to those for robust capuchin monkeys (*Sapajus robustus*) in Brazil, which also spent a large proportion of their time in orchards in some months (Martins et al., 2022). In Malaysia, Southern pig-tailed macaques (*Macaca nemestrina*) visited oil palm plantations daily, with visits lasting 3 hours on average (Holzner et al., 2021). By contrast, primates typically only spend a short time in crop fields, for example under 3 minutes for chacma baboons (*Papio hamadryas ursinus*) in graminoid fields in

Zimbabwe (Schweitzer et al., 2017), and on average 14 minutes for rhesus macaques (Macaca mulatta) in graminoid and vegetable fields in India (Anand & Radhakrishna, 2022). These patterns of crop field use are quite different from those observed in Aïn Leuh, where Barbary macaques' average use of the cereal field lasted over one hour. Moreover, olive baboons in Nigeria minimized the risk of human detection by transporting cultivated foods out of the crop fields and eating them in safe locations (Warren et al., 2010), while we rarely saw macaques in Ain Leuh transporting food from cultivated to forested areas. In South Africa, the core home range of a cropforaging chacma baboon did not overlap with fields (Walton et al., 2021) whereas nearly 20% of the home range of Depog group in Aïn Leuh comprised cultivated areas (Figure 1; Neves et al., 2023a). Overall, those results suggest that Barbary macaques do not perceive cultivated areas as highly risky. In the cereal field, this finding could be explained by low levels of human retaliation and proximity to the forest edge. In the orchards, it could be explained by the fact that mature orchards resemble small forests, providing ample opportunities for macaques to hide from humans and dogs. However, these patterns of extensive crop-use can also be explained by the possibility that the benefits of crop-foraging outweigh the costs due to the scarcity of natural resources at our study site. While we did not quantify resource availability in Aïn Leuh, we observed clear signs of habitat degradation, particularly in the herbaceous layer which suffered from heavy grazing by sheep and goats. Overgrazing has dramatically increased in the Middle-Atlas over the last decades and is largely responsible for the high levels of land degradation in the region (Kouba et al., 2018).

496

497

498

499

500

501

502

503

504

505

506

507

508

509

510

511

512

513

514

515

516

517

518

519

The higher presence of females in the cereal field, relative to males and immatures, was contrary to our predictions. Typically, in primates, adult males, being

larger and stronger, tend to engage in riskier behaviors than other age-sex classes, which involves more crop visits (chimpanzees: Hockings et al., 2007; olive baboons: Strum, 1994), spending more time in crops (vervets: Saj et al., 1999), and leading the group into crops (Buton macaques: Priston, 2005). However, in chacma baboons, both males and females initiate crop-foraging events (Schweitzer et al., 2017). In Sumatran orangutans (*Pongo abelii*), females were more likely to forage in crops than males (Campbell-Smith et al., 2011). It has been suggested that when crop-foraging risks are high, males are more likely to forage on crops than females (Humle & Hill, 2016). However, when levels of retaliation by humans are low, females may forage on crops as frequently or even more than males due to their higher needs to meet reproductive demands (Humle & Hill, 2016). In Aïn Leuh, the cereal field was not as important to farmers as the orchards. The fruits in the orchards were primarily grown for commercial purposes, making them a crucial source of revenue. In contrast, cereals were not sold. After harvesting, they remained in the field to feed passing herds of livestock. Farmers were thus less inclined to chase away macaques from the field than from the orchards, which could have led female macaques to feel relatively safe in the field. Additionally, the cereal field was directly adjacent to the forest, unlike the orchards which were separated from the forest by the road. If disturbed when foraging in the field, macaques thus had the possibility to quickly seek refuge in the forest, which likely contributed to the relative perceived safety of that area.

520

521

522

523

524

525

526

527

528

529

530

531

532

533

534

535

536

537

538

539

540

541

542

543

Contrary to our predictions, the macaques did not avoid cultivated areas during times of human activity. Agricultural workers, who worked primarily in the orchards, were usually present between 9am and 6pm. We expected the macaques to visit crops primarily outside of these hours, either just after dawn or before dusk, as observed in

long-tailed macaques (*Macaca fascicularis umbrosus*; Mishra et al., 2020). This would seem particularly feasible considering that the primary sleeping site of the main focal group, Depog, was near the orchards (Neves et al., 2023a). This pattern of high reuse of the same sleeping site contrasts with those of groups living in sites with no access to human resources, which usually avoid using the same sleeping site on consecutive nights to balance the costs and benefits of predation risk and proximity to food (Albert et al., 2011; Neves et al., 2023a). It is however commonly observed in primate groups which regularly use human resources (Almann & Muruthi, 1988; Neves et al., 2023a; Strum, 2010) and suggests that macaques in Aïn Leuh might choose to minimize security while maximizing energetic gains (Neves et al., 2023a).

Macaque responses to anthropogenic encounters

Rates of anthropogenic encounters and aggression towards macaques were high in Aïn Leuh, and the macaques' reactions provided interesting information on their perceptions of risks. Throwing projectiles was effective to induce fleeing reactions, but the macaques also tended to flee when approached by humans who tried to feed them or take pictures. Interestingly, the macaques in Aïn Leuh never accepted food when we observed humans offering it to them, indicating that they do not perceive humans as a potential source of food but rather perceive them as inherently dangerous, even in the absence of overt aggression. Dogs induced fewer fleeing reactions from the macaques, likely because they were unable to reach the macaques when they were in trees. Despite their fear of humans, the macaques fled short distances when receiving aggression from humans and the aggression was not sufficient to drive them out of cultivated areas.

While in orchards, the macaques usually moved from tree to tree to avoid humans but did not leave the fruit trees. This suggests that chasing macaques away from the orchards once they have already settled in them is nearly impossible with the tactics currently used by farmers. However, pushing them away towards the forest before they enter seems effective. This tactic was used almost exclusively by guards who were hired to monitor crops in May and early June, before cherry harvesting. For financial reasons, those guards were employed only during this period of cherry maturation, considered by farmers as the most critical. The macaques spent the least time in cultivated areas during this period, which reinforces the conclusion that the guards' strategy is effective. This strategy consisted of monitoring the forest edges close to the cultivated areas and pushing macaques back to the forest when they approached. These findings align with studies that have shown the effectiveness of systematic crop-guarding against cropforaging primates in other areas (Hill & Wallace, 2012; Koirala et al., 2021; Mekonnen et al., 2020). However, during the six months of observation in Aïn Leuh, we only observed continuous crop-guarding by employed guards for one month, while in the remaining five months, farmers sporadically attempted to chase monkeys away from small areas surrounding their houses. The high use of cultivated areas by Barbary macaques in the absence of guards supports the conclusion that guarding by farmers who are distracted by other tasks is not as successful as continuous monitoring by employed guards (Hill & Wallace, 2012). Although the financial implications must be considered, crop-guarding appears to be a suitable approach for Barbary macaques.

567

568

569

570

571

572

573

574

575

576

577

578

579

580

581

582

583

584

585

586

587

588

589

590

It is crucial to consider the potential negative impacts of violent methods used by guards. The use of slingshots to throw rocks at the macaques can result in serious injuries if the macaques are hit. Living in such a conflicted and stressful environment can have significant implications for the demography of macaque groups. In the case of Depog group, many individuals disappeared during our study, particularly adult females, resulting in a mortality of 37%, in contrast to the <3% mortality observed in forest sites with low human pressure (Neves et al., 2023b). We therefore recommend throwing projectiles near the macaques, not directly at them to ensure safety while maintaining levels of intimidation. Crop-foraging deterrence should be viewed through the lens of optimal foraging theory, *i.e.* as a balance of costs and benefits (Hill, 2017). To be effective, deterrence must increase the costs or decrease the benefits of crop-foraging compared to natural foraging (Strum, 2010). When Endangered and protected species such as Barbary macaques are concerned, increasing the costs can only go so far without threatening the survival of individuals and populations. Therefore, efforts should also be put towards increasing the benefits of natural foraging, which requires changing current strategies of Barbary macaque habitat management, namely decreasing grazing and logging pressure and favoring more productive natural habitats.

Conclusion

There is an urgent need to develop safe and effective methods to deter Barbary macaques from crop-foraging while maintaining close collaboration with local farmer associations and official institutions. Prioritizing the conservation of this Endangered species while addressing the concerns of local farmers is crucial and requires effective crop-foraging deterrents which do not jeopardize the macaques' survival. We showed that despite frequent aggressive encounters with humans and dogs, Barbary macaques do not avoid the riskiest habitats and are able to use crops extensively. Trying to chase

them away after they have settled inside the orchards is unlikely to succeed, while monitoring the crops' edges and pushing them away before they enter is much more effective. Those insights into Barbary macaque behavioral responses to conflicts with humans and crop-foraging deterrence are important for the development of effective crop-protection methods and ultimately for human-Barbary macaque coexistence. Future research will include interdisciplinary analyses involving both ecological and socio-economical models which are expected to result in a range of potential deterrents to be tested on Barbary macaques in Aïn Leuh. In the broader global context of increasing land-use change and human-wildlife conflicts, research of this nature holds significant importance.

Supporting Information

Supporting Information is available online.

Acknowledgments

Financial support for this study came from the NGO AAP (Animal Advocacy and Protection, Morocco and Netherlands), the French ANR project COHUMAG ANR-22-CE03-0008-01, the CNRS (Centre National de la Recherche Scientifique, France). Our study was conducted in close partnership with the "Agence Nationale des Eaux et Forêts" and the Director of the Ifrane National Park, Morocco. We thank L. Oukannou who helped us in the choice of the study site in Morocco, the team of the Ifrane National Park who assisted us in the field, and the local farmers who let us work on their lands. We are very grateful to Ellen Merz, Gilbert de Turkheim and Guillaume de Turkheim (La montagne des singes, France) who kindly hosted N. Ménard and E.

- Neves and provided valuable assistance in identifying the age and sex of Barbary
- 637 macaques. We thank the Associate Editor Addisu Mekonnen, the Editor-in-chief Joanna
- 638 Setchell, as well as two anonymous reviewers, for their suggestions which greatly
- improved this manuscript. This is a scientific production of UMR CNRS 6553/OSUR,
- 640 University of Rennes.

646

CRediT authorship contribution statement

- EN, NM and PLG conceived and designed the study, developed the methodology and
- wrote the manuscript. EN, NM and CD collected the data. EN analyzed the data. SIC,
- NM, PLG and EN acquired funding. SIC an ZA administered the project and provided
- essential resources. All authors read and approved the final manuscript.

References

- Albert, A., Savini, T., & Huynen, M.- C. (2011). Sleeping site selection and presleep
- behavior in wild pigtailed macaques. American Journal of Primatology, 73(12), 1222–
- 649 1230. https://doi.org/10.1002/ajp.20993
- 650 Altmann, J. (1974). Observational study of behavior: Sampling methods. *Behaviour*,
- 651 49(3–4), 227–266. https://doi.org/10.1163/156853974X00534
- Altmann, J., & Muruthi, P. (1988). Differences in daily life between semiprovisioned
- and wild-feeding baboons. American Journal of Primatology, 15(3), 213–221.
- 654 https://doi.org/10.1002/ajp.1350150304
- Anand, S., & Radhakrishna, S. (2017). Investigating trends in human-wildlife conflict:
- 656 Is conflict escalation real or imagined? Journal of Asia-Pacific Biodiversity, 10(2), 154–
- 657 161. https://doi.org/10.1016/j.japb.2017.02.003

- Anand, S., & Radhakrishna, S. (2022). Collective movement decision-making in
- 659 primates in crop-raiding contexts. Behavioural Processes, 196, 104604.
- 660 https://doi.org/10.1016/j.beproc.2022.104604
- Baayen, R. H., Davidson, D. J., & Bates, D. M. (2008). Mixed-effects modeling with
- crossed random effects for subjects and items. Journal of Memory and Language, 59(4),
- 663 390–412. https://doi.org/10.1016/j.jml.2007.12.005
- Bloomfield, L. S. P., McIntosh, T. L., & Lambin, E. F. (2020). Habitat fragmentation,
- livelihood behaviors, and contact between people and nonhuman primates in Africa.
- 666 *Landscape Ecology*, 35(4), 985–1000. https://doi.org/10.1007/s10980-020-00995-w
- Brooks, M. E., Kristensen, K., van Benthem, K. J., Magnusson, A., Berg, C. W.,
- Nielsen, A., Skaug, H. J., Machler, M., & Bolker, B. M. (2017). GlmmTMB balances
- speed and flexibility among packages for Zero-inflated Generalized Linear Mixed
- 670 Modeling. *R Journal*, 9(2), 378–400. https://doi.org/10.32614/RJ-2017-066
- Bryson-Morrison, N., Tzanopoulos, J., Matsuzawa, T., & Humle, T. (2017). Activity
- and habitat use of chimpanzees (*Pan troglodytes verus*) in the anthropogenic landscape
- of Bossou, Guinea, West Africa. *International Journal of Primatology*, 38(2), 282–302.
- 674 https://doi.org/10.1007/s10764-016-9947-4
- 675 Campbell-Smith, G., Campbell-Smith, M., Singleton, I., & Linkie, M. (2011). Raiders
- of the lost bark: Orangutan foraging strategies in a degraded landscape. PLOS ONE,
- 677 *6*(6), e20962. https://doi.org/10.1371/journal.pone.0020962
- 678 Campbell-Smith, G., Simanjorang, H. V. P., Leader-Williams, N., & Linkie, M. (2010).
- 679 Local attitudes and perceptions toward crop-raiding by orangutans (*Pongo abelii*) and

- other nonhuman primates in northern Sumatra, Indonesia. American Journal of
- 681 *Primatology*, 72(10), 866–876. https://doi.org/10.1002/ajp.20822
- 682 Caselli, M., Zanoli, A., Dagradi, C., Gallo, A., Yazezew, D., Tadesse, A., Capasso, M.,
- Ianniello, D., Rinaldi, L., Palagi, E., & Norscia, I. (2021). Wild geladas (Theropithecus
- 684 *gelada*) in crops more than in pasture areas reduce aggression and affiliation.
- 685 *Primates*, 62(4), 571–584. https://doi.org/10.1007/s10329-021-00916-8
- Dolédec, S., & Chessel, D. (1994). Co- inertia analysis: An alternative method for
- studying species-environment relationships. Freshwater Biology, 31(3), 277–294.
- 688 https://doi.org/10.1111/j.1365-2427.1994.tb01741.x
- 689 Fa, J. E. (1984). Habitat distribution and habitat preference in Barbary macaques
- 690 (Macaca sylvanus). International Journal of Primatology, 5(3), 273–286.
- 691 https://doi.org/10.1007/BF02735762
- 692 Fehlmann, G., O'riain, M. J., Fürtbauer, I., & King, A. J. (2021). Behavioral causes,
- 693 ecological consequences, and management challenges associated with wildlife foraging
- 694 in human-modified landscapes. *BioScience*, 71(1), 40–54.
- 695 https://doi.org/10.1093/biosci/biaa129
- 696 Findlay, L. J., & Hill, R. A. (2020). Field guarding as a crop protection method:
- 697 Preliminary implications for improving field guarding ProQuest. Human-Wildlife
- 698 *Interactions*, 14(3), 519–530. https://doi.org/10.26077/df2c-63d3
- 699 Hill, C. M. (2017). Primate crop feeding behavior, crop protection, and conservation.
- 700 International Journal of Primatology, 38(2), 385–400. https://doi.org/10.1007/s10764-
- 701 017-9951-3

- Hill, C. M., & Wallace, G. E. (2012). Crop protection and conflict mitigation: Reducing
- 703 the costs of living alongside non-human primates. Biodiversity and Conservation,
- 704 21(10), 2569–2587. https://doi.org/10.1007/s10531-012-0318-y
- 705 Hockings, K. J., Humle, T., Anderson, J. R., Biro, D., Sousa, C., Ohashi, G., &
- Matsuzawa, T. (2007). Chimpanzees share forbidden fruit. PLOS ONE, 2(9), e886.
- 707 https://doi.org/10.1371/journal.pone.0000886
- Holzner, A., Balasubramaniam, K. N., Weiß, B. M., Ruppert, N., & Widdig, A. (2021).
- 709 Oil palm cultivation critically affects sociality in a threatened Malaysian primate.
- 710 Scientific Reports, 11(1), Article 1. https://doi.org/10.1038/s41598-021-89783-3
- 711 Humle, T., & Hill, C. M. (2016). People–primate interactions: Implications for primate
- 712 conservation. In S. A. Wich & A. J. Marshall (Eds.), An Introduction to Primate
- 713 Conservation (pp. 219–240). Oxford University Press.
- 714 http://dx.doi.org/10.1093/acprof:oso/9780198703389.003.0014
- Koirala, S., Garber, P. A., Somasundaram, D., Katuwal, H. B., Ren, B., Huang, C., &
- Li, M. (2021). Factors affecting the crop raiding behavior of wild rhesus macaques in
- 717 Nepal: Implications for wildlife management. *Journal of Environmental Management*,
- 718 297, 113331. https://doi.org/10.1016/j.jenvman.2021.113331
- Kouba, Y., Gartzia, M., El Aich, A., & Alados, C. L. (2018). Deserts do not advance,
- 720 they are created: Land degradation and desertification in semiarid environments in the
- 721 Middle Atlas, Morocco. Journal of Arid Environments, 158, 1–8.
- 722 https://doi.org/10.1016/j.jaridenv.2018.07.002

- Krief, S., Cibot, M., Bortolamiol, S., Seguya, A., Krief, J.-M., & Masi, S. (2014). Wild
- 724 chimpanzees on the edge: Nocturnal activities in croplands. *PLoS One*, 9(10), e109925.
- 725 https://doi.org/10.1371/journal.pone.0109925
- Lenth, R. (2016). Least-squares means: The R Package Ismeans. Journal of Statistical
- 727 *Software*, 69. https://doi.org/10.18637/jss.v069.i01
- Maibeche, Y., Moali, A., Yahi, N., & Menard, N. (2015). Is diet flexibility an adaptive
- 729 life trait for relictual and peri-urban populations of the endangered primate *Macaca*
- 730 *sylvanus? PloS One*, 10(2), e0118596. https://doi.org/10.1371/journal.pone.0118596
- 731 Marchal, V., & Hill, C. (2009). Primate crop-raiding: A study of local perceptions in
- four villages in North Sumatra, Indonesia. *Primate Conservation*, 24(1), 107–116.
- 733 https://doi.org/10.1896/052.024.0109
- 734 Martins, W. P., Izar, P., Araujo, W. S., Rodrigues, F. H., & Lynch, J. W. (2022). Diet,
- activity patterns, and home range use in forest and cultivated areas for one wild group of
- 736 endangered crested capuchin monkeys (Sapajus robustus) in Reserva Natural Vale,
- 737 Espírito Santo, Brazil. American Journal of Primatology, 84(8), e23413.
- 738 https://doi.org/10.1002/ajp.23413
- 739 McLennan, M. R., Spagnoletti, N., & Hockings, K. J. (2017). The implications of
- 740 primate behavioral flexibility for sustainable human-primate coexistence in
- 741 anthropogenic habitats. *International Journal of Primatology*, 38(2), 105–121.
- 742 https://doi.org/10.1007/s10764-017-9962-0
- Mekonnen, A., Fashing, P. J., Bekele, A., & Stenseth, N. Chr. (2020). Use of cultivated
- foods and matrix habitat by Bale monkeys in forest fragments: Assessing local human

- 745 attitudes and perceptions. American Journal of Primatology, 82(4), e23074.
- 746 https://doi.org/10.1002/ajp.23074
- 747 Ménard, N. (2002). Ecological plasticity of Barbary macaques (*Macaca sylvanus*).
- 748 Evolutionary Anthropology: Issues, News, and Reviews, 11(S1), 95–100.
- 749 https://doi.org/10.1002/evan.10067
- 750 Ménard, N., & Vallet, D. (1997). Behavioral responses of Barbary macaques (Macaca
- 751 sylvanus) to variations in environmental conditions in Algeria. American Journal of
- 752 *Primatology*, 43(4), 285–304. https://doi.org/10.1002/(SICI)1098-
- 753 2345(1997)43:4<285::AID-AJP1>3.0.CO;2-T
- Mishra, P. S., Kumara, H. N., Thiyagesan, K., Singh, M., Velankar, A. D., & Pal, A.
- 755 (2020). Chaos in coexistence: Perceptions of farmers towards long-tailed macaques
- 756 (Macaca fascicularis umbrosus) related to crop loss on Great Nicobar Island. Primate
- 757 *Conservation*, *34*, 175–183.
- Neves, E., Vallet, D., Cherkaoui, S. I., Amhaouch, Z., Duperron, C., Ménard, N., & Le
- Gouar, P. (2023a). Behavioral adjustments of endangered Barbary macaques (Macaca
- 760 sylvanus) living at the edge of an agricultural landscape in Morocco. American Journal
- 761 *of Primatology*, 85(11), e23545. https://doi.org/10.1002/ajp.23545
- Neves, E., Vallet, D., Pierre, J.-S., Thierry, H., Le Gouar, P., & Ménard, N. (2023b).
- 763 Influence of environmental conditions on population growth and age- specific vital
- rates of a long- lived primate species in two contrasted habitats. *Population Ecology*.
- 765 https://doi.org/10.1002/1438-390X.12164

- Nyhus, P. J. (2016). Human-wildlife conflict and coexistence. Annual Review of
- 767 Environment and Resources, 41(1), 143–171. https://doi.org/10.1146/annurev-environ-
- 768 110615-085634
- Priston, N. E. C. (2005). Crop-raiding by Macaca ochreata brunnescens in Sulawesi:
- 770 Reality, perceptions and outcomes for conservation [Ph.D., University of Cambridge].
- 771 https://ethos.bl.uk/OrderDetails.do?uin=uk.bl.ethos.440609
- R Core Team. (2020). R: A language and environment for statistical computing.
- 773 Vienna, Austria: R foundation for statistical computing. https://www.r-project.org/
- Saj, T., Sicotte, P., & Paterson, J. D. (1999). Influence of human food consumption on
- 775 the time budget of vervets. *International Journal of Primatology*, 20(6), 977–994.
- 776 https://doi.org/10.1023/A:1020886820759
- Salinas Ruíz, J., Montesinos López, O. A., Hernández Ramírez, G., & Crossa Hiriart, J.
- 778 (2023). Generalized Linear Mixed Models for proportions and percentages. In J. Salinas
- 779 Ruíz, O. A. Montesinos López, G. Hernández Ramírez, & J. Crossa Hiriart (Eds.),
- 780 Generalized Linear Mixed Models with Applications in Agriculture and Biology (pp.
- 781 209–278). Springer International Publishing. https://doi.org/10.1007/978-3-031-32800-
- 782 8_6
- 783 Schweitzer, C., Gaillard, T., Guerbois, C., Fritz, H., & Petit, O. (2017). Participant
- profiling and pattern of crop-foraging in chacma baboons (*Papio hamadryas ursinus*) in
- 785 Zimbabwe: Why does investigating age-sex classes matter? *International Journal of*
- 786 *Primatology*, 38(2), 207–223. https://doi.org/10.1007/s10764-017-9958-9
- 787 Sogreah-Ttoba (2004). Etudes d'aménagement concerté des forêts et des parcours
- 788 collectifs de la Province d'Ifrane. Carte d'occupation des sols et description parcellaire

- 789 (Studies of the management of forests and livestocks in the Province of Ifrane. Map of
- 790 landscape use and description of parcels) Service Provincial des Eaux et Forêts d'Ifrane,
- 791 Royaume du Maroc. (Administration of water and forests of Ifrane, Morocco).
- 792 Strum, S. C. (1994). Prospects for management of primate pests. Revue d'Ecologie,
- 793 *Terre et Vie*, 49(3), 295–306.
- 794 Strum, S. C. (2010). The development of primate raiding: Implications for management
- 795 and conservation. International Journal of Primatology, 31(1), 133–156.
- 796 https://doi.org/10.1007/s10764-009-9387-5
- 797 Taub, D. M. (1977). Geographic distribution and habitat diversity of the Barbary
- 798 macaque Macaca sylvanus L. Folia Primatologica, 27(2), 108–133.
- 799 https://doi.org/10.1159/000155781
- Thioulouse, J., Dray, S., Dufour, A.-B., Siberchicot, A., Jombart, T., & Pavoine, S.
- 801 (2018). Multivariate Analysis of Ecological Data with ade4. Springer.
- 802 https://doi.org/10.1007/978-1-4939-8850-1
- Wallis, J., Benrabah, M. E., Pilot, M., Majolo, B., & Waters, S. (2020). Macaca
- 804 sylvanus. The IUCN Red List of Threatened Species 2020: E. T12561A50043570.
- 805 https://dx.doi.org/10.2305/IUCN.UK.2020-2.RLTS.T12561A50043570.en
- Walton, B. J., Findlay, L. J., & Hill, R. A. (2021). Insights into short- and long-term
- 807 crop-foraging strategies in a chacma baboon (Papio ursinus) from GPS and
- 808 accelerometer data. *Ecology and Evolution*, 11(2), 990–1001.
- 809 https://doi.org/10.1002/ece3.7114
- 810 Warren, Y., Higham, J., MacLarnon, A., & Ross, C. (2010). Crop-raiding and
- commensalism in olive baboons: The costs and benefits of living with humans. In V.

Sommer & C. Ross (Eds.), *Primates of Gashaka: Socioecology and Conservation in*Nigeria's Biodiversity Hotspot (pp. 359–384). Springer. https://doi.org/10.1007/978-14419-7403-7_8

Woodroffe, R., Thirgood, S., & Rabinowitz, A. (2005). *People and Wildlife, Conflict or*Co-existence? Cambridge University Press.