

Considering Second World War Archaeological Heritage in France

Vincent Carpentier

▶ To cite this version:

Vincent Carpentier. Considering Second World War Archaeological Heritage in France. Internet Archaeology, 2024, 66, 10.11141/ia.66.10. hal-04515708

HAL Id: hal-04515708 https://hal.science/hal-04515708v1

Submitted on 8 Nov 2024

HAL is a multi-disciplinary open access archive for the deposit and dissemination of scientific research documents, whether they are published or not. The documents may come from teaching and research institutions in France or abroad, or from public or private research centers.

L'archive ouverte pluridisciplinaire **HAL**, est destinée au dépôt et à la diffusion de documents scientifiques de niveau recherche, publiés ou non, émanant des établissements d'enseignement et de recherche français ou étrangers, des laboratoires publics ou privés.





This PDF is a simplified version of the original article published in Internet Archaeology under the terms of the Creative Commons Attribution 3.0 (CC BY) Unported licence. Enlarged images, models, visualisations etc which support this publication can be found in the original version online. All links also go to the online original.

Please cite this as: Carpentier, V. 2024 Considering Second World War Archaeological Heritage in France, Internet Archaeology 66. https://doi.org/10.11141/ia.66.10

Considering Second World War Archaeological Heritage in France

Vincent Carpentier

The archaeology of the Second World War has existed since the 1980s in English-language research. However, the vestiges of this conflict were only officially included in French national heritage at the end of 2013. Only since 2014, the year of the 70th anniversary of the D-Day landings in Normandy, do preventive archaeology operations prescribe for World War II (WWII) sites. Public research programmes have also been set up to identify and characterise the heritage linked to the conflict, in particular the numerous remains of the Atlantic Wall on France's western seafront. During this decade, several archaeological operations have revealed the strong scientific potential attached to WWII sites throughout the country. At the same time, researchers from the National Institute of Preventive Archaeological Research (INRAP) have drawn up a general research theme based on these remains which now form part of an international discussion framework. There are three main lines of research based on the typology of material traces from the conflict.

The first of these is dedicated to battlefield remains, which are currently being used to compile an archaeology of military operations in Normandy. The second is the study of defensive structures (bunkers on the Atlantic Wall and passive defence constructions) that are also the subject of exciting discoveries in Normandy and other French regions. The third area of research addresses remains linked to internment and mass crimes. In particular, this concerns the search, currently underway, of the only Nazi concentration camp on French soil, the KL Natzweiler-Struthof. This houses the European Centre of Deported Resistance Members (CERD) and performs important research on other deportation or internment memorials (e.g. Drancy, Mont-Valérien) and on a series of prison camps across France. These sites, long threatened by soil and coastal erosion, development or the looting of militaria, are now crystallising as powerful heritage assets, even though the expression and sharing of this archaeological memory of World War II comes in response to high levels of national and international public expectation.

1. Introduction

Although the archaeology of the Second World War has existed since the 1980s in English-language research, the vestiges of this conflict were only officially included in French national heritage at the end of 2013 by the Minister of Cultural Affairs and Communication. So only from 2014, the year of the 70th anniversary of the D-Day landings in Normandy, has preventive archaeology operations been prescribed for French World War II (WWII) sites. Just ten years after French archaeologists began focusing their efforts on the material remains of the World War I, it was finally time for them to study those of World War II (Carpentier 2022).

Remnants of this conflict are notoriously numerous in northern France, particularly in Normandy where intense fighting deeply affected both urban and rural landscapes. There have been countless discoveries of wartime remains in this region since the late 1940s (Carpentier and Marcigny 2019). Even back then, the first collectors, passionate about militaria and military history, wandered the coast and countryside to expand their collections. Some of them even founded museums or associations that still exist today. In the early 1970s, 'bunker archaeology' was founded not by an archaeologist, but by a French architectural historian, Paul Virilio (1975). Until the early 21st century, French archaeologists had left others to explore battlefields, Atlantic Wall bunkers, military aerodromes or plane crash sites, and publications by the regional archaeological services mention almost no discoveries relating to the Second World War. Remains were regularly discovered but most of the time they were not described or only mentioned in passing.



Figure 1: Touffréville, Calvados, Normandy. German dugout in 'Eastern front style', the first foxhole excavated in Normandy (N. Coulthard, SDAC)

2. Towards a French World War II archaeology: the beginnings

This situation changed gradually towards the very end of the 1990s, a decade after the discovery and excavation of certain emblematic archaeological sites of the First World War, such as the common grave in which the French writer Alain-Fournier, the author of the 1913 novel Le Grand Meaulnes had been buried (Adam 2006). In 1997, Jean-Pierre Legendre (Minister of Cultural Affairs and Communication(MCC)) found and studied the remains of an RAF Lancaster heavy bomber in Fléville-devant-Nancy (Meurthe-et-Moselle, Grand-Est; Legendre 2018a). The following year, during the excavation of an Iron Age settlement in Mosles, near Bayeux (Calvados, Normandy), the remains of a British camp were discovered, built at the end of the war to house German prisoners (Marcigny 2021). That same year, a German dugout was also excavated in Touffréville, east of Caen (Figure 1). This was the very first 'fox-hole' to be studied by archaeologists in France (carried out by Nicola Coulthard. SDAC, the Calvados departmental archaeological service; see Carpentier and Marcigny 2019, 73). However, it was not until 2006 that the first 'preventive excavation' project was carried out on the camp for German prisoners in La Glacerie (Figure 2), near Cherbourg (Manche, Normandy; Early 2013; Fichet de Clairfontaine 2013; 2016). At the same time, French historians, following the work of Denis Peschanski, dug into the subject of internment camps in France (Peschanski 2002; Schneider 2013a; 2013b; Théofilakis 2014). Other excavations followed and at the end of the year 2013, the Minister of Cultural Affairs, Aurélie Filipetti, finally declared that the remains of the 19th and 20th centuries, among them those of the two world wars, should benefit from the same consideration and protection as other elements of archaeological heritage (Legendre 2021). Since 2016, the programme set out by the French National Council for Archaeological Research (CNRA) now includes a new section on the 'archaeology of military contexts' (CNRA 2016, axis 14, 185-95).





Figure 2: La Glacerie, Manche, Normandy. One of the prisoners' huts in the camp, with its manufactured stove (DRAC-SRA Normandie)

During the last ten years, a growing number of operations have been implemented throughout France on remnants of the last global conflict, mainly as part of preventive archaeology (60 to 80%). There are nonetheless obvious differences from one region to another and research mainly focuses on the north-western and north-eastern parts of France, which were much more marked by occupation and fighting. In total, however, few discoveries have occurred compared with other periods: 20 to 30 discoveries have been reported every year since 2005 for all of France, 90% of which are in Normandy (Figure 3) (Carpentier and Fichet de Clairfontaine 2022). So, what kind of archaeological sites and remains are we talking about?

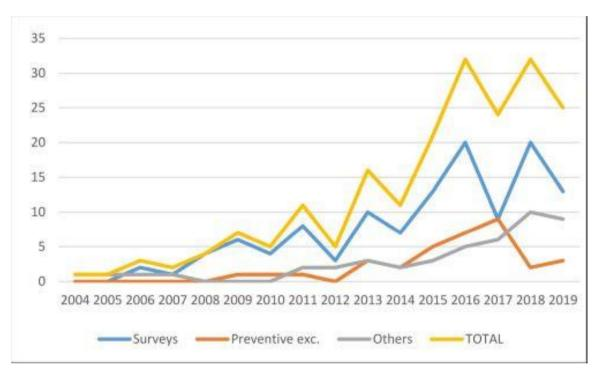


Figure 3: Graphs showing the increasing number of archaeological operations (surveys and excavations) in Normandy, 2004-2019 (V. Carpentier, INRAP)

3. Archaeology of World War II: theatres of operation

These remains are primarily those of the battlefields. Concentrated namely in Normandy, WWII French battlefields have revealed a large number of archaeological structures and objects linked either to combat (air raid shelters, artillery positions, parachute dropping and glider landing zones, etc.) or to its consequences (temporary tombs, bomb craters, destruction, etc.). In some areas of Normandy, archaeologists are now able to study these military remains at a historical scale by considering the many theatres of operations. To date, the sites located around Caen, where town- and country-planning is very dynamic, are the best documented. These included dropping and landing zones (Figure 4); battlefields with villages occupied and liberated by Anglo-Canadian troops; carpet-bombing areas; and encampments,

some of which were designed to accommodate entire divisions such as the Assembly Area of the 2nd Canadian infantry division in Fleury-sur-Orne. In this village alone, dozens of gun-pits, slit-trenches and foxholes (Figure 5), the last remains of an extensive camp for German prisoners (Figure 6) and a refuge-quarry where hundreds of civilians took shelter from the bombings above Caen (Figure 7), have been excavated and studied by archaeologists since 2014 (Carpentier 2022, chapter II).



Clockwise from top left. Figure 4: Blainville-sur-Orne, Calvados, Normandy. Parts of the dismantled wreck of a Horsa glider of 6th Airborne Division, that landed on D-Day. These were used as raw materials by gunners of the Royal Artillery to build and provide comfort in their foxholes (V. Carpentier, INRAP)

Figure 5: Fleury-sur-Orne, Calvados, Normandy. Excavation of a German machine-gun pit, later filled with Canadian metallic garbage (E. Ghesquière, INRAP

Figure 6: Fleury-sur-Orne, Calvados, Normandy. The sewers of the camp for German prisoners of Caen, La Grâce de Dieu, made of Canadian ammunition boxes (V. Carpentier, INRAP)

Figure 7: Fleury-sur-Orne, Calvados, Normandy. Some of the preserved remains of civilian shelters in the quarry beneath the Canadian military camp. Among them, some toys and other objects linked with the presence of many children (V. Carpentier, INRAP)

In addition, some human remains, those of the fallen soldiers, abandoned on the battlefield after the end of the war, are sometimes found during archaeological operations, as at Maltot at the foot of Hill 112 (Figure 8). Throughout all northwestern France, several discoveries of makeshift graves, as well as the remains of soldiers killed in action, have made it possible to observe the care that went into the



inhumation and exhumation of the fallen ones. National war grave commissions are responsible for retrieving, identifying, and reburying such remains.


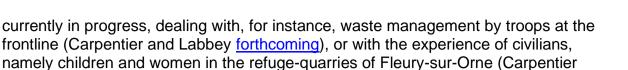


Figure 8: Maltot, Calvados, Normandy. At the very foot of the Hill 112 battlefield, a long-forgotten buried German soldier was found during the excavation of an Iron Age settlement (V. Carpentier, INRAP). This image has been blurred as it contains an image of human remains and preserved clothing. Clicking the thumbnail will open the unredacted version.

Archaeology focusing on plane crash sites is also being deployed across France in association with various partners, American universities, veterans and memory associations. Several examples have shown that contributions by archaeologists may establish objective facts about these crashes. Sometimes, their work makes it possible to identify lost crew members who have been missing since the war through historical data and DNA analysis.

Underwater remains dating back to the D-Day landings and air-naval operations have also been mapped and studied by diving archaeologists from the French Department of Underwater and Submarine Archaeological Research (DRASSM). The same kind of work is currently taking place off Dunkirk (Nord, Hauts-de-France), further north of the English Channel, on the underwater remains of Operation *Dynamo*.

The numerous discoveries made in Normandy and elsewhere in France have allowed for unprecedented comparisons between archaeological data and historical sources, including testimonies of soldiers and civilians. They also demonstrate the urgency of studying these very last remnants of the conflict, in areas that have been densely urbanised since the 1980s where militaria-looting has been relatively dynamic for several decades (Carpentier *et al.* 2019). Within just a few years, archaeologists have begun to focus on new issues, and a scientific dialogue has been initiated with historians and museums such as at the Caen Memorial. Subjects pertaining to material culture in times of war, specific behaviour of soldiers or civilians, or the violence of war itself as a whole, have already appeared in a few recent publications and were synthesised in a book entirely dedicated to the archaeology of D-Day and the Battle of Normandy (Carpentier and Marcigny 2019 first published in 2014; Carpentier *et al.* 2021). Other studies are



4. Archaeology of the Atlantikwall

Research is also currently underway on major defensive and logistical structures, in particular on the Atlantic Wall fortifications, concrete bunkers, radar stations, and artillery batteries. In Normandy, all these structures are currently being listed and mapped as part of a collective research project led by Cyrille Billard (MCC) and Jean-Luc Leleu (CNRS, University of Caen Normandy), which brings together researchers from the French State, universities and INRAP. Along the western coasts of France, from the cliffs of eastern Normandy to the Royan pocket, a network of young archaeologists including Benoît Labbey (INRAP), Antoine Le Boulaire (INRAP) and Théo Aubry (Département de Charente-Maritime), are currently conducting preventive operations upon various sites of the Atlantic Wall. In particular, during the past ten years, several archaeological operations have been carried out on some of the largest coastal batteries in Normandy, which today are among the most visited WWII sites in the world (Figure 9). This work, accompanied by significant documentary research, demonstrates the heterogeneity of the Atlantic Wall, and specifies for the first time its exact composition, listing the destruction of bunkers and the erosion of sites since the end of the war.



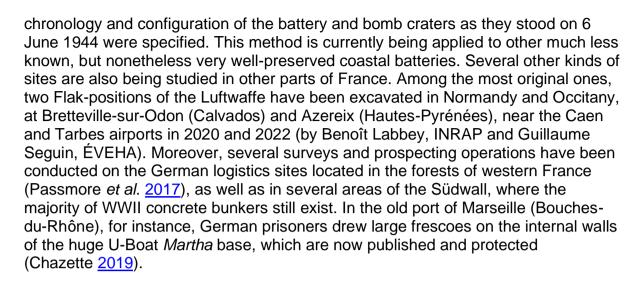
and Marcigny forthcoming; Morvant 2023).



Figure 9 (left): Merville-Franceville-Plage, Calvados, Normandy. Trenches opened during an archaeological survey near the bunkers of one of the best-known Atlantic Wall batteries in Normandy. An unknown gun-position was found in this part of the complex, outside the extent of the museum (V. Carpentier, INRAP)

Figure 10 (right): Pointe du Hoc, Calvados, Normandy. Actualised map of the battery and US Rangers' Memorial, made by INRAP after LiDAR and geophysical surveys, showing every concrete and earth feature as well as bomb-craters (V. Carpentier, INRAP)

In 2021, at the <u>Pointe du Hoc</u> memorial site, above the western flank of Omaha Beach, an INRAP team carried out an archaeological survey at the request of the American Battle Monuments Commission, including an archive study, photo interpretation, LiDAR and georadar surveys (Figure 10). For the first time ever, the



5. Archaeology of World War II internment camps

Since 2006 and the excavation of the camp for German prisoners at La Glacerie, work on internment sites has also progressed throughout France. The first results are credited to researchers from eastern regions, namely Alsace and Moselle, once annexed to the Great Reich, who conducted the first prospecting operations on various sites of detention and forced labour (Jacquemot and Legendre 2011; Landolt 2018). In addition, Jean-Pierre Legendre was one of the first archaeologists to take an interest in the forgotten camps of the French 'Zone libre' (Free zone), in particular those used by the French government in 1939 for Spanish refugees of the *Retirada* during the Spanish Civil War (Legendre 2017; 2018b). These sites were subsequently used by the French then German authorities for the detention and deportation of Jews, and used again after 1945 during the Algerian War to house Harki families who had crossed the Mediterranean to France. Some were still in use a few years ago (like Rivesaltes, used until 2007; Figure 11) for illegal immigrants.

During the last few years, the main camps linked to deportation and the Shoah have been reclaimed as national memorials: Compiègne-Royallieu (Oise, Hauts-de-France) in 2008; Les Milles (Aix-en-Provence, Bouches-du-Rhône, PACA) and Drancy (Seine-Saint-Denis, Île-de-France) in 2012; and Rivesaltes (Pyrénées-Orientales, Occitanie) in 2015. On these occasions, archaeological studies of buildings or less-known features such as escape tunnels, and surveys of graffiti drawn by deportees, prisoners, Resistance fighters and hostages, were conducted in Drancy (Pouvreau 2013; 2014); Compiègne-Royallieu (Ziegler 2009); Le Fort de Romainville (Les Lilas, Seine-Saint-Denis, Île-de-France; Fontaine *et al.* 2012; Fontaine 2013); and Fresnes (Val-de-Marne, Île-de-France) prison. This last site is well known for its graffiti, saved from oblivion by the journalist Henri Calet at the beginning of 1945 even before the very end of the war (Calet 1945; Schmitt 2011).





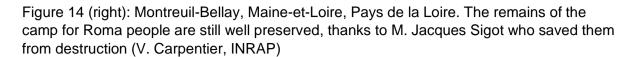
Figure 11 (left): Rivesaltes, Pyrénées-Orientales, Occitany. One of the ruined barracks of the camp, before the foundation of the memorial in 2015 (J.-P. Legendre, MCC) Figure 12 (right): KL Natzweiler-Struthof, Natzwiller, Bas-Rhin, Communauté européenne d'Alsace. The new memorial of the gas-chamber built after the archaeological surveys, Summer 2022 (V. Carpentier, INRAP)

In 2020, another ambitious archaeological programme was launched on the only genuine Nazi concentration camp in the current French territory - the KL Natzweiler-Struthof in Natzwiller (Bas-Rhin, Collectivité européenne d'Alsace, Grand-Est). Several archaeological surveys have been carried out there since 2018, alongside redevelopment and renovation works on the European Centre of Deported Resistance Members (CERD). One of these surveys was led by Alexandre Bolly (Archéologie Alsace) in front of the entrance to the gas chamber where works were carried out in 2022 to create a new memorial. Two headstones, listing the names of the 86 inmates murdered there on the pretext of so-called 'medical experiments'. were inaugurated by the President of the Republic (Figure 12). In 2020 and 2021, Juliette Brangé (University of Strasbourg) and Michaël Landolt (MCC) led prospecting operations throughout the camp with the aim of identifying and mapping all its developments. In 2022, excavations took place in the granite quarry, where industrial facilities and tunnels are currently being studied (Figure 13). This research is still underway, as part of a doctoral thesis conducted by Juliette Brangé on the KL Struthof and its sub-camps located in France. This research supplements a programme sponsored by the University of Baden-Württemberg on these external camps located in France and Germany (Hausmair and Bollacher 2018; 2019).





Figure 13 (left): KL Natzweiler-Struthof, Natzwiller, Bas-Rhin, Communauté européenne d'Alsace. The 2022 excavation team working on one of the industrial buildings in the quarry (V. Carpentier, INRAP)



Many internment sites have completely disappeared from the current landscape, while others are still entirely preserved, including the camp and memorial of Roma deportation at Montreuil-Bellay (Maine-et-Loire, Pays de la Loire; Figure 14). The camp of Le Vernet (Ariège, Occitanie) was partially explored during a recent preventive survey, resulting in the discovery of a vast pit containing numerous objects left on site by Spanish internees. Such surveys have also revealed, like everywhere in France, several forgotten camps for German prisoners: Vandœuvrelès-Nancy (Meurthe-et-Moselle, Grand-Est; Legendre 2011); Stenay (Meuse, Grand-Est; Vermard and Adam 2014); Poitiers (Vienne, Nouvelle-Aquitaine; Leconte 2014); Miramas (Bouches-du-Rhône, PACA; Lemaire 2017); Bétheny (Marne, Grand-Est; Garmond et al. 2015); and Coyolles (Aisne, Hauts-de-France; Desplanque et al. 2019). Some of them, like the camp of Savenay (Loire-Atlantique, Pays de la Loire), excavated by Antoine Le Boulaire (INRAP) in 2015 (Figure 15), were founded during the First World War by the American Expeditionary Forces. German occupation authorities later used this camp again as a 'Frontstalag', a special camp for colonial French prisoners of war (Le Boulaire and Varennes forthcoming).



Figure 15: Savenay, Loire-Atlantique, Pays de la Loire. The excavation area of the camp of La Touchelais. Founded during the Great War by US Expeditionary Forces, it became a 'Frontstalag' for the internment of French colonial soldiers between 1940-1944 (A. Le Boulaire, INRAP)

6. Digging into the violence of war

French archaeologists specialising in World War II have finally joined the European and international community by developing and focusing on subjects suited to France's own heritage. The works undertaken and the first published books and papers are now leading French archaeology towards scientific maturity. This field of

research can no longer be regarded as trivial. The archaeological data gathered over the last ten years has contributed to the renewal of the subjects and the overcoming of the heroic myths associated with the so-called 'Longest Day' (Carpentier *et al.* 2021). In the context of an interdisciplinary approach, data on material culture is now systematically compared with historical archives, photographs and testimonials. As for the World War I a decade before, World War II archaeology brings us closer to an objective materiality of combat and behaviour specific to the context of the modern violence of war (Audoin-Rouzeau *et al.* 2002). Information on combat techniques, everyday life of troops, hygiene, diets and related subjects like alcohol consumption (Carpentier 2020; Figure 16), but also urban destruction, air-defence measures, bomb-shelters for civilians, refuge-quarries or the treatment of human remains on the battlefield, has been published and is fuelling ongoing research. The same applies to the study of defensive megastructures like the Ligne Maginot or the

There is little doubt that this still-nascent research will give rise to many developments in the coming decades that we, French archaeologists, ought to share with the largest international public and scientific community.

Atlantic Wall, and of the numerous French internment sites of World War II, including

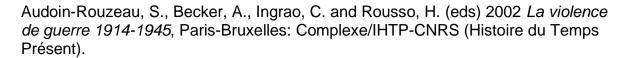
prisons or concentration camp complexes like KL Struthof and its sub-camps.



Figure 16: Langrune-sur-Mer, Calvados, Normandy. Excavation of a deep German dugout into which the soldiers of 48 Royal Marines Commando buried and burnt their waste after the bitter fighting of 6-7 June 1944. Among the various objects were dozens of English beer and other alcohol bottles (E. Ghesquière, INRAP).

Bibliography

Adam, F. 2006 Alain-Fournier et ses compagnons d'armes. Une archéologie de la Grande Guerre, Metz: Éditions Serpenoise.



Calet, H. 1945 Les murs de Fresnes, Paris: Éditions des Quatre Vents.

Carpentier, V. 2020 'La guerre et la consommation d'alcool. Vestiges archéologiques de la Seconde Guerre mondiale', *Archéopages* **47**, 86-93. https://doi.org/10.4000/archeopages.6080

Carpentier, V. 2022 Pour une archéologie de la Seconde Guerre mondiale, Paris: La Découverte.

Carpentier, V. and Fichet de Clairfontaine, F. 2022 'Prescrire de l'archéologie préventive sur des sites de la Seconde Guerre mondiale en France. Une politique qui va de soi?', *Archéopages* special issue **6**, 223-43. https://hal.science/hal-03842870/document

Carpentier, V. and Labbey, B. forthcoming 'Que nous apprend l'archéologie des dépotoirs militaires sur le quotidien de la bataille de Normandie? Approche 'garbologique' d'un front de la Seconde Guerre mondiale', *Matériaux pour l'Histoire de Notre Temps*.

Carpentier, V. and Marcigny, C. 2019 *Archéologie du Débarquement et de la Bataille de Normandie*, Rennes: Ouest-France/INRAP.

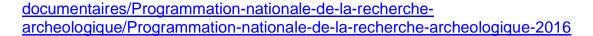
Carpentier, V. and Marcigny, C. forthcoming 'Été 44, des enfants sous les bombes: quelles traces matérielles? L'exemple du refuge de la carrière Saingt à Fleury-sur-Orne (Normandie, Calvados)', Les Nouvelles de l'Archéologie.

Carpentier, V., Flotté, D. and Marcigny, C. 2019 'Un puzzle à grande échelle? Caen, sa plaine et la vallée de l'Orne du Néolithique au XXe siècle. Retour critique sur 20 ans d'expérience, de l'acquisition à la modélisation des données archéologiques' in P. Brun, C. Marcigny and J. Vanmoerkerke (eds) 'L'archéologie préventive post-Grands Travaux. Actes de la table-ronde de Châlons-en-Champagne (Juin 2012)', *Bulletin de la Société archéologique champenoise* 110(4), Châlons-en-Champagne: Société Archéologique Champenoise. 5-30. https://inrap.hal.science/hal-02793472

Carpentier, V., Ghesquière, E., Labbey, B. and Marcigny, C. 2021 'Archaeology, D-Day, and the Battle of Normandy: "The Longest Day", a landscape of myth and materiality in N.J. Saunders and P. Cornish (eds) *Conflict landscapes. Materiality and meaning in contested places*, London/New York: Routledge. 260-73. https://doi.org/10.4324/9781003149552-17

Chazette, A. 2019 La base de sous-marins Martha, Marseille: Interxion.

CNRA 2016 Programmation nationale de la recherche archéologique, Paris: Ministère de la Culture et de la Communication. https://www.culture.gouv.fr/Thematiques/Archeologie/Ressources-



Desplanque, G., Garmond, N. and Schneider, V. 2019 'Deux chaînons du vaste réseau de camps américains pour prisonniers de guerre allemands de la Seconde Guerre mondiale: Bétheny (Marne) et Coyolles (Aisne)', *Revue Archéologique de l'Est* 67, 425-71. http://journals.openedition.org/rae/11698

Early, R. 2013 'Excavating the World War Two prisoner of war camp at La Glacerie, Cherbourg, Normandy' in H. Mytum and G. Carr (eds) *Prisoners of war:*Archaeology, memory, and heritage of 19th and 20th century mass internment, New York: Springer. 95-115. https://doi.org/10.1007/978-1-4614-4166-3_6

Fichet de Clairfontaine, F. 2013 Le camp de travail de prisonniers de guerre allemands 112A, Caen: DRAC Basse-Normandie.

Fichet de Clairfontaine, F. 2016 'Pourquoi fouiller les camps d'enfermement de la Seconde Guerre mondiale? Le camp de La Glacerie (Manche)', *Les Nouvelles de l'Archéologie* **143**, 48-53. https://doi.org/10.4000/nda.3410

Fontaine, T. 2013 'Les graffiti de la casemate no.17 du fort de Romainville. Résultats d'une recherche' in D. Weyssow (ed) *Les caves de la Gestapo, reconnaissance et conservation. Actes de la journée d'étude du 21 octobre 2011*, Paris: Éditions Kimé, 134-56. https://auschwitz.be/images/_expertises/fontaine.pdf

Fontaine, T., Zaidman, S. and Clesse, J. 2012 *Graffiti de résistants. Sur les murs du fort de Romainville, 1940-1944*, Lyon: Éditions Libel.

Garmond, N., Gomes, M. and Laudrin, F. 2015 'Reims-Bétheny. Un camp oublié de prisonniers allemands', *Archeologia* **529**, 66-73.

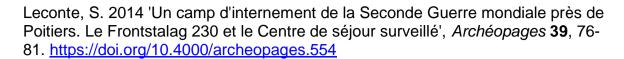
Hausmair, B. and Bollacher, C. 2018 'Die baden-württembergischen Außenlager des KZ Natzweiler-Struthof. Denkmalfachliche Überlegungen zu einem schwierigen kulturellen Erbe', *Die Denkmalpflege* **76**(2), 152-58.

Hausmair, B. and Bollacher, C. 2019 'Lagerarchäologie zwischen Bürgerinitiativen und Denkmalpflege am Beispiel des KZ-Komplexes Natzweiler', *Archäologische Informationen* **42**, 1-12. https://doi.org/10.11588/ai.2019.0.69346

Jacquemot, S. and Legendre, J.-P. (eds) 2011 Vestiges de guerre en Lorraine. Le patrimoine des conflits mondiaux, Metz: Éditions Serpenoise.

Landolt, M. 2018 'L'archéologie des lieux d'internement: l'exemple du fort de Queuleu à Metz, Moselle', *Monumental* **1**, 108-9.

Le Boulaire, A. and Varennes, G. forthcoming 'L'archéologie de la Seconde Guerre mondiale en Pays de la Loire: état de la question et étude de cas sur le site du Frontstalag de Savenay (Loire-Atlantique)' in *Actes du colloque international 'L'archéologie des conflits contemporains: méthodes, apports enjeux', Mémorial de Caen, 27-29 mars 2019.*



Legendre, J.-P. 2011 'Le camp de prisonniers allemands de Vandœuvre-lès-Nancy' in S. Jacquemot and J.-P. Legendre (eds) *Vestiges de guerre en Lorraine. Le patrimoine des conflits mondiaux*, Metz: Éditions Serpenoise. 186-221.

Legendre, J.-P. 2017 'The archaeological study of French World War II internment camps' in J.-M. Blaising, J. Driessen, J.-P. Legendre and L. Olivier (eds) *Clashes of time: the contemporary past as a challenge for archaeology*, Louvain: Presses Universitaires de Louvain. 47-62.

Legendre, J.-P. 2018a 'Un exemple d'archéologie de l'aéronautique: la fouille de l'épave du bombardier de Fléville-devant-Nancy (Meurthe-et-Moselle)', *In Situ* **35**. https://doi.org/10.4000/insitu.16583

Legendre, J.-P. 2018b 'Vestiges of the Spanish Republican exodus to France. An archaeological study of the Retirada' in J. Driessen (ed) *An archaeology of forced-migration. Crisis-induced mobility and the collapse of the 13th c. BCE eastern Mediterranean*, Louvain: Presses Universitaires de Louvain. 55-74.

Legendre, J.-P. 2021 'Un nouveau champ de recherche pour l'archéologie: le passé contemporain' in X. Delestre (ed) *Les services régionaux de l'archéologie, 1991-2021: Trente ans d'une histoire en mouvement*, Paris: Éditions du Patrimoine, Centre des Monuments Nationaux. 139-43.

Lemaire, F. 2017 'Provence-Alpes-Côte-d'Azur, Miramas, Péronne (lieu-dit). Prisoner of war Enclosure #412. Un camp américain de prisonniers allemands (1944-1946)', Rapport final d'opération archéologique, Nîmes: INRAP Midi-Méditerranée.

Marcigny, C. 2021 'Rendre l'objet bavard' in D. Garcia (ed) *La fabrique de la France.* 20 ans d'archéologie préventive, Paris: Flammarion/INRAP. 284-91. https://doi.org/10.3917/flam.garci.2021.01.0284

Morvant, L. 2023 Les vestiges de la condition féminine au sein des refuges civils de la Seconde Guerre mondiale: la carrière Saingt de Fleury-sur-Orne à l'été 1944, Mémoire de Master, Caen: Université de Caen Normandie, Département histoire, archéologie et patrimoines.

Passmore, D.G., Capps-Tunwell, D., Reinders, M. and Harrison, S. 2017 'Towards an archaeology and geography of Second World War German munitions storage sites in north-west Europe', *Journal of Conflict Archaeology* **12**(1), 46-71. https://doi.org/10.1080/15740773.2017.1426535

Peschanski, D. 2002 *La France des camps: L'internement, 1938-1946*, Paris: Gallimard.

Pouvreau, B. (ed) 2013 Les graffiti du camp de Drancy. Des noms sur les murs, Courtrai: Département de la Seine-Saint-Denis/Éditions Snoeck.



Schmitt, M. 2011 'Une épigraphie tragique. Les murs de Fresnes d'Henri Calet' in B. Curatolo, and F. Marcot (eds) *Écrire sous l'occupation. Du non-consentement à la Résistance. France, Belgique, Pologne, 1940-1945*, Rennes: PUR. 341-52. https://books.openedition.org/pur/110978

Schneider, V. 2013a *Un million de prisonniers allemands en France, 1944-1948*, Paris: Vendémiaire.

Schneider, V. 2013b 'American, British, and French PoW Camps in Normandy, France (1944-1948). Which role for archaeology in the memorial process?' in H. Mytum and G. Carr (eds) *Prisoners of war: Archaeology, memory, and heritage of 19th and 20th century mass internment*, New York: Springer. 117-28. https://doi.org/10.1007/978-1-4614-4166-3_7

Théofilakis, F. 2014 Les prisonniers de guerre allemands: France, 1944-1949. Une captivité de guerre en temps de paix, Paris: Fayard.

Vermard, L. and Adam, F. 2014 'Les conditions de détention pendant la deuxième guerre mondiale. Le camp de prisonniers de Stenay (Meuse)', *Archéopages* **39**, 70-75. https://doi.org/10.4000/archeopages.551

Virilio, P. 1975 *Bunker archéologie*, Paris: Centre Georges-Pompidou, Centre de Création Industrielle (Série des Catalogues du Centre de Création Industrielle du Centre Georges-Pompidou 1). http://www.arteideologia.it/Arteldeologia/Paul-Virilio-Bunker-Archaeology.pdf

Ziegler, S. 2009 'Compiègne. Camp de Royallieu' in SRA de Picardie *Bilan scientifique de la région Picardie 2007*, Paris: Ministère de la Culture et de la Communication, DRAC-SRA de Picardie. 79.