

Sources, Transport, and accumulation of Mercury in the northwestern Mediterranean margin sediments during the Industrial Era and influence of turbiditic events

Daniel Cossa, Roselyne Buscail, Bernard Dennielou, Olivier Radakovitch, Pere Puig, Alexis Khripounoff, Bernard Boutier, Serge Berné

▶ To cite this version:

Daniel Cossa, Roselyne Buscail, Bernard Dennielou, Olivier Radakovitch, Pere Puig, et al.. Sources, Transport, and accumulation of Mercury in the northwestern Mediterranean margin sediments during the Industrial Era and influence of turbiditic events. Progress in Oceanography, 2024, 220, 103186 (16p.). 10.1016/j.pocean.2023.103186. hal-04498609

HAL Id: hal-04498609 https://hal.science/hal-04498609v1

Submitted on 22 Nov 2024

HAL is a multi-disciplinary open access archive for the deposit and dissemination of scientific research documents, whether they are published or not. The documents may come from teaching and research institutions in France or abroad, or from public or private research centers. L'archive ouverte pluridisciplinaire **HAL**, est destinée au dépôt et à la diffusion de documents scientifiques de niveau recherche, publiés ou non, émanant des établissements d'enseignement et de recherche français ou étrangers, des laboratoires publics ou privés.



Distributed under a Creative Commons Attribution 4.0 International License

1 Sources, transport, and accumulation of mercury in the northwestern

2 Mediterranean margin sediments during the Industrial Era

3

4	Daniel Cossa ^{a,b,*} , Roselyne Buscail ^c , Bernard Dennielou ^d , Olivier Radakovitch ^{e,f} , Pere Puig ^g ,
5	Alexis Khripounoff ^h , Bernard Boutier ^b , Serge Berné ^c
6 7	^a Université Grenoble Alpes, Université Savoie Mont Blanc, CNRS, IRD, IFSTTAR, ISTerre, CS 40700, F-38058 Grenoble Cedex 9, France
8	^b Ifremer, Biogéochimie et Ecotoxicologie, BP 21105, F-44311 Nantes Cedex 3, France
9	^c Université de Perpignan Via Domitia, CEFREM, UMR 5110, F-66860 Perpignan Cedex, France
10	^d Geo-Ocean, Ifremer, Université de Brest, CNRS, UMR6538, F-29280 Plouzané, France
11 12	^e IRSN (Institut de Radioprotection et de Sûreté Nucléaire), PSE-ENV/SRTE/LRTA, F-13115 Saint- Paul-lès-Durance, France
13	^f Aix Marseille Université, CNRS, IRD, INRAE, Coll France, CEREGE, Aix-en-Provence, France
14	^g Institut de Ciències del Mar, ICM-CSIC, E-08003 Barcelona, Spain
15	^h Ifremer, Univ Brest, CNRS, Ifremer, UMR6197 BEEP, F-29280 Plouzané, France
16	*Corresponding author: dcossa@ifremer.fr
17	

18

19 Abstract

20 Sources and pathways of the Hg accumulated in the sediments of the Gulf of Lion (GoL) and its

21 adjacent marine areas (Northwestern Mediterranean) have been explored using sediment grab

samples, sediment cores, and sediment trap samples. The main source of Hg along this margin is the

23 Rhône River, whose suspended sediments settle mainly in the prodelta area but also along the mid-

shelf, then reaching the continental rise *via* wave resuspension and cascading of dense shelf waters.

- 25 Seaward, these riverine particles are mixed with carbonated ooze conveyed to the bottom by the
- 26 biological pump. The Hg is enriched in surface sediments of the GoL with decreasing concentrations
- 27 westward and seaward from the Rhône prodelta to the continental rise. Dated cores from the Rhône
- 20 medalta sive access to rivering and incents demosited over the last 400 years and show that the U.S.
- prodelta give access to riverine sediments deposited over the last 400 years and show that the Hg
- 29 concentration time trend resembles the evolution of coal consumption in France, peaking during the

AD 1960s decade. Similar trends were observed in sediment cores collected along the GoL slope and 30 submarine canyons along with the preservation of traces of erosion and sediment instability events. 31 Seaward, on the continental rise, the Hg concentration distribution suggests the deposition of fine 32 planktonic-derived material and particles episodically advected from the shelf during deep cascading 33 pulses. Anthropogenic Hg accumulated in GoL and continental rise sediments during the 34 Industrialized Era is ~150 Mg (tons), two-thirds of which are buried in the Rhône prodelta area. 35 Significant correlations are found between Hg and organic matter in GoL sediments, but the 36 relationships differ between areas and are disrupted by the inputs of anthropogenic Hg and by the Hg 37 availability in the Rhône River watershed during the pre-industrial period. The HgT availability in 38 waters appears to be the limiting factor to the Hg enrichment of the particulate organic matter. 39 Monomethyl mercury (MMHg), which represents on average 0.3% of the total Hg, was positively 40 correlated to total Hg. Their distributions suggest in situ MMHg formation and a more effective net 41 Hg methylation for surface sediment or particles collected in traps compared with particles buried in 42 the sedimentary column. 43

44

45 *Keywords:* mercury, sediment, prodelta, shelf, western Mediterranean

46

47 *Highlights:*

48	1.	Sources and pathways of the Hg accumulated in the sediments of the Gulf of Lion (GoL) and
49		its adjacent marine areas (Northwestern Mediterranean) have been explored

- Anthropogenic Hg accumulated in the GoL sediments during the Industrial Era is ca. 150 Mg,
 mainly from the Rhône River
- 3. In surface sediment, the Hg enrichment factor decreases from 10.7 in the Rhône prodelta to
 1.5 in the continental rise
- 4. The chronological trend of Hg is similar to the coal consumption peaking AD 1962
- 55 5. The monomethyl mercury abundance is a function of the total Hg content with proportions
 56 decreasing with increasing sediment depth

58 **1. Introduction**

59 Sediments of continental margins are major geochemical sinks for natural and anthropogenic mercury (Hg) (e.g., Cossa et al., 1996; Fitzgerald et al., 2007; Mason et al., 2012). On the global 60 scale, the Hg accumulated in continental margin sediments is estimated to be $\sim 200 \text{ Mg a}^{-1}$ which is 61 one-third of the Hg deep sediment burial (Outridge et al., 2018). From very early on, concentration 62 profiles in sedimentary deposits have been used to track historical Hg contamination of coastal areas. 63 Many chronological records faithfully reflect Hg depositional fluxes during the Industrial Era and 64 even during the entire historical period (Bothner et al., 1980; Smith and Loring, 1981; Asmund and 65 Nielsen, 2000; Johannessen et al., 2005; Elbaz-Poulichet et al., 2011; Boutier et al., 2012; Oliveri et 66 al., 2016). This manner of reconstructing historical Hg deposition is based on the assumption that the 67 sediment does not undergo too extensive physical or biological mixing and that Hg is not translocated 68 during the early diagenesis of organic matter (OM). In the coastal areas, where accumulation rates are 69 high, these conditions are thought to be fulfilled (Gobeil and Cossa, 1993; Cossa et al., 1996; 70 Fitzgerald et al., 2018; Cooke et al., 2020). However, a good knowledge of depositional conditions, 71 including sedimentation rates (SRs) and biological mixing, is required to establish a realistic 72 chronology, to sort out the anthropogenic Hg fraction from the "natural" one, and ultimately quantify 73 the Hg accumulation over the years. 74

75 In the northwestern Mediterranean continental margin, the Gulf of Lion (GoL), comprising a large continental shelf, slope, and rise, densely incised by submarine canyons, is under the influence 76 of natural and anthropogenic Hg inputs from atmospheric and riverine sources, especially from the 77 Rhône River (RR), the largest river discharging in the western Mediterranean (Mermex Group, 2011; 78 79 Cossa et al., 2022). The present article aims to provide the inventory of Hg accumulation, establish a chronology of the Hg deposition for the last 400 years, and identify the main sources and transport 80 paths. Our specific objectives are (i) providing the geographical distribution of Hg concentrations in 81 82 surface sediment of the various regions of the GoL, (ii) establishing the chronology of the Hg deposition in the last 400 years, (iii) identifying the main Hg sources and main transport modes, and 83 (iv) quantifying the anthropogenic Hg accumulation in GoL sediments during the Industrial Era (post 84 AD 1850). For that purpose, we have analyzed material collected in sediment traps, surface sediment 85 samples, including coastal lagoons, and dated sediment cores distributed from the Rhône prodelta to 86

3

the continental rise and in submarine canyons. The interpretation of our results has benefited from the
contribution of numerous studies which cover the geological context, sedimentary characteristics, and
anthropogenic influences on the study area (e.g., Zuo et al., 1991, 1997; Miralles et al., 2005, 2006;
Rabineau et al., 2005; Roussiez et al., 2006; Cathalot et al., 2010; Canals et al., 2013; Fanget et al.,

2013; Cossa et al., 2017, 2018a; Nizou et al., 2019; Dennielou et al., 2019; Estournel et al., 2023;

92 Durrieu de Madron et al., 2020, 2023).

93

94 **2. Study site**

The GoL is characterized by a wide shelf and a steep continental (gradients up to 10° at the upper 95 slope to 2° at 1800 m) dissected by a network of submarine canyons down to 2000 m (Berné and 96 Gorini, 2005; Dennielou et al., 2009) (Fig. 1). Sedimentary materials delivered to the GoL derive 97 mainly from riverine sources (the RR and several smaller coastal rivers), but also atmospheric 98 deposition (Cathalot et al., 2010; Marion et al., 2010; Zebracki et al., 2015; Wu et al. 2018). The RR 99 inputs, which contribute to more than 90 % of the total river-borne particles discharging into the GoL 100 (Bourrin et al., 2006), dominate the deposition on the shelf, upper continental slope, and canyons 101 (Aloïsi et al., 1979; Zuo et al., 1997), whereas the contribution from the atmosphere (mostly driven 102 103 by the biological pump) increases seaward, to become nowadays the dominant particle source on the lower continental slope and rise (Durrieu de Madron et al., 2000). The SRs vary within three orders 104 of magnitude, from 0.2 mm a⁻¹ at the continental rise (Zuo et al., 1991) up to 60 cm a⁻¹ in the 105 nearshore part of the RR mouth, called the Roustan lobe, which is the most recent prodelta of the 106 107 Rhône (Charmasson et al., 1998; Touzani and Giresse, 2002; Beaudouin et al., 2005; Vella et al., 2005; Fanget et al., 2013). 108

Within the Roustan lobe, the RR particle transport was estimated to be ~ $9.6 \cdot 10^6$ Mg a⁻¹ 109 (Antonelli and Provansal, 2002) and the accumulation to be ~ $5.8 \cdot 10^6$ Mg a⁻¹ (a value calculated from 110 the accumulation rate expressed in $m^3 a^{-1}$ by Sabatier et al. (2006) multiplied by a mean density of 1.7), 111 whereas the total accumulation of sediment in the GoL sediment margin is estimated to $10 \pm 4 \cdot 10^6$ Mg 112 a⁻¹ (Zuo et al., 1997). These figures mean that all the RR particulate discharge settles down in our study 113 area and that ~60% of it is deposited within 5 km of the river mouth. It has been suggested earlier that 114 115 this percentage would be close to 75%, and that two-thirds of the deposited sediments are more or less resuspended depending on the water depth (Aloisi et al., 1984; Radakovitch et al., 1999; Touzani and 116

Giresse, 2002; Estournel et al., 2023). The intense reworking of sedimentary material was quantified by 117 the thickness of the surface mixed layer, which is > 30 cm in the proximal prodelta (Zuo et al, 1997). 118 The Rhône prodeltaic sediments consist of laminated organic-rich pelitic deposits, which show 119 alternations of more- sandy and more-carbonaceous layers. In these layers, seasonal and flood 120 signatures are recorded, with organic-rich layers characterized by high terrigenous inputs associated 121 with pollen grains typical of the RR watershed vegetation (Beaudouin et al., 2005; Fanget et al., 2013). 122 123 According to the same authors, flood events create distinct sedimentary deposits, which are superimposed to long-term trends in accumulated sediments, including climatic and man-made changes 124 125 in RR (channelization, damming, reforestation, etc.).

On the GoL shelf, storms and dense shelf-water cascading events prevent long-term sediment 126 deposition (Guillen et al., 2006; Durrieu de Madron et al., 2008; Durrieu de Madron et al., 2023). The 127 general westward water mass circulation directs most of the export of suspended sediment towards 128 the southwestern exit of the GoL through re-suspension and deposition cycles along the inner shelf 129 induced by waves and an anti-clockwise circulation (Millot, 1991; Palanques et al., 2006; Durrieu de 130 Madron et al., 2008). This results in distinct depositional and erosional zones at the annual scale 131 (Estournel et al., 2023) and net westward transport of the sediment toward the shelf edge of the 132 westernmost submarine canyons. A part of the sediments entering the GoL canyons forms temporary 133 deposits in their upper/middle reaches, which trap particulate OM and associated trace elements 134 (Buscail et al., 1997). They are periodically resuspended during intense dense shelf-water cascading 135 events and flushed to deeper canyon reaches and further down to the continental rise, especially 136 through the Cap de Creus (CdC) Canyon (De Geest et al., 2008; Puig et al., 2008; Palanques et al., 137 2012; Stabholz et al., 2013). Thus, the CdC Canyon is the largest outlet of sediment temporarily 138 trapped on the GoL shelf, and consequently of uppermost importance for assessing the contamination 139 transfer from the industrialized Rhône valley to the northwestern Mediterranean deep ecosystems. 140 Nearby, the Bourcart Canyon (BC, Fig. 1) is a less active canyon infilled by sea-level fall and Last 141 Glacial Maximum-derived sediments (Gaudin et al., 2006). 142

On the outer shelf, upper slope, interfluves, and the continental rise, sediments have
accumulated during the last sea-level fall and ensuing stillstand. Coarse-grained bioclastic carbonates
have accumulated on the outer shelf (e.g., Rabineau et al., 2005) and submarine canyon heads
(Gaudin et al., 2006), fine-grained prodeltaic mud on the upper slope, and the canyon interfluves
(e.g., Tesson et al., 1990), and detrital lithogenic sediments at the base of the slope (e.g., Droz et al.,

2006). Beyond about 1700 m water depth, the continental rise is mainly occupied by two large 148 sediment bodies, the Pyreneo-Catalan Sediment Ridge and the Rhone Deep Sea Fan. They consist of 149 heterogeneous material mainly deposited during low stands of the sea through gravitational processes 150 (turbidites and mass transport deposits) (e.g., Droz et al., 2001). Acoustic images of the sea-floor and 151 shallow cores show that some turbiditic activity persisted during the Holocene (last 10 ka), as well as 152 some erosion (Dennielou et al., 2006; 2009; Lombo Tombo et al., 2015). Seaward at the canyon 153 154 mouths and lobe areas, sediments are characterized by superficial heterogeneous sandy material intercalated in hemipelagic carbonate ooze, although in some regions, over-consolidated muds are 155 156 present (e.g., Droz et al., 2001; Dennielou et al. 2009). These sedimentary facies are not documented in terms of anthropogenic imprints. Recent modeling of sediment transport on the GoL shelf and 157 158 slope confirms the current knowledge of the pluri-annual characteristics of the shelf sediment dynamics which includes the massive storage of sediment at the RR mouth, the accretion of the mid-159 shelf mud belt, the sediment transfer through the CdC Canyon, and the magnitude of sediment 160 accumulations (Estournel et al., 2023). 161

162

163 **3. Methods**

164 **3.1.** Sampling

Twenty-one sediment cores were collected in the RR prodelta, continental shelf, CdC Canyon and 165 BC canyons, and the continental rise (Fig. 1) using various interface- and box-corers. In addition, we 166 used a Kullenberg piston corer to have access to longer cores. Information on sampling dates, 167 locations, water depths, and lengths of the cores are given in Supplementary Information (Table 168 SI.1). The cores were sliced every 0.5 or 2 cm from the surface to 100 cm, then every 4 cm down to 169 the bottom of the cores. Subsamples were frozen (-18 $^{\circ}$ C), freeze-dried, and stored under cold (+4 $^{\circ}$ C) 170 and dark conditions until analysis. Additional 196 surface sediments (0-2 cm) were collected with an 171 Ekman grab sampler in the nearshore areas as a part of the French monitoring network database 172 (RNO/ROCCH website) and were subjected to similar treatments before analyses. 173

Time series of settling particles were collected along the GoL continental rise (Stas. I and L) at 20 m above the bottom and at the head of the CdC Canyon (Sta. HD) at 30 m above the bottom (Fig. 1) using Technicap® sediment traps PPS53 and PPS3 models, respectively. The distance from the bottom was chosen to reduce the flux of particles coming from local resuspension, which could interfere with the signal (i.e., composition) of downward particles settling through the water column.

- 179 Nine samples were collected in traps I and L in spring 2008, and 25 in trap HD from autumn 2004 to
- spring 2005. Station coordinates, water depth, and details about the mooring are given in
- 181 Supplementary Information (Table SI.2). Sediment trap cups were filled with buffered Hg-free
- 182 formaldehyde; the collected material was stored at +4 °C after sieving through a 1 mm nylon mesh to
- retain the large swimming organisms that occasionally enter the traps during sampling. It was then
- 184 precisely divided into sub-samples for subsequent analyses using a wet sample divider (WSD-10,
- 185 McLane®). A subsample from each trap was freeze-dried and stored in the dark until analysis.

186 **3.2.** Dating and age models

- 187 The dating of cores has been established based on ²¹⁰Pb and ¹³⁷Cs vertical profiles in combination
- 188 with sedimentological proxies (Fanget et al., 2013). These authors also used one ${}^{14}C$ date for the
- 189 bottom of core RHS-KS57. Sedimentation rates have been calculated using both constant flux-
- 190 constant sedimentation (CFCS) and constant initial concentration (CIC) models (Appleby and
- 191 Oldfield, 1978) based on ²¹⁰Pb activities measured according to Radakovitch and Heussner (1999).
- Published SR values are presented in Table SI.3 and unpublished data are detailed in SI.1, with the
 periods covered by each core.

194 **3.3.** Chemical analyses

Total carbon (C_t), organic carbon (C_{org}), and total nitrogen (N_t) were determined using freeze-dried and homogenized subsamples of sediments with an elemental analyzer (Model CN 2000, LECO®) after acidification with 2 M HCl (overnight, at 50°C) for C_{org} to remove carbonates (Cauwet et al., 198 1990). The precision (6 replicates of a sample) for C_{org} and C_t analyses was 2 %, and 0.3 % for N_t. Concentrations are expressed as the weight percent of dry sediment (% dry weight). Calcium carbonate content was calculated from mineral carbon (C_t- C_{org}) using the molecular mass ratio CaCO₃:C = 100:12.

Sub-samples for total Hg (HgT) determinations were freeze-dried; sediment aliquots (~50-100 mg) were weighed in Ni boats and loaded in a semi-automatic Hg analyzer (AMA-254, Altec®) according to Guédron et al. (2011). Within this instrument, the samples are first heated in a furnace at 550 °C under an atmosphere enriched in O_2 and the produced elemental Hg vapor is trapped onto a gold amalgamation device. This Hg is subsequently thermally (600 °C) released from the trap as an instant pulse and quantitatively measured by atomic absorption spectrophotometry. Our analytical precision, appraised from replicate measurements (n = 16) of the certified reference material (CRM) MESS-3, a marine sediment certified for total metal content from the National Research Council of Canada (0.091 \pm 0.009 μ g g⁻¹), was 8 %; the accuracy, expressed in terms of the recovery rate of the CRM, was 109 %, and the detection limit, defined as 3 times the standard deviation of 6 blanks, was 0.007 μ g g⁻¹. We report the HgT concentrations in the sediment samples on a dry weight basis after correction for the salt content of the sediment approximated from the measured porosity value of each sample and the water column salinity.

Monomethyl Hg (MMHg) determinations were performed by isotopic dilution, derivatization 215 (propylation), and gas chromatography-inductively coupled plasma mass spectrometry (GC-ICP-MS) 216 (Monperrus et al., 2005). This method was slightly modified by Abi-Ghanem et al. (2011) for marine 217 sediments. A known quantity of MM²⁰²Hg (the CRM ERM-AE670 from the European Commission) 218 was added to the sediment aliquot (~300mg). The MMHg was extracted using 6M HNO₃ (Suprapur, 219 Merck®), and propylated with 100µL of 4% solution of sodium tetrapropylborate (Galab®). The 220 propylated MMHg was then extracted into 300 µL of iso-octane and the detection was carried out by 221 GC-ICP-MS (GC-Focuswith X-series, Thermo Electron®). The detection limit (3 times the standard 222 deviation of 6 blank values) was better than 15 %. The accuracy, expressed in terms of the recovery 223 rate of the CRM IAEA-405 (5.49 ± 0.30 ng g⁻¹), an estuarine sediment certified for MMHg, was 104 224 % and the precision (6 replicates of the CRM) was 0.02 ng g⁻¹. Aluminum (Al) concentrations were 225 determined by atomic absorption spectrophotometry (SpectrAA 600, Varian) after the total 226 dissolution of the sediment with a mixture of HCl, HNO₃, and HF in hermetically sealed Teflon 227 (PFA) reactors according to the protocol described by Chiffoleau et al. (2004). 228

229 3.4. Mercury inventories

The calculation of the anthropogenic Hg (Hg_{anthr}) accumulated in the GoL sediments during the 230 Industrial Era (i.e., post AD 1850) has been performed by summing for each core the amount of 231 Hganthr calculated in each sedimentary layer for which we obtained Hg concentrations, then by 232 combining the results obtained for each of individual regions (proximal and distal deltas, inner and 233 outer shelves, CdC Canyon, and continental rise). The Hganthr concentrations were calculated as the 234 difference between measured Hg (HgT) and the pre-industrial Hg concentration in the same core 235 (Table SI.4). The areas of each region are taken from the scientific literature (Estournel et al., 2023), 236 and the proximal prodelta area is defined by an envelope of 3 km on either side of the mouth of the 237

Rhône River between the isobaths 10 and 40 m, whereas the distal part by an envelope between 40
and 100m. The Hg_{anthr} inventories for each core are calculated as

240
$$\sum_{k=0}^{n} {n \choose k} \rho \text{ [Hg anthr] V } (1-\beta)$$

with ρ the density, β the porosity, V the volume of the layer, and [Hg_{anthr}] the concentration of the anthropogenic (post-AD 1850) Hg in the layer, n being the number of layers in the core. Hg background is the pre-industrial Hg concentration.

- 244
- 245 **4. Results**

246 4.1. Mercury in surface sediments

247 4.1.1 Lagoons and inner-shelf areas

The results presented in this section concern the surface sediment (0-2 cm) collected within the near-248 shore zone by depth < 50 m all along the GoL coasts from the Spanish-French border to the Cap 249 Sicié, West of Toulon (Suppl. Info. Fig. SI.1) and consist of 196 sediment grab samples that include 250 harbors and lagoons. The HgT concentrations ranged from low ($< 0.01 \ \mu g \ g^{-1}$) to very high values 251 (up to 4.90 μ g g⁻¹), consistent with the nature of the bottom which includes both erosion and 252 accumulation zones, with pristine and human-impacted levels, respectively (Fig. SI.1). Seventy-five 253 percent of the concentrations ranged from 0.01 to 0.20 μ g g⁻¹ with a mean of 0.08 \pm 0.02 μ g g⁻¹ which 254 is comparable with the Hg levels found in other near-shore areas of the Mediterranean (e.g., 255 Barghigiani et al., 1996; Di Leonardo et al., 2006). The highest concentrations were found in the 256 harbor area of Marseille. 257

258 4.1.2. Rhône prodelta, shelf, slope, and continental rise

The means of HgT concentrations of the surface sediments of the proximal and distal parts of the Rhône Prodelta, the shelf, and the continental rise ranged from 0.06 to 0.29 μ g g⁻¹ (Table 1). These concentration levels were always higher than the levels measured at the base of the cores (data shown below) and attest to Hg enrichments. The highest mean HgT concentration was found in the Rhône prodelta region and the lowest on the shelf break and the continental rise. The sediments of the continental slope, including CdC Canyon, present intermediate values. Our results from CdC Canyon surface sediments (Table 1) are in the range of the HgT concentration published earlier for the same canyon and in its southern open slope, i.e., $0.071 \pm 0.010 \,\mu g \, g^{-1}$ (Durrieu de Madron et al., 2020).

267**Table 1.** Surface sediments (0-1 cm). Organic carbon, C/N, Ca, Al, and HgT (mean ± 1 standard deviation,268number of determinations in brackets). Rhône prodelta (RD_P: proximal part includes ME, 62C, and Stas. 1-4;269RD_D: distal part includes 61D, 94-21, and Sta. 5), Gulf of Lion shelf (SH_E: east part includes Sta. 6, PR12,270PR14, PR15, and PR18, I36, 95-19, TYR12; SH_W: west part includes Stas. 7-16, PR2-4, PR10-11), head of the271Cap de Creus Canyon (HD includes Stas. 17-23),) head of the Bourcart Canyon (STK119), Cap de Creus272Canyon (cores G and H), continental slope (KIGC25 and TYR20), and continental rise (cores I, L, and273KIGC1&2).

Core/						
Region	C _{org} (% d.w.)	C/N (at. Ratio)	Ca (%)	Al (%)	HgT (μ g g ⁻¹)	
Rhône proc	lelta					
RD _P	1.71 ± 0.14 (6)	10.9 ± 0.5 (4)	11.9 ± 2.9 (4)	5.32 ± 0.18 (5)	0.160 ± 0.032 (6)	
RD_D	1.56 ± 0.37 (3)	11.6 ± 0.6 (3)	-	5.53 ± 0.32 (3)	$0.289 \pm 0.076 \ (3)$	
Gulf of Lic	on shelf					
SH_E	1.06 ± 0.15 (7)	9.9 ± 0.6 (7)	-	$5.47 \pm 0.52 \ (8)$	0.171 ± 0.043 (8)	
SH_W	$0.89 \pm 0.36 (15)$	9.0 ± 1.0 (10)	9.3 ± 3.4 (10)	$5.37 \pm 0.59 \ (10)$	$0.075 \pm 0.037 \ (15)$	
Head of car	nyons					
HD	0.60 ± 0.26 (7)	8.9 ± 1.1 (7)	13.7 ± 3.4 (3)	5.06 ± 1.07 (7)	$0.060 \pm 0.036 \ (7)$	
STKI19	-	-	-	-	$0.055 \pm 0.007 \ (2)$	
Cap de Cre	eus Canyon					
G	0.71 ± 0.07 (2)	9.7 ± 0.5 (2)	10.8 ± 0.1 (2)	6.40 ± 0.20 (2)	0.104 ± 0.008 (2)	
Н	0.74 ± 0.03 (2)	9.6 ± 0.4 (2)	11.1 ± 0.1 (2)	6.11 ± 0.05 (2)	0.102 ± 0.005 (2)	
Continenta	l slope					
KIGC25	-	-	-	-	0.062 ± 0.002 (2)	
TYR20	0.69 (1)	-	-	4.2 (1)	0.141 ± 0.011 (3)	
Continental rise						
Ι	0.46 ± 0.02 (2)	10.0 ± 0.1 (2)	17.0 ± 1.9 (2)	4.53 ± 0.68 (2)	0.056 ± 0.007 (2)	
L	0.39 ± 0.02 (2)	11.2 ± 1.3 (2)	20.6 ± 0.6 (2)	3.60 ± 0.23 (2)	0.072 ± 0.011 (2)	

-

-

274

275 **4.2.** Mercury in sediment traps

-

-

276	The HgT concentrations of samples collected in the sediment trap at the head of CdC Canyon (Trap
277	HD, Fig. 1; Table SI.2) varied from 0.05 to 0.11 μ g g ⁻¹ . The means of HgT, Al, Ca, C _{org}
278	concentrations, and C:N atomic ratios are given in Table 2. Temporal variations of these parameters,
279	the sand proportion, and $\delta^{13}C$ are illustrated in figure 2. From October 2004 to January 2005, HgT
280	concentrations remained fairly constant but dropped down during March 2005, then concentrations
281	increased to reach a level similar to the beginning of the sampling period. These variations are
282	parallel to those of C_{org} and inverse to those of Ca, the proxy for carbonates, and inverse with the
283	sand proportion (Fig. 2). In March, the increase in coarse material, low C_{org} , and high Ca
284	concentrations suggest the input of carbonate decomposed material. On the contrary, from April 2005
285	to the end of May, low C/N and high δ^{13} C values indicate the input of more recent biogenic marine
286	particles (Fig. 2). On the continental rise (traps I and L), the time series were limited to 9 samples
287	collected in spring 2008 (from 28 March to 6 June and from 4 April to 4 July for Stas. I and L,
288	respectively). The particles collected were carbonate and OM-rich (Table 2), which suggests a
289	biogenic origin, consistent with the increasing marine influence on the continental rise compared to
290	the shelf area (see section 2); this biogenic marine material has HgT average concentrations
291	significantly higher (t-test, $p < 0.01$) than at Sta. HD (Table 2).

292	<i>Table 2.</i> Sediment traps (moored 20 m above the bottom). Organic carbon, C/N, δ^{13} C, Ca, Al, and HgT (mean
293	± 1 standard deviation, number of determinations in brackets). (*) The HgT mean differs from the two others
294	(<i>t-test</i> , <i>p</i> <0.01).

	C_{org} (%)	C/N _{at}	Ca (%)	HgT (µg g ⁻¹)	HgT flux (µg m ⁻² a ⁻¹)
HD	$\begin{array}{c} 1.46 \pm 0.09 \\ (25) \end{array}$	9.3 ± 0.7 (25)	11.1 ± 1.39 (25)	0.089* ± 0.024 (25)	637
Ι	3.43 ± 0.71 (9)	7.4 ± 0.9 (9)	24.8 ± 3.0 (9)	0.123 ± 0.008 (9)	25
L	3.46 ± 0.68 (9)	7.8 ± 1.4 (9)	20.8 ± 2.9 (9)	0.120 ± 0.023 (9)	22

295

296 **4.3.** Mercury in the sediment cores

KIGC2&5

In the RR prodelta, six cores were collected at depths from 20 m (ME) to 98 m (61C) (Fig. 1). The 298 locations, water depth, core length, type of corer, and date of sampling are indicated in Suppl. Info. 299 (Table SI.1). The SRs (Table SI.3) varied largely decreasing seaward from 20-60 cm a⁻¹ in the 300 proximal prodelta area to 0.2-0.6 cm a⁻¹ at 20 km away seaward (Zuo et al., 1997; Radakovitch et al., 301 1999; Charmasson et al., 1998; Beaudouin et al., 2005; Fanget et al., 2013; Miralles et al., 2005). In 302 the 32-cm long ME, the Hg concentrations are quite homogeneous ranging from 0.19 to 0.27 μ g g⁻¹ 303 and averaging $0.23 \pm 0.03 \ \mu g \ g^{-1}$ (n = 13); this core located near the mouth of the RR gave access to 304 the sediments accumulated during the year before the collection in September 2011. The surfaces of 305 the piston cores RHS-KS22 and RHS-KS57 were perturbed during the sampling. The former was 835 306 cm long and the second 770 cm (Fig. 1). Core RHS-KS22, collected in the proximal prodelta at 0.65 307 km South of ME, by 42 m water depth, gave access to a time window of AD 1953-2008 (Fanget et 308 al., 2013). Core RHS-KS22 was 200 m seaward from another piston core (KTR05, 738 cm long) 309 collected in 1992 (Cambon et al., 1997), for which an SR of 17.5 cm a⁻¹ gives access to sediments 310 deposited after AD 1960 (Beaudouin et al., 2005). Based on the same assumptions and the ¹³⁷Cs 311 distribution, the SR of core RHS-KS22 is ca. 16 cm a⁻¹. The HgT concentrations in core RHS-KS22 312 vary widely from 0.08 to 0.77 μ g g⁻¹ averaging 0.29 \pm 0.15 μ g g⁻¹ (n = 84). The general pattern of the 313 HgT concentration profile with depth in Core RHS-KS22 (Fig. 3a) indicates a steady increase with 314 increasing depth, superimposed by high-frequency variations depending on the grain size distribution 315 of the sediments. Low HgT concentrations occurred within the sandy layers especially for depths ca. 316 350 and 755 cm, whereas high HgT concentrations are related to high RR discharge periods (Suppl. 317 Info., Fig. SI.2). Core RHS-KS57, collected by 79 m depth 2.3 km south of RHS-KS22, allows 318 assessing the Hg deposition of the last four centuries (Fanget et al, 2014). The HgT concentrations in 319 core RHS-KS57 varied widely from 0.02 to 0.79 μ g g⁻¹ (n = 200). The HgT profile date is illustrated 320 in Figures 3a and 4. Noteworthy is that the HgT concentrations started strongly to increase at the 321 beginning of the XXth Century and peaked during the AD 1960-70 decade. In cores 61C, 62C, and 322 94-12, HgT concentrations vary from 0.19 to 0.75 μ g g⁻¹ (n = 59) and also peaked during the decade 323 AD 1960-70 (Fig. 3b). 324

325 *4.3.2. Gulf of Lion shelf (cores I36, 95-19, TYR-12, 95-21, TYR-23, 95-9A, KIGC25, TYR20)*

Six box-cores were collected along the GoL shelf, west of the RR, between Rhône prodelta and the head of the CdC Canyon (Fig. 1). HgT concentrations converged to $0.03 \ \mu g \ g^{-1}$ in the deepest parts of all the cores (Fig. 5a). In the upper part of the 6 cores, the most striking feature was the higher HgT levels in cores close to the Rhône prodelta, namely cores I36, 95-19, and TYR12; they ranged between 0.15 and 0.20 $\mu g \ g^{-1}$, whereas more westward they were close to 0.10 $\mu g \ g^{-1}$. In addition, the maximum concentration values of HgT decreased steadily westward from 0.21 $\mu g \ g^{-1}$ (I36, TYR12), 0.12-0.17 $\mu g \ g^{-1}$ (95-19, 95-21), to 0.08-0.10 $\mu g \ g^{-1}$ (TYR23, 95-9A).

Located in interfluves of GoL submarine canyons, cores KIGC25 and TYR20 (Fig. 1) exhibited 333 profiles of contrasting HgT distributions (Fig. SI.3, Suppl. Info.). HgT distribution in core KIGC25 334 showed a homogeneous layer from surface sediment to 10 cm averaging $0.06 \pm 0.01 \ \mu g \ g^{-1}$ and below 335 a very smoothed signal decreasing down to 0.014 μ g g⁻¹ at 70 cm. On the other hand, the distribution 336 in the short core TYR20 exhibited a sharp decrease from 0.15 at the surface to 0.02 μ g g⁻¹ at 12 cm 337 depth. These patterns suggest a massive input of material in a short period for KIGC25 and a rather 338 slow, more regular, sediment accumulation for TYR20. No age models are available from these cores 339 and the patterns of the vertical distribution suggest very variable sedimentary conditions and 340 sediment sources on the interfluve. 341

342 4.3.3. Canyons (cores G and H) and continental rise (cores I, L, and KIGC2 & 5, Fig. 6)

In the CdC Canyon sediments HgT concentrations range from 0.02 to 0.12 μ g g⁻¹ and the two profiles 343 were similar (Fig. 5b), with increasing concentrations at the beginning of the XIXth Century and 344 maxima occurring between AD 1950 and 1980 (Fig. 5b). The surface sediments were homogenous 345 over the upper 3.5 cm, averaging $0.11 \pm 0.01 \ \mu g \ g^{-1}$ in the AD 1994-2002 period. On the GoL 346 continental rise (cores I and L), HgT concentrations ranged from 0.03 μ g g⁻¹ at the base of the cores 347 to 0.08 μ g g⁻¹ at the surface (Fig. 6) and their temporal evolutions were similar during the period AD 348 1800–1970, showing a steady increase with time. However, in the youngest deposits, HgT 349 concentrations diverged; they continued to increase toward the surface in Core L, whereas a sub-350 surface minimum appeared on the Core I profile (Fig. 6). For the most distal collected cores (KIGC2 351 & 5, Fig. 1), and for which no age model was available, we observed high HgT contents in the first 8 352 cm below the surface followed by almost constant values (0.03 μ g g⁻¹) down to the bottom of the 353 core (Fig. 6b). 354

355 4.4. Monomethyl mercury

MMHg concentrations have been determined in 7 sediments cores including those from the Rhône prodelta (RHS-KS57, 61C, 62C), the GoL shelf (I36), the CdC Canyon (H and G), and the continental rise (L). In addition, surface sediment from the GoL shelf and material collected in the sediment traps I and L were also analyzed for their MMHg content. The overall average for the 370 samples analyzed (\pm one standard deviation) is 0.56 ± 0.62 ng g⁻¹ (i.e., 0.3% of the HgT), ranging on more than two orders of magnitude from 0.01 to 3.20 ng g⁻¹.

362

363 **5. Discussion**

364 5.1. Tracing Hg: terrestrial vs marine sources and transport

The geographical gradients of Hg concentrations highlight the sources of Hg-enriched particulate 365 material distributed all along the GoL sediments. Recent simulation using based on a 366 hydrosedimentary model (Estournel et al., 2023) shows the (i) massive sediment accumulation near 367 the Rhône prodelta, (ii) the net sediment advection westward through resuspension, (iii) the accretion 368 along the mid-shelf, and (iv) the impact of dense shelf water cascading on sediment resuspension and 369 erosion inside the Cap de Creus Canyon (see section 2). Here we show that the Hg sedimentary 370 distribution is consistent with the general pattern of the sediment dynamic in the GoL, and in 371 particular with the transfer of particles from the coast towards deeper parts of the margin during 372 dense shelf water formation events and their subsequent cascading (Durrieu de Madron et al., 2023). 373

374 5.1.1. The Rhône River as the main Hg source

The highest HgT concentrations have been measured in lagoons, in the inner shelf, harbors, and

especially in the Rhône prodelta region. On the shelf, the maximum concentration values of HgT 376 decreased steadily westward from 0.21 μ g g⁻¹ (I36, TYR12), 0.12-0.17 μ g g⁻¹ (95-19, 95-21), to 0.08-377 0.10 µg g⁻¹ (TYR23, 95-9A) (Fig. 1, Fig. SI.1) with significantly higher Hg in the eastern part of the 378 shelf compared to the western part (*t*-test, p < 0.01, Table 2). This implies that the main Hg source for 379 the whole area is the RR, which is a sort of truism for one of the most industrialized rivers in Europe 380 documented for its Hg contamination (Poulier et al., 2019). This marked trend likely is consistent 381 382 with the increasing proportion of material from catchments of Languedoc rivers in the western part of the GoL compared to the eastern part (Révillon et al., 2011). 383

384 5.1.2. Contrasting Hg accumulation on continental shelf and slope

Low HgT values were encountered in surface sediment at the head of the canyons (HD and STKI19), in 385 environments where resuspension and ephemeral sediment deposition prevail (Palanques et al., 2012), 386 387 making unlikely long-term sedimentary accumulation, a hypothesis consistent with the conclusion by Courp and Monaco (1990). Sta. STKI19 is located in the distal domain of the head of BC (478 m), 388 which constitutes a bypass or erosive area as fine-grained sediments are winnowed away by the strong 389 currents (Gaudin et al., 2006). Similarly, the head of CdC Canyon contains coarse material (DeGeest et 390 391 al., 2008), which is usually associated with low Hg content (i.e., Vane et al., 2020). However, a relatively high mean concentration for the continental slope sediments was found (Sta. TYR20); this 392 HgT value is associated with a high Corg concentration and low lithogenic content (Table 2). On 393 continental rise stations, HgT concentrations along the continental rise are as low as the sediments at 394 the head of the CdC Canyon with an overall mean of $0.062 \pm 0.014 \,\mu g \, g^{-1}$. There, low C_{org}, high C/N, 395 high Ca, and low Al values of surface sediment suggest a more mineralized OM and an increasing 396 proportion of carbonates relative to lithogenic material, which testifies to the increasing importance of 397 biogenic material from the water column in the seaward direction. 398

399 5.1.3. *Hg transport: role of organic matter and cascading*

400 In the sediments trap samples collected at Stas. HD, I, and L, the relationship between Hg and OM allows us to highlight the Hg transport. The Hg vs Corg relationship is well described by an 401 asymptotic shape (Fig. 7a). This pattern reflects two different origins for the material collected (Fig. 402 SI.4). First, particles with low C_{org} (<1%) and HgT (<0.13 µg g⁻¹) concentrations are those of the 403 404 material trapped at Sta. HD during the cascading event recorded in winter/spring 2005, which brought resuspended material (Canals et al., 2006; Puig et al., 2008; Tesi et al., 2010; Stabholz et al., 405 2013; Durrieu de Madron et al., 2023) mostly composed of carbonate broken shells and OM of 406 terrigenous origin as indicated by the low δ^{13} C values (Fig. 2). In a study on the same trap material, 407 408 these carbonates have been shown to be depleted in several trace elements compared to the clays (Cossa et al., 2014a); present results show that it is also the case for Hg. Secondly, for C_{org} content > 409 1%, i.e., outside of the cascading period, HgT concentrations remained relatively stable with small 410 variations between 0.09-0.13 μ g g⁻¹, in association with finer material (Fig. 2). In addition, during the 411 post-cascading spring period, more biogenic marine material, as testified by high δ^{13} C (Fig. 2), was 412 collected in the trap with similar Hg contents to the material collected before the cascading event. 413 This phenomenon may result from the Hg uptake in the water column by biogenic material formed in 414 the euphotic zone which settled in the station HD trap. Furthermore, at the sediment traps moored on 415

the continental rise during the year 2008 (Stas. I and L), high C_{org}, Ca, and low C/N values indicate
higher marine inputs, which come with average HgT concentrations significantly higher than at the
head (Sta. HD) of the CdC Canyon (Table 2).

419 In summary, the biological pump seems to scavenge the Hg present in the water column and quantitatively delivers it to the traps deployed near the seafloor in deep-sea environments. Such a 420 421 process has already been proposed by Gehrke et al. (2009) for Hg transport to the sediments during the mid-Pleistocene in the western Mediterranean. It can be inferred that in the lower 20-30 m water 422 column above the bottom (the nepheloid layer) two types of particles, and their associated Hg, settle 423 down: (i) autochthonous biogenic ones brought by vertical transfer and (ii) reworked material from 424 the shelf advected through cascading and other near-bottom transport processes. In terms of transport, 425 the advective Hg flux through the CdC Canyon (637 μ g m⁻² a⁻¹) is 25 times more intense than the 426 vertical flux on the continental rise (24 μ g m⁻² a⁻¹) (Table 2). Indeed, at the head of the canyon, 28% 427 of the total downward Hg flux occurred during the cascading period which occupied less than 15% of 428 the total sampling period. 429

430 5.1.4. Meanings of the various Hg-OM relationships

The role of OM as an important carrier of Hg in the GoL sediments is evidenced by our results. 431 Indeed, the overall correlation coefficient between Hg and Corg in sediments and material from traps 432 is significant ($R^2 = 0.20$, n = 545, p < 0.01, Fig. 7, Fig. SI.5) as in many other aquatic environments all 433 over the world (e.g., Clifton and Vivian, 1975; Schäfer et al., 2006; Hare et al., 2010; Sanei et al., 434 2014). However, the Hg:Corg ratios stretched over more than one order of magnitude, with higher 435 436 ratios during the Industrial Era than before AD 1850 and decreasing seaward (Table 3) testifying to diverse local and temporal situations. In surface sediments of the entire GoL, the correlation between 437 HgT and C_{org} is of linear type ($R^2 = 0.54$, n = 29, p < 0.01) with a positive regression coefficient of 438 ~ $0.1 \cdot 10^{-4}$. Considering the entire sedimentary columns, the scatterplot exhibits different 439 relationships depending on the location and period (Fig. 7b and c). Linear HgT vs Corg relationships 440 are highly significant in most of the zones, but regression coefficients largely differ from negative 441 values to positive ones (from $-0.63 \cdot 10^{-4}$ to $+1.09 \cdot 10^{-4}$, Table 4). This diversity of relationships is 442 explained by the fact that, despite the proven role of OM in Hg transport, the input functions of Hg 443 and Corg differ over time; in other words, Hg-Corg relationships are disrupted by the time variations of 444 445 anthropogenic Hg. For example, in the sediment core of Sta. 94-21, where a decrease of Hg inputs

446	was evidenced (Fig. 3b), the Hg and C_{org} are inversely correlated, whereas in surface sediments
447	(SHw, HD) they are positively correlated with the highest R^2 (Table 4 and Fig. 7c). In Core RHS-
448	KS57 the HgT concentrations cover various ranges depending on the date of the depositions.
449	Significant relationships were observed during the periods of anthropogenic Hg inputs since AD
450	1850, namely from AD 1850 to 1897, when the increase of Hg relatively to C_{org} was low (regression
451	coefficient +0.3 $\cdot 10^{-6}$, Fig. 7c), and between AD 1897 to 1962 (the peak of Hg contamination) but
452	multiplied by a factor of 5 (regression coefficient +1.6 \cdot 10 ⁻⁶ , Fig. 7b). Keeping the C _{org} inputs
453	constant, this would imply that anthropogenic Hg contamination in the Rhône prodelta has hastened a
454	first time around AD 1850, but augmented especially at the beginning of the XX th Century. Before
455	the Industrial Era (prior to AD 1850), the HgT signal in the sediment was independent of the OM
456	content (Fig. 7c), in a similar way as observed in trapped material (Fig. 7a). This implies that, within
457	the narrow C_{org} range (0.4-0.6%), the HgT availability in the RR waters was the limiting factor to a
458	Hg-enrichment of the OM. Still in the same core (RHS-KS57), during the anthropogenic Hg decrease
459	period (i.e., after AD 1962), there is a total decoupling of Hg and OM content (Fig. 7b), since
460	organic-rich young deposits bring with them less and less Hg-contaminated particles.

461	Table 3 . HgT:Corg	(mass ratios x 10 ⁻⁴	<i>^t</i>) in sediments	from various	parts of the GoL. 1	N: number of samples.

Area	Core	Mean \pm 1 standard deviation (min-max), N
Rhône Prodelta	RHS-KS57-22, 94-21 (Industrial Era)	$0.351 \pm 0.257 \ (0.082 - 1.155), 170$
Rhône Prodelta	RHS-KS57 (pre-industrial period)	0.079 ± 0.014 (0.0530 –0.136), 79
Shelf	95-9A, 95-19, 95-21, TYR91	$0.119 \pm 0.106 \ (0.029 - 0.705), \ 64$
CdC Canyon	G & H	$0.124 \pm 0.045 \ (0.036 - 0.189), 53$
Continental rise	I & L	0.103 ± 0.032 (0.043 – 0.172), 39

In summary, two sources for Hg in the GoL sediments are evidenced, continental and marine. The former derives from rivers and is dispersed on the shelf and transferred to depths *via* submarine canyons, with some contribution of eroded material from the shelf. Active Hg transfer from the shelf sediment to the deeper parts of the margin occurs during the cascading events associated with dense water formation. Seaward, the particulate Hg export is associated with marine Hg inputs from atmospheric deposition, scavenged by the biological pump and reaching the sediments with the settling material. During these particle transport processes, in part controlled by the particulate OM transport, Hg overcomes phase change reactions. In this regard, it is worthwhile pointing out that the material collected in the traps was Hg-enriched, with a factor of 1.5-1.9, compared to the surface sediments below, whereas similar enrichment was much higher for the C_{org} (2.5-8.0). This suggests that during the intense OM mineralization in the benthic boundary layer before its burial into the sedimentary record, the Hg is not fully mobilized and that a large proportion is reabsorbed.

475 **Table 4.** $HgT(\mu g g^{-1})$ versus C_{org} (%) relationships in sediment cores. RD_P and RD_D : Rhône prodelta proximal 476 and distal parts; SH_E and SH_W : GoL shelf eastern and western parts; HD: Head of the CdC Canyon. NS: non-477 significant. In surface sediments, R^2 is 0.54, the regression coefficient +0.1009, and the origin +0.0234 478 (p < 0.01).

Zone	Core	Regresson coefficient (Slope)	Origin	\mathbb{R}^2	р
Rhône prode	elta				
RD _P	RHS-KS22	-	-	0.03	NS
RD _P	RHS-KS57	+1.0852	-0.4138	0.43	< 0.01
RD _D	94-21	-0.6289	+1.4744	0.60	< 0.01
Gulf of Lior	n shelf				
SH_E	surface	-0.0974	+0.3146	0.71	< 0.01
SH_W	surface	+0.1441	-0.0122	0.88	< 0.01
SH_W	95-21&9A	+0.1111	-0.0827	0.37	< 0.10
Cap de Creu	is Canyon				
HD	surface	+0.13334	-0.0194	0.92	< 0.01
Canyon	G & H	+0.2752	-0.0897	0.65	< 0.01
Continental	rise				
Rise	I & L	+0.1457	-0.0136	0.66	< 0.01

479

480 5.2. Chronology of Hg accumulation

481 5.2.1. Hg chronology in the prodelta sediments and coal emissions

Core RHS-KS57 permits a long historical record that goes back to the beginning of the XVIIth 482 Century. At the base of the core, HgT concentrations reach low values of $\sim 0.030 \,\mu g \, g^{-1}$ but, at this 483 stage, nothing indicates that this level, occurring in AD 1600, is representative of the pristine level of 484 the prodelta sediments. Rather the time trend in HgT and HgT:Corg ratios suggest that human 485 influence began well before the onset of the Industrial Era (insert, Fig 4a). As early as the second part 486 of the XVIIth, Hg concentrations grew from 0.03 (AD 1650) to 0.04 µg g⁻¹ (AD 1850), with most of 487 the increase between AD 1650 and AD 1700. Elbaz-Poulichet et al. (2011) already observed in a 488 sediment core from the Pierre-Blanche Lagoon, a Hg broad peak during the XVIIth Century, which 489 490 they attributed to the expansion of gold and silver amalgamation in Europe and particularly in the South of France (Cévennes). There, many auriferous rivers were exploited as soon as the Roman 491 492 period (Domergue et al., 2006). However, the Hg increase rate enhanced at the beginning of the Industrial Era and particularly ~AD 1900, then peaking during the AD 1960-70 decade followed by a 493 rapid decline at the end of the XXth Century and the first decade of the XXIth (Fig. 4a). The Hg 494 increase rate in core RHS-KS57 reached 25 times between AD 1850 and AD 1962 i.e., the date of the 495 maximum, with Hg concentrations varying from 0.04 μ g g⁻¹ to 1.02 μ g g⁻¹; this corresponds to an 496 increase rate of ca. 3% a⁻¹ (Table 5). The decrease between AD 1962 and the first decade of the XXIth 497 Century was more rapid (3.6% a^{-1}) allowing the HgT to drop down to 0.19 µg g^{-1} . This overall Hg 498 time trend resembles the evolution of coal consumption in France which started ca. AD 1830 and 499 culminated in the sixties with two mega drops during the two world wars of the XXth Century (Conus 500 and Escudier, 2006). Such time trends have already been observed for several metals in the same 501 core, especially for Pb, tracer coal residues and coal-burning emissions, and Zn (Core RHS-KS57, 502 Cossa et al., 2018a), and in sediment cores collected in the Rhône River (Ferrand et al., 2012). 503 Parallel profiles between Hg and Pb were also observed in Mediterranean sediments from a lagoon 504 nearby (85 km west) the Rhône mouth (Elbaz-Poulichet et al., 2011) to the Levantine margin of the 505 eastern basin (Azoury et al., 2013). At this latter location, Hg and Pb contaminations were associated 506 with the presence of polyaromatic hydrocarbons from combustion origin. These coincidences 507 strongly suggest a common coal-burning source for Hg and Pb. Coal consumption in France started 508 ca. AD 1820 and gradually increased to reach 60 000 Tg at the beginning of the XXth Century, 509 culminating ca. 80 000 Tg in the sixties, then dropping down until the end of the Century (Suppl. 510 Info. Fig. SI.6; Conus and Escudier, 2006). In addition, French coal consumption during the XXth 511 Century crashed during the two World wars (Fig. SI.6). The HgT concentrations in the sediments of 512

Core RHS-KS57 follow a similar time-trend, starting to increase in the second part of the XIXth 513 Century for a 100-years long period and culminating in the sixties, then decreasing progressively 514 until the end of the XXth Century (Fig. 4a). Short-term variations are superimposed to this broad 515 pattern. After the first steady increase, HgT concentrations stood between AD 1900-1920, a period 516 which comprises the First World War, and then increased again until AD 1925, followed by a drop 517 covering AD 1926-1943, a period which includes the Great Recession in Europe and the first part of 518 519 the Second World War. Interestingly, during the First World War, while most of the French coal production crashed, the Cevennes mining (South of France), which fed the coal consumed in the 520 521 entire Rhône Valley, continued to increase between 1914 and 1920 (Chancerel, 2012). This situation is more than likely the reason why the sedimentary Hg concentrations did not decrease during the 522 523 period 1914-1918 in line with the evolution of coal consumption in France (Fig. 4a). The Hg evolution between AD 1930-1943 coincides with the decrease in coal consumption which has started 524 ca AD 1930 and extended until 1943. The co-evolution between HgT and coal consumption 525 continued until the end of the beginning of the XXIth Century while France was still using several Tg 526 527 of imported coal mainly for energy production.

It is worthwhile pointing out that in Core RHS-KS57, Pb concentrations peak at the end of the 528 seventies (Cossa et al., 2018a), whereas Hg peaked ten years before (Fig. 4a). In addition to coal, 529 other sources of Pb (and Hg) exist. The various Hg vs Pb relationships allow sorting out these 530 sources depending on the period (Fig. 8a). Until the beginning of the XXth Century Hg and Pb 531 covaried with low regression coefficients (0.001-0.002), during the 1900-1970 period, Hg increased 532 steeply relative to Pb (regression coefficient 0.018), then Hg decreased tremendously and Pb 533 remained high (regression coefficient 0.006). After AD 1990, concentrations of both metals dropped 534 down, with a regression coefficient regaining its initial value. These variations suggest that during 535 the 1970-1990 period, a secondary source of Pb existed. Indeed, with the advent of the oil age, the 536 537 Pb has been more and more used as a gasoline additive, and its emission culminated in AD 1975, then decreased to cease in AD 2000 (Suppl. Info. Fig. SI.7a). The influence of Pb emission from 538 gasoline consumption has been recorded in the sediment cores from CdC Canyon as shown by the 539 low values of ²⁰⁶Pb:²⁰⁷Pb and ²⁰⁶Pb:²⁰⁸Pb isotopic ratios (Fig. SI.7b). The reason for the shift 540 541 between the maxima of Hg and Pb, therefore, resides in the multiplicity of recent Pb sources, which are illustrated in figure 8b. The low ²⁰⁶Pb:²⁰⁷Pb ratios (<1.175) indicate the gasoline source and 542 occur with constant Hg concentrations. ²⁰⁶Pb:²⁰⁷Pb ranging from 1.175 to 1.190 indicate coal sources 543

544 (Fig. SI.7b) and occur with high Hg concentrations (Fig. 8). In addition, Figure 8b allows us to

545 characterize HgT concentrations in pre-industrial Pb sediments ($^{206/207}$ Pb \geq 1.20), averaging 0.035 \pm

546 0.003 μ g g⁻¹ (n = 33) and 0.013 \pm 0.003 μ g g⁻¹ (n = 9) for riverine and marine sources, respectively,

547 two values that can be taken as reliable estimates of the pre-industrial Hg levels.

548	<i>Table 5.</i> Period covered by the cores and time trends observed from the HgT concentration profiles for the
549	various cores.

Station	Period (AD)	Hg time tr	rend (% a ⁻¹)
	_	Increase	Decrease
Rhône Prodelta			
RHS-KS22	1973 - 2008	_	2.0
RHS-KS57	1600 - 1850 1850 - 1963 1964 - 2008	0.3 3.0 -	 3.6
61C	1943 – 1963 1964 – 2008	1.2	2.8
62C	1963 - 2008	_	2.7
94-21	1943 – 1961 1962 – 1993	1.9	2.2
Gulf of Lion Shelf			
95-19	1925 - 1980	3.0	_
95-21	1925 -1970	2.5	-
Cap de Creus Canyon			
G	1850 – 1963 1963 – 2005	1.0	0.2
Н	1850 - 1963 1963 - 2008	1.2	0.5
Continental Rise			
Ι	1850 - 2005	0.5	-
L	1850 - 2005	0.4	_

The entire (835 cm-long) Core RHS-KS22 covers a 36-year-long period (AD 1972-2008) 551 552 which corresponds to the upper 90 cm of Core RHS-KS57. In this time interval, the main trend of Hg 553 concentrations is similar between the two cores (Fig. 3a), showing a decrease between the seventies and the time of core collections of roughly a factor of 3-5 depending on the core. This allows 554 555 calculating a Hg concentration decreasing rate of ca. 2% per year since the seventies (Table 5). Noteworthy, the Hg profile in the RHS-KS57 core exhibited roughly constant concentration since the 556 end of the nineties (Fig. 3), which may result from the mixing of the top of the sediment collected 557 with a piston corer. A detailed examination of HgT variations in Core RHS-KS22 indicates that low 558 Hg concentrations coincide with sandy layers (see especially depths 350 and 755 cm in Fig. SI.2). In 559 addition, besides the sandy influence, a positive correlation between the HgT concentrations and the 560 RR discharge, especially with the Durance tributary discharge ($R^2 = 0.44$, n = 83, p < 0.001) has been 561 found using the monitoring database of the French rivers (Hydrofrance web site). This relationship 562 suggests a possible effect of the resuspension of Hg-rich fine sediment of the RR with increasing 563 river discharge. 564

565 5.2.2. Repercussion in the prodelta sediments of the recent Hg decrease in the Rhône River

The three short box-cores (94-21, 61C, and 62C) collected in the distal part of the Rhône prodelta 566 (Fig. 1) allow documenting more accurately the Hg evolution of the second part of the XXth Century; 567 the values of their SRs range from 0.45 to 0.70 cm a⁻¹ (Table SI.3). Thus, the period covered by the 568 three cores starts at the end of the Second World War. Cores 94-21 and 61C showed the highest Hg 569 concentrations in the early sixties peaking at 0.75 and 0.58 μ g g⁻¹; the highest HgT concentration 570 (0.69 µg g⁻¹) was observed at ~AD 1962) (Fig 3b). The HgT concentrations rapidly decrease 571 consistently towards the sediment-water interface in the three cores, attaining at the sediment surface 572 (i.e., ~2008 AD) 0.19 and 0.28 μ g g⁻¹ in core 62C and 61C, respectively. Noteworthy, the higher HgT 573 concentration of core 61C corresponds to a homogenous layer probably resulting from the mixing of 574 the top 10 cm of the sediment, equivalent to \sim 20 years of deposition. From the three profiles (Fig. 575 3b), rates of Hg decrease in the last 46 years is 1.6 % per year, a similar rate as calculated for cores 576 RHS-KS22 and RHS-KS57. If the Hg decrease continues at the same linear rate, the pre-industrial 577 Hg level might be reached after ~20 years; however, the decrease does not seem to be linear and an 578 exponential model would probably be more appropriate to describe the Hg time trend since soils and 579

sediments of the RR basin are still Hg-enriched from the anthropogenic Hg left from the deposition of the Industrial Era. In brief, the Hg concentrations measured in the sediments of the six cores collected in the Rhône prodelta exhibit a 1.6-2 % annual decrease during the last 50 years. They also show that the most recently deposited sediments (AD 2008-2011) have a similar Hg concentration range (0.13-0.27 μ g g⁻¹) as the annual mean of Hg concentrations in the RR suspended particles collected near the river mouth (Arles), which consistently ranged from 0.1 to 0.2 μ g g⁻¹ for the period 2011-2016 AD (Poulier et al., 2019; Delile et al., 2022), in agreement with the Hg content of recent

587 deposits at RR mouth (RD_P: $0.16 \pm 0.03 \ \mu g \ g^{-1}$, Table 2).

588 5.2.3. Hg chronology in the slope and rise sediments

Canyon sediments receive inputs from the GoL shelf, especially during cascading events. Deep 589 cascading phenomena play a major role in the shelf export of particulate material, including metals, 590 as well as their redistribution in the basin by deep convection (Durrieu de Madron et al., 2023). In the 591 CdC Canyon sediments (cores G and H), HgT concentrations start to increase at the beginning of the 592 XIXth Century to culminate between AD 1950 and 1980 (Fig. 5b). The surface sediments are 593 homogenous over the upper 3.5 cm, averaging $0.11 \pm 0.01 \ \mu g \ g^{-1}$ in the AD 1994-2002 period. This 594 chronology matches that of core RHS-KS57 strongly suggesting that the CdC Canyon is the main 595 conduit for the exportation of particles from the RR. Hg concentrations in non-dated core STKI19, 596 collected in the BC, varied from 0.02 to 0.08 μ g g⁻¹ with a rapid change in HgT concentrations 597 between 29 and 30 cm (Fig. 5c). The X-ray imaging and the ²¹⁰Pb activity performed on the same 598 core (Gaudin et al., 2006) allowed identifying a 30-cm thick structureless upper sequence and a lower 599 sequence. The presence of Hg-contaminated sediments, associated with measurable ²¹⁰Pb activities. 600 only in the upper sequence of the sediments supports that the distal part of the BC head is subject to 601 the accumulation of modern sediments. In the absence of a real age model for this core, we are 602 603 constrained to hypothesize that this distal part of the head of BC has received a massive input of Hgenriched sediment, accumulated on the shelf break thru the Industrial Era during a period of dense 604 water cascading at the shelf edge, such as those described by Gaudin et al. (2006). Our results 605 support the conclusion of these authors that the modern sedimentary activity of BC is made of 606 alternative phases of deposition and erosion. 607

608 The ²¹⁰Pb inventories in continental rise sediments (cores I and L) suggest that they receive 609 most of their material from downward settling in the upper water column, but also from particles

episodically advected from the margin during deep cascading pulses (Tesi et al., 2010; Palanques et 610 al., 2012; Puig et al., 2013; Durrieu de Madron et al., 2023). The presence of planktonic material is 611 attested by the coarse carbonate material, including foraminifera and pteropods, in core I, and finer 612 planktonic-derived material in core L (Cossa et al., 2014a). The chronology of Hg deposition in core 613 I is parallel to that of core RHS-KS57 suggesting the influence of RR inputs on the continental rise 614 through the CdC Canyon. However, the time resolution obtained for core L does not permit access to 615 616 similar details, since the last 70 years are covered with only three measurements (Fig. 6a and b). Recent anthropogenic Hg inputs and bioturbation likely control the shape of the Hg concentration 617 618 increase toward the sediment surface. A similar interpretation can be applied to cores KIGC2 and 5, the upper 10 cm of which consisting of carbonated biogenic mud and SRs are in the order of 0.002 619 620 cm a⁻¹ (Dennielou et al., 2009). Thus, we can reasonably hypothesize that the HgT enrichment in the top of these cores on the continental rise sediments is due to anthropogenic Hg accumulated in the 621 Industrial Era (Fig. 6b) and that the Hg profiles are affected by biomixing. 622

623 5.3. Anthropogenic Hg: sources and quantification

The HgT concentration distributions observed in the near-shore surface sediments (Fig. SI.1) are 624 consistent with those of the most recent survey by Bouchoucha et al. (2018) which identifies the 625 Marseille harbor as a highly Hg-contaminated area of the GoL coast. The surface sediment collected 626 in the Marseille area presented elevated concentrations ranging from 0.30 to 4.90 μ g g⁻¹, with the 627 highest levels found in the sediments collected in front of the main outflow of the sewage of the city 628 629 of Marseille. These concentration levels exceed the Environmental Assessment Criteria for Hg in the sediments (0.20 µg g⁻¹) of the Convention for the Protection of the Marine Environment (OSPAR), 630 i.e., the Hg concentration in the environment below which no chronic biological effects are expected 631 to occur in marine organisms (Webster et al., 2009). Besides this extreme value, HgT concentrations 632 were higher than the pre-industrial levels and have to be considered Hg-enriched. They comprise 633 lagoons under local Hg inputs, such as the Thau lagoon near which cement and coal-gas plants have 634 been located. To provide an order of magnitude of the Hg-enrichment of surface sediments we have 635 calculated enrichment factors ($EF = (HgT/Al)_{surf} / (HgT/Al)_{base}$). For the regions defined in the Table 636 1 caption, apart from lagoons and harbors, the EF values increase from 1.5-3.7 on the continental 637 rise, to 2.3-4.7 in the CdC Canyon, 2.9-6.4 on the GoL shelf, and 6.3-10.7 in the Rhône prodelta, 638 pointing out the RR as the main source of these Hg-enrichments. The Rhône prodelta proximal (RD_P) 639

and the distal parts (RD_D) can be distinguished based on their Hg mean concentrations (t-test, p < 0.01, Table 2).

The inventories of the anthropogenic Hg accumulated during the Industrial Era (Hg_{anthr}) are 642 summarized in Table 6 and totalized an average of 152 Mg. Pre-industrial backgrounds Hg 643 concentrations, of 0.013 to 0.035 μ g g⁻¹ depending on the zone, have been subtracted in order to only 644 take into account the Hganthr fractions (Table SI.4). Put in perspective, this total amount, equally 645 distributed over the 150 years of the Industrial Era, gives a virtual rate of 1 Mg accumulated each 646 year. This figure is close to the current Hg accumulated annually in the sediments of the GoL (0.9 647 Mg a⁻¹ according to Cossa et al., 2018b). On the other hand, it is 0.5% of the Hg buried annually in 648 all the ocean margins (200 Mg a⁻¹ according to Outridge et al., 2018), which is huge for an area that 649 represents less than 1‰ of the total surface of the ocean margins. 650

Table 6. Quantities of Hg_{anthr} (Mg) accumulated in various parts of the sediment of the GoL and its continental
 rise. The calculation method is given in Material and Methods (section 3.4.) and Table SI.4.

Proximal prodelta	Distal prodelta	Inner shelf	Outer shelf	CdC Canyon	Continental rise	Total
63	33	10-25	6-30	1	20	132-172

653

654 **5.4.** Methylmercury sources

MMHg present in the surficial sediments may originate from MMHg borne with settling material. 655 However, there are enough pieces of evidence from which it appears that the MMHg concentrations 656 in aquatic sediments reflect the net microbiological methylation-demethylation rates within the 657 sediment itself (e.g., Parks et al., 2013). Here, MMHg concentrations were systematically positively 658 correlated to the HgT regardless of the location, with R² always statistically significant (p<0.01) 659 varying from 0.30 to 0.94 (Fig. SI.8). Noteworthy is that the slopes of the MMHg vs HgT 660 relationships were maxima with the particles from the sediment traps. Since MMHg is always less 661 than 1 % of the HgT, HgT can be used as a proxy of the inorganic Hg^{II} which constitutes the 662 substratum for bacterial methylation. Thus, we used a model resembling Michaelis-Menten kinetics 663 synthesizing the enzymatic methylation and demethylation reactions to explore the MMHg vs HgT 664 relationship as earlier proposed (Cossa et al., 2014b). Even empirical, such fits offer the advantage of 665 a mechanistic foundation (i.e., enzymatic processes governing Hg methylation). 666

$$MMHg = \frac{a \times HgT}{Km + HgT}$$

where "a" is the saturation MMHg concentration and "Km" estimates the HgT concentration, which 668 corresponds to MMHg half-saturation. This parameter can be used as a proxy of Hg methylation 669 efficiency, as Km increases, methylation efficiency decreases. It appears from data in Table 7, that 670 net methylation efficiency is maximum for samples collected in the sediment traps or at the surface 671 of the sediment, and one order of magnitude smaller than Km values calculated for sediment cores. 672 At the same time, the magnitude of the variance of MMHg explained by the HgT (i.e., R^2) is smaller 673 in these "younger" particles suggesting that for them the methylation efficiency is not primarily 674 controlled by HgT, but more probably governed by other processes, such as microbial activity and 675 inorganic Hg availability for methylator microorganisms (e.g., Cossa et al., 2014b). In sediment 676 cores, Km varied in a smaller range from 16.7 to 43.1 μ g g⁻¹. The highest methylation efficiencies are 677 found in the proximal part of the Rhône prodelta, an area known for its high rates of OM 678 mineralization driven by sulfate-reducing bacteria (e.g., Pastor et al., 2011) also known as Hg 679 methylators. For comparison purposes, we have calculated a similar Km (~ 25 µg g⁻¹) for a 15 cm 680 sediment core collected in the adjacent Balearic Abyssal Plain in the western Mediterranean basin. 681 Altogether, these results suggest that Hg net methylation is less efficient for particles buried in the 682 sedimentary record, supporting the idea that the water column is a main source for MMHg in marine 683 environments and that, during sediment burial, demethylation seems prevailing albeit the remanence 684 of an MMHg background at depth. Our results support the general proposition by Jonsson et al 685 (2012): "...a combination of thermodynamic and kinetic effects of Hg^{II} solid-phase dissolution and 686 surface desorption control the Hg^{II} methylation rate in sediments and cause the large observed 687 differences in K*m*-value." This suggests that the surficial sediment, where OM is not matured, 688 provides a medium where Hg bounds to OM are weaker than deeper in the sediment where OM 689 sulfidization offers stronger ligands to Hg. In addition, the recently deposited sediments are MMHg-690 enriched in the foraging zone of meiofauna organisms, favoring by this way its biomagnification into 691 benthic food webs. 692

Table 7. Parameters of the Michaelis-Menten relationships between MMHg and HgT. Km (μg g⁻¹) values were
calculated for an "a" value of 0.056 μg g⁻¹ estimated based on more than 1400 couple values (Cossa et al.,
2014b). Italics for sediment trap samples; RD_P and RD_D: Rhône prodelta proximal and distal parts; SH: GoL
shelf; CdC: Cap de Creus; Core WB was collected in the Balearic Abyssal Plain in the Western
Mediterranean (Cossa et al., 2021).

Zone	Core/trap	Km	\mathbb{R}^2	р
RD_P	RHS-KS57	16.7 ± 5.5	0.89	< 0.001
RD_{D}	61C-62C	31.5 ± 7.0	0.61	< 0.001
SH	136	19.3 ± 0.3	0.92	< 0.001
SH	Surface	4.0 ± 0.8	0.70	< 0.001
CdC Canyon	G & H	43.1 ± 14.9	0.77	< 0.001
Continental rise	L	28.4 ± 12.0	0.94	< 0.001
Continental rise	I-L Traps	2.4 ± 1.2	0.19	< 0.05
Abyssal Plain	WB	25.4 ± 15.0	0.34	< 0.01

699 **6. Summary and conclusions**

1. Anthropogenic Hg has been identified in the Gulf of Lion sediments. In surface sediments, the Hgenrichment factors decrease from 10.7 in the Rhône prodelta to 1.5 in the continental rise. The Hg distribution in surface sediments clearly shows an E-W gradient. The Rhône River is pointed as the major anthropogenic Hg source for the Gulf of Lion sediments.

2. Anthropogenic Hg accumulated since the beginning of the Industrial Era is ca. 150 Mg, mainly
from the Rhône River. The majority of this accumulation has occurred in the prodelta sediments (ca.
100 Mg).

3. The chronological trend of anthropogenic Hg accumulated in the Rhône prodelta sediments

⁷⁰⁸ indicates an abrupt increase at the beginning of the Industrial Era parallel to the coal consumption in

France starting in AD 1830, exhibiting a maximum ~ AD 1962, then decreasing at the end of the

710 XXth Century.

4. The Cap de Creus Canyon is a focusing path and a site of (transient/ephemeral) accumulation for
Hg transported from the shelf to the continental rise, especially during deep cascading events; 20 Mg
of anthropogenic Hg are accumulated in the continental rise sediments. The marine water column of
the Gulf of Lion is also a Hg source for the sediments; its contribution increases seaward and quite
significantly in the continental rise sediments.

5. The OM is the main carrier of Hg to the sediments. Before the Industrial Era, in the riverine 716 sediments settled in the proximal prodelta, the Hg:C_{org} mass ratios averaged $0.08 \pm 0.01 \cdot 10^{-4}$, whereas 717 in the currently settling particles collected along the continental rise, which are mostly composed of 718 plankton, Hg:C_{org} mass ratios average $0.04 \pm 0.01 \cdot 10^{-4}$. In both cases, crossed a threshold of OM, the 719 HgT concentrations remained unchanged (~0.04 and 0.12 μ g g⁻¹, in riverine deposited sediment of the 720 prodelta and marine plankton collected in the sediment traps, respectively) regardless of the Corg 721 contents. These observations suggest that Hg-enrichment of the scavenging OM is limited by the Hg 722 available in the water. On the contrary, in the proximal delta sediments and during the Industrial Era, 723 the HgT and OM covary on a wide range of concentrations, with Hg:Corg mass ratios reaching up to 724 1.15.10⁻⁴ in AD 1962; since the beginning of the XXIth Century, the values are stabilized around 725 $0.25 \cdot 10^{-4}$.

6. The monomethyl mercury abundance in the sediment is a function of its total Hg content but with 727 proportions decreasing with increasing depth. Meanwhile, the settling particles trapped near the 728 bottom and the surficial sediments present the highest net methylation efficiencies. 729

730

726

Data availability 731

Data has been made available in Electronic Supplementary (EXCEL file "Data_Hg_GoL_(Cossa et al., 732 2023)". 733

Acknowledgments 734

This research has been funded by HERMIONE project (www.eu-hermione.net), a collaborative project 735 under the European Commission's Framework Seven Program (Contract N° 226354), by the ANR 736 (Contract N° N00014-04-1-0379), and by AEI 10.13039/501100011033 (Grant CEX2019-000928-S). 737 Thanks are due to B. Averty who performed MMHg analyses and to F. Marco-Miralles for HgT 738 determinations in cores KIGC and STKI. Cores TYR12, TYR20, and TYR23 have been collected 739 during the EROS-2000 (European River Ocean System) project supported by the European Union 740 through the Environment and Climatological and MAST Programs and grab samples and cores 94-741 21, 95-9A, 9519, 95-21 and I36 have been collected in the framework of the "Réseau National 742

- 743 d'Observation" (RNO-ROCCH) a monitoring program run by IFREMER and funded by the French
- 744 Ministry for the Environment (http://www.ifremer.fr/envlit/surveillance/rno.htm).
- 745

746 **References**

- Abi-Ghanem, C., Nakhlé, K., Khalaf, G., Cossa, D., 2011. Mercury Distribution and Methylmercury
 Mobility in the Sediments of Three Sites on the Lebanese Coast, Eastern Mediterranean. Archiv.
- 749 Environ. Cont. Toxicol. 60 (3), 394-405. Doi:10.1007/s00244-010-9555-9
- Aloïsi, J.-C., Millot, C., Monaco, A., Pauc, H., 1979. Dynamique des suspensions et mécanismes
 sédimentologiques sur le plateau continental du Golfe du Lion. Comptes Rendus de l'Académie des
 Sciences 289 (13), 879–882.
- Antonelli, C., Provansal, M., 2002. Vers une ré-évaluation des matières en suspension de Rhône aval
- par acquisition de mesures sur toute la colonne d'eau. P. 141-148. <u>In</u>: Proceedings of
- 755 Geomorphology: From Expert Opinion to Modelling. European Center on Geomorphological
- Hazards, Strasbourg. Doi:10.1016/j.geomorph.2007.06.007
- Appleby, P.G., Oldfield, F., 1978. The calculation of lead-210 dates assuming a constant rate of supply of unsupported ²¹⁰Pb to the sediment. CATENA 5 (1), 1-8. Doi:10.1016/S0341-
- 759 8162(78)80002-2
- Asmund, G., Nielsen, S.P., 2000. Mercury in dated Greenland marine sediments. Sci. Total Environ.
 245, 61-72. Doi:10.1016/s0048-9697(99)00433-7
- Azoury, S., Tronczyński, J., Chiffoleau, J.-F., Cossa, D., Nakhle, K., Khalaf, G., 2013. Historical
- 763 Records of Mercury, Lead, and Polycyclic Aromatic Hydrocarbons Depositions in a Dated Sediment
- Core from the Eastern Mediterranean. Environ. Sci. Technol. 47, 7101–7109.
- 765 Doi:10.1021/es4005637
- 766 Barghigiani, C., Ristori, T., Lopez-Arenas, J., 1996. Mercury in marine sediment from a
- contaminated area of the Tyrrhenian Sea: <20 μm grain-size fraction and total sample analysis. Sci.
 Total Environ. 192, (1), 63-73. Doi:10.1016/0048-9697(96)05292-8
- Beaudouin, C., Suc, J.-P., Cambon, G., Touzali, A., Giresse, P., Pont, D., Aloïsi, J.-C., Marsset, T.,
- Cochonat, P., Duzer, D., Ferrier, J., 2005. Present-day rhythmic deposition in the Grand Rhone
- prodelta (NW Mediterranean) according to high-resolution pollen analyses. J. Cstl. Res. 21 (2), 292306.
- Berné, S., Gorini, C., 2005 The Gulf of Lions: An overview of recent studies within the French
 'Margins' Programme. Mar. Petrol. Geol. 22 (6-7), 691-6-693. Doi:10.1016/j.marpetgeo.2005.04.004
- Bothner, M. H., Jahnke, R. A., Peterson, M. L., Carpenter, R., 1980. Rate of mercury loss from;
- contaminated estuarine sediments. Geochim. Cosmochim. Acta 44, 273-285. Doi:10.1016/0016 7037(80)90137-4
- Bouchoucha, M., Tomasino, C., Brach-Papa, C., 2018. Rapport de synthèse de la campagne
- d'évaluation de la qualité chimique des sédiments (ROCCHSED) 2016 en Méditerranée.
- 780 Département d'Océanographie et Dynamique des écosystèmes, Unité Littoral. Convention Agence de
- ⁷⁸¹ l'Eau RMC-Ifremer N° 2016-0753. Rapport RST.ODE/UL/LER-PAC/18-07. Ifremer éditeur, 39pp.

- Bourrin, F., Durrieu de Madron, X., Ludwig, W., 2006. Contribution to the study of coastal rivers
- and associated prodeltas to sediment supply in the Gulf of Lions (NW Mediterranean Sea). Vie et
 Milieu—Life and Environment 56 (4), 307–314.
- Boutier, B., Quintin, J.-Y., Rozuel, E., Auger, D., Bretaudeau-Sanjuan, J., 2012. Retrospective study
 of metal contamination time trends in the French part of the Bay of Biscay. Environ. Technol. 32
 (15), 1807-1815. Doi:10.1080/09593330.2011.557398
- Buscail, R., Ambatsian, P., Monaco, A., Bernat, M., 1997. ²¹⁰Pb, manganese, and carbon: indicators
 of focusing processes on the northwestern Mediterranean continental margin. Mar. Geol. 137, 271–
 286. Doi:10.1016/S0025-3227(96)00055-2
- Cambon, G., Suc, J.-P., Aloisi, J.-C., Giresse, P., Monaco, A., Touzani, A., Duzer, D., Ferrier, J.,
 1997. Modern pollen deposition in the Rhone delta area (Lagoonal and marine sediments), France.
 Grana 36 (2), 105-113. Doi:10.1080/00173139709362596
- Canals, M., Puig, P., Heussner, S., Durrieu de Madron, X., Palanques, A., Fabres, J., 2006. Flushing
 submarine canyons. Nature Lond. 444 (7117), 354–357. Doi:10.1038/nature05271
- Canals, M., Compagny, J. B., Martin, D., Sànchez-Vidal, A., Ramirez-Llodrà, E., 2013. Integrated
 study of Mediterranean deep canyons: Novel results and future challenges. Progr. Oceanogr. 118, 1-
- 798 27. Doi:10.1016/j.pocean.2013.09.004
- 799 Cathalot, C., Rabouille, C., Pastor, L., Deflandre, B., Viollier, E., Buscail, R., Grémare, A., Treignier,
- C., Pruski, A., 2010. Temporal variability of carbon recycling in coastal sediments influenced by
 rivers: assessing the impact of flood inputs in the Rho[^]ne River prodelta. Biogeosciences 7, 1187–
- 802 1205. Doi:10.5194/bg-7-1187-2010
- Charmasson, S., Radakovitch, O., Arnaud, M., Bouisset, P., Pruchon, A.S., 1998. Long-core profiles
- of ¹³⁷Cs, ¹³⁴Cs, ⁶⁰Co, and ²¹⁰Pb in sediment near the Rhône river (Northwestern Mediterranean Sea).
 Estuaries 21, 367–378. Doi:10.2307/1352836
- Chancerel, P., 2012. Le Marché du charbon en France pendant la Première Guerre mondiale (19141921). Thèse de doctorat d'histoire. Université Paris-Ouest (Ecole doctorale Economie,
- 808 organisations, société). 605 pages.
- 809 Chiffoleau, J.-F., Auger, D., Boutier, B., Rozuel, E., Truquet, I., 2004. Dosage de certains métaux
- dans les sédiments et la matière en suspension par absorption atomique. Méthodes d'Analyses en
 milieu marin, Editions Ifremer, BP 70, F-29280 Plouzané (ISSN 1637–1844).
- Clifton, A.P., Vivian, C.M.G., 1975. Retention of mercury from an industrial source in Swansea Bay
 sediments. Nature, Lond. 253, 621-622.
- 814 Conus, M.-F., Escudier, J.-L., 2006. Cycle de vie et relation capital/travail: Application à l'industrie
- houillère française 1720-2004. In: Territoires européens du charbon des origines aux reconversions.
- p.53-73; Daumalin, X., S. Daviet, P. Mioche éditeurs. Presses universitaires de Provence, Aix-enProvence; pp. 282. Doi:10.4000/books.pup.6241
- 818 Cooke C.A., Martínez-Cortizas, A., Bindler, R., Gustin, M.S., 2020. Environmental archives of
- atmospheric Hg deposition A review. Sci. Total Environ. 709, 134800.
- 820 Doi:10.1016/j.scitotenv.2019.134800
- 821 Cossa, D., Coquery, M., Gobeil, C., Martin, J.-M., 1996. Mercury Fluxes at the Ocean Margins. 229-
- 822 247. In: Regional and Global Cycles of Mercury: Sources, Fluxes and Mass Balances. W. Baeyens,

- R. Ebinghaus and O. Vasiliev editors. NATO ASI Series 2: Environment Vol. 21. Kluwer
 Academic Publishers, Dordrecht, The Netherlands. Doi:10.1007/978-94-009-1780-4
- 825 Cossa, D., Buscail, R., Puig, P., Chiffoleau, J.-F., Radakovitch, O., Jeanty, G., Heussner, S., 2014a.
- Origin and accumulation of trace elements in sediments of the northwestern Mediterranean margin.
 Chem. Geol. 380, 61-73. Doi:10.1016/j.chemgeo.2014.04.015
- 828 Cossa, D., Garnier, C., Buscail, R., Elbaz-Poulichet, F., Mikac, N., Patel-Sorrentino, N., Tessier, E.,
- Rigaud, S., Lenoble, V., Gobeil, C., 2014b. A Michaelis-Menten type equation for describing
- methylmercury dependence on inorganic mercury in aquatic sediments. Biogeochemistry 119, 35-43.
 Doi:10.1007/s10533-013-9924-3
- 832 Cossa, D., Durrieu de Madron, X., Schäfer, J., Lanceleur, L., Guédron, S., Buscail, R., Thomas, B.,
- Castelle, S., Naudin, J.-J., 2017. The open sea as the main source of methylmercury in the water
- column of the Gulf of Lions (Northwestern Mediterranean margin). Geochim. Cosmochim. Acta 199,
 212-231. Doi:10.1016/j.gca.2016.11.037
- 836 Cossa, D., Fanget, A.-S., Chiffoleau, J.-F., Bassetti, M.-A., Buscail, R., Dennielou, B., Briggs, K.,
- 837 Arnaud, M., Guédron, S., Berné, S., 2018a. Chronology and sources of trace elements accumulation
- in the Rhône pro-delta sediments (Northwestern Mediterranean) during the last 400 years. Progr.
- 839 Oceanogr. 163, 161-171. Doi:10.1016/j.pocean.2017.01.008
- 840 Cossa, D., Durrieu de Madron, X., Schäfer, J., Guédron, S., Marusczak, N., Castelle, S., Naudin, J.-J.,
- 2018b. Sources and exchanges of mercury in the waters of the Northwestern Mediterranean margin.
- 842 Progr. Oceanogr. 163, 172-183. Doi:10.1016/j.pocean.2017.05.002
- Cossa, D., Mucci, A., Guédron, S., Coquery, M., Radakovitch, O., Escoube, R., Campillo, S.,
- 844 Heussner, S., 2021. Mercury accumulation in the sediment of the Western Mediterranean abyssal
- plain: A reliable archive of the late Holocene. Geochim. Cosmochim. Acta 309, 1-15.
- 846 Doi:10.1016/j.gca.2021.06.014
- Cossa, D., Knoery, J., Bănaru, D., Harmelin-Vivien, M., Sonke, J. E., Hedgecock, I. M., Bravo, A.
- G., Rosati, G., Canu, D., Horvat, M., Sprovieri, F., Pirrone, N., Heimbürger-Boavida, L.-E., 2022.
 Mediterranean Mercury Assessment 2022: An Updated Budget, Health Consequences, and Research
- Perspectives. Critical Review. Environ. Sci. Technol. 56, 3840-3862. Doi:10.1021/acs.est.1c03044
- Courp, T., Monaco, A., 1990. Sediment dispersal and accumulation on the continental margin of the
 Gulf of Lions: sedimentary budget. Cont. Shelf Res. 10, 1063–1087. Doi:10.1016/0278-
- 853 4343(90)90075-W
- 854 DeGeest, A.L., Mullenbach, B.L., Puig, P., Nittrouer, C.A., Drexler, T.M., Durrieu de Madron, X.,
- Orange, D.L., 2008. Sediment accumulation in the western Gulf of Lions, France: the role of Cap de
- Creus Canyon in linking shelf and slope sediment dispersal systems. Cont. Shelf Res. 28 (15), 2031–
- 857 2047. Doi:10.1016/j.csr.2008.02.008
- ⁸⁵⁸ Delile, H., Dendievel, A.-M., Yari, A., Masson, M., Miège, C., Mourier, B., Coquery, M., 2022.
- 859 Legacy-micropollutant contamination levels in major river basins based on findings from the Rhône
- 860 Sediemnts Observatory. Hydrol. Proc. 36 (2), e14511. Doi:10.1002/hyp.14511

- Dennielou, B., Huchon, A., Beaudouin, C., Berné, S., 2006. Vertical grain-size variability within a turbidite levee: Autocyclicity or allocyclicity? A case study from the Rhône neofan, Gulf of Lions,
- 863 Western Mediterranean. Mar. Geol. 234 (1-4), 191-213. Doi:10.1016/j.margeo.2006.09.019

Dennielou, B., Jallet, L., Sultan, N., Jouet, G., Giresse, P., Voisset, M., Berné, S., 2009. Post-glacial
persistence of turbiditic activity within the Rhone deep-sea turbidite system (Gulf of Lions, Western
Mediterranean): Linking the outer shelf and the basin sedimentary records. Mar. Geol. 257 (1-4), 6586. Doi:10.1016/j.margeo.2008.10.013

- Dennielou, B., Jegou, I., Droz, L., Jouet, G., Cattaneo, A., Berné, S., Aslanian, D., Loubrieu, B.,
- 869 Rabineau, M., Bermell, S., 2019. Major modification of sediment routing by a large Mass Transport
- ⁸⁷⁰ Deposit in the Gulf of Lions (Western Mediterranean). Mar. Geol. 411, 1-20. Doi:
- 871 10.1016/j.margeo.2019.01.011
- Di Leonardo, R., Tranchida, G., Bellanca, A., Neri, R., Angelone, M., Mazzola, S., 2006. Mercury
- 873 levels in sediments of the central Mediterranean Sea: A 150+ year record from box-cores recovered
- in the Strait of Sicily. Chemosphere 65, 2366-2376. Doi:10.1016/j.chemosphere.2006.04.076
- 875 Domergue, C. Serneels, V. Cauuet, B., Pailler, J.-M., Orzechowski, S., 2006. Mines et métallurgie en
- Gaule à la fin de l'âge du Fer et à l'époque romaine. Colloque du Collège de France (juillet 2006).
 https://www.researchgate.net/publication/292398892
- 270 Due L. Konset D. Cochand D. Domá S. 2001 Decent edimenter
- Broz, L., Kergoat, R., Cochonat, P., Berné, S., 2001. Recent sedimentary events in the western Gulf
 of Lions(Western Mediterranean). Mar. Geol. 176, 23-37. Doi:10.1016/S0025-3227(01)00147-5
- Broz, L., Dos Reis, A.T., Rabineau, M., Berné, S., Bellaiche, G., 2006. Quaternary turbidite systems
 on the northern margins of the Balearic Basin (Western Mediterranean): a synthesis. Geo-Mar. Lett.
 26, 347-359. Doi:10.1007/s00367-006-004-0
- B83 Durrieu de Madron, X., Abassi, A., Heussner, S., Monaco, A., Aloisi, J.-C., Radakovitch, O.,
- Giresse, P., Buscail, R., Kerhervé, P., 2000. Particulate matter and organic carbon budgets for the
 Gulf of Lions (NW Mediterranean). Oceanol. Acta 23 (6), 717-730.
- Durrieu de Madron, X., Wiberg, P., Puig, P., 2008. Sediment dynamics in the Gulf of Lions: Impact
 of extreme events. Cont. Shelf Res. 28 (15), 1867-1876. Doi:10.1016/j.csr.2008.08.001
- 888 Durrieu de Madron, X., Stabholz, M., Heimbürger-Boavida, L.-E., Aubert, D., Kerhervé, P., Ludwig,
- 889 W., 2020. Approaches to evaluate spatial and temporal variability of deep marine sediment
- characteristics under the impact of dense water formation events. Mediterr. Mar. Sci. 21 (3), 527–
 544. Doi:10.12681/mms.22581
- Burrieu de Madron, X., Aubert, D., Charrière, B., Kunesch, S., Menniti, C., Radakovitch, O., Sola, J.,
 2023. Impact of dense water formation on the transfer of particles and trace metals from the coast to
- the deep in the northwestern Mediterranean. Water, 15 (2), 301. Doi: 10.3390/w15020301
- 895 Elbaz-Poulichet, F., Dezileau, L., Freydier, R. Cossa, D., Sabatier, P., 2011. A 3500-Year Record of
- Hg and Pb Contamination in a Mediterranean Sedimentary Archive (The Pierre Blanche Lagoon,
- 897 France). Environ. Sci. Technol. 45, 8642-8647. Doi:10.1021/es2004599
- 898 Estournel, C., Mikolajczak, G., Ulses, C., Bourrin, F., Canals, M., Charmasson, S., Doxaran, D.,
- 899 Duhaut, T., Durrieu de Madron, X., Marsaleix, P., Palanques, A., Puig, P., Radakovitch, O., Sanchez-
- 900 Vidal, A., Verney, R., 2023. Sediment dynamics in the Gulf of Lion (NW Mediterranean Sea) during

- two autumn-winter periods with contrasting meteorological conditions. Progr. Oceanogr. 210, 901
- 102042. Doi:10.1016/j.pocean.2022.102942 902
- Fanget, S., Bassetti, M.-A., Arnaud, M. Chiffoleau, J.-F., Cossa, D., Goineau, A., Fontanier, C., 903

Buscail, R., Jouet, G., Maillet, G.M., Negri, A., Dennielou, B., Berné, S., 2013. Historical evolution 904

and extreme climate events during the last 400 years on the Rhone prodelta (NW Mediterranean). 905 Mar. Geol. 346, 375-391. Doi: 10.1016/j.margeo.2012.02.007

- 906
- 907 Fanget, A.-S., Berné, S., Jouet, G., Bassetti, M.-A., Dennielou, B., Maillet, G. M., Tondut, M., 2014.
- Impact of relative sea level and rapid climate changes on the architecture and lithofacies of the 908 Holocene Rhone subaqueous delta (Western Mediterranean Sea). Sediment. Geol. 305, 35-53. 909
- Doi:10.1016/j.sedgeo.2014.02.004 910
- Ferrand, E., Eyrolle, F., Radakovitch, O., Provansal, M., Dufour, S., Vella, C., Raccasi, G., 911
- 912 Gurriaran, R., 2012. Historical levels of heavy metals and artificial radionuclides reconstructed from overbank sediment records in lower Rhône River (South-East France). Geochim. Cosmochim. Acta 913
- 82, 163-182. Doi:10.1016/j.gca.2011.11.023 914
- Fitzgerald, W.F., Lamborg, C.H., Hammerschmidt, C.R., 2007. Marine biogeochemical cycling of 915 mercury. Chem. Rev. 107, 641-662. Doi:10.1021/cr050353m 916
- 917 Fitzgerald, W.F., Engstrom, D.R., Hammerschmidt, C.R., Lamborg, C.H., Balcom, P.H., Lima-
- Braun, A.L., Bothner, M.H., Reddy, C.M., 2018. Global and local sources of mercury deposition in 918
- coastal New England reconstructed from a Multiproxy, high-resolution, estuarine sediment record. 919
- Environ. Sci. Technol. 52 (14), 7614-7620. Doi:10.1021/acs.est.7b06122 920
- 921 Gaudin, M, Berné, S, Jouanneau, J-M, Palanques, A, Puig, P, Mulder, T, Cirac, P, Rabineau, M,
- Imbert, P., 2006. Massive sand beds attributed to deposition by dense water cascades in the Bourcart 922
- canyon head, Gulf of Lions (northwestern Mediterranean Sea). Mar. Geol. 234, 111-128. 923
- Doi:10.1016/j.margeo.2006.09.20 924
- Gehrke, G.E., Blum, J.D., Meyers, P.A., 2009. The geochemical behavior and isotopic composition 925 of Hg in a mid-Pleistocene western Mediterranean sapropel. Geochim. Cosmochim. Acta 73, 1651-926 1665. Doi:10.1016/j.gca.2008.12.012 927
- Gobeil, C., Cossa, D., 1993. Mercury in the sediments and sediment pore waters in the Laurentian 928 trough. Can. J. Fish. Aquat. Sci. 50, 1794-1800. Doi:10.1139/f93-201 929
- 930 Guédron, S., Cossa, D., Grimaldi, M., Charlet, L., 2011. Methylmercury in tailing ponds of
- Amazonian gold mines (French Guiana): Field observations and experimental flocculation method 931
- 932 for in situ remediation. Appl. Geochem. 26, 222-229. Doi:10.1016/j.apgeochem.2010.11.022
- Guillen, J., Bourrin, F., Palanques, A., Durrieu de Madron, X., Puig, P., Buscail, R., 2006. Sediment 933
- dynamics during wet and dry storm events on the Têt inner shelf (SW Gulf of Lions). Mar. Geol. 234 934
- (1-4), 129-142. Doi:10.1016/j.margeo.2006.09.018 935
- Hare, A.A., Stern, G.A., Kuzyk, Z.Z.A., Macdonald, R.W., Johannessen, S.C., Wang, F., 936
- 2010. Natural and Anthropogenic Mercury Distribution in Marine Sediments from Hudson Bay, 937
- Canada. Environ. Sci. Technol. 44 (15), 5805–5811. Doi:10.1021/es100724y 938
- Hydrofrance web site. https://www.rdbrmc.com/hydroreel2/index.php 939

- 940 Johannessen, S.C., Macdonald, R.W., Eek, K.M., 2005. Historical Trends in Mercury Sedimentation
- and Mixing in the Strait of Georgia, Canada. Environ. Sci. Technol. 39 (12), 4361–
- 942 4368. Doi:10.1021/es040535i
- Jonsson, S., Skyllberg, U., Nilsson, M.B., Westlund, P.-O., Shchukarev, A., Lundberg, E., Björn, E.,
- 2012. Mercury Methylation Rates for Geochemically Relevant HgII Species in Sediments. Environ.
 Sci. Technol. 46, 11653-11659. Doi:10.1021/es3015327
- Lombo Tombo, S., Dennielou, B., Berne, S., Bassetti, M.-A., Toucanne, S., Jorry, S., Jouet, G.,
- Fontanier, C., 2015. Sea-level control on turbidite activity in the Rhone canyon and the upper fan
- during the Last Glacial Maximum and Early deglacial. Sed. Geol. 323, 148-166.
- 949 Doi:10.1016/j.sedgeo.2015.04.009
- Marion, C., Dufois, F., Arnaud, M., Vella, C., 2010. In situ record of sedimentary processes near the
 Rhône River mouth during winter events (Gulf of Lions, Mediterranean Sea). Cont. Shelf Res. 30 (9),
 1095-1107. Doi:10.1016/j.csr.2010.02.015
- 953 Mason, R.P., Choi, A.L., Fitzgerald, W.F., Hammerschmidt, C.R., Lamborg, C.H., Soerensen, A.L.,
- Sunderland, E.M., 2012. Mercury biogeochemical cycling in the ocean and policy implications.
- 955 Environ. Res. 119, 101-117. Doi :10.1016/j.envres.2012.03.013
- 956 Mermex Group (Durrieu de Madron, X., Guieu, C., Sempéré, R., Conan, P., Cossa, D. et al.), 2011.
- Marine ecosystems' responses to climatic and anthropogenic forcings in the Mediterranean. Progr.
 Oceanogr. 91, 97-166. Doi:10.1016/j.ocean.2011.02.003
- 959 Millot, C., 1991. Mesoscale and seasonal variabilities of the circulation in the Western
- 960 Mediterranean. Dyn. Atm. Oceans 15, 179–214. Doi:10.1016/0377-0265(91)90020-G
- Miralles, J., Radakovitch, O., Aloïsi, J.-C., 2005. ²¹⁰Pb sedimentation rates from the Northwestern
 Mediterranean margin. Mar.Geol. 216, 155–167. Doi:10.1016/j.margeo.2005.02.020
- Miralles, J., Véron, A.J., Radakovitch, O., Deschamps, P., Tremblay, T., Hamelin, B., 2006.
 Atmospheric lead fallout over the last century recorded in Gulf of Lions sediments (Mediterranean Sea). Mar. Pollut. Bull. 52, 1364-1371. Doi:10.1016/j.marpolbul.2006.03.018
- 966 Monperrus, M., Tessier, E., Amouroux, D., Leynaert, A., Huonnic, P., Donard, O.F.X., 2005.
- Mercury methylation, demethylation and reduction rates in coastal and marine surface waters of the
 Mediterranean Sea. Mar. Chem. 107 (1), 49-63. Doi:10.1016/j.marchem.2007.01.018
- 969 Nizou, J., Dennielou, B., Révillon, S., Bassetti, M. A., Jouet, G., Berné, S., Nonnotte, P., Liorzou, C.,
- 2019. Records of Holocene climatic fluctuations and anthropogenic lead input in elemental
- distribution and radiogenic isotopes (Nd and Pb) in sediments of the Gulf of Lions (Southern Erer co). The Helesene 20 (8), 1202, 1204, Dai:10.1177/0050682610846072
- 972 France). The Holocene 29 (8), 1292-1304. Doi:10.1177/0959683619846973
- 973 Oliveri, E., Salvagio Manta, D., Bonsignore, M., Cappello, S., Tranchida, G., Bagnato, E., Sabatino,
- N., Santisi, S., Sprovieri, M., 2016. Mobility of mercury in contaminated marine sediments:
- Biogeochemical pathways. Mar. Chem. 186, 1-10. Doi:10.1016/j.marchem.2016.07.002
- 976 Outridge, P.M., Mason, R.P., Wang, F., Guerrero, S., Heimbüger-Boavida, L.-E., 2018. Updated
- global and oceanic mercury budgets for the United Nations Global Mercury Assessment 2018.
- 978 Environ. Sci. Technol. 52, 11466–11477. Doi:10.1021/acs.est.8b01246
- Palanques, A., Durrieu de Madron, X., Puig, P., Fabres, J., Guillen, J., Calafat, A., Canals, M.,
- 980 Heussner, S., Bonnin, J., 2006. Suspended sediment fluxes and transport processes in the Gulf of

- Lions submarine canyons. The role of storms and dense water cascading. Mar. Geol. 234, 43–61.
 Doi:10.1016/j.margeo.2006.09.002
- 983 Palanques, A., Puig, P., Durrieu de Madron, X., Sanchez-Vidal, A., Pasqual, C., Martín, J., Calafat,
- A., Heussner, S., Canals, M., 2012 Sediment transport to the deep canyons and open-slope of the
- western Gulf of Lions during the 2006 intense cascading and open-sea convection period. Progr.
 Oceanogr. 106, 1-15. Doi:10.1016/j.pocean.2012.05.002
- Parks, J.M., Johs, A., Podar, M., Bridou, R., Hurt Jr., R.A., Smith, S.D., Tomanicek, S.J., Qian, Y.,
- Brown, S.D., Brandt, C.C., Palumbo, A.V., Smith, J.C., Wall, J.D., Elias, D.A., Liang, L., 2013. The
- genetic basis for bacterial mercury methylation. Science 339 (6125), 1332–1335.
- 990 Doi:10.1126/science.1230667
- 991 Pastor, L., Cathalot, C., Deflandre, B., Viollier, E., Soetaert, K., Meysman, F.J.R., Ulses, C.,
- Metzger, E., Rabouille, C., 2011. Modeling biogeochemical processes in sediments from the Rhone
 River prodelta area (NW Mediterranean Sea). Biogeosciences 8, 1351-1366. Doi:10.5194/bg-8-13512011
- 995 Poulier, G., Launay, M., Le Bescond, C., Thollet, F., Coquery, M., Le Coz, J., 2019. Combining flux
- monitoring and data reconstruction to establish annual budgets of suspended particulate matter,
 mercury, and PCB in the Rhône River from Lake Geneva to the Mediterranean Sea. Sci. Total
- 998 Environ. 658, 457-473. Doi:10.1016/j.scitotenv.2018.12.075
- Puig, P., Palanques, A., Orange, D.L., Lastras, G., Canals, M., 2008. Dense shelf water cascades and
 sedimentary furrow formation in the Cap de Creus Canyon, northwestern Mediterranean Sea. Cont.
 Shelf Res. 28 (15), 2017–2030. Doi:10.1016/j.csr.2008.05.002
- 1002 Puig, P., Durrieu de Madron, X., Salat, J., Schroeder, K., Martín, J., Karageorgis, P. A., Palanques,
- A. Roullier, F., Lopez-Jurado, J. L., Emelianov[,] M., Moutin, T., Houpert, L., 2013. Thick bottom
 nepheloid layers in the western Mediterranean generated by deep dense shelf water cascading. Progr.
- 1005 Oceanogr. 111, 1-23. Doi:10.00310.1016/j.pocean.2012.10.003
- Radakovitch, O., Charmasson, S., Arnaud, M., Bouisset, P., 1999. ²¹⁰Pb and Caesium Accumulation
 in the Rhône Delta Sediments. Est. Ctl. Shelf Sci. 48, 77–92. Doi:10.1006/ecss.1998.0405
- Radakovitch, O., Heussner, S., 1999. Fluxes and budget of ²¹⁰Pb on the continental margin of the Bay
 of Biscay (northeastern Atlantic). Deep Sea Res. Part II 46 (10), 2175-2203. Doi:10.1016/S09670645(99)00059-4
- 1011 Rabineau, M., Berné, S., Aslanian, D., Olivet, J.-L., Joseph, P., Guillocheau, F., Bourillet, J.-F.,
- Ledrezen, E., Granjeon, D., 2005. Sedimentary sequences in the Gulf of Lion: A record of 100,000 years climatic cycles. Mar. Petrol. Geol. 22 (6-7), 775-804. Doi:10.1016/j.marpetgeo.2005.03.010
- 1014 Révillon, S., Jouet, G., Bayon, G., Rabineau, M., Dennielou, B., Hémond, C., Berné, S., 2011. The 1015 provenance of sediments in the Gulf of Lions, western Mediterranean Sea. Geochem. Geophys.
- 1016 Geosyst. 12, Q08006. Doi:10.1029/2011GC003523
- 1017 RNO/ROCCH. https://wwz.ifremer.fr/littoral/Reseaux-de-surveillance/Environnement/ROCCH-
- 1018 Reseau-d-Observation-de-la-Contamination-CHimique-du-littoral.
- 1019 RNO. 1998. Surveillance du Milieu Marin. Travaux du RNO. Edition 1998. Ifremer et Ministère de
- 1020 l'Aménagement du Territoire et de l'Environnement. https://archimer.ifremer/doc/00314/42561.
- 1021 http://envlit.ifremer.fr/content/download/27652/224839/version/2/file/rno98.pdf

- Roussiez, V., Ludwig W., Monaco A., Probst J.-L, Bouloubassi I., Buscail R., Saragoni, G., 2006. 1022
- Sources and sinks of sediment-bound contaminants in the Gulf of Lions (NW Mediterranean Sea): a 1023 multi-tracer approach. Cont. Shelf Res. 26 (16), 1843–1857. Doi:10.1016/j.csr.2006.04.010 1024
- Sabatier, F., Maillet, G., Provansal, M., Fleury, T.-J., Suanez, S., Vella, C., 2006. Sediment budget of 1025
- the Rhone delta shoreface since the middle of the 19th century. Mar. Geol. 234, 143–157. 1026 Doi:10.1016/j.margeo.2006.09.022 1027
- 1028 Sanei, H., Outridge, P.M., Stern, G.A., Macdonald R.W., 2014. Classification of mercury-labile
- 1029 organic matter relationships in lake sediments. Chem. Geol. 373, 87-92.
- Doi:10.1016/j.chemgeo.2014.02.029 1030
- Schäfer, J., Blanc, G., Audry, S., Cossa, D., Bossy, C., 2006. Mercury in the Lot-Garonne River 1031 system (France): sources, fluxes, and anthropogenic component. Appl. Geochem. 21, 515e527. 1032
- 1033 Doi:10.1016/j.apgeochem.2005.12.004
- Stabholz, M., Durrieu de Madron, X., Canals, M., Khripounoff, A., Taupier-Letage, I., Testor, P., 1034
- 1035 Heussner, S., Kerhervé, P., Delsaut, N., Houpert, L., Lastras, G., Dennielou, B., 2013. Impact of
- open-ocean convection on particle fluxes and sediment dynamics in the deep margin of the Gulf of 1036
- Lions. Biogeosciences 10, 1097–1116. Doi:10.5194/bg-10-1097-2013 1037
- Smith, J.N., Loring, D.H., 1981. Geochronology for mercury pollution in the sediments of the 1038 Saguenay Fjord, Quebec. Environ. Sci. Technol. 15 (8), 944-951. Doi:10.1021/es00090a010 1039
- Tesi, T., Puig, P., Palanques, A, Goñi, M.A., 2010. Lateral advection of organic matter in cascading-1040 dominated submarine canyons. Progr. Oceanogr. 84, 185-203. Doi:10.1016/j.pocean.2009.10.004 1041
- Tesson, M., Gensous, B., Allen, G., Ravenne, C., 1990. Late Quaternary Lowstand Wedges on the 1042 Rhône Continental Shelf, France. Mar. Geol. 91 (4), 325-332. Doi:10.1016/0025-3227(90)90053-M 1043
- Touzani, A., Giresse, P., 2002. The Rhône River Prodelta: Short-Term (10⁰-10³ Year) Sedimentation 1044 Patterns and Human Impact. J. Cstl. Res. 18 (1), 102-117. West Palm Beach (Florida), ISSN0749-1045 1046 0208.
- 1047 Vane, C.H., Kim, A.W., Emmings, J., Turner, G.H., Moss-Hayes, V., Lort, J.A., Williams, P.J., 2020.
- Grain size and organic carbon controls polyaromatic hydrocarbons (PAH), mercury (Hg), and 1048
- toxicity of surface sediments in the River Conwy Estuary, Wales, UK. Mar. Pollut. Bull. 158, 11412. 1049 Doi:10.1016/j.marpolbul.2020.111412 1050
- 1051 Vella, C., Fleury, T.-J., Raccasi, G., Provansal, M., Sabatier, F., Bourcier, M., 2005. Evolution of the Rhône delta plain in the Holocene. Mar. Geol. 222-223, 235-265. Doi:10.1016/j.margeo.2005.06.028 1052
- Webster, L., Fryer, R., Davies, I., Roose, P., Moffat, C., 2009. Background Document on CEMP 1053
- Assessment Criteria for QSR 2010. Monitoring and Assessment Series. OSPAR Commission. 1054
- Publication Number: 461/2009. https://www.ospar.org/documents?v=7167 1055
- Wu, J., Rabouille, C., Charmasson, S., Reyss, J.-L., Cagnat, X., 2018. Constraining the origin of 1056
- recently deposited particles using natural radionuclides ⁷Be and ²³⁴Thex in deltaic sediments Cont. 1057 Shelf Res. 165, 106-119. Doi:10.1016/j.csr.2018.06.010
- 1058
- Zebracki, M., Eyrolle-Boyer, F., Evrard, O., Claval, D., Mourier, B., Gairoard, S., Cagnat, X., 1059
- Antonelli, C., 2015 Tracing the origin of suspended sediment in a large Mediterranean river by 1060
- combining continuous river monitoring and measurement of artificial and natural radionuclides. Sci. 1061
- Total Environ. 502, 122-132. Doi:10.1016/j.scitotenv.2014.08.082 1062

Zuo, Z., Eisma, D., Berger, G.W., 1991. Determination of sediment accumulation and mixing rates in 1063 the Gulf of Lions, Mediterranean Sea. Oceanol. Acta 14 (3), 253-262. https://archimer.ifremer.fr 1064 0399-1784/91/03 253 1065 Zuo, Z., Eisma, D., Gielest, R., Beks, J., 1997. Accumulation rates and sediment deposition in the 1066 northwestern Mediterranean. Deep-Sea Res. Part II 44 (34), 591409. Doi:10.1016/S0967-1067 1068 0645(96)00083-5 1069 1070 1071 1072 1073 1074 1075 1076 1077 1078 1079 1080 **Table captions** 1081 1082 Table 1. Surface sediments (0-1 cm). Organic carbon, C/N, Ca, Al, and HgT (mean ± 1 standard 1083 deviation, number of determinations in brackets). Rhône prodelta (RD_P: proximal part includes ME, 1084 62C, and Stas. 1-4; RD_D: distal part includes 61D, 94-21, and Sta. 5), Gulf of Lion shelf (SH_E: east part 1085 includes Sta. 6, PR12, PR14, PR15, and PR18, I36, 95-19, TYR12; SH_w: west part includes Stas. 7-1086 16, PR2-4, PR10-11), head of the Cap de Creus Canyon (HD includes Stas. 17-23),), head of the 1087 Bourcart Canyon (STKI19), Cap de Creus Canyon (cores G and H), continental slope (KIGC25 and 1088 TYR20), and continental rise (cores I, L, and KIGC1&2). 1089 **Table 2.** Sediment traps (moored 20 m above the bottom). Organic carbon, C/N, δ^{13} C, Ca, Al, and 1090 1091 HgT (mean ± 1 standard deviation, number of determinations in brackets). (*) The HgT mean differs 1092 from the two others (t-test, p < 0.01). Table 3. HgT:Corg (mass ratios x 10⁻⁴) in sediments from various parts of the GoL. N: number of 1093 samples. 1094 **Table 4.** HgT (µg g⁻¹) versus C_{org} (%) relationships in sediment cores. RD_P and RD_D: Rhône prodelta 1095 proximal and distal parts; SH_E and SH_W: GoL shelf eastern and western parts; HD: Head of the CdC 1096 Canyon. NS: non-significant. In surface sediments, R^2 is 0.54, the regression coefficient +0.101, and 1097 the origin +0.023 (p < 0.01). 1098 1099 Table 5. Period covered by the cores and time trends observed from the HgT concentration profiles (\uparrow increase, \downarrow decrease) for the various cores. 1100

Table 6. Quantities of Hg_{anthr} (Mg) accumulated in various parts of the sediment of the GoL and its
 continental rise. The calculation method is given in Material and Methods (section 3.4.) and Table
 SI.4.

1104	Table 7. Parameters of the Michaelis-Menten r	elationships between MMHg and HgT. Km (μ g g ⁻¹)

1105 values were calculated for an "*a*" value of 0.056 μ g g⁻¹ estimated based on more than 1400 couple

values (Cossa et al., 2014). Italics for sediment trap samples; RD_P and RD_D: Rhône prodelta proximal
 and distal parts; SH: GoL shelf; CdC: Cap de Creus; Core WB was collected in the Balearic Abyssal

1108 Plain in the Western Mediterranean (Cossa et al., 2021).

- 1109
- 1110

1111

Figure captions

Figure 1. Sample sites in the Gulf of Lion (GoL). CdC: Cap de Creus; BC: Bourcart Canyon; Open circles: grab samples; filled circles: sediment cores; Red cross: sediment traps. The brown line indicates

- 1114 the limit of the continental shelf (isobath 200 m); the blue lines indicate the axes of the canyons.
- 1115 **Figure 2.** Mercury (HgT) concentrations and chemical characteristics of the material collected in trap
- HD located at the head of Cap de Creus Canyon during the period October 2004 June 2005.
- Figure 3. Mercury (HgT) concentration profiles *versus* time in the sediment cores collected Rhône prodelta area. (a) cores RHS-KS22 and RHS-KS57; (b) cores 61C, 62C, and 94-21.

1119 **Figure 4**. (a) Mercury (HgT), (b) organic carbon (C_{org}), and (c) aluminum (Al) concentration profiles

1120 *versus* time in the sediment cores RHS-KS57 collected Rhône prodelta area. The insert is an enlarged

scale for HgT and HgT:C_{org} ratio. WWI and WWII refer to World War I and II, respectively.

Figure 5. Mercury (HgT) concentration profiles *versus* time or depth in the sediment cores from the shelf (a), the CdC Canyon (b), and BC Canyon (c).

Figure 6. Mercury (HgT) concentration profiles in the sediment cores from the continental rise. (a)
cores I and L *versus* time and (b) cores I, L, KIGC2, and KIGC5 *versus* depth.

Figure 7. Mercury (HgT) concentrations *versus* organic carbon (C_{org}). (a) the entire data set, and (b

- 1127 and c) for particular periods and core locations. (SHw) west part of the shelf, (HD) head of the CdC
- 1128 Canyon. Since HgT is expressed as $\mu g g^{-1}$ and C_{org} as %, the regression coefficient in mass should be 1129 multiplied by 10⁻⁴.

1130 **Figure 8**. Mercury (HgT) concentrations *versus* lead (Pb) concentrations according to various periods

- in core RHS-KS57. (a) HgT versus Pb; (b) HgT versus stable isotope Pb ratios.
- 1132



Figures



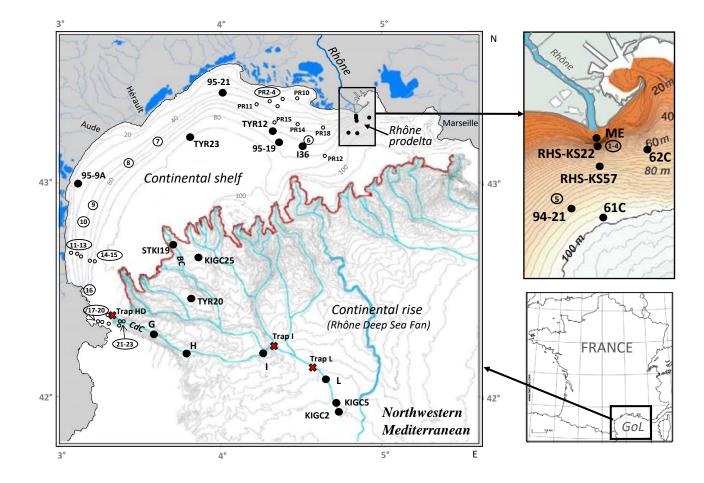
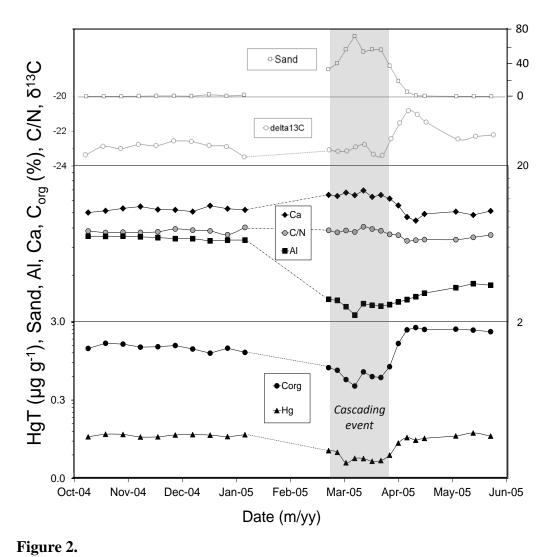


Figure 1.





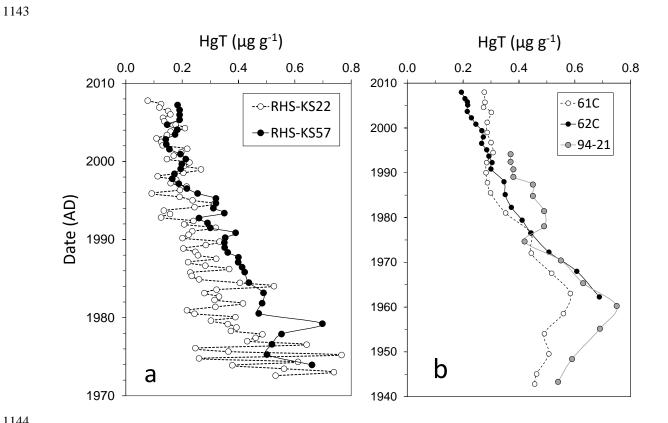
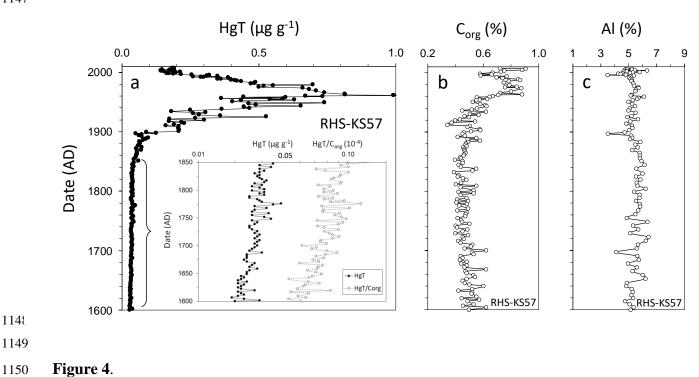
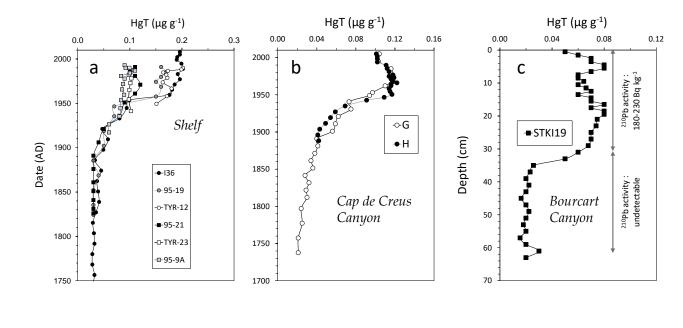


Figure 3. 1146







- **Figure 5**.

