

Web-based remote sensing of building energy performance Matlab models as web services

William Martin, Vincent Le Cam, Alexandre Nassiopoulos, Frédéric Bourquin,

Raphaël Kuate

▶ To cite this version:

William Martin, Vincent Le Cam, Alexandre Nassiopoulos, Frédéric Bourquin, Raphaël Kuate. Webbased remote sensing of building energy performance Matlab models as web services. European Geosciences Union (EGU) General Assembly 2013, Apr 2013, Vienne, Austria. Proceedings of European Geosciences Union (EGU) General Assembly 2013. hal-04481407

HAL Id: hal-04481407 https://hal.science/hal-04481407

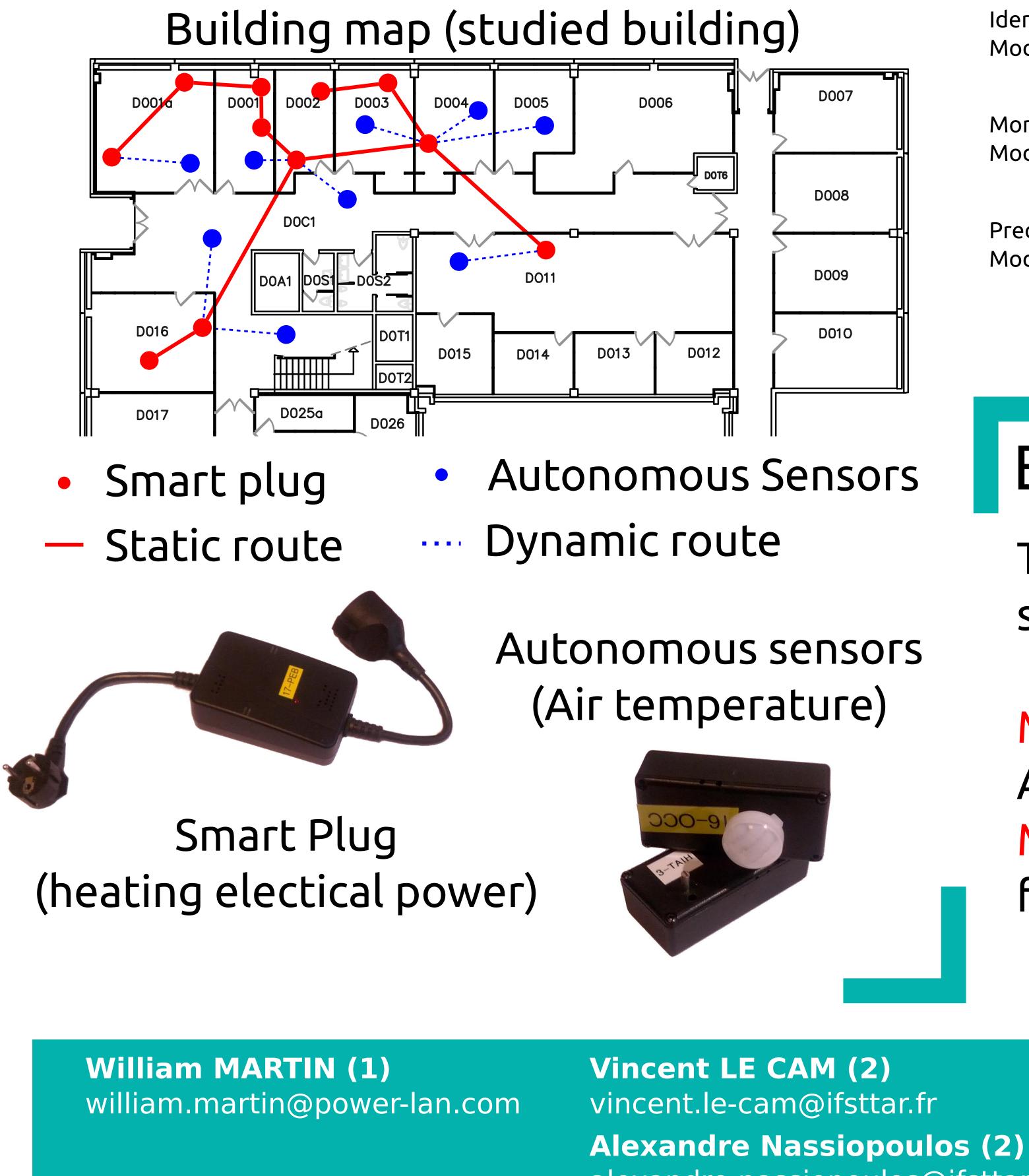
Submitted on 28 Feb 2024

HAL is a multi-disciplinary open access archive for the deposit and dissemination of scientific research documents, whether they are published or not. The documents may come from teaching and research institutions in France or abroad, or from public or private research centers. L'archive ouverte pluridisciplinaire **HAL**, est destinée au dépôt et à la diffusion de documents scientifiques de niveau recherche, publiés ou non, émanant des établissements d'enseignement et de recherche français ou étrangers, des laboratoires publics ou privés.



Smart sensors networks

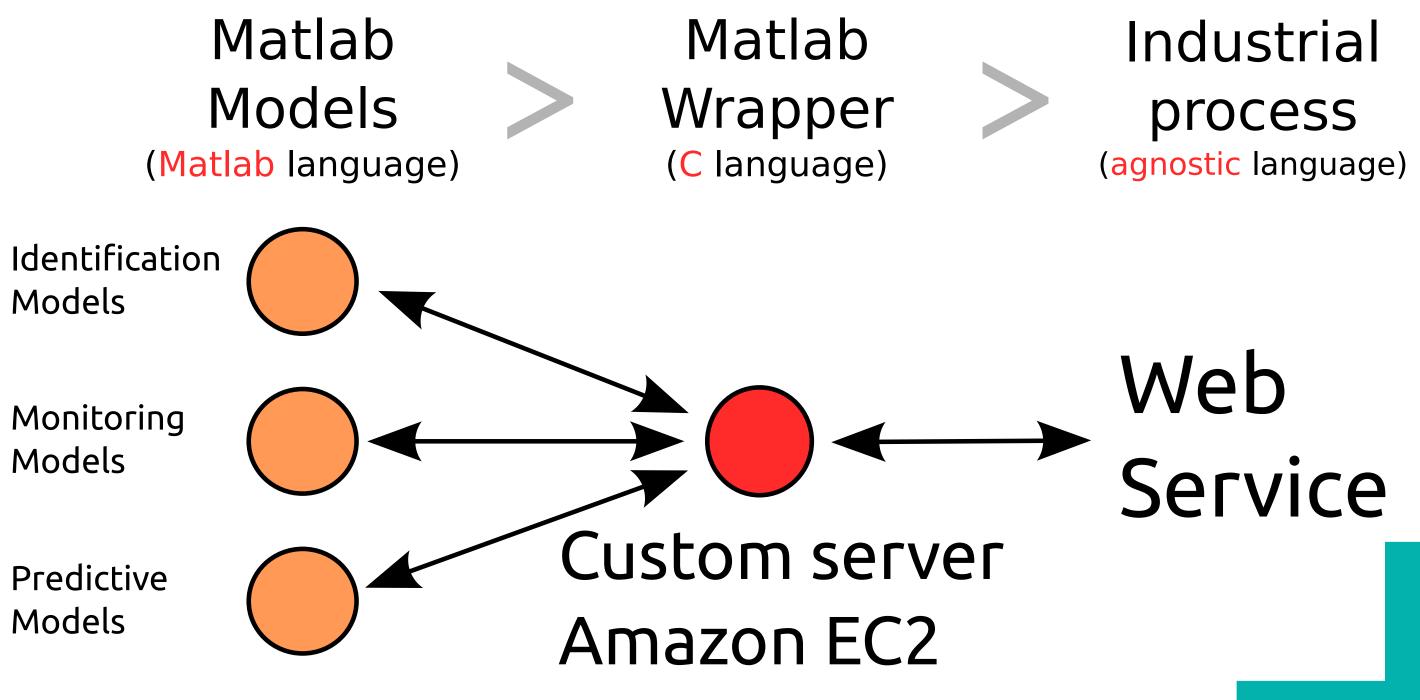
Smart sensors use a 6LoWPAN stack. Best of IP connectivity with very low power consumption. The network is built itself with IPv6 Autoconfiguration mode. The application protocol of smart sensors is inspired of Zigbee clusters.



Web-based remote sensing of building energy performance

Matlab models as web services Web Application

MatlabWrapper tool accelerates the development process of scientists models to industrial solutions. No rewrite needed !



External Web Services

application reads externals The Web services to increase data sources:

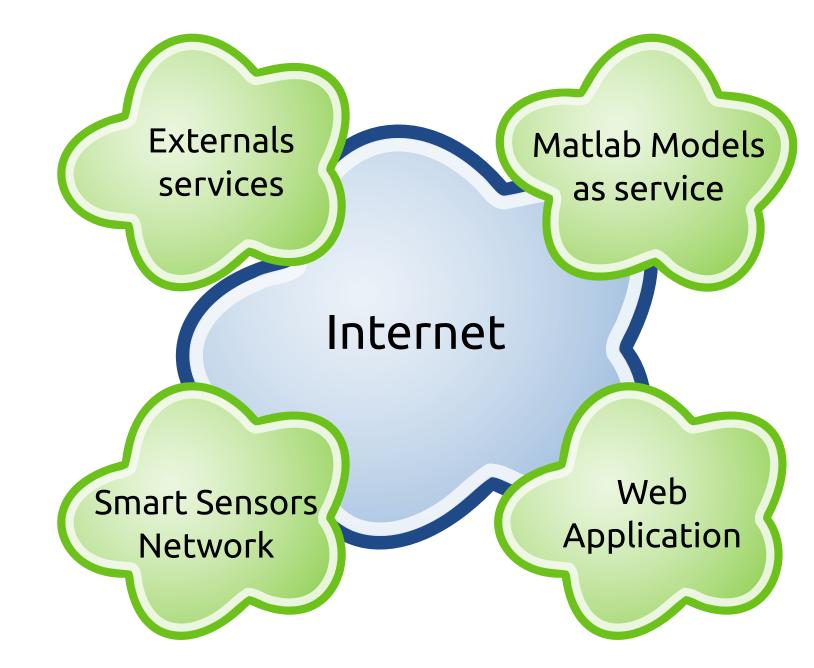
METAR, weather observation at your local Airport, no forecast, *Free* Météo-France, weather observation and forecast of the studied city, *Paying*

alexandre.nassiopoulos@ifsttar.fr

Frédéric Bourquin (3) frederic.bourquin@ifsttar.fr Raphaël Kuate (3) raphael.kuate@ifsttar.fr

The Web application stores data from smart sensors network and externals services. These data are used into matlab models to perform thermal prediction of the studied building.

Users can access to realtime sensors status, data volume per sensor, a unified export view, and configuration tools.



FOSS Software: HTTP, FTP, JSON

(1) Power-Lan, 15, rue de la Noe des Yonnieres, F-44850 St Mars du Desert, FRANCE (2) LUNAM Universite, IFSTTAR, F-44344 Bouguenais, FRANCE (3) Universite Paris-Est, IFSTTAR, F-77447 Marne la Vallée, FRANCE

Web application architecture

Debian, PHP, ØMQ, Mongrel2, MongoDB

Components and systems www.ifsttar.fr