

#### Synergies between SWOT and L-Band sensors over wetlands

Al Bitar Ahmad, Marie Parrens, Yann H. Kerr, Frédéric Frappart, Fabrice Papa, Jean-François Cretaux, Stephane Calmant, Rodrigo C.D. Paiva, Mathis Neuhauser, M.P. Bonnet

#### ► To cite this version:

Al Bitar Ahmad, Marie Parrens, Yann H. Kerr, Frédéric Frappart, Fabrice Papa, et al.. Synergies between SWOT and L-Band sensors over wetlands. SWOT Science team meeting, Jun 2016, Pasadena (CA), United States. , 2016. hal-04463472

#### HAL Id: hal-04463472 https://hal.science/hal-04463472

Submitted on 17 Feb 2024  $\,$ 

**HAL** is a multi-disciplinary open access archive for the deposit and dissemination of scientific research documents, whether they are published or not. The documents may come from teaching and research institutions in France or abroad, or from public or private research centers. L'archive ouverte pluridisciplinaire **HAL**, est destinée au dépôt et à la diffusion de documents scientifiques de niveau recherche, publiés ou non, émanant des établissements d'enseignement et de recherche français ou étrangers, des laboratoires publics ou privés.



# SOLE synergies between swot & L-Band sensors over wEtlands

### A. Al Bitar<sup>1\*</sup>, M. Parens<sup>1</sup>, Y. Kerr<sup>1</sup>, F. Frappart<sup>2</sup>, F. Papa<sup>4</sup>, J.-F. Cretaux<sup>2</sup>, S. Calmant<sup>2</sup>, R. Paiva<sup>5</sup>, M. Neuhaser<sup>1</sup>, M. P. Bonnet<sup>3</sup>

<sup>1</sup>CESBIO, Toulouse, France <sup>3</sup>GET, Toulouse France <sup>5</sup> IPH, Porto Alegre, Brazil <sup>2</sup> LEGOS, Toulouse, France <sup>4</sup> IRD, Marseille, France

### Introduction

Monitoring of inland water surfaces via remote sensing over tropical areas is a challenging task because of impact of vegetation and cloud cover. Surface Water & Ocean Topography (SWOT) mission will provide global monitoring of inland waters height and extent with high spatial resolution and a 21 days cycle. Several microwave based products have been elaborated to monitor these surfaces (Papa et al. 2010). Based on results during CAL/VAL of SMOS (Al Bitar et al., 2012), new studies at CESBIO showed the potential of L-Band SMOS (Soil Moisture and Ocean Salinity) mission to monitor water surfaces in tropical areas under the vegetation at relatively high temporal scale (3-7days) but low spatial resolution (25km). In this project we aim at studying the synergistic potential of the use of SWOT futur data over wetlands with L-Band data from radiometers namely SMOS (ESA/CNES) and SMAP (Soil Moisture Active Passive – NASA).

## Motivations



SWOT will provide unprecedented information over wetlands via its interferometric capabilities. SWOT mission is expected to provide water extent and height over wetland areas but at a low temporal resolution/



We recently showed the capabilities of L-Band radiometers to monitor water sufaces over large extents at a relatively high temporal resolution in all



Wetlands Water Volumes

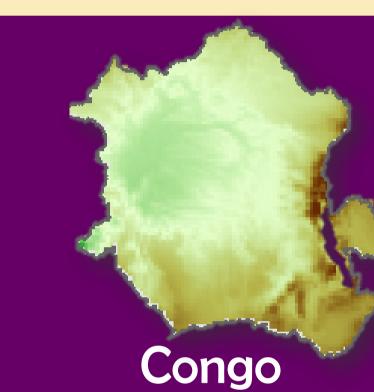
The combination of the two previous products will provide unprecedented monitoring at 3 days and kilometric over densly vegetated wetlands

# Regions of interest

Three major tropical basins are considered :



Well documented bassin with a fair ammount of validation information.



Poor ammount of validation information and difficult accessibility so space hydrology is cruciale here.

80°W 72°W

More chalenging for L-Band microwave (RFI: Radio frequency interferencies). It is a major transboundaries bassin (Hussein et al.)

**Gange-BH** 

### First Results over Amezon

#### **Altimetry and water fraction**

Correlation coefficient (r) between SWAF and Jason-2 (2010-2012)

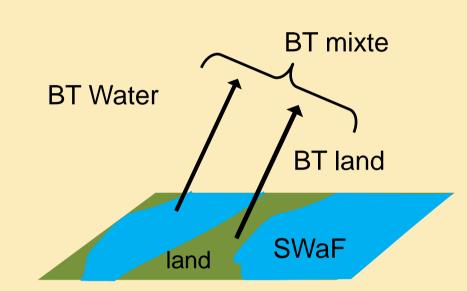
32H	32V	37H	

weather and under vegetation.

# Methods

### Phase 1 : water fraction & altmetric data comparision

Water fractions from SMOS and SMAP is computed for the respective mission durations using a simple double component radiative transfert modeling.



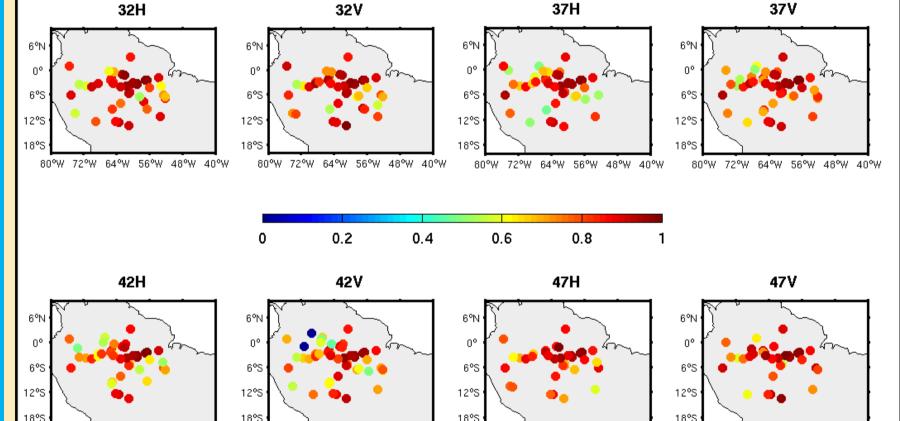
 $BT_{p,mixte}(t,\theta) = SWaF_p(t,\theta)BT_{p,water}(t,\theta) + (1 - SWaF_p(t,\theta))BT_{p,forest,veg,soil}(t,\theta)$ 

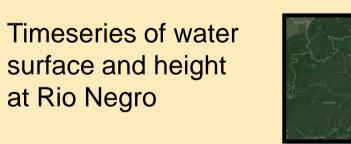
BT water: - Computed following Klein & Swift, 1977 **BT** forest: - Extracted over one pixel composed by tropical forest only BT mixte: - SMOS/CATDS BT L3 data (then SMAP L1 BT)

The product is be compared with the altmetric data from Jason-2, Sentinel-3, SARAL -Altika. A time series analysis between the different component of the water budget observed via remote sensing is done to depict the contribution of wetlands into the hydrologic cycle as observed with this new product.

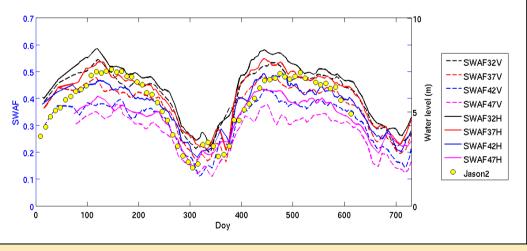
### Phase 2 s water volumes by use of altmeters and water fractions

Based on Frappart et al. (2012), we combine the Jason-2 and the SMOS/SMAP water fractions to obtain water volumes of wetlands. A SWOT-like product will also be produced using the hydrology simulator.



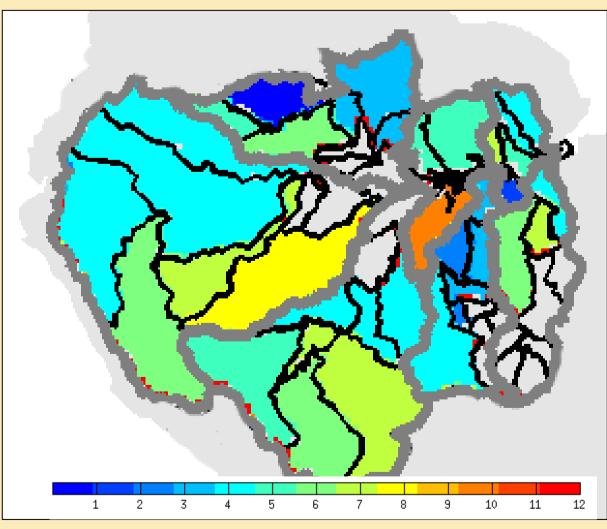






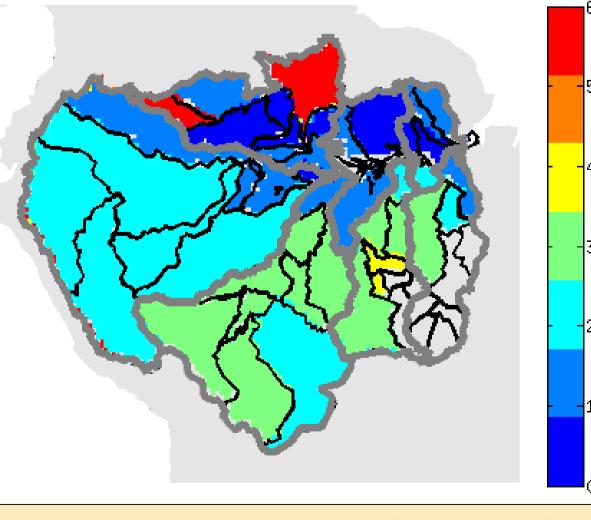
#### Only significant stations are plotted (pValue < 0.01)

### Link with TRMM rainfall

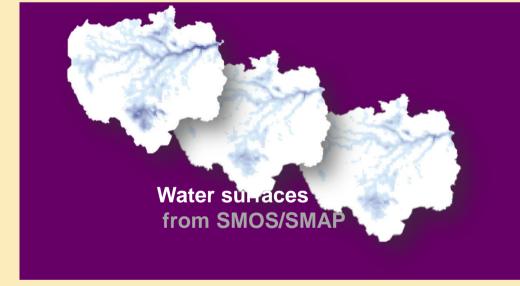



Lag in weeks between water surface and rainfall

### Link with discharge at outlet



Lag in months between water surface and discharge





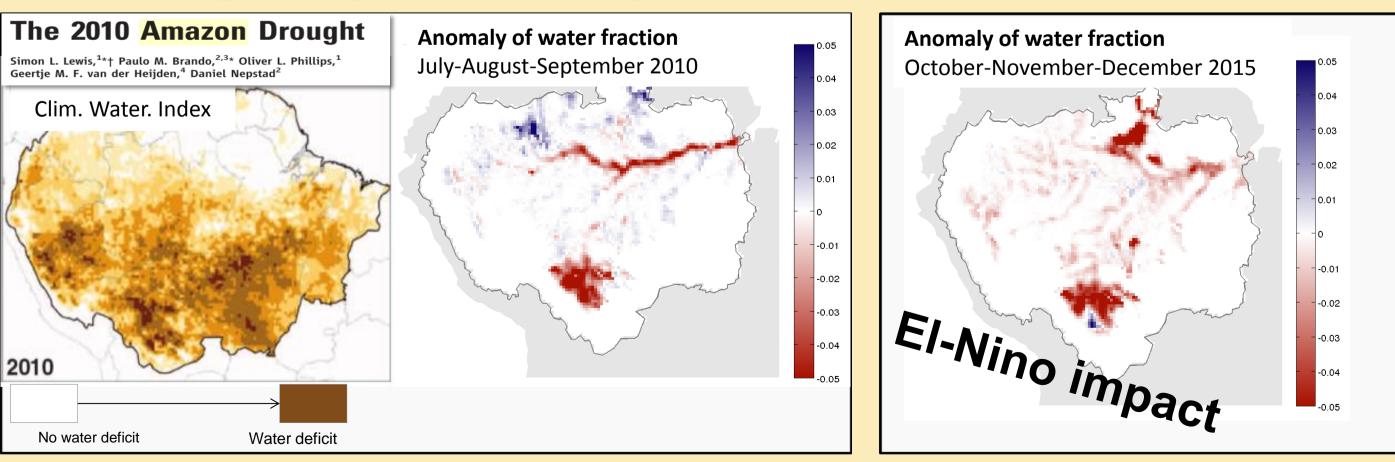


### Phase 3 & Assimilation of products into hydrodynamic models

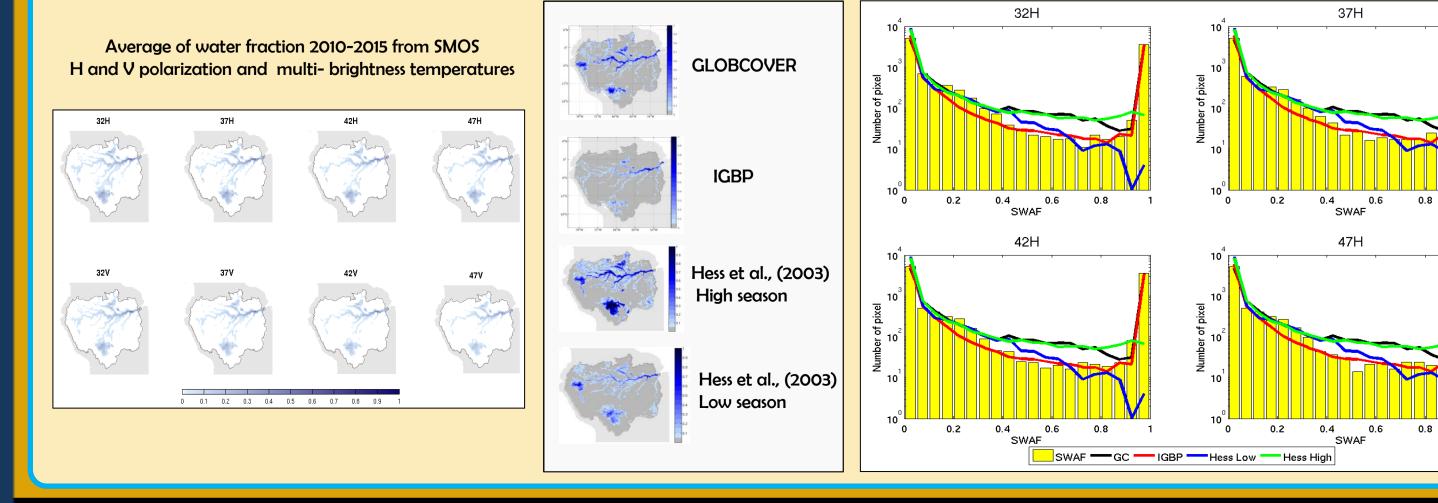
- Assimilation of wetland water heights (SWOT base line) in IPH-MGB model
- Assimialtion of water surface fraction in IPH-MGB model
- Assimilation of wetlands reservoir volumes in IPH-MGB model

## Applications

### - Enhancing drought monitoring



**Comparing with static maps** Static maps aggregated to 25km EASE2 Histogram of SWAF against static maps over Amazon



#### - Enhancing stream flow modelling

The project aims at answering the question on how will the merging of SWOT and L-Band data help in improving stream flow estimation over Tropical basins.

Acknowledgments: This work is financed via the TOSCA-SOLE CNES SWOT Science Team grant and CNES post-doc program. We thank CNES/IFremer for SMOS CATDS data and Legos/CNES for Hydroweb data.

SWOT science team meeting – June 2016 – Pasadena CA, USA

0.8