

RFID tracking for monitoring deadwood mobility in a small coastal Mediterranean mountainous river: implementation and preliminary results

François Charles, Lucas Laveissière, Michel Groc, Jean-André Magdalou,

Joseph Garrigue

▶ To cite this version:

François Charles, Lucas Laveissière, Michel Groc, Jean-André Magdalou, Joseph Garrigue. RFID tracking for monitoring deadwood mobility in a small coastal Mediterranean mountainous river: implementation and preliminary results. 2024. hal-04443320

HAL Id: hal-04443320 https://hal.science/hal-04443320

Preprint submitted on 7 Feb 2024

HAL is a multi-disciplinary open access archive for the deposit and dissemination of scientific research documents, whether they are published or not. The documents may come from teaching and research institutions in France or abroad, or from public or private research centers.

L'archive ouverte pluridisciplinaire **HAL**, est destinée au dépôt et à la diffusion de documents scientifiques de niveau recherche, publiés ou non, émanant des établissements d'enseignement et de recherche français ou étrangers, des laboratoires publics ou privés.

- 1 Ce manuscrit est destiné au numéro spécial "50 ans de la Massane"
- 2 Titre
- 3 RFID TRACKING FOR MONITORING DEADWOOD MOBILITY IN A SMALL COASTAL MEDITERRANEAN
- 4 MOUNTAINOUS RIVER: IMPLEMENTATION AND PRELIMINARY RESULTS
- 5
- 6 Noms des auteurs en italique et en majuscules ;
- 7 FRANÇOIS CHARLES*(a), LUCAS LAVEISSIERE(b), MICHEL GROC(b), JEAN-ANDRE MAGDALOU(c), JOSEPH
 8 GARRIGUE(c)
- 9
- 10 Affiliations et adresses des auteurs, y compris l'adresse électronique de l'auteur correspondant ;
- (a) Sorbonne Université, CNRS, UMR8222, Laboratoire d'Ecogéochimie des Environnements
 Benthiques (LECOB), 66650 Banyuls-sur-Mer, France
- (b) Sorbonne Université, CNRS, FR3724, Observatoire Océanologique de Banyuls, 66650 Banyuls sur-Mer, France
- 15 (c) Réserve Naturelle Nationale de la Forêt de la Massane, Sorbonne Université, UPMC Univ Paris
- 16 06, Observatoire Océanologique de Banyuls, 66650 Banyuls-sur-Mer, France
- 17 * corresponding author, email: charles@obs-banyuls.fr

18 Abstract

19 Rivers transport a wide variety of materials, ranging from submillimeter-sized sediment particles 20 to entire trees. The transported deadwood constitutes a vital component of wooded river ecosystems. 21 The inputs of wood constantly alter the morphology of watercourses and influence river flow. Given the 22 inherently complex and diverse nature of river systems, a thorough exploration of their diversity is 23 justified to identify recurring trends in the dynamics of deadwood transport. This need becomes 24 imperative in regions already facing prolonged episodes of drought, frequent heatwaves, and an 25 increase in extreme precipitation events. In the specific context of the Massane River, a small 26 Mediterranean mountain river, our study aimed to lay the groundwork for a long-term monitoring of 27 deadwood transport by the watercourse. We began by conducting an inventory of large woody debris 28 present in the riverbed. Subsequently, we adapted an RFID-based tracking system to monitor deadwood 29 movement. Finally, we measured the distances traveled by wood pieces displaced following the initial 30 rise in water levels, a consequence of RFID tagging of wood pieces. This sequential approach indicated 31 that approximately one-third of the total deadwood stock volume was likely to be transported during 32 an ordinary flood event. The use of RFID technology effectively enabled the downstream tracking of 33 wood movement and revealed that even a moderate flood event could transport recently deposited 34 wood pieces nearly 4 kilometers. This work marks the initiation of a long-term monitoring effort to trace 35 the movement of deadwood from the river's source to its estuary and examine the relationship between 36 flood event types and the extent of wood transport.

37

38 Keywords: Rivers, Runoff, Floods, Large woody debris, Coarse wood, Radio telemetry, Tracking,39 Displacement length

40

41 Version française

42 Résumé

Les rivières transportent une grande variété de matériaux, allant des particules de sédiments de taille submillimétrique aux arbres entiers. Le bois mort transporté constitue un élément vital des écosystèmes fluviaux boisés. Les apports de bois modifient constamment la morphologie des cours d'eau et influent sur le débit fluvial. Étant donné la nature intrinsèquement complexe et diversifiée des systèmes fluviaux, une exploration approfondie de leur diversité est justifiée pour identifier les tendances récurrentes dans la dynamique du transport du bois mort. Ce besoin devient impératif dans les régions déjà confrontées à des épisodes prolongés de sécheresse, des vagues de chaleur fréquentes 50 et une augmentation des événements de précipitations extrêmes. Dans le contexte spécifique de la 51 rivière de la Massane, une petite rivière de montagne méditerranéenne, notre étude visait à poser les 52 bases d'une surveillance à long terme du transport du bois mort par le cours d'eau. Nous avons 53 commencé par réaliser un inventaire des débris ligneux volumineux présents dans le lit de la rivière. Par la suite, nous avons adapté un système de suivi basé sur la technologie RFID pour surveiller le 54 mouvement du bois mort. Enfin, nous avons mesuré les distances parcourues par les morceaux de bois 55 56 déplacés suite à la montée initiale du niveau de l'eau, conséquence du marquage RFID des morceaux de 57 bois. Cette approche séquentielle a indiqué qu'environ un tiers du volume total du stock de bois mort était susceptible d'être transporté lors d'un événement de crue ordinaire. L'utilisation de la technologie 58 59 RFID a efficacement permis le suivi aval du mouvement du bois et a révélé qu'un événement de crue modéré pouvait transporter des morceaux de bois récemment déposés sur près de 4 kilomètres. Ce 60 travail marque le début d'un effort de surveillance à long terme visant à retracer le mouvement du bois 61 mort depuis la source de la rivière jusqu'à son estuaire et à examiner la relation entre les types 62 63 d'événements de crue et l'étendue du transport du bois.

64 INTRODUCTION

65 The deadwood plays a key role in the functioning of habitats that succeed along the land-to-sea 66 continuum (Maser and Sedell, 1994; Naiman et al., 1999). Fallen branches and trees in riparian forests 67 create structurally rich riverbanks (Naiman and Décamps, 1997), offering habitats for various species 68 including insects (Parisi et al., 2021), amphibians (Herbeck and Larsen, 1999), mammals (Radu, 2006), 69 and birds (Mikusinski and Angelstam, 1997). Deadwood's role persists as it enters the riverbed, 70 providing crucial shelter, spawning areas, and foraging opportunities for aquatic life (Angermeier and 71 Karr, 1984; Anderson et al., 1984). Releasing organic substances, deadwood also contributes to major 72 biogeochemical cycles, enriching surrounding water with essential nutrients (Bilby and Likens, 1980). 73 Downstream, deadwood maintains its ecological importance (Sleeter and Coull, 1973) and served as a 74 long-term carbon sink (Canuel and Hardison, 2016), contributing to climate change mitigation (Mcleod 75 et al., 2011; Russell et al., 2015; Zeng, 2008).

Rivers act as natural conduits for large woody debris (Harmon et al., 1986). A comprehensive
understanding of the dynamics of deadwood transport in rivers is crucial for identifying areas prone to
debris accumulation (Comiti et al., 2016). This knowledge provides the necessary foundation for
developing strategies for flood mitigation and responding to extreme flood events (Mazzorana et al.,
2018; Nicholson et al., 2012).

81 Any efforts to characterize the spatial distribution and transport of deadwood in river systems 82 provide valuable insights into the natural processes that shape river environments (Pedroli et al., 2002). 83 These insights, in turn, guide initiatives related to river restoration and biodiversity conservation (Roni 84 et al., 2015; Wohl et al., 2015). Quantifying the temporal dynamics of wood in rivers can be achieved 85 using various techniques (MacVicar et al., 2009). Among these, individual tracking techniques offer 86 valuable assessments of wood mobilization, deposition, and transport distance. Visual methods, such 87 as the recognition of individual pieces based on shape, location, and the presence of distinctive features of the debris(Lienkaemper and Swanson, 1987), as well as labeling wood pieces with waterproof acrylic 88 89 paints (Jacobson et al., 1999) or using vinyl plastic number tags for identification (Haga et al., 2002), 90 have provided valuable information on individual wood movement. However, these visual methods are 91 limited in accuracy and durability. In contrast, radio telemetry using RFID facilitates real-time data 92 collection through remote sensing, enables precise location tracking of multiple pieces of deadwood 93 simultaneously (Schenk et al., 2014), all without frequent replacements or maintenance efforts.

Originally conceived to enhance military radar systems (Hanbury Brown, 1994), RFID has
 evolved into a widely utilized practical identification tool across various fields, including logistics, supply
 chain management, and ecological conservation. RFID technology has played an important role in

97 monitoring animal movements, migration patterns, and behaviors, providing valuable insights for
98 habitat preservation and species conservation (Harrison and Kelly, 2022; Kissling et al., 2014; Skov et al.,
99 2008). More recently, their use in tracking the movement of wood (MacVicar et al., 2009; Ravazzolo et
100 al., 2015; Schenk et al., 2014) and pebbles (Cassel et al., 2020, 2017) has expanded their range of
101 applications to the study of processes in river environments.

102 In the present work, we relied on this approach for characterizing the transport of deadwood 103 along a small mountainous forested Mediterranean river. The Mediterranean forests, despite covering 104 only a small area of the world's forests, harbor a remarkable diversity of woody species (Gauquelin et 105 al., 2018). However, climate change poses challenges as this region experiences shifts in precipitation 106 patterns, with overall decreases in precipitation and an increase in extreme rainfall (Zittis et al., 2019). 107 River flow and discharge are expected to decrease significantly, leading to water scarcity, more frequent 108 droughts and severe flood events (Tramblay and Somot, 2018). These changes are likely to influence 109 the timing and magnitude of wood inputs, causing fluctuations in wood transport and deposition 110 dynamics within these river systems.

The overall objective of this study is to initiate RFID tracking to monitor the mobility of deadwood in the Massane River, a small mountainous river that originates in the foothills of the French Pyrenees and flows into the Mediterranean Sea. The study aims to achieve three specific objectives: quantifying the distribution of deadwood in the riverbed, developing an RFID tracking protocol for individual pieces of deadwood in a forested and rugged environment, and gaining insights from the first significant flood event that resulted in the movement of the RFID-tagged deadwood pieces.

117

118 MATERIAL AND METHODS

119 Study site

120 The Massane River, depicted in Figure 1, originates at an elevation of 970 meters in the Eastern 121 Pyrenees foothills and meanders for 22.02 kilometers before it reaches the Mediterranean Sea. The 122 watershed area covering this region spans 17.2 square kilometers. As the river flows from its source to 123 the confluence with the Source of Alemanys at an elevation of 610 meters, it traverses the National 124 Nature Reserve of the Massane Forest (336 ha), covering a distance of 5.2 kilometers. In this particular section, the river exhibits a steep gradient of 6.5%, flanked by 18.4 hectares of riparian forest. The most 125 126 prevalent tree species in this area are beech (Fagus sylvatica) and alder (Alnus glutinosa). While beech 127 trees can be found throughout this section of the river, alder trees are limited to altitudes below 800 128 meters.

129

130 Deadwood stock in the upper river stretch

131 In June 2021, a survey was conducted in the river section that crosses through the reserve, as 132 shown in Figure 1. The purpose of the survey was to assess the quantity and distribution of deadwood 133 along the watercourse. The surface area of the channel in this section of the river is estimated to be 4.9 134 hectares. Data collection involved measuring various parameters for each piece of wood found in the 135 riverbed, including length, average diameter, tree species, degradation state, and geographical position. The measurements of individual wood pieces, including fallen tree trunks and branch sections, were 136 137 used to calculate volumes using a cylinder equation. Deadwood was quantified as cubic meters per 138 hectare (m^3 ha⁻¹) and pieces per hectare (pieces ha⁻¹).

For this study, deadwood was defined as individual logs with dimensions of at least 0.1 meters in diameter and 0.4 meters in length. This specific definition was chosen to standardize wood size in relation to the stream bank's full width (Comiti et al., 2006). In certain areas, like Lavail Gorge, the river narrows significantly, with a distance of only 2.5 meters between the rocky walls that enclose the waterway. To assess the degradation process, a scale from 1 to 4 was used to characterize the decay stage of the deadwood pieces. The state of decay was determined based on external appearance and wood density, as follows:

- Stage 1: Recently recruited pieces of dense wood with intact bark, leaves, or buds at the ends
 of branches.
- Stage 2: Dense wood with more than 70% of its bark intact and no signs of abrasion from river
 scouring.
- Stage 3: Pieces of wood that are still dense, have spent several months in the riverbed, lost
 more than 70% of their bark, and show clear signs of abrasion.

152

• Stage 4: Completely rotten wood that decomposes upon contact or under weak pressure.

Stages 1, 2, and 3 represent deadwood that can be mobilized during floods, while Stage 4 represents
non-transportable wood that will inevitably decay when the river rises again. Stages 1 and 2 specifically
capture recent recruitment of deadwood into the river.

156

157 RFID tracking in the field

158 *RFID system description*

159 RFID technology, originally developed for managing inventory, logistics, and various applications 160 like microchipping domestic animals, gates, and access points, is typically employed in scenarios where 161 the tagged object is mobile, while the reader, connected to a powered main PC, remains stationary. 162 Although embedded solutions exist, they often require carrying a laptop or tablet, which can be 163 cumbersome, power-consuming, and fragile. Due to the absence of an off-the-shelf solution, we 164 undertook the development of a lightweight and compact reading device designed for pedestrian use 165 over long distances in rugged natural environments (Plate I).

166 In our system, we utilized active RFID tags equipped with onboard batteries, enabling signal 167 exchanges at a frequency of 433.92 MHz over distances of up to 100 meters. To capture, read, and 168 record the information received by the receiver, we employed an Arduino AT Mega 2560 169 microcontroller board. The RS232 PC serial port signals from the RFID reader were converted into logic-170 level data using a serial adapter RS232/TTL module connected to the universal asynchronous reception 171 and transmission (UART) serial port 1 of the board. Subsequently, the identification number and 172 received signal strength indicator (RSSI) level of the detected tag were displayed in real-time via the I2C 173 (Integrated Circuit Interface) port of the microcontroller on an LCD I2C 20x40 Arduino module (Plate I). 174 Data was further stored on a micro SD card as a text file using a micro-SD reader/writer module 175 connected to the serial peripheral interface (SPI) port of the microcontroller. The recording frequency 176 matched the emission rate of the tags, which transmitted one signal every 2 seconds. Each acquisition 177 was timestamped and included latitude and longitude data collected from a GPS module (Adafruit 178 Ultimate GPS Breakout) connected to the UART2 port of the AT Mega board. A 12V 6800 mA 179 rechargeable li-ion battery provided power for the system, enabling operation for more than 8 hours. 180 The complete detection system, including the protective casing, had a weight of 550 grams and 181 dimensions of 13x12x12 cm.

All RFID equipment used in this study was designed by ELA Innovation in France. The tags employed were PUCK IDs® tags, the receiver was the SCIEL READER lite® reader, and the antenna used was the semi-directional SLENDER III® antenna. Detailed technical specifications can be found on the manufacturer's website at https://elainnovation.com/. We procured the equipment from the CIPAM company.

187

188 Experimental Setup

The tagged wood used in the experiment consisted of beech logs measuring 0.6 m in length and
ranging in diameter from 0.11 to 0.15 m. A total of fifty freshly cut logs were equipped with RFID tags,
each with a base measuring 57 mm and a height of 20 mm (Plate I). These RFID tags were inserted into

pre-drilled slots in the wood and securely affixed using silicone glue. On July 17, 2021, starting from the
 source of the river, these tagged wood logs were systematically placed at 100-meter intervals along the
 riverbed.

After installation and prior to the occurrence of the next flood event, data collection involved measuring the received signal strength indicator (RSSI) levels at various distances within the study environment. This data collection aimed to capture the signal propagation patterns within the complex terrain of the study site while ensuring the RFID tags remained operational. The data files recorded by the reading systems were processed to calculate the distances between different detector positions and the tagged wood logs. These distances were determined using the Haversine equation, which accounts for the curvature of the Earth.

To characterize the attenuation of RSSI as the radio signal propagates, we employed a simplified
 equation based on the Free Space Path Loss (FSPL) model, as shown below:

$$RSSI = RSSI_0 - 10 \times n \times \log_{10}(d) \quad (1)$$

RSSI represents the received signal strength indicator level. *RSSI*₀ is the received signal strength level at a reference distance of 1 meter. *n* is the attenuation parameter, which is a parameter that determines the rate of power decrease of the signal with distance. *d* is the distance, in meters, between the transmitter and receiver of the signal. The parameter n can vary depending on the environment, obstacles, and propagation path characteristics. In a free space environment, without obstacles or reflections, the typical value of n is generally close to 2.

211

212 Analysis of tag travel distances and transport outcomes

After the initial significant rainfall events that occurred following the installation of the tags, we conducted surveys along the river to locate the marked wood logs. Using the data collected by the RFID reading system, we retrieved the GPS coordinates corresponding to the reader's position that corresponded to the best-recorded RSSI level for each tag.

To determine the distances covered by the tags, we obtained the geo-referenced course of the river from the repository maintained by the French national administration service for water data (http://www.sandre.eaufrance.fr/geo/CoursEau/Y0110540). We then applied the Haversine formula to calculate the distances between consecutive points on this route. By summing the lengths of these consecutive intervals, we could calculate the distance between each geo-referenced point on the river and the position of the river's source. With knowledge of the distance between the source and the tag at time 't' (i.e., before the rainfall event) and the distance at time 't+dt' (i.e., after the rainfall event), we were able to calculate the travel distance of the tags during the time interval 'dt' by taking the difference between the two distances. The assessment of wood transport was quantified in terms of meters traveled per flood event. Additionally, we carefully recorded whether the logs ended up isolated or in a logjam, either within or outside the river's main channel after their transport.

229

230 RESULTS

231 Deadwood distribution and quantification

The survey conducted in June 2021 revealed that a total of 368 pieces of wood, equivalent to 75 pieces per hectare (ha⁻¹), were present in the channel of the upper river stretch, representing a combined volume of 32.9 m³ (7.7 m³ ha⁻¹) (Figure 2). Across the entire 5.2-kilometer stretch of the river, these wood pieces were distributed widely. Only a few areas, notably near the Couloumates cabins (Figure 2A), were observed to have a scarcity of deadwood.

The majority of the deadwood, both in terms of the number of pieces and volume, originated from beech trees (82-78%) and alder trees (12-13%). Wood pieces with a length smaller than the width of the river at its narrowest point, which is 2.5 meters, constituted 74% of the counts and 34% of the total deadwood volume (Figure 2B). The most common state of degradation observed was stage 3, characterized by wood pieces that had spent some time in the riverbed, shedding over 70% of their bark, and displaying evident signs of abrasion. This stage accounted for 85% of the overall deadwood volume. Stage 4, indicative of completely rotten wood, comprised 6% of the total deadwood volume.

245 RFID tracking

246 Between the completion of the inventory and September, there were no rainfall events that 247 caused the marked logs to move. During this period, the recordings of RFID tag signals in the intricate 248 study site environments showed notable background noise. This led to very low received signal strength 249 indicator (RSSI) measurements for short distances between RFID tags and the reader, as illustrated in Figure 3A. This was partly due to the presence of obstacles that weakened the signal's range but 250 251 primarily because the reader's reception antenna was semi-directional. Consequently, when the antenna was not aligned with the tag, the RSSI value decreased. To address this issue and apply the 252 253 signal attenuation model, we filtered the data to retain only the highest RSSI values within a 5-meter 254 range (Figure 3A).

This analysis, conducted on all the tags in place at the time of measurement (Figure 3B), indicated that the best RSSI value was around -90 dB. The average value of the attenuation parameter, 'n,' was 5.1, with extreme values ranging from 3.5 to 6.7, and a mean detection range of 134 meters, lying between the extreme values of 73 and 220 meters.

The monitoring of the tags allowed us to detect that one tag went missing in the vicinity of the
Couloumates cabins, and two others malfunctioned before the onset of the first flood. We replaced the
faulty tags, while the missing one was not replaced.

262

263 Tag travel distances

Initially, starting from the source, tagged wood logs were positioned at 100-meter intervals in the riverbed (Figure 4A). An episode of rainfall occurred on September 16th and 18th, 2021. The daily precipitation accumulations recorded at the meteorological station within the reserve during these days did not exceed 22 mm per day. However, the cumulative effect was substantial enough to induce the movement of deadwood within the river. The position of the tags after this event (Figure 4B) indicates that the majority of the marked logs were displaced, sometimes over long distances. Three marked wood pieces exited the reserve boundaries.

271 The observed maximum value was 3840 meters (Figure 5). Individual analysis of travel distances confirmed that nearly all of the marked pieces moved, some (e.g., tags 2B3, 2BD, 2DB, 2E2) by a few 272 273 meters, and others (e.g., tags 2B9, 2C3, 2D3, 2E1) over several kilometers. The median value was 790 274 meters. Fifty percent of the tagged wood travelled between 330 m and 1550 m. Deadwood that was 275 susceptible to transport was mobilized by the rising water level, with no observable effect of the initial 276 position of the wood piece on the distance traveled. Of the logs, half ended up isolated, while the other 277 half became part of logjams. Location categorization revealed that 65% remained within the river's main 278 channel, while 35% were deposited outside the main channel after transport.

279

280 DISCUSSION

281 Reflections on study scope

Our study provides quantitative insights into the stock and condition of deadwood in a small coastal Mediterranean mountainous river. It demonstrates the efficiency of RFID tracking in evaluating deadwood mobility and introduces additional findings on the transport of these materials following an initial flood event. However, it is essential to consider these results within the context of inherent limitations stemming from methodological choices. These limitations encompass the dimensions and context of deadwood assessment in the riverbed, the reliability of the RFID tracking equipment, and the 288 sampling and methodology used to evaluate deadwood transport. Firstly, the selected dimensions of 289 deadwood logs may influence the interpretation of the total deadwood stock in the river. However, this 290 choice does not undermine the main findings of our study, which primarily focused on 'large wood 291 debris' significantly impacting fluvial dynamics. Besides, this decision enables a comparative analysis 292 with data previously collected by the reserve's managers (Magdalou et al., 2009). A minor yet tangible 293 limitation concerns the reliability of the RFID tracking equipment. Malfunctions, such as the lack of 294 waterproofness of tags or unexpected battery depletion, may affect result precision and data 295 interpretation. The interpretation of signal loss in cases where a wood piece was not retrieved raised 296 questions about the possibility of it being transported beyond search limits or ceasing activity without 297 movement. Without visual confirmation of the presence of a wood piece that was no longer emitting a 298 radio signal, we assumed that the last flood event had caused its movement. However, the tagged log 299 was excluded from further tracking. Nevertheless, such incidents fortunately remained infrequent. The 300 final limitation pertains to the sampling and methodology employed to evaluate deadwood transport. 301 This includes the introduction of specific logs, which might not precisely emulate the behavior of naturally occurring deadwood. While this limitation narrows our focus to recently recruited isolated 302 deadwood stocks, rather than encompassing the entire stock in the river, our findings hold value in 303 304 addressing this specific aspect. The approach also holds significance as it initiates a tracking process for 305 deadwood from its entry into the riverbed, adding another dimension to our understanding of its 306 mobility.

307

308 Main study findings

309 *Deadwood stocks*

Our study revealed a significant decline in both the number of deadwood pieces and the total volume of deadwood in the river when compared to data recorded between 2001 and 2008 (Magdalou et al., 2009). Additionally, the observed ongoing trend of increased predominance of beech and alder at the expense of other tree species at that time has become more pronounced. These differences and shifts reflect natural variability in annual wood inputs and river flows emphasizing the amplified impact of climatic disturbances on tree mortality and the decline in the riparian forest stand.(Allen et al., 2010; Carnicer et al., 2011; Ruiz-Benito et al., 2013).

The river's narrow width acts as a natural filter, allowing primarily wood pieces smaller than 2.5 meters in length to be transported over long distances during annual floods. Nevertheless, the amount of deadwood mobilized by an annual flood remains substantial, representing approximately one-third of the total stock volume, according to our estimates. The tagged wood pieces used in our study provided valuable insights into the maximum distances that logs can travel during floods, as small
isolated logs are more responsive to changes in water flow and may travel longer distances compared
to larger logs (Ruiz-Villanueva et al., 2016).

324

325 RFID Reliability

326 During the current survey, the recovery rate of tagged logs reached 96%, a figure higher than 327 typically reported in the literature (MacVicar et al., 2009; Ravazzolo et al., 2015; Schenk et al., 2014). 328 This performance can be attributed to two key factors: pre-flood monitoring of the RFID beacon group 329 and the river's configuration. The monitoring of RFID beacons before the flood event ensured the 330 continued activity of the maximum number of tagged logs. Furthermore, the Massane River, being a 331 small river with a single channel, significantly simplified the process of recovering tagged wood pieces by reducing the width of possible search areas. The RFID tag reading system demonstrated remarkable 332 333 robustness in traversing the river. The RFID signal interpretation and recording module, weighing less 334 than 600 g, accounted for only a small fraction of the total weight of the reading system, which included 335 the 2 kg detection antenna. However, this weight discrepancy was compensated by the antenna's excellent long-distance detection capabilities. Despite variations in the maximum detection range from 336 337 one RFID tag to another due to natural obstacles and wave reflections disrupting the radio signal propagation locally, the system consistently performed well. The 'n' values for the attenuation 338 339 parameter were consistently higher than the characteristic value for signal propagation in an obstacle-340 free open space. Values exceeding 5 should be considered relative, as they are rarely achievable in real-341 world conditions. These artifacts result from the limitations of the model used to represent the datasets 342 collected for certain tags. Typically, the recovered logs were visually confirmed. In all instances, a higher 343 or near -120 dB RSSI value indicated the presence of the marked log within a distance of less than 10 344 meters. With GPS measurements having an accuracy of about 5 meters, the badge's position could be 345 determined with a margin of error of less than 15 meters in the worst-case scenario.

346 Wood mobility

We observed a significant absence of deadwood in the river section adjacent to the Couloumates cabins (Figure 2A). Notably, one of our tagged logs disappeared before any rise in the river's water level. This particular area serves as a bivouac site for hikers. Despite our efforts to locate the log for which we had the GPS position, we suspect that the log, along with its RFID tag, might have been removed from the river to be burned. However, apart from this unexpected incident, the RFID monitoring proved to be effective and precise. 353 The rise in river water levels following the September rainfall prompted the displacement of 354 almost all marked pieces. In contrast to previous studies based on introduced wood in steep-gradient 355 watercourses (Millington and Sear, 2007, and others), our research reveals the potential for wood to 356 travel considerable distances—up to 17% of the river's total length—even with a minor increase in the 357 water level (Steeb et al., 2017). The arrangement of the logs, initially evenly spaced along the watercourse into the riverbed, was significantly altered, revealing areas with varying degrees of 358 359 clustering. Wood logs were transported downstream until they were deposited either on rock outcrops, 360 incorporated into logiams, or ejected onto the banks outside the riverbed. These positions assumed a 361 more natural state (Plate II), indicating a stability gradient likely developed due to the transport and 362 deposition conditions of the wood pieces. This new situation provides a more accurate representation 363 of flood-induced changes in deadwood mobility.

364 Following this initial movement, 37% of the pieces remain isolated in the riverbed, highly 365 mobilizable, and 28% caught in a logjam inside the main channel of the river can be considered as 366 potentially easily mobilizable during a typical flood event. Pieces of wood trapped in logiams or 367 deposited on the riverbanks can be remobilized during more intense flood events, provided these flood 368 events occur before the degradation process is complete. This is highly probable since it takes at least a 369 decade for a piece of beech wood to completely degrade in this environment (Charles et al., 2022). 370 Continuing the monitoring will help determine the pace at which deadwood continues its downstream 371 journey and whether flood intensity and contextual factors (isolated/trapped-in-a-logjam; in/out of the 372 riverbed) influence the mobilization and transport of wood (Oettel et al., 2022).

373 The daily precipitation accumulations that triggered the movement of deadwood were relatively low. 374 The measuring station located at Mas d'en Tourens, 14 km from the source, did not record any 375 significant rise in the water level. These precipitation events followed a long period of drought, resulting 376 in substantial runoff. The rains were brief but intense enough to cause a noticeable rise in the water 377 level in the upper reaches of the watercourse. This event, by causing the disintegration of water 378 reservoirs formed by logjams and the creation of new ones, had a localized effect on both accelerating 379 and slowing down the river's flow rate. These observations highlight the challenge of linking deadwood 380 movement to flood events, emphasizing the localized effects of precipitation even in small-scale areas.

381

382 Implications of the study

Understanding the storage of deadwood, the processes governing it, and the dynamics of its
 transport is a prerequisite for the choice of effective river management strategies, particularly in the
 face of significant climate changes (Benda and Sias, 2003). Such strategies aim to reduce the risk of

386 watercourse obstruction, enhance flood prevention measures, and support river restoration efforts 387 (Wohl et al., 2015). In the context of our study, which focuses on a small coastal Mediterranean 388 mountainous river in its natural state, several key observations are worth highlighting. A substantial 389 portion of the deadwood in this river consists of relatively small pieces. When isolated within the 390 riverbed, these pieces have the potential for long-distance transportation even during minor water level 391 rising events. The river's narrow width leads to the fragmentation of larger tree pieces before they can 392 be transported. This fragmentation process reduces the risks typically associated with exceptionally 393 large pieces that could damage infrastructure. Occurrences of logiams and resulting barriers in the river 394 play a crucial role in mitigating the impacts of rising water levels during flood events. These logiams 395 contribute to the natural regulation of river flow and help preserve essential stream habitats. This work 396 sets the stage for the continuation of investigations, determining whether the tagged wood pieces will 397 persist in their downstream journey. It aims to establish a clear link between the intensity of flood events 398 and induced movements, while also evaluating the durability of RFID tagging. In essence, these initial 399 findings underscore the importance of preserving natural river environments with minimal human 400 intervention. Allowing natural processes, such as deadwood accumulation and logiam formation, to 401 continue enhances the resilience of river ecosystems and their ability to manage flood events 402 effectively. This approach aligns with sustainable river management practices and contributes to the 403 overall health and stability of these vital ecosystems.

404

405 Acknowledgments

406 This research, part of the Xyloscope project coordinated by FC, has been made possible through 407 the support of the French national program EC2CO (Continental and Coastal Ecosystem). We would like 408 to extend our sincere gratitude to several individuals for their invaluable contributions to this research. 409 First and foremost, we express our appreciation to Mr. Bernard Latour from the Office National des 410 Forêts for generously providing the wooden pieces crucial to this study. Special thanks are extended to 411 Esther for her dedicated efforts in installing the pieces in the river, Philippe for his valuable assistance 412 during field research, and Hippolyte for his significant contributions to data extraction and formatting. 413 Additionally, we would like to acknowledge the opportunity to present the findings of this manuscript 414 at the colloquium celebrating the 50th anniversary of the Forêt de la Massane, held from November 22 415 to 24, 2023, at the Observatoire Océanologique de Banyuls. This event, expertly organized by Elodie 416 Magnanou and Diane Sorel, provided a platform to share and discuss the research. We express our 417 heartfelt gratitude to Elodie and Diane for their kind invitation and the opportunity to be part of this 418 memorable event.

419

421 Literature cited

- 422 Allen, C.D., Macalady, A.K., Chenchouni, H., Bachelet, D., McDowell, N., Vennetier, M., Kitzberger, T.,
- 423 Rigling, A., Breshears, D.D., Hogg, E.H. (Ted), Gonzalez, P., Fensham, R., Zhang, Z., Castro, J., Demidova,
- 424 N., Lim, J.-H., Allard, G., Running, S.W., Semerci, A., Cobb, N., 2010. A global overview of drought and
- 425 heat-induced tree mortality reveals emerging climate change risks for forests. For. Ecol. Manag. 259,
- 426 660–684. https://doi.org/10.1016/j.foreco.2009.09.001
- Anderson, N.H., Steedman, R.J., Dudley, T., 1984. Patterns of exploitation by stream invertebrates of
 wood debris (xylophagy): With 2 figures and 2 tables in the text. SIL Proc. 1922-2010 22, 1847–1852.
 https://doi.org/10.1080/03680770.1983.11897584
- Benda, L.E., Sias, J.C., 2003. A quantitative framework for evaluating the mass balance of in-stream
 organic debris. For. Ecol. Manag. 172, 1–16. https://doi.org/10.1016/S0378-1127(01)00576-X
- Bilby, R.E., Likens, G.E., 1980. Importance of Organic Debris Dams in the Structure and Function of
 Stream Ecosystems. Ecology 61, 1107–1113. https://doi.org/10.2307/1936830
- 434 Canuel, E.A., Hardison, A.K., 2016. Sources, Ages, and Alteration of Organic Matter in Estuaries. Annu.
 435 Rev. Mar. Sci. 8, 409–434. https://doi.org/10.1146/annurev-marine-122414-034058
- 436 Carnicer, J., Coll, M., Ninyerola, M., Pons, X., Sánchez, G., Peñuelas, J., 2011. Widespread crown
- 437 condition decline, food web disruption, and amplified tree mortality with increased climate change-
- 438 type drought. Proc. Natl. Acad. Sci. 108, 1474–1478. https://doi.org/10.1073/pnas.1010070108
- 439 Cassel, M., Dépret, T., Piégay, H., 2017. Assessment of a new solution for tracking pebbles in rivers
 440 based on active RFID: A NEW SOLUTION FOR TRACKING PEBBLES IN RIVERS BASED ON ACTIVE RFID.
 441 Earth Surf. Process. Landf. 42, 1938–1951. https://doi.org/10.1002/esp.4152
- 442 Cassel, M., Piégay, H., Fantino, G., Lejot, J., Bultingaire, L., Michel, K., Perret, F., 2020. Comparison of
 443 ground-based and UAV a-UHF artificial tracer mobility monitoring methods on a braided river. Earth
- 444 Surf. Process. Landf. 45, 1123–1140. https://doi.org/10.1002/esp.4777
- 445 Comiti, F., Lucía, A., Rickenmann, D., 2016. Large wood recruitment and transport during large floods:
 446 A review. Geomorphology 269, 23–39. https://doi.org/10.1016/j.geomorph.2016.06.016
- 447 Gauquelin, T., Michon, G., Joffre, R., Duponnois, R., Génin, D., Fady, B., Bou Dagher-Kharrat, M.,
- 448 Derridj, A., Slimani, S., Badri, W., Alifriqui, M., Auclair, L., Simenel, R., Aderghal, M., Baudoin, E.,
- 449 Galiana, A., Prin, Y., Sanguin, H., Fernandez, C., Baldy, V., 2018. Mediterranean forests, land use and
- 450 climate change: a social-ecological perspective. Reg. Environ. Change 18, 623–636.
- 451 https://doi.org/10.1007/s10113-016-0994-3
- 452 Haga, H., Kumagai, T., Otsuki, K., Ogawa, S., 2002. Transport and retention of coarse woody debris in
- 453 mountain streams: An in situ field experiment of log transport and a field survey of coarse woody
- debris distribution: COARSE WOODY DEBRIS IN MOUNTAIN STREAMS. Water Resour. Res. 38, 1-1-1-
- 455 16. https://doi.org/10.1029/2001WR001123
- 456 Hanbury Brown, R., 1994. Robert Watson-Watt, the Father of Radar. Eng. Sci. Educ. J. 3, 31–40.
- 457 Harmon, M.E., Franklin, J.F., Swanson, F.J., Sollins, P., Gregory, S.V., Lattin, J.D., Anderson, N.H., Cline,
- 458 S.P., Aumen, N.G., Sedell, J.R., Lienkaemper, G.W., Cromack, K., Cummins, K.W., 1986. Ecology of
- 459 coarse woody debris in temperate ecosystems, in: Advances in Ecological Research. Elsevier, pp. 59–
- 460 234. https://doi.org/10.1016/S0065-2504(03)34002-4

- 461 Harrison, N.D., Kelly, E.L., 2022. Affordable RFID loggers for monitoring animal movement, activity, and
 462 behaviour. PLOS ONE 17, e0276388. https://doi.org/10.1371/journal.pone.0276388
- 463 Herbeck, L.A., Larsen, D.R., 1999. Plethodontid Salamander Response to Silvicultural Practices in
- 464 Missouri Ozark Forests. Conserv. Biol. 13, 623–632. https://doi.org/10.1046/j.1523-
- **465** 1739.1999.98097.x
- 466 Jacobson, P.J., Jacobson, K.M., Angermeier, P.L., Cherry, D.S., 1999. Transport, Retention, and
- 467 Ecological Significance of Woody Debris within a Large Ephemeral River. J. North Am. Benthol. Soc. 18,
 468 429–444. https://doi.org/10.2307/1468376
- Kissling, W.D., Pattemore, D.E., Hagen, M., 2014. Challenges and prospects in the telemetry of insects:
 Insect telemetry. Biol. Rev. 89, 511–530. https://doi.org/10.1111/brv.12065
- Lienkaemper, G.W., Swanson, F.J., 1987. Dynamics of large woody debris in streams in old-growth
- 472 Douglas-fir forests. Can. J. For. Res. 17, 150–156. https://doi.org/10.1139/x87-027
- 473 MacVicar, B.J., Piégay, H., Henderson, A., Comiti, F., Oberlin, C., Pecorari, E., 2009. Quantifying the
- temporal dynamics of wood in large rivers: field trials of wood surveying, dating, tracking, and
- 475 monitoring techniques. Earth Surf. Process. Landf. 34, 2031–2046. https://doi.org/10.1002/esp.1888
- 476 Magdalou, J.-A., Hurson, C., Garrigue, J., 2009. Dynamique du bois mort et impact des crues sur
- 477 quelques espèces riveraines. Trav. Réserve Nat. Massane Travaux de la Massane n°80, 33.
- 478 Maser, C., Sedell, J.R., 1994. From the forest to the sea: the ecology of wood in streams, rivers,479 estuaries, and oceans. St. Lucie Press, Delray Beach, FL.
- 480 Mazzorana, B., Ruiz-Villanueva, V., Marchi, L., Cavalli, M., Gems, B., Gschnitzer, T., Mao, L., Iroumé, A.,
- 481 Valdebenito, G., 2018. Assessing and mitigating large wood-related hazards in mountain streams:
- recent approaches. J. Flood Risk Manag. 11, 207–222. https://doi.org/10.1111/jfr3.12316
- 483 Mcleod, E., Chmura, G.L., Bouillon, S., Salm, R., Björk, M., Duarte, C.M., Lovelock, C.E., Schlesinger,
- 484 W.H., Silliman, B.R., 2011. A blueprint for blue carbon: toward an improved understanding of the role
- 485 of vegetated coastal habitats in sequestering CO ₂. Front. Ecol. Environ. 9, 552–560.
- 486 https://doi.org/10.1890/110004
- 487 Mikusinski, G., Angelstam, P., 1997. European woodpeckers and anthropogenic habitat change: a
 488 review. Vogelwelt 277–283.
- 489 Naiman, R.J., Balian, E.V., Bartz, K.K., Latterell, J.J., 1999. Dead Wood Dynamics in Stream Ecosystems,
- 490 in: Proceedings of the Symposium on the Ecology and Management of Dead Wood in Western Forests.491 pp. 23–48.
- 492 Naiman, R.J., Décamps, H., 1997. The Ecology of Interfaces: Riparian Zones. Annu. Rev. Ecol. Syst. 28,
 493 621–658. https://doi.org/10.1146/annurev.ecolsys.28.1.621
- 494 Nicholson, A.R., Wilkinson, M.E., O'Donnell, G.M., Quinn, P.F., 2012. Runoff attenuation features: a
- 495 sustainable flood mitigation strategy in the Belford catchment, UK. Area 44, 463–469.
- 496 https://doi.org/10.1111/j.1475-4762.2012.01099.x
- 497 Parisi, F., Innangi, M., Tognetti, R., Lombardi, F., Chirici, G., Marchetti, M., 2021. Forest stand structure
- 498 and coarse woody debris determine the biodiversity of beetle communities in Mediterranean
- 499 mountain beech forests. Glob. Ecol. Conserv. 28, e01637.
- 500 https://doi.org/10.1016/j.gecco.2021.e01637

- Pedroli, B., de Blust, G., van Looy, K., van Rooij, S., 2002. Setting targets in strategies for river
 restoration. Landsc. Ecol. 5–18.
- 503 Radu, S., 2006. The Ecological Role of Deadwood in Natural Forests, in: Gafta, D., Akeroyd, J. (Eds.),
- 504 Nature Conservation, Environmental Science and Engineering. Springer Berlin Heidelberg, Berlin,
- 505 Heidelberg, pp. 137–141. https://doi.org/10.1007/978-3-540-47229-2_16
- 506 Ravazzolo, D., Mao, L., Picco, L., Lenzi, M.A., 2015. Tracking log displacement during floods in the
- **507** Tagliamento River using RFID and GPS tracker devices. Geomorphology 228, 226–233.
- 508 https://doi.org/10.1016/j.geomorph.2014.09.012
- Roni, P., Beechie, T., Pess, G., Hanson, K., 2015. Wood placement in river restoration: fact, fiction, and
 future direction. Can. J. Fish. Aquat. Sci. 72, 466–478. https://doi.org/10.1139/cjfas-2014-0344
- 511 Ruiz-Benito, P., Lines, E.R., Gómez-Aparicio, L., Zavala, M.A., Coomes, D.A., 2013. Patterns and Drivers
- of Tree Mortality in Iberian Forests: Climatic Effects Are Modified by Competition. PLoS ONE 8,
 e56843. https://doi.org/10.1371/journal.pone.0056843
- 514 Ruiz-Villanueva, V., Piégay, H., Gurnell, A.M., Marston, R.A., Stoffel, M., 2016a. Recent advances
- 515 quantifying the large wood dynamics in river basins: New methods and remaining challenges: Large
- 516 Wood Dynamics. Rev. Geophys. 54, 611–652. https://doi.org/10.1002/2015RG000514
- 517 Ruiz-Villanueva, V., Wyżga, B., Zawiejska, J., Hajdukiewicz, M., Stoffel, M., 2016b. Factors controlling
- **518** large-wood transport in a mountain river. Geomorphology 272, 21–31.
- 519 https://doi.org/10.1016/j.geomorph.2015.04.004
- 520 Russell, M.B., Fraver, S., Aakala, T., Gove, J.H., Woodall, C.W., D'Amato, A.W., Ducey, M.J., 2015.
- 521 Quantifying carbon stores and decomposition in dead wood: A review. For. Ecol. Manag. 350, 107–
- 522 128. https://doi.org/10.1016/j.foreco.2015.04.033
- 523 Schenk, E.R., Moulin, B., Hupp, C.R., Richter, J.M., 2014. Large wood budget and transport dynamics
- on a large river using radio telemetry. Earth Surf. Process. Landf. 39, 487–498.
- 525 https://doi.org/10.1002/esp.3463
- 526 Skov, C., Brodersen, J., Nilsson, P.A., Hansson, L.-A., Brönmark, C., 2008. Inter- and size-specific
- patterns of fish seasonal migration between a shallow lake and its streams. Ecol. Freshw. Fish 17, 406–
 415. https://doi.org/10.1111/j.1600-0633.2008.00291.x
- 529 Sleeter, T.D., Coull, B.C., 1973. Invertebrates associated with the marine wood boring isopod, Limnoria
 530 tripunctata. Oecologia 13, 97–102. https://doi.org/10.1007/BF00379623
- Tramblay, Y., Somot, S., 2018. Future evolution of extreme precipitation in the Mediterranean. Clim.
 Change 151, 289–302. https://doi.org/10.1007/s10584-018-2300-5
- 533 Wohl, E., Lane, S.N., Wilcox, A.C., 2015. The science and practice of river restoration: THE SCIENCE
- **534** AND PRACTICE OF RIVER RESTORATION. Water Resour. Res. 51, 5974–5997.
- 535 https://doi.org/10.1002/2014WR016874
- 536 Zeng, N., 2008. Carbon sequestration via wood burial. Carbon Balance Manag. 3, 1.
- 537 https://doi.org/10.1186/1750-0680-3-1
- 538 Zittis, G., Hadjinicolaou, P., Klangidou, M., Proestos, Y., Lelieveld, J., 2019. A multi-model, multi-
- 539 scenario, and multi-domain analysis of regional climate projections for the Mediterranean. Reg.
- 540 Environ. Change 19, 2621–2635. https://doi.org/10.1007/s10113-019-01565-w
- 541

542 Plate & Figure captions:

543 Plate I: RFID System. The detection system is mounted on a carrying rack to traverse the river in search 544 of tagged badges; RFID tags are inserted inside the pieces of wood. When a tag is detected, the reading 545 system displays the tag's identification code, the signal reception strength indication (RSSI), and the 546 geographic coordinates of the detection point on a liquid crystal display. All information is stored on a 547 micro SD card.

Plate II: After the initial movement, the RFID tagged wood pieces assumed a more natural position than
when initially introduced into the riverbed. Wood logs are found in large logjams, wedged between
rocks, beneath large logs, or simply deposited directly on the riverbed.

- Figure 1: Study Site Location and course of the Massane River. The polygon delineates the boundaries
 of the National Nature Reserve of the Massane Forest.
- 553 Figure 2: Deadwood in the upper river riparian forest (A) Mapping of the locations of large wood pieces

along the riverbed within the boundaries of the Massane Forest National Nature Reserve; (B) Boxplotsof length and volume distributions of individual wood pieces.

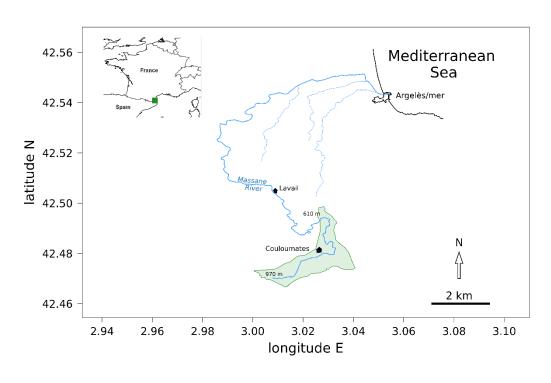
- Figure 3: RFID-tagged wood logs. (A) Example of received signal strength indication (RSSI) levels vs.
 distance between RFID tag and reader system. Each point represents an individual measurement; solid
- points indicate values used for free space path loss (FSPL) signal model calibration. (B) RSSI_O levels,
- signal attenuation parameters (n), and maximum detection distance of RFID tags in field conditions.
- Figure 4: RFID-tagged wood log locations. (A) Pre-flood, (B) Post-flood event. The polygon outlines theboundaries of the National Nature Reserve of the Massane Forest.

Figure 5: Barplot of RFID-tagged wood log travel distances. The x-axis labels indicate the initial tag positions relative to each other, from the source of the river to the exit of the river from the Reserve. Color and color tone of the bars represent whether a log was located inside (blue) or outside (green) the watercourse and its context, whether isolated (light tone) or aggregated within a logjam (dark tone) after displacement.

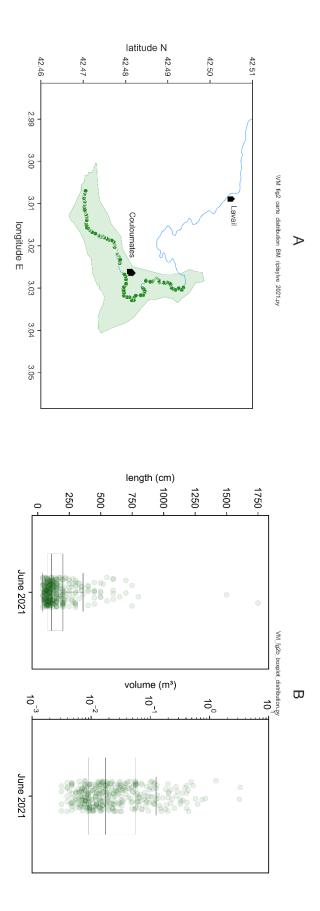
567

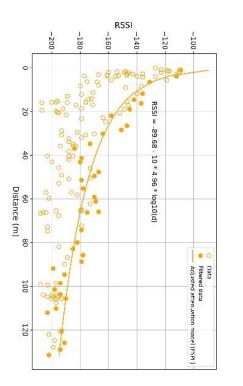




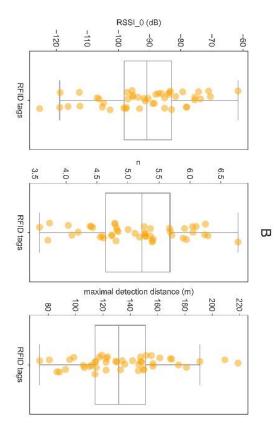


D:\Documents\Massane\Bois_Mort_Ripisylve\VM_fig1_fond_de_carte.py

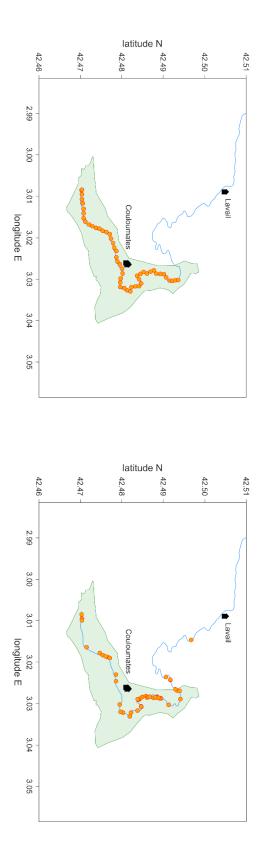




 \geq



581 Figure 4



⊳

Β

