

Investigations of the lithuanian quaternary deposits of duke Antanas Giedraitis in 1878-1895 and his approach to the theories of continental glaciation and polyglacialism

Eugenija Rudnickaitė

▶ To cite this version:

Eugenija Rudnickaitė. Investigations of the lithuanian quaternary deposits of duke Antanas Giedraitis in 1878-1895 and his approach to the theories of continental glaciation and polyglacialism. Travaux du Comité français d'Histoire de la Géologie, 2022, 3ème série (tome 36 bis), pp.109-120. hal-04424078

HAL Id: hal-04424078

https://hal.science/hal-04424078

Submitted on 29 Jan 2024

HAL is a multi-disciplinary open access archive for the deposit and dissemination of scientific research documents, whether they are published or not. The documents may come from teaching and research institutions in France or abroad, or from public or private research centers. L'archive ouverte pluridisciplinaire **HAL**, est destinée au dépôt et à la diffusion de documents scientifiques de niveau recherche, publiés ou non, émanant des établissements d'enseignement et de recherche français ou étrangers, des laboratoires publics ou privés.

Proceedings of the 47th INHIGEO Symposium, Les Eyzies, France, 2022 Special issue of the *Travaux* of COFRHIGEO T. XXXVI^{BIS}, 2022

Investigations of the lithuanian quaternary deposits of duke Antanas Giedraitis in 1878-1895 and his approach to the theories of continental glaciation and polyglacialism

Eugenija RUDNICKAITĖ

Faculty of Chemistry and Geosciences, Institute of Geosciences, Museum of Geology of Vilnius University, M. K. Čiurlionio 21/27, Vilnius LT-03101, Lithuania eugenija.rudnickaite@gf.vu.lt

Abstract. Vilnius College was founded in 1570 and Vilnius University in 1579. The Faculty of Philosophy teaches Aristotle's physics, often called natural philosophy or natural science. Geological knowledge was also provided. In the 18th century, scientific works on natural philosophy appeared at Vilnius University, which also dealt with geology. The Department of Natural History was founded in 1781, with the aim of linking science with practice and economic needs. Expeditions were organised to study the resources of the region, and collections of minerals, rocks and fossils were made. The most successful and distinguished professors were Ž. E. Žiliberas (*Joan Emmanuel Gilibert*, 1741-1814), J. G. Forsteris (*Johan Georg Forster*, 1754-1795) and St. B. Jundzilas (*Stanislaw Bonifacy Jundziłł*, 1761-1847).

The Department of Mineralogy was established in 1803. R. Simonavičius was its first head and organiser. He taught mineralogy until 1813, assembled a huge collection of mineralogy, created a classification of mineralogy, and is considered the pioneer of geological science in Lithuania. He was succeeded by Feliksas Dževinskis, who taught mineralogy from 1814 to 1817, Ignotas Horodetskis 1817-1824, Juozapas Jundzilas 1824-1825, Ignotas Jakovickis 1825-1832. After the closing of Vilnius University in 1832, a part of geognosists still worked in Vilnius Medical Surgery Academy, until its closing in 1842.

Geology as a science stopped to develop in Lithuania. For 80 years Lithuanias' geology saw only episodic interest from other universities', scientific societies', Geological committees' (since 1882) geologists. Tsarist government had no interest in prospecting local minerals. That is why geologists who originated in Lithuania tried to organise geological expeditions in an attempt to fill the gaps in the geological survey of Lithuania. Most notable example of such attempts are the geological researches in 1878, 1883, 1884 and 1885 by Antanas Giedraitis (Antoni Karol Giedroyć, 1848–1909).

Results were published in 1886 and 1887 (Giedroyc 1886a; 1886b; 1887). A summary of all research together with geological 10-verst scale map was published in 1895 (Гедройц, 1895).

Since 1882, A. Giedraitis was an associate of the Geological committee. This allowed him to carry out these geological expeditions, which (as he writes) began from his homeland, Korvio (Karvio) manor in Maišiagala region near Vilnius. He performed three main expeditions. Two were in the meridian direction. One in latitude direction. More than a third of all the expeditions are in current territory of Lithuania.

A. Giedraitis' drawings and descriptions of the observed outcrops' layers as well as the interpretation of the information suggests that he was very well acquainted with the newly established continental glaciation theory and was proponent of the theory.

He discovered there had been more than one glaciation. Some outcrops had visible sediment from two glaciations at different periods, in others even three. By supporting the polyglacialism theory he stated that he lacks data to precisely name the number of past icings. In A. Giedraitis opinion the polyglacialism theory is also supported by aging surface relief from north to south.

Keywords: Vilnius University – Continental Glaciation – Polyglacialism – Duke A.K. Giedraitis – Quaternary Deposits.

After the last division of the Republic of Both Nations in 1795 until the First World War, Lithuania was occupied by the Russian Empire, and in 1915 - German. Only in 1918 February 16 Lithuania was restored as a democratic state.

When the population came under the influence of the Russian government, they expressed dissatisfaction with conspiracies and uprisings. Vilnius University students and teachers actively participated in the particularly important uprisings of 1830-1831 and 1863-1864, which were brutally suppressed by the tsarist authorities. After each defeat, the conditions of the political and cultural life of Lithuania worsened, and the persecutions of the Russian authorities became more and more severe. The centre of Lithuanian science - Vilnius University - was closed in 1832, and geology, like other sciences, stopped developing.

After the closing of Vilnius University in 1832 a part of geognosists still worked in Vilnius Medical Surgery Academy, until its closing in 1842.

For 80 years Lithuanias' geology saw only episodic interest from other universities', scientific societies', Geological committees' (since 1882) geologists.

Tsarist government had no interest in prospecting local minerals.

That is why geologists who originated in Lithuania tried to organize geological expeditions in an attempt to fill the gaps in the geological survey of Lithuania.

The most striking example of such attempts is the geological research of Duke A.K. Giedraitis. (Antoni Karol Giedroyć, 1848–1909) (Fig. 1 and 2).

Antanas Karolis Giedraitis was born 1848 on the 20th February and baptized on the 21st.

Antanas Karolis Giedraitis died on November 8th, 1909. He was buried in the Karvis¹ cemetery (Figs. 3, 4 and 5).




Fig. 1. Antanas Karolis Giedraitis (Antoni Karol Giedroyć, 1848–1909). Drawing, 1962. From the archive of A. Grigelis




Fig. 2 Coat of arms of the Giedraičiai family (XIIIth century)

¹¹Vilnius district village in Maišiagala ward, on the south bank of Karvi's lake. In historical sources, Karvis manor first mentioned in 1691. For some time it belonged to the Giedraičiai family. There are the remains of the manor house.




Fig. 3. Karvis Church, built in 1865, with a cemetery



Fig. 4. The graves of A.K. Giedraitis and his father Edmundas have been newly arranged (photograph by E. Genutis)



Fig. 5. The Priest consecrates the renovated tombstone.19/05/2023 (photograph by V. Baltrūnas)

Most notable example of such attempts are the geological researches in 1878, 1883, 1884 and 1885 by Antanas Karolis Giedraitis (Antoni Karol Giedroyć, 1848–1909).

Results were published in 1886 and 1887 (Giedroyć 1886a; 1886b; 1887).

A summary of all research together with geological 10-verst scale (1:420,000) map was published in 1895 (Гедройц, 1895).

Since 1882, A. Giedraitis was an associate of the Geological committee. This allowed him to carry out these geological expeditions, which (as he writes) began from his homeland, Korvio (Karvio) manor in Maišiagala region near Vilnius. He performed three main expeditions. Two were in the meridian direction. One - in latitude direction. More than a third of all the expeditions are in current territory of Lithuania.

Having established relations with the Petersburg Mineralogical Society, in 1878 A. Giedraitis carried out geological work in Gardins Governorate, neighbouring Lithuania and Poland territories.

A. Giedraitis prepared the reports of these studies, which were published 1886-1887 (see bibliography). In 1882 after the establishment of the Russian Geological Committee, A. Giedraitis becomes its member and actively engages in its activities.

He conducted geological routes in Kaunas and Suvalkai provinces (Fig. 6), used their geological material for making the fifth sheet of the 10-valve scale geological map (Гедройц, 1884). Later, he conducted new geological surveys of Poliesia, the reports included a geological map compiled by him was also published (Гедройц, 1895).

Предварительный отчеть объ изслѣдованіяхъ, произведенныхъ въ 1883 году съ цѣлью составленія геологической карты листа № 5,

Геолога-сотрудника, киязя А. Э. Гедройца.

Въ настоящемъ году я, исполняя порученіе Геологическаго Комитета, осмотрѣль часть Сувальской и Ковенской губерній въ предѣлахъ карты листа № 5. Мѣстность эта не была до сихъ поръ никѣмъ изслѣдована въ геологическомъ отношенія; но, основываясь на результатахъ, добытыхъ въ сосѣднихъ мѣстностяхъ, можно было заранѣе опредѣлить общій характеръ развитыхъ въ ней образованій.

Такъ, съ одной сторовы, было навъстно, что подъ ледниковыми наносами прилежащихъ мъстностей Пруссіи развита третичная система, состоящая сверху изъ бълыхъ кварцевыхъ песковъ и красноватыхъ слюдистыхъ глинъ, содержащихъ прослойки бураго угля, которыя, судя по опредъленію Геера, принадлежатъ къ міоцену; а синзу — изъ глауконитовыхъ янтароносныхъ песковъ и глинъ, въ которыхъ были найдены олигоценовым окаменълости.

Съ другой стороны, было взябстно, что въ южной части Сувалкской губерніи находятся зеленые пески, и что въ окрестноети города Гродно встрічается міль. Містности эти были посіщены проф. Гревингкомъ и Берендтомъ, которые, на ос-



Fig. 6. A fragment of A.K. Giedraitis report on the explorations of Kaunas and Suvalki provinces in 1883

A. Giedraitis' drawings and descriptions of the observed outcrops' layers, as well as the interpretation of the information suggests that he was very well acquainted with the newly established continental glaciation theory and was proponent of the theory.

The theory of continental glaciation had only recently begun to gain ground in the scientific

world: Swiss pastor Bernar Kuhn (1787), Scotsman James Hutton; the Swiss Jean Pierre Perraudin (Fig. 7) and Ignaz Venetz (1818); Norwegian Jens Esmark (1824); German Prof. Reinchard Berngardis (1832); Louis Agassiz (1837) tried to convince that there was no "global flood" (Fig. 8).



Fig. 7. The house built by Jean-Pierre Perraudin himself is now a museum in the village of Lutjero (Switzerland) (photograph by E. Rudnickaitė)




Fig. 8. Agassiz's book *Essai sur les glac-iers* published in 1841, title page with inscription of gift autograph to Perraudin (photograph by A. Bitinas)

Finally, in 1880, the scheme of the chronology of the old glaciations was "born".

We don't know if A.K. Giedraitis had read all the works of L. Agassiz (1839, 1840, 1841, 1847, 1866). But it is safe to say that they were known to him.

A.K. Giedraitis discovered that there was more than one glaciation in the areas he studied. Some outcrops had visible sediment from two glaciations at different periods, in others even three.

By supporting the polyglacialism theory he stated that he lacks data to precisely name the number of past icings. In A.K. Giedraitis opinion

the polyglacialism theory is also supported by aging surface relief from north to south.

R. Guobytė (2023) states: «No topographic maps were available at that time; therefore, he could not map the distribution of glacial and post-glacial deposits. He emphasized that the distribution of these deposits depends greatly on the surface features he had so carefully described in his notes. A.K. Giedraitis recognized the most prominent morphological structures: a belt with numerous lakes (present-day marginal Baltija Uplands); a sandy, undulating south-eastern plain grading into dunes; and the lowland of the Nemunas low reaches. He recognized Telšiai-Raseiniai (Samogitian) and Venden (Vidzeme) uplands, nowadays

recognized as insular uplands. He described two depressions stretching southward from the Riga Bay and Peipsi (Čiudas) Lake, which nowadays are recognized as pathways for the Last Glacier flows. A.K. Giedraitis was a follower of the glacial theory and the first scientist to build a realistic, close to modern understanding, geomorphology picture of Lithuania and neighbouring areas. A.K. Giedraitis, by no doubt, is a pioneer of geomorphological mapping».

Pioneer of Quaternary research in Lithuania

Although only one phase of this scientist's life is related to Lithuania, it is definitely possible to claim that A.K. Giedraitis was one of the pioneers of Quaternary research in Lithuania (Figs. 9 and 10). He completed several routes along the banks of the Nemunas, Neris, Šventoji, Dubysa, Jura and other rivers, explored the river valleys of the territories of Belarus and Poland.

The presented geological map of A.K. Giedraitis shows that two routes were in the meridian direction (the first - from the headwaters of the Venta River through the Kaunas, Suwalki and Gardinas governorates; the second - from Vilnius along the Poliesė railway to the city of Rovno in the Voluinės governorate). The third route continued through the governorates of Minsk, Gardin, Suwalki, Lomza to Warsaw. More than a third of these routes fall on the territory of Lithuania (Fig. 27).

SPRAWOZDANIE

Z BADAŃ GIEOLOGICZNYCH

wzdłoż linii kolei Wileńsko-Rowieńskiej,

w roku 1884 i 1885 dokonanych


DEAGA

Księcia Antoniego Giedroycia.

W okolicach Wilna, na brzegach Wilii i Wilejki, charakter utworów gicologicznych przedstawia typowe formy litewskiego pojezierza. U dołu odsłania się gdzieniegdzie szary margiel lodowcowy naprzemian z piaskami, mającemi znaczną domieszkę lodowcowego materyjału. Wyżej leży zwykle lodowcowy piasek z dobrze rozwinietą zawiłą warstwowatością, zawierający niekiedy warstewki pyłowego marglu i lodowcowej gliny, a jeszcze wyżej leży szara glina lodowcowa. Z utworów tych jednakże pod samem Wilnem, wzdłuż linii kolei tylko górne ogniwo lodowcowej gliny jest odsłonięte. W glinie téj od czasu do czasu widzimy gniazda lodowcowych piasków, które z powodu kierunku linii z Pn — Pd, mają zwykle w przekrojach kształt podługowsty i tylko w części odsłonięcia, koło samego banhofu—okrągły. Oprócz lodowcowych piasków w postaci gniazd zdarzają się też i bryły plastycznej gliny lodowcowej bez głazów narzutowych, które zarówno jak i piaski zostały wyrwane z niżej leżących warstw dyluwijalnych.

Warstwowania w górnéj glinie lodowcowéj nie znać na pierwszy rzut oka, przypatrzywszy się jednak uważnie rozmywającéj czynności deszczu dostrzedz można, że pokład tej gliny składa się z kilku warstw rozdzielonych pomiędzy

Fig. 9. Fragment of the article about geological research conducted on 1884-1885 along the Vilnius - Rovno railway line






Fig. 10. The cover of A.K. Giedraitis (1895) book and the title of Chapter VI

A.K. Giedraitis was a consistent supporter of polyglacialism, he described and summarized his research data obtained by studying the relief, composition and structure of glacial formations (Figs.11, 12, 13, 14, 15, 16, 21), stratigraphy, soil formation, mineral raw materials. in 1884 in the report, he claimed that in glacial formations it is often possible to find slabs of Tertiary, Cretaceous and Jurassic formations (Figs. 12, 14, 15, 16, 18, 20, 22, 23), for example, Druskininkai, Kaimelis, Gelgaudiškis, etc. areas. Very interesting are the drawings of his outcrops, illustrating the nature of glacial accumulation and the structure of compressed moraines (Dalinkevičius *et al.*, 1969).

When describing clays of glacial origin, A.K. Giedraitis distinguished layered and non-layered clays. According to him, there are layered or banded clays in many areas (in Tauragė, Nemunaitis, near Ukmergė, etc.). He rightly assumed that it was the sediment of preglacial lakes. Unstratified clays are widespread at the margins of stratified clay basins. Peats A. Giedraitis called brown coal and studied them in the vicinity of Gardin, where they sank under red moraine loam.

The scientist concluded that the periods of warm and humid climate that existed during the Ice Age were favourable for the formation of peat (Giedroyc, 1884; 1886; 1887).

After collecting a lot of factual material, the scientist came to the conclusion that two separate morainic horizons (ed. - layers) are spread on the territory of Lithuania (Figs. 16, 18, 20, 21, 23, 26), and even three morainic clay horizons are found in Vilnius (Figs. 16, 19, 22, 24, 25). The author indicates the number of past glaciations very carefully - the morainic loam horizons differ only in colour, while the composition is very similar. The colour of morainic loams depends on the rocks that the glacier scratched as it moved, because it is precisely from them that the ice age formations were formed. By studying the composition of moraine loams and boulders, according to the author, it is possible to trace the composition of the pre-Quaternary rocks of the areas through which the glacier moved. Thus, boulders and slabs of the main layers are indicators of a pre-Quaternary bed (Figs. 18, 20, 22, 23).

A few drawings from A.K. Giedraitis, 1895 (Гедройц, 1895) publication

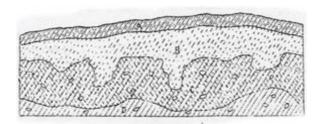


Fig. 11. Periglacial wedges



Fig. 13. Sand lenses in loam

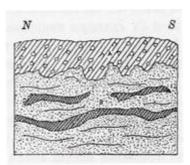


Fig. 15. Layered clay, light and pink sand and loam

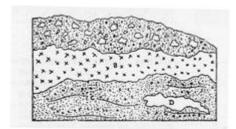


Fig. 17. Black clay layering of gravel yellowish-brown layered clay and boulders

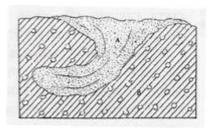


Fig.12. Inclusion texture

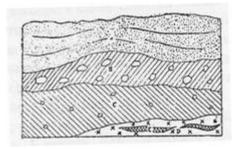


Fig. 14. Plastic clay inclusion texture in loam

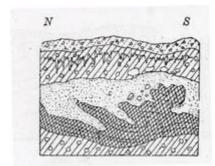


Fig. 16. Inclusive texture between two moraine layers

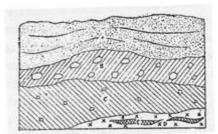


Fig. 18. Layers of glauconitic sand grey plastic morainic loam, red morainic sand and greenish laminated sand




Fig. 19. Outcrop with three layers of different moraines

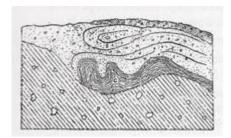


Fig. 21. A push-and-push texture between two moraine layers

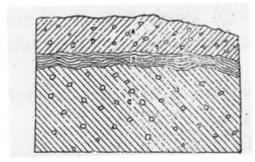


Fig. 23. Red glacial marl, layered shale and clay marl, grey glacial marl with pieces of glauconite sandstone

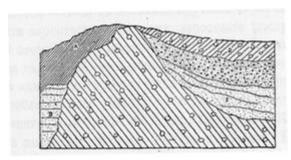


Fig. 25. Scree, glacial gruss and partly red glacial clay, glacial gravel, layered sand, grey glacial marl

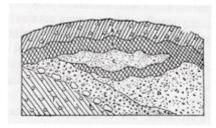


Fig. 20. Between the two moraines layers is the texture of a deformed tertiary clay layer

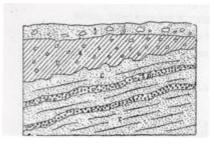


Fig. 22. Sandy clay with boulders, red glacial clay, reddish hardened sand, gravel, grey glacial sand with a predominance of glacial and tertiary material

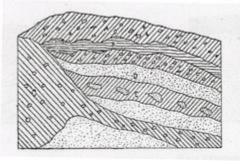


Fig. 24. Glacial sandy clay, greenish layered sandy clay, glacial marl, whitish green sand, glacial grey sandy clay, interspersed with sand, sand, grey glacial marl, greenish grey glacial sand

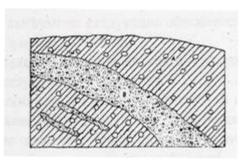


Fig. 26. glacial red clay, glacial sand; glacial red clay containing layers of glacial sand

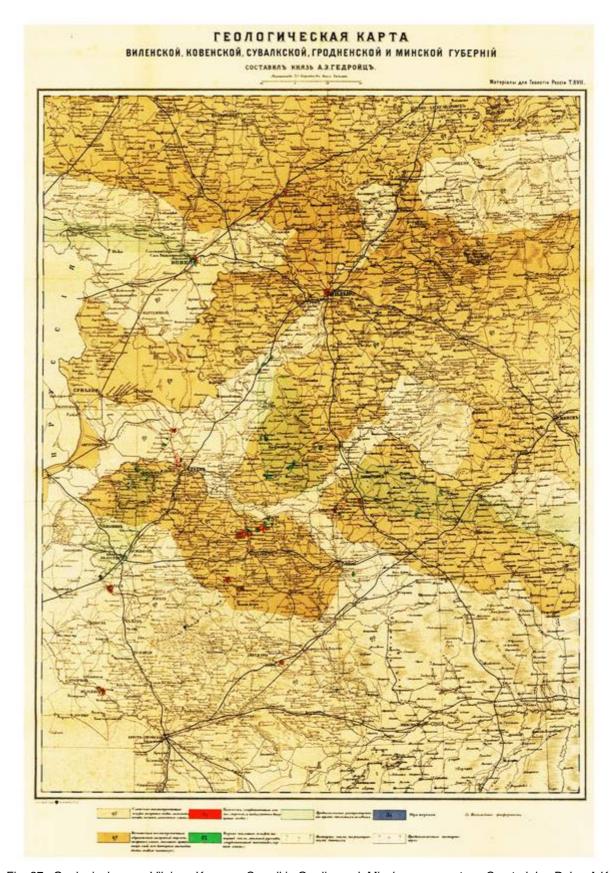


Fig. 27. Geological map. Vilnius, Kaunas, Suwalki, Gardin and Minsk governorates. Created by Duke A.K. Giedraitis. (Гедройц, 1895). General view. Digital version from the personal archive of prof. Andrzej J. Wójcik (Polish A Sc)

Instead of an epilogue

175th anniversary of the Duke and geologist A.K. Giedraitis' birth was celebrated in 2023 by the

Lithuanian community of geologists, scientists, Vilnius, Kaunas, *etc.* and Karvis township citizens.

The conference was organized, the publication dedicated to this occasion was published.

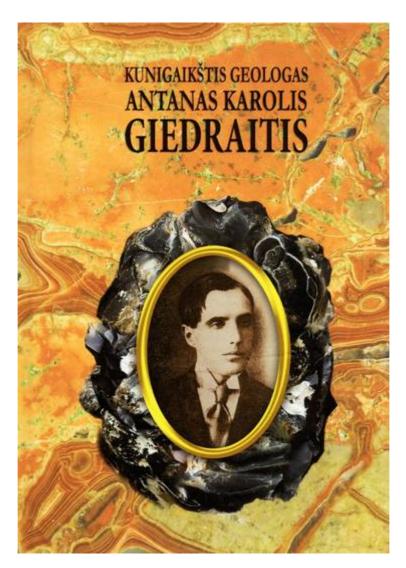


Fig. 28. Cover of the book "The Duke and the Geologist Antanas Karolis Giedraitis"

Bibliography

AGASSIZ, L. (1839). Remarks on glaciers. *Edinburgh New Philosophical Journal*, **27** (54), pp. 383-390.

AGASSIZ, L. (1840). Études sur les glaciers. 2 vols. Neuchatel, H. Nicolet.

AGASSIZ, L. (1841). Essai sur les glaciers. Laussane.

AGASSIZ, L. (1847). Système glaciaire. Nouvelles études et expériences sur les glaciers actuels. Leur structure, leur progression et leur action physique sur le sol. Paris, V. Masson.

AGASSIZ, L. (1866). *Geological sketches. First series*. Boston, Houghton Mifflin and Company.

- DALINKEVIČIUS, J., PAŠKEVIČIUS, J., VAITIEKŪNAS, P. (1969). A. Giedraitis ir jo geologiniai tyrimai Lietuvoje [A. Giedraitis and his geological research in Lithuania]. *Geografinis metraštis*, **X**., pp. 223-232.
- GIEDROYC, A. (1878). Uber Jura, Kreide, und Terciar in Rusland – Lithauen. *Schr. Deė. Phys.-Ekonom. Gesellschaft*. Bd. **XX**. Königsberg.
- GIEDROYC, A. (1886a). Sprawozdanie z poszukiwan geologicznych, dokonanych w gub. Grodzienskiej i przyleglych jej powiatach Królestwa Polskiego i Litwy w roku 1878. *Pomiętnik Fizyjograficny*. **Dział. II**. *Gieologija z chemiją*. **II.1**. *Gieologia*, **t. VI**. Warszawa, 1886, pp. 3-16.
- GIEDROYC, A. (1886b). Sprawozdanie o badaniach, dokonanych z polecenia Komitetu geologicznego w pow. Augustowskiem i na Žmujdzi w roku 1883. *Pomiętnik Fizyjograficny*. **Dział. II**. *Gieologija z chemiją*. **II.1**. *Gieologia*, **t. VI**. Warszawa, 1886, pp. 17-29.
- GIEDROYC, A. (1887). Sprawozdanie z badan geologicznych wzdluž linii kolei Wilensko Rowienskiej, w roku 1884 i 1885 dokonanych. *Pomiętnik Fizyjograficny*. **Dział. II**. *Gieologija z*

- *chemiją*. **II.1**. *Gieologia*, **t. VII**. Warszawa, 1887, pp. 3-10.
- GUOBYTĖ, R. (2023). Prakalbinta Lietuvos geomorfologija [What the Surface of Lithuania (Geomorphology) Tells Us]. In: KUNIGAIKŠTIS geologas Antanas Karolis Giedraitis [Duke and geologist Antanas Karolis Giedraitis]. BALTRŪNAS, V. (Sud., Red.) [Compiler, Ed.]: Utena: "Utenos Indra", p. 146-150.
- HUTTON, J. (1788, 1795). Theory of the Earth, published as an essay in 1788; **2 vols**. in 1795.
- KUHN, B. F. Versuch iiber den Mechanismus der Gletscher, A. Hopfner's Magazin fur die Naturkunde Helvetiens, I (1787), pp. 119-136; III (1788), pp. 427-436.
- KUNIGAIKŠTIS geologas Antanas Karolis Giedraitis [*Duke and geologist Antanas Karolis Giedraitis*]. (Sud., Red.) [*Compiler, Ed.*] BALTRŪNAS, V. Utena: "Utenos Indra", 208 p.
- ГЕДРОЙЦ, А. (1895). Геологические исследования в губерниях Виленской, Гроденской, Минской, Волынской и северной части царства Польского. *Материалы для геологии России*, **т. XVII**, Санкт-Петербург, с. 133-325.