

# Eruptive history of the Late Quaternary Ciomadul (Csomád) volcano, East Carpathians, Part I: Timing of lava dome activity

P. Lahitte, S. Dibacto, D. Karátson, R. Gertisser, D. Veres

## ► To cite this version:

P. Lahitte, S. Dibacto, D. Karátson, R. Gertisser, D. Veres. Eruptive history of the Late Quaternary Ciomadul (Csomád) volcano, East Carpathians, Part I: Timing of lava dome activity. Bulletin of Volcanology, 2019, 81 (4), pp.27. 10.1007/s00445-019-1286-9 . hal-04420575

# HAL Id: hal-04420575 https://hal.science/hal-04420575

Submitted on 26 Jan 2024

**HAL** is a multi-disciplinary open access archive for the deposit and dissemination of scientific research documents, whether they are published or not. The documents may come from teaching and research institutions in France or abroad, or from public or private research centers. L'archive ouverte pluridisciplinaire **HAL**, est destinée au dépôt et à la diffusion de documents scientifiques de niveau recherche, publiés ou non, émanant des établissements d'enseignement et de recherche français ou étrangers, des laboratoires publics ou privés.

## 1 Eruptive history of the Late Quaternary Ciomadul (Csomád) volcano,

## 2 East Carpathians, Part I: Timing of lava dome activity

3 Lahitte, P.<sup>1</sup>, Dibacto, S.<sup>1</sup>, Karátson, D.<sup>2</sup>, Gertisser, R.<sup>3</sup>, Veres, D.<sup>4</sup>

4 1: GEOPS, Univ. Paris-Sud, CNRS, Université Paris-Saclay, Rue du Belvédère, Bât. 504, 91405

## 5 Orsay, France

- 6 2: Eötvös University, Department of Physical Geography, H-1117 Budapest, Pázmány s. 1/C,
- 7 Hungary
- 8 3: School of Geography, Geology and the Environment, Keele University, Keele, ST5 5BG, UK
- 9 4: Romanian Academy, Institute of Speleology, Clinicilor 5, 400006 Cluj-Napoca, Romania

## 10 Abstract

Located at the southern tip of the Intra-Carpathian Volcanic Range in Romania, and 11 12 composed of a dozen dacitic lava domes, the Ciomadul (Csomád) volcanic complex is the 13 youngest eruptive centre of the Carpatho-Pannonian Region. Whereas, in the last decade, 14 the explosive history of Ciomadul since 50 ka has been well constrained by numerous 15 studies, the chronology of the dome sequence still lacks robust chronological constraints and 16 an extended analysis of all available data. Here, we apply a detailed K-Ar dating approach to refine the chronology of the lava dome eruptions, using the unspiked K-Ar Cassignol-Gillot 17 18 technique. Our dating focused on the most voluminous central part of the lava dome 19 complex. New eruption ages were determined following a strict separation (of 10 g) of 20 groundmass from about 3 kg of unaltered sample rocks, thereby isolating material whose

21 cooling was contemporaneous with the eruption. The newly applied methodology, mainly 22 consisting of a double full preparation, first at larger grain size (~ 0.4 mm) and then at < 100 23 µm, provides an appropriate procedure to separate suitable material to obtain the K-Ar age 24 of the eruption, i.e. the sample's groundmass, in which there is no risk of the presence of 25 older, inherited crystals. Our new geochronological data set gives an improved insight into 26 the temporal construction of the Ciomadul volcanic complex, where (due to the method 27 applied here) all ages are younger than those from previous studies that used whole-rock K-28 Ar ages. Our new results show that Ciomadul's volcanic activity began with the construction 29 of the southeastern, peripheral domes from ca. 850 ka to 440 ka. After a ca. 250 ky long 30 repose period, the activity resumed in the northern part at around 200 ka, with subsequent 31 domes emplaced between 200 and 130 ka, aligned roughly north-south in the western-32 central part of the complex. Following a 30 ky long quiescence period, the eastern-central 33 domes formed between 100 and 60 ka. In addition to the chronological history of lava dome 34 volcanism, we also investigated the sequence of crystallisation of mineral phases present in 35 the lavas with respect to the modification of eruption ages. Ages obtained on pure minerals 36 (plagioclase, amphibole and biotite) are systematically older than those obtained on 37 groundmass, showing that most of them formed up to 1.85 Myr before eruption in a long-38 lived, pre-Ciomadul magmatic system. Crystal size distributions (CSD) data support the age 39 contrasts between juvenile groundmass and older inherited minerals. After injection of new 40 magma and convective mixing with crystal clots, ascent of the resulting led to eruptions of 41 material representing contrasting ages.

### 42 Keywords

K-Ar geochronology; groundmass; glomerocryst; excess argon; dacitic lava dome; crystal size
distributions; Quaternary volcanism

## 45 **1** Introduction

46 Accurate, high-temporal resolution data on eruption ages are crucial to better constrain 47 the geochemical and petrological evolution of volcanic systems (e.g. Kersting and Arculus, 1994; Hildenbrand, 2004; Cadoux et al., 2005), as well as to infer hazard parameters such as 48 49 recurrence rates and repose periods (Marzocchi and Zaccarelli 2006; Damaschke et al. 2018; 50 Reyes-Guzman et al. 2018). The more accurately the volcanic activity is known, the better its recurrence can be documented and its potential risk constrained (Turner et al. 2009). Such 51 52 ages also allow estimates of magma extrusion rates (Crisp 1984; Singer et al. 1997) and 53 detailed variations of eruption rates through time and space (Hora et al. 2007; Lahitte et al. 2012; Germa et al. 2015). Moreover, eruption ages help identify vent migration patterns 54 (Tanaka et al. 1986; Connor and Hill 1995; Condit and Connor 1996; Heizler et al. 1999) in 55 56 dispersed, monogenetic volcanic fields (Nemeth and Kereszturi 2015), and volcanic 57 processes, such as magma crystallisation, vesiculation and fragmentation, that are crucial for 58 eruption forecasting in both monogenetic (Kereszturi et al. 2017) and polygenetic volcanic 59 systems (Turner et al. 2011; Damaschke et al. 2018).

During its long-term evolution, the Miocene to Pleistocene volcanic activity of the Inner Carpathian volcanic chain in the Carpathian-Pannonian Region (CPR; Fig. 1) shifted southeastward (Szabo et al. 1992; Lexa et al. 2010). This migration defined the Călimani-Gurghiu-Harghita (CGH; Kelemen – Görgényi - Hargita)<sup>1</sup> range, East Carpathians, Romania (Pécskay et

<sup>&</sup>lt;sup>1</sup> Official Romanian names, when mentioned at first, are followed by locally used Hungarian names (in brackets), which is helpful for the reader in finding the names on local maps

64 al. 1995, 2006). The youngest centre of the CPR, Ciomadul (Csomád) volcano, is located at 65 the south-easternmost tip of the CGH range. It is a dacitic lava domes complex truncated by 66 the well-preserved twin craters of St. Ana (Szent Anna) and Mohos (Szakács and Seghedi 1995; Karátson et al. 2013). Ciomadul experienced a long-term eruptive history, producing a 67 dozen lava domes emplaced during the last ca. 1 Myr over an area of 70 km<sup>2</sup> (Pécskay et al., 68 69 1995; Szakács et al., 2015). Its latest, mainly explosive, activity has been dated by 70 radiocarbon and luminescence (OSL and post-IR IRSL) methods (Moriya et al. 1996; Vinkler 71 et al. 2007; Harangi et al. 2010, 2015b; Karátson et al. 2013, 2016) around 32 ka. This has 72 great significance for the regional, Late Quaternary tephrostratigraphy considering the areal 73 distribution of these tephra which extend up to 350 km eastward (Karátson et al., 2016; Wulf 74 et al., 2016). However, Ciomadul's whole volcanic history lacks a sufficiently constrained and 75 reliable geochronological framework. Particularly, the recurrence time of the long-lasting 76 dome-forming activity that preceded the explosive events is still poorly constrained. 77 Previously obtained ages based on conventional K-Ar dating of the Ciomadul lava domes 78 suffer from a lack of analytical accuracy (Pécskay et al. 1995; Szakács et al. 2015). An 79 alternative approach, U-Th/He dating of zircon (Molnár et al. 2018), focused mostly on the 80 onset of Ciomadul volcanism (around 1 Ma), without targeting the main area of the central 81 dome complex.

Even Ciomadul have experienced a long dormant period to present , with no eruption in the past 10,000 years, it is susceptible to erupt again (Szakács et al. 2015). Indeed, magnetotelluric surveys suggest the presence of conductivity variations at various levels beneath Ciomadul that have been attributed to the presence of a partially molten magma body below the volcano (Harangi et al. 2015b). These authors interpreted these anomalies as a result of the presence of crystal-mush bodies containing about 5–15% melt fraction at depths of 5-25 km and 30-40 km. These depths coincide with a low velocity seismic zone
located by crustal tomography (Popa et al. 2012).

90 This paper aims to constrain the main history of extrusive activity of Ciomadul, focusing on the central dome complex and its peripheral lava domes. Due to the very young eruption 91 92 ages (in the 100 ka range), apart from the <sup>40</sup>Ar/<sup>39</sup>Ar method, the unspiked Cassignol-Gillot 93 technique (Cassignol and Gillot, 1982; Gillot et al., 2006), which uses the K-Ar radioactive 94 chronometer, is arguably the most precise radiometric argon dating technique that can be 95 applied to Ca-rich volcanic rocks. . The advantage of this technique is that avoids recoil issues of <sup>39</sup>Ar, <sup>37</sup>Ar, and <sup>36</sup>Ar in the reactor that may affect the <sup>40</sup>Ar/<sup>39</sup>Ar technique. The method has 96 97 proven to be well-suited for dating recent up to Holocene lavas (Samper et al. 2009; Germa 98 et al. 2011b; Gertisser et al. 2012). In part 1 of this work, we use this method to obtain 99 precise eruption ages and constrain the geochemical evolution of the system. In part 2 we 100 use the results to also assess the geomorphological evolution and magma output rates that 101 characterized the evolution of Ciomadul's dome complex (Karátson et al., this volume). In 102 this way we build on previous work using high-precision Cassignol-Gillot K-Ar geochronology 103 at, for example, Basse-Terre (Samper et al. 2009), Martinique (Germa et al. 2011b, 2015) or 104 Merapi (Gertisser et al. 2012), in illustrating how a detailed geochronological framework can 105 support studies that also constrain magmatic evolution and time-space eruptive dynamism.

106

## 6 2 Geological background

107 As volcanic activity migrated south-eastward along the CGH range during the Miocene 108 to Pleistocene (Pécskay et al., 1995, 2006), magma compositions evolved from normal calc-109 alkaline to high-K calc-alkaline and shoshonitic (Szakács et al. 1993). This evolution was in 110 tandem with a decrease in magmatic output rates (Szakács and Seghedi 1995; Karátson and Timár 2005). As decrease in the output rate is expressed by the progressive transition from
 large stratovolcanoes, occasionally with calderas, to smaller, mostly effusive cones and lava
 domes (Szakács and Seghedi, 1995; Karátson and Timár, 2005; Karátson et al., this volume).

114 Ciomadul volcano (Fig. 1) represents the best-preserved lava dome complex at the 115 southernmost end of the CGH volcanic range. Its geological setting is presented in Szakács et 116 al. (1993; 2015), Karátson et al. (2013; this volume), Harangi et al. (2015a) and Molnár et al. 117 (2018). A dome complex is a special type of compound polygenetic volcano where an 118 assemblage of nested lava domes, coulees (Blake 1990) and related pyroclastic and epiclastic 119 volcanic rocks are spaced so closely in space and time that they are considered a polygenetic 120 volcano rather than a group of monogenetic volcanoes (Lexa et al. 2010). Mostly high-K 121 dacitic in composition, Ciomadul consists of domes resulting from extrusion of viscous 122 magma and comprises the spatially and volumetrically most significant central dome in this 123 system (Karátson et al., this volume). The system also includes the more isolated 124 southeastern andesitic domes of Dealul Mare (Hegyes-tető) and the Puturosu (Büdös) Hills 125 (Fig. 1), but these are not studied here. To the south, there are two other domes, which have 126 andesitic to shoshonitic composition (Szakács et al., 2015). These latter domes, as well as the 127 adjacent, western Pilisca (Piliske) stratovolcano in the South Harghita range are older than 128 Ciomadul (Szakács et al., 2015; Molnár et al., 2018).

As already described elsewhere, such as at the Okataina Center in New Zeland's Taupo Volcanic Zone (Smith et al. 2004, 2005; Shane et al. 2007; Rubin et al. 2016), the magma batches of Ciomadul's dacites were probably produced as the result of reheating by intrusion(s) of hot mafic magma into a silicic reservoir (Kiss et al. 2014). In particular, crystallisation of amphibole has been related to the storage of a near-solidus silicic crystal mush body at 8 – 12 km depth (Kiss et al. 2014). The remobilization of silicic crystal mush can 135 provide a large amount of xenocrysts, which constitutes up to one third of the volume of the 136 erupted silicic magma of some lava domes as observed, for instance, on Santorini or 137 Montserrat (Zellmer et al. 2000, 2003). At Ciomadul, the role of these xenocrysts has yet to 138 be shown and analysed. The xenocrysts, isolated or as part aggregates of crystals called 139 glomerocrysts (or crystal clots), may have reached the surface with a part of the radiogenic 140 argon (<sup>40</sup>Ar\*) they had accumulated since their formation, making K-Ar dating of the dacitic 141 domes challenging. Indeed, these xenocrysts are carriers of extraneous argon, which are 142 prone to bias K-Ar ages (Dalrymple and Moore 1968; Stipp et al. 1969; Ozawa et al. 2006).

143

## **3** Petrology of the Ciomadul lava domes

144 Detailed petrology of the Ciomadul lava domes was already well established by 145 previous studies ((Kiss et al. 2014; Harangi et al. 2015b; Szakács et al. 2015)). We here only 146 highlight their main characteristics. Ciomadul lava dome rocks are mainly high-K calcalkaline, poorly vesicular dacites. Mainly porphyritic, these rocks contain 20-35 vol% coarse 147 148 crystals (most of them being xenocrystic, see below) commonly set in a fine-grained, light-149 grey groundmass. In order of relative abundance, these include plagioclase (An<sub>85-30</sub>, 10-25 150 vol%), amphibole (5-13 vol%), biotite (1-4 vol%), orthopyroxene (1-2 vol%), and Fe-Ti oxides 151 (1-2 vol%). Plagioclase occurs as euhedral laths up to 10 mm in size and often exhibits 152 inclusions of green-brown biotite, euhedral amphibole, and sparse equant Fe-Ti oxide 153 crystals. Euhedral crystals include mainly plagioclase, some exhibiting oscillatory zoning and 154 sieve textures, and amphibole. Subhedral biotite is present as red-brown, pleochroic tabular 155 laths up to 5 mm in length (Szakács et al. 2015). Red-brown hornblende (low-Al amphibole 156 with thick breakdown rims) and pargasite (high-Al amphibole with thin reaction rims) are 157 present as rounded, subhedral to anhedral crystals up to 10 mm in size (Kiss et al., 2014;

Harangi et al., 2015b), containing abundant inclusions of Fe-Ti oxides, plagioclase or biotite.
From thermobarometrical modelling, formation of amphiboles has been interpreted as
bimodal (Kiss et al., 2014); hornblende having formed at lower temperature (< 800°C) and</li>
pargasite having formed at higher temperature (950°C).

162 The dome rocks contain abundant glomerocrysts or crystal clots, which are aggregates 163 of crystals. Importantly for dating, these glomerocrysts consist of remobilised crystals (> 1 164 mm and up to 15 mm in diameter, Fig. 2) with microdiorite textures, containing mainly 165 rounded and slightly altered plagioclase and amphibole, in addition to Fe-Ti oxides, apatite, 166 biotite and zircon. Such remobilised crystals are here referred to as xenocrysts, whereas the 167 term glomerocryst is used for an aggregate of xenocrysts remobilised from crystal mush. The 168 groundmass of the dome lavas contains plagioclase, hornblende, biotite with occasional 169 orthopyroxene, Fe-Ti oxide and glass.

#### 170 **4 Methods**

171 4.1 Applying the unspiked Cassignol–Gillot K-Ar technique

The unspiked Cassignol-Gillot technique allows the accurate detection of low percentages of radiogenic <sup>40</sup>Ar (Quidelleur et al., 2001). It has been applied to the dating of young (< 100 ka) volcanic events and successfully compared with other dating methods such as <sup>14</sup>C, <sup>36</sup>Cl exposure and thermo-luminescence (Lahitte et al. 2001; Gillot et al. 2006; Germa et al. 2010; Schimmelpfennig et al. 2011). The technique was also favourably compared with the <sup>40</sup>Ar/<sup>39</sup>Ar method and gave similar results when applied to groundmass samples (Coulie et al. 2003; Calvert et al. 2006; Hildenbrand et al. 2014).

**179** *4.1.1 The unspiked Cassignol–Gillot technique* 

180 Independent K and Ar measurements were performed in the Laboratoire GEOPS
181 (GEOsciences Paris-Sud, Orsay, France). Following dissolution using a mixture of HF, nitric

182 and perchloric acids to destroy the silicate network, potassium (K) was measured by flame emission spectroscopy. Ar isotopic measurements were performed using a 180°-sector mass 183 spectrometer (Cassignol and Gillot 1982; Gillot et al. 2006). This technique has a limit of 184 detection for the radiogenic Ar content (<sup>40</sup>Ar\*) of only 0.1% of the total extracted argon 185 186 (Quidelleur et al. 2001). Details of the Ar isotopic approach are given elsewhere (Cassignol 187 and Gillot 1982; Gillot and Cornette 1986; Gillot et al. 2006) and are summarized in the Supplementary Material. To minimize the effect of mass-discrimination, the amount of 188 189 radiogenic argon (%<sup>40</sup>Ar\*) was calculated from a direct comparison between the instrumental <sup>40</sup>Ar/<sup>36</sup>Ar sample ratio and the instrumental <sup>40</sup>Ar/<sup>36</sup>Ar atmospheric ratio at 190 191 identical pressure. Unlike the conventional K-Ar technique, this direct quantification does 192 not add a <sup>38</sup>Ar spike and is made possible by the very stable analytical conditions. Average relative uncertainties of the <sup>40</sup>Ar/<sup>36</sup>Ar ratios and on the amount of radiogenic argon (%<sup>40</sup>Ar\*) 193 194 are 0.045% and 1.533%, respectively. The technique relies on the assumption that all the measured <sup>40</sup>Ar\* comes from the in-situ radioactive decay of <sup>40</sup>K. 195

**196** *4.1.2* Sample preparation

197 Extraneous argon, i.e. argon not generated by in situ decay of potassium, originates 198 from inherited argon and excess argon, and may bias K-Ar ages (Dalrymple and Moore 1968; 199 Stipp et al. 1969; Ozawa et al. 2006). Inherited argon consists of the contamination by older 200 minerals incorporated into the juvenile magma before eruption, whereas excess argon is 201 introduced from outside the system, commonly from fluid circulations (Kelley, 2002). Our 202 sample preparation procedure (from fieldwork sampling to the sample separation) aims at 203 isolating the groundmass from such a source of extraneous argon. Given the incompatible 204 nature of argon, mineral/fluid and mineral/melt partition coefficients range from 0.01 to as low as  $7 \times 10^{-6}$ , and excess argon remains a relatively uncommon phenomenon (Kelley, 2002). 205

206 On the other hand, extraneous argon may result from the contamination by older country 207 rock (inherited argon in xenoliths), or by excess argon present either in inclusions of glass 208 within phenocrysts (Dalrymple and Moore 1968) or in hydrous fluid in the grain boundary 209 network (Kelley 2002). As K-Ar ages do not give spectra to check the presence of inherited 210 argon, dates may be erroneously too old due to such contamination sources. However, 211 accurate sampling, sample separation, and very strict selection of a narrow density range of 212 pure groundmass greatly minimizes the risk of contamination due to the presence of 213 extraneous argon.

#### **214** *4.1.3 Sample selection*

215 During two field campaigns (in October 2015 and June 2016), 25 samples (about 3 kg-216 weight each), were collected from Ciomadul's lava domes. The sample locations are shown 217 in Figure 1 with the UTM coordinates listed in Table 2. Some of the sampled domes were 218 assumed to be coeval with the late-stage (<50 ka) pyroclastic (fall and flow) deposits 219 (Harangi et al., 2010, 2015a, Karátson et al., 2013, 2016; Wulf et al., 2016). In the field, only 220 samples without visible obvious traces of alteration (calcite, zeolite, or any secondary 221 minerals) and fluid circulation were collected. An additional inspection of thin sections, and 222 checking the freshness of the groundmass, reduced the number of samples to be dated to 223 18, representing nine individual lava domes. The low loss-on-ignition (LOI) values (less than 224 1.6 wt%, Table 3) indicate that secondary weathering processes have not significantly 225 affected the selected samples. These criteria reduce the possible bias of K-Ar ages related to 226 K loss or gain via alteration.

#### **227** 4.1.4 Sample separation

228 One of the main issues in determining the eruption age of the xenocryst-bearing 229 lavas from the Ciomadul domes is to separate pure groundmass aliquots from numerous 230 xenocrysts and phenocrysts, which are potential carriers of extraneous argon. The 231 probability of extraneous argon increases with the range of the groundmass density. Indeed 232 aliquots having a large range of density may contain significant amounts of xenocryst and 233 phenocryst fragments together with the groundmass. In our work, we lowered the relative 234 density range to less than 0.05 (dimensionless quantity). To separate the groundmass as 235 much as possible from inherited minerals, we applied a two-step procedure.

236 First, the whole-rock sample was crushed and sieved to the 250–500 µm size fraction 237 and then ultrasonically washed in 10% nitric acid solution in order to remove any traces of 238 alteration (clay, sulphur, carbonate, etc.) and hydrothermal products (zeolites, salt 239 containing chlorine compounds, some of them being that isobar to argon isotopes). Finally, 240 the sample was rinsed with water, ethanol and acetone, and ca. 200 g clean material was 241 obtained. Neither HF nor HCl acid were used during sample cleaning in order to avoid 36 242 mass isobaric contamination (by HCl) that could bias the <sup>36</sup>Ar detection or induce dissolving 243 and loss of K (HF and HCl) as was observed in the study of Balogh et al. (2010). Groundmass 244 aliquots were separated by means of heavy liquids (bromoform progressively diluted in 245 ethanol) and, if necessary, by magnetic separation (Gillot et al. 1992). This procedure was 246 efficient in separating the mixed grains of biotite/groundmass or amphibole/groundmass 247 from the pure groundmass, although, in some cases, it was not possible to eliminate the 248 mixed plagioclase/groundmass grains.

This first preparation step was followed by additional crushing to the 62.5-125 μm size fraction (Fig. 3b). After cleaning, a second density separation was performed to isolate the groundmass fraction (Fig. 3c) from the remaining plagioclase crystals (Fig. 3d). Following the density separation, magnetic separation and handpicking were performed to guarantee the absence of plagioclases in the aliquots to be dated. Pure phenocrysts and xenocryts (K-feldspar, plagioclase, biotite and amphibole) were separated from the 250-500 μm fraction in an attempt to estimate the contribution of inherited argon in whole-rock dating. We also separated plagioclase microphenocrysts from samples 16CIO01 and 16CIO04 as their groundmass was slightly altered.

258 4.2 Crystal size distribution analysis

259 In order to highlight the petrographical properties of the Ciomadul dacitic lavas and, and 260 determine its impact on the ideal fraction for K-Ar dating, crystal size distribution (CSD) 261 analyses were obtained on representative samples, following standard methods (Higgins 262 1996). High-resolution photomicrographs were taken and digitally merged together to 263 create single large thin-section images. These images (6400 × 4800 pixels) were imported 264 into ImageJ software, where contrast and brightness were adjusted to highlight crystal 265 boundaries. For each crystal population, including plagioclase (selected by white and/or 266 bright zones) and mafic crystals (amphibole and biotite, orange to dark brown zones), colour 267 histogram analyses and thresholding were applied to outline crystals. Small crystals (< 10 268 pixels) were removed from these binary images. Best-fit ellipses were applied to determine 269 long- and short-axis measurements. Mean crystal aspect ratios were calculated using the 270 CSDSlice methodology (Morgan and Jerram 2006). For all grain categories, the number of 271 measurements was at least 10 times higher than the minimum recommended (Mock and 272 Jerram 2005; Morgan and Jerram 2006). Intersection lengths were converted to 3-D CSDs, 273 using the CSDCorrections 1.6 software (Higgins 1996, 2002, 2006). Lmax is calculated by 274 averaging the four largest crystals within each identified population. The lower limit of the 275 CSD was 0.010 mm (which is not necessarily the smallest crystal in the rock). Samples were 276 classified as massive and approximate crystal roundnesses of 0.3 for plagioclase and 0.6 for

277 mafic crystals (on a scale of zero, angular, to one, spherical) were used. Logarithmic length 278 intervals were used, with each bin 10<sup>0.2</sup> times the size of the previous bin. Bins with less than 279 three crystals were removed from the CSD analysis. Where CSD slopes were curved or 280 kinked, individual segments were interpreted using least squares regression.

281 4.3 Petrographical and geochemical analyses

To highlight the importance of the main mineral phases, a petrographical analysis was performed in order to estimate the relative proportion of the main phenocrysts (plagioclase, biotite, and amphibole), xenocrysts, glomerocrysts and groundmass. Major-element wholerock analyses were also performed on the newly dated lava rock samples by ICP-AES to assess the geochemical evolution through time. The samples were analysed at Bureau Veritas Minerals, Vancouver, Canada, following standard sample preparation and analytical techniques.

## 289 **5 Results**

290 5.1 Crystal size distribution analysis and justification of the groundmass separation process 291 Crystal size distribution data based on the major axis of the fitting ellipsoid and 292 results are presented in Table 1. Almost all samples (black curves in Fig. 4a) show CSD plots 293 for both plagioclase and mafic mineral phases that exhibit kinked profiles, allowing each to 294 be divided into two individual segments. On the other hand, sample 16CIO08 differs with its 295 much more linear CSD profile (coloured curves in Fig. 4a), particularly for the mafic minerals. 296 A downturn in the smallest crystal sizes can appear either from real population proportions or from analytical bias (Higgins 1996, 2002). Considered as representing a left-hand 297 298 truncation effect, these bins were removed from analyses.

Plots for plagioclase show the most prominent kinked CSDs (black curve, Fig. 4b). Each curve can be divided into two distinctive segments, defined by sizes <0.125 and > 1 mm. Volumetric plagioclase proportions range from 29.5 to 38.0 vol% and maximum length (L<sub>max</sub> in Table 1) from 2.93 to 4.79 mm. Average characteristic length values, defined as the opposite of the inverse of the slope (Marsh 1988), are around 0.02 mm for the smaller populations and range from 0.65 to 2.12 mm for the larger ones.

Mafic mineral (biotite) CSDs show concave-upward patterns that are smoother than those for plagioclase (grey curve, Fig. 4c) but kinked enough to divide trends into two slopes (<0.125 and > 1 mm). Volumetric mafic mineral proportions range from 7.9 to 12.3 vol% and L<sub>max</sub> from 1.39 to 2.08 mm. Average characteristic length values range from 0.016 to 0.025 mm for the smaller mafic populations and from 0.32 to 0.50 mm for the larger ones.

Using the method of Marsh (1988), and from the growth rates of plagioclase microphenocrysts estimated at around  $1 \times 10^{-10}$  mm s<sup>-1</sup> (Higgins and Roberge 2007), residence times for these populations are around six years. Such delay cannot be related to the magma ascent (estimated at 12 days by Kiss et al., 2014), but to the magma storage preceding eruption (Kiss et al., 2014; Harangi et al., 2015b).

315 CSD plots do not take into account more than 50 % of the total crystal volume (grey 316 in Fig 4A insets). This is the population corresponding to grains smaller than 0.010 mm, and 317 constitutes the microlitic groundmass. This population represents material that crystallised 318 during the eruption.

As the microlitic fraction and microphenocrystic populations not contain pre-eruption inherited argon that may bias results, it represents the ideal fraction for eruption age determination. We hereafter refer to this population as groundmass. The 0.125 – 1 mm 322 fraction corresponds to the juvenile magma groundmass and the smaller phenocrysts, 323 possibly inherited as xenocrysts. As a result, this population is not suitable for determining 324 an eruption age. The > 1 mm fraction is mostly made up of pre-eruptive and, possibly, 325 inherited-argon-rich minerals. As crushing would reduce the larger minerals into grains 326 having the same size and almost the same density as the smaller minerals, simply crushing 327 and separating them in a single-step procedure is not suitable. Groundmass aliquots were thus obtained during the two-step procedure described above (see also Fig. 3), with each 328 329 separation step contributing to the maximum possible purification of the originally <0.125 330 mm fraction by removing grains considered to have originated from phenocrysts or 331 glomerocrysts, i.e. from any crystals initially larger than 0.125 mm.

332 5.2 K-Ar ages

333 K-Ar ages are reported in Table 2, with all uncertainties quoted at the one-sigma  $(1\sigma)$ 334 level. Age calculations are based on the <sup>40</sup>K abundance and decay constants 335 recommendedby Steiger and Jager (1977). The argon content is calculated from two independent measurements. As a higher abundance of radiogenic <sup>40</sup>Ar\* means a lower 336 337 uncertainty on the age, the average age and its  $1-\sigma$  uncertainty have been calculated by weighting each independent age measurement with its amount of radiogenic <sup>40</sup>Ar\*. 338 Percentages of <sup>40</sup>Ar\* range from 1.03% to 34.3 vol%, with respective relative uncertainties 339 340 between 6.48% and 0.27%. Relative errors of the ages are between 12.6% and 1.44%, the 341 latter value being near the limit of our method set at 1.42% for a 100% radiogenic sample, 342 i.e. when only the relative uncertainties on K-content (1%) and argon calibration (1%) affect 343 the result. With the exception of sample 16CIO04, all Ar analyses were successfully 344 duplicated at the 1- $\sigma$  level (Table 2). The poor reproducibility of sample 16ClO04 may reflect grain heterogeneity within the sample. In this case, the uncertainty of the age was calculatedas the standard deviation of the duplicated age measurements.

Even if our strict selection effectively removed phenocrysts, glomerocrysts and their fluid inclusions, greatly minimizing the risk of biasing ages by excess argon, we have to consider that the elimination of excess argon might not have been perfect. Such cases would induce eruption ages that are slightly younger than our results.

#### **351** 5.2.1 South-eastern and northern domes

Three new K-Ar ages constrain the emplacement time of the peripheral domes of the Ciomadul area (Table 2, Fig. 1 and Fig. 5) in addition to the somewhat older Dealul Mare. The radiogenic argon content (<sup>40</sup>Ar\*) of the dated samples varies from 4 to 35 vol%, this latter value being related to the exceptional freshness of the sample, yielding very low atmospheric contamination. The groundmass K content is homogenous, from 3.23 to 3.59 wt%.

358 The two south-eastern peripheral domes of Muntele Puturosu (Büdös Hill) and 359 Balvanyos (Bálványos Hill) represent relicts of apparently heavily eroded domes that cut 360 through the Cretaceous flysch (Szakács et al., 1993, 2015). Muntele Puturosu was dated at 361 704 ± 18 ka (16CIO08). The Balvanyos dome, which is the south-easternmost volcanic 362 extrusion of the Ciomadul area (Fig. 1), is dated at 641 ± 9 ka (16CIO07) and 440 ± 12 ka 363 (16ClO06). Based on the more proximal position of 16ClO07 the 641 ka age may better 364 constrain the emplacement age of the Balvanyos dome, and the younger sample could be 365 linked to another, nearby eruption source no longer morphologically visible. Due to the small 366 error even at the  $2\sigma$  level, it can be concluded that the two samples are from successive, 367 adjacent eruptions separated by a long time gap.

368 In the north, the groundmass separated from the sample collected from the Haramul 369 Mic (Kis-Haram) dome (16CIO01) shows very high atmospheric contamination. Therefore, no 370 trustworthy age could be obtained on the groundmass. Instead, plagioclase 371 microphenocrysts, which crystallized shortly before eruption were processed, giving an age 372 of 245  $\pm$  24 ka. However, due to presence of glomerocrysts, the probability that the aliquots 373 of plagioclase microphenocrysts contain inherited grains is not zero. As a consequence, the 374 K-Ar age has to be considered a maximum value. Because Haramul Mic is the oldest part of 375 the main dome complex, this age implies that most of the extrusive dome activity of 376 Ciomadul was constrained within the past 250 ky.

**377** 5.2.2 Western-central part of the dome complex

378 The most important results of our work are related to the western-central main part of 379 the dome complex, which represents the largest volume of Ciomadul (Karátson et al., this 380 volume). Of these domes, only Haramul Mare (Nagy-Haram), Dealul Cetății (Vár-tető), Dealul 381 Taca (Fáca) and Piscul Pietros (Köves Ponk) have been dated by applying the conventional K-382 Ar technique (Pécskay et al. 1992, 1995; Szakács et al. 2015). In addition, Piscul Pietros was 383 also dated by the U-Th/He method (Harangi et al. 2015a), whereas Dealul Cetății (Vár-tető) 384 and Haramul Lerbos (Fű-Haram) were dated using uncorrected U-Th/He measurements 385 (Karátson et al. 2013), only providing age ranges.

The obtained ages define a 50 ky time span from about 184 ka to 133 ka (Table 2, Fig. 1 and Fig. 5), showing that the majority of the Ciomadul domes were formed in a relatively short time interval. The K-content varies from 1.39 wt% (on plagioclase microphenocrysts) to 3.72 wt% (groundmass), whereas radiogenic argon contents ( $^{40}$ Ar\*) range from 1.2 to 4.4 vol%, inducing relative uncertainties between 3 and 14%. The Dealul Cetății (Vár-tető) dome in the north has been dated at 184 ± 5 ka (sample 15ClO01), whereas the Vârful Comlos 392 (Komlós-tető) dome (sample 16ClO02) yielded an age of  $144 \pm 4$  ka. Adjacent to Vârful 393 Comlos, the dome of Ciomadul Mare (sample 16CIO04) represents the northern rim of the 394 twin-craters of St. Ana and Mohos, and may morphologically correspond to an older, larger 395 explosion crater (Karátson et al. 2013; Szakács et al. 2015) created during the early Mohos 396 explosive eruptions. To minimize risk of contamination by gas released during the last 397 explosive phase from the younger craters, and because the St. Ana crater area is still 398 experiencing gas emanation, the material retained to date this dome consisted of plagioclase 399 microphenocrysts. These were separated by the two-step procedure from the 40 – 80  $\mu$ m 400 grain size fraction obtained after crushing the 80 - 160  $\mu$ m groundmass fraction. The very 401 small grain size used in both steps allowed minimization of the traces of inherited minerals. 402 The extracted plagioclase microlite fraction, which is expected to be contemporaneous with 403 the eruption, provided an age of  $133 \pm 18$  ka (Table 2), indistinguishable from the Varful 404 Comlos data, even at 1o level.

#### **405** 5.2.3 Eastern-central part of the dome complex

After a quiescence lasting tens of thousands of years, volcanic activity resumed at around 100 ka to form the eastern-central domes (Fig. 1). The Haramul Mare dome (sample 15ClO09), has been dated at 96 ± 2 ka (Table 2). At the southern rim of the Mohoş crater, a rock sampled on the active face of a quarry offered access to a fresh sample of the Piscul Pietros (Köves Ponk) dome, which is morphologically truncated by the Mohoş crater. It has been dated at 60 ± 5 ka (sample 16ClO09, Table 2).

## 412 5.3 Geochemistry of the lava domes

Representative chemical analyses of the dated samples are given in Table 3. Concentrations of SiO<sub>2</sub> for the Ciomadul lava domes range between 62.8 and 68.4 wt%, and belong to the high-K calc-alkaline (HKCA) series. There is a dacitic composition for all but two samples of the Balvanyos dome (16ClO06 and 16ClO07), the latter straddling the boundary
with the high-K andesite field (Fig. 6a). We note that the southern Dealul Mare dome, not
studied here, also falls in this latter andesite field (Szakács et al., 2015).

Major element contents (using SiO<sub>2</sub> as a differentiation index; Fig. 6b) show that MgO, CaO, Al<sub>2</sub>O<sub>3</sub>, MnO, Fe<sub>2</sub>O<sub>3</sub>, P<sub>2</sub>O<sub>5</sub> and TiO<sub>2</sub> decrease with SiO<sub>2</sub>, whereas K<sub>2</sub>O slightly increases; as does Na<sub>2</sub>O but with a more scattered distribution. These evolutionary trends are consistent with fractional crystallization of plagioclase, amphibole, pyroxene, biotite and Ti-Fe oxides. Specifically, the decreasing trends of CaO and Al<sub>2</sub>O<sub>3</sub> as SiO<sub>2</sub> increases, for all samples but 16ClO08, are explained by predominantly plagioclase fractionation.

### 425 6 Discussion

## 426 6.1 Timing of lava dome activity

427 Our new K-Ar ages for the extrusive products of the Ciomadul lava dome complex 428 allow better constraints on its dynamism. In particular, they reduce the age range previously 429 suggested by Pécskay et al. (1995) and Szakács et al. (2015), showing that the mainly 430 extrusive, dome-building activity occurred in two main stages and is younger than 1 Ma.

431 Our derived ages indicate that two stages can be distinguished in the construction of 432 the Ciomadul system. The first stage (Table 2) produced the south-eastern peripheral domes 433 of Muntele Puturosu and Balvanyos (Figure 1). In addition to the somewhat older Dealul 434 Mare (Szakács et al. 2015; Molnár et al. 2018), the duration of this stage is constrained 435 between around 850 and 440 ka. The second, and volumetrically most significant, stage of 436 Ciomadul, began around 200 ka with the Haramul Mic dome-forming eruption. This stage 437 built the northern and central portions of the dome complex. In turn, the main lava domes 438 that form this second stage can be divided into two phases, an older phase between 200 and

439 130 ka and a younger phase beginning around 100 ka. Within the second phase, the 60 ka 440 age of Piscul Pietros roughly coincides with the onset of the late-stage explosive eruptions 441 (Harangi et al. 2015a; Karátson et al. 2016). Overall, the activity of the Ciomadul lava-dome 442 complex is aligned approximately north-south, sub-parallel to a local fault (Matenco et al. 443 2007). This suggests a tectonic control on magma extrusion which was characterized by two 444 stages, separated by a long repose of ca. 440-200 ka. Dome eruptions over the main eruptive 445 stage of Ciomadul (< 200 ka) point to a recurrence time of ca. 30 ka. Such an interval is in the 446 same order of magnitude as the age of the latest volcanic event (Karátson et al., 2016), 447 confirming the dormant (i.e. not extinct) status of the volcano as also suggested by fumarole 448 activity (Vaselli et al. 2002; Kis et al. 2017), seismic tomography (Popa et al. 2012), and 449 magnetotelluric surveys (Kiss et al. 2014; Harangi et al. 2015b).

#### 450 *6.2* Comparison with previous radiometric results

451 The issue of obtaining radiometric ages from whole-rock has been demonstrated 452 elsewhere as possibly inducing biased results (Hofmann et al. 2000; Samper et al. 2007; Germa et al. 2011a). For instance, <sup>40</sup>Ar/<sup>39</sup>Ar dating of lava domes on Montserrat yielded an 453 454 age of 223 ± 7 ka using whole rock, whereas groundmass measurements produced an age of 455  $155 \pm 5$  ka (Harford et al. 2002). The same study on the active dome obtained a surprisingly 456 old age of 426  $\pm$  95 ka on pure plagioclase and only 21  $\pm$  22 ka on the groundmass fraction. 457 This bias is particularly significant for young samples where any contamination effect would 458 be magnified proportionally to the small amount of in-grown radiogenic Ar. In contrast to 459 various crystal phases, the groundmass is the last phase to crystallize when the lava cools 460 upon eruption. It is thus enriched in incompatible elements, including potassium, and in

461 elements which are in equilibrium with the atmosphere. Hence the initial argon isotopic
462 ratios in the groundmass are atmospheric, and are devoid of radiogenic argon (<sup>40</sup>Ar\*).

463 Szakács et al. (2015) excluded the possibility of overestimated ages as they considered 464 quartz phenocrysts as the most likely source of excess argon, which are very uncommon in 465 the Ciomadul lavas (Kiss et al., 2014). However, as seen in Table 4 and Fig. 4, our groundmass ages contrast with those obtained from whole rock analyses by applying the conventional K-466 467 Ar method (Pécskay et al. 1995; Szakács et al. 2015). Only one sample (16CIO08, M. Puturosu 468 dome) has an age (704  $\pm$  18 ka); compatible at 1- $\sigma$  level with that obtained from whole rock 469 by the conventional K-Ar technique (710 ± 40 ka, Table 4). For the remaining samples, 470 considering the 2- $\sigma$  level, only two out of the seven ages match, but these agreements are 471 mostly due to the large uncertainties on conventional K-Ar results (Fig. 5; Table 4).

Biotite from the Piscul Pietros dome, which was dated by both techniques, gave comparable ages of  $290 \pm 110$  ka by conventional K-Ar (Szakács et al. 2015) and  $196 \pm 4$  ka by the unspiked Cassignol-Gillot technique (this work); again the overlap of the ranges is only due to the very large error of the former. On the other hand, neither of these two ages are consistent with the age of  $560 \pm 110$  ka initially proposed by Pécskay et al. (1992).

477 Our groundmass dating of the Balvanyos dome, the south-easternmost Ciomadul 478 dome (Fig. 1), yielded ages of  $641 \pm 9$  ka (16ClO07) and  $440 \pm 12$  ka (16ClO06), in contrast to previous ages of 920 ± 180 ka and 1020 ± 150 ka obtained by whole-rock K-Ar dating 479 480 (Pécskay et al. 1995). Again, the minimal overlap (at  $2\sigma$ ) with the age obtained by the 481 unspiked Cassignol-Gillot technique is only due to the very large error. Consequently, it is 482 likely that these ages would not be coeval, if measured with the same range of uncertainties. 483 It thus involves a possible shift toward older ages for the whole-rock K-Ar measurements, 484 mostly induced by inherited argon.

485 One of the most controversial ages of Ciomadul was assigned to the northernmost 486 dome, Haramul Mic (Kis-Haram), with an unpublished K-Ar age of 0.85 Ma (without reported 487 uncertainties by Casta (1980), quoted in Szakács et al. 2015). Karátson et al. (2013) argued 488 that the recent "pancake" shape of the dome (which is in contrast to other, high and steep-489 sided Peléan domes and coulées of Ciomadul) is not due to the old age, but simply reflects 490 the original flat dome shape. Indeed, we dated this dome at  $245 \pm 24$  ka using plagioclase 491 microphenocrysts, which provides a maximum age. Szakács et al. (2015) also reported a K-Ar 492 age of  $210 \pm 50$  ka obtained from a block 2 km west of the dome. In agreement with this 493 date, our dating confirms that, after at least a ca. 250 ky-long quiescence, extrusive activity 494 resumed at Haramul Mic less than 250 ka ago.

495 The systematic offset between groundmass and whole rock ages can be related to an 496 extraneous <sup>40</sup>Ar component in the whole rock measurement, which comes from the 497 inclusion of xenocrystic minerals. To evaluate the effect of extraneous <sup>40</sup>Ar on age results, 498 we conducted a component analysis on a thin section of sample 15CIO01 (Fig. 3a), whose 499 groundmass was dated at 184 ± 5 ka. Our aim was to calculate a whole-rock age by 500 combining ages of the groundmass and the plagioclase fraction (the two dominant phases) 501 with respect to their proportions in the sample. For the calculation, the thin section image 502 was converted to a black and white image by setting a threshold. Below a value of 20% on 503 the gray scale pixel is converted in black, otherwise is converted in write. This allows us to 504 distinguish plagioclase (in white in Fig. 7a) from groundmass (in black). Because of the 505 sample grain size (200  $\mu$ m), the composition was next simulated by averaging the tone of 506 each 200 µm-wide subset (i.e. 40 pixel-wide square zones on the image). The composition 507 was then defined on the grey scale, from a material of pure plagioclase (100% on grey scale, 508 i.e. white on Fig. 7a), to one fully composed of groundmass (0% on grey scale, i.e. black on

509 Fig. 7a), including mixed material defined by an intermediate tone on grey scale (Fig. 7a). In 510 order to highlight the composition of each grain, a colour map is also proposed (Fig. 7b). 511 Pure plagioclase and pure groundmass grains are coloured in yellow and blue, respectively. 512 Mixed grains are illustrated by variation of red lightness: black for grain having a composition 513 almost similar of a groundmass grain, red for the perfectly intermediate composition (50% 514 groundmass - 50% plagioclase), white for grain having a composition almost similar of a plagioclase grain (Fig. 7b). The age of each grain population was then modelled by 515 516 considering its plagioclase/groundmass ratio (dotted black curve in Fig. 7c). The thin section 517 reveals a composition of about 11 vol% of pure plagioclase dated at 1.1 Ma (Table 5), 60 518 vol% of pure groundmass dated at 184 ka (Table 1), and 29 vol% of mixed grains with mixed 519 ages (Fig. 7c). Applying the mixing theory to our multiphase and multi-age sample (Boven et 520 al. 2001), the whole rock age can be constrained by weighting each grain population age by 521 its proportion of the total:

522 
$$A = (\sum a_i \times p_i \times K_i) / (\sum p_i \times K_i)$$
(Eq. 1)

where  $a_i$ ,  $p_i$  and  $K_i$  are ages (right Y-axis values in Fig. 7c), proportions, and K-contents of each grain population i, respectively. Such a calculation using a whole rock age model gives  $320 \pm 8$  ka, 74% older than the groundmass age of  $184 \pm 5$  ka, and in agreement with the 400  $\pm 160$  ka age previously obtained from whole rock data for the same dome (Szakács et al. 2015). The whole rock model age shows the effect of only superficially removing the inherited xenocrysts from groundmass, as performed in the previous K-Ar studies.

A relationship between the volume percentages of glomerocrysts and inherited radiogenic argon was also assessed (Table 4). To apply this, the volume percentage of glomerocrysts is obtained from thin section analysis, and a proxy of inherited radiogenic argon is calculated as follows:

533 
$$w^r Ar_i = (w^r Age - g^m Age) / w^r A$$
 (Eq. 2)

534 where <sup>wr</sup>Ar<sub>i</sub> is the percentage of radiogenic argon assumed to have originated from inherited minerals, and <sup>wr</sup>Age and <sup>gm</sup>Age are the ages obtained from whole rock and groundmass 535 536 analyses, respectively. All samples dated by both techniques were considered. The sample 537 with no glomerocrysts (16ClO08, M. Puturosu dome) is the only one that does not display 538 inherited argon as the whole rock and groundmass ages are coeval. It is also the sample 539 where the CSD plot presents the most linear relationship. This can be taken as a sign of a 540 single crystal population, or a minimal proportion of inherited crystals (coloured curves in 541 Fig. 4a). On the other hand, sample 15CIO09 (Haramul Mare dome) has a 25 % glomerocrysts 542 content by volume, and 84 ± 35 % of its radiogenic argon originates from inherited argon 543 (Table 4). A good correlation (Pearson correlation coefficient R ~ 0.95) exists between 544 glomerocryst abundance and inherited radiogenic argon (Fig. 7). This correlation remains 545 good even if the glomerocryst-free sample (of M. Puturosu) is omitted. The correlation 546 between glomerocryst abundance and inherited radiogenic argon allows a corrected age for 547 the Dealul Tata dome to be derived. Thin section analysis of the same dome lava, as dated 548 on whole rock at 430 ± 50 ka by Szakács et al. (2015), displays a 23 vol% glomerocryst 549 content. It contains 85 ± 20 % of inherited argon (blue thin lines in Fig. 8) which implies an 550 age of 64 ± 61 ka. This age is still poorly constrained but is consistent with those obtained 551 here for the same area across which are younger than 144 ka (Fig. 1).

Some of our new K-Ar ages are in good agreement with published (U–Th)/He ages (Karátson et al. 2013; Harangi et al. 2015a; Molnár et al. 2018). For the M. Puturosu dome, the (U–Th)/He age of  $642 \pm 44$  ka (Molnár et al. 2018) is similar to both the conventional K-Ar age of 710 ± 40 ka (Szakács et al. 2015) and our new K-Ar age of 704 ± 18 ka, which are all coeval at 2 $\sigma$ . Also, our new ages for the Balvanyos dome,  $641 \pm 9$  ka and  $440 \pm 12$  ka, are similar to the 583 ± 30 ka (U-Th)/He age of Molnár et al. (2018). Note, however, that there is a strong alteration of the dome rocks of the Balvanyos summit, close to where the (U-Th)/He age was obtained (Molnár et al. 2018). Instead, both our dated samples were taken at the periphery of the dome from talus debris containing fresh rocks. Of these samples, the position of 16Cl007 is the most proximal to the dome, and therefore the 641 ± 9 ka date is that proposed to constrain the Balvanyos dome extrusion; overlapping with the 583 ± 30 ka (U-Th)/He age at  $2\sigma$ .

The Haramul Mic dome was dated at  $163 \pm 11$  ka by (U–Th)/He by Molnár et al. (2018). This is only slightly different (at  $2\sigma$ ) from our age obtained from plagioclase microphenocrysts ( $245 \pm 24$  ka). In this case, because our age was considered as a maximum, the younger (U–Th)/He age is more likely. The similar age obtained by both methods confirms the conclusion that the main lava dome activity of Ciomadul started at around 200 ka.

570 On the other hand, there are also a number of (U-Th)/He ages which are not in 571 agreement with our dates. Of these, the results proposed for the Dealul Cetății dome are not 572 coeval even at  $2\sigma$ : 184 ± 5 ka (this study) and ca. 116 – 142 ka (Karátson et al., 2013). Also, 573 the Piscul Pietros (Köves Ponk) dacitic dome yielded an age of 60 ± 5 ka (this study), which is 574 older than the (U–Th)/He age obtained from zircon (42.9 + 1.4 - 1.5 ka) by Harangi et al. 575 (2015b). In this latter case, that the (U-Th)/He age is possibly too young could be due to 576 three reasons. First, the (U-Th)/He age is significantly lower than the 380 ka-long U-Th 577 secular equilibrium (Farley et al. 2002), consequently it correction of the U-Th concentration 578 at the scale of each dated zircon (Schmitt et al. 2010; Danisik et al. 2012), making the ages 579 very sensitive to the accuracy of such a correction. Secondly, for the Piscul Pietros dome,

580 only four zircons were dated, and only the three oldest are coeval, thus the youngest age 581 should not be considered when calculating the average age. Using only the 3 coeval zircon 582 ages yields an age of about 46  $\pm$  4 ka which is closer to, and compatible with, our K-Ar age at 583 2 $\sigma$ . Thirdly, extraneous argon from an incomplete removal of xenocrysts for the 584 overestimation of the K-Ar age, as well as partial loss of helium for the underestimation of 585 the (U–Th)/He age, cannot be totally excluded. However, extraneous Ar effects, based on 586 the careful sample preparation are considered minor, if not negligible.

587 6.3 Difference between groundmass and xenocryst mineral ages

To demonstrate the occurrence of inherited argon, a whole-rock age determination was carried out for the Haramul Mare dome (sample 15Cl009, Table 4) following our unspiked K-Ar technique. Several K-bearing phases were also dated to identify which of them were the most susceptible to bias by inherited argon (Table 5 and Fig. 8). With the exception of plagioclase from M. Puturosu dome, all ages were significantly older than the groundmass ages (Tables 2 and 5). Consequently, the younger the juvenile lava of the dome is, the more important the influence of the xenocrysts is on the biased whole-rock age.

595 The effect of single-step or two-step separation has been assessed by processing two 596 aliquots of sample 15CIOO1. The groundmass obtained from single-step separation gave an age of 202  $\pm$  6 ka, whereas an age of 184  $\pm$  5 ka (i.e. 10% younger) was obtained from the 597 598 two-step separation (Fig. 10). This age difference can be related to inherited argon from the 599 plagioclase fraction remaining after the single-step separation, assuming that the crystals 600 originate from grains larger than 0.125 mm, i.e. from the size range on the CSD plot that 601 corresponds to the mixing between grains from both grain-size populations (Fig. 4b). As the 602 plagioclases from the glomerocrysts are significantly older (~ 1.4 Ma, see below) than the

603 eruption age (184  $\pm$  5 ka), even a tiny remnant of them within the dated groundmass will 604 produce an overestimated age.

605 The same issue of inherited glomerocrysts can also be encountered for the late-stage 606 pyroclastic deposits that drape the lower flanks of the Ciomadul dome complex (Karátson et 607 al., 2016). The BIX-2 block-and-ash flow deposit, ~3 km south of Lake St. Ana and ~1 km east 608 of Bixad village (Fig. 1), for instance, is considered younger than 50 ka (Vinkler et al., 2007; 609 Harangi et al., 2010; Karátson et al., 2016), whereas biotite phenocrysts contained within the 610 sample of lava-dome rock yielded an age of 561 ± 19 ka (15CIOX2), categorizing them as 611 xenocrysts. We note that this age is coeval with the age obtained from biotite xenocrysts 612 (569 ± 9 ka, Table 5) from the Dealul Cetății dome (184 ± 4 ka, Table 1 and Fig. 1) located 4 613 km to the north, suggesting that for both eruptions (BIX-2 block-and-ash flow and Dealul 614 Cetății dome) the xenocrysts were inherited material originating from the same crystal 615 mush.

The most extreme shift is encountered for the plagioclase glomerocrysts of the Vârful Comlos dome (16ClO02, Table 5). These were dated at 1848 ± 27 ka, compared to 144 ± 4 ka from the groundmass. Considering the freshness of the sample, the loss of potassium (which would increase the age) can be ruled out and, consequently, these plagioclases are considered as the oldest inherited phase incorporated in any rock sample of Ciomadul. Notably, their old age is in the range obtained for the adjacent Pilişca volcano (Pécskay et al., 1995; Szakács et al., 2015; Molnár et al., 2018; Karátson et al., this volume).

The presence of inherited glomerocrysts indicates that the dated lava dome samples do not have a single crystallization age. Furthermore, theses lavas contain minerals having experienced a multi-stage crystallization history, as also confirmed by the abundance of 626 oscillatory zoning in the larger plagioclase population (see, for instance, those in Fig. 3a). 627 Similar assimilation of inherited argon in plagioclase, hornblende and biotite has been 628 reported for the Youngest Toba Tuff eruption (74  $\pm$  4 ka), where these minerals show K-Ar 629 ages predating the eruption by as much as 1.5 Ma (Gardner et al. 2002). In the context of 630 Ciomadul, it has previously been suggested that the crystal mush residing beneath the 631 volcano was rapidly (in < 100 y) remobilized by mafic magmas prior to the latest eruptions 632 after tens of thousands of years of quiescence (Harangi et al. 2015a), as also observed in 633 New Zealand at Taupo (Cole et al. 2014).

634 The following two arguments suggest that the older ages are due to the presence of 635 argon inherited from the most retentive mineral phases: (1) the rather good correlation 636 between K-Ar ages from the groundmass and the (U-Th)/He ages, and (2) the contrast 637 between groundmass ages and pure mineral phase ages. This latter contrast would not be so 638 important in case of a generalized contamination of the magma by excess argon. Indeed, 639 excess argon tends to be relatively uncommon in minerals from silicic volcanic rocks largely 640 because argon is highly incompatible in all major igneous minerals (Kelley 2002). As already 641 described for Ciomadul (Kiss et al. 2014) and elsewhere (Singer et al. 1998; Stewart 2010; 642 Doherty et al. 2012), the presence of glomerocrysts suggests a long-residence storage of 643 silicic crystal mush in an upper crustal storage zone about 8-12 km below the surface. This 644 may have been remobilized by any subsequent eruption of the dacitic magma (Kiss et al. 645 2014). At Ciomadul, our geochronological data show that a significant proportion of the 646 'phenocrysts' in the porphyritic dacites of Ciomadul are in fact old glomerocrysts.

647 Magma mixing is a widespread igneous phenomenon of variable importance, 648 particularly evident in systems where a vapor-saturated magma reservoir occurs (Anderson 649 1976). Such mixing between highly crystallized remnant magma of preceding activity with 650 newly injected hot magma prior to eruption has been observed in other volcanic settings 651 such as Unzen (Nakamura 1995), the Mascota - Amatlán de Cañas volcanic fields (Luhr et al. 652 1989; Gomez-Tuena et al. 2011) and the Palma Sola volcanic field (Gomez-Tuena et al. 2003) 653 in the Trans-Mexican Volcanic Belt volcanism. Of these cases, the Los Azufres volcanic field 654 (Mexico) shows evidence of the presence of a quartzo-feldspathic crystal-mush, located at a 655 depth of around 5 - 10 km (Rangel et al. 2018). Large sanidine, quartz, plagioclase, and 656 amphibole phenocrysts and mineral clots were assimilated from this mush by a melt 657 extraction process, probably triggered by the arrival of a hotter magma at the base of the 658 crystal-mush. This juvenile magma in turn caused reheating and partial melting of the 659 quartzo-feldspathic crystal-mush (Rangel et al. 2018).

660 The size effect of the analysed minerals has also been checked by dating of 661 plagioclases from samples 16CIO02, 16CIO04 and 16CIO09 (250-500 µm fraction from single-662 step preparation and 63-125  $\mu$ m fraction from two-step separation). In all cases (Table 5 and 663 Fig. 8), the larger-sized fraction size gave the oldest ages. This systematic shift toward older 664 ages of large grains substantiates that the population of large plagioclase crystals contains 665 inherited glomerocrysts. The case of sample 16CIO09 is extreme, as the small plagioclase 666 grains gave an age of  $201 \pm 5$  ka, three times older than the groundmass age (60  $\pm 5$  ka) but 667 also five times younger than that obtained on large plagioclase xenocrysts (981 ± 15 ka). This 668 finding implies that in the two-step fraction a significant amount of inherited plagioclase 669 remained in addition to juvenile minerals that crystallised during lava dome cooling. These 670 inherited minerals are either anhedral glomerocrysts (Fig. 3a), or euhedral and zoned 671 individual phenocrysts of plagioclase (Fig. 3a) that must have formed in the magma storage 672 system prior to eruption. Unfortunately, because of the contrast between eruption and 673 inherited mineral ages (which has a difference by a factor of up to 16 in sample 16CIO09),

674 even a small portion of inherited plagioclase remaining in the microphenocrystic fraction 675 extracted from the two-step separation will significantly increase the age obtained. This is 676 the reason why we suggest considering the ages obtained on plagioclase microphenocrysts 677 as maximum ages (16CIO01 on Haramul Mic and 16CIO04 on Ciomadul Mare domes). A 678 similar age range (1 Ma) between multiple dated fractions has been observed on a single 679 basaltic lava sample (from the Tihany Maar Volcanic Complex, Western Hungary) from eight 680 groundmass aliquots showing various density and magnetic properties (Balogh and Nemeth 681 2005). In this later case, due to a much older eruption age (7.92  $\pm$  0.22 Ma), the difference 682 between the different dated fractions shows less contrast (only 20% of excess). However, as 683 in our study, the oldest age comes from aliquots showing the highest contamination by 684 inherited minerals, while the groundmass aliquot, whose age is closest to that of the 685 eruption, i.e. almost free of inherited minerals, is light and magnetic.

#### 686 6.4 Magmatic origin of inherited minerals

687 The apparent presence of inherited argon in the minerals of Ciomadul leads to 688 questions regarding their origin with respect to the argon diffusion law in silicate minerals. 689 Closure temperatures calculated for volume diffusion (e.g. Dodson, 1973) predict that at 690 supra-solidus temperatures, and with extended residence time (> 1 ky), every major mineral 691 phase in these magmas should have remained fully open to argon loss prior to eruption. To 692 explain the presence of inherited argon in magmas, it has been suggested that the 693 incompletely reset minerals were xenocrysts with short (~ 10 years) residence times 694 (Gansecki et al., 1996; Singer et al., 1998; Gardner et al., 2002). This mechanism is 695 particularly likely for relatively small (< 10 km<sup>3</sup>) magma bodies (Singer et al. 1998), such as 696 those of Ciomadul. Similar processes operating over similar time scales has been observed at

697 different volcanic context, for instance : (1) the Taupo Volcanic Zone, New Zealand, where a 698 large variations in crystallinity and long magma time residence (up to 250 ky, i.e. same order 699 of magnitude as in Ciomadul) are shown (e.g. Brown et al., 1998; Brown and Fletcher, 1999; 700 Matthews et al., 2012); (2) ongoing eruption of Unzen (Japan) where dacite is formed by 701 mixing of relatively high- and low-temperature end-member magmas (Nakamura 1995; 702 Nishimura et al. 2005). Thermo-mechanical considerations suggest that an effective 703 reactivation of crystal mush is possible when the melt content in the magma reservoir 704 increases to ~60%, allowing eruptible magma to coalesce (Bachmann and Bergantz 2004; 705 Huber et al. 2011).

706 At Ciomadul, the source of glomerocrysts may be from previous crystallised magma of 707 Ciomadul, i.e. from a disrupted crystal mush (Kiss et al., 2014). The thermobarometrical 708 analysis of amphibole (hornblende and pargasite) crystallisation present in Ciomadul rocks 709 shows that hornblende is xenocrystic, despite the importance of this phase in some domes 710 (Kiss et al. 2014). Plagioclase is present both as inherited glomerocrysts and phenocrysts, 711 because it displays ages either older than (samples 15CIO01, 16CIO02, 16CIO09) or similar 712 (16CIO08) to the groundmass ages. Crystal clots of hornblende and plagioclase observed in 713 some domes (samples 15CIO01, 16CIO02, 16CIO03, 16CIO04, and 16CIO09) suggest that the 714 glomerocrystic material came from sources up to 1.85 Ma old (the oldest age obtained at 715 Ciomadul). Such populations of older crystals contain variably argon-inherited content, 716 explaining spuriously old ages that are common in differentiated lava domes in an arc 717 context (Harford et al. 2002; Zimmerer et al. 2016).

The dominant mechanism for the generation of kinked CSD profiles is magma mixing. This preserves a steep slope for small-sized grains and adds a gentler slope for larger sized crystals, regardless of their proportions (Higgins, 2006). The larger population (phenocrysts/glomerocrysts) can be identified as crystals inherited from one of the parental magmas (crystal mush), whereas the finer population (microphenocrysts) originated from the juvenile parent magma, in addition to the microlitic groundmass. Profiles of CSD data that are particularly kinked validate such a scenario. The fact that both mafic mineral phases and plagioclase show exceedingly similar kinked CSD spectra (i.e. an abnormally large amount of coarse grains) in the Ciomadul lavas strongly supports deep-seated storage as a common feature of this magmatic contribution (Armienti et al. 1994).

728 The oldest reliable eruption age of the dacitic domes of Ciomadul is around 700 ka 729 (Muntele Puturosu dacitic dome). Another Ciomadul-type dacite dome adjacent to the 730 Pilişca volcano, Bába Laposa (942 ± 65 ka), and the andesitic dome of Dealul Mare (842±53 731 ka), both dated by (U-Th)/He method (Molnár et al., 2018), are just slightly older. Therefore, 732 the old age obtained on the inherited plagioclase phase (1.85 Ma) points to assimilation of 733 xenocrysts from earlier magmatism, possibly that of the Pilişca volcano itself (Fig. 1). 734 Incorporation of quite old xenocrysts from a crystal mush into dacitic magmas similar to 735 those of Ciomadul has been observed in other volcanic systems. For instance, Nevado de 736 Toluca (Mexico) experienced an eruption at ~13 ka where biotite, up to 4 Ma old, was 737 incorporated and resided in the magma for only a short period of time before it erupted 738 (Arce et al. 2006). One can note that in this example, as well as at Ciomadul, mafic-739 intermediate magma replenished the system since  $\sim$  1 Ma and contributed to the eruption 740 of new domes as well as effusive-explosive activity (Torres-Orozco et al., 2017a).

From amphibole thermobarometrical studies, Kiss et al. (2014) suggested a complex and multi-zonal context of polybaric crystallization of amphibole in the mid- to upper crust beneath Ciomadul. Crystallisation of these minerals occurred in a long-lived shallow storage zone (possibly shared with the neighbouring Pilişca volcano) filled with a cold crystal mush (Kiss et al. 2014) that was subsequently remobilized by the injection of a hot mafic magma,
as observed at Unzen, Montserrat or Ruapehu volcanoes (Nakamura 1995; Murphy et al.
2000; Gamble et al. 2003).

748 Repose periods as long as those occurring between Ciodamul eruptions are frequently 749 observed at these volcanoes fed by intermediate magmas. Illustrated by zircon 750 crystallization ages ranging from 10s to 100s of thousands of years, these volcanoes have 751 experienced prolonged and recurrent presence of melt-bearing magma (Cooper and Reid 752 2008; Schmitt et al. 2010; Reid et al. 2011; Rubin et al. 2016). The operation of such volcanic 753 plumbing systems generates a large amount of glomerocrystic aggregates made up of 754 minerals, which begin to store radiogenic argon prior to eruption. At Ciomadul, at the depth 755 of 8-12 km proposed by Kiss et al. (2014), the expected crystal-mush temperatures (240 -756 300 °C) are in the same order of magnitude as the closure temperature for argon gas in the 757 mineral constituting the crystal clots: ~ 225-300 °C for plagioclase, ~ 350 °C for biotite and K-758 feldspar, and ~ 600 °C for hornblende (assuming a cooling rate of 10°C/Ma; e.g. McDougall 759 and Harrison, 1999; Cassata et al., 2009; Baxter, 2010). Consequently, these minerals likely 760 began to store radiogenic argon in the crystal mush prior to the eruption. The newly injected 761 magma batches of Ciomadul's eruptions, provided the heat to remobilise the crystal mush 762 and its constituent mineral phases that had crystallised earlier from an evolved (silica-rich) 763 magma. The biotite ages are significantly younger than those obtained on plagioclase and 764 amphibole (Fig. 9). This can be interpreted as reflecting either a difference in the crystal clot 765 ages from which the mineral originated (younger for biotite than plagioclase/amphibole). 766 Alternatively, it may reflect a different behaviour of these minerals which come from a single 767 source but which have a contrasting response to argon degassing when they are in contact 768 with the replenishing magma. The former hypothesis is more speculative as incorporation of

xenocrysts would include all mineral phases present in the crystal mush without segregation,
whereas the latter is easily obtained by consideration of diffusion processes.

771 The coexistence of hornblende and plagioclase in the crystal clots support the 772 interpretation that the xenocrysts came from the same-aged source, and the diffusional Ar 773 loss model implies a complete reset of radiogenic argon in the plagioclases (Gardner et al., 774 2002). Such results from the 74 ka Toba Tuff were interpreted incompatible with a long 775 storage of xenocrystic minerals in the magma reservoir but, instead, were explained by 776 contamination of the plutonic crystals, preceding the eruption by only a few years (Gardner 777 et al. 2002). Models of diffusion in similar contexts (Gansecki et al. 1996; Gardner et al. 778 2002; Bachmann et al. 2007) suggest that the magma of most Ciomadul monogenetic domes 779 assimilated the solidified and cooled crystal-mush material (with trapped argon) shortly 780 before extrusion. Consequently, the more than doubling of the xenocryst volume in the 781 Ciomadul lava domes with time (from an average of 7% at 700 ka to ~ 17% at 60 ka, Fig. 11) 782 can be interpreted as increasing assimilation of crystal mush, as it became increasingly 783 fragmented and remobilised (Fig. 11).

## 784 6.5 Geochemical evolution of the Ciomadul lava domes

With regard to the new geochronological constraints, we can consider the main petrological and geochemical features of magma evolution through time. Samples with ages > 450 ka seem to be characterized by a higher concentration (~23 vol.%) of plagioclase crystals, whereas their concentration slightly decreases toward the younger domes (~ 15 %) (Fig. 11). This can be attributed to shorter magmatic storage for the progressively younger rocks, limiting the growth of large plagioclase phenocrysts. On the other hand, over the 700 791 ky long history of Ciomadul's effusive volcanism, the proportion of xenocrysts or 792 glomerocrystic aggregates slightly increases with time (Fig. 11).

793 While small groundmass microlites grew from their carrier liquid during the final phase 794 of pre-eruptive or post-eruptive crystallization, large glomerocrysts were entrained from a 795 crystal mush. Material erupted in later episodes contains proportionally more mush-derived 796 material (Fig. 11), in relation to a larger amount of assimilation of the silicic crystal mush 797 located beneath the volcano (cf. Kiss et al., 2014). Changes in phase proportions (Table 4 and 798 Fig. 11) between Ciomadul eruptions highlight an increase of the glomerocryst entrainment 799 efficiency during the whole Ciomadul history. With time, the proportion of crystal mush, 800 fragmented during interaction with the new magma, increases. This induces an increasing 801 mobility of the glomerocrysts, allowing them to be more readily remobilised, and eventually 802 assimilated, during the injection of fresh magma. Such a scenario would explain the 803 inherited argon increase through time as more and more inherited crystals are incorporated 804 into the magma reaching the surface (Fig. 11).

805 Since 250 ka (i.e. over the main phase of Ciomadul dome activity), a temporal 806 evolution in major element oxide concentrations can be seen (Fig. 12). With time, SiO<sub>2</sub> and 807 Na<sub>2</sub>O concentrations significantly increase, as does, to a lesser extent, K<sub>2</sub>O. On the other 808 hand, elements such as Fe<sub>2</sub>O<sub>3</sub>, MgO, as well as Al<sub>2</sub>O<sub>3</sub>, CaO and TiO<sub>2</sub> concentrations slightly 809 decrease. The evolution through time for these oxides highlights the effect of fractional 810 crystallization and the increase of the influence of crystal mush assimilation since 250 ka. 811 The relatively good correlation between the degree of differentiation and time, as well as 812 the general trends in the major element data, support a dual control by crystal-melt 813 fractionation and crystal mush assimilation. Slightly decreasing of the plagioclase content 814 through time as well as the concentrations of CaO and Al<sub>2</sub>O<sub>3</sub> could be considered as paradoxical. However, geochemical data provided here are from whole-rock, i.e. from crystal-rich lavas where both plagioclase phenocrysts and xenocrysts influence element oxide concentration. Consequently, the total concentration of plagioclase (phenocryst + xenocryst) present in the lavas increases through time, which is in accordance with the expected behaviour of CaO and Al<sub>2</sub>O<sub>3</sub>.

## 820 7 Conclusions

821 New unspiked K-Ar dates acquired mostly from the groundmass of lava samples, 822 complemented by major elements geochemistry, provide new insights into the 823 geochronological evolution of the extrusive history of the Late Quaternary Ciomadul 824 volcano. Our dating effort mainly focused on the central, most voluminous, part of 825 Ciomadul, which was hitherto poorly constrained. Following a rigorous process of sample 826 selection and preparation by a two-step separation, we managed to obtain groundmass 827 aliquots avoiding any traces of xenocrysts. Most ages obtained on these groundmass 828 fractions contradict those obtained by whole-rock K-Ar dating reported in previous studies 829 and largely agree with (U-Th)-He ages. Based on the new results, the timing of the extrusive 830 activity at Ciomadul can be summarised as follows: 1) a first stage from ca. 850 ka to 440 ka 831 during which minor extrusive activity occurred in the area of the Puturosu Hills; followed by 832 2) a shorter but more voluminous second stage from ca. 200 ka to 30 ka. During this second 833 stage, volcanism began (between ca. 200 ka to 130 ka) when the northern and western-834 central parts of Ciomadul were constructed. Then, after a few tens of thousands of years of 835 quiescence, predominantly effusive activity resumed at ~ 100 ka when the eastern-central part of the dome complex grew. This second phase of activity partly overlapped with the 836 837 final, highly explosive eruptive phase that began at ~ 51 ka and ended around 29 ka

(Karátson et al. 2016). As the current quiescence period of the volcano is shorter than
quiescence periods occurring in its earlier history, Ciomadul cannot be considered extinct.

840 In addition to the groundmass ages presented here, dating efforts focussing on pure 841 mineral phases highlight that a large amount of inherited argon is responsible for the 842 obvious shift from the systematically older whole-rock to the younger groundmass ages, showing a more or less linear relationship between excess argon and the abundance of 843 844 inherited crystals. These crystals are more abundant in the younger rocks, indicating 845 increasing contamination of magma by inherited crystals from a crystal mush during volcanic 846 activity at Ciomadul. Some of the inherited crystals must have formed up to 2 Ma ago and 847 may be associated with the neighbouring Pilisca volcano. Such a dual source of composition 848 for the erupted material is noticeable on the kinked CSD plots of the Ciomadul dacitic lavas. 849 Contrasting behaviour of the mineral phases during partial degassing inside the crystal mush, 850 from their formation to the eruption and during their incorporation into the juvenile magma, 851 can explain the wide range of ages obtained in a single sample. Comparison with the 852 geochemical data suggests a magmatic evolution towards more SiO<sub>2</sub>-rich products and 853 increasing assimilation and incorporation with time of an earlier-formed crystal mush.

In summary, Ciomadul's initial, sporadic dome extrusions in the SE of the volcanic complex were followed by much larger scale extrusive activity in the central part. The good spatial resolution of the obtained ages provides the basis for an assessment of magma extrusion volumes through time (Karátson et al., this volume). The rigorous sample preparation methodology, the small errors, and a complete analysis of all previously published radiometric ages, validates the reliability of the newly obtained K-Ar ages. This approach, when coupled with CSD and geochemical studies, demonstrates how such an 861 integrated approach can inform on the evolution of magmatic systems, the activity they
862 feed, and the time scales of evolution over hundreds to hundreds-of-thousands of years

## 863 Acknowledgements

We wish to thank Karoly Nemeth and an anonymous reviewer, as well as Editors Stephen Self and Andrew Harris for their comments and suggestions, which greatly helped us to improve the clarity of the manuscript. This research was supported by the Hungarian Scientific Research Fund NKFIH - OTKA No. K 115472 to DK. Fruitful discussions with Carlos Palares and Xavier Quidelleur at different stages of this study have helped to clarify the ideas presented in this paper. This is Laboratoire de Géochronologie Multi-Techniques (LGMT) contribution number 146.

## 871 **References**

872 Anderson A (1976) Magma mixing - petrological process and volcanological tool. J Volcanol Geotherm Res 1:3-33. doi: 10.1016/0377-0273(76)90016-0 873 874 Arce JL, Macias JL, Gardner JE, Layer PW (2006) A 2.5 ka history of dacitic magmatism at Nevado de Toluca, Mexico: Petrological, Ar-40/Ar-39 dating, and experimental 875 constraints on petrogenesis. J Petrol 47:457-479. doi: 10.1093/petrology/egi082 876 877 Armienti P, Pareschi M, Innocenti F, Pompilio M (1994) Effects of magma storage and ascent 878 on the kinetics of crystal-growth - the case of the 1991-93 Mt Etna eruption. Contrib 879 Mineral Petrol 115:402-414. doi: 10.1007/BF00320974 880 Bachmann O, Bergantz GW (2004) On the origin of crystal-poor rhyolites: Extracted from 881 batholithic crystal mushes. J Petrol 45:1565–1582. doi: 10.1093/petrology/egh019 882 Bachmann O, Oberli F, Dungan MA, et al (2007) (40)Ar/(39)Ar and U-Pb dating of the Fish 883 Canyon magmatic system, San Juan Volcanic field, Colorado: Evidence for an 884 extended crystallization history. Chem Geol 236:134–166. doi: 885 10.1016/j.chemgeo.2006.09.005 886 Balogh K, Nemeth K (2005) Evidence for the neogene small-volume intracontinental. 887 volcanism in western hungary: K/Ar geochronology of the Tihany Maar volcanic 888 complex. Geol Carpathica 56:91–99

- Balogh K, Nemeth K, Itaya T, et al (2010) Loss of Ar-40(rad) from leucite-bearing basanite at
  low temperature: implications on K/Ar dating. Cent Eur J Geosci 2:385–398. doi:
  10.2478/v10085-010-0026-3
- Baxter EF (2010) Diffusion of Noble Gases in Minerals. In: Zhang YX, Cherniak DJ (eds)
   Diffusion in Minerals and Melts. pp 509–557
- 894 Blake S (1990) Viscoplastic models of lava domes
- Boven A, Pasteels P, Kelley SP, et al (2001) Ar-40/Ar-39 study of plagioclases from the
   Rogaland anorthosite complex (SW Norway); an attempt to understand argon ages in
   plutonic plagioclase. Chem Geol 176:105–135. doi: 10.1016/S0009-2541(00)00372-7
- Brown SJA, Fletcher IR (1999) SHRIMP U-Pb dating of the preeruption growth history of
  zircons from the 340 ka Whakamaru Ignimbrite, New Zealand: Evidence for > 250 k.y.
  magma residence times. Geology 27:1035–1038. doi: 10.1130/00917613(1999)027<1035:SUPDOT>2.3.CO;2
- Brown SJA, Wilson CJN, Cole JW, Wooden J (1998) The Whakamaru group ignimbrites, Taupo
   Volcanic Zone, New Zealand: evidence for reverse tapping of a zoned silicic magmatic
   system. J Volcanol Geotherm Res 84:1–37. doi: 10.1016/S0377-0273(98)00020-1
- Cadoux A, Pinti DL, Aznar C, et al (2005) New chronological and geochemical constraints on
   the genesis and geological evolution of Ponza and Palmarola Volcanic Islands
   (Tyrrhenian Sea, Italy). LITHOS 81:121. doi: 10.1016/j.lithos.2004.09.020
- Calvert AT, Moore RB, McGeehin JP, Rodrigues da Silva AM (2006) Volcanic history and Ar 40/Ar-39 and C-14 geochronology of Terceira Island, Azores, Portugal. J Volcanol
   Geotherm Res 156:103–115. doi: 10.1016/j.jvolgeores.2006.03.016
- 911 Cassata WS, Renne PR, Shuster DL (2009) Argon diffusion in plagioclase and implications for
   912 thermochronometry: A case study from the Bushveld Complex, South Africa.
   913 Geochim Cosmochim Acta 73:6600–6612. doi: 10.1016/j.gca.2009.07.017
- 914 Cassignol C, Gillot P-Y (1982) Range and effectiveness of unspiked potassium-argon dating:
   915 experimental groundwork and applications. In: Numerical Dating in Stratigraphy,
   916 John Wiley & Sons. Odin G.S., pp 159–179
- 917 Cole JW, Deering CD, Burt RM, et al (2014) Okataina Volcanic Centre, Taupo Volcanic Zone,
   918 New Zealand: A review of volcanism and synchronous pluton development in an
   919 active, dominantly silicic caldera system. Earth-Sci Rev 128:1–17. doi:
- 920 10.1016/j.earscirev.2013.10.008
- 921 Condit CD, Connor CB (1996) Recurrence rates of volcanism in basaltic volcanic fields: An
   922 example from the Springerville volcanic field, Arizona. Geol Soc Am Bull 108:1225–
   923 1241. doi: 10.1130/0016-7606(1996)108<1225:RROVIB>2.3.CO;2

- 924 Connor CB, Hill BE (1995) 3 nonhomogeneous Poisson models for the probability of basaltic
   925 volcanism application to the Yucca Mountain region, Nevada. J Geophys Res-Solid
   926 Earth 100:10107–10125. doi: 10.1029/95JB01055
- 927 Cooper KM, Reid MR (2008) Uranium-series Crystal Ages. In: Putirka KD, Tepley FJ (eds)
   928 Minerals, Inclusions and Volcanic Processes. pp 479–544
- Coulie E, Quidelleur X, Gillot PY, et al (2003) Comparative K-Ar and Ar/Ar dating of Ethiopian
  and Yemenite Oligocene volcanism: implications for timing and duration of the
  Ethiopian traps. Earth Planet Sci Lett 206:477–492. doi: 10.1016/S0012-
- 932 821X(02)01089-0
- 933 Crisp J (1984) Rates of magma emplacement and volcanic output. J Volcanol Geotherm Res
  934 20:177–211. doi: 10.1016/0377-0273(84)90039-8
- Dalrymple G, Moore J (1968) Argon-40 excess in submarine pillow basalts from Kilauea
   volcano Hawaii. Science 161:1132-+. doi: 10.1126/science.161.3846.1132
- Damaschke M, Cronin SJ, Bebbington MS (2018) A volcanic event forecasting model for
   multiple tephra records, demonstrated on Mt. Taranaki, New Zealand. Bull Volcanol
   80:9. doi: 10.1007/s00445-017-1184-y
- Danisik M, Shane P, Schmitt AK, et al (2012) Re-anchoring the late Pleistocene
  tephrochronology of New Zealand based on concordant radiocarbon ages and
  combined U-238/Th-230 disequilibrium and (U-Th)/He zircon ages. Earth Planet Sci
  Lett 349:240–250. doi: 10.1016/j.epsl.2012.06.041
- 944Dodson MH (1973) Closure temperature in cooling geochronological and petrological945systems. Contrib Mineral Petrol 40:259–274. doi: 10.1007/BF00373790
- 946 Doherty AL, Bodnar RJ, De Vivo B, et al (2012) Bulk rock composition and geochemistry of
  947 olivine-hosted melt inclusions in the Grey Porri Tuff and selected lavas of the Monte
  948 dei Porri volcano, Salina, Aeolian Islands, southern Italy. Cent Eur J Geosci 4:338–355.
  949 doi: 10.2478/s13533-011-0066-7
- Farley KA, Kohn BP, Pillans B (2002) The effects of secular disequilibrium on (U-Th)/He
   systematics and dating of Quaternary volcanic zircon and apatite. Earth Planet Sci
   Lett 201:117–125. doi: 10.1016/S0012-821X(02)00659-3
- Gamble JA, Price RC, Smith IEM, et al (2003) Ar-40/Ar-39 geochronology of magmatic
  activity, magma flux and hazards at Ruapehu volcano, Taupo Volcanic Zone, New
  Zealand. J Volcanol Geotherm Res 120:271–287. doi: 10.1016/S0377-0273(02)004079
- Gansecki CA, Mahood GA, McWilliams MO (1996) Ar-40/Ar-39 geochronology of rhyolites
  erupted following collapse of the Yellowstone caldera, Yellowstone Plateau volcanic
  field: Implications for crustal contamination. Earth Planet Sci Lett 142:91–107. doi:
  10.1016/0012-821X(96)00088-X

961 Gardner JE, Layer PW, Rutherford MJ (2002) Phenocrysts versus xenocrysts in the youngest 962 Toba Tuff: Implications for the petrogenesis of 2800 km(3) of magma. Geology 963 30:347-350. doi: 10.1130/0091-7613(2002)030<0347:PVXITY>2.0.CO;2 964 Germa A, Lahitte P, Quidelleur X (2015) Construction and destruction of Mont Pelee volcano: 965 Volumes and rates constrained from a geomorphological model of evolution. J 966 Geophys Res-Earth Surf 120:1206–1226. doi: 10.1002/2014JF003355 967 Germa A, Quidelleur X, Labanieh S, et al (2010) The eruptive history of Morne Jacob volcano 968 (Martinique Island, French West Indies): Geochronology, geomorphology and 969 geochemistry of the earliest volcanism in the recent Lesser Antilles arc. J Volcanol 970 Geotherm Res 198:297–310. doi: 10.1016/j.jvolgeores.2010.09.013 971 Germa A, Quidelleur X, Labanieh S, et al (2011a) The volcanic evolution of Martinique Island: 972 Insights from K-Ar dating into the Lesser Antilles arc migration since the Oligocene. J 973 Volcanol Geotherm Res 208:122-135. doi: 10.1016/j.jvolgeores.2011.09.007 974 Germa A, Quidelleur X, Lahitte P, et al (2011b) The K-Ar Cassignol-Gillot technique applied to 975 western Martinique lavas: A record of Lesser Antilles arc activity from 2 Ma to Mount 976 Pelee volcanism. Quat Geochronol 6:341-355. doi: 10.1016/j.quageo.2011.02.001 977 Gertisser R, Charbonnier SJ, Keller J, Quidelleur X (2012) The geological evolution of Merapi 978 volcano, Central Java, Indonesia. Bull Volcanol 74:1213-1233. doi: 10.1007/s00445-979 012-0591-3 980 Gillot P-Y, Cornette Y (1986) The Cassignol technique for potassium - argon dating, precision 981 and accuracy - examples from the late Pleistocene to recent volcanics from southern 982 Italy. Chem Geol 59:205-222 983 Gillot P-Y, Cornette Y, Max N, Floris B (1992) Two reference materials, trachytes MDO-G and 984 ISH-G, for argon dating (KeAr and 40Ar/39Ar) of Pleistocene and Holocene rocks. 985 Geostand Newsl 16:55-60. doi: 10.1111/j.1751-908X.1992.tb00487.x 986 Gillot P-Y, Hildenbrand A, Lefevre JC, Albore-Livadie C (2006) The K/Ar dating method: 987 principle, analytical techniques, and application to Holocene volcanic eruptions in 988 southern Italy. Acta Vulcanol 18:55-66 989 Gomez-Tuena A, LaGatta AB, Langmuir CH, et al (2003) Temporal control of subduction 990 magmatism in the eastern Trans-Mexican Volcanic Belt: Mantle sources, slab 991 contributions, and crustal contamination. Geochem Geophys Geosystems 4:8912. 992 doi: 10.1029/2003GC000524 993 Gomez-Tuena A, Mori L, Goldstein SL, Perez-Arvizu O (2011) Magmatic diversity of western 994 Mexico as a function of metamorphic transformations in the subducted oceanic 995 plate. Geochim Cosmochim Acta 75:213-241. doi: 10.1016/j.gca.2010.09.029 996 Harangi S, Lenkey L (2007) Genesis of the Neogene to Quaternary volcanism in the 997 Carpathian-Pannonian region: Role of subduction, extension, and mantle plume. In:

- 998Beccaluva L, Bianchini G, Wilson M (eds) Cenozoic Volcanism in the Mediterranean999Area. pp 67–92
- Harangi S, Lukács R, Schmitt AK, et al (2015a) Constraints on the timing of Quaternary
   volcanism and duration of magma residence at Ciomadul volcano, east–central
   Europe, from combined U–Th/He and U–Th zircon geochronology. J Volcanol
   Geotherm Res 301:66–80. doi: 10.1016/j.jvolgeores.2015.05.002
- Harangi S, Molnár M, Vinkler AP, et al (2010) Radiocarbon dating of the last volcanic
   eruptions of Ciomadul volcano, Southeast Carpathians, eastern-central Europe.
   Radiocarbon 52:1498–1507
- Harangi S, Novák A, Kiss B, et al (2015b) Combined magnetotelluric and petrologic constrains
   for the nature of the magma storage system beneath the Late Pleistocene Ciomadul
   volcano (SE Carpathians). J Volcanol Geotherm Res 290:82–96. doi:
   10.1016/j.jvolgeores.2014.12.006
- Harford C, Pringle MS, Sparks RSJ, Young SR (2002) The volcanic evolution of Montserrat
  using 40Ar/39Ar geochronology. In: The Eruption of Soufrière Hills Volcano,
  Montserrat, from 1995 to 1999, The Geological Society Memoirs. Druitt, T.H.,
  Kokelaar, B.P., London, pp 93–113
- Heizler MT, Perry FV, Crowe BM, et al (1999) The age of Lathrop Wells volcanic center: An
   Ar-40/Ar-39 dating investigation. J Geophys Res-Solid Earth 104:767–804. doi:
   10.1029/1998JB900002
- Higgins MD (1996) Crystal size distributions and other quantitative textural measurements in
   lavas and tuff from Egmont volcano (Mt Taranaki), New Zealand. Bull Volcanol
   58:194–204. doi: 10.1007/s004450050135
- Higgins MD (2002) Closure in crystal size distributions (CSD), verification of CSD calculations,
   and the significance of CSD fans. Am Mineral 87:171–175
- Higgins MD (2006) Quantitative Textural Measurements in Igneous and Metamorphic
   Petrology
- Higgins MD, Roberge J (2007) Three magmatic components in the 1973 eruption of Eldfell
   volcano, Iceland: Evidence from plagioclase crystal size distribution (CSD) and
   geochemistry. J Volcanol Geotherm Res 161:247–260. doi:
   10.1016 / is inclusion and 2006 12,002
- 1028 10.1016/j.jvolgeores.2006.12.002
- Hildenbrand A, Weis D, Madureira P, Marques FO (2014) Recent plate re-organization at the
   Azores Triple Junction: Evidence from combined geochemical and geochronological
   data on Faial, S.Jorge and Terceira volcanic islands. Lithos 210:27–39. doi:
   10.1016/j.lithos2014.09.009
- Hildenbrand I Anthony; Gillot, Pierre-Yves; Le Roy (2004) Volcano-tectonic and geochemical
   evolution of an oceanic intra-plate volcano: Tahiti-Nui (French Polynesia)

- Hofmann C, Feraud G, Courtillot V (2000) Ar-40/Ar-39 dating of mineral separates and whole
   rocks from the Western Ghats lava pile: further constraints on duration and age of
   the Deccan traps. Earth Planet Sci Lett 180:13–27. doi: 10.1016/S0012 821X(00)00159-X
- Hora JM, Singer BS, Woerner G (2007) Volcano evolution and eruptive flux on the thick crust
  of the Andean Central Volcanic Zone: Ar-40/Ar-39 constraints from Volcan
  Parinacota, Chile. Geol Soc Am Bull 119:343–362. doi: 10.1130/B25954.1
- Huber C, Bachmann O, Dufek J (2011) Thermo-mechanical reactivation of locked crystal
   mushes: Melting-induced internal fracturing and assimilation processes in magmas.
   Earth Planet Sci Lett 304:443–454. doi: 10.1016/j.epsl.2011.02.022
- Karátson D, Telbisz T, Harangi S, et al (2013) Morphometrical and geochronological
  constraints on the youngest eruptive activity in East-Central Europe at the Ciomadul
  (Csomad) lava dome complex, East Carpathians. J Volcanol Geotherm Res 255:43–56.
  doi: 10.1016/j.jvolgeores.2013.01.013
- Karátson D, Timár G (2005) Comparative volumetric calculations of two segments of the
   Carpathian Neogene/Quaternary volcanic chain using SRTM elevation data:
   implications for erosion and magma output rates. In: Thouret JC, Chester DK (eds)
   Volcanic Landforms, Processes and Hazards. pp 19–35
- 1053 Karátson D, Wulf S, Veres D, et al (2016) The latest explosive eruptions of Ciomadul
  1054 (Csomad) volcano, East Carpathians A tephrostratigraphic approach for the 51-29 ka
  1055 BP time interval. J Volcanol Geotherm Res 319:29–51. doi:
  10.1016/j.jvolgeores.2016.03.005
- 1057 Kelley S (2002) Excess argon in K-Ar and Ar-Ar geochronology. Chem Geol 188:1–22. doi:
   1058 10.1016/S0009-2541(02)00064-5
- Kereszturi G, Bebbington M, Nemeth K (2017) Forecasting transitions in monogenetic
   eruptions using the geologic record. Geology 45:283–286. doi: 10.1130/G38596.1
- Kersting AB, Arculus PJ (1994) Klyuchevskoy volcano, Kamchatka, Russia the role of high flux recharged, tapped, and fractionated magma chamber(s) in the genesis of high AL2O3 from high-MgO basalt. J Petrol 35:1–41
- Kis B-M, Ionescu A, Cardellini C, et al (2017) Quantification of carbon dioxide emissions of
  Ciomadul, the youngest volcano of the Carpathian-Pannonian Region (EasternCentral Europe, Romania). J Volcanol Geotherm Res 341:119–130. doi:
  10.1016/j.jvolgeores.2017.05.025
- Kiss B, Harangi S, Ntaflos T, et al (2014) Amphibole perspective to unravel pre-eruptive
   processes and conditions in volcanic plumbing systems beneath intermediate arc
   volcanoes: a case study from Ciomadul volcano (SE Carpathians). Contrib Mineral
   Petrol 167:. doi: 10.1007/s00410-014-0986-6

- Lahitte P, Coulie E, Mercier N, et al (2001) K-Ar and TL volcanism chronology of the southern
   ends of the Red Sea spreading in Afar since 300 ka. Comptes Rendus Acad Sci Ser Ii
   Fasc -Sci 332:13–20. doi: 10.1016/S1251-8050(00)01491-9
- Lahitte P, Samper A, Quidelleur X (2012) DEM-based reconstruction of southern Basse-Terre
   volcanoes (Guadeloupe archipelago, FWI): Contribution to the Lesser Antilles Arc
   construction rates and magma production. Geomorphology 136:148–164. doi:
   10.1016/j.geomorph.2011.04.008
- Lexa J, Seghedi I, Nemeth K, et al (2010) Neogene-Quaternary Volcanic forms in the
   Carpathian-Pannonian Region: a review. Cent Eur J Geosci 2:207-U75. doi:
   10.2478/v10085-010-0024-5
- Luhr JF, Allan J, Carmichael I, et al (1989) Primitive calc-alkaline and alkaline rock types from
   the Western Mexican Volcanic Belt. J Geophys Res-Solid Earth Planets 94:4515–4530.
   doi: 10.1029/JB094iB04p04515
- Marsh BD (1988) Crystal size distribution (CSD) in rocks and the kinetics and dynamics.
   Contrib Mineral Petrol 99:277–291. doi: 10.1007/BF00375362
- 1087Marzocchi W, Zaccarelli L (2006) A quantitative model for the time-size distribution of1088eruptions. J Geophys Res-Solid Earth 111:B04204. doi: 10.1029/2005JB003709
- Matenco L, Bertotti G, Leever K, et al (2007) Large-scale deformation in a locked collisional
   boundary: Interplay between subsidence and uplift, intraplate stress, and inherited
   lithospheric structure in the late stage of the SE Carpathians evolution. Tectonics
   26:TC4011. doi: 10.1029/2006TC001951
- Matthews NE, Pyle DM, Smith VC, et al (2012) Quartz zoning and the pre-eruptive evolution
   of the similar to 340-ka Whakamaru magma systems, New Zealand. Contrib Mineral
   Petrol 163:87–107. doi: 10.1007/s00410-011-0660-1
- McDougall I, Harrison TM (1999) Geochronology and Thermochronology by the 40Ar/39Ar
   Method, 2nd edn; Oxford University Press, New York
- 1098Mock A, Jerram DA (2005) Crystal size distributions (CSD) in three dimensions: Insights from1099the. J Petrol 46:1525–1541. doi: 10.1093/petrology/egi024
- Molnár K, Harangi S, Lukács R, et al (2018) The onset of the volcanism in the Ciomadul
   Volcanic Dome Complex (Eastern Carpathians): Eruption chronology and magma type
   variation. J Volcanol Geotherm Res. doi:
- 1103 https://doi.org/10.1016/j.jvolgeores.2018.01.025
- Morgan DJ, Jerram DA (2006) On estimating crystal shape for crystal size distribution
   analysis. J Volcanol Geotherm Res 154:1–7. doi: 10.1016/j.jvolgeores.2005.09.016
- Moriya I, Okuno M, Nakamura T, et al (1996) Radiocarbon ages of charcoal fragments from
   the pumice flow deposit of the last eruption of Ciomadul volcano, Romania. In:
   Summaries of Researches using AMS. Nagoya University 7, pp 255–257

- Murphy MD, Sparks RSJ, Barclay J, et al (2000) Remobilization of andesite magma by
   intrusion of mafic magma at the Soufriere Hills Volcano, Montserrat, West Indies. J
   Petrol 41:21–42. doi: 10.1093/petrology/41.1.21
- 1112 Nakamura M (1995) Continuous mixing of crystal mush and replenished magma in the
   1113 ongoing Unzen eruption. Geology 23:807–810. doi: 10.1130/0091 1114 7613(1995)023<0807:CMOCMA>2.3.CO;2
- 1115 Neave DA, Buisman I, Maclennnan J (2017) Continuous mush disaggregation during the
   1116 long-lasting Laki fissure eruption, Iceland. Am Mineral 102:2007–2021. doi:
   10.2138/am-2017-6015CCBY
- 1118Nemeth K, Kereszturi G (2015) Monogenetic volcanism: personal views and discussion. Int J1119Earth Sci 104:2131–2146. doi: 10.1007/s00531-015-1243-6
- Nishimura K, Kawamoto T, Kobayashi T, et al (2005) Melt inclusion analysis of the Unzen
   1991-1995 dacite: implications for crystallization processes of dacite magma. Bull
   Volcanol 67:648–662. doi: 10.1007/s00445-004-0400-8
- Ozawa A, Tagami T, Kamata H (2006) Argon isotopic composition of some Hawaiian historical
   lavas. Chem Geol 226:66–72. doi: 10.1016/j.chemgeo.2005.10.001
- 1125Pécskay Z, Lexa J, Szakacs A, et al (1995) Space and time distribution of Neogene-Quaternary1126volcanism in the Carpatho- Pannonian Region. Acta Vulcanol 7:15–28
- 1127Pécskay Z, Lexa J, Szakacs A, et al (2006) Geochronology of Neogene magmatism in the1128Carpathian arc and intra-Carpathian area. Geol Carpathica 57:511–530
- Pécskay Z, Szakács A, Seghedi I, Karátson D (1992) New data on the geochronological
   interpretation of Cucu volcano and its environs (South Harghita, Romania). Hung
   Földt Közl 122/2–4:265–286
- Peltz S, Vajdea E, Balogh K, Pécskay Z (1987) Contribution to the geochronological study of
   the volcanic processes in the Calimani and Harghita Mts. In: Contribution to the
   geochronological study of the volcanic processes in the Calimani and Harghita Mts.
   Dari S. Sed. Inst. Geol. Geofiz. Volume, pp 323–338
- Popa M, Radulian M, Szakács A, et al (2012) New Seismic and Tomography Data in the
  Southern Part of the Harghita Mountains (Romania, Southeastern Carpathians):
  Connection with Recent Volcanic Activity. Pure Appl Geophys 169:1557–1573. doi:
  10.1007/s00024-011-0428-6
- 1140Quidelleur X, Gillot PY, Soler V, Lefevre JC (2001) K/Ar dating extended into the last1141millennium: application to the youngest effusive episode of the Teide volcano1142(Spain). Geophys Res Lett 28:3067–3070. doi: 10.1029/2000GL012821
- Rangel E, Arce JL, Macias JL (2018) Storage conditions of the similar to 29 ka rhyolitic
  Guangoche White Pumice Sequence, Los Azufres Volcanic Field, Central Mexico. J
  Volcanol Geotherm Res 358:132–148. doi: 10.1016/j.jvolgeores.2018.03.016

- 1146Reid MR, Vazquez JA, Schmitt AK (2011) Zircon-scale insights into the history of a1147Supervolcano, Bishop Tuff, Long Valley, California, with implications for the Ti-in-1148zircon geothermometer. Contrib Mineral Petrol 161:293–311. doi: 10.1007/s00410-1149010-0532-0
- 1150 Reyes-Guzman N, Siebe C, Chevrel MO, et al (2018) Geology and radiometric dating of
   1151 Quaternary monogenetic volcanism in the western Zacapu lacustrine basin
   1152 (Michoacan, Mexico): implications for archeology and future hazard evaluations. Bull
   1153 Volcanol 80:18. doi: 10.1007/s00445-018-1193-5
- Rubin A, Cooper KM, Leever M, et al (2016) Changes in magma storage conditions following
   caldera collapse at Okataina Volcanic Center, New Zealand. Contrib Mineral Petrol
   171:4. doi: 10.1007/s00410-015-1216-6
- Samper A, Quidelleur X, Komorowski J-C, et al (2009) Effusive history of the Grande
   Decouverte Volcanic Complex, southern Basse-Terre (Guadeloupe, French West
   Indies) from new K-Ar Cassignol-Gillot ages. J Volcanol Geotherm Res 187:117–130.
   doi: 10.1016/j.jvolgeores.2009.08.016
- Samper A, Quidelleur X, Lahitte P, Mollex D (2007) Timing of effusive volcanism and collapse
   events within an oceanic arc island: Basse-Terre, Guadeloupe archipelago (Lesser
   Antilles Arc). Earth Planet Sci Lett 258:175–191. doi: 10.1016/j.epsl.2007.03.030
- Schimmelpfennig I, Benedetti L, Garreta V, et al (2011) Calibration of cosmogenic Cl-36
  production rates from Ca and K spallation in lava flows from Mt. Etna (38 degrees N,
  Italy) and Payun Matru (36 degrees S, Argentina). Geochim Cosmochim Acta
  75:2611–2632. doi: 10.1016/j.gca.2011.02.013
- Schmitt AK, Stockli DF, Niedermann S, et al (2010) Eruption ages of Las Tres Virgenes volcano
   (Baja California): A tale of two helium isotopes. Quat Geochronol 5:503–511. doi:
   10.1016/j.quageo.2010.02.004
- Seghedi I, Matenco L, Downes H, et al (2011) Tectonic significance of changes in post subduction Pliocene-Quaternary magmatism in the south east part of the Carpathian Pannonian Region. Tectonophysics 502:146–157. doi: 10.1016/j.tecto.2009.12.003
- Shane P, Martin SB, Smith VC, et al (2007) Multiple rhyolite magmas and basalt injection in
   the 17.7 ka Rerewhakaaitu eruption episode from Tarawera volcanic complex, New
   Zealand. J Volcanol Geotherm Res 164:1–26. doi: 10.1016/j.jvolgeores.2007.04.003
- 1177Singer BS, Thompson RA, Dungan MA, et al (1997) Volcanism and erosion during the past1178930 ky at the Tatara San Pedro complex, Chilean Andes. Geol Soc Am Bull 109:127–1179142. doi: 10.1130/0016-7606(1997)109<0127:VAEDTP>2.3.CO;2
- Singer BS, Wijbrans JR, Nelson ST, et al (1998) Inherited argon in a Pleistocene andesite lava:
   40Ar/39Ar incremental-heating and laser-fusion analyses of plagioclase. Geology
   26:427–430

- Smith VC, Shane P, Nairn IA (2004) Reactivation of a rhyolitic magma body by new rhyolitic
  intrusion before the 15.8 ka Rotorua eruptive episode: implications for magma
  storage in the Okataina Volcanic Centre, New Zealand. J Geol Soc 161:757–772. doi:
  10.1144/0016-764903-092
- Smith VC, Shane P, Nairn IA (2005) Trends in rhyolite geochemistry, mineralogy, and magma
   storage during the last 50 kyr at Okataina and Taupo volcanic centres, Taupo Volcanic
   Zone, New Zealand. J Volcanol Geotherm Res 148:372–406. doi:
   10.1016/j.jvolgeores.2005.05.005
- Steiger R, Jager E (1977) Subcommission on geochronology convention on use of decay
   constants in geochronology and cosmochronology. Earth Planet Sci Lett 36:359–362.
   doi: 10.1016/0012-821X(77)90060-7
- Stewart RB (2010) Andesites as Magmatic Liquids or Liquid-crystal Mixtures; Insights from
   Egmont and Ruapehu Volcanoes, New Zealand. Cent Eur J Geosci 2:329–338. doi:
   10.2478/v10085-010-0022-7
- 1197Stipp J, Mcdougal I, Polach H (1969) Excess radiogenic argon in young subaerial basalts from1198Auckland volcanic field New Zealand. Trans-Am Geophys Union 50:330-+
- Szabo C, Harangi S, Csontos L (1992) Review Of Neogene And Quaternary Volcanism Of The
   Carpathian Pannonian Region. Tectonophysics 208:243–256. doi: 10.1016/0040 1951(92)90347-9
- Szakács A, Seghedi I (1995) The Călimani–Gurghiu–Harghita volcanic chain, East Carpathians,
   Romania: volcanological features. Acta Volcanol 7:145–153
- Szakács A, Seghedi I, Pécskay Z (1993) Peculiarities of South Harghita Mts. as terminal
   segment of the Carpathian Neogene to Quaternary volcanic chain. Rev Roum Géol
   Géophys Géogr Géol 37:21–37
- Szakács A, Seghedi I, Pécskay Z, Mirea V (2015) Eruptive history of a low-frequency and low output rate Pleistocene volcano, Ciomadul, South Harghita Mts., Romania. Bull
   Volcanol 77:. doi: 10.1007/s00445-014-0894-7
- Tanaka K, Shoemaker E, Ulrich G, Wolfe E (1986) Migration of volcanism in the San-Francisco
   volcanic field, Arizona. Geol Soc Am Bull 97:129–141. doi: 10.1130/0016 7606(1986)97<129:MOVITS>2.0.CO;2
- Tantau I, Reille M, de Beaulieu JL, et al (2003) Vegetation history in the Eastern Romanian
   Carpathians: pollen analysis of two sequences from the Mohos crater. Veg Hist
   Archaeobotany 12:113–125. doi: 10.1007/s00334-003-0015-6
- Torres-Orozco R, Arce JL, Layer PW, Benowitz JA (2017) The Quaternary history of effusive
   volcanism of the Nevado de Toluca area, Central Mexico. J South Am Earth Sci 79:12–
   39. doi: 10.1016/j.jsames.2017.07.008

- Turner MB, Bebbington MS, Cronin SJ, Stewart RB (2009) Merging eruption datasets:
   building an integrated Holocene eruptive record for Mt Taranaki, New Zealand. Bull
   Volcanol 71:903–918. doi: 10.1007/s00445-009-0274-x
- Turner MB, Cronin SJ, Bebbington MS, et al (2011) Integrating records of explosive and
   effusive activity from proximal and distal sequences: Mt. Taranaki, New Zealand.
   Quat Int 246:364–373. doi: 10.1016/j.quaint.2011.07.006
- Vaselli O, Minissale A, Tassi F, et al (2002) A geochemical traverse across the Eastern
   Carpathians (Romania): constraints on the origin and evolution of the mineral water
   and gas discharges. Chem Geol 182:637–654. doi: 10.1016/S0009-2541(01)00348-5
- 1228 Vinkler A, Harangi S, Ntaflos T, Szakács A (2007) Petrology and geochemistry of pumices from
   1229 the Ciomadul volcano (Eastern Carpathians)—implication for petrogenetic processes.
   1230 (in Hungarian with an English abstract). Foldtani Kozlony 103–128
- Wulf S, Fedorowicz S, Veres D, et al (2016) The "Roxolany Tephra" (Ukraine) new evidence
   for an origin from Ciomadul volcano, East Carpathians." J Quat Sci 31:565–576. doi:
   10.1002/jqs.2879
- Zellmer G, Turner S, Hawkesworth C (2000) Timescales of destructive plate margin
   magmatism: new insights from Santorini, Aegean volcanic arc. Earth Planet Sci Lett
   174:265–281. doi: 10.1016/S0012-821X(99)00266-6
- 1237Zellmer GF, Sparks RSJ, Hawkesworth CJ, Wiedenbeck M (2003) Magma emplacement and1238remobilization timescales beneath Montserrat: Insights from Sr and Ba zonation in1239plagioclase phenocrysts. J Petrol 44:1413–1431. doi: 10.1093/petrology/44.8.1413
- Zimmerer MJ, Lafferty J, Coble MA (2016) The eruptive and magmatic history of the
   youngest pulse of volcanism at the Valles caldera: Implications for successfully dating
   late Quaternary eruptions. J Volcanol Geotherm Res 310:50–57. doi:
- 1243 10.1016/j.jvolgeores.2015.11.021

1244

1245

## 1246 **Figure captions**

Fig. 1 A) DEM in shaded relief of Eastern Carpathian; B) Location of the main East Carpathian volcanic massifs; C) Ciomadul dome complex. Sample locations (squares) are color-coded according to their sector: red squares: peripheral south-eastern and northern domes; green squares: western-central part of the dome complex; purple squares: eastern-central part of the dome complex. Ages and uncertainties are in ka. St. Ana and Mohoş: uneroded twin craters.

Fig. 2 Photomicrograph of a thin section of the Haramul Mare dome in plane-polarised (A) and cross-polarised (B) view. Plag.: plagioclase; Biot.: biotite; Amp.: amphibole; Glom.: glomerocrysts, mostly composed of plagioclase phenocrysts and small hornblende (Hb.), appear in the upper part as a crystal clot. Width is 10 mm. C) Close-up view of the microlitic groundmass and microphenocrysts.

1258 Fig. 3 Illustration of the procedure of the two-step sample separation from a 1259 photomicrograph of sample 15CIO01. Mosaics b, c and d simulate the results of the 1260 separation. Each square in these mosaics represents a fraction of the crushed sample that is 1261 either kept (visible) or removed (hidden by green squares) during the separation. a) Thin 1262 section in cross-polarised light (field of view is 8 mm wide). Labels highlight characteristic 1263 anhedral glomerocryst (anh. glom.) and euhedral plagioclase (enh. plag.). b) Grains selected 1264 by the first step. Note the small diamond-like phenocryst (at the center left), the peripheral 1265 part of large phenocrysts, and the abundance of microphenocrysts (in the upper half) that 1266 remain after this first step. c) Grains that remain selected after the second step of preparation. d) Grains that would not be removed from the groundmass in the case of asingle-step of separation.

1269 Fig. 4 Semi-log crystal size distribution (CSD) plots for mineral phases in the Ciomadul lava 1270 dome A) Plagioclase (black curves) and mafic (amphibole and biotite, grey curves) crystal 1271 CSD plot. All but those for sample 16CIO08 (coloured curves) show kinked profiles. Insets 1272 show analysed micro-photographs used in the CSD plots in B) and C) (plagioclase in white, 1273 mafic crystals in black, groundmass in grey) B) Fitting of a mixture of two magmas with linear 1274 CSDs to the observed CSD from samples 16CIO01 and 15CIO09 for plagioclases focussed on 1275 the kink zone between the two linear segments for the fine and coarse grains. Regressions 1276 though coherent populations, for which assumptions of near-uniform morphologies are 1277 valid, are shown as dotted lines. Values for the equation of these regressed lines and  $R^2$ 1278 values are given (same box colour as the corresponding line). Inset shows the complete CSD 1279 graph. C) Same graph as B) but for mafic (biotite) crystals.

Fig. 5 Graph comparing K-Ar results and those proposed in previous studies. Each dome on this diagram is plotted according to the age obtained by this work (X-axis) vs. the age obtained in previous studies (Y-axis). Error bars and black squares show  $2\sigma$  (95%) confidence interval.

Fig. 6 A) K<sub>2</sub>O vs SiO<sub>2</sub> diagram (Peccerillo and Taylor; 1976), for Ciomadul lava dome samples;
B) Harker diagrams showing the variations of major element oxides as a function of SiO<sub>2</sub>.

Fig. 7 Whole-rock age model from thin section analysis (sample 15ClO01, same as Fig. 3). a)
Upper left: Identification of the mineral phases by binarization; lower right: Mosaicing of
previous image to simulate 200 μm grain size. b) Grain composition analysis from their
grayscale properties (converted to colour for easier identification). Yellow: pure plagioclase;

blue: groundmass; shaded white to red to black: mixed grains with increasing proportion of groundmass grains. c) Distribution of the grain density proportion (left Y-axis) and ages modelled for each grain composition (dotted black curve scaled on the right Y-axis). Bottom scale defines the expected density of the respective grain populations.

Fig. 8 Graph of the inherited argon abundance (deduced from whole-rock ages) versus abundance of glomerocrysts (in vol%). Heavy lines display a  $\pm 1\sigma$  correlation trend. Thin horizontal lines are the estimation ( $\pm 1\sigma$ ) of inherited argon abundance for the Dealul Cetății dome obtained from the analysis of its thin section in order to propose a corrected eruption age.

Fig. 9 Compilation of the ages obtained on groundmass and separated minerals. Samples aresorted with respect to the distance to the ~2 Ma old Pilişca volcano.

Fig. 10 Map of the ages (in ka) obtained from the different phases of the Dealul Cetăţii dome
(15CIO01). The small and large grids correspond to the two-step and single-step procedure,
respectively.

Fig. 11 Graph of the evolution of abundance of phenocrysts, glomerocrysts (in vol% of dome, on left axis) and amount of argon inherited from xenocrysts (in %, on right axis) versus eruption age. Boxes show global trends for each parameter. Schematic cartoon summarizing a scenario for the assimilation of xenocrysts by dacitic magma based on crystal mush disaggregation and increasing incorporation of inherited crystals in juvenile magma trough time (modified from Neave et al., 2017). The figures are not to scale.

Fig. 12 Geochemical evolution of major element oxides (in wt. %) of dacitic domes ofCiomadul through time (eruption ages in ka).

Sample	Mineral	Count		Cryst	al Habit		Shape	$L_{max}$	Phase
			Short	Interm.	Long	R <sup>2</sup> values		(mm)	proportion
16CIO08	Plagioclase	8164	1	1.5	3	0.86	Tabular	2.93	35.2%
16CIO08	Mafic m.	5454	1	1.5	3	0.85	Columnar	1.58	12.3%
15CIO01	Plagioclase	3465	1	1.3	2.1	0.88	Tabular	4.20	29.5%
15CIO01	Mafic m.	2781	1	1.25	2.1	0.83	Columnar	1.39	7.9%
15CIO09	Plagioclase	5720	1	1.25	2.1	0.86	Tabular	4.79	38.0%
15CIO09	Mafic m.	2008	1	1.5	3	0.88	Columnar	2.08	11.3%
16CIO09	Plagioclase	3020	1	1.3	2.2	0.87	Tabular	4.31	33.7%
16CIO09	Mafic m.	3486	1	1.6	2.9	0.88	Columnar	1.55	7.4%

Table 1 CSD input parameters and results, including crystal habit and  $L_{\text{max}}.$ 

Table\_02

Table 2 K-Ar ages obtained in this study for Ciomadul lava domes. (G.M.: groundmass; : Plag. μP.: plagioclase microphenocrysts; D.S.: two-step
 separation; S.S.: single-step separation); Sample coordinates are projected using the Universal Transverse Mercator (UTM) projection (zone 35
 N).

stage	Sample code Dome Name	Easting (in m)	Northing (in m)	Eleva- tion (m asl)	Dated phase	Fraction Size (µm)	К%	(in % c	ʻ±1σ of total Ar)	<sup>40</sup> Ar* relative uncertainty		* ± 1σ <sup>1</sup> at/g	Age ± (in l		Weighted mean age ± 1σ
	16CIO08	418645	5107909	1099	G.M.	63-125	3.226	5.233	0.169	0.726%	23.29	0.885	691	17	
	Muntele Puturosu							4.489	0.108	0.446%	24.26	0.485	720	19	704 ± 18
stage	16CIO07	419620	5107472	846	G.M.	63-125	3.585	29.213	0.089	0.373%	23.78	2.592	635	10	
st St	Balvanyos							34.293	0.065	0.268%	24.19	2.225	646	9	641 ± 9
Η	16CIO06	419673	5107443	856	G.M.	63-125	3.449	4.283	0.043	0.280%	15.45	0.185	429	12	
	Balvanyos							4.488	0.101	0.624%	16.24	0.455	451	12	440 ± 12
	16CIO01	416986	5114107	866	Plag.	63-125	1.336	1.025	0.201	6.438%	3.127	0.206	224	26	
	Haramul Mic				μΡ.			1.211	0.076	2.065%	3.680	0.092	264	23	245 ± 24
	15CIO01	413713	5110905	994	G.M.	63-125	3.722	4.399	0.084	1.182%	7.139	0.371	184	5	
	Dealul Cetății							4.170	0.075	1.055%	7.132	0.314	183	5	184 ± 5
e	16CIO02	413146	5109912	1242	G.M.	63-125	3.471	4.266	0.055	1.055%	5.220	0.235	144	4	
stage	Vârful Comlos							4.234	0.016	0.307%	5.209	0.068	144	4	144 ± 4
2 <sup>nd</sup> s	16CIO04	413873	5109760	1260	Plag.	40-80	1.391	1.209	0.029	1.655%	1.725	0.034	119	10	
7	Ciomadul Mare				μΡ.			1.508	0.049	2.322%	2.102	0.074	145	10	133 ± 18
	15CIO09	416664	5111953	902	G.M.	63-125	3.668	6.414	0.042	1.107%	3.754	0.267	98	2	
	Haramul Mare							12.020	0.073	2.005%	3.639	0.877	95	2	96 ± 2
	16CIO09	415362	5108313	1101	G.M.	63-125	3.441	1.162	0.058	2.840%	2.042	0.067	57	5	
	Piscul Pietros							1.323	0.063	2.797%	2.239	0.083	62	5	60 ± 5
1012	2														

Sample	15CIO09	16CIO01	16CIO02	16CIO03	16CIO04	16CIO05	16CIO06	16CIO07	16CIO08	16CIO09	16CIO11
SiO2	65.26	66.18	66.59	65.60	66.87	66.50	61.80	61.74	64.68	67.07	67.36
TiO2	0.45	0.35	0.38	0.37	0.32	0.32	0.52	0.53	0.53	0.31	0.29
Al2O3	16.85	16.46	16.62	16.62	16.29	16.20	17.35	17.43	17.82	16.15	16.26
Fe2O3	2.86	2.41	2.47	2.51	2.28	2.28	3.54	3.65	2.22	2.11	1.99
MnO	0.06	0.05	0.05	0.05	0.05	0.05	0.07	0.07	0.04	0.05	0.04
MgO	1.93	1.54	1.64	1.67	1.52	1.51	2.18	2.22	1.33	1.39	1.32
CaO	4.03	3.55	3.66	3.65	3.22	3.26	4.78	4.94	3.56	3.00	2.89
Na2O	4.34	4.07	4.34	4.24	4.30	4.31	4.22	4.33	4.36	4.43	4.67
К2О	3.36	3.46	3.32	3.21	3.61	3.57	3.40	3.20	3.28	3.55	3.50
P2O5	0.20	0.12	0.16	0.14	0.13	0.14	0.18	0.18	0.13	0.11	0.12
LOI	0.3	1.5	0.4	1.6	1.1	1.5	1.6	1.3	1.6	1.5	1.2
Sum	99.64	99.69	99.63	99.66	99.69	99.64	99.64	99.59	99.55	99.67	99.64

1015	Table 3 Major element concentrations for the Ciomadul lava domes (in wt	:%%).
------	---	-------

1017 Table 4 Comparison between new and previously proposed ages. For each dated dome, abundance (in vol%) are given for: K-bearing minerals

1018 (P.: plagioclase; B.: biotite; A.: amphibole), total of K-bearing phenocrysts (T. Ph.:); glomerocrysts (Glom.); and groundmass (G.M.);; W.-R. Age:

1019 previously proposed age on whole-rock for the same lava dome; Ar<sub>inherited</sub>: fraction (in %) of the total of radiogenic argon assumed to be inherited;

- 1020 Source: references for whole rock and (U–Th)/He ages: 1: Casta (1980); 2: Pécskay et al. (1992); 3: Pécskay et al. (1995b); 4: Karátson et al.,
- 1021 (2013); 5 : Szakács et al. (2015); 6: Harangi et al. (2015b); 7: Molnár et al. (2018); 8: this work

Location			New m	easure	ments (thi	is work)			Previously proposed ages					
			Cassign	ol-Gillot	(unspike)	) method			Tradition	al K-Ar	method	(U–Th)/He n	nethod	
	Sample	Phe	nocryst	vol%	T. Ph.	Glom.	G.M.	Age	WR. age	Sour-	<b>Ar</b> <sub>inherited</sub>	(U–Th)/He	Sour-	
		Ρ.	В.	Α.	vol%	vol%	vol%	(in ka)		се	(%)	Age	се	
Puturosul	16CIO08	19	2	5	26	1	65	704 ± 18	710 ± 50	5	1 ± 7	642 ± 44	7	
Bálványos	16CIO07	25	3	8	36	14	39	641 ± 9	1020 ± 150	3	37 ± 16	583 ± 30	7	
Bálványos	16CIO06	23	1	7	31	13	47	440 ± 12	920 ± 180	3	52 ± 22			
Haramul Mic	16CIO01	10	2	7	19	18	54	245 ± 24	850 ± 200	1	71 ± 29	154 ± 16	7	
Dealul Cetății	15CIO01	11	2	6	19	17	56	184 ± 5	400 ± 160	5	54 ± 45	116 – 142	4	
Haramul Mare	15CIO09	12	4	6	22	16	44	96 ± 2	590 ± 160	3				
									231 ± 5	8	58 ± 3			
Piscul Pietros	16CIO09	21	2	8	30	23	47	60 ± 5	560 ± 110	2	89 ± 26	42.9 ± 1.5	6	
Vârful Comlos	16CIO02	14	2	8	22	8	59	144 ± 4		•			•	
Ciomadul Mare	16CIO04	22	2	10	34	13	41	133 ± 18						

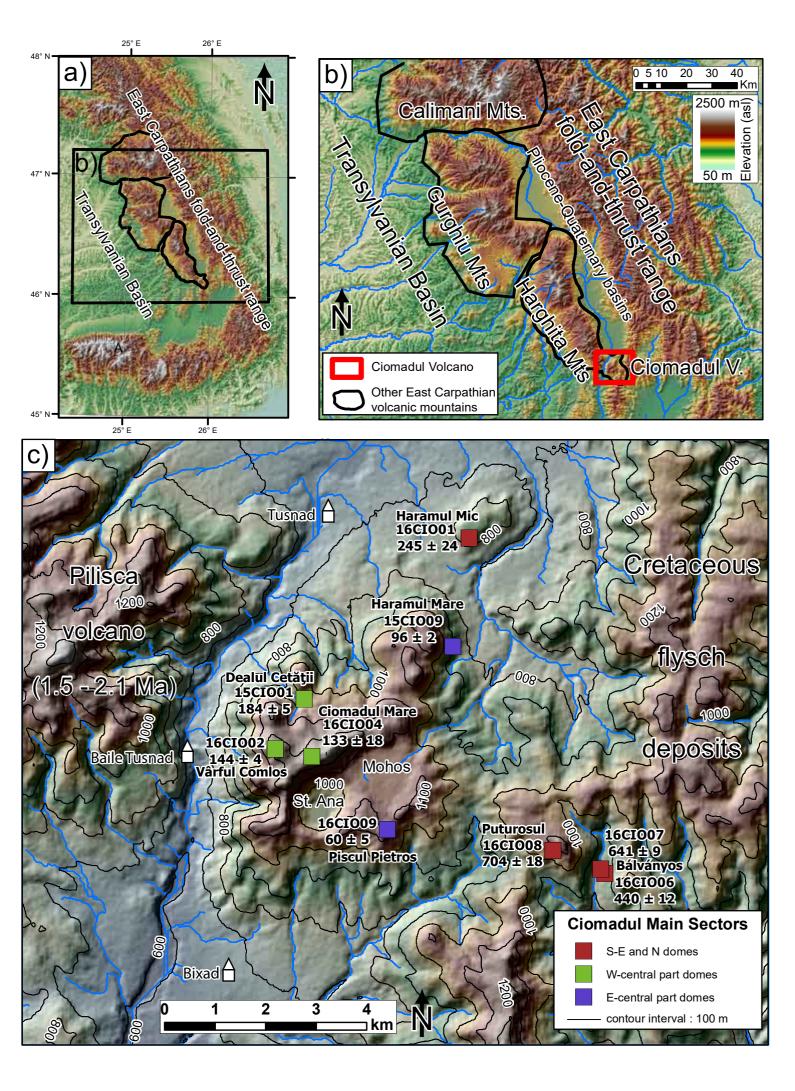
1022

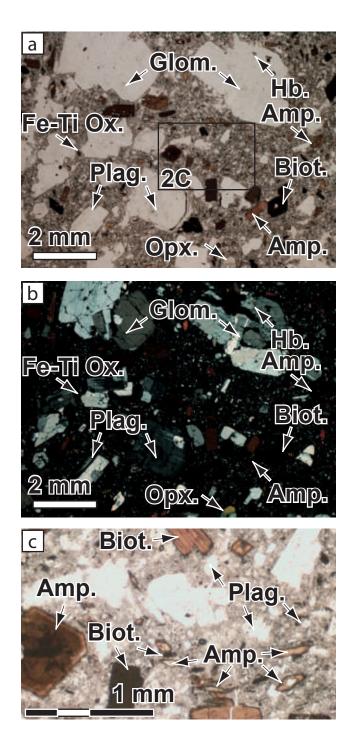
1023 Table 5 K-Ar ages obtained on separated pure phases, larger grain size groundmass, and whole rock. Dated phases: Amp.: Amphibole; Biot.:


1024	Biotite; Gr.M.: groundmass; Plag. μL.: plagioclase microlites; Plag. Gl.: plagioclase glomerocrysts; W.R.: whole rock
-	

Sample code	Dated phase	Me- thod	Fraction Size (µm)	К%	<sup>40</sup> Ar* (in % of to		<sup>40</sup> Ar* relative uncertainty		Ar* ± 1σ 0 <sup>11</sup> at/g		(a) mear		Age ±1σ (in ka)		age
15CIO01	Amp.	S.S.	125-250	0.931	11.113	0.030	0.270%	13.85	0.037	1423	24				
					27.431	0.153	0.558%	13.34	0.074	1371	21	1386	37		
15CIO01	Plag. Gl.	S.S.	125-250	0.822	7.353	0.053	0.721%	9.72	0.070	1132	24	1132	24		
15CIO01	Biot.	S.S.	125-250	6.532	20.605	0.024	0.116%	38.88	0.045	570	9				
					16.920	0.029	0.171%	38.81	0.067	569	9	569	9		
15CIO01	Gr.M.	S.S.	125-250	3.612	4.039	0.038	0.941%	7.70	0.072	204	6				
					3.874	0.056	1.446%	7.52	0.109	199	7	202	6		
16CIO02	Plag. Gl.	S.S.	250-500	0.655	24.750	0.087	0.352%	12.66	0.044	1848	28	1848	28		
16CIO02	Plag. μL.	D.S.	63-125	0.654	7.503	0.036	0.480%	7.32	0.035	1071	21	1071	21		
16CIO09	Plag. Gl.	S.S.	250-500	0.757	35.123	0.139	0.396%	7.55	0.030	955	14				
					35.222	0.114	0.324%	7.96	0.026	1007	15	981	15		

16CIO09	Plag. μL.	D.S.	63-125	1.714	6.101	0.039	0.639%	3.60	0.023	201	5	201	5
16CIO09	Biot.	S.S.	125-250	6.762	8.071	0.037	0.458%	13.87	0.064	196	4	196	4
16CIO08	Plag. μL.	D.S.	63-125	1.568	4.834	0.031	0.641%	12.01	0.077	733	19		
					4.585	0.047	1.025%	12.19	0.125	744	21	739	20
16CIO04	Plag. μL.	D.S.	63-125	1.104	1.422	0.039	2.742%	1.96	0.054	170	13		
					1.523	0.042	2.758%	1.84	0.051	160	12	165	12
15CIO09	W.R.	S.S.	40-500	2.119	7.907	0.120	1.518%	5.10	0.077	230	6		
					7.874	0.036	0.457%	5.11	0.023	231	5	231	5
15CIOX2	Biot.	S.S.	125-250	5.720	3.242	0.048	1.481%	33.54	0.497	561	21	561	21







Figure\_04

