

Holocene volcanic eruptions of the Malpaís de Zacapu and its pre-Hispanic settlement history

Nanci Reyes-Guzmán, Claus Siebe, Magdalena Oryaëlle Chevrel, Grégory Pereira, Ahmed Nasser Mahgoub, Harald Böhnel

▶ To cite this version:

Nanci Reyes-Guzmán, Claus Siebe, Magdalena Oryaëlle Chevrel, Grégory Pereira, Ahmed Nasser Mahgoub, et al.. Holocene volcanic eruptions of the Malpaís de Zacapu and its pre-Hispanic settlement history. Ancient Mesoamerica, 2023, first view, pp.1-16. 10.1017/S095653612100050X . hal-04378948

HAL Id: hal-04378948

https://hal.science/hal-04378948

Submitted on 18 Jan 2024

HAL is a multi-disciplinary open access archive for the deposit and dissemination of scientific research documents, whether they are published or not. The documents may come from teaching and research institutions in France or abroad, or from public or private research centers. L'archive ouverte pluridisciplinaire **HAL**, est destinée au dépôt et à la diffusion de documents scientifiques de niveau recherche, publiés ou non, émanant des établissements d'enseignement et de recherche français ou étrangers, des laboratoires publics ou privés.



UNIVERSITY PRESS

Research Article

Holocene volcanic eruptions of the Malpaís de Zacapu and its pre-Hispanic settlement history

Nanci Reyes-Guzmán^a [0], Claus Siebe^a [0], Magdalena Oryaëlle Chevrel^b [0], Grégory Pereira^c [0], Ahmed Nasser Mahgoub^a and Harald Böhnel^d

^aDepartamento de Vulcanología, Instituto de Geofísica, Universidad Nacional Autónoma de México, Coyoacán, Mexico; ^bLaboratoire Magmas et Volcans, Université Clermont Auvergne, Centre national de la recherche scientifique, Institut de recherche pour le développement, Observatoire de physique du globe, Clermont-Ferrand, France; ^cArchéologie des Amériques, Centre national de la recherche scientifique and Université Paris I, Paris, France and ^dCentro de Geociencias, Universidad Nacional Autónoma de México Juriquilla, Querétaro, Mexico

Abstract

The Michoacán-Guanajuato volcanic field (MGVF) hosts >1,400 monogenetic structures younger than 5 Ma. Here we focus on the Malpaís de Zacapu Late Holocene cluster located in the western part of the Zacapu lacustrine basin, situated in the heart of native Purepecha province. The Malpaís de Zacapu comprises four distinct eruptions: the Infiernillo lava flow emitted at ~1450 B.C.; Malpaís Las Víboras, a purely effusive eruption at ~1000 B.C.; the Capaxtiro compound lava flow at ~150 B.C.; and the most recent eruption, the Malpaís Prieto lava flow at ~A.D. 900. Although these lava flows are not inhabited today, they were densely populated in pre-Hispanic times (before A.D. 1521), especially during the Milpillas phase (A.D. 1200–1450). Volcanological studies (geochemical studies and detailed mapping using high-resolution DEM from LiDAR) allowed us to characterize these eruptions in terms of their magma source (rock chemical composition, mineral assemblage), age (radiocarbon and paleomagnetic dating), magnitude and dynamics (volume, morphology of the deposits), as well as lava flow emplacement duration. The findings allow us to infer the potential impact that these eruptions had on the pre-Hispanic settlement history of the area.

Resumen

El campo volcánico Michoacán-Guanajuato alberga >1.400 estructuras monogenéticas de edad inferior a 5 Ma. En este trabajo nos enfocamos en un *cluster* del holoceno tardío, El Malpaís de Zacapu, localizado en el sector occidental de la cuenca lacustre de Zacapu, a su vez situada en el corazón de la provincia Purépecha. El malpaís de Zacapu está formado por cuatro erupciones distintas: el flujo de lava Infiernillo emitido en ~1450 a.C.; la erupción meramente efusiva del flujo de lava Malpaís Las Víboras en ~1000 a.C.; el flujo de lava compuesto Capaxtiro en ~150 a.C.; y la erupción más reciente del flujo de lava de Malpaís Prieto en el año 900 de la presente era. Aunque los flujos de lava no están habitados actualmente, estuvieron densamente poblados durante la época prehispánica (antes del año 1521), especialmente durante la fase Milpillas (1200–1450 d.C.), cuando una alta tasa de población ocupó y modificó las superficies de los volcanes del Malpaís de Zacapu para vivir en ellos. Aquí presentamos un resumen de los estudios vulcanológicos referentes a la edad y formación de las erupciones del Malpaís de Zacapu y su relación con el registro arqueológico en la región, para comprender mejor las adaptaciones humanas de la población del Malpaís de Zacapu que vivió en los flujos de lava a pesar de su inhospitable apariencia rocosa no apta para la agricultura.

Introduction

Central Mexico is a region shaped by the volcanoes of the Trans-Mexican Volcanic Belt (TMVB), which is oriented east to west. This magmatic arc (Figure 1) hosts numerous

Corresponding author: Nanci Reyes-Guzmán, email: nanreyguz@gmail.com Cite this article: Reyes-Guzmán, Nanci, Claus Siebe, Magdalena Oryaëlle Chevrel, Grégory Pereira, Ahmed Nasser Mahgoub, and Harald Böhnel (2023) Holocene volcanic eruptions of the Malpaís de Zacapu and its pre-Hispanic settlement history. Ancient Mesoamerica 1–16. https://doi.org/10.1017/S095653612100050X

volcanic structures of different types, including polygenetic volcanoes, such as stratovolcanoes, calderas, and shields, as well as monogenetic structures, such as scoria cones, lava flows, and maars, but also domes and shields (Demant 1978; Gómez-Tuena et al. 2005). Despite their large number, only a few stratovolcanoes are presently considered active, and on just two occasions have people had the opportunity to witness the birth of a new volcano in recent times. These were the monogenetic eruptions of Jorullo in 1759 (Gadow 1930) and Paricutin in 1943 (Luhr and Simkin 1993), both in the west-central part of the

© The Author(s), 2023. Published by Cambridge University Press. This is an Open Access article, distributed under the terms of the Creative Commons Attribution licence (http://creativecommons.org/licenses/by/4.0/), which permits unrestricted re-use, distribution and reproduction, provided the original article is properly cited.

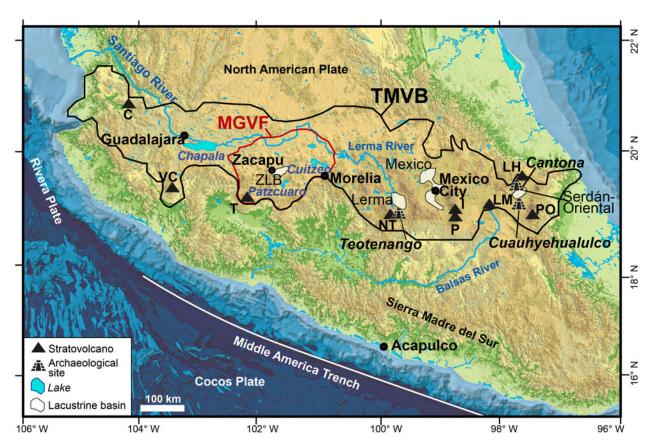


Figure 1. Map of central Mexico showing the location of the Trans-Mexican Volcanic Belt (black polygon), the Michoacan-Guanajuato Volcanic Field (red polygon), and the main cities (black dot), lacustrine basins, and archaeological sites. Principal lakes (in blue italic), and stratovolcanoes are also indicated: C = Ceboruco, VC = Volcán de Colima, T = Tancítaro, NT = Nevado de Toluca, I = Iztaccíhuatl, P = Popocatépetl, LM = La Malinche, PO = Pico de Orizaba, LH = Los Humeros. Base map retrieved from the Territorio insular tool (1:50,000), courtesy of INEGI (https://www.inegi.org.mx/temas/territorioinsular/).

TMVB in Michoacán (Figure 2). The Paricutin eruption started on 20 February 1943 in a cornfield and ended more than nine years later in 1952 (Luhr and Simkin 1993). It formed the Paricutin scoria cone and associated lava flow field, covering an area of 25 km², with 1.7 km³ of andesite magma (Larrea et al. 2017). Close observation of the eruption by scientists, almost since its birth, was unprecedented and allowed us to better understand the origin, eruption dynamics, and evolution of monogenetic scoria cones and lava flows. Almost 200 years earlier and not far from Paricutin, the eruption of the Jorullo alignment of scoria cones and associated lava flow field started in 1759 and ended in 1774, erupting 0.9 km³ of basaltic andesite magma that destroyed a large hacienda and adjacent sugarcane fields (Guilbaud et al. 2011; Rowland et al. 2009). Although Jorullo was only observed by laymen (geological science was still in its infancy), both cases are important because they allowed direct observations by multiple eyewitnesses recorded in numerous historical documents. The case of Paricutin, for which extensive photographic records, including film materials, exist (see Luhr and Simkin 1993), is particularly enlightening with regard to the general understanding of the eruption of monogenetic scoria cones, including their eruption dynamics (e.g., Strombolian ash fallout and lava flow advance and velocity), eruption

duration, impact on nearby populations and their economic activity, and the relocation of towns and recovery of the environment in the aftermath of the eruption (Nolan 1979). However, older, prehistoric eruptions that also impacted human settlements in Michoacán were never documented and it is impossible to know exactly how they unfolded. However, these eruptions can be roughly reconstructed by applying geological methods (e.g., stratigraphy, radiometric dating, chemical and morphological analyses, rheological calculations of eruptions times; see Chevrel et al. 2016a, 2016b; Ramírez-Uribe et al. 2021; Reyes-Guzmán et al. 2018, 2021), and the results obtained can then be matched to the archaeological record.

However, monogenetic eruptions are quite varied in terms of their eruption style and dynamics, duration, composition, volume, and so on (Németh and Kereszturi 2015). Those similar to Paricutin begin in a violent, explosive, Strombolian fashion, with the emission of fragmented gasrich magma. The larger fragments fall out around the vent, where they accumulate, building a scoria cone, while the finer particles (sand- and silt-sized ash) are dispersed much further by the wind. This explosive phase is then followed by the effusive emplacement of lava flows, consisting of partly degassed molten rock at high temperatures (~800–1200°C; James et al. 2012). Monogenetic eruptions can also

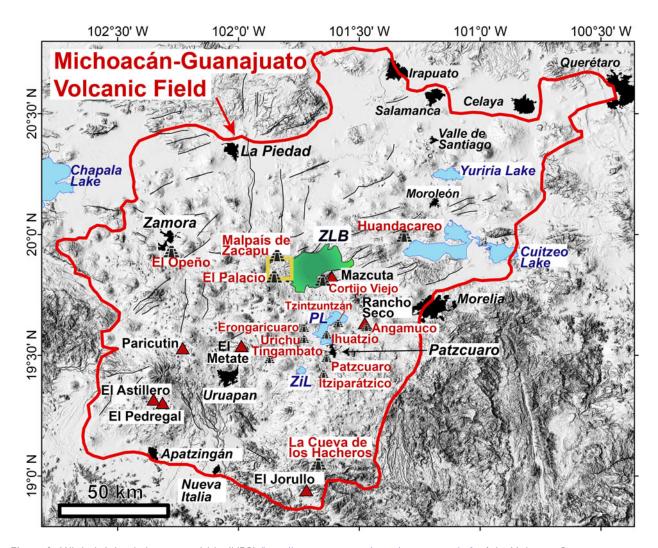


Figure 2. Hill-shaded digital elevation model by INEGI (https://www.inegi.org.mx/temas/territorioinsular/) of the Michoacan-Guanajuato Volcanic Field (outlined in red), showing lakes (in blue; ZiL = Zirahuén Lake, PL = Patzcuaro Lake), the Zacapu lacustrine basin (ZLB, in green), the main Holocene volcanoes mentioned in this study (red triangles, black font), major faults (black lines), principal cities (black polygons and italic black font), and archaeological sites (pyramid symbols and red font). The yellow quadrangle indicates the western Zacapu lacustrine basin area presented in Figure 4.

occur in a purely effusive fashion, where the magma slowly ascends in a dike and partly degasses before reaching the Earth's surface (Connor and Conway 2000; Németh et al. 2017). Monogenetic eruptions can last from weeks to years, and emitted magma volumes can vary by several orders of magnitude (0.001 to 10 km³), covering from tens to hundreds of km² of land (Németh and Kereszturi 2015). Once the eruption ceases, the landscape will have changed dramatically. The eruptions of Paricutin and Jorullo showed that small monogenetic volcanoes can have severe and long-lasting effects, and even devastate entire villages, forcing their inhabitants to migrate and relocate elsewhere (Nolan 1979).

The abundance of monogenetic structures in Michoacan is of interest with regard to the past and future impacts of these eruptions on population and infrastructure. Although the hazards associated with these eruptions have not yet been sufficiently assessed, recent studies have shown that earlier eruptions might have impacted prehistoric

populations in Michoacan (Chevrel et al. 2016a, 2016b; Guilbaud et al. 2012; Larrea et al. 2017, 2019a, 2019b; Ramírez-Uribe et al. 2019, 2021; Reyes-Guzmán et al. 2018, 2021).

In the present study, we focus on a Late Holocene cluster of four monogenetic volcanoes that formed the Malpaís de Zacapu at the western margin of the Zacapu lacustrine basin, which is situated in the heart of the native Purepecha province (Figure 2). Recent studies (Mahgoub et al. 2018; Reyes-Guzmán et al. 2018, 2021) have elucidated the age and dynamics of the eruptions, as well as the rheological characteristics of the different lava flows of the Malpaís de Zacapu and their emplacement durations. Here we present a summary of their findings and relate them to the archaeological record to better constrain the periods of occupancy and lifestyle adaptations of the people who lived on the lava surfaces and their surroundings (Arnauld and Faugère-Kalfon 1998; Arnauld et al. 1993; Dorison 2019; Faugère 2006; Michelet 1993; Michelet et al.

1989; Pereira et al. 2021). A better understanding of the relationship between the history of human occupation and the Malpaís de Zacapu eruptions might also be of help in mitigating the impact of future eruptions in this region.

Geological context

The TMVB is an active volcanic arc related to the subduction of the Cocos and Rivera plates underneath the North American Plate along the Middle American Trench (Demant 1978; Gómez-Tuena et al. 2005). It crosses the country from west to east and traverses the Mexican Altiplano, a highland characterized by active normal faulting (Johnson and Harrison 1990) and horst-and-graben structures that resulted in the formation of basins often occupied by broad shallow lakes, such as the Patzcuaro, Cuitzeo, and Chapala lakes (Figure 1). The basins of Mexico, Upper Lerma, Serdán-Oriental, and Zacapu were also formerly occupied by large lakes, but these were, to the largest extent, artificially drained in historic times (Figure 1; e.g., Noriega and Noriega 1923).

The highest concentration of monogenetic volcanoes in the TMVB occurs in the Michoacán-Guanajuato volcanic field (MGVF; Figure 2; Hasenaka and Carmichael 1985a), which is the largest monogenetic volcanic field in the world related to a subduction tectonic setting (Valentine and Connor 2015). The MGVF covers an area of ~40,000 km², hosting >1,400 volcanic structures that are younger than 5 Ma, and includes medium-sized shields, domes, scoria cones, viscous lava flows, phreatomagmatic craters, and two inactive stratovolcanoes (Guilbaud et al. 2011, 2012, 2019; Hasenaka 1994; Hasenaka and Carmichael 1985a, 1985b; Ownby et al. 2007; Siebe et al. 2014). The exact causes behind the high density of monogenetic volcanoes in the MGVF, where the TMVB is also widest, are still poorly understood, but it has been proposed that the peculiar geometric configuration of the subduction zone controls the location and size of magma generation areas and the magnitude of crustal extension (Johnson et al. 2009; Pardo and Suárez 1995). Accordingly, the large number of monogenetic volcanoes in the MGVF is the result of partial hydrous melting of the mantle wedge, in conjunction with a flat position of the subducted plate at a depth of 90-120 km along this segment of the volcanic arc (Carmichael 2002; Guilbaud et al. 2019; Kim et al. 2012).

The Zacapu lacustrine basin

The Zacapu lacustrine basin (ZLB), located in the north-central part of the MGVF (Figure 2), is an active tectonic graben related to the Cuitzeo normal fault system (Johnson and Harrison 1990). It comprises a total catchment area of ~1480 km² (Figure 3), but only ~260 km² of these (the lowest parts at ~1980 m asl) were occupied by a shallow lake (~14 m maximum depth; Kshirsagar et al. 2015). Paleoclimatic investigations (Lozano-García and Xelhuantzin-López 1997; Metcalfe 1995; Pétrequin 1994) have revealed that conditions around the ZLB became warmer and wetter

during the Late Pleistocene and Holocene, causing significant variations in the lake level. This lake was artificially drained in the early twentieth century to gain land for agricultural purposes (Noriega and Noriega 1923).

The ZLB has experienced intense tectonic and volcanic activity since at least 3 Ma ago (Demant 1992), which has repeatedly modified the basin, forcing the lake's shore to shift. The geological units around the ZLB are entirely volcanic and basaltic andesite, trachyandesite to dacite in composition (Figure 3). The oldest unit is located in the northeastern part of the ZLB and corresponds to La Leonera volcano, dated at ~4.6 Ma by the 40Ar/39Ar method, while the youngest feature in this part is the Tendeparacua lava flow, dated at ~5000 B.c. by the radiocarbon method (Kshirsagar et al. 2015, 2016). To the southeast of the basin, ~20 volcanic structures have been mapped (Figure 3) and dated, yielding Early Pleistocene to Holocene (~6000 B.c.; La Mina scoria cone) ages (Kshirsagar et al. 2015). In the southern part of the ZLB, 36 volcanic structures younger than ~1.5 Ma were identified over an area of \sim 500 km², with an erupted volume of ~25 km³ (Ramírez-Uribe et al. 2019). In this part, the youngest volcano, dated at ~7000 B.C., is the Mazcuta scoria cone and associated lava flows. Its distal lavas reach into the lacustrine plain, where they host the Cortijo Viejo archaeological site (Figure 3; Ramírez-Uribe et al. 2019).

Finally, the western margin of the ZLB encompasses 47 volcanic structures, which represent a volume of $\sim 50 \text{ km}^3$ of lava and cover an area of $\sim 400 \text{ km}^2$ (Figure 4; Reyes-Guzmán et al. 2018). In this area, the oldest volcanic rocks are encountered at Mesa El Pinal (~ 2 Ma), while the youngest structures are the four volcanoes that comprise the Malpaís de Zacapu (Reyes-Guzmán et al. 2018).

El Malpaís de Zacapu eruptive sequence

The name Malpaís de Zacapu (malpaís means "badland" in Spanish, while tzacapu means "stony place" in Purepecha) refers to the lava flow surfaces made of rock fragments mostly devoid of soil, which are unsuitable for agriculture. One particularity of the Malpaís de Zacapu is that its volcanic structures are geologically very young (Mahgoub et al. 2018; Reyes-Guzmán et al. 2018) and these badlands were inhabited by pre-Hispanic populations during the Milpillas phase (A.D. 1200-1450; Arnauld and Faugère-Kalfon 1998; Dorison 2019; Faugère 2006; Michelet 1993; Michelet et al. 1989; Migeon 2016; Pereira et al. 2021; Forest 2023). The Malpaís de Zacapu is defined as a spatiotemporal monogenetic cluster because it is formed by four monogenetic volcanoes that erupted in a restrained area (<40 km²; Figure 4) and over a relatively short period of time (less than 2,500 years; Reyes-Guzmán et al. 2018). Recent age estimations by the radiocarbon method (Reyes-Guzmán et al. 2018), in conjunction with the paleomagnetic dating method (Mahgoub et al. 2018), revealed that the eruptive activity of this cluster began ~1450 B.C. and ended ~A.D. 900. The four distinct volcanoes and their lava flows were mapped in detail using a high-resolution LiDAR image of the region

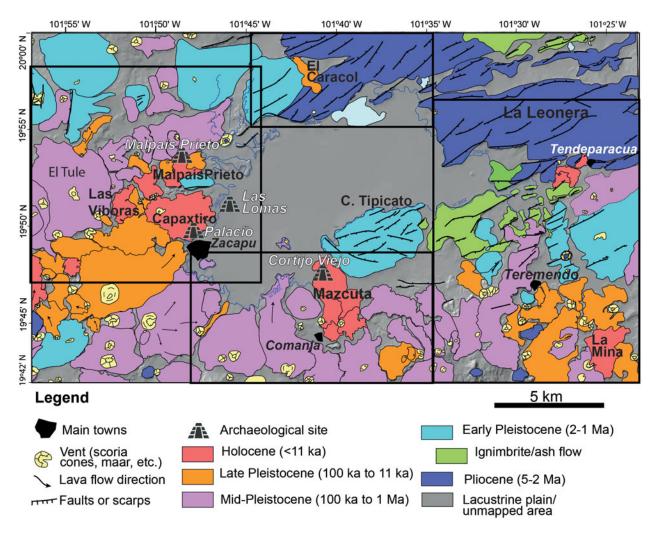


Figure 3. Geological map of the Zacapu lacustrine basin (color-coded according to ages), modified after Guilbaud et al. 2021. Black quadrangles delimit the areas previously studied in detail: Western quadrangle (shown in Figure 4) originally mapped by Reyes-Guzmán et al. (2018); southern quadrangle by Ramírez-Uribe et al. (2019); eastern quadrangle by Kshirsagar et al. (2015); and northern quadrangle by Kshirsagar et al. (2016). See original references for radiometric ages. Main archaeological sites are indicated. Background is the hill-shaded digital elevation model by INEGI (https://www.inegi.org.mx/temas/territorioinsular/).

(Figure 5) acquired for the MESOMOBILE archeological project directed by Grégory Pereira and Véronique Darras (CNRS/Université Paris 1, PanthéonSorbonne, Paris, France), and their rheological properties (such as viscosity, eruption temperature, mineral assemblage, morphology, and eruption dynamics and duration) were determined by Reyes-Guzmán and colleagues (2021).

The first eruption occurred during 1490–1380 B.C. (i.e., $3,200\pm30$ yr B.P.; Reyes-Guzmán et al. 2018) and formed Las Vigas scoria cone and the associated Infiernillo lava flow field. This eruption started in a Strombolian fashion (explosive emission of a gas-rich, ash- and scoria-laden eruptive column), which led to the rapid formation of the Las Vigas scoria cone. Upon arrival to the surface of more degassed magma, the activity turned effusive and formed two lava flows, together called Infiernillo ("little hell" in Spanish). Jointly, both flows occupy an area of $\sim 5.1 \, \mathrm{km^2}$, with $\sim 0.3 \, \mathrm{km^3}$ of basaltic andesite (Figure 6a; Reyes-Guzmán et al. 2021).

The second eruption was dated at 1340–940 B.C. (Mahgoub et al. 2018) and formed the ~100 m thick Malpaís Las Víboras block-type lava flow field that covers an area of ~5.9 km², with ~0.5 km³ of andesites (Reyes-Guzmán et al. 2021). Although it lacks a prominent vent structure, its source can be distinguished from surface morphological features, and the flow field can be divided into two distinct units (Figure 6b; Reyes-Guzmán et al. 2021). This eruption was entirely effusive, since related explosive products, such as ash and scoria fallout layers were not found. Eruptive dynamics established from rock analyses, morphological features, and physical models suggest that the magma degassed sufficiently before reaching the surface (preventing explosive eruption), owing to a slow ascent through a porous substrate (Reyes-Guzmán et al. 2021).

The third eruption formed the Capaxtiro volcano. This structure was dated at 200–80 B.C. (Mahgoub et al. 2018) and erupted \sim 28 partly overlapping lava flow units (\sim 150 m thick), which together cover an area of \sim 21 km²

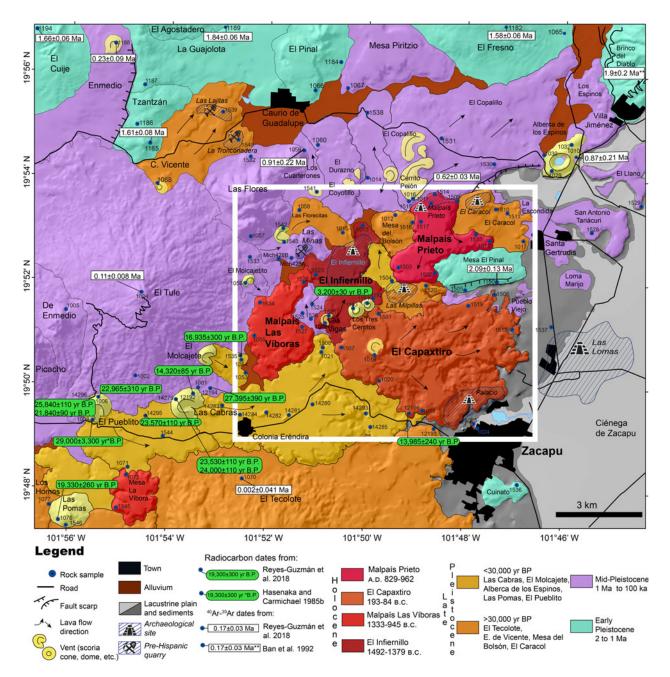


Figure 4. Geological map of the western Zacapu lacustrine basin, modified after Reyes-Guzmán et al. (2018). The white quadrangle indicates the area covered by the Malpaís de Zacapu lava flows (Figures 5 and 7). Holocene dates from Mahgoub et al. (2018). Background is the hill-shaded digital elevation model by INEGI (https://www.inegi.org.mx/temas/territorioinsular/).

(Figure 6c). A topographic high, displaying a morphology intermediate between that of a spatter cone and a dome, suggests that the eruption might have had a brief initial explosive phase, although ash-fallout deposits are entirely absent around Capaxtiro (Reyes-Guzmán et al. 2021). In contrast to the two previous eruptions, Capaxtiro emitted a much larger lava volume, estimated at ~3 km³, and its lava flows flowed mostly toward the lacustrine basin, which promoted the formation of an intricate pattern of numerous intertwined lava flow units (Reyes-Guzmán et al. 2018, 2021).

The fourth eruption, and the most recent in the area, was dated at ~A.D. 900 (Mahgoub et al. 2018) and formed the Malpaís Prieto (Figure 6d). This effusive eruption emitted one single lava flow of 0.5 km³ that covers 5.7 km² (Reyes-Guzmán et al. 2018, 2021) This eruption, like Malpaís Las Víboras, was purely effusive, since associated pyroclastic deposits were not found (Reyes-Guzmán et al. 2021). According to Reyes-Guzmán et al. (2021), this thick lava flow was emitted from a source point near its north margin and flowed to the south, where it became divided into two distinct lobes: one continued flowing to the

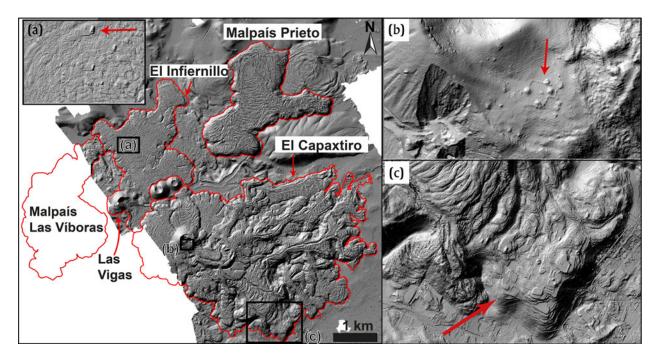


Figure 5. LiDAR image of the Malpaís de Zacapu lava flows. Red outline displays the area covered by each volcano. (a) Pre-Hispanic anthropogenic modification of El Infiernillo lava surface; (b) Capaxtiro crater archaeological site at the base of Capaxtiro vent; (c) El Palacio archaeological site on the lava surface of Capaxtiro's distal lava flow. Modified after Reyes-Guzmán et al. 2021.

south and the other flowed to the east, after becoming diverted by the Mesa El Pinal topographic high.

The oldest formations (Infiernillo and Malpaís Las Víboras) are covered by an incipient thin soil that is sufficient to sustain a mixed pine and oak forest. In stark contrast, the Malpaís Prieto (*prieto* means "dark" in Spanish) is almost devoid of any vegetation and exhibits a barren, moon-like landscape appearance (Figure 7a). However, the original lava surfaces of the Infiernillo (Figure 5a), and of some areas of Capaxtiro (Figures 5b and 5c) and Malpaís Prieto (Figure 7a and 7b), were rearranged into terraces and modified by pre-Hispanic dwellers during the Postclassic, forming today the archaeological sites of El Infiernillo, Palacio, and Malpaís Prieto, respectively (Figures 5 and 7).

The very young age of these eruptions implies that they were contemporaneous with human settlement in the region (Figure 8), which started at least ~4000 B.C. (Pétrequin 1994). Although the eruptions were not documented by witnesses, we can assume (from descriptions of historical monogenetic eruptions such as Jorullo and Paricutin) that these eruptions were probably also preceded by months of significant earthquake activity and subterranean noises. These premonitory phenomena must have caused fear among the people inhabiting surrounding areas and warned them well before the impending eruptive activity. When the ascending magma finally reached the surface along faults, cracks opened in the ground and initial ash and scoria fallout from the eruptive column covered nearby areas (in the case of Las Vigas; Reyes-Guzmán et al. 2021), followed by lava flows that slowly flooded ravines and adjacent lowlands, significantly modifying the

landscape (Figure 9). In the case of Malpaís Las Víboras, Capaxtiro, and Malpaís Prieto, ash-fallout did not occur, but lava emanated from fissures in the ground, emplacing thick viscous flows that advanced at velocities ranging between ~3 m/day (Malpaís Las Víboras) and ~47 m/day (El Infiernillo), depending largely upon their composition, temperature, and viscosity (for detailed calculations, see Reyes-Guzmán et al. 2021). The lava flows from El Infiernillo were not only the fastest, but also the hottest, with eruptive temperatures of ~1090°C. For Malpaís Las Víboras and Malpaís Prieto, eruptive temperatures ranged between 950°C and <1080°C, and for Capaxtiro between 1000°C and 1080°C (Reyes-Guzmán et al. 2021). Although this type of eruption can hardly be termed catastrophic, they nevertheless strongly impacted the lifestyle and activities of nearby dwellers. Magma ascent to the surface is usually closely associated with recurrent seismic activity that can last from weeks to months, and the subsequent eruption can take up to several years, causing forest fires and burying dwellings and farmlands (e.g., Paricutin and Jorullo eruptions). At the end of such eruptions, the landscape will have changed significantly, with noticeable alterations to the ecosystem, frequently causing migrations of wildlife and people (Chevrel et al. 2016a; Gadow 1930; Nolan 1979; Wilcox 1954). In the case of the eruptions that formed the Malpaís de Zacapu, the Infiernillo lava flows may have taken around seven months, while Malpaís Las Víboras and Malpaís Prieto may have formed in about three years, and Capaxtiro probably up to around 30 years to be emplaced (Reyes-Guzmán et al. 2021). This means that during the last \sim 3,200 years, the western margin of the ZLB was recurrently subjected to short periods of volcanic activity

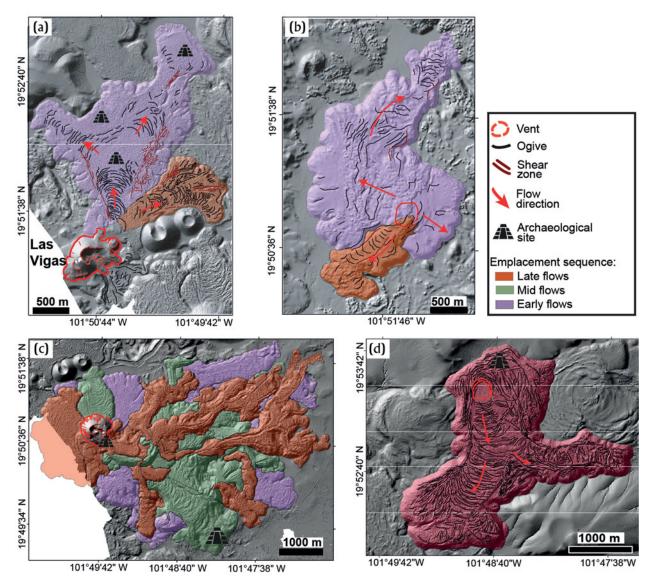


Figure 6. Hill-shaded digital elevation model (DEM), showing main morphological features and the emplacement sequence of the lava flow fields from: (a) Infiernillo; (b) Malpaís Las Víboras; (c) Capaxtiro; and (d) Malpaís Prieto. Modified after Reyes-Guzmán et al. 2021; see original figures for details.

with recurrence intervals of ~400 years between the Infiernillo and Malpaís Las Víboras eruptions, ~800 years between the Malpaís Las Víboras and Capaxtiro eruptions, and ~1000 years between the Capaxtiro and Malpaís Prieto eruptions. During the past ~1100 years, volcanic activity has not taken place in this area; however, from the above it should not be surprising if another monogenetic eruption were to occur in the future.

Discussion

Volcanic impact on human occupation of the western Zacapu basin

As described above, the Malpaís de Zacapu eruptions in the western ZLB occurred in an almost purely effusive fashion (Reyes-Guzmán et al. 2021) between \sim 1450 B.C. (\sim 3,200 yr

B.P.; Reyes-Guzmán et al. 2018) and A.D. 900 (Mahgoub et al. 2018). These relatively young ages imply that they were almost certainly witnessed by human populations (Figure 8). According to Faugère (2006), the first human occupation archaeologically recorded near the Zacapu basin dates back to 5000-2000 B.C., near the Lerma river valley to the north. Around 2000 B.C., shortly before the Las Vigas (Infiernillo) eruption, the Zacapu basin also became sparsely populated (Figure 8). Sediment cores extracted at the lake swamps and pollen analyses have recorded anthropogenic artifacts, as well as indications of forest reduction related to agricultural activities (Pétrequin 1994). Although the archaeological record becomes better documented since 100 B.C., it is possible that earlier occupations were present in the region, but have not yet been found because of subsequent covering by sediments (e.g.,




Figure 7. (a) Archaeological excavation on Malpaís Prieto lava flow surface (red arrow); (b) archaeological excavation of an ancient house on Malpaís Prieto lava flow surface. Photographs by Siebe.

Arnauld and Faugère-Kalfon 1998; Arnauld et al. 1993; Michelet 1993; Michelet et al. 1989) and products from the volcanic activity (Reyes-Guzmán et al. 2021). Furthermore, it could be possible that the volcanic activity during Early and Late Preclassic periods discouraged ancient farmers from establishing villages in the western ZLB. Although the Las Vigas eruption was short-lived, its impact on the environment was amplified by the ash-fall that altered the surroundings lands, in addition to the changes produced by the formation of the Infiernillo lava flow. Such a scenario was observed in the case of Paricutin volcano, where the accumulation of ash and lava impacted local flora and fauna, limiting drastically the agricultural possibilities (Rees 1979). Additionally, the subsequent eruptions of Malpaís Las Víboras and Capaxtiro impacted again the region by covering large areas (~25 km²) with lavas that modified the landscape of the western shore of the Zacapu marsh. Pétrequin (1994) has also suggested a direct relationship between the Capaxtiro eruption and the formation of the Las Lomas area (located at the shore of the Zacapu lake; Figures 3 and 4). If this hypothesis is correct, the formation of Las Lomas would be more recent than previously assumed, and therefore would shortly precede the beginning of an important human occupation developed in the

ZLB since 100 B.c. (Arnauld and Faugère-Kalfon 1998; Arnauld et al. 1993; Michelet 1993; Michelet et al. 1989), but more research is required to validate this.

According to Carot et al. (1998), a ceremonial center found in the lacustrine swamps (Las Lomas area) corresponds to the Loma Alta phase (100 B.C.-A.D. 550), and shows some evidence for a cult related to fire and volcanoes, as suggested by the orientation of some ceremonial buildings, and the presence of an early image of the fire god (Carot and Ponce López 1997). This could indicate that the inhabitants of the Loma Alta phase witnessed the eruption of Capaxtiro and attributed a ceremonial center to it. Also, at the base of the Capaxtiro cone (Figure 5b), a ceremonial site correlating with the Lupe phase (A.D. 600–850) consists of a plaza surrounded by four pyramid mounds, with a possible central altar indicating a sacred character, as at Loma Alta (Michelet et al. 1995).

During the Lupe phase, the southern lacustrine basin was still inhabited by local people, but the occupation expanded to the entire region. An important cluster of monumental and residential sites developed at the northwest edge of the western ZLB (on the surface of Las Flores, Las Minas, Las Florecitas-El Malpaisillo, and Mesa del Bolsón volcanos; see Figure 4; Dorison 2019; Pereira et al. 2023). This area shows an important economic development based on the intensive exploitation of the volcanic environment for agriculture (Dorison 2019; Dorison and Siebe 2023), and mineral resources (Quezada and Darras 2023). The abrupt abandonment of this area by the end of La Joya phase (A.D. 850-900) coincides interestingly with the Malpaís Prieto eruption. Although this was a purely effusive eruption, it directly impacted seven sites with late Epiclassic occupation (Arnauld and Faugère-Kalfon 1998; Pereira 2021), and was certainly terrifying enough to cause the abandonment of sites located at the northern edge of the Malpaís area.

The Palacio phase (A.D. 900–1200) was marked by a drastic population reduction of the northern edge of the Malpaís de Zacapu, as well as of the Las Lomas area (Arnauld et al. 1993), probably related to the Malpaís Prieto eruption (Figure 8). The occupation moved to the north (Lerma valley) and to the southwest of the ZLB. Settlements at the shores of the lake decreased, while a large portion of the population concentrated at the Palacio site, located on the distal margin of El Capaxtiro's widest lava flow unit (Figure 5c).

The Milpillas phase (A.D. 1200–1450) was characterized by a dense population (~20,000 inhabitants; see Forest 2023) living in urban areas erected on the surfaces of the Infiernillo, Capaxtiro, and Malpaís Prieto lava flows. After two to six generations (A.D. ~1400/1430), this large population probably migrated to the Patzcuaro lake basin in a sudden and organized fashion for reasons that remain poorly understood.

The better-known part of the archaeological record in the Zacapu lacustrine basin starts almost immediately after the eruption of Capaxtiro (200–80 B.C.) and continues until an abandonment of the basin area occurred at the end of the Lupe phase, when Malpaís Prieto erupted (\sim A.D. 900). Additionally, the reoccupation of the region (\sim 300

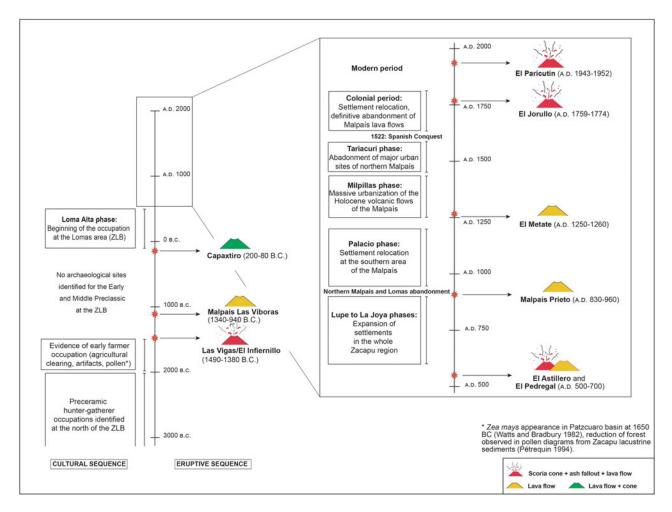


Figure 8. Timeline (in calendar years) of eruptions in the western ZLB; other eruptions in the MGVF are shown for comparison. Main archaeological phases for the Zacapu basin are also indicated (quadrangles at the left). Dates for the Malpaís de Zacapu are from Reyes-Guzmán et al. (2018) and Mahgoub et al. (2018); for El Astillero and El Pedregal from Larrea et al. (2019b); and for El Metate from Chevrel et al. (2016a).

years later) roughly coincides with the timing of two contemporary events. The first event is the eruption of the El Metate shield volcano at ~A.D. 1250 (Figures 2 and 8), which could have caused the migration of people towards other areas of the MGVF, including the ZLB (Chevrel et al. 2016a, 2016b), and the second is a period of abandonment of the southern Lerma basin. It has been proposed that a large part of the population that occupied the Malpaís de Zacapu came from that area (Arnauld and Faugère-Kalfon 1998). Furthermore, the Relación de Michoacán (Alcalá 2000 [1541]), an ethnohistoric document compiled in the sixteenth century by the Franciscan friar Jerónimo de Alcalá, mentions that new people, the Uacusecha, who spoke a similar language but had different behavior and customs from those already dwelling in the ZLB, settled on the Malpaís. They were guided by their main deity, Curicaveri (god of fire), to the Malpaís, where they rose by taking advantage of their rock-building and hunting skills. Recent studies revealed that they were well-adapted to dwell on the rocky substrate of the lava surfaces devoid of soil and vegetation (Forest 2014; Forest et al. 2019; Pereira et al. 2021)

and became proficient in lithic tool-manufacturing techniques (Darras et al. 2017). They built urban conglomerates, with walled edifices and terraces, by modifying the original morphological features (e.g., pressure ridges, levées; see Figure 5) of the lava flows and by optimizing the hard, rocky substrate to their needs by covering it with softer clayey soil aggregates (Forest 2014; Reyes-Guzmán et al. 2018). This means that recent volcanic activity in the western Zacapu basin provided natural benefits, including on-site construction materials and a topographically elevated position, with a view over the basin from which approaching enemies could be easily spotted. Its position between the forests in the hinterland and the lake's shore allowed them to exploit resources from both biomes, including timber, fish, and aquatic fowl (see Dorison 2019; Manin et al. 2015). Previous geological studies (Mahgoub et al. 2018; Reyes-Guzmán et al. 2018, 2021) provided information with regard to the ages, morphologies, dynamics, and durations of the Malpaís de Zacapu eruptions, allowing us to better constrain the impact of these eruptions on pre-Hispanic human settlements around the ZLB. Although these

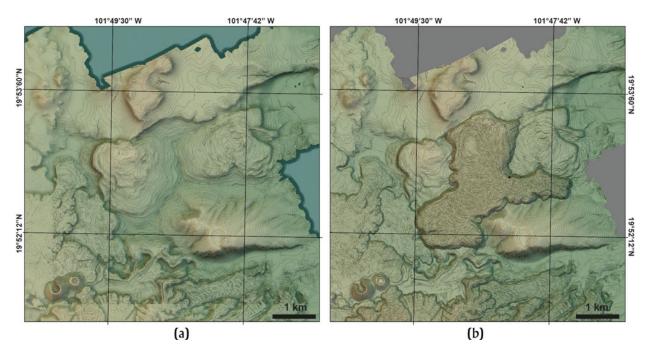


Figure 9. Topographic reconstruction of the terrain before (a), and after (b) the A.D. ~900 Malpaís Prieto lava flow eruption. Modified after Dorison 2019.

eruptions were mostly effusive (Reyes-Guzmán et al. 2021), the rumbling noises and seismic tremors that preceded them would have inspired sufficient fear to disrupt daily activities. Furthermore, the relatively long duration of lava flow emplacement (up to several years) probably forced the displacement of people away from the immediate surroundings of the eruption sites. However, the relatively gentle effusive style may also have inspired enough confidence to return to the areas affected by the eruptions, once these had ceased and the flows had cooled, and even to eventually recolonize the zones now occupied by newly formed lava flows.

The impact of monogenetic eruptions on pre-Hispanic populations and human adaptation

It is known that the MGVF has been active for the last 5 Ma (Guilbaud et al. 2011, 2012; Hasenaka and Carmichael 1985a, 1985b), but only became occupied by humans in the Late Pleistocene (Pétrequin 1994). The timing of the initial colonization of Mexico remains a highly debated topic (Ardelean et al. 2020), but might have occurred during the Last Glacial Maximum (26,500-19,000 years ago). The oldest human remains found so far in north-central Michoacan date back to 5200 B.C. at Cueva de los Portales (Faugère 2006), and, more recently, remains dated at ~12,000 B.c. were reported from Cueva de los Hacheros (Punzo-Díaz and Martínez-Vázquez 2018, 2021) at the southern limit of the MGVF (Figure 2). Recent radiometric dating efforts in the MGVF (e.g., Chevrel et al. 2016a; Guilbaud et al. 2012, 2021; Kshirsagar et al. 2015, 2016; Mahgoub et al. 2017; Osorio-Ocampo et al. 2018; Pola et al. 2014; Ramírez-Uribe et al. 2019; Reyes Guzmán et al. 2018) have revealed

numerous Late Pleistocene/Holocene monogenetic eruptions, and it seems safe to say that the average time interval between them is <400 years. Many of these must have affected ancient population groups since the first arrival of early man in this part of the American continent, although evidence for the direct impact of eruptions on early pre-Hispanic dwellers remains sparse. Besides the case of the A.D. 900 Malpaís Prieto eruption that triggered a temporary abandonment of the Malpaís de Zacapu area, the only other known case is that of the El Astillero and El Pedregal monogenetic volcanoes (Figure 8) south of Tancítaro, whose eruption was dated at A.D. 500-700 (Larrea et al. 2019b), and where abundant pottery sherds and obsidian artifacts were discovered directly underlying the ash-fallout deposits. Unfortunately, this area has so far not been investigated by archaeologists, but this eruption probably caused the mobilization of people toward surrounding areas within the MGVF.

On the other hand, evidence for the cultural adaptation of humans to dwell on newly created volcanic landscapes, in particular on apparently inhospitable young lava flows, is far more abundant (Table 1), although still enigmatic. One case is the previously described Malpaís de Zacapu, where the Uacusecha used the rocks from the lava flows to build their cities after smoothing parts of their rough surfaces. A less studied case in the ZLB is the Late Postclassic (A.D. 1200–1521) archaeological site of Cortijo Viejo (Migeon 2016), located at the southern margin of the ZLB (Figure 2) on the most distal lava flow from the Mazcuta scoria cone (Ramírez-Uribe et al. 2019). Another well-documented example from the MGVF is the archaeological site of Angamuco (Figure 2), located on the young lava surface of the Rancho Seco scoria cone (Ramírez

Table 1. Compilation of known Late Pleistocene to Holocene volcanoes with archaeological sites in the Michoacan-Guanajuato volcanic field

•			ŭ		•			
Volcano	Location	Age	Chemical composition (SiO ₂)	Area (km²)	Total volume (km³)	Emplacement time (years)	Archaeological site	Reference
Paricutin	~20 km NNW of Uruapan	A.D. 1943	53–60	~25.00	~1.700 DRE	9.0	Towns buried under lava and ash	Larrea et al. 2017
Jorullo	~40 km SW of Tacámbaro	A.D. 1759	52–55	~11.00	~1.000	15.0	Hacienda and hamlet buried under lava	Rowland et al. 2009; Guilbaud et al. 2011
El Metate	~14 km NNE of Uruapan	A.D. 1250	56–62	103.00	~11.000	30.0	Lithic tool quarries on lava	Chevrel et al. 2016a, 2016b
Malpaís Prieto	∼3 km W of Zacapu	A.D. 900	61–63	5.70	0.500	2.5	Malpaís Prieto urban settlement on lava	Reyes-Guzmán et al. 2018, 2021
El Astillero and El Pedregal	~32 km SW of Uruapan	A.D. 500-700	52–60	14.70	~0.500 DRE	~5.0	Pottery and tool vestiges under ash	Larrea et al. 2019b
Capaxtiro	∼3 km W of Zacapu	140 B.C.	61–64	~21.00	~3.000	27.0	El Palacio urban settlement on lava	Reyes-Guzmán et al. 2018, 2021
Malpaís Las Víboras	~5 km NW of Zacapu	1135 в.с.	61–62	5.90	~0.600	4.7	Unspecified remains on lava	Reyes-Guzmán et al. 2018, 2021
El Infiernillo	~5 km NW of Zacapu	1470 в.с.	56–58	5.80	~0.130	6.5	El Infiernillo urban settlement on lava	Reyes-Guzmán et al. 2018, 2021
Mazcuta	~ 18 km ESE of Zacapu	6883 в.с.	53–59	~29.00	~0.6	unknown	Cortijo Viejo settlement on lava	Ramírez-Uribe et al. 2019
La Taza	∼I6 km W of Patzcuaro	8555 B.C.	unknown	~5.00	0.200	unknown	Urichu settlement on lava	Ramírez-Uribe et al. 2019; Osorio-Ocampo et al. 2018
Rancho Seco	~20 km NNE of Patzcuaro	29,823 в.с.	58–61	21.30	~0.700	~2.0	Angamuco settlement on lava	Ramírez-Uribe et al. 2019, 2021
Cerro Colorado	~6 km SW of Patzcuaro	<30,000 в.с.	unknown	0.25	~0.005	unknown	Itziparátzico settlement on lava	Maldonado 2005; Ramírez-Uribe et al. 2019, 2021

Note: The total volume includes tephra and lava, considering the vol. % of vesicles, except for those marked DRE (dense rock equivalent).

et al. 2019, 2021) in the eastern part of the Patzcuaro basin. Angamuco was inhabited during the Postclassic period (A.D. 900-1521) by a large population that modified the lava flow surface to build residences, ceremonial buildings and pyramids (similar to those observed at Tzintzuntzan, the capital of the Tarascan empire), agricultural terraces, ball-courts, channels, and a vast network of roads (Fisher et al. 2017). An additional case from the Patzcuaro basin area is the site of Urichu at the western shore of the lake on the lava flow surface from the Holocene La Taza scoria cone (Pollard and Cahue 1999). The Itziparátzico site (Maldonado 2005), near a former pond close to the present town of Santa Clara del Cobre, is also on a young lava flow from Cerro Colorado volcano and was a metallurgical center at the time of the Tarascan Empire (Maldonado 2005). Although not all of these sites erected on young lava flows are well-studied, it seems that their common denominator is their location near a lake and its aquatic resources (Figure 2). This strategic position, together with the abundance of readily available construction materials, seemed attractive for establishing population centers of urban proportions.

In this context it is important to notice that these cases are not restricted to the MGVF, but have also been reported from other regions in the TMVB (Figure 1). The most notable examples are Cantona and Teotenango. Cantona is a large archaeological site (~12 km²), located on the Holocene lava surface of the Tepeyahualco basaltic lava flow, associated with Los Humeros caldera in the present state of Puebla (Figure 1). Similar to the examples from the MGVF, it is near the shore of a lake in the intermontane Serdán-Oriental basin (Castillo Bernal 2013) and was inhabited from the Late Preclassic (200 B.C.) to the Late Classic (A.D. 900) periods (García-Cook and Merino 1998). Within the Serdán-Oriental basin, an additional site that remains to be explored, Cuauhyehualulco, is located on the lava flows of the Holocene El Brujo shield (Figure 1; García-Cook and Zamora-Rivera 2010). Finally, the archaeological site of Teotenango is located to the east of Nevado de Toluca stratovolcano on the Holocene monogenetic Cerro Tetépetl lava flow (Bloomfield 1973) in the Upper Lerma lacustrine basin (Figure 1). It was built by the Matlazinca people (Piña Chan 1972) and occupied from the Late Classic (A.D. 650) to the Late Postclassic (A.D. 1574).

From the above, it becomes clear that volcanic activity has been an integral part of the natural environment since its occupation by early man in central Mexico. Although eruptions certainly disrupted periodically the lifestyles and activities of the ancient inhabitants, this environment also provided benefits (e.g., fertile soils, lithic resources), which, in conjunction with a lacustrine habitat, made it sufficiently attractive for permanent occupation. It is obvious that diverse Mesoamerican people were able to adapt to these circumstances and even dwell in urbansized settlements on the apparently inhospitable rugged young lava flows. When, where, and why did this occur for the first time? How did this practice spread along central Mexico? At the time of the Spanish conquest, these once densely inhabited terrains (malpaíses) were largely

abandoned—a social phenomenon that still begs a thorough and comprehensive explanation. Answers to these questions are not only of archaeological interest, but might also provide valuable practical lessons for present and future generations living along the still active TMVB.

Conclusions

The Malpaís de Zacapu is a Late Holocene monogenetic cluster formed by four separate eruptions, beginning ~1450 B.C., with repose periods ranging between ~400 and ~1000 years (Mahgoub et al. 2018; Reyes-Guzmán et al. 2018, 2021). Furthermore, the recent volcanological study carried out by Reyes-Guzmán and colleagues (2021), revealed that these monogenetic eruptions ranged from Strombolian (mildly explosive) to purely effusive in style. Seismic and acoustic premonitory phenomena, high initial temperatures (~1000°C) of lava flows, and their relatively long emplacement durations, ranging from months to years (~7 months for El Infiernillo, ~3 years for Malpaís Las Víboras and Malpaís Prieto, and a little less than 30 years for Capaxtiro) made the area unsafe and ultimately changed the local environment, impacting on the daily life of surrounding human populations. The MGVF has been volcanically active since 5 Ma (Guilbaud et al. 2011, 2012; Hasenaka and Carmichael 1985a, 1985b), but has only been permanently inhabited by humans in recent geologic time (since at least 5,000 years ago, but maybe already since the Last Glacial Maximum; Pétrequin 1994). This implies that humans had to coexist with volcanoes since their first arrival in the MGVF, a fact that required a process of continuous cultural adaptation. The latter underscores the importance of interdisciplinary studies (geological, archaeological, etc.) when trying to better understand resilience strategies developed by ancient people. Such knowledge might be of help in being prepared for future eruptions in this region.

Acknowledgments. LIDAR data were collected in 2015 by the National Center for Airborn Laser Mapping (NCALM, University of Houston) employing a Teledyne Optech Titan MW multispectral lidar mounted on a Piper Chieftain (PA-31-350) aircraft covering an area of 91.3 km². The operation was coordinated by J.C. Fernández-Díaz (NCALM, University of Houston). We kindly thank archaeologists O. Quezada and V. Darras for advice in regard to archaeological questions. We thank A. Dorison for producing amazing images that helped reconstruct the topography before the Malpaís Prieto eruption.

Funding. This work was financed by projects DGAPA-PAPIIT IN103618 and IN104221 granted to C. Siebe. N. Reyes-Guzmán was financed by a CONACYT graduate fellowship (2017-2019), while O.M. Chevrel was financed by a DGAPA-UNAM postdoctoral fellowship. G. Pereira's archaeological investigations were financed by the Uacusecha archaeological Project (Ministère de l'Europe et des Affaires Etrangères of France and CNRS) and the ANR Mesomobile project.

References

Alcalá, Jerónimo de

2000 [1541] Relación de Michoacán, o, Relación de las cerimonias y rictos y población y gobernación de los indios de la provincia de Mechuacán. Edited by Moisés Franco Mendoza. El Colegio de Michoacán, Zamora.

Ardelean, Ciprian, Lorena Becerra-Valdivia, Mikkel Winther Pedersen, Jean-Luc Schwenninger, Charles Oviatt, Juan Macías-Quintero, Joaquin Arroyo-Cabrales, Martin Sikora, Yam Zul Ocampo-Díaz, Igor Rubio-Cisneros, Jennifer Watling, Vanda de Medeiros, Paulo De Oliveira, Luis Barba-Pingarón, Agustín Ortiz-Butrón, Jorge Blancas-Vázquez, Irán Rivera-González, Corina Solís-Rosales, María Rodríguez-Ceja, Devlin A. Gandy, Zamara Navarro-Gutierrez, Jesús J. De La Rosa-Díaz, Vladimir Huerta-Arellano, Marco B. Marroquín-Fernández, L. Martin Martínez-Riojas, Alejandro López-Jiménez, Thomas Higham, and Eske Willerslev

2020 Evidence of Human Occupation in Mexico around the Last Glacial Maximum. *Nature* 584(7819):87–92.

Arnauld, Marie-Charlotte, and Brigitte Faugère-Kalfon

1998 Evolución de la ocupación humana en el centro-norte de Michoacán (Proyecto Michoacán, CEMCA) y la emergencia del estado Tarasco. In *Génesis, culturas y espacios en Michoacán*, coordinated by Véronique Darras, pp. 13–34. Centro de Estudios Mexicanos y Centroamericanos, Mexico City.

Arnauld, Marie-Charlotte, Patricia Carot, and Marie-France Fauvet-Berthelot

1993 Arqueología de las Lomas en la cuenca lacustre de Zacapu, Michoacán, México. Cuadernos de Estudios Michoacanos 5. Centro de Estudios Mexicanos y Centroamericanos, Mexico City.

Ban, Masao, Hasenaka Toshiaki, Delgado-Granados, Hugo, Takaoka. Nobuo 1992 K – Ar Ages of Lavas from Shield Volcanoes in the Michoacan-Guanajuato Volcanic Field, Mexico. *Geofisica Internacional* 31:467–473. Bloomfield

1973 The Age and Significance of the Tenango Basalt, Central Mexico. *Bulletin of Volcanology* 37:586–595.

Carmichael, Ian

2002 The Andesite Aqueduct: Perspectives on the Evolution of the Intermediate Magmatism in West-Central (105°-99°W) Mexico. *Contributions to Mineralogy and Petrology* 143:641-663.

Carot, Patricia, and Rocío Ponce López

1997 À propos de la découverte d'un lot de sculptures sur le site de Loma Alta, Zacapu, Michoacán. TRACE 31:64-69.

Carot, Patricia, Marie-France Fauvet-Berthelot, Luis Barba, Karl Link, Agustín Ortíz, and Albert Hesse

1998 La arquitectura de Loma Alta, Zacapu, Michoacán. In El occidente de México: Arqueología, historia y medio ambiente. Perspectivas regionales. Actas del IV Coloquio Internacional de Occidentalistas, pp. 345–351, edited by Ricardo Ávila, Jean. P. Emphoux, Luis G. Gastélum, Susana Ramírez, Otto Schöndube, and Francisco Valdez. Universidad de Guadalajara/Instituto Francés de Investigación Científica para el Desarrollo en Cooperación, Guadalajara/Jalisco/Mexico City/Paris.

Castillo Bernal, Stephen

2013 La antigua ciudad de Cantona. ¿Ciudad-Estado con redes corporativas excluyentes? *Cuicuilco* 20(56):127–172.

Chevrel, Magdalena Oryaëlle, Claus Siebe, Marie-Noëlle Guilbaud, and

2016a The A.D. 1250 El Metate Shield Volcano (Michoacán): Mexico's Most Voluminous Holocene Eruption and Its Significance for Archaeology and Hazards. Holocene 26:471–488.

Chevrel, Magdalena Oryaëlle Guilbaud, Marie-Noëlle Guilbaud, and Claus Siebe

2016b The A.D. 1250 Effusive Eruption of El Metate Shield Volcano (Michoacán, Mexico): Magma Source, Crustal Storage, Eruptive Dynamics, and Lava Rheology. Bulletin of Volcanology 78(4):1–32.

Connor, Charles, and Michael Conway

2000 Basaltic Volcanic Fields. In Encyclopedia of Volcanoes, edited by Haraldur Sigurdsson, pp. 331–343. Academic Press, New York.

Darras, Véronique, Camilo Mireles, Claus Siebe, Osiris Quezada, Alejandra Castañeda, and Nanci Reyes-Guzmán

2017 The Other Stone: Dacite Quarries and Workshops in the Tarascan Prehispanic Territory, Michoacán, México. Journal of Archaeological Science: Reports 12:219–231.

Demant, Alain

1978 Características del eje neovolcánico transmexicano y sus problemas de interpretación. *Revista Mexicana de Ciencias Geológicas* 2:172-187. 1992 Marco geológico regional de la laguna de Zacapu, Michoacán, México. In El Proyecto Michoacán 1983-1987: Medio ambiente e introducción a los trabajos arqueológicos, edited by Dominque Michelet, pp. 53-72. Cuadernos de Estudios Michoacanos 4. Centro de Estudios Mexicanos y de Centroamericanos, Mexico City.

Dorison, Antoine

2019 Archéologie des systèmes agraires préhispaniques de la région de Zacapu, Michoacán, Mexique, VIIe-XVe siècle apr. J.-C. Archéologie et Préhistoire. Ph.D. dissertation, Université Paris 1 Panthéon-Sorbonne, Paris.

Dorison, Antoine, and Christina Siebe

2023 Evolution of Ancient Farming Systems and Demography in the Volcanic Highlands of Zacapu: A Model Drawn from Geoarchaeology and Archaeogeography. Ancient Mesoamerica. https://doi.org/10. 1017/S0956536122000013.

Faugère, Brigitte

2006 Cueva de los Portales: Un sitio arcaico del norte de Michoacán, México.
Colección Científica. Instituto Nacional de Antropología e Historia/
Centro de Estudios Mexicanos y Centroamericanos, Mexico City.
https://doi.org/10.4000/books.cemca.1079

Fisher, Christopher T, Anna S. Cohen, Juan Carlos Fernández-Diaz, and Stephen J Leisz

2017 The Application of Airborne Mapping LiDAR for the Documentation of Ancient Cities and Regions in Tropical Regions. *Quaternary International* 448:129–138. https://doi.org/10.1016/j.quaint.2016.08.050.

Forest, Marion

2014 Approches spatio-archéologiques de la structure sociale des sites urbains du Malpaís de Zacapu. Ph.D. dissertation, Histoire de l'Art et Archéologie, Université de Paris 1 Panthéon-Sorbonne, Paris.

2023 The Big Picture: Reassessing Population Estimates and Socio-Spatial Structure at the Zacapu Malpaís Urban Settlements Using Lidar. Ancient Mesoamerica. https://doi.org/10.1017/S0956536121000389

Forest, Marion, Laurent Costa, Andy Combey, Antoine Dorison, and Grégory Pereira

2019 Testing Web Mapping and Active Learning to Approach LiDAR Data. Advances in Archaeological Practice 8:25–39.

Gadow, Hans

1930 Jorullo: The History of the Volcano of Jorullo and the Reclamation of the Devastated District by Animals and Plants. Cambridge University Press, Cambridge.

García-Cook, Ángel, and Beatriz Leonor Merino

1998 Cantona: Urbe prehispánica en el Altiplano Central de México. *Latin American Antiquity* 9:191–216.

García-Cook, Ángel, and Mónica Zamora-Rivera

2010 Las canchas de Juego de Pelota de Cuauhyehualulco, Puebla, y la importancia de éste en la "Ruta comercial Golfo Sur al Altiplano Central". *Arqueología* 43:115–135.

Gómez-Tuena, Arturo, María Teresa Orozco-Esquivel, and Luca Ferrari 2005 Petrogénesis ígnea de la faja volcánica transmexicana. Boletín de la Sociedad Geológica Mexicana 57:227–283.

Guilbaud, Marie-Noëlle, Atzhiri Hernández-Jiménez, Claus Siebe, and Sergio Salinas

2021 Las Cabras volcano, Michoacán-Guanajuato volcanic field, Mexico: Topographic, Climatic, and Shallow Magmatic Controls on Scoria Cone Eruptions. Revista Mexicana de Ciencias Geológicas 38:101–121.

Guilbaud, Marie-Noëlle, Claus Siebe, Elisabeth Widom, Christine Rasoazanamparany, Sergio Salinas, and Renato Castro-Govea 2019 Petrographic, Geochemical, and Isotopic (Sr-Nd-Pb-Os) Study of Plio-Quaternary Volcanics and the Tertiary Basement in the Jorullo-Tacámbaro Area, Michoacán-Guanajuato Volcanic Field, México. Journal of Petrology 60(12):2317–2338.

Guilbaud, Marie-Noëlle, Claus Siebe, Paul Layer, and Sergio Salinas

2012 Reconstruction of the Volcanic History of the Tacámbaro-Puruaran Area (Michoacán, México) Reveals High Frequency of Holocene Monogenetic Eruptions. *Bulletin of Volcanology* 74:1187–1211.

Guilbaud, Marie-Noëlle, Claus Siebe, Paul Layer, Sergio Salinas, Renato Castro-Govea, Victor Hugo Garduño-Monroy, and Nicolas Le Corvec

2011 Geology, Geochronology, and Tectonic Setting of the Jorullo Volcano Region, Michoacán, México. Journal of Volcanology and Geothermal Research 201:97–112.

Hasenaka, Toshiaki

1994 Size, Distribution, and Magma Output Rate for Shield Volcanoes of the Michoacán-Guanajuato Volcanic Field, Central Mexico. Journal of Volcanology and Geothermal Research 63:13–31.

Hasenaka, Toshiaki, and Ian Carmichael

1985a A Compilation of Location, Size, and Geomorphological Parameters of Volcanoes of the Michoacan-Guanajuato Volcanic Field, Central Mexico. *Geofísica Internacional* 24:577–607.

1985b The Cinder Cones of Michoacán-Guanajuato, Central Mexico: Their Age, Volume and Distribution, and Magma Discharge Rate. Journal of Volcanology and Geothermal Research 25:105–124.

James, Mike R., Steve J. Lane, and Bruce F. Houghton

2012 Unsteady Explosive Activity: Strombolian Eruptions. In Modeling Volcanic Processes, edited by Sarah A. Fagents, Tracy K. P. Gregg, and Rosaly M. C. Lopes, pp. 107–128. Cambridge University Press, Cambridge.

Johnson, Christopher, and Christopher Harrison

1990 Neotectonics in Central Mexico. Physics of the Earth and Planetary Interiors 64(2-49):187-210.

Johnson, Emily, Paul Wallace, Hugo Granados, Vlad Manea, Adam Kent, Ilya Bindeman, and Colleen Donegan

2009 Subduction-Related Volatile Recycling and Magma Generation beneath Central Mexico: Insights from Melt Inclusions, Oxygen Isotopes and Geodynamic Models. *Journal of Petrology* 50(9):1729–1764.

Kim, YoungHee, Megan Miller, Frederick Pearce, and Robert Clayton 2012 Seismic Imaging of the Cocos Plate Subduction Zone System in

Central Mexico. Geochemistry Geophysics Geosystems 13(7):Q07001.

Kshirsagar, Pooja, Claus Siebe, Marie-Noëlle Guilbaud, and Sergio Salinas

2015 Late Pleistocene Alberca de Guadalupe Maar Volcano (Zacapu Basin, Michoacán): Stratigraphy, Tectonic Setting, and Paleohydrogeological Environment. Journal of Volcanology and Geothermal Research 304:214–236.

2016 Geological and Environmental Controls on the Change of Eruptive Style (Phreatomagmatic to Strombolian-Effusive) of Late Pleistocene El Caracol Tuff Cone and its Comparison with Adjacent Volcanoes around the Zacapu Basin (Michoacán, México). Journal of Volcanology and Geothermal Research 318:114–133.

Larrea, Patricia, Claus Siebe, Erick Juárez-Arriaga, Sergio Salinas, Héctor Ibarra. and Harald Böhnel

2019b The ~A.D. 500-700 (Late Classic) El Astillero and El Pedregal Volcanoes (Michoacán, Mexico): A New Monogenetic Cluster in the Making? *Bulletin of Volcanology* 81(10):1-59.

Larrea, Patricia, Elisabeth Widom, Claus Siebe, Sergio Salinas, and Dave Kuentz

2019a A Re-Interpretation of the Petrogenesis of Paricutin Volcano: Distinguishing Crustal Contamination from Mantle Heterogeneity. *Chemical Geology* 504:66–82.

Larrea, Patricia, Sergio Salinas, Elisabeth Widom, Claus Siebe, and Robbyn Abbitt

2017 Compositional and Volumetric Development of a Monogenetic Lava Flow Field: The Historical Case of Paricutin (Michoacán, Mexico). Journal of Volcanology and Geothermal Research 348:36–48.

Lozano-García, María del Socorro, and María Susana Xelhuantzi-López 1997 Some Problems in the Late Quaternary Pollen Records of Central Mexico: Basins of Mexico and Zacapu. *Quaternary* International 43/44:117–123.

Luhr, James, and Tom Simkin

1993 Paricutin: The Volcano Born in a Mexican Cornfield. Geoscience Press, Phoenix.

Mahgoub, Ahmed Nasser, Harald Böhnel, Claus Siebe, Sergio Salinas, and Marie-Noëlle Guilbaud

2017 Paleomagnetically Inferred Ages of a Cluster of Holocene Monogenetic Eruptions in the Tacámbaro-Puruarán Area (Michoacán, Mexico): Implications for Future Hazards. *Journal of Volcanology and Geothermal Research* 347:360–370.

Mahgoub, Ahmed Nasser, Nanci Reyes-Guzmán, Harald Böhnel, Claus Siebe, Grégory Pereira, and Antoine Dorison 2018 Paleomagnetic Constraints on the Ages of the Holocene Malpaís de Zacapu Lava Flow Eruptions, Michoacán (Mexico): Implications for Archaeology and Volcanic Hazards. *Holocene* 8:220–245.

Maldonado, Blanca E.

2005 Tarascan Copper Metallurgy at the Site of Itziparátzico, Michoacán, México. Foundation for the Advancement of Mesoamerican Studies, Inc. (FAMSI). Electronic document, http://www.famsi.org/reports/ 02063/02063Maldonado01.pdf, accessed February 16, 2023.

Manin, Aurélie, Christine Lefèvre, and Grégory Pereira

2015 El uso de los animales en una ciudad tarasca posclásica: Estudio arqueozoológico del sitio de Malpaís Prieto. *Arqueobios* 1(9):28–42.

Metcalfe, Sarah

1995 Holocene Environmental Change in the Zacapu Basin, Mexico: A Diatom-Based Record. *Holocene* 5:196–208.

Michelet, Dominique

1993 El centro-norte de Michoacán: Características generales de su estudio arqueológico regional. In El Proyecto Michoacán 1983-1987: Medio ambiente e introducción a los trabajos arqueológicos, pp. 9–52. Centro de Estudios Mexicanos y Mesoamericanos, Mexico City.

Michelet, Dominique, Gérald Migeon, and Grégory Pereira

1995 Informe de los trabajos de campo realizados en el Malpaís de Zacapu: Octubre-noviembre 1995. Proyecto Zacapu: Étapa III. Unpublished report submitted to the Instituto Nacional de Antropología e Historia/Centro de Estudios Mexicanos y Centroamericanos, Mexico City.

Michelet, Dominique, Marie-Charlotte Arnauld, and Marie-France Fauvet-Berthelot

1989 El Proyecto del CEMCA en Michoacán. Etapa I: Un balance. TRACE 16:70-87.

Migeon, Gérald

2016 Patrones de asentamiento del Malpaís de Zacapu (Michoacán, México) y de sus alrededores en el posclásico. Paris Monographs in American Archaeology 46:1–152.

Németh, Károly, Gabor Kereszturi

2015 Monogenetic Volcanism: Personal Views and Discussion. International Journal of Earth Sciences 104:2131–2146.

Németh, Károly, Gerardo Carrasco-Núñez, Jorge Aranda-Gómez, and Ian Smith (editors)

2017 Monogenetic Volcanism. Special Publication. Geological Society, London.

Nolan, Mary Lee

1979 Impact of Parícutin on Five Communities. In *Volcanic Activity* and *Human Ecology*, edited by Payson D. Sheets and Donald K. Grayson, pp. 293–338. Academic Press, New York.

Noriega, Eduardo, and Alfredo Noriega

1923 La desecación de la ciénega de Zacapu y las leyes agrarias: Caso especial, único en el país. Mexico City.

Osorio-Ocampo, Susana, José Luis Macías, Antonio Pola, Silvestre Cardona-Melchor, Giovanni Sosa-Ceballos, Victor Hugo Garduño-Monroy, Paul W. Layer, and Laura García-Sánchez

2018 The Eruptive History of the Pátzcuaro Lake Area in the Michoacán Guanajuato Field, Central Mexico: Field Mapping, C-14 and ⁴⁰Ar/³⁹Ar Geochronology. *Journal of Volcanology and Geothermal Research* 358:307–328.

Ownby, Steven, Hugo Delgado-Granados, Rebecca Lange, and Chris Hall 2007 Volcán Tancítaro, Michoacán, México: ⁴⁰Ar/³⁹Ar Constraints on its History of Sector Collapse. *Journal of Volcanology and Geothermal Research* 161(1–2):1–14.

Pardo, Mario, and Gerardo Suárez

1995 Shape of the Subducted Rivera and Cocos Plates in Southern Mexico: Seismic and Tectonic Implications. *Journal of Geophysical Research* 100(B7):12357–12373.

Pereira, Grégory, Antoine Dorison Osiris Quezada Ramirez Céline Gillot and Dominique Michelet

2023 Nueva perspectiva sobre el sistema de organización territorial epiclásico en la región de Zacapu, Michoacán. *Ancient Mesoamerica*. https://doi.org/10.1017/S0956536121000651

Pereira, Grégory, Marion Forest, Elsa Jadot, and Véronique Darras

2021 Ephemeral Cities? The Longevity of the Postclassic Tarascan Urban Sites of Zacapu Malpaís and its Consequences on the

Migration Process. In Mobility and Migration in Ancient Mesoamerican Cities, edited by Marie-Charlotte Arnauld, Christopher Beekman, and Grégory Pereira, pp. 208–231. University Press of Colorado, Denver.

Pétrequin, Pierre (editor)

1994 8.000 años de la cuenca de Zacapu. Cuadernos de Estudios Michoacanos
 6. Centro de Estudios Mexicanos y Centroamericanos, Mexico City.

Piña Chan, Román

1972 Teotenango: Primer informe de exploraciones arqueológicas, enero a septiembre de 1971. Dirección de Turismo, Toluca.

Pola, Antonio, José Luis Macías, Victor Hugo Garduño-Monroy, Susana Osorio-Ocampo, and Silvestre Cardona-Melchor

2014 Successive Collapses of the El Estribo Volcanic Complex in the Pátzcuaro Lake, Michoacán, Mexico. Journal of Volcanology and Geothermal Research 289:41–50.

Pollard, Helen Perlstein, and Laura Cahue

1999 Mortuary Patterns of Regional Elites in the Lake Pátzcuaro Basin of Western Mexico. *Latin American Antiquity* 10:259–280.

Punzo-Díaz, José Luis, and Dante Bernardo Martínez-Vázquez

2018 La Cueva de los Hacheros: Un probable sitio del pleistoceno tardío y holoceno temprano, Michoacán, México. *Arqueología Iberoamericana* 40:3–8.

2021 La Cueva de los Hacheros: An Early Habitation Site in Michoacan, Mexico. In Preceramic Mesoamerica, edited by Jon C. Lohse, Aleksander Borejsza, and Arthur A. Joyce, pp. 142–162. Routledge, Abingdon.

Quezada Ramirez, Osiris, and Veronique Darras

2023 Caracterización espacial de un paisaje de extracción prehispánico: el yacimiento de dacita de Las Minas, Zacapu, Michoacán. *Ancient Mesoamerica*. https://doi.org/10.1017/S0956536122000025.

Ramírez-Uribe, Israel, Claus Siebe, Magdalena Oryaëlle Chevrel, and Christopher Fisher

2021 Rancho Seco Monogenetic Volcano (Michoacán, Mexico): Petrogenesis and Lava Flow Emplacement Based on LiDAR Images. Journal of Volcanology and Geothermal Research 411:1–19.

Ramírez-Uribe, Israel, Claus Siebe, Sergio Salinas, Marie-Noëlle Guilbaud, Paul Layer, and Jeff Benowitz

2019 14C and ⁴⁰Ar/³⁹Ar Radiometric Dating and Geologic Setting of Young Lavas of Rancho Seco and Mazcuta Volcanoes Hosting Archaeological Sites at the Margins of the Pátzcuaro and Zacapu Lake Basins (Central Michoacán, Mexico). *Journal of Volcanology and Geothermal Research* 388:1–22.

Rees, John D.

1979 Effects of the Eruption of Parícutin Volcano on Landforms, Vegetation, and Human Occupancy. In Volcanic Activity and Human Ecology, edited by Payson D. Sheets and Donald K. Grayson, pp. 249–292. Academic Press, New York.

Reyes-Guzmán, Nanci, Claus Siebe, Magdalena Oryaëlle Chevrel, and Grégory Pereira

2021 Late Holocene Malpaís de Zacapu (Michoacán, Mexico) Andesitic Lava Flows: Rheology and Eruption Properties Based on LiDAR Image. *Bulletin of Volcanology* 83(4):28.

Reyes-Guzmán, Nanci, Claus Siebe, Magdalena Oryaëlle Chevrel, Marie-Noëlle Guilbaud, Sergio Salinas, and Paul Layer

2018 Geology and Radiometric Dating of Quaternary Monogenetic Volcanism in the Western Zacapu Lacustrine Basin (Michoacán, México): Implications for Archeology and Future Hazard Evaluations. Bulletin of Volcanology 80(2):1–18.

Rowland, S. K., Z. Jurado-Chichay, G. Ernst, and G. P. L. Walker

2009 Pyroclastic Deposits and Lava Flows from the 1759–1774 Eruption of El Jorullo, México: Aspects of "Violent Strombolian" Activity and Comparison with Parícutin. In Studies in Volcanology: The Legacy of George Walker, edited by T. Thordarson, S. Self, G. Larsen, S. K. Rowland, and A. Hoskuldsson, pp. 105–128. Special Publications of the International Association of Volcanology and Chemistry of the Earth's Interior 2. Geological Society, London.

Siebe, Claus, Marie-Noëlle Guilbaud, Sergio Salinas, Pooja Kshirsagar, Magdalena Oryaëlle Chevrel, Juan Ramón De la Fuente, Atzhiri Hernández-Jiménez, and Lourdes Godínez

2014 Monogenetic Volcanism of the Michoacán-Guanajuato Volcanic Field: Maar Craters of the Zacapu Basin and Domes, Shields, and Scoria Cones of the Tarascan Highlands (Paracho-Paricutin Region). A Pre-meeting Fieldtrip (November 13-17) prior to the 5th International Maar Conference (5IMC-IAVCEI), Querétarom Mexico, November 17-22, 2014. Departamento de Vulcanología, Instituto de Geofísica, Universidad Nacional Autónoma de México, Mexico City.

Valentine, Greg, and Charles Connor

2015 Basaltic Volcanic Fields. In *The Encyclopedia of Volcanoes*, 2nd ed., edited by Haraldur Sigurdsson, Bruce Houghton, Steve McNutt, Hazel Rymer, and John Stix, pp. 423–439. Academic Press, London.

Wilcox, Ray E.

1954 Petrology of Parícutin Volcano, Mexico. US Geological Survey Bulletin 965C. Geological Survey, Washington, DC.