

Domestic Sewage Outfall Severely Altered Environmental Conditions, Foraminiferal Communities, and Ecological Quality Statuses in Front of the Nearshore Beach of Cigarras (SE Brazil)

Luciana Saraiva Filippos, Wânia Duleba, Johann Hohenegger, Leonardo Antônio Pregnolato, Vincent Bouchet, Maria Virginia Alves Martins

▶ To cite this version:

Luciana Saraiva Filippos, Wânia Duleba, Johann Hohenegger, Leonardo Antônio Pregnolato, Vincent Bouchet, et al.. Domestic Sewage Outfall Severely Altered Environmental Conditions, Foraminiferal Communities, and Ecological Quality Statuses in Front of the Nearshore Beach of Cigarras (SE Brazil). Water, 2023, 15 (3), pp.405. 10.3390/w15030405. hal-04364653

HAL Id: hal-04364653

https://hal.science/hal-04364653

Submitted on 28 Dec 2023

HAL is a multi-disciplinary open access archive for the deposit and dissemination of scientific research documents, whether they are published or not. The documents may come from teaching and research institutions in France or abroad, or from public or private research centers. L'archive ouverte pluridisciplinaire **HAL**, est destinée au dépôt et à la diffusion de documents scientifiques de niveau recherche, publiés ou non, émanant des établissements d'enseignement et de recherche français ou étrangers, des laboratoires publics ou privés.







Article

Domestic Sewage Outfall Severely Altered Environmental Conditions, Foraminiferal Communities, and Ecological Quality Statuses in Front of the Nearshore Beach of Cigarras (SE Brazil)

Luciana Saraiva Filippos ^{1,2}, Wânia Duleba ³, Johann Hohenegger ⁴, Leonardo Antônio Pregnolato ³, Vincent M. P. Bouchet ^{5,*} and Maria Virginia Alves Martins ^{6,7}

- Instituto de Geociências, Universidade de São Paulo (USP), Rua do Lago, 562—Butantã, São Paulo 05508-080, SP, Brazil
- Laboratório de Química Orgânica Marinha, Instituto Oceanográfico, Universidade de São Paulo, Praça do Oceanográfico 191, São Paulo 05508-120, SP, Brazil
- ³ Escola de Artes, Ciências e Humanidades, Universidade de São Paulo, São Paulo 05508-120, SP, Brazil
- Institut f
 ür Paläontologie, Universit
 ät Wien, Althanstrasse 17, A 1090 Wien, Austria
- Laboratoire d'Océanologie et de Géosciences, Univ. Lille, CNRS, Univ. Littoral Côte d'Opale, IRD, UMR8187, LOG, Station Marine de Wimereux, F 59000 Lille, France
- Departamento de Estratigrafia e Paleontologia, Faculdade de Geologia, Universidade do Estado do Rio de Janeiro, Av. São Francisco Xavier, 524, Sala 2020A, Maracanã, Rio de Janeiro 20550-013, RJ, Brazil
- Departamento de Geociências, Campus de Santiago, Universidade de Aveiro, GeoBioTec, 3810-193 Aveiro, Portugal
- * Correspondence: vincent.bouchet@univ-lille.fr

Abstract: This study aims to analyses the response of meiofaunal organisms (foraminifera) to disturbances caused by the diffusers of domestic sewage outfall at Cigarras beach, SE Brazil. Hydrographical, sedimentological (grain size and geochemical), and living benthic foraminiferal recorded in 2006 and 2007 analyzed in ten stations were compared with the same results analyzed in two control/reference stations (sampled in 2008). The results of this work show that, in the benthic environment of the Cigarras region, moderated hydrodynamic conditions, relatively high total organic carbon, total nitrogen, total sulfur contents, oxic water column and anoxic sediments, organic matter supplied by marine productivity and from mixed sources prevail. Living foraminiferal assemblages denote that the Cigarras region is undergoing environmental degradation due to progressive organic enrichment directly influenced by the domestic sewage outfall. The effluents discharged by the domestic sewage constrained the composition of foraminiferal communities (which include mainly stress tolerant species) with probable impacts on the entire marine trophic chain. Noticeably, the tolerant species Ammonia tepida, Bolivina striatula and Buliminella elegantissima dominated at the stations under the influence of the sewage outfall. In addition, Ammonia parkinsoniana was found in moderate abundances, and the moderate level of TOC enrichment by the sewage outfall did not prevent the survival of this sensitive species. The ecological quality status inferred from the diversity index Exp(H'bc) calculated on foraminifera showed the poor ecological status of benthic habitats in the area. Overall, this work highlighted the adverse effects of the sewage outfall on the benthic ecosystem in front of the Cigarras beach in Brazil. Future works should investigate the current ecological quality of the area to figure out if any change occurred since the present study sampling.

Keywords: sewage pollution; biomonitoring; benthic foraminifera; biotic index; diversity



Citation: Filippos, L.S.; Duleba, W.; Hohenegger, J.; Pregnolato, L.A.; Bouchet, V.M.P.; Alves Martins, M.V. Domestic Sewage Outfall Severely Altered Environmental Conditions, Foraminiferal Communities, and Ecological Quality Statuses in Front of the Nearshore Beach of Cigarras (SE Brazil). *Water* 2023, 15, 405. https://doi.org/10.3390/w15030405

Academic Editor: Luisa Bergamin

Received: 21 December 2022 Revised: 13 January 2023 Accepted: 16 January 2023 Published: 18 January 2023



Copyright: © 2023 by the authors. Licensee MDPI, Basel, Switzerland. This article is an open access article distributed under the terms and conditions of the Creative Commons Attribution (CC BY) license (https://creativecommons.org/licenses/by/4.0/).

1. Introduction

Many coastal areas experience high population densities, especially in summer, which induces in the discharge of large amounts of nutrients and pollutants into the seawater [1]. The dumping of urban wastewater into the ocean has been considered a safe way to remove

Water 2023, 15, 405 2 of 17

many contaminants from the coastal region due to the high dispersion capacity of pollutants by currents. However, this procedure has been causing the pollution of the oceans and produces negative effects on these natural ecosystems. However, in many regions of the world, sewage submarine outfalls combined with water treatments prior to the release in coastal areas are being used [2,3], mitigating the damage caused on the quality of the marine environment. Therefore, it is essential to study the costs and benefit and possible impacts before installing a submarine outfall [4]. Notably, if not well planned, the marine disposal can contribute to the degradation of marine environments and cause negative impacts, such as alterations in the local fauna [4], eutrophication [5], contamination of water, sediments and organisms by chemical compounds [6,7], and may, lastly, also affect human health [8–10]. Furthermore, dispersion may be limited in sheltered transitional waters [11], leading to the accumulation of sewage water in shallow coastal areas.

In SE Brazil, the São Paulo State has a coastal population of over two million people that can be doubled during the summer season [12]. Most Brazilian coastal towns have a poor sewage collection system and wastewater treatment plant [6,13]. Therefore, some coastal municipalities use submarine outfalls to disperse sewage water. In the São Sebastião channel, for example, there are three submarine outfalls located on the continental side, with Cigarras and Araçá being employed for domestic disposal and Tebar being used as an oil terminal [14]. Specifically, the Cigarras beach outfall (23°43′5″ S–45°24′1″ W) is close to the northern entrance of the São Sebastião Channel (CCS). The area is a shallow coastal environment with a maximum depth of 10 m [15] and a tendency for fine-grained sediment accumulation [16]. However, no studies have considered the potential effect of the Cigarras outfall on benthic habitats.

To assess the negative impact of pollutants on the environment, many scientists have recognized the importance of using the response of living benthic organisms [17,18]. For example, benthic foraminifera are among the most important benthic organisms that can be used as bioindicators to assess anthropogenic effects on the environment [19–21], particularly in the case of water sewage [22–24]. Benthic foraminifera are abundant [25] and an important component of modern benthic communities, representing up to 50% of the benthic eukaryotic biomass [26], being a key link between microalgae and bacteria to the higher trophic levels [27,28] and playing a key role in bioturbation processes in soft-bottom sediments [29,30]. These organisms are sensitive to either natural or anthropogenic impacts (see review [31]), which constrain the assemblages composition, altering the abundance and diversity of organisms [22,32,33], leading to the formation of test anomalies [19,34,35], and favoring the development of opportunistic species due to their tolerance to pollutants and adverse environmental conditions [20,36,37]. Hence, foraminifera have been used to evaluate environmental impacts as sewage outfall [20,23,38,39], heavy metal [35,40], aquaculture [41,42], and petroleum hydrocarbon [43,44]. This led to the development of biotic indices based on foraminifera to be implemented in studies evaluating the health of benthic habitats [18,45-49], such as the $Exp(H'_{bc})$ index based on the diversity of living benthic foraminifera [18], or the TSI-med and Foram-AMBI based on the species sensitivity to pollution [45,47].

In this context, the present study intends to analyze the response of benthic foraminifera to environmental disturbance in the area near the domestic sewage outfall of Cigarras beach, located in CCS and under the influence of a sewage submarine outfall (Figure 1; São Paulo State, SE Brazil). Results of hydrographic and sedimentological (grain size and geochemical) and living benthic foraminiferal data, acquired during two consecutive years (2006 and 2007), were statistically compared. In these comparisons, the results obtained in two control stations located in São Sebastião Channel, in the same region (Figure 1; São Paulo State, SE Brazil), were also taken into account. In addition, the ecological quality status (EQS) was, for the first time, evaluated in the sewage outfall of Cigarras beach, in both years, using the index $\rm Exp(H'_{bc})$ according to Bouchet et al. [18].

Water 2023, 15, 405 3 of 17

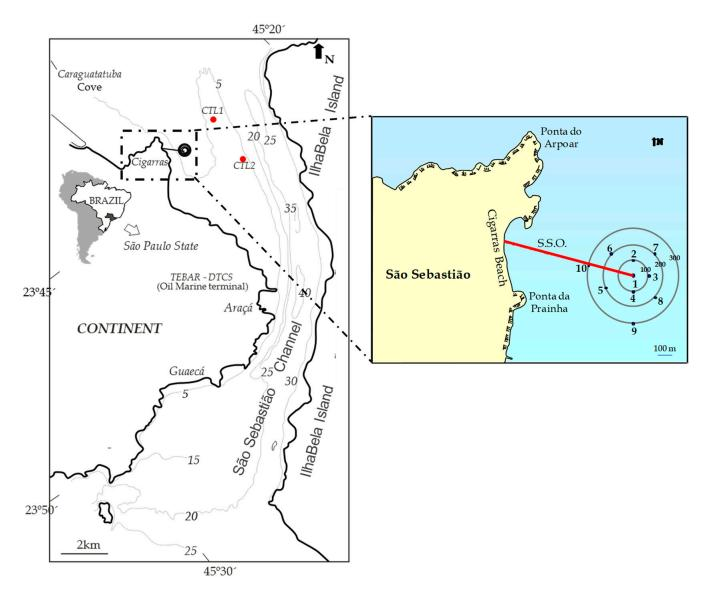


Figure 1. Study area and the analyzed station's location near Cigarras Beach. The position of the control stations in São Sebastião Channel (CTL1 and CTL2) is also presented. Legend: S.S.O.—sewage submarine outfall.

2. Study Area

São Sebastião city is located in the northeast coast of São Paulo State (SE, Brazil). The economy of the region is based on seaport, petroleum, and tourism activities (CETESB, 2004). São Sebastião Channel (CCS) separates the continent and the Ilha Bela Island (Figure 1). The CCS channel is about 25 km long and variable in width, 2 km in the central area to 6–7 km at the north and south entrances [50] (Figure 1). The water depth is about 20–25 m at the inlets and about 40 m along the channel axis [51].

Sediment distribution in the CCS is heterogeneous due to the irregular bottom topography and local hydrodynamic conditions [51]. Sediment deposition occurs in the continental portion, while erosion usually occurs in the near-island region [51]. Although coastal water (CW) is the primary water mass in the CCS, the channel water is a mixture of CW, South Atlantic central water (SACW), and tropical water (TW) [52]. During summer or late spring, the SACW flows into the channel, while the TW tends to flow mainly in the autumn [52].

This area has currents that move northeastward with a velocity of 0.2 m/s [15], but more often, currents continuously change in direction and intensity. This submarine out-

Water 2023, 15, 405 4 of 17

fall has been in operation since 1985 [14]. The pipeline is 1090 m long [53] with an internal diameter of 16 cm. During the low season, 1.5 l/s of domestic sewage are disposed of, with a maximum of 11.6 l/s in the high season [54]. Before the effluent is discharged into the ocean, a pre-treatment is performed, consisting only of sieving and chlorination [54].

3. Materials and Methods

Ten sites distributed in a growing circle grid around the end of the Cigarras outfall (State of São Paulo, SE Brazil) were sampled in September 2006 and 2007. A total of twenty bottom surface sediment samples were collected at both sampling events for textural, geochemical, and meiofaunal (foraminifera) analyses. Two other samples were collected away from the Cigarras outfall during a cruise realized in 2008 in the São Sebastian Channel (Figure 1). There are situated in a similar environmental setting as stations under the influence of the sewage outfall. The geographic positions of the sampling stations were determined using the global positioning system (GPS), with the UTM SAT 69 datum (Table S1). The stations around the Cigarras Beach pipeline are identified throughout the text as "Cig", followed by their respective number (e.g., Cig1-Cig10), and the control stations located in the São Sebastião Channel were referenced as CTL1 and CTL2.

In each station, a CTD Seacat was used to assess hydrographic data (water depth, temperature, salinity, pH, and dissolved oxygen) (Table S1). A modified stainless-steel Petersen grab sampler, with an upper opening, was used to collect sediments for sedimentological and foraminifera analyses. Only the uppermost (0–2 cm) undisturbed bottom, sediments were collected for foraminifera samples (\approx 500 mL per station). Mixtures of black (anoxic) and brown (oxic) sediments were avoided. The sediment samples were immediately preserved with alcohol 70° and stained with Rose Bengal (1.5–2 g l⁻¹) to distinguish stained (living) from unstained (dead) foraminifera [55,56].

3.1. Grain Size and Geochemical Analyses

Grain size analysis was performed using standard sieve and pipette methods [57]. Textural typology was determined with Wentworth's classification [58], and sediments were described as proposed by Shepard [59]. Calcium carbonate content was evaluated by difference in weight of dry sediment after acid dissolution [60]; carbonate contents were classified according to Larsonneur [61]. Total organic carbon (TOC) and total nitrogen (N) analyses were performed by LECO® CHN-1000 analyzer. For total sulfur (S), a LECO® SC-432 equipment was used. For TOC evaluation, the sediment samples were previously submitted to acid treatment with 10% HCl. The C/N and C/S ratios were estimated to discriminate the origin of the organic matter and the redox conditions of the sediments.

3.2. Foraminiferal Analysis

In the laboratory, sediment aliquots were washed on a 63 μ m mesh sieve [62] and dried in an oven at 50 °C. After that, foraminifera were separated from the sediment fraction >63 μ m by flotation in trichloroethylene (CCl₄) [63]. For living foraminifera studies, successive aliquots of 10 cm³ were analyzed [23,39] until at least 100 specimens were obtained [64]. The picked living specimens were identified with Zeiss Stemi SV6 Stereo Microscope and mounted on microslides. Taxonomic identification was based on, for example, Cushman [65–68], Loeblich, Tappan [69,70], and Boltovskoy et al. [71]. The species name followed the World Register of Marine Species—WoRMS [72].

3.3. Statistical Analysis

Species richness in sampling stations was defined by the 'Chao-1' index, allowing an approximation of the universal number of species to be presented at the station [73]. Heterogeneity was evaluated using the 'Shannon Index' [74] and 'Evenness' [75].

Water 2023, 15, 405 5 of 17

To obtain comparable frequency data necessary for linear statistical analyses, densities of 10 cm³ sampling quadrats (= confined investigation areas [76]; standing crop [77]) were recalculated from the original data given in percentages by:

$$[density] _ij = [percentage] _ij/100 \cdot [frequency] _(i, [10 cm] ^3)$$

where i indicates the species and j the sampling station.

Ecological quality status were determined with the diversity index $Exp(H'_{bc})$ based on living benthic foraminifera diversity [18]. The criteria for transitional areas were retained for the present study, i.e., 0–3: bad, 3–7: poor, 7–11: moderate, 11–15: good, >15: high [78].

For the species community data, correspondence analysis (CA) was applied to the foraminiferal data from 2006 and 2007. Community data (relative abundances) were log(x + 1) transformed prior to analysis. Procrustes analysis [79] was used to compare unconstrained ordinations of the foraminiferal (CA) community data from 2006 and 2007.

Correlation between the main species relative abundances (>4%) and environmental parameters in the sediment was investigated using Kendall's coefficient of rank correlation (τ). Kendall's coefficient of correlation was used in preference to Spearman's coefficient of correlation (ρ) because Spearman's ρ gives greater weight to pairs of ranks that are further apart, while Kendall's τ weights each disagreement in rank equally [80].

4. Results

4.1. Hydrographic Data, Grain Size and Geochemical Analysis

Geographical positions, hydrographic data, grain size, and geochemical results are presented in Tables S1 and S2, both for 2006 and 2007 sampling events and for control stations. The characteristics of the analyzed variables are summarized in the following items.

4.1.1. Water Column

During the sampling event of 2006, the mean values of temperature and salinity in the water column were, respectively: 22.18 °C/33.69 at the surface; 22.24 °C/33.64 in the middle; and 22.23 °C/33.64 near the bottom. The water turbidity oscillated from 16 NTU (at the surface) to 63 NTU (near the bottom). The water column of most stations exhibited oxygen concentrations <6 mg l⁻¹ and pH values from 8.11 to 8.18 (mean 8.13).

In 2007, the highest temperatures were recorded at the surface, and a decreasing trend with depth was observed, as in in 2006 (Table S1). The salinity followed an opposed pattern (Table S1). The recorded averaged values of temperature and salinity were similar to 2006, respectively: $21.4~{}^{\circ}\text{C}/31.51$ at the surface; $20.92~{}^{\circ}\text{C}/31.82$ in the middle water column; and $20.65~{}^{\circ}\text{C}/31.92$ near the bottom (Table S1). The water turbidity varied from 1.2 NTU (at the surface) to 25 NTU (near the bottom) (Table S1). Better oxygen concentrations were observed in $2007~(>7.2~\text{mg l}^{-1})$ in the water column in all the stations and pH values varied from 7.75 to 8.21 (mean 8.06) (Table S1).

4.1.2. Sediment Parameters

Sediment mean grain size (SMGS) was similar in 2006 and 2007. According to the granulometric analyzes, the studied stations are composed by silty sand or sand silty sediments (Figure 2). In the sampling network around Cigarras outfall, there is a predominance of silt fraction, while in the control stations, very fine sand fraction predominates (Figure S1).

Water 2023, 15, 405 6 of 17

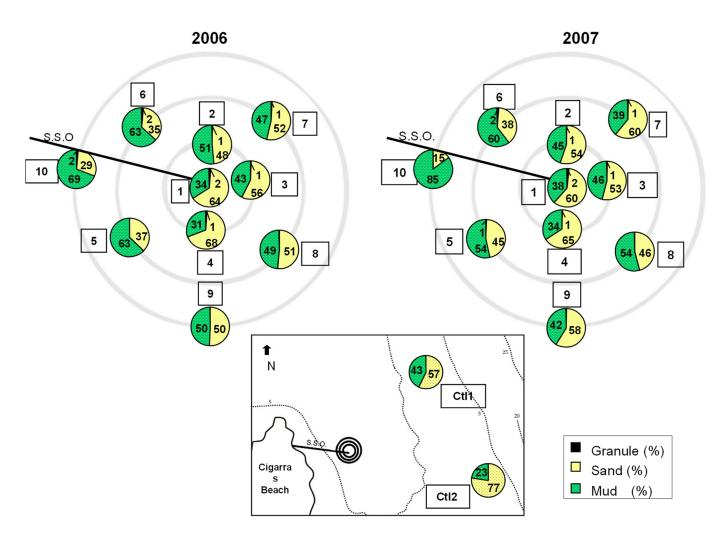


Figure 2. Grain size distribution of sediment samples near the Cigarras submarine outfall. Legend: S.S.O.—sewage submarine outfall. The numbers inside the rectangle represent the stations and the numbers in the graphics are the percentage of granules, sand, and mud fractions.

Carbonate contents were similar during both years with the lowest values observed at Cig4 (about 11%) and the highest at Cig10 (about 23%). Patterns of TOC, S, N, C/S, and C/N were similar in 2006 and 2007. The lowest values of TOC, N, S, C/S, and C/N were found near the sewage outfall and the highest values in the north, west, and east directions of the outfall (Figures S2 and S3).

4.1.3. Control Stations Environmental Features and Comparison to the Impacted Stations

The average values recorded for temperature and salinity were, respectively: $23.3 \,^{\circ}\text{C}/36.70$ at the surface; $23.2 \,^{\circ}\text{C}/36.85$ in the middle water column; and $22.5 \,^{\circ}\text{C}/36.95$ near the bottom. In station CTL1, lower values of salinity and turbidity were recorded than in CTL2 (Table S1). The water turbidity oscillated from 2 NTU (at the surface) to $2.8 \,^{\circ}\text{NTU}$ (near the bottom). The station CTL1 presented oxygen concentrations <6 mg/l in the middle and near the bottom of the water column. The oxygen contents were higher in all depths of the water column in the station CTL2. The pH values oscillated from 7.97 to $8.08 \,^{\circ}$ (mean $8.04 \,^{\circ}$) in both stations (Table S1).

Sediment mean grain size was 4.47 Φ in CTL1 and 4.10 Φ in CTL2 (Table S2). The presence of very poorly sorted sediments was found in both stations: 1.70 σ in CTL1; and 1.56 σ in CTL2 (Table S2). According to the Shepard (1954) sediment classification, sand silt and sand were found in CTL1 and CTL2 stations, respectively (Figure S1). The CLT1 pre-

Water 2023, 15, 405 7 of 17

sented intermediate SMGS, and percentage of mud and TOC similar to the other stations was sampled in 2006 and 2007 (Table S2).

In CTL1 and CTL2, CaCO3 contents were 11.97% and 8.02% (Table S2). Values of TOC, S, N, C/S, and C/N acquired in 2008, in the control stations, are presented in Figure S4 and Table S2. TOC and S contents reached higher values in CTL1 (1.18% and 0.23, respectively) than in CTL2 (0.58% and 0.16%, respectively). A slightly higher N content was recorded in CTL2 (0.17%) than in CTL1 (0.13%). The C/N and C/S were respectively: 9.04 and 5.11 in CTL1; and 3.48 and 3.59 in CTL2. The control stations had a lower percentage of S, N, and TOC compared to the impacted stations (Figure 3).

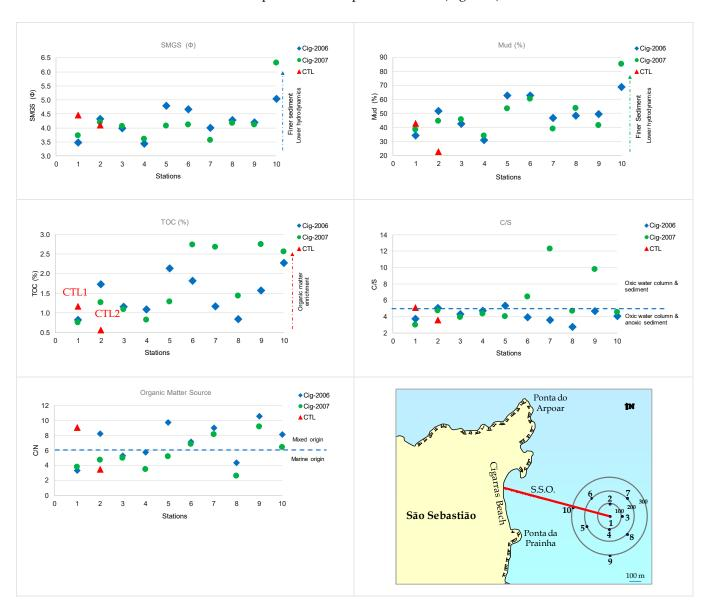


Figure 3. Comparison of sediment mean grain size (SMGS), mud (fine) sediment content and TOC, S, N, C/S, and C/N values in 2006 (blue) and 2007 (green) in the analyzed stations near the Cigarras submarine outfall and in 2008 (red, see TOC figure for details) in the control stations from São Sebastião Channel.

Water 2023, 15, 405 8 of 17

4.2. Living Foraminiferal Assemblages

4.2.1. Comparison between Foraminiferal Communities in 2006, 2007 and at Control Stations

The number of species at the stations varied over the sampled periods (Tables S3 and S4). The number of species varied in 2006 between nine and 18 (mean = 9.7) and in 2007 between 11 and 23 species (mean = 11.3). The control stations (sampled in 2008) presented 20 species. Considering all stations and sampling years (Table S3), the following values were recorded (Table S4): density (n° per 10 cm³), ranging between 65–250; species richness (Chao-1) between 9–60; Shannon index (H'; diversity) between 1.0 and 2.1; and evenness (Pielou) between 0.2–0.5. The living foraminiferal assemblages were dominated by two species (Figure S5) at all sampling stations, which is expressed by the low "evenness" measures at all stations (Tables S3 and S4).

The number of species at the stations varied over the sampled periods (Tables S3 and S4). The number of species varied in 2006 between nine and 18 (mean = 9.7) and in 2007 between 11 and 23 species (mean = 11.3). The control stations (sampled in 2008) presented 20 species. Considering all stations and sampling years (Table S3), the following values were recorded (Table S4): density (n° per 10 cm³), ranging between 65–250; species richness (Chao-1) between 9–60; Shannon index (H'; diversity) between 1.0 and 2.1; and evenness (Pielou) between 0.2–0.5. The living foraminiferal assemblages were dominated by two species (Figure S5) at all sampling stations, which is expressed by the low "evenness" measures at all stations (Tables S3 and S4).

Regarding the species composition (Figure 4), *Ammonia tepida* (47–76% in 2006, 44–54% in 2007), followed by *Ammonia parkinsoniana* (9–33% in 2006, 21–35% in 2007), dominated in 2006 and 2007 and also at the control stations (control stations; Figures 4 and S5). The presence of *Bolivina striatula* (0.7–10.2%) was observed in 2006 and 2007 and only in 2006 for *Buliminella elegantissima* (0–4.6%). At control station 2 in 2008, *Pseudononion japonicum* (5.8%) and *Pararotalia cananeianensis* (3.8%) also followed the two dominant species (Figure 4).

For aminiferal communities from 2006 and 2007 were significantly correlated (Procrustes analysis, p < 0.001).

4.2.2. Main Species Relative Abundance Correlation with Environmental Parameters

Ammonia parkinsoniana was significantly positively correlated with SMGS (p < 0.05), silt, TOC, S, and C:N ratio (p < 0.01) in 2006 (Table 1, Figure S6) and negatively with sand (p < 0.05) in 2007 (Table 1, Figure S7). In 2006, *Ammonia* sp. was significantly positively correlated with C:S ratio (p < 0.001) in 2006 (Table 1). *Ammonia tepida* did not correlate with environmental parameters.

Table 1. Correlation between the main species relative abundances (>4%) and environmental parameters in the sediment (Kendall's coefficient of rank correlation, τ). Significant correlations are highlighted in bold (*: p < 0.05, **: p < 0.01 and ***: p < 0.001).

2006	SMGS	Sand	Silt	Clay	TOC	N	S	C:N	C:S
Ammonia parkinsoniana	0.54 *	-0.56 *	0.60 *	-0.31	0.69 **	-0.045	0.67 **	0.64 **	0.38
Ammonia sp.	0.18	-0.16	0.2	-0.31	0.38	-0.09	0.22	0.33	0.78 ***
Ammonia tepida	-0.22	0.24	-0.29	0.22	-0.38	0.36	-0.31	-0.42	-0.16
Bolivina striatula	-0.63 *	0.64 **	-0.69 **	0.45	-0.51*	-0.4	-0.54 *	-0.2	-0.2
Buliminella elegantissima	-0.22	0.24	-0.29	0.36	-0.2	0.18	-0.27	-0.33	-0.16
2007									
Ammonia parkinsoniana	-0.11	0.067	-0.11	0.29	-0.067	-0.4	-0.067	0.29	-0.24
Ammonia tepida	-0.39	0.33	-0.38	-0.16	0.29	0	-0.27	0.47	0.47
Bolivina striatula	-0.16	0.24	-0.2	-0.16	-0.33	0	-0.31	-0.60*	-0.16
Buliminella elegantissima	0.75 **	−0.78 **	0.60 *	0.14	0.32	0.44	0.77 **	0.18	0.14

Water 2023, 15, 405 9 of 17

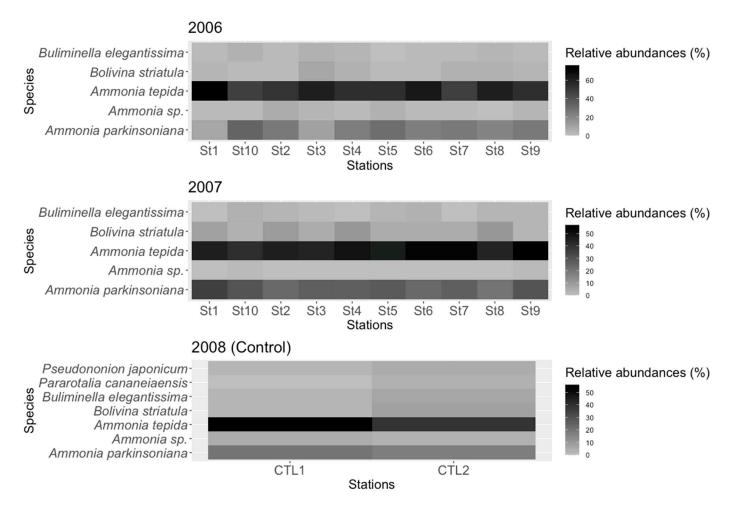


Figure 4. Heatmap showing the spatial and temporal distribution patterns of the main species (relative abundances >4%).

The species *Bolivina striatula* significantly correlated sand (p < 0.01) and negatively with SMGS, silt, TOC and S (p < 0.05) in 2006 (Figure S6). In 2007, it correlated negatively with C:N ratio (p < 0.05, Table 1). *Buliminella elegantissima* significantly correlated in 2007 with silt (p < 0.05), SMGS and S (p < 0.01) and negatively with sand (p < 0.05, Table 1).

4.2.3. Ecological Quality Status

The index $\exp(H'_{bc})$ varies between 3.3 and 7.4 at the stations near the sewage water outfall (Figure 5). Most stations were classified as having a poor EcoQS. An increase in the index was observed from 2006 to 2007 at all stations except stations 7 and 9. At the control stations, the index values are 6.3 and 10.5 (Figure 5). Station 11 has a poor EcoQS, and the control stations have a moderate, almost good EcoQS.

Water 2023, 15, 405 10 of 17

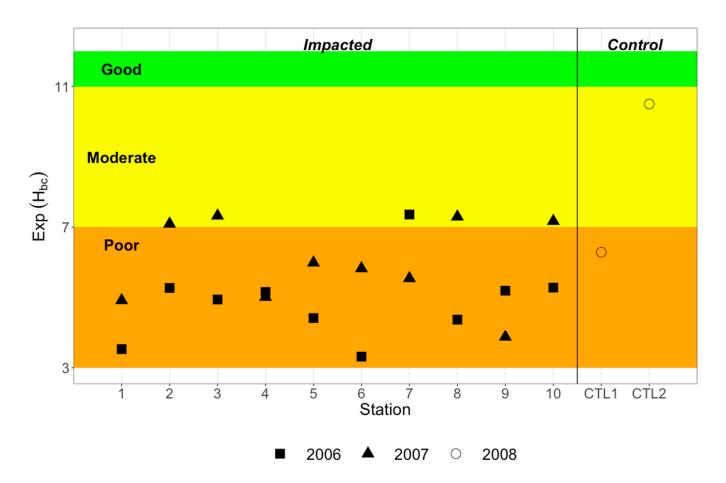


Figure 5. Ecological Quality Status (EcoQS) derived from exp(H'_{bc}). The EcoQS was evaluated according to the criteria defined by Bouchet et al. [78].

5. Discussion

5.1. Degraded Environmental Conditions Due to the Sewage Outfall

The results of the present study showed that there is a strong impact on benthic habitats from the Cigarras water sewage outfall, as previously reported for other urban sewers [22,24,81], and currents disperse the outfall to the west and south.

In detail, higher turbidity values were recorded at the bottom in 2006 and in 2007 in the Cigarras area, and, in most cases, discharges were released through outfalls into shallow subtidal habitats [81]. Grain size and distribution pattern of TOC are related to the sewage discharged by the outfall, similar to what has been observed in other studies [22,24,81] and conditioned by hydrodynamics, which act heterogeneously over time in the region. According to Furtado [51], the bottom currents of Cigarras Beach are characterized by a continuous change in direction and intensity. Indeed, currents can play a crucial positive role in the dispersal of organic matter waste [82]. In turn, control station 2 is composed of sandy sediments, which is typical of a non-impacted area.

When compared with other submarine outfall areas (e.g., Teodoro et al., [23]; Duleba et al., [39]; Pregnolato [83]), we can consider that the TOC levels in Cigarras region (from 0.76% to 2.75%) are intermediate and in São Sebastião Channel are intermediate to low. This is probably due to the absence of significant river discharges in the region [50] and the small volume of effluent disposal in Cigarra region when compared to the Dutos e Terminais do Centro Sul (South Central Oil Pipeline and Outfall—DTCS [39]). In addition, active local water circulation limits the accumulation and preservation of organic matter [16,23,84].

Furthermore, reduced sediments were observed at most of the studied stations with C/S ratios between 1.5 and 5.0 [39], similar to the distribution pattern observed for the TOC

Water 2023, 15, 405 11 of 17

content. The C/S ratios observed in the study area (between 1.5 and 5.0) are common in anaerobic marine sediments that are subjected to sulfate reduction under an oxygenated water column [85]. Thus, the stations sampled in the Cigarras region in 2006 and 2007 showed oxic water column conditions and anoxic sediments, as in other regions affected by urban sewage [81,86].

5.2. Cigarras Sewage Outfall Induced Low Diversity and Favored Tolerante Species

Diversity was quite low at study sites impacted by the sewage outfall. Similarly, in the Saguenay fjord (Canada), paper mill discharges induced a significant decrease in benthic foraminiferal diversity [87]. In the Firth of Clyde (Scotland), foraminiferal densities and diversity were also low in the vicinity of a sewage sludge [22].

The dominant species that reached higher abundance were *Ammonia tepida* and *A. parkinsoniana*. *Ammonia tepida* did not show any strong correlation with environmental parameters, which may suggest a high ecological plasticity. *Ammonia tepida* is a quite common species in transitional waters and is generally dominant in environments with high organic matter enrichment in inner and eutrophic areas of bays and lagoons (e.g., Martins et al., [88–91]; Raposo et al., [92]; Bouchet et al. [46]). It is known to be an opportunistic species, able to tolerate a broad range of salinity, temperature, pH, oxygen level, and other parameters, and it can survive in low oxic transitional environments [93–95]. It has been reported as a dominant species in areas close to sewage discharges [24] and in sediments impacted by heavy metals, chemical and thermal pollution, fertilizers, caustic soda, organo-chlorates, and hydrocarbons (e. g. Cearreta et al., [96]; Vilela et al., [97]; Le Cadre and Debenay, [98]; Bouchet et al., [46]).

Ammonia parkinsoniana is often found in shallow coastal habitats (e.g., Martins et al., [88–91]; Raposo et al., [92]; Bouchet et al., [46]) but is more abundant in areas under high marine influence as reflected by its distribution patterns in the study area [99] and seems to be more sensitive to environmental degradation than A. tepida [100]. In the study area, A. parkinsoniana tends to rise its relative abundance in muddy sediments with moderate TOC concentrations, which is reflected by its presence close to the area disturbed by the water sewage. It suggests that A. parkinsoniana abundances may be not negatively affected by the presence of the sewage outfall. It tends to co-occur with other species, such as A. rolshauseni, Cribostomoides sp., Hopkinsina pacifica, Neoconorbina terquemi, Bolivina striatula, B. doniezi, B. ordinaria, B. compacta, Pseudononion japonicum, and P. cananeiaensis.

The present study results suggest that *Bolivina striatula* may be more sensitive than the other main species to the sewage outputs. Noticeably, this species is found in varied marine settings [101,102], although it occurs in transitional waters where it reaches relatively high abundances [90,103]. However, it is typically an oceanic species and has preference for organic matter resulting from marine productivity [104]. Similar observations were made in Bizerte Lagoon (Tunisia), where this species is more correlated with organic matter of high quality, especially enriched in proteins, carbohydrates, and chlorophyll a than with the amount of organic matter itself [90].

Buliminella elegantissima seems to be adapted to the sewage pollution in the Cigarras area. It is a common species in transitional waters [90,103] and can occur in impacted and polluted sediments by metals [97,105].

The abundance of *P. cananeianensis* is low, and its distribution is patchy in the region of Cigarras. Its occurrence is slightly different in the years 2006 and 2007. This species only was found living in CTL2, the most external station. *P. cananeiaensis* is a shallow water marine species, common in phytal environments, which allow one to infer the input of marine waters in estuarine areas [106,107].

5.3. Foraminiferal Diversity Index Shows That the Health of Benthic Habitat Are Altered

Ecological quality assessment studies around sewage outfalls, conducted based on macrofauna [81,108] and macroalgae [109], have generally revealed moderate to poor EcoQS.

Water 2023, 15, 405 12 of 17

The diversity index $\exp(H'_{bc})$ showed that the health of benthic habitats around the Cigarras Sewage Outfall was severely altered. A slight improvement in the EcoQS was observed in 2007. No change was observed from 2006 to 2007, which would be expected since recovery of benthic communities around sewage outfalls occurs over longer periods [108]. The present study results are in accordance with previous ones based on foraminifera, showing that water sewage leads to environmental degradation of benthic habitats [22,24]. Furthermore, this confirms that benthic foraminifera are good indicators of organic matter pollution induced by sewage outfalls [22,87]. Finally, the present study confirmed that benthic foraminifera are important bioindicators of EcoQS in sewage-polluted benthic habitats [24,110].

In the case of the study area, only control station 2 exhibited environmental conditions typical of an area not impacted by sewage effluent (sandy sediments and low TOC). At this station, the EcoQS shows a quality of near good. In future monitoring surveys of the Cigaras Outfall, only this station should be considered as control.

6. Conclusions

The environmental parameters analyzed in this work showed the strong impact of the water sewage outfall which led to organic matter enrichment and anoxic conditions in the sediment. Furthermore, the results also evidence that the water currents in the area largely disperse the sewage outfall far from the source point.

The analyses of grain size-geochemistry and the biocoenoses show that the area of the Cigarras outfall diffusers is undergoing organic enrichment from domestic sewage outfall. Meiofaunal organisms (foraminifera) are responding to this effect, reducing in abundance and diversity of their living assemblages, changing their composition, and including mainly opportunistic species tolerant to excessive organic enrichment. The living foraminiferal assemblages clearly show that the meiobenthos are being affected by the Cigarras outfall diffusers. The poor to moderate EcoQS clearly highlighted the effect of the sewage outfall, confirming the high potential of benthic foraminifera as bio-indicators.

Supplementary Materials: The following supporting information can be downloaded at: https: //www.mdpi.com/article/10.3390/w15030405/s1, Figure S1. Shepard Diagram (1954) of sediments near the Cigarras outfall and control points in São Sebastião Channel, Figure S2. Values of TOC, S, N, C/S and C/N acquired in 2006, in the analyzed stations near the Cigarras submarine outfall. Legend: S.S.O.—sewage submarine outfall. The meaning of C/S (modified from http://www.ozcoasts.gov.au, accessed on 15 December 2022) and C/N values is also presented, Figure S3. Values of TOC, S, N, C/S and C/N acquired in 2007, in the analyzed stations near the Cigarras submarine outfall. Legend: S.S.O.—sewage submarine outfall. The meaning of C/S (modified from http://www.ozcoasts.gov.au, accessed on 15 December 2022) and C/N values is also presented, Figure S4. Values of TOC, S, N, C/S and C/N acquired in 2008, in the control stations in São Sebastião Channel. Legend: S.S.O. sewage submarine outfall. The meaning of C/S (modified from http://www.ozcoasts.gov.au, accessed on 15 December 2022) and C/N values is also presented, Figure S5. Ordered densities of living foraminifera in the years 2006, 2007 and 2008, Figure S6. Correlation of environmental parameters and the main foraminiferal species in 2006. Figure S7. Correlation of environmental parameters and the main foraminiferal species in 2007, Table S1: Geographical coordinates, hydrological data, Table S2: Geographical coordinates, grain size and geochemical results. Table S3: Cigarras 2006— Living Foraminifera - number of specimens, Table S4: Living assemblages density standardized for 10 mL and biotic parameters.

Author Contributions: Conceptualization, L.S.F. and W.D.; methodology, L.S.F. and W.D.; formal analysis, L.S.F., W.D., J.H., L.A.P., V.M.P.B., and M.V.A.M.; writing—original draft preparation, L.S.F., W.D., V.M.P.B., and M.V.A.M.; writing—review and editing, L.S.F., W.D., V.M.P.B., and M.V.A.M. All authors have read and agreed to the published version of the manuscript.

Water 2023, 15, 405 13 of 17

Funding: The authors also would like to thank the Fundação de Amparo à Pesquisa do Estado de São Paulo (FAPESP) for the funding that supported this research (processes #02/02611-2 -WD and #09/51031-8 WD). Luciana Filippos thanks the FAPESP for her MsD fellowship (process #08/50938-7). Virginia Martins thanks the Conselho Nacional de Desenvolvimento Científico e Tecnológico of Brazil, CNPq (project process # 302676/2019-8) and Fundação Carlos Chagas Filho de Amparo à Pesquisa (FAPERJ) do Estado do Rio de Janeiro, Brazil (process #E-26/202.927/2019) for the fellowships to support research.

Data Availability Statement: Data are available upon request.

Acknowledgments: The authors also thank the Fundação de Amparo à Pesquisa do Estado de São Paulo (FAPESP) for the funding that supported this research (processes #08/50938-7 WD and #09/51031-8 WD). Luciana Filippos thanks the FAPESP for her MsD fellowship (process #08/50938-7). Virginia Martins thanks the Conselho Nacional de Desenvolvimento Científico e Tecnológico of Brazil, CNPq (project process # 302676/2019-8) and Fundação Carlos Chagas Filho de Amparo à Pesquisa (FAPERJ) do Estado do Rio de Janeiro, Brazil (process #E-26/202.927/2019) for the fellowships to support research.

Conflicts of Interest: The authors declare no conflict of interest.

References

- Diaz, R.J.; Rosenberg, R. Spreading Dead Zones and Consequences for Marine Ecosystems. Science 2008, 321, 926–929. [CrossRef]
 [PubMed]
- 2. Yang, L.; Chang, W.-S.; Lo Huang, M.-N. Natural Disinfection of Wastewater in Marine Outfall Fields. *Water Res.* **2000**, *34*, 743–750. [CrossRef]
- 3. Werme, C.; Hunt, C.D. 2004 Outfall Monitoring Overview; Report ENQUAD 2005-16; Massachusetts Water Resources Authority: Boston, MA, USA, 2005; p. 88.
- 4. Marcellino, E.B.; Macedo, L.S. Emissários Submarinos: Critérios de Localização e Minimização de Impactos No Meio Marinho. In *Emissários Submarinos: Projeto, Avaliação de Impacto Ambiental e Monitoramento*; Lamparelli, C.C., Ortiz, J.P., Eds.; SMA: São Paulo, Brazil, 2006; pp. 43–57.
- 5. Berbel, G.B.; Favaro, D.I.; Braga, E.S. Impact of Harbour, Industry and Sewage on the Phosphorus Geochemistry of a Subtropical Estuary in Brazil. *Mar. Pollut. Bull.* **2015**, 93, 44–52. [CrossRef] [PubMed]
- Abessa, D.M.S.; Carr, R.S.; Rachid, B.R.F.; Sousa, E.C.P.M.; Hortelani, M.A.; Sarkis, J.E. Influence of a Brazilian Sewage Outfall on the Toxicity and Contamination of Adjacent Sediments. *Mar. Pollut. Bull.* 2005, 50, 875–885. [CrossRef]
- 7. Muniz, P.; da Silva, D.A.; Bícego, M.C.; Bromberg, S.; Pires-Vanin, A.M.S. Sewage Contamination in a Tropical Coastal Area (São Sebastião Channel, SP, Brazil). *Mar. Pollut. Bull.* **2015**, 99, 292–300. [CrossRef]
- 8. CETESB. Relatório Da Qualidade Das Águas Litorâneas Do Estado de São Paulo 2007; CETESB: São Paulo, Brazil, 2008; p. 294.
- 9. Carvalho, E.M.; Costa, R.A.; Aragão, A.J.; Carvalho, F.C.; Pereira, S.P.; de Sousa, O.V.; Vieira, R.H.S.d.F. Multiple Antibiotic-Resistance of Enterococcus Isolated from Coastal Water near an Outfall in Brazil. *Afr. J. Microbiol. Res.* **2014**, *8*, 1825–1831.
- 10. Roth, F.; Lessa, G.C.; Wild, C.; Kikuchi, R.K.P.; Naumann, M.S. Impacts of a High-Discharge Submarine Sewage Outfall on Water Quality in the Coastal Zone of Salvador (Bahia, Brazil). *Mar. Pollut. Bull.* **2016**, *106*, 43–48. [CrossRef]
- 11. Montone, R.C.; Bícego, M.C. Indicadores Químicos de Esgoto. In *Poluição Marinha*; Neto, J.A.B., Wallner-Kersanach, M., Patchineelam, S., Eds.; Interciência: Rio de Janeiro, Brazil, 2008; pp. 397–412.
- 12. Ortiz, J.P.; Braulio, A.; Yanes, J.P. Wastewater Marine Disposal through Outfalls on the Coast of São Paulo State Brazil: An Overview. *Rev. DAE* **2016**, *64*, 29–46. [CrossRef]
- 13. Lamparelli, C.C. Desafios Para o Licenciamento e Monitoramento Ambiental de Emissários: A Experiência de São Paulo. In *Emissários Submarinos: Projeto, Avaliação de Impacto Ambiental e Monitoramento*; Lamparelli, C.C., Ortiz, J.P., Eds.; SMA: São Paulo, Brazil, 2006; pp. 11–23.
- 14. CETESB. Relatório de Qualidade de Águas Litorâneas Do Estado de São Paulo—Balneabilidade Das Praias 2003; CETESB: São Paulo, Brazil, 2004; p. 59.
- 15. Marcellino, E.B. Sistematização Dos Projetos de Emissários Submarinos Da SABESP e Avaliação de Desempenho Através Do Modelo Computacional CORMIX. Master's Thesis, Escola Politécnica, Universidade de São Paulo, São Paulo, Brazil, 2000.
- 16. Furtado, V.V.; Filho, J.B.; Rodrigues, M.; Barcellos, R.L. *Aspectos Da Sedimentação No Canal de São Sebastião*; Instituto Ocenográfico da Universidade de São Paulo: São Paulo, Brazil, 1998.
- 17. Goodsell, P.J.; Underwood, A.J.; Chapman, M.G. Evidence Necessary for Taxa to Be Reliable Indicators of Environmental Conditions or Impacts. *Mar. Pollut. Bull.* **2009**, *58*, 323–331. [CrossRef] [PubMed]
- 18. Bouchet, V.M.; Alve, E.; Rygg, B.; Telford, R.J. Benthic Foraminifera Provide a Promising Tool for Ecological Quality Assessment of Marine Waters. *Ecol. Indic.* **2012**, 23, 66–75. [CrossRef]
- 19. Burone, L.; Venturini, N.; Sprechmann, P.; Valente, P.; Muniz, P. Foraminiferal Responses to Polluted Sediments in the Montevideo Coastal Zone, Uruguay. *Mar. Pollut. Bull.* **2006**, 52, 61–73. [CrossRef] [PubMed]

Water 2023, 15, 405 14 of 17

 El-Sabbagh, A.M.; Ibrahim, M.I.; Mostafa, A.R.; Al-Habshi, N.O.; Kireem, M.R.A. Benthic Foraminiferal Proxies for Pollution Monitoring in Al-Mukalla Coastal Area, Hadramout Governate, Republic of Yemen. J. Foraminifer. Res. 2016, 46, 369–392.
 [CrossRef]

- 21. Musco, M.; Cuttitta, A.; Bicchi, E.; Quinci, E.M.; Sprovieri, M.; Tranchida, G.; Giaramita, L.; Traina, A.; Manta, D.S.; Gherardi, S. Benthic Foraminifera as Bio-Indicators of Anthropogenic Impacts in Coastal Environments: Acqua Dei Corsari Area Case Study (Palermo, Italy). *Mar. Pollut. Bull.* 2017, 117, 75–87. [CrossRef] [PubMed]
- 22. Mojtahid, M.; Jorissen, F.; Pearson, T.H. Comparison of Benthic Foraminiferal and Macrofaunal Responses to Organic Pollution in the Firth of Clyde (Scotland). *Mar. Pollut. Bull.* **2008**, *56*, 42–76. [CrossRef]
- 23. Teodoro, A.C.; Duleba, W.; Gubitoso, S.; Prada, S.M.; Lamparelli, C.C.; Bevilacqua, J.E. Analysis of Foraminifera Assemblages and Sediment Geochemical Properties to Characterise the Environment near Araçá and Saco Da Capela Domestic Sewage Submarine Outfalls of São Sebastião Channel, São Paulo State, Brazil. *Mar. Pollut. Bull.* 2010, 60, 536–553. [CrossRef]
- 24. Melis, R.; Celio, M.; Bouchet, V.M.; Varagona, G.; Bazzaro, M.; Crosera, M.; Pugliese, N. Seasonal Response of Benthic Foraminifera to Anthropogenic Pressure in Two Stations of the Gulf of Trieste (Northern Adriatic Sea, Italy): The Marine Protected Area of Miramare versus the Servola Water Sewage Outfall. *Mediterr. Mar. Sci.* 2019, 20, 120–141. [CrossRef]
- 25. Ernst, S.R.; Morvan, J.; Geslin, E.; Le Bihan, A.; Jorissen, F.J. Benthic Foraminiferal Response to Experimentally Induced Erika Oil Pollution. *Mar. Micropaleontol.* **2006**, *61*, 76–93. [CrossRef]
- 26. Moodley, L.; Boschker, H.T.S.; Middelburg, J.J.; Pel, R.; Herman, P.M.J.; De Deckere, E.; Heip, C.H.R. Ecological Significance of Benthic Foraminifera: 13C Labelling Experiments. *Mar. Ecol. Prog. Ser.* **2000**, 202, 289–295. [CrossRef]
- Nomaki, H.; Ogawa, N.O.; Ohkouchi, N.; Suga, H.; Toyofuku, T.; Shimanaga, M.; Nakatsuka, T.; Kitazato, H. Benthic Foraminifera as Trophic Links between Phytodetritus and Benthic Metazoans: Carbon and Nitrogen Isotopic Evidence. Mar. Ecol. Prog. Ser. 2008, 357, 153–164. [CrossRef]
- 28. Chronopoulou, P.-M.; Salonen, I.; Bird, C.; Reichart, G.-J.; Koho, K.A. Metabarcoding Insights into the Trophic Behavior and Identity of Intertidal Benthic Foraminifera. *Front. Microbiol.* **2019**, *10*, 1169. [CrossRef]
- 29. Bouchet, V.; Seuront, L. Strength May Lie in Numbers: Intertidal Foraminifera Non-Negligible Contribution to Surface Sediment Reworking. *Open J. Mar. Sci.* **2020**, *10*, 131–140. [CrossRef]
- 30. Deldicq, N.; Seuront, L.; Bouchet, V.M. Inter-Specific and Inter-Individual Trait Variability Matter in Surface Sediment Reworking Rates of Intertidal Benthic Foraminifera. *Mar. Biol.* **2021**, *168*, 1–12. [CrossRef]
- 31. O'Brien, P.A.; Polovodova Asteman, I.; Bouchet, V.M. Benthic Foraminiferal Indices and Environmental Quality Assessment of Transitional Waters: A Review of Current Challenges and Future Research Perspectives. *Water* **2021**, *13*, 1898. [CrossRef]
- 32. Francescangeli, F.; Quijada, M.; Du Châtelet, E.A.; Frontalini, F.; Trentesaux, A.; Billon, G.; Bouchet, V.M.P. Multidisciplinary Study to Monitor Consequences of Pollution on Intertidal Benthic Ecosystems (Hauts de France, English Channel, France): Comparison with Natural Areas. *Mar. Environ. Res.* **2020**, *160*, 105034. [CrossRef]
- 33. Du Châtelet, É.A.; Debenay, J.-P.; Soulard, R. Foraminiferal Proxies for Pollution Monitoring in Moderately Polluted Harbors. *Environ. Pollut.* **2004**, *127*, 27–40. [CrossRef]
- 34. Geslin, E.; Debenay, J.-P.; Duleba, W.; Bonetti, C. Morphological Abnormalities of Foraminiferal Tests in Brazilian Environments: Comparison between Polluted and Non-Polluted Areas. *Mar. Micropaleontol.* **2002**, *45*, 151–168. [CrossRef]
- 35. Leorri, E.; Cearreta, A.; Irabien, M.J.; Yusta, I. Geochemical and Microfaunal Proxies to Assess Environmental Quality Conditions during the Recovery Process of a Heavily Polluted Estuary: The Bilbao Estuary Case (N. Spain). *Sci. Total Environ.* **2008**, 396, 12–27. [CrossRef] [PubMed]
- 36. Bouchet, V.M.; Debenay, J.-P.; Sauriau, P.-G.; Radford-Knoery, J.; Soletchnik, P. Effects of Short-Term Environmental Disturbances on Living Benthic Foraminifera during the Pacific Oyster Summer Mortality in the Marennes-Oléron Bay (France). *Mar. Environ. Res.* 2007, 64, 358–383. [CrossRef]
- 37. Dubois, A.; Barras, C.; Pavard, J.-C.; Donnay, A.; Béatrix, M.; Bouchet, V.M. Distribution Patterns of Benthic Foraminifera in Fish Farming Areas (Corsica, France): Implications for the Implementation of Biotic Indices in Biomonitoring Studies. *Water* **2021**, *13*, 2821. [CrossRef]
- 38. Zalesny, E.R. Foraminiferal Ecology of Santa Monica Bay, California. Micropaleontology 1959, 5, 101–126. [CrossRef]
- 39. Duleba, W.; Teodoro, A.C.; Debenay, J.-P.; Martins, M.V.A.; Gubitoso, S.; Pregnolato, L.A.; Lerena, L.M.; Prada, S.M.; Bevilacqua, J.E. Environmental Impact of the Largest Petroleum Terminal in SE Brazil: A Multiproxy Analysis Based on Sediment Geochemistry and Living Benthic Foraminifera. *PLoS ONE* **2018**, *13*, e0191446. [CrossRef] [PubMed]
- Popadić, A.; Vidović, J.; Ćosović, V.; Medaković, D.; Dolenec, M.; Felja, I. Impact Evaluation of the Industrial Activities in the Bay of Bakar (Adriatic Sea, Croatia): Recent Benthic Foraminifera and Heavy Metals. *Mar. Pollut. Bull.* 2013, 76, 333–348. [CrossRef] [PubMed]
- 41. He, X.; Sutherland, T.F.; Pawlowski, J.; Abbott, C.L. Responses of Foraminifera Communities to Aquaculture-Derived Organic Enrichment as Revealed by Environmental DNA Metabarcoding. *Mol. Ecol.* **2019**, *28*, 1138–1153. [CrossRef] [PubMed]
- 42. Bouchet, V.M.; Deldicq, N.; Baux, N.; Dauvin, J.-C.; Pezy, J.-P.; Seuront, L.; Méar, Y. Benthic Foraminifera to Assess Ecological Quality Statuses: The Case of Salmon Fish Farming. *Ecol. Indic.* **2020**, *117*, 106607. [CrossRef]
- 43. Sabean, J.A.R.; Scott, D.B.; Lee, K.; Venosa, A.D. Monitoring Oil Spill Bioremediation Using Marsh Foraminifera as Indicators. *Mar. Pollut. Bull.* **2009**, *59*, 352–361. [CrossRef]

Water 2023, 15, 405 15 of 17

44. Denoyelle, M.; Jorissen, F.J.; Martin, D.; Galgani, F.; Miné, J. Comparison of Benthic Foraminifera and Macrofaunal Indicators of the Impact of Oil-Based Drill Mud Disposal. *Mar. Pollut. Bull.* **2010**, *60*, 2007–2021. [CrossRef]

- 45. Barras, C.; Jorissen, F.J.; Labrune, C.; Andral, B.; Boissery, P. Live Benthic Foraminiferal Faunas from the French Mediterranean Coast: Towards a New Biotic Index of Environmental Quality. *Ecol. Indic.* **2014**, *36*, 719–743. [CrossRef]
- 46. Bouchet, V.M.; Frontalini, F.; Francescangeli, F.; Sauriau, P.-G.; Geslin, E.; Martins, M.V.A.; Almogi-Labin, A.; Avnaim-Katav, S.; Di Bella, L.; Cearreta, A. Indicative Value of Benthic Foraminifera for Biomonitoring: Assignment to Ecological Groups of Sensitivity to Total Organic Carbon of Species from European Intertidal Areas and Transitional Waters. *Mar. Pollut. Bull.* 2021, 164, 112071. [CrossRef]
- 47. Alve, E.; Korsun, S.; Schönfeld, J.; Dijkstra, N.; Golikova, E.; Hess, S.; Husum, K.; Panieri, G. Foram-AMBI: A Sensitivity Index Based on Benthic Foraminiferal Faunas from North-East Atlantic and Arctic Fjords, Continental Shelves and Slopes. *Mar. Micropaleontol.* 2016, 122, 1–12. [CrossRef]
- 48. Alve, E.; Hess, S.; Bouchet, V.M.; Dolven, J.K.; Rygg, B. Intercalibration of Benthic Foraminiferal and Macrofaunal Biotic Indices: An Example from the Norwegian Skagerrak Coast (NE North Sea). *Ecol. Indic.* **2019**, *96*, 107–115. [CrossRef]
- 49. Jorissen, F.; Nardelli, M.P.; Almogi-Labin, A.; Barras, C.; Bergamin, L.; Bicchi, E.; El Kateb, A.; Ferraro, L.; McGann, M.; Morigi, C. Developing Foram-AMBI for Biomonitoring in the Mediterranean: Species Assignments to Ecological Categories. *Mar. Micropaleontol.* **2018**, 140, 33–45. [CrossRef]
- 50. Barcellos, R.L.; Furtado, V.V. Processo sedimentar atual e a distribuição de carbono e nitrogênio orgânicos no Canal de São Sebastião (SP) e plataforma continental interna adjacente. *Rev. Bras. Oceanogr.* **1999**, *47*, 207–221. [CrossRef]
- 51. Furtado, V.V. Sedimentação Quaternária No Canal de São Sebastião. Publicação Espec. Inst. Ocean. USP 1995, 11, 27–35.
- 52. Castro-Filho, B.M.; Miranda, L.B.; Silva, L.S.; Pereira, A.F.; Coelho, A.L. Processos Físicos: Hidrografia, Circulação e Transporte. In *Oceanografia de um Ecossistema Subtropical: Plataforma de São Sebastião, SP*; Pires-Vanin, A.M.S., Ed.; Edusp: São Paulo, Brazil, 2008; pp. 59–121.
- 53. CETESB. Relatório de Monitoramento de Emissários Submarinos; CETESB: São Paulo, Brazil, 2007; p. 106.
- 54. SABESP. Relatório de Caracterização Do Sistema de Tratamento e Disposição Final de Esgotos Da Praia Das Cigarras, Município de São Sebastião, SP; SABESP: São Paulo, Brazil, 2006.
- Bernhard, J.M. Distinguishing Live from Dead Foraminifera: Methods Review and Proper Applications. Micropaleontology 2000, 46, 38–46.
- 56. Schönfeld, J.; Alve, E.; Geslin, E.; Jorissen, F.; Korsun, S.; Spezzaferri, S. The FOBIMO (FOraminiferal BIo-MOnitoring) Initiative—
 Towards a Standardised Protocol for Soft-Bottom Benthic Foraminiferal Monitoring Studies. *Mar. Micropaleontol.* **2012**, 94, 1–13.

 [CrossRef]
- 57. Suguio, K. Introdução à Sedimentologia; Edusp: São Paulo, Brazil, 1973.
- 58. Wentworth, C.K. A Scale of Grade and Class Terms for Clastic Sediments. J. Geol. 1922, 30, 377–392. [CrossRef]
- 59. Shepard, F.P. Nomenclature Based on Sand-Silt-Clay Ratios. J. Sediment. Res. 1954, 24, 151–158.
- 60. Gross, M.G. Carbon Determinations. In *Procedures in Sedimentary Petrology*; Carver, R.G., Ed.; John Wiley & Sons: Hoboken, NJ, USA, 1971; pp. 573–596.
- 61. Larsonneur, C. La Cartographie Des Dépôts Meubles Sur Le Plateau Continental Français: Méthode Mise Au Point et Utilisée En Manche. *J. Rech. Oceanogr.* **1977**, *2*, 33–39.
- 62. Schroder-Adams, C.; Scott, D.B.; Medioli, F.S. Can Smaller Benthic Foraminifera Be Ignored in Paleoenvironmental Analyses? *J. Foraminifer. Res.* **1987**, 17, 101–105. [CrossRef]
- 63. Scott, D.B.; Medioli, F.S.; Schaffer, C. Monitoring in Coastal Environments Using Foraminifera and Thecamoebian Indicators; Cambridge University Press: Cambridge, UK, 2001.
- 64. Fatela, F.; Taborda, R. Confidence Limits of Species Proportions in Microfossil Assemblages. *Mar. Micropaleontol.* **2002**, 45, 169–174. [CrossRef]
- 65. Cushman, J.A. The Foraminifera of the Atlantic Ocean. Part IV. Lagenidae. In *Bulletin of United States National Museum*; Smithsonian Institution Press: Washington, DC, USA, 1923.
- Cushman, J.A. The Foraminifera of the Atlantic Ocean. Part VI. Miliolidae, Ophtalmidiidae and Fischerinidae. In Bulletin of United States National Museum; Smithsonian Institution Press: Washington, DC, USA, 1929.
- 67. Cushman, J.A. The Foraminifera of the Atlantic Ocean. Part VII. Nonionidae, Camerinidae, Peneroplidae and Alveolinellidae. In *Bulletin of United States National Museum*; Smithsonian Institution Press: Washington, DC, USA, 1930.
- 68. Cushman, J.A. The Foraminifera of the Atlantic Ocean. Part VIII. Rotaliidae, Amphisteginidae, Calcarinidae, Cymbaloporetiidae, Globorotaliidae, Anomalinidae, Planorbulin-Idae, Rupertiidae and Homotremidae. In *Bulletin of United States National Museum*; Smithsonian Institution Press: Washington, DC, USA, 1931.
- 69. Loeblich, A.R.; Tappan, H. Protista. In *Treatise on Invertebrate Paleontology*; Moore, R.C., Ed.; The University of Kansas Press: New York, NY, USA, 1964; pp. 390–510.
- 70. Loeblich, A.R.; Tappan, H. Foraminiferal Genera and Their Classification; Van Nostrand: New York, NY, USA, 1988; Volume 1.
- 71. Boltovskoy, E.; Giussani, G.; Watanabe, S.; Wright, R.C. *Atlas of Benthic Shelf Foraminifera of the Southwest Atlantic*; Springer Science & Business Media: Berlin/Heidelberg, Germany, 1980.
- 72. Hayward, B.W.; Le Coze, F.; Vandepitte, L.; Vanhoorne, B. Foraminifera in the World Register of Marine Species (Worms) Taxonomic Database. *J. Foraminifer. Res.* **2020**, *50*, 291–300. [CrossRef]

Water 2023, 15, 405

73. Hohenegger, J.; Martins, M.V.A.; Frontalini, F. Methods Relieving Comparison of Living and Death Assemblages. *Micropaleontology* **2018**, *64*, 255–267. [CrossRef]

- 74. Shannon, C.E.; Weaver, W. The Mathematical Theory of Communication; University of Illinois Press: Urbana, IL, USA, 1948.
- 75. Pielou, E.C. An Introduction to Mathematical Ecology; John Wiley & Sons: New York, NY, USA, 1969.
- 76. Krebs, C.J. Ecological Methodology; Addison Wesley Longman: Menlo Park, CA, USA, 1999.
- 77. Murray, J. Ecology and Applications of Benthic Foraminifera; Cambridge University Press: Cambridge, UK, 2006.
- 78. Bouchet, V.M.; Goberville, E.; Frontalini, F. Benthic Foraminifera to Assess Ecological Quality Statuses in Italian Transitional Waters. *Ecol. Indic.* **2018**, *84*, 130–139. [CrossRef]
- 79. Peres-Neto, P.R.; Jackson, D.A. How Well Do Multivariate Data Sets Match? The Advantages of a Procrustean Superimposition Approach over the Mantel Test. *Oecologia* **2001**, *129*, 169–178. [CrossRef]
- 80. Sokla, R.R.; Rohlf, F.J. *Biometry: The Principles and Practice of Statistics in Biological Research*, 3rd ed.; W.H. Freeman and Co.: New York, NY, USA, 1995.
- 81. De-la-Ossa-Carretero, J.A.; Del-Pilar-Ruso, Y.; Giménez-Casalduero, F.; Sánchez-Lizaso, J.L. Testing BOPA Index in Sewage Affected Soft-Bottom Communities in the North-Western Mediterranean. *Mar. Pollut. Bull.* **2009**, *58*, 332–340. [CrossRef]
- 82. Yokoyama, H.; Abo, K.; Ishihi, Y. Quantifying Aquaculture-Derived Organic Matter in the Sediment in and around a Coastal Fish Farm Using Stable Carbon and Nitrogen Isotope Ratios. *Aquaculture* **2006**, 254, 411–425. [CrossRef]
- 83. Pregnolato, L.A. Influência de Efluentes Petroquímicos Nos Sedimentos e Carapaças de Foraminíferos No Polo Atalaia, SE (Brasil). Master's Thesis, Universidade de São Paulo, São Paulo, Brazil, 2018.
- 84. Gubitoso, S.; Duleba, W.; Teodoro, A.C.; Prada, S.M.; Rocha, M.M.; Lamparelli, C.C.; Bevilacqua, J.E.; Moura, D.O. Estudo Geoambiental Da Região Circunjacente Ao Emissário Submarino de Esgoto Do Araçá, São Sebastião, SP. *Rev. Bras. Geociênc.* **2008**, *38*, 467–475. [CrossRef]
- 85. Hedges, J.I.; Keil, R.G. Sedimentary Organic Matter Preservation: An Assessment and Speculative Synthesis. *Mar. Chem.* **1995**, 49, 81–115. [CrossRef]
- 86. Burone, L.; Valente, P.; Pires-Vanin, A.M.S.; Sousa, S.H.d.M.; Mahiques, M.M.; Braga, E. Benthic Foraminiferal Variability on a Monthly Scale in a Subtropical Bay Moderately Affected by Urban Sewage. *Sci. Mar.* **2007**, *71*, 775–792. [CrossRef]
- 87. Schafer, C.T.; Collins, E.S.; Smith, J.N. Relationship of Foraminifera and Thecamoebian Distributions to Sediments Contaminated by Pulp Mill Effluent: Saguenay Fiord, Quebec, Canada. *Mar. Micropaleontol.* **1991**, *17*, 255–283. [CrossRef]
- 88. Martins, M.V.A.; Zaaboub, N.; Aleya, L.; Frontalini, F.; Pereira, E.; Miranda, P.; Mane, M.; Rocha, F.; Laut, L.; Bour, M.E. Environmental Quality Assessment of Bizerte Lagoon (Tunisia) Using Living Foraminifera Assemblages and a Multiproxy Approach. *PLoS ONE* **2015**, *10*, e0137250. [CrossRef] [PubMed]
- 89. Martins, M.V.A.; Silva, F.; Laut, L.L.M.; Frontalini, F.; Clemente, I.M.M.M.; Miranda, P.; Figueira, R.; Sousa, S.H.M.; Dias, J.M.A. Response of Benthic Foraminifera to Organic Matter Quantity and Quality and Bioavailable Concentrations of Metals in Aveiro Lagoon (Portugal). *PLoS ONE* **2015**, *10*, e0118077. [CrossRef]
- 90. Martins, M.V.A.; Helali, M.A.; Zaaboub, N.; Boukef-BenOmrane, I.; Frontalini, F.; Reis, D.; Portela, H.; Clemente, I.M.M.M.; Nogueira, L.; Pereira, E. Organic Matter Quantity and Quality, Metals Availability and Foraminiferal Assemblages as Environmental Proxy Applied to the Bizerte Lagoon (Tunisia). *Mar. Pollut. Bull.* 2016, 105, 161–179. [CrossRef] [PubMed]
- 91. Martins, M.V.A.; Hohenegger, J.; Martínez-Colón, M.; Frontalini, F.; Bergamashi, S.; Laut, L.; Belart, P.; Mahiques, M.; Pereira, E.; Rodrigues, R.; et al. Ecological Quality Status of the NE Sector of the Guanabara Bay (Brazil): A Case of Living Benthic Foraminiferal Resilience. *Mar. Pollut. Bull.* 2020, 158, 111449. [CrossRef]
- 92. Raposo, D.; Laut, V.; Clemente, I.; Martins, V.; Frontalini, F.; Silva, F.; Lorini, M.L.; Fortes, R.; Laut, L. Recent Benthic Foraminifera from the Itaipu Lagoon, Rio de Janeiro (Southeastern Brazil). *Check List* **2016**, *12*, 1959. [CrossRef]
- 93. Bradshaw, J.S. Laboratory Experiments on the Ecology of Foraminifera. Cushman Found. Foram. Res. Contr. 1961, 12, 87–106.
- 94. Murray, J. Ecology and Paleoecology of Benthic Foraminifera; Longman Scientific and Technical: London, UK, 1991.
- 95. Kitazato, H. Foraminiferal Microhabitats in Four Marine Environments around Japan. *Mar. Micropaleontol.* **1994**, 24, 29–41. [CrossRef]
- 96. Cearreta, A.; Irabien, M.J.; Leorri, E.; Yusta, I.; Quintanilla, A.; Zabaleta, A. Environmental Transformation of the Bilbao Estuary, N. Spain: Microfaunal and Geochemical Proxies in the Recent Sedimentary Record. *Mar. Pollut. Bull.* **2002**, 44, 487–503. [CrossRef]
- 97. Vilela, C.G.; Batista, D.S.; Batista-Neto, J.A.; Crapez, M.; Mcallister, J.J. Benthic Foraminifera Distribution in High Polluted Sediments from Niterói Harbor (Guanabara Bay), Rio de Janeiro, Brazil. *An. Acad. Bras. Ciênc.* **2004**, *76*, 161–171. [CrossRef] [PubMed]
- 98. Le Cadre, V.; Debenay, J.-P. Morphological and Cytological Responses of Ammonia (Foraminifera) to Copper Contamination: Implication for the Use of Foraminifera as Bioindicators of Pollution. *Environ. Pollut.* **2006**, *143*, 304–317. [CrossRef]
- 99. Frontalini, F.; Armynot du Châtelet, E.; Debenay, J.P.E.; Coccioni, R.; Bancalà, G. Benthic Foraminifera in Coastal Lagoons: Distributional Patterns and Biomonitoring Implications. In *Lagoons: Biology, Management and Environmental Impact*; Friedman, A.G., Ed.; Nova Science Publishers: New York, NY, USA, 2011; pp. 39–72.
- 100. Poag, C.W. The Foraminiferal Community of San Antonio Bay. In *Shell Dredging and Its Influence on Gulf Coast Environments*; Bouma, A.H., Ed.; Gulf Publication: Houston, TX, USA, 1976; pp. 304–336.

Water 2023, 15, 405 17 of 17

101. Debenay, J.-P.; Marchand, C.; Molnar, N.; Aschenbroich, A.; Meziane, T. Foraminiferal Assemblages as Bioindicators to Assess Potential Pollution in Mangroves Used as a Natural Biofilter for Shrimp Farm Effluents (New Caledonia). *Mar. Pollut. Bull.* **2015**, 93, 103–120. [CrossRef] [PubMed]

- 102. Alves Martins, M.V.A.; Hohenegger, J.; Frontalini, F.; Sequeira, C.; Miranda, P.; Rodrigues, M.A.d.C.; Duleba, W.; Laut, L.; Rocha, F. Foraminifera check list and the main species distribution in the Aveiro lagoon and adjacent continental shelf (Portugal). *J. Sediment. Environ.* 2019, 4, 1–52. [CrossRef]
- 103. Raposo, D.; Clemente, I.; Figueiredo, M.; Vilar, A.; Lorini, M.L.; Frontalini, F.; Martins, V.; Belart, P.; Fontana, L.; Habib, R. Benthic Foraminiferal and Organic Matter Compounds as Proxies of Environmental Quality in a Tropical Coastal Lagoon: The Itaipu Lagoon (Brazil). *Mar. Pollut. Bull.* 2018, 129, 114–125. [CrossRef]
- 104. Martins, M.V.A.; Hohenegger, J.; Frontalini, F.; Dias, J.M.A.; Geraldes, M.C.; Rocha, F. Dissimilarity between Living and Dead Benthic Foraminiferal Assemblages in the Aveiro Continental Shelf (Portugal). *PLoS ONE* **2019**, *14*, e0209066. [CrossRef]
- 105. Murray, J.; Alve, E. Benthic Foraminifera as Indicators of Environmental Change: Marginal-Marine, Shelf and Upper-Slope Environments. In *Quaternary Environmental Micropalaeontology*; Haslett, S.K., Ed.; Hodder Arnold: London, UK, 2002; pp. 59–90.
- 106. Debenay, J.-P.; Duleba, W.; Bonetti, C.; De Melo E Souza, S.H.; Eichler, B.B. Pararotalia Cananeiaensis n. Sp.: Indicator of Marine Influence and Water Circulation in Brazilian Coastal and Paralic Environments. *J. Foraminifer. Res.* **2001**, *31*, 152–163. [CrossRef]
- 107. Duleba, W.; Debenay, J.-P. Hydrodynamic Circulation in the Estuaries of Estação Ecológica Juréia-Itatins, Brazil, Inferred from Foraminifera and Thecamoebian Assemblages. *J. Foraminifer. Res.* **2003**, 33, 62–93. [CrossRef]
- 108. Borja, Á.; Muxika, I.; Franco, J. Long-Term Recovery of Soft-Bottom Benthos Following Urban and Industrial Sewage Treatment in the Nervión Estuary (Southern Bay of Biscay). *Mar. Ecol. Prog. Ser.* **2006**, *313*, 43–55. [CrossRef]
- 109. Arévalo, R.; Pinedo, S.; Ballesteros, E. Changes in the Composition and Structure of Mediterranean Rocky-Shore Communities Following a Gradient of Nutrient Enrichment: Descriptive Study and Test of Proposed Methods to Assess Water Quality Regarding Macroalgae. *Mar. Pollut. Bull.* 2007, 55, 104–113. [CrossRef] [PubMed]
- 110. El Kateb, A.; Stalder, C.; Martínez-Colón, M.; Mateu-Vicens, G.; Francescangeli, F.; Coletti, G.; Stainbank, S.; Spezzaferri, S. Foraminiferal-Based Biotic Indices to Assess the Ecological Quality Status of the Gulf of Gabes (Tunisia): Present Limitations and Future Perspectives. *Ecol. Indic.* **2020**, *111*, 105962. [CrossRef]

Disclaimer/Publisher's Note: The statements, opinions and data contained in all publications are solely those of the individual author(s) and contributor(s) and not of MDPI and/or the editor(s). MDPI and/or the editor(s) disclaim responsibility for any injury to people or property resulting from any ideas, methods, instructions or products referred to in the content.