

Global scale assessment of riverscape effects on floodplain urbanization

Fanny Bourgeau, Barbara Belletti, Fanny Colas, Lise Vaudor, Hervé Piégay

▶ To cite this version:

Fanny Bourgeau, Barbara Belletti, Fanny Colas, Lise Vaudor, Hervé Piégay. Global scale assessment of riverscape effects on floodplain urbanization. River Health: Assessment to Restoration, Oct 2023, Varanasi, India. . hal-04295270

HAL Id: hal-04295270 https://hal.science/hal-04295270

Submitted on 20 Nov 2023

HAL is a multi-disciplinary open access archive for the deposit and dissemination of scientific research documents, whether they are published or not. The documents may come from teaching and research institutions in France or abroad, or from public or private research centers. L'archive ouverte pluridisciplinaire **HAL**, est destinée au dépôt et à la diffusion de documents scientifiques de niveau recherche, publiés ou non, émanant des établissements d'enseignement et de recherche français ou étrangers, des laboratoires publics ou privés.



Distributed under a Creative Commons Attribution 4.0 International License







on floodplain urbanization



F. Bourgeau^{a,c}, B. Belletti^b, F. Colas^c, L. Vaudor^a, H. Piégay^a

1. Research context and objectives

68% of the worldwide population will be urban by 2050¹ and floodplains are home to many expanding cities. Urbanization process alters these vulnerable ecosystems², yet the impacts worldwide are not known. The GloUrb project aims to :

- Characterize the range of floodplain urbanization patterns over the last 40 years,
- Assess socio-environmental consequences of changes induced by floodplain urbanization

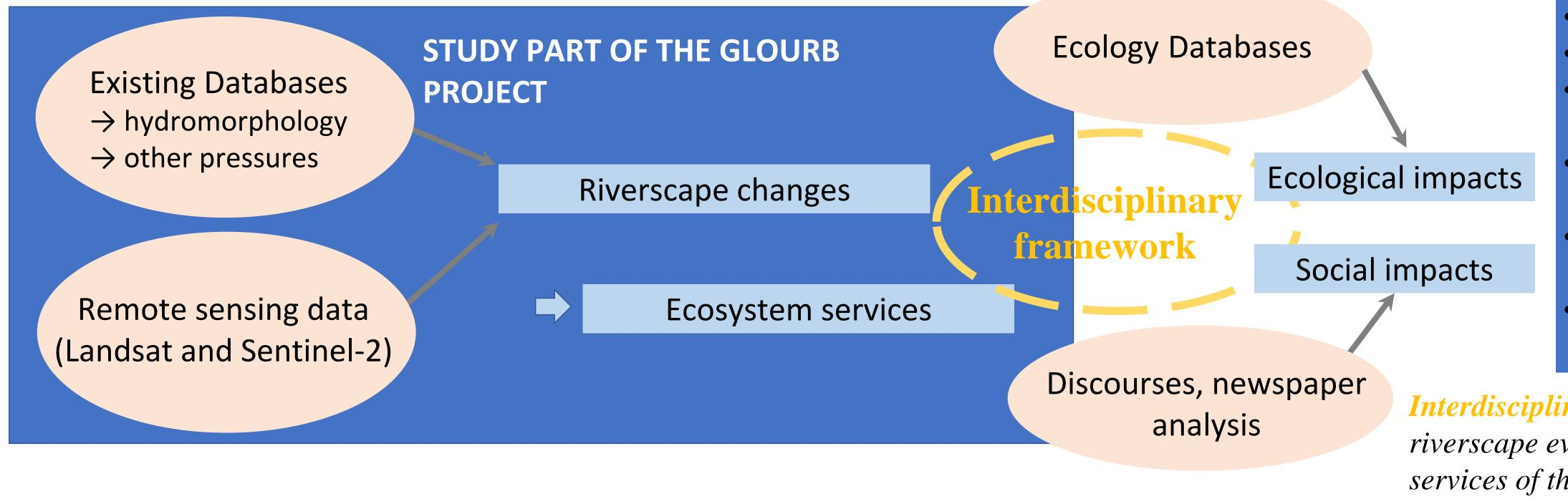
The present contribution focuses on the **riverspace effects** of the urbanization on the floodplains and its consequence in terms of ecological functions and services

Key-words :

Global urbanization, floodplain, riverscape changes

2. Structuration of *GloUrb*





OUTPUTS

- Typology of floodplain urban patterns Typology of riverscape changes
- Trends / particularities in urbanization pressures
- Relevant landscape indicators to monitor urban impacts on rivers
- Effects on biodiversity and society \rightarrow **Ecosystem functions and services**
- Recommendations for improving status or promoting sustainable management

Interdisciplinary framework : making the link between riverscape evolution, ecological and social functions and services of the floodplains

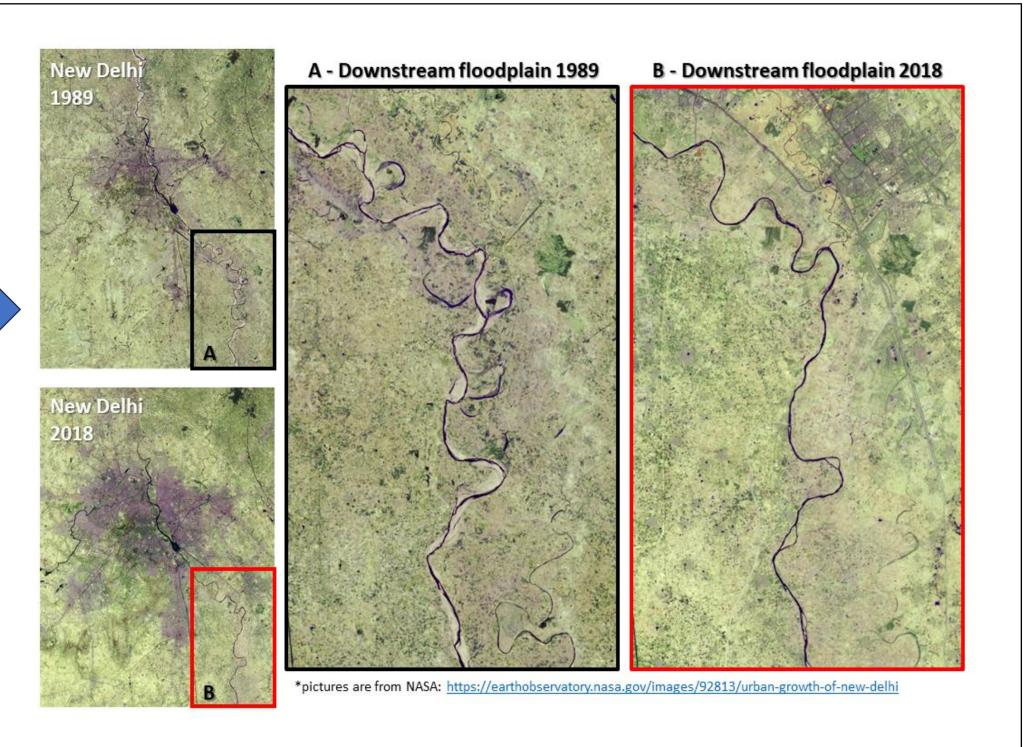
3. Strategy to assess riverscape changes

Objectives :

- Assess riverscape changes in time and space for each site
- Detect tendencies or local effects of the urbanization
- Draw up a typology of riverscape changes and their

4. Focus on two study sites

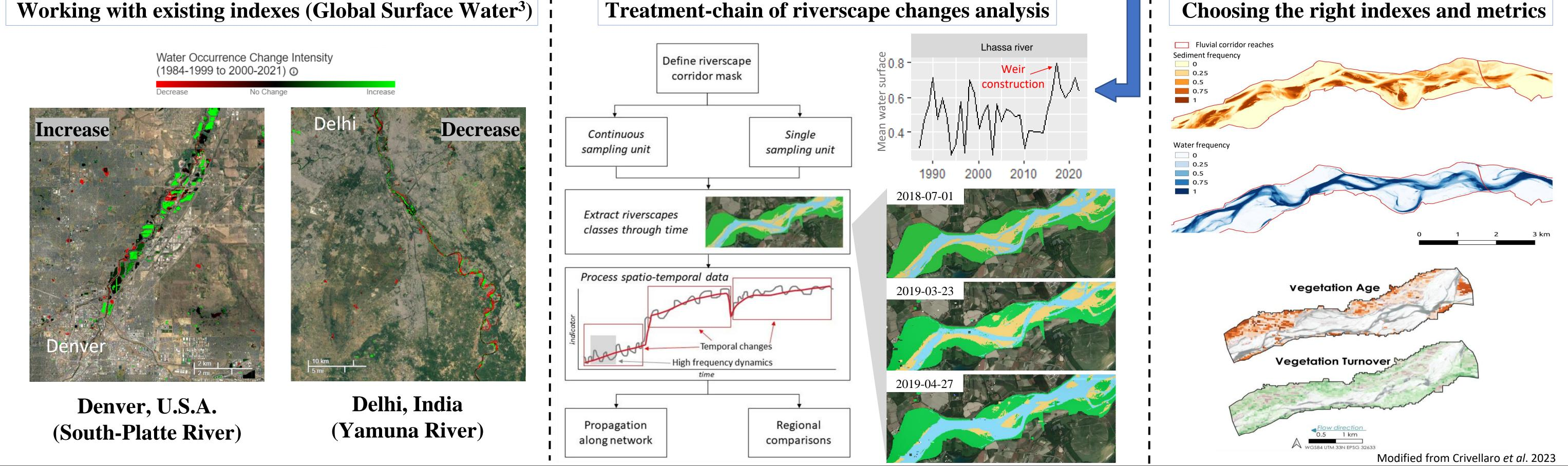
Downstream effects of change in channel planform (sand bars and floodplain wetlands) due to sand mining



effects on ecosystem functions and services

Method :

- Working with existing indexes to determine if the riverscape modification is absent / medium / major on 300 cities and river corridor
- On 50 selected cities, working with remotely sensed ii) data (from Landsat and Sentinel-2 images, 30-10m resolution): from the extraction of riverscapes classes, analyzing their evolution in time and space

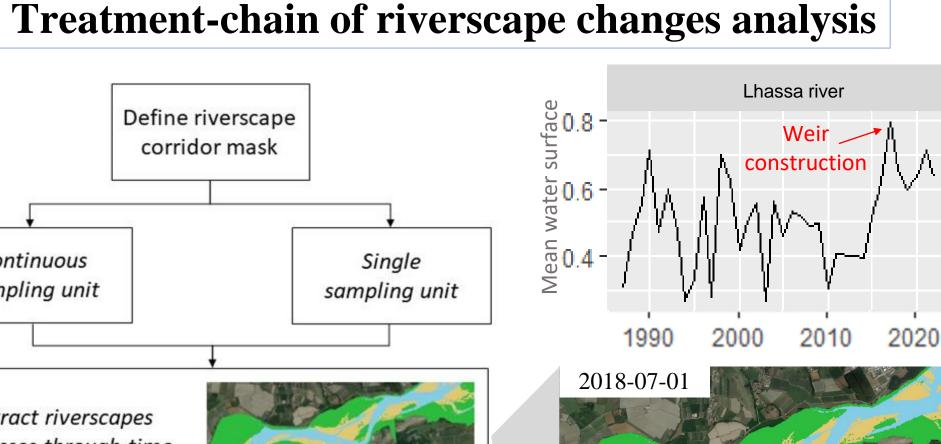


in New Delhi, India (Yamuna River)

Braided planform shriking due to progressive diking in Lhassa, China (Lhassa River)







Choosing the right indexes and metrics

References

- 1. United Nations. World urbanization prospects: 2018 : highlights. (2019).
- 2. Vörösmarty, C. J. et al. Global threats to human water security and river biodiversity. Nature 467, 555–561 (2010).
- 3. Pekel, J.-F., Cottam, A., Gorelick, N. & Belward, A. S. High-resolution mapping of global surface water and its long-term changes. Nature 540, 418-422 (2016).
- 4. Crivellaro M. Bertoldi W., Belletti B., Piégay H., Zolezzi G. High temporal resolution remote sensing improves riparian vegetation dynamics' investigation and the definition of biogeomorphic controls. ICFS 2023



This work is funded by the French National Research Agency (ANR) (Project GloUrb n° ANR-22-CE03-0005). It is also cofunded by the Labex IMU (ANR-10-LABX-0088) and the EUR H2O'Lyon (ANR-17-EURE-0018) of Université de Lyon, within the programme 'Investissements d'Avenir' operated by ANR