

Alluvial aquifer modeling with MODFLOW in the case of a well-field facing global change (AUVERWATCH Project)

Jordan Labbe, Hélène Celle, Pierre Nevers, Victor Klaba, Jean-Luc Devidal, Marie-Laure Clauzet, Gilles Mailhot

▶ To cite this version:

Jordan Labbe, Hélène Celle, Pierre Nevers, Victor Klaba, Jean-Luc Devidal, et al.. Alluvial aquifer modeling with MODFLOW in the case of a well-field facing global change (AUVERWATCH Project). The International Association of Hydrogeologists, IAH2023, Sep 2023, Cap Town, South Africa. hal-04274181

HAL Id: hal-04274181 https://hal.science/hal-04274181v1

Submitted on 7 Nov 2023

HAL is a multi-disciplinary open access archive for the deposit and dissemination of scientific research documents, whether they are published or not. The documents may come from teaching and research institutions in France or abroad, or from public or private research centers. L'archive ouverte pluridisciplinaire **HAL**, est destinée au dépôt et à la diffusion de documents scientifiques de niveau recherche, publiés ou non, émanant des établissements d'enseignement et de recherche français ou étrangers, des laboratoires publics ou privés.

Public Domain





Alluvial aquifer modelling with MODFLOW in the case of a well-field facing global change (AUVERWATCH project)




Cap Town, September 21st 2023

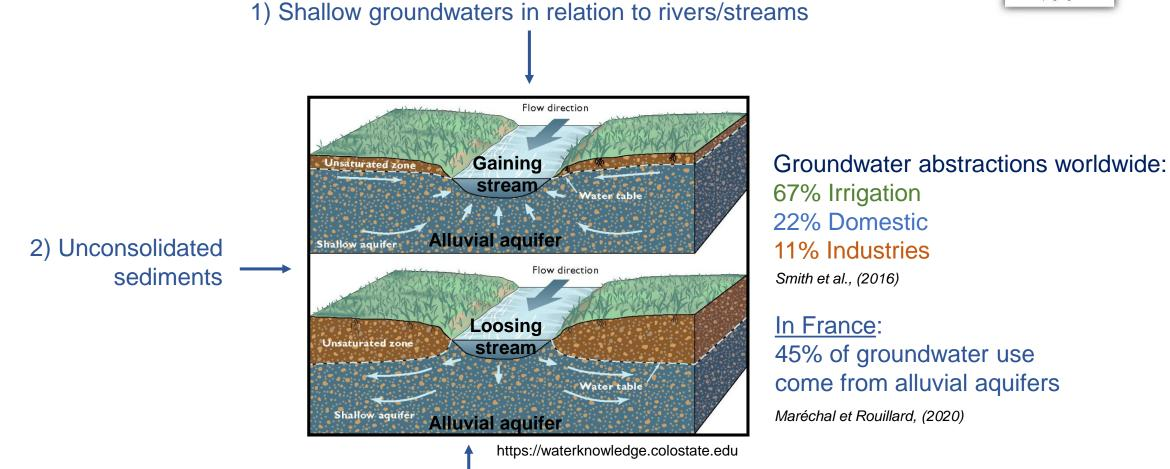
<u>Jordan Labbe</u>, Hélène Celle, Pierre Nevers, Victor Klaba, Jean-Luc Devidal, Marie-Laure Clauzet, Gilles Mailhot



UFC

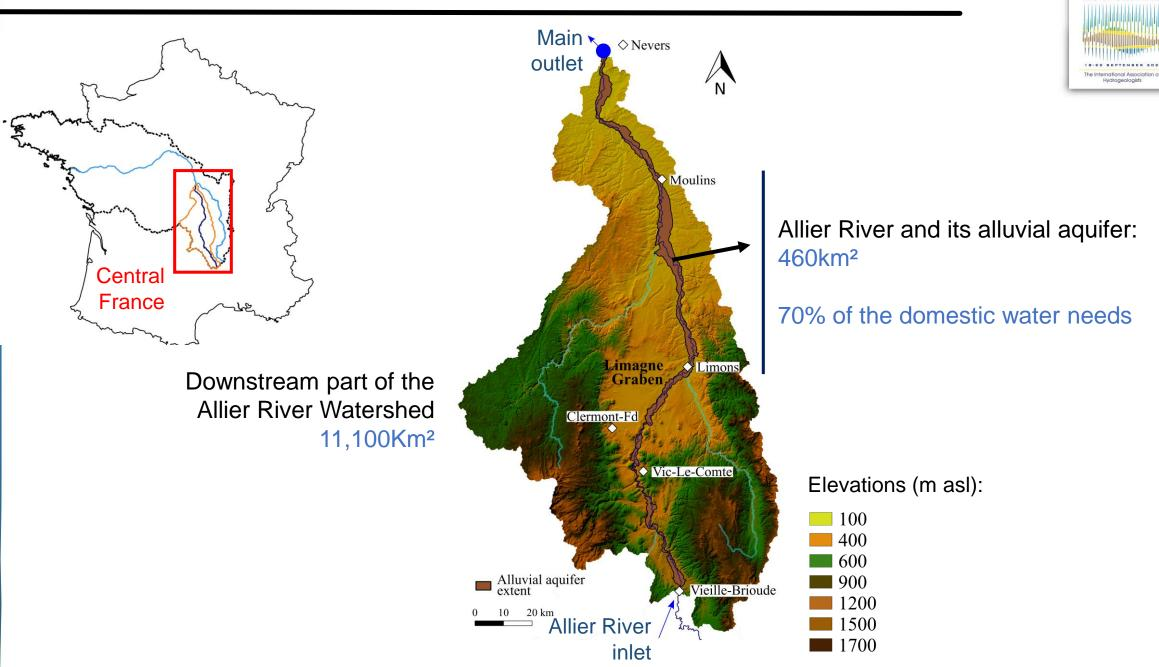
DE FRANCHE-COM





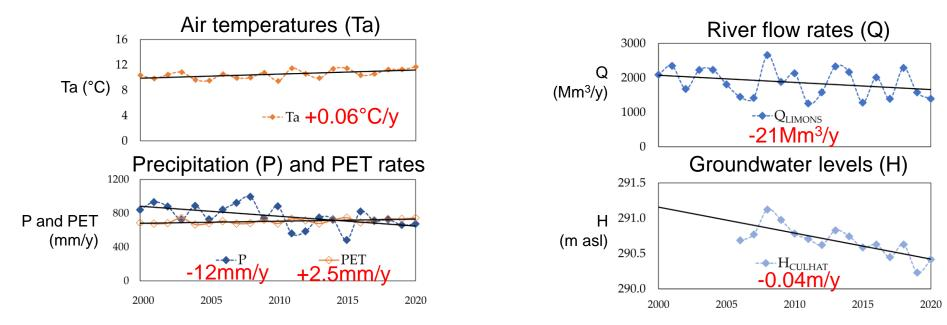
3) Important transmissivities (provide high yields)

CONTEXT: the case of the Allier River watershed (Central France)

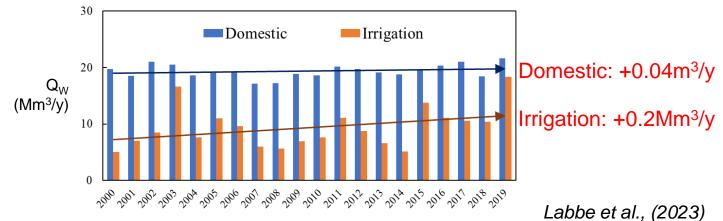




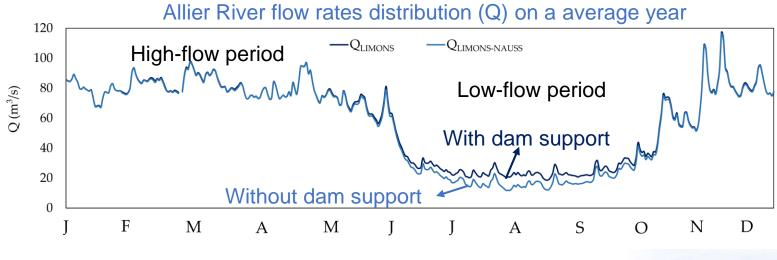
Distinctive trends at the watershed scale



Water abstractions (Q_W) over the alluvial hydrosystem



The Allier River: known for its recurrent and intense summer droughts (Q<10m³/s)



Labbe et al., (2023)

The dam of Naussac:

- Located in the upstream watershed
 - > 185 Mm³ of stored water
- Supports the Allier River low-flows (from June to October)





https://etiage.eptb-loire.fr/

The general question

But the winter rainfall is less and less abundant and the dam is hardly refilled....

...Considering the regional importance of the Allier alluvial hydrosystem for irrigation, industries and domestic supply – Water stakeholders are wondering:

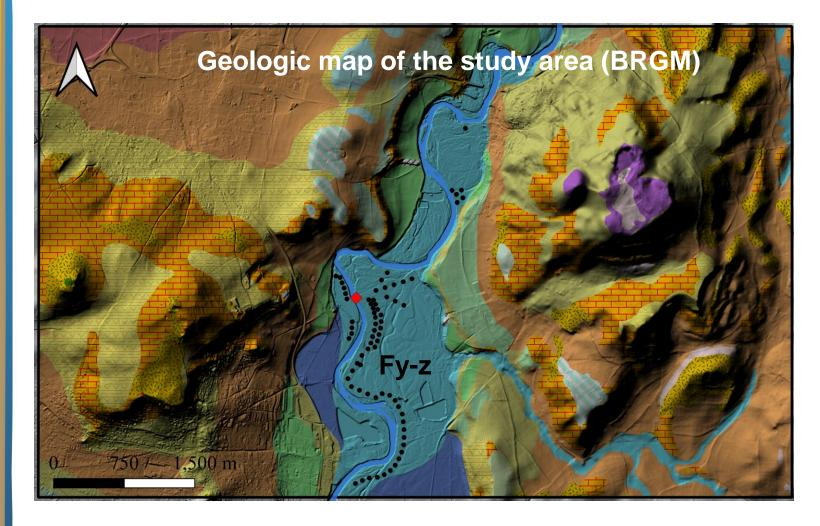





https://www.zoomdici.fr

How extreme low-flows affect groundwater levels of an exploited alluvial aquifer?

Taking the case of a municipal well-field:



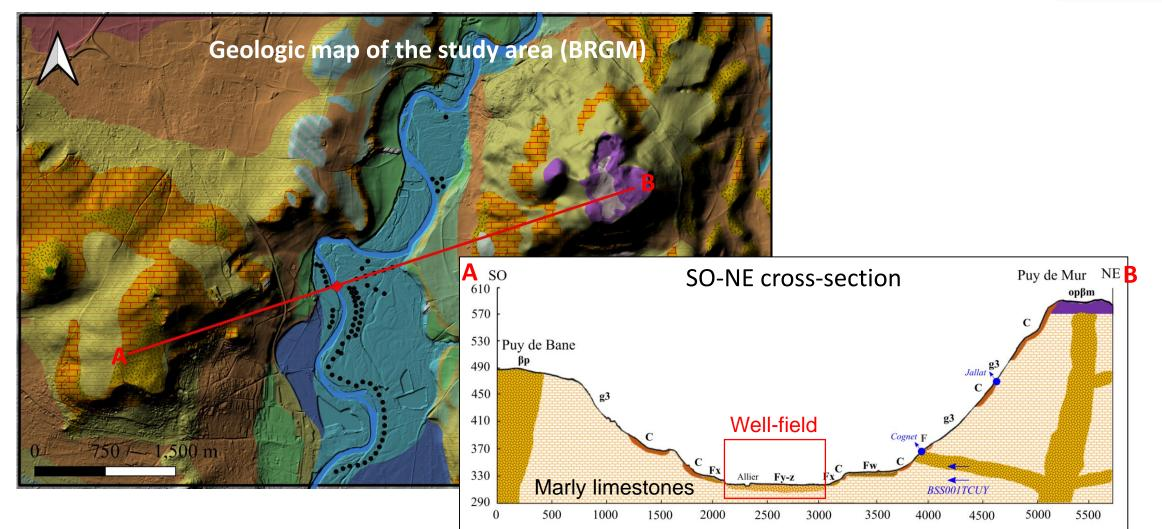


The Val d'Allier well-field:

- ➢ 71 pumping wells
- 8 millions of m³ per year for the 100,000 inhab. of the Clermont-Ferrand municipality
- On the recent Allier River terrace (Fy-z)

Taking the case of a municipal well-field:

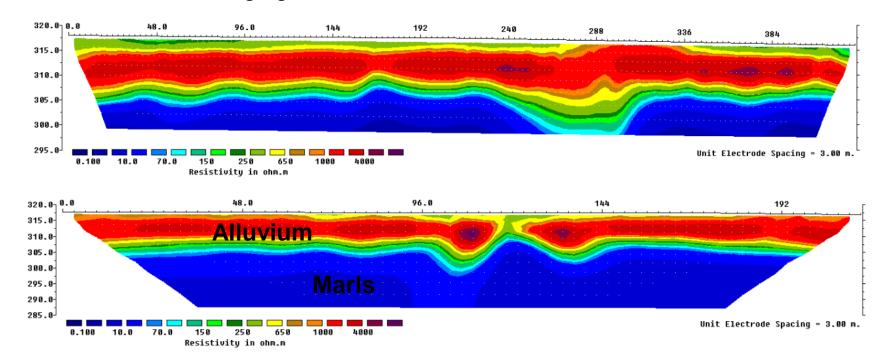




Groundwater Vistas 8 (MODFLOW-2005)

Model based on: Geological investigations Groundwater/River levels monitoring ERT surveys

Imaging the interface between marls and alluvium

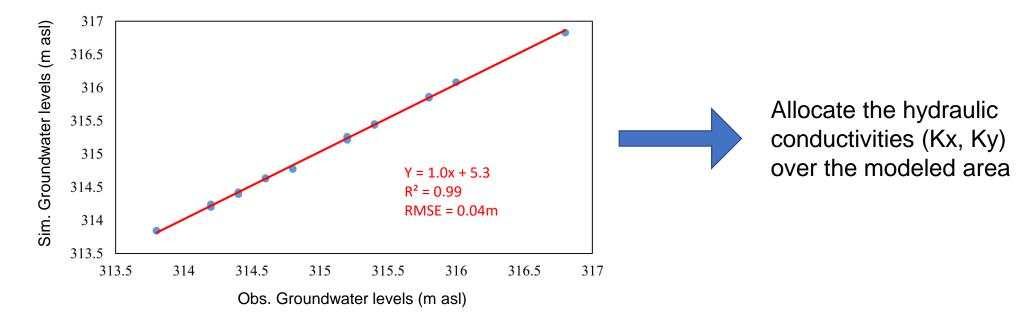


Groundwater Vistas 8 (MODFLOW-2005)



Model based on: Geological investigations Groundwater/River levels monitoring ERT surveys Steady-state calibration (PEST & pilot points)

Calibrate the model in natural flow conditions (no change in hydraulic heads over time)

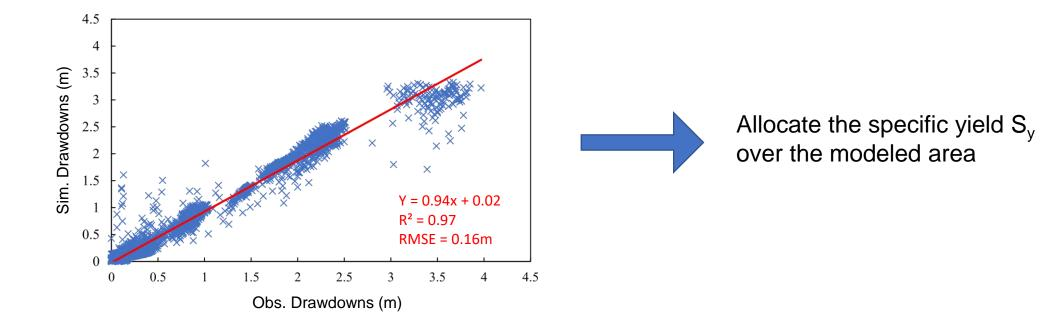


Groundwater Vistas 8 (MODFLOW-2005)




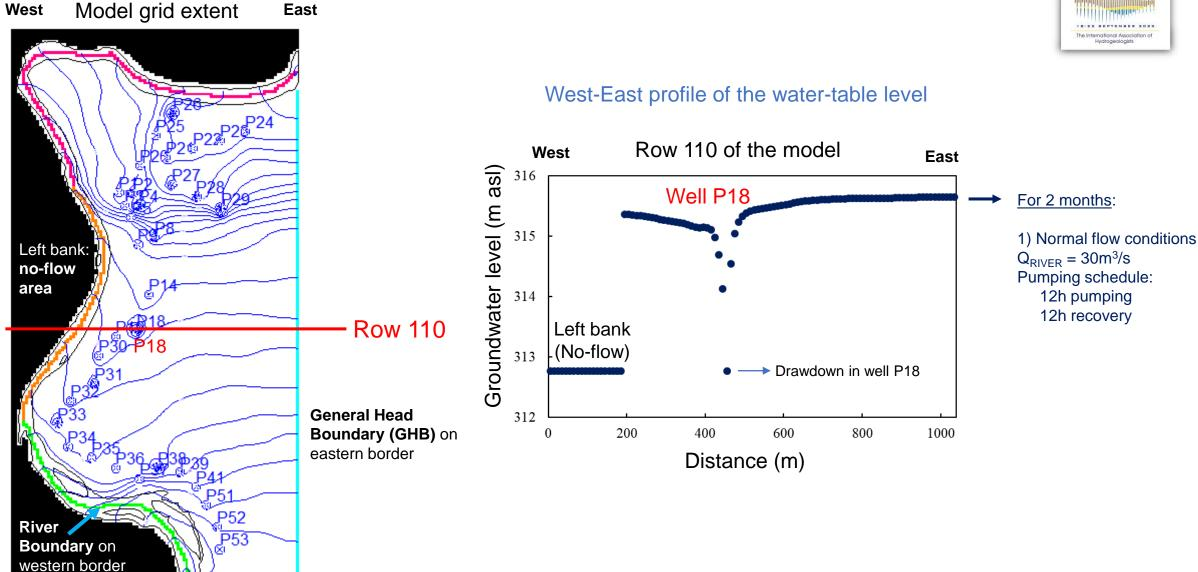


Calibrate the model in forced flow conditions (hydraulic heads may vary over time)




Results: reactivity of groundwater levels with extreme low-flows

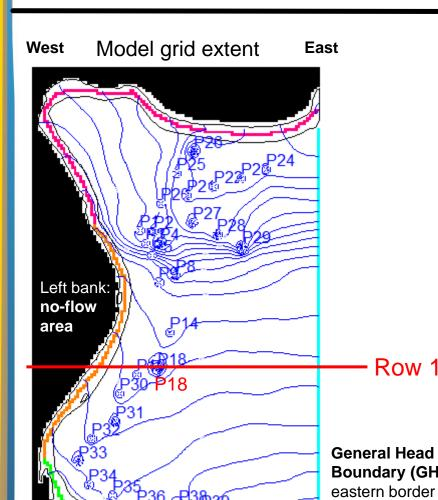




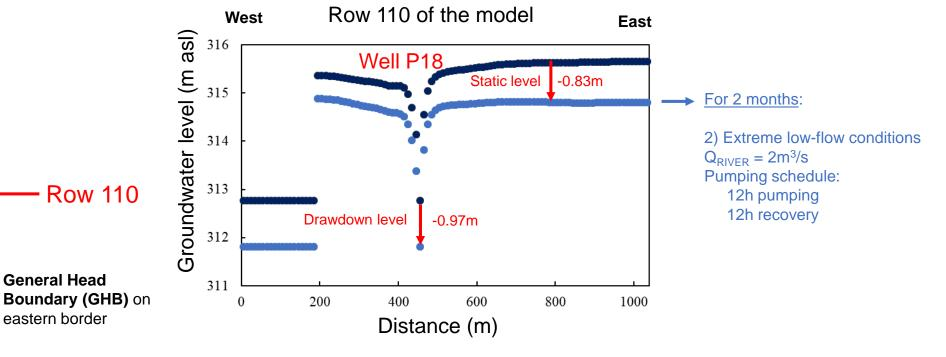
Constant head on southern border

Results: reactivity of groundwater levels with extreme low-flows





West-East profile of the water-table level



Constant head on southern border

P51


River


Boundary on western border

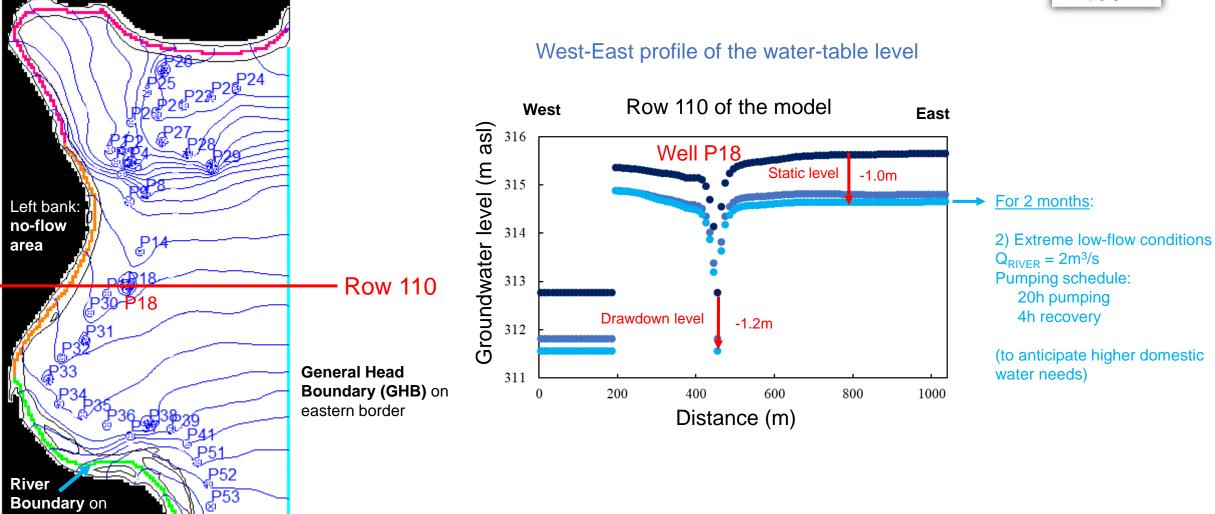
P52

P53

Results: reactivity of groundwater levels with extreme low-flows







Constant head on southern border

western border

- \rightarrow Low-flows are a major issue for connected hydrosystems such as River/alluvial aquifers
- → Extreme low-flows in the River also affect the groundwater levels (static & drawdown levels are decreasing)
- \rightarrow Could be a threat for drinking water production
- → Provide more accurate answers to water stakeholders and to give them some tools to anticipate future potential water crisis


Limits:

 \rightarrow The model still needs to be improved:

i) it is calibrated in transient conditions on a daily basis,

ii) it needs to be calibrated and validated on a monthly time-scale to consider the alternance of low/high flow periods





Thank you for your attention

Contact: jordan.labbe@doctorant.uca.fr

This work is part of the AUVERWATCH Project (SNO H+, IR OZCAR, eLTER)

We thank the Agence de l'Eau Loire-Bretagne and the I-SITE CAP20-25 for funding this project

