

## The agricultural landscape of Ayn Manawir (Kharga Oasis, Egypt) through the Persian period ostraca (vth-ivth century BC)

Damien Agut-Labordere

#### ▶ To cite this version:

Damien Agut-Labordere. The agricultural landscape of Ayn Manawir (Kharga Oasis, Egypt) through the Persian period ostraca (vth-ivth century BC). From refugia to oases Living in arid environments from prehistoric times to the present day, Louise Purdue; Julien Charbonnier; Lamya Khalidi, Oct 2017, Antibes, France. pp.359-377. hal-04236929

#### HAL Id: hal-04236929 https://hal.science/hal-04236929v1

Submitted on 11 Oct 2023

**HAL** is a multi-disciplinary open access archive for the deposit and dissemination of scientific research documents, whether they are published or not. The documents may come from teaching and research institutions in France or abroad, or from public or private research centers.

L'archive ouverte pluridisciplinaire **HAL**, est destinée au dépôt et à la diffusion de documents scientifiques de niveau recherche, publiés ou non, émanant des établissements d'enseignement et de recherche français ou étrangers, des laboratoires publics ou privés.

## FROM REFUGIA TO OASES

Living in arid environments from prehistoric times to the present day



**DES REFUGES AUX OASIS**Vivre en milieu aride
de la Préhistoire

à aujourd'hui







Sous la direction de Louise Purdue, Julien Charbonnier, Lamya Khalidi

## From refugia to oases Living in arid environments from prehistoric times to the present day

Des refuges aux oasis Vivre en milieu aride de la Préhistoire à aujourd'hui

## ASSOCIATION POUR LA PROMOTION ET LA DIFFUSION DES CONNAISSANCES ARCHÉOLOGIQUES

T2, 357 Boulevard Delmas F-06600 Antibes

Relecture des textes Anne Guérin-Castell, Sophia Burnett, Lamya Khalidi, Louise Purdue, Julien Charbonnier

> Secrétariat d'édition, maquette et traitement des illustrations Antoine Pasqualini

## *Illustrations de couverture*Sabine Sorin

Légende (de haut en bas):

Edge of the Masafi Oasis, United Arab Emirates – Périphérie de l'oasis de Masafi, Emirats arabes unis

(© L. Purdue - Mission archéologique française aux Emirats arabes unis)

Painted rock art at a rockshelter in the Qohaito region, Eritrea – Art rupestre peint,
abri sous roche dans la région de Qohaito, Erythrée (© L. Khalidi)

Strip cropping in the oasis of Masafi, United Arab Emirates – Planches de culture dans l'oasis de Masafi, Emirats arabes unis

(© J. Charbonnier - Mission archéologique française aux Emirats arabes unis)

Grazing in the salt marshes of the Red Sea coastal plain, Tihamah, Yemen –
Pâturages dans les marais salés de la plaine côtière de la mer Rouge, Tihamah, Yémen (© L. Khalidi)

#### Pour toute information relative à la diffusion de nos ouvrages, merci de bien vouloir contacter

LIBRAIRIE ARCHÉOLOGIQUE 1, rue des Artisans, BP 90, F-21803 Quetigny Cedex Tél.: 03 80 48 98 60 - infos@librairie-archeologique.com Site internet: www.librairie-archeologique.com

© APDCA, Antibes, 2018

ISBN 2-904110-60-7

# FROM REFUGIA TO OASES Living in arid environments from prehistoric times to the present day

Des refuges aux oasis Vivre en milieu aride de la Préhistoire à aujourd'hui

> ACTES DES RENCONTRES 10-12 octobre 2017

#### Sous la direction de

Louise Purdue, Julien Charbonnier, Lamya Khalidi

#### Avec le concours

du CEPAM: Cultures et Environnements. Préhistoire, Antiquité, Moyen Âge (UMR 7264)

(Centre national de la recherche scientifique, Université Côte d'Azur),

de l'université de Nice Sophia-Antipolis,

de la Maison des Sciences de l'Homme et de la Société – Sud-Est,

de la ville d'Antibes,

du Musée d'Archéologie d'Antibes et son directeur Éric Delaval,

de la Direction régionale des affaires culturelles, de la région PACA,

de l'ANR Oasiwat,

Éditions APDCA – Antibes – 2018

de la British Foundation for the Study of Arabia (BFSA), du Centre Français d'Archéologie et de Sciences Sociales (CEFAS)

#### Comité d'organisation

- Louise Purdue (CEPAM, UMR 7264, Université Côte d'Azur, CNRS)
- Julien Charbonnier (CEPAM, UMR 7264, Université Côte d'Azur)
- Lamya Khalidi (CEPAM, UMR 7264, Université Côte d'Azur, CNRS)

#### Comité scientifique

- Damien Agut-Labordère (ArScAn, UMR 7041, CNRS),
- Frank Braemer (CEPAM, UMR 7264, Université Côte d'Azur, CNRS),
- Laurent Bruxelles (IFAS, USR 3336, INRAP),
- Julien Charbonnier (CEPAM, UMR 7264, Université Côte d'Azur),
- Ricardo Gonzalez Villaescusa (CEPAM, UMR 7264, Université Côte d'Azur, CNRS),
- Lamya Khalidi (CEPAM, UMR 7264, Université Côte d'Azur, CNRS),
- Joséphine Lesur (MNHN, UMR 7209, CNRS),
- Joy McCorriston (Ohio State University),
- Michel Mouton (IFPO, USR 3135, CNRS),
- Louise Purdue (CEPAM, UMR 7264, Université Côte d'Azur, CNRS),
- Margareta Tengberg (MNHN, UMR 7209, CNRS)

#### Comité de lecture

- David Beresford-Jones (McDonald Institute of Archaeological Research, University of Cambridge),
- Frank Braemer (CEPAM, UMR 7264, Université Côte d'Azur, CNRS),
- Frédérique Brunet (ArScAn, UMR 7041, CNRS),
- Laurent Bruxelles (IFAS, USR 3336, INRAP),
- Julien Charbonnier (CEPAM, UMR 7264, Université Côte d'Azur),
- Guillaume CHARLOUX (Orient et Méditerranée, UMR 8167, CNRS),
- Ricardo Gonzalez Villaescusa (CEPAM, UMR 7264, Université Côte d'Azur, CNRS),
- Lionel Gourichon (CEPAM, UMR 7264, Université Côte d'Azur, CNRS),
- Lamya Khalidi (CEPAM, UMR 7264, Université Côte d'Azur, CNRS),
- Joséphine Lesur (MNHN, UMR 7209, CNRS),
- Joy McCorriston (Ohio State University),
- Michel Mouton (IFPO, USR 3135, CNRS),
- Tim Power (Zayed University),
- Louise Purdue (CEPAM, UMR 7264, Université Côte d'Azur, CNRS),
- Margareta Tengberg (MNHN, UMR 7209, CNRS)

#### Administration, gestion et logistique du colloque

 Anne-Marie Gomez (assistante en gestion administrative CNRS, UMR 7264 CEPAM, Nice, France)

#### Secrétariat d'édition

— Antoine Pasqualini (CNRS, UMR 7264 CEPAM, Nice, France)

FROM REFUGIA TO OASES: LIVING IN ARID ENVIRONMENTS FROM PREHISTORIC TIMES TO THE PRESENT DAY

DES REFUGES AUX OASIS: VIVRE EN MILIEU ARIDE DE LA PRÉHISTOIRE À AUJOURD'HUI XXXVIII<sup>e</sup> rencontres internationales d'archéologie et d'histoire d'Antibes

Sous la direction de Louise Purdue, Julien Charbonnier, Lamya Khalidi

Éditions APDCA, Antibes, 2018

#### **Sommaire**

9 Louise Purdue, Julien Charbonnier, Lamya Khalidi Introduction – Living in arid environments from prehistoric times to the present day: approaches to the study of refugia and oases

### REFUGIA AND OASES: ENVIRONMENT, RESILIENCE AND MOBILITY – ZONES REFUGES ET OASIS: ENVIRONNEMENT, RÉSILIENCE ET MOBILITÉ

- 35 Luc Bastian, Marie Revel, Nathalie Vigier, Germain Bayon, Carlo Mologni, Lamya Khalidi Variations hydro-climatiques en Afrique du Nord-Est depuis 32 000 ans: impact sur l'environnement et l'homme
- 53 Yamandú H. Hilbert, Jeanne Marie Geiling, Jeffrey I. Rose Terminal Pleistocene archaeology and archaeogenetics in South Arabia: Evidence from an ice age refugium
- 71 Lamya Khalidi, Jessie Cauliez, François Bon, Laurent Bruxelles, Bernard Gratuze, Joséphine Lesur, Clément Ménard, Xavier Gutherz, Rémy Crassard, Edward Keall Late prehistoric oasitic niches along the Southern Red Sea (Yemen and Horn of Africa)
- 101 Joséphine Lesur Du bétail dans les déserts africains: exemples croisés de l'adaptation des premiers pasteurs dans le Sahara oriental et l'Afar
- 119 Joy McCorriston, Mark Moritz, Abigail Buffington, Konstantin Pustovoytov, Sarah Ivory, Wael Abuazizeh Constructing the South Arabian Pastoral Landscape

#### THE EMERGENCE OF OASES - L'ÉMERGENCE DES OASIS

- 137 David G. Beresford-Jones, Alexander G. Pullen, George Chauca How Oases Born of Ocean Mists (Lomas) Shaped Mesolithic Human Ecology along the Arid Pacific Coast of Peru during the Middle Preceramic Period (ca. 8,000-5,000 BP)
- 157 Frédérique Brunet La néolithisation de l'Asie centrale aride (Ouzbékistan, Tadjikistan): des oasis innovantes et « mondialisées », de Kel'teminar à Sarazm

- 179 Tara Beuzen-Waller, Jessica Giraud, Guillaume Gernez, Romain Courault, Yasuhisa Kondo, Charlotte Marie Cable, Christopher Thornton, Stéphane Desruelles, Éric Fouache L'émergence des territoires proto-oasiens dans les piémonts du Jebel Hajar. Approche géoarchéologique multicritère et comparative
- **205** David Mattingly, Martin Sterry, Muftah Al-Haddad, Youssef Bokbot Beyond the Garamantes: the early development of Saharan oases

#### OASES AS WATERSCAPES - LES OASIS: DES PAYSAGES HYDRAULIQUES

231 Kai Wellbrock, Martin Strauss, Christoph Külls, Matthias Grottker

The oasis of Tayma, NW Arabia: transformation in terms

The oasis of Tayma, NW Arabia: transformation in terms of water management and hydrology during the last millennia

- 251 Céline Marquaire, Guillaume Charloux, Marianne Cotty, Romain Mensan, Ronald Schwerdtner

  Technology transfer or local invention?

  A water collecting system in the northern arabian desert
- 269 Thierry Gonon

  La gestion de l'eau dans le désert oriental égyptien durant les temps
  historiques, de l'époque perse à nos jours: Le site de 'Ayn Manâwîr
  et la prospection du bassin sud de l'oasis de Kharga
- 291 Camille Clément

  Canaux et communautés chimús: rôle territorial et sociopolitique de l'irrigation

  sur la côte nord du Pérou (Intermédiaire récent)
- 315 Julien Charbonnier, Amna Al-Zaabi, Gourguen Davtian, Sophie Costa, Louise Purdue

  Ethnoarchaeology of water systems:

  first move in the framework of the OASIWAT project

#### OASES AS AGROSCAPES - LES OASIS: DES PAYSAGES AGRAIRES

- 337 Sophie Costa, Louise Purdue, Thierry Blasco, Aurélie Dufour, Julien Charbonnier, Anne Benoist Reconstructing oasian landscapes through the millennia: what information can we extract from soils? The case of the oasis of Masafi (United Arab Emirates)
- 359 Damien AGUT-LABORDÈRE

  The agricultural landscape of Ayn Manawir (Kharga Oasis, Egypt)

  through the Persian period ostraca (V<sup>th</sup>-IV<sup>th</sup> century BC)
- 379 Maël Crépy
  Niche Construction Theory (NCT) and the transition from refugia to oases:
  a geomorphological contribution
- 399 Louise Purdue

  Resilience of water landscapes: a long-term socio-hydrological perspective
  in the city oasis of Phoenix (Sonora Desert, Arizona, USA)

DES REFUGES AUX OASIS: VIVRE EN MILIEU ARIDE DE LA PRÉHISTOIRE À AUJOURD'HUI

XXXVIII<sup>e</sup> rencontres internationales d'archéologie et d'histoire d'Antibes Sous la direction de Louise Purdue, Julien Charbonnier, Lamya Khalidi

Éditions APDCA, Antibes, 2018

# Introduction Living in arid environments from prehistoric times to the present day: approaches to the study of refugia and oases

Louise Purdue, Julien Charbonnier, Lamya Khalidi

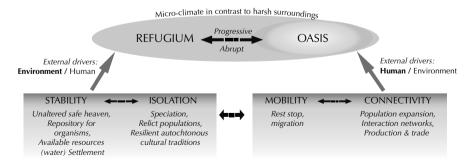
The history of human occupation in arid environments has always been inextricably tied to the history of water. From prehistory to the present day, populations have continuously occupied spaces in proximity to watering holes. The conditions that determine/d human occupation of these spaces and how they are/were modified stimulated the juxtaposition of two concepts that are both distinctive and coinciding. In anthropology, refugia are commonly regarded as isolated ecological niches where past populations retracted (allopatry) during hyperarid periods, while oases are commonly regarded as water-rich spaces in arid landscapes modified by humans (typically through cultivation and irrigation) in the form of artificial niches. However, the two concepts overlap, as they both insinuate refuge from a harsh environment and implicate man. Furthermore, an oasis is not necessarily cultivated and can act as a refuge. Similarly, a refugium can be a cultivated or natural oasis. The objective of the XVIIIes Rencontres Internationales d'Archéologie et d'Histoire d'Antibes (France) was to investigate the natural formation of these spaces, the conditions which determine/d their occupation by humans, and their construction and evolution as socio-economic, political and agricultural entities in a variety of arid landscapes across the world.

The themes developed in this volume are an illustration of human responses to social and ecological issues, as well as the impact of socio-environmental changes on human communities living in constraining environments. Oases and refugia are currently in full transformation and are endangered in many parts of the world because of combined social, political and environmental constraints. Conflict, climate change and urban migration have led to an abandonment of many of the

world's oases. The consequent loss of tradition and collective memory has also generated complex issues related to family heritage prompting the abandonment of many plots of land. Some oases have even become theme parks. When not abandoned, global climate change and the modernization of these spaces has led to an overexploitation of available resources and increased soil and salinity issues. A more holistic understanding of the world's oases and refugia is needed as they become increasingly threatened. This volume brings together new archaeological and environmental data that documents human-environment coevolution of this tangible and intangible world heritage in a variety of arid landscapes across time and space. Each contribution in this volume brings a unique perspective that is critical to our understanding of refugia and oases and to the preservation and durability of these fragile spaces.

#### **Defining refugia and oases**

One challenge we encountered in organizing the conference and this volume involved reassessing and redefining oases and refugia in a way that was not static (neither in space nor in time), and took account of the unique casestudies we brought together in this publication. A second related challenge lay in distinguishing the two concepts, which have a great deal of overlap as they can progressively or abruptly transition from one to the other and include similar features as mentioned above, but also because they allude to similar notions (fig. 1). For example, concepts of refugia and oases overlap in their dichotomous allusions to isolation and connectivity, and to mobility and stability. A refugium implicates population refuge from a harsh environment, whether a population takes refuge as a result of climate, geography or human activities (deforestation, over-hunting, etc.). While populations migrate to refugia, they find stability in isolating themselves, creating niches that are favorable to the maintenance of relict populations and to speciation. When there is an amelioration of the environment from which they took refuge, these refugia are once again linked and these relict populations expand. The same dichotomy is alluded to with regards to



**Fig. 1.** Schematic diagram illustrating the relationships, distinctions and overlap implied in concepts of refugia and oases and their utilization in anthropology.

oases, whether natural or artificial. Oases are often synonymous with shade, and with rest-stops, or refuges. They are isolated by the aridity of their surrounding landscapes (Marshall, Lavie, 2017) and yet linked to other oases by migration and trade routes (f.e.: animal migration routes, incense trade routes, pilgrimage routes, etc.). Oases are also areas of stability and permanent settlement due to the presence of perennial water resources and intensive cultivation since the onset of agriculture. Their modification into water- and agro-scapes fosters new ecosystems attracting and favoring species that could not have otherwise survived or adapted, and turning these oases into artificial refugia.

#### From refugia...

The word refugium is defined by the Merriam Webster dictionary as an:

Area of **relatively unaltered climate** that is inhabited by plants and animals **during a period of continental climatic change** (such as a glaciation) and **remains as a center of relict forms** from which a new dispersion and speciation may take place after climatic readjustment.<sup>1</sup>

Broadly implicit in this definition of refugium is an environment that is habitable and sustainable by organisms during a period and/or in a region that is not. This, in turn, insinuates a stable source of water – a prerequisite for all life-forms – during an arid period or in an arid region where water is scarce or unavailable. While not exclusive to periods of hyperaridity or hyperarid landscapes, a refugium is epitomized by the presence of a habitable environment in such contexts.

In arid landscapes like those of North and Northeast Africa, the Arabian Peninsula, Central Asia, and the deserts of Latin America, ecological niches are marked by perennial or stable water resources, particularly along certain mountain chains or coastal zones. Refugia may have functioned as isolated ecological niches during cold and arid oscillations, and as ideal settlement and gathering areas during humid phases, offering access to water and allowing human groups to exploit animal and plant resources over the long term. However, in anthropology the concept of refugia is more commonly applied to prehistoric populations, and namely to Pleistocene populations. Our reading of prehistory is often marked by the hydro-climatic fluctuations that affected exploitation and modification of the environment and territorial management by human groups and other species, globally, regionally and in so-called ecological niches. Concepts of niche were developed in the field of ecology to describe specific habitats adapted to and modified by organisms and can be applied to any environment or range of environments, community or area of the world. The ecological niche is therefore not specific to arid landscapes but is a term that is particularly applicable to refugia and oases, which are characterized in anthropology, by their relationship to arid periods or landscapes, respectively.

<sup>1.</sup> https://www.merriam-webster.com/dictionary/refugium

It is thus that the concept has often been used in the context of glaciation or hyperarid events in the fields of palaeontology and prehistoric archaeology. In the literature, refugia have mainly been referred to with regards to the Last Glacial Maximum (LGM) by paleogeneticists, paleoclimatologists and archaeologists (ACHILLI et alii, 2004; CERNY et alii, 2011; PALA et alii, 2012; ROSE et alii, 2013; HILBERT et alii, 2015; GANDINI et alii, 2016) but is also applied to studies on hominid population expansions and contractions (sometimes referred to as genetic bottlenecks), and in correlation with a host of glaciation and hyperarid events, and human activity in more recent periods (LAHR, FOLEY, 1994; HAWKS et alii, 2000; Delson, Harvati, 2006; Basell, 2008; Stewart, Dalen, 2008; Preston et alii, 2012; Delagnes et alii, 2013). For example, it is used to explain the presence of Palaeolithic populations in parts of the world where human occupation seems to have been impossible as a result of hyper-arid conditions during the LGM, as well as to explain the persistence of Pleistocene haplotypes in Holocene populations (Gandini et alii, 2016; Gavashelishvili, Tarkhnishvili, 2016; Rose et alii, 2013). The 'Coastal Oasis Theory' (Faure et alii, 2002; Parker, Rose, 2008) suggests that currently submerged sources of water in the Persian Gulf also served as refugia during glacial periods. Since the Neolithic, the sedentarisation of human groups and the development of agro-pastoralism also occurred in these refugia, such as is the case for the highland plains of Yemen (KHALIDI, LEWIS, 2018), the 'lomas fog oases' in Peru (BERESFORD-JONES et alii, 2015) or for the large lakes of the Sahara or the Afar (Sereno et alii, 2008; Lesur et alii, 2014).

During historical periods, the voluntary and progressive management of these spaces heavily impacts their ecology and their socio-economic roles. Anthropisation is exponential from the Neolithic period onward, encouraging the development of long-distance exchange networks. Some of these niches, once refugia, progressively transform into cultivated oases.

#### ...to oases

The word oasis, which derives from ancient Egyptian and is first mentioned by Herodotus around 450 BC, means "inhabited space" (Brunet, Ferras, Théry, 1992). The meaning has greatly evolved over time, and has almost taken a romantic turn. The Merriam Webster Dictionary for instance defines oases as:

**Fertile** or **green** areas in arid regions, but also a place that provides **refuge**, relief, or **pleasant contrast**.<sup>2</sup>

Like many other definitions of oases, this one emphasizes the contrast between the oasis and its hostile surroundings (Marshall, Lavie, 2017). Geographers and agronomists have also provided their own definitions. Oases are generally classified based on their history (modern versus ancient oases), water management (groundwater, sources, floodwater, etc.) or hydro-climatic conditions (coastal,

<sup>2.</sup> https://www.merriam-webster.com/dictionary/oasis

plain, mountain oases) (Toutain et alii, 1990). The agronomist Lacoste (1985) defined oases as intensively cultivated spaces located in cold or hot climatic zones marked by water shortage. This anthropological definition considers oases as "terroirs" entirely managed by humans and dependent on the socio-technical management of water. In 1990, the geographer Toutain added that oases are complex systems of production in which agriculture and goat/camel farming closely interact. Small plots of lands containing three superimposed levels of vegetation including palm trees, fruit trees and cereals or fodder crops at lower levels, provide food for people or animals, while the herds supply manure to fertilize soils that have been cultivated for millennia. Irrigation is generally gravity fed. Biodiversity (floral and faunal) in oases has only recently been acknowledged.

These definitions consider oases primarily as agricultural spaces. They properly describe oasis agrosystems as places of production marked by the management of water resources and the mastery of hydraulic systems. At the same time, the construction of these spaces necessarily implies social organization, not to mention population densities large enough to maintain them. Oases are areas of residency and circulation. Anthropologists, such as BATTESTI (1998), added that an oasis is a combination between a human agglomeration and a cultivated area. Skouri (1990) also defined oases as intensively cultivated spaces in arid environments in which a settled population lives, but he also suggested that the agrosystem is often isolated, providing a specific microclimate that allows for intensive socio-economic activities.

Despite their precision, these definitions unfortunately fail to consider oases as strategic nodes with undeniable political and commercial significance. Archaeologists working in northern Africa and in the Middle East have identified oases that have been occupied for millennia (f.e.: Wellbrock et alii; Mattingly et alii, this volume). Their construction and long-term management involves territorial and population control as well as integration within exchange networks on a macro-regional scale. These numerous attempts to describe and define oases combine agricultural, social and economic factors. However, the functional diversity of oases makes their final classification complex (e.g. Kassah, 1996, 2010). Indeed, their spatial boundaries have evolved through time (Battesti, 2005) as a result of socio-environmental changes that have made them mobile and dynamic (Garcier, Bravard, 2014). Oases are not static. The history and management of oases and their hydroclimatic and geomorphic states have evolved for at least the last ten millennia.

#### State of research on refugia and oases

#### Preconceived ideas regarding refugia

In 1929, V. Gordon Childe published "The Most Ancient Near East", in which he developed the *Oasis Theory*, said to have been first coined by R. Pumpelly, a geologist and explorer, in 1908. Childe maintained that human populations contracted to oases (specifically the Nile valley) at the end of the last Ice Age in response to rapid

aridification, bringing them into close contact with abundant wild species. He argued that this led to relative crowding of populations and familiarity with growth cycles of wild flora and fauna stimulating the onset of food production and agriculture. With advances in radiocarbon dating and paleoclimatology, this environmentally deterministic theory has since been challenged, even dismantled. However, the situation he described as population contraction into oases was the precursor of what is referred to today as population contraction into refugia. Over the last decade, scientific articles dealing with human evolution, migration events, and human response to changing climates and environments in the past, have increasingly relied on the concept of human refugia as an explanatory model for hominid responses to harsh (synonymous here with hyperarid) climate and environments.

Despite theoretical advances in studies on human-environment relations, *environmental determinism* (environmental factors are responsible for human behavior) continues to be used to explain the evolution of these spaces, refugia included, and human societal transformation. Many scholars have made efforts to counter deterministic tendencies like those of Childe, by adopting models such as *possibilism*. This theory, first developed in the field of geography, maintains that human behavior and culture are determined by both the environment and human agency. While such models are developed in opposition to deterministic notions (environmental or geographic), their integration of human agency remains limited, even if indirectly, by environmental constraints.

Furthermore, while more and more scholars today challenge environmental determinism, recent advances in paleoclimatic studies and their correlation with paleogenetics and archaeology have had the inverse effect by subtly reinforcing deterministic tendencies. This resurgence in closet environmental determinism is shrouded by emphasis on pluridisciplinary approaches and comparison of multiple datasets that is meant to counteract such notions, but in reality, only conceal them. While climatic events are important parameters for refugia, these events and environmental response to them end up representing the only criteria for population refugium in most of the literature. Just as with possibilism, implications are that these spaces are solely determined by the environment, restricting the role of human agency (and that of other species) and coevolution in their existence and maintenance.

#### Preconceived ideas regarding oases

Like prehistoric refugia, the archaeological and historical study of oases has long been hampered by preconceived ideas regarding these spaces, ideas which were developed by the first travelers visiting North Africa, the Middle East and Arabia and propagated both by fiction and academic research. In much of the literature, oases are depicted as simultaneously archaic and timeless. Magee asserts that this is the vision of Arabia shared by many westerners, from the first travelers to contemporary scholars (2014: 367, 463). This antiquated view continues to resurface in scholarly work on the Libyan desert in Egypt (Garcier, Bravard, 2014: 30) as well as in the western Sahara. Veyrac-Ben Ahmed and Abdedayem note "the layman sees an oasis as

an untouched area, a potential refuge for men in a hostile environment, a place of serenity and eternity and a place where nothing ever changes" and emphasize the fact that this image is also propagated by present-day tourism advertising (2017: 4). We also owe the diffusion of this vision to orientalists, painters and novelists (SAID, 1978).

This timeless vision of oases has and continues to be propagated by many archaeologists, notably those working in the Persian Gulf, as evidenced by Charbonnier (2017: 57). Although aware of the impact of long-term environmental change on agrarian and hydraulic landscapes, these scholars have tended to make direct analogies between past and present oases and in this way, to project current realities on the past, therefore denying oases of any diachronic dimension (Power, Sheehan, 2012: 296). Oases have also been regarded as timeless because they are assumed to be isolated from the outside world. This preconceived idea stems from the fact that oases are often separated from each other by deserts and other arid landscapes regarded as frontiers or obstacles to movement and therefore to advancement, just as seas are regularly regarded as frontiers between continents and islands. It is indeed a common metaphor to compare oases to islands and deserts to seas:

Oasis! Elles flottaient sur le désert comme des îles; de loin, la verdeur des palmiers promettait la source où leurs racines s'abreuvaient [...]<sup>3</sup>

Furthermore, oases are frequently regarded as static landscapes because researchers have long assumed that their environmental contexts have been stable (Garcier, Bravard, 2014: 30). Environmental change during the Holocene and the fact that present deserts were greener in the past were long ignored. The single contributor to change in oases was thought to be hydraulic technology. These views maintained that the introduction of new techniques allowed the exploitation of new hydric resources leading to the growth of oases, and a lack of investment in infrastructure would be the main cause for their decline. It was thus assumed that human labor was driving the evolution of oases.

As Garcier and Bravard (2014: 30-31) rightly point out, this vision of oases was forged by colonialism. It is therefore the product of an ideology aimed to justify colonial policy. The objective was, and continues to be in many cases (Abu el Haj, 2001), to prove that indigenous people are incapable of properly managing their land, and that only colonizers can make the desert green again (Garcier, Bravard, 2014: 31).

#### Deconstructing these ideas

Human societies have occupied, managed, modified and constructed refugia, including oases. By doing so, they have heavily impacted future generations. The consequences of these short and long-term choices and their social, behavioral, ecological and biological transmission over time express themselves in long-term cycles of development, transformation, rupture and abandonment. Deconstructing the ideas of refugia and oases as static entities requires understanding them in an

<sup>3.</sup> A. Gide, Les nourritures terrestres.

integrated way and untangling the constant interactions and feedbacks that occur between endogenous and exogenous drivers. Through recent climatic, archaeological, historical, ethnological and geographical studies we now know that the climate fluctuated significantly over the course of the Pleistocene and Holocene, and that isolation of oases and refugia as it was perceived in the past is simply a myth. Oases and refugia are at the heart of the forging and maintenance of migration, trade and pilgrimage routes, simultaneously allowing and stimulating mobility and interaction. Consequently, both are dynamic landscapes in fluctuating environments. The cycles of evolution of these landscapes depend on endogenous drivers, such as the fragile balance between humans and resources within oases. They also depend on exogenous drivers, such as environmental change, evolution in trade patterns, and conquest and integration in new political bodies. The constant interaction of these drivers at various spatial and temporal scales does not support the idea that oases are static and isolated entities.

Several and new theoretical approaches combined with new field results allow us to deconstruct these preconceived ideas about refugia and oases, and better integrate most, if not all of the above-mentioned driving factors. Recent work carried out by multi-disciplinary teams, including many contributions in this volume, highlight the dynamic nature of these spaces and the drivers and choices that influence their formation and transformation.

#### New approaches to the study of refugia and oases?

#### Anthroposystems, adaptative cycles and socio-hydrology

In France, the concept of anthroposystems was first proposed in the early 2000s. Bertrand (1968) and Levêque et alii (2003) define natural or artificialized systems that societies exploit and/or manage as anthroposystems. In anthroposystems, socio-systems co-evolve with eco-systems over the *longue-durée* at various embedded temporal (from the event to long-term trends) and spatial scales (local to regional) (Redman, 2005). This evolution can be visualized as mobile loops, structured around phases of stability and shifts (Purdue, this volume). Understanding the driving factors (social versus environmental) of these cultural changes in an integrated way is key to understanding past societies and hyper-anthropogenic landscapes such as oases.

The interactions between societies and their environment can also be modelled following concepts of Panarchy (Gunderson, Holling, 2002), resilience and adaptative cycles, used most often in the Anglo-Saxon world. Adaptative cycles, initially used in the natural sciences, suggest that ecosystems are regulated cyclically around phases of growth, conservation, restructuring and renewal (Holling, 2001; Redman, Kinzig, 2003). When considering socio-ecosystems, adaptative cycles are connected to one another by embedded spatial and temporal scales. This is referred to as Panarchy. Different phases are linked by "memory" and "revolt". At smaller spatio-temporal levels, socio-ecosystems innovate and change while longer scale processes stabilize and exploit human memory to keep the system stable.

This concept of Panarchy entirely integrates mutations and change within the cycle (Resalliance.org, consulted in 2018). The identification of the drivers of change can provide insight into emergent processes such as the appearance of new social configurations. In fragile and constraining environments that are very sensitive to environmental shifts, this approach allows us to identify complex patterns and how they generate adaptation and resilience in agricultural communities.

The concept of socio-hydrology was introduced more recently (Sivapalan et alii, 2012; DiBaldassarre et alii, 2013). It aims to understand the interactions and feedbacks, specifically between humans and water systems (Pande, Sivapalan, 2017), with the aim of identifying emergent behaviors (see Purdue, this volume). In intensively irrigated landscapes, highly subject to resource fluctuation, this approach has great potential and should be applied more often to archaeological contexts.

#### **Niche Construction Theory (NCT)**

Niche Construction Theory, which originated as a branch of evolutionary biology (Laland *et alii*, 2000; Kendal, Tehrani, Odling-Smee, 2011: 785), conceptualizes the capacity of organisms to modify their own environments and, in turn, to influence their own evolutionary trajectories, or fitness, as well as those of other organisms through feedback relationships. This conceptual framework allows the integrated study of the co-evolution of spaces and the communities which occupy or shape them.

Since its conception, NCT has developed to integrate culture as a potentially determinant factor in evolutionary trajectories of humans and other organisms, and has been applied to many fields. Cultural Niche Construction Theory maintains that "Niche construction from all ontogenetic processes modifies human selective environments, generating a legacy of modified natural selection pressures that are bequeathed by human ancestors to their descendants" (LALAND et alii, 2000). This inherited legacy includes ecology, culture and genes, and has been termed the triple inheritance approach. There are several convincing example of cultural and ecological modification of selective natural pressures that have in turn modified genes traceable in a number of descendant lineages. These include certain cases of dairy farming that created the selection pressure that led to the spread of alleles for adult lactase persistence (see Gerbault et alii, 2011). Another example is the case of yam cultivation in West Africa which promoted the spread of malaria in populations and led to the selection of an allele resistant to malaria in these same populations (LALAND, 2008).

Refugia are often used as explanatory frameworks that take account of phenomena we can trace genetically through relict or resilient haplotypes and alleles, but that we have a dearth of archaeological evidence for. The application of NCT is therefore useful to understanding and interpreting refugia as it naturally bridges the gap between the environment, genetics and the legacy of human activities (both tangible as in artifacts and intangible as in oral tradition, symbolism and

know-how) while empowering all organisms, and specifically humans, with agency, and doing away altogether with determinism. Its popularity and widespread application to archaeology (Laland, O'Brien, 2010) is demonstrated in the dedication of an entire volume of the *Journal of Archaeological Method and Theory* (17(4)) to "Archaeological Perspectives on Niche Construction Theory".

In arid areas, oases are constructed niches 'par excellence'. As mentioned previously, hydraulic technologies have long been considered the prime movers in the evolution of oasitic niches. Conversely, recent studies highlight the fact that climatic fluctuations and the evolution of the environment had an impact on oases over the course of the Holocene. The application of a NCT perspective (or the Anthroposystem/Panarchy perspective) neutralizes anthropocentric explanations and environmentally deterministic tendencies by focusing on the complex interactions between social and environmental factors (including hydraulic technologies and climate) to explain the development, fluctuation and decline of oases. Natural oases are in effect refugia supported by available surface water resources, such as springs or lakes, within landscapes that are lacking. Such oases can be modified by human activity to different degrees. Oases can also be entirely artificial, created and developed by humans by bringing water to arid zones or by diverting water streams or hauling groundwater to the surface. Once an oasis has been transformed or artificially created by humans, it becomes a space where the cultivation of crops that would normally not tolerate desert climates becomes possible, hence becoming a veritable (man-made) refugia. Water management improves its spatial distribution as the humidity collected by irrigation canals encourages the growth of wild plants and attracts wild animals. This, in turn, contributes to trapping moisture and fostering pedogenesis. The formation of soils, which are as rare as water in arid areas, benefits crops and wild plants and contribute to the increase of yields. In the Sahara and the Middle East, oases are usually characterized by the cultivation of date palms. The arrangement of palm trees in palm groves creates ideal conditions (using the shade of the palm rows) for the cultivation of other crops that require reduced heat and evaporation. These positive outcomes initiate a cycle that has the effect of creating a new ecosystem favorable to cultivation and human settlement (Laureano, 1998; Riou, 1990). Another positive feedback is the fact that oases play the role of nodes in caravan trade, thus fostering long distance exchange. In some cases, oases were even developed and maintained for this purpose. Furthermore, the development of these intensively cultivated gardens and waterscapes involves the establishment of collective rules for sharing water and maintaining irrigation systems. This usually leads to the implementation of a 'water administration' with specialists managing hydraulic issues. Ultimately, this will have an impact on the social structuration of these hydraulic communities. On the other hand, negative feedbacks to the establishment of oasitic ecosystems are numerous. Tackling the evolution of the environment and its deterioration linked to human activity (surface or groundwater depletion, salinization of soils, sand dunes, pests and locusts etc.) can imply continuous maintenance and innovation (adoption of new hydraulic techniques, canal dredging, soil cleaning, etc.). These actions also contribute to the construction of oasitic niches.

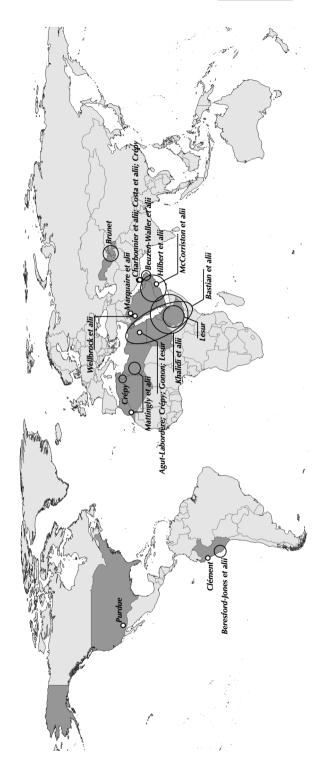
The investigation of these actions and retroactions through a diachronic and socio-environmental perspective (from the perspective of socio-hydrology to applications of NCT theory) has enormous potential, for example in identifying genetic adaptations to such feedback relationships within oasitic populations.

## Presentation of the themes of the volume

This volume is structured into four different themes. Addressing these themes allows for a better understanding of the dynamics of refugia, oases and niches that have developed in arid environments from the prehistoric period until now, and specifically tackles the adaptation of past societies to continuous and/or abrupt climatic and hydrological changes over the long term. With the multiplication of archaeological studies in arid regions of the world, it is now possible to renew our knowledge of their history and compare their trajectories. We begin to do this in this volume by covering a large geographical area over a long period of time (from the late Pleistocene to the presentday), as well as including studies from specialists in various disciplines.

Articles from this volume range from the Pacific coast of America (Clément and Beresford-Jones *et alii*) to the steppes of Central Asia (Brunet), and include

Fig. 2. Location of study areas corresponding to the different contributions in this book. Specific archaeological sites, refugia and oases are indicated by dots, while broader study regions are indicated by ovals and circles.



case-studies in Arizona (Purdue), the Maghreb and Central Sahara (Mattingly et alii), the Egyptian desert (Agut-Labordère, Crépy, Gonon and Lesur), the Horn of Africa (Bastian et alii, Khalidi et alii and Lesur) and the Arabian Peninsula, from the North (Marquaire et alii, Wellbrock et alii) to the South (Hilbert et alii, Khalidi et alii and McCorriston et alii) and in the Arabo-Persian Gulf area (Beuzen-Waller et alii, Charbonnier et alii, Costa et alii, and Crépy) (fig. 2).

The wide chronological context provided by these different articles provides clues on the development and evolution of niches in arid regions over the long-term. Late Pleistocene to middle Holocene hunter-gatherer and pastoral communities are discussed in the first theme entitled *Refugia and oases: environment, resilience and mobility* and the Late Neolithic to Bronze Age early oasitic communities in the second theme entitled *The emergence of oases*. The third and fourth theme entitled *Oases as waterscapes* and *Oases as agroscapes* include case-studies ranging from the Iron Age to the present-day.

Interdisciplinarity is key to moving research and debates forward. We therefore chose to represent different disciplines and new methodological developments in the study of arid regions in this volume. These include combined perspectives in hydro-climatology, geomorphology, hydraulic engineering, archaeozoology, archaeobotany, genetics, geoarchaeology, archaeology, ethnoarchaeology, and epigraphy.

#### THEME 1 - Refugia and oases: environment, resilience and mobility

The first theme aims to better define and develop concepts of refugia and oases in prehistory through investigations into the conditions that determined or encouraged human occupation of these spaces, and the cultural, ecological and biological niches that developed within them (autochthonous cultures, resilience and biological adaptations).

Refugia functioned as veritable socio-environmental niches during glacial periods, heightening the resilience of human groups (maintenance of relict population and speciation). Palaeoclimatic and palaeoenvironmental studies and reconstructions have strongly suggested the presence of different types of refugia and oases (natural and/or submerged water sources, highland zones with high precipitation rates, etc.; Faure et alii, 2002; Wilkinson, 2009), which certainly facilitated the settlement or mobility of human groups during arid and hyperarid periods. Moreover, marriage between the fields of archaeology and palaeogenetics have enabled researchers to identify regions where the persistence of ancient haplogroups amongst current populations suggest the presence of human refugia during hyperarid periods (GANDINI et alii, 2016; PALA et alii, 2012; Rose et alii, 2013). These phenomena often correlate with populations in regions where we find autochthonous cultural traditions during the late prehistoric periods, despite the intensification of mobility and human interactions and the introduction and intensification of herding during the Holocene (Crassard, Khalidi, 2017; KHALIDI, LEWIS, 2018).

In this section, we explore this theme by addressing and developing the following:

- 1. the identification of refugia and oasitic niches using palaeoclimatic, palaeogenetic and material culture data (BASTIAN *et alii*; HILBERT *et alii*; KHALIDI *et alii*);
- 2. the application of concepts of refugia and niche-construction approaches to better understand and interpret the evolution of dynamic human-environment landscapes in prehistoric archaeology (HILBERT *et alii*; KHALIDI *et alii*; McCorriston *et alii*);
- 3. the transformation of refugia and oases with the onset of herding and early plant management (Khalidi *et alii*; Lesur; McCorriston *et alii*).

Bastian and colleagues begin the section with a summary of the Northeast African palaeoclimatic record over the last 30,000 years using data from Nile delta and African Rift lake cores. They highlight the need to correlate high-resolution hydro-climatic and archaeological data in order to accurately interpret the impact of gradual and abrupt climatic oscillations (humid/arid/hyper-arid) on the environment, human populations and their adaptations, and vice versa. The authors set the stage for the volume by detailing the hydro-climatic conditions that generate refugia and natural oases, and that may have encouraged their occupation and management by human groups.

HILBERT and colleagues correlate the great number of new and dated Upper and Late Palaeolithic occupation sites in South Arabia with genetic, cultural and paleoclimatic evidence, demonstrating the validity of at least one if not several refugium scenarios in South Arabia during the LGM. Through detailed technotypological studies of South Arabian industries and radiocarbon dates, they argue for population and cultural continuity and indigeneity in the region despite abrupt climatic and environmental changes, and despite the lack of acculturation at the onset and during the South Arabian Neolithic.

Khalidi and colleagues detail the indigeneity of culture and tradition in Southwest Arabia and the African Horn from the Late Pleistocene to the mid-Holocene, through a Niche Construction perspective, adding that oasitic landscapes facilitated both human innovation and contact as well as cultural resilience and isolation. Using case studies from settled coastal (Yemen) and lakeside oases (Afar triangle) on opposite shores of the Red Sea, the authors illustrate a parallel coevolution between these populations and their carefully managed wild oasitic environments. With increased aridification at the end of the African Humid Period, they hypothesize that by complementing wild resources with domesticated herds and increased mobility, and interaction and trade that served to connect them, these populations maintained these sensitive oasitic niches.

Lesur presents two Northeast African case studies (the Kharga oasis in Egypt and the Afar in Ethiopia and Djibouti) to highlight the important role of animal

domestication in human adaptation to increasingly constraining desert environments and to the development of oases. She argues that these arid-adapted herds were crucial to linking oases as their introduction as a food security measure engaged humans in seasonal mobility between perennial watering holes.

McCorriston and colleagues demonstrate that the development of pastoral landscapes in the Dhufar region of Oman is the consequence of dynamic cycles of niche construction. They highlight the importance of mobile herding and the dynamic landscapes that sustained and perpetuated it, to our understanding of the ecosystem history and lack of early agriculture in the region but also to the foundations of early Arabian oases.

#### THEME 2 – The emergence of oases

The second theme aims to develop our understanding of the emergence of oases in different regions of the world: from Southern America to Central Asia, via the Sahara and Southeast Arabia. In that respect, the four papers presented here call into question many ideas regarding the origins of oases. They suggest that their development began much earlier than previously thought and was more gradual, albeit at different times and at different rhythms depending on the region. The definition given to oases by geographers and agronomists insinuates sedentarism and intensive irrigated agriculture. However, it is demonstrated early on in this volume that hunter-gatherer communities living in arid areas were already constructing potent niches. They had a significant impact on their environment, and were thus already transforming refugia into oases. Furthermore, it is also demonstrated that long-distance interaction and exchange was already a feature of the first emergent oases and was a key part of their social make-up and economy since prehistoric times. Oases were therefore never isolated nor were they marginal places. Instead, they appear to have quickly become economic hubs that attracted populations as a result of the resources available and/or their role as transit points for raw materials, commercial goods, people and ideas.

Beresford-Jones and colleagues reassess the role of *lomas*, natural oases created by ocean mists along the arid Pacific coast of Peru, during the Preceramic Period. They demonstrate that the exploitation of these seasonal green areas, in association with marine resources, allowed for increased sedentism well before the advent of an agricultural economy. Populations took advantage of *lomas* by exploiting what they naturally offered, but also modified these niches by managing the mists and the environments they produced, sometimes overexploiting them. Not only do the authors demonstrate the capacity of hunter-gatherers to organize their societies around and manage natural mist oases but also their capacity to create seasonal artificial oases that complemented other resource economies.

The fact that the anthropization of oases began before the introduction of agriculture is also emphasized by Brunet whose research focuses on the valley of

Zeravchan (Uzbekistan and Tajikistan). The author demonstrates the evolution from managed fluvio-lacustrine oases to proto-urban ones from the Neolithic to the Chalcolithic period in this region of Central Asia. In this arid zone, Neolithic communities of hunter-gatherer-fishermen were established along river systems composed of multiple channels and lakes that formed a natural oasis, interacting and trading with the Eurasian steppe cultures. With the onset of aridification during the Chalcolithic period, proto-urban agropastoralist populations settled at the site of Sarazm, intensifying and enlarging their exchange networks. This contribution demonstrates the transition from natural to anthropized oases and the key role that exchange played in the oasitic economy of this arid region of the world since prehistory, growing in importance over time.

By combining geomorphological, geomatic and archaeological approaches, Beuzen-Waller and colleagues identify, based on predictive modeling, the earliest potential oases in several regions of Oman. They hypothesize that these proto-oases, dated to the Early Bronze Age, were not yet characterized by sophisticated hydraulic practices, but instead opportunistically took advantage of water and soil-rich areas that form the core of different agropastoralist communities' territories. Archaeological and environmental data tend to validate their innovative model, which could therefore be applied to other arid regions in the world.

The development of man-made oases are a later occurrence in the Western and Central Saharan desert of Morocco and Libya. However, through a reassessment of available evidence and new absolute dating, MATTINGLY and colleagues push the origin of these oases back in time and challenge the model of the development of oases and trade in the Central Sahara prior to the Islamic period. The authors demonstrate that in the region of Fezzan (Libya), the Garamantian oases were settled since the early 1<sup>st</sup> millennium B.C. These oases were nodes in a long-distance exchange network connecting sub-Saharan regions to the Mediterranean region.

#### THEME 3 - Oases as waterscapes

By the proto-historic and early historic periods, oases became fully anthropized landscapes, dedicated to agriculture and characterized by complex irrigation systems that aimed to compensate the lack of or irregularity of rainfall. Water is thus one of the structural elements of oases, and this theme emphasizes the role of hydric resources in its distribution and evolution. One focus of this theme is therefore the hydrological and climatic context in which human communities developed, with the objective of understanding the evolution of resource availability and its exploitation over the long-term in arid regions. In this regard, it stresses the need for a multidisciplinary approach to these heavily managed "waterscapes". This theme is also devoted to the reconstruction of hydraulic technical systems, from a range of perspectives. Contributions focus on the complex rules of water management necessary for the durability of these niches, on the spatial organization of these systems and on putting past and current practices into perspective.

Wellbrock and colleagues succeed in reconstructing the evolution of the Tayma oasis, located in Northwestern Saudi Arabia, from the mid-Holocene until today. The authors use an archaeohydrological approach, which combines multiple methodologies drawn from the sciences and the humanities. This innovative approach allows them to show that the Tayma oasis owes its existence to important groundwater resources available at shallow depth, and which could be exploited without sophisticated hydraulic technologies. Their results also lend support to the hypothesis of an emergence of Northern Arabian oases related to the process of aridification after the mid-Holocene.

The contribution of Marquaire and colleagues also concerns northern Saudi Arabia. The study of a Nabatean period rainwater collection system excavated near the oasis of Dumat al-Jandal demonstrates the importance of anthropogenic watering places for pastoral/nomad populations living in the desert, who also played a major role in the economy of oases.

The study of the Kharga area in Southwestern Egypt by Gonon is dedicated to the long-term evolution of oases through archaeological (excavation and survey), hydrological and hydraulic investigations. It demonstrates that human settlement, initially conditioned by water availability (artesian springs) is then maintained using a hydraulic innovation: the development of *qanat* galleries during the Persian period. Aridification combined with overexploitation of resources probably led to the lowering of the water table and the drying out of *qanats* at the end of Antiquity. After this period, settlements and gardens were organized around wells. This contribution illustrates the delicate balance that must be maintained by human populations to cultivate in arid regions.

CLÉMENT presents research on the irrigation systems in the Chicama valley, located on the north coast of Peru, and emphasizes the sophistication of hydraulics during the Chimú period, which were necessary for survival in this arid environment. He combines archaeology (field survey) with remote sensing and ethnohistory to show that the sociopolitical organization of Chimú communities is mirrored by the network of canals. The latter seems to have strengthened relationships among communities, delineated their respective territories but also fostered hierarchical relationships between them. For example, groups exploiting minor downstream canals were dependent upon upstream groups controlling the main canals. Lastly, this study points out the role of local water governance in the management of these important coastal oases.

An ethnoarchaeological and palaeoenvironmental approach is used by Charbonnier and colleagues to study two oases located on the Gulf coast of the United Arab Emirates. The authors advocate that the collection of data on water and soil management in present-day oases is crucial to understanding those of the past and propose to lay the foundation for an ethnoarchaeology of water systems.

#### THEME 4 – Oases as agroscapes

Refuge zones, like oases, have been exploited and intensively transformed by humans. The typical system of production, which combines goat, sheep and camel farming with agriculture, has evolved with time due to the combined effect of the needs of populations, the availability of water/soil resources and of technological and social capacities. The last theme of this volume aims to understand the spatial and temporal dynamics of these spaces, and more precisely their transformation into food production systems. Numerous paleo-botanical studies have been conducted to reconstruct the evolution of the vegetation cover and crops grown, mainly in Middle Eastern oases. However, there are still numerous lacunae in the study of oases if we consider them as agricultural, social and geographical entities. How can we recognize oases as agricultural landscapes and what are their limits? How are they socially and spatially organized? How were resources other than water managed through time? What was the impact of climate change on resource availability, management, and thus on the social and spatial structure of oases? The four papers in this section provide some answers to these questions by developing theoretical backgrounds (CRÉPY and PURDUE), and by putting forward new approaches and methods of interpretation (Costa et alii and Agut) for a better understanding of oases as "agroscapes".

Costa and colleagues focus on the agricultural, geoarchaeological and chemical study of cultivated gardens (oasis of Masafi, United Arab Emirates) in order to understand the evolution of soil management over the last five millennia. The manuscript relies on the construction of a modern reference collection to identify markers in soils of irrigation, manuring, land abandonment, and crops grown. The results provide new methods and keys for the identification of ancient agricultural practices in semi-arid environments.

The historical approach developed by Agut aims to reconstruct the evolution of an agricultural village (oasis of Kharga, Egypt) based on the study of legal documentation. The author identifies the role of family, inheritance and internal social control in the construction of oases. He also emphasizes the importance of written agreements, the increasing importance of institutions and consequent conflicts (land organization, resource depletion) when maintaining these spaces. This contribution provides unique perspectives on the socio-environmental constraints that impacted the structure and durability of these *agroscapes*.

CRÉPY emphasizes the advantages of combining geoarchaeology and geomorphology with a Niche Construction Theory approach to study the transition from refugia to oases in arid environments. Based on examples from Egypt, Tunisia and the United Arab Emirates, he proposes a new typology of oases integrating interactions and retroactions between societies and their environments. His classification is structured around the processes responsible for the formation of oases/refugia (aeolian, hydrological and/or anthropogenic) and the consequent landforms visible at various spatial scales.

Using a theoretical background that also integrates long-term socio-environmental interactions, Purdue focuses on the construction of a socio-hydrological and resilience background to study the evolution and dynamics of *agroscape*s in the American Southwest (City-oasis of Phoenix, Arizona) over the last two millennia. Based on a rich archaeological, historical and paleoenvironmental dataset, she discusses the constant interactions between agricultural landscapes, human adaptations and climate change and identifies the driving factors of change (and their combination).

#### Conclusion and research perspectives

The various papers in this volume reveal and confirm the diversity of refugia and oases, with examples ranging from *lomas* in South America to underground water fed oases in the Arabian Peninsula. This further impels us to provide new ideas on how to define refugia and oases in a more integrated way by taking into account the concepts of stability/isolation and connectivity/mobility and by discussing the environmental versus social/economic/political driving factors of change. We propose that a new working definition and classification be based on the following three considerations:

#### Refugia and oases as socio-environmental entities

As revealed by recent studies (*e.g.* Charbonnier *et alii*, 2017; Costa et *alii*, this volume), refugia and oases are mobile and dynamic spaces. Their structure and management has evolved through time as a result of complex interacting social and/or environmental processes. They have been abandoned for similar reasons. Many driving factors, for instance climate, hydrology, demography, economy, and politics, can transform these landscapes into anthropogenic and technology driven spaces, or into areas where environmental dynamics are the main controlling factors of change. This perspective is key to understanding oases and refugia in a diachronic and integrated way.

#### Refugia and oases as spatial and social entities

We consider that the definition of refugia and oases should integrate their geographical limits at various scales. The area of contrast between the arid environment surrounding them and the luxurious gardens composing them often marks their boundaries. However, intensively connected areas along fluvial systems such as the Nile Valley, or isolated hyper-specialized cultivated spaces such as mountainous oases supplied by runoff water, are also considered refugia or oases. This implies that they do not have a specific morphology or scale and can be entities stretching thousands of kilometers or limited to a small area fed by a spring. Furthermore, how do we define the boundaries of refugia or intensively transformed oases? Should we consider their environmental, agricultural, socio-political

and/or economic boundaries or those linked to the management of resources, such as water, with geographical limits established by the collective use of water?

#### Oases as complex systems of production

Like many geographers and agronomists, we believe that the definition of oases should consider their production systems. While date palm cultivation is often synonymous with agricultural oases, the multiplicity of other crops grown and managed are indispensable to an integrated definition of these spaces (Clément and Purdue, this volume). Likewise, the extent and management of pastoral activity in and around oases is often neglected, as are water management systems. Lastly, the variable intensity of the production system that can range from food crops to cash crop for export should be considered, as these often attest to the environmental and socio-economic backgrounds of oases.

We therefore propose an updated working definition of oases which considers these aspects: oases are long-term socio-environmental refugia (or niches) supported by perennial sources of water in otherwise harsh environments with dynamic boundaries dependent on the structure of the collectively or individually-managed complex hydro-agro and pastoral production system, integrated within a local to global economic system, and subject to decisive short-term and long-term climatic change.

#### Acknowledgements

The XVIII<sup>e</sup> Rencontres Internationales d'Archéologie et d'Histoire d'Antibes were held in Antibes from the  $10^{\text{th}}$  to the  $12^{\text{th}}$  of October 2017. This scientific meeting was organized with the initiative of the UMR 7264 Cultures et Environnements Préhistoire, Antiquité, Moyen Âge (CEPAM) and the Association pour la Diffusion des Connaissances Archéologiques (APDCA).

We thank the following individuals, entities and organizations whose material, institutional and financial support made this international conference possible: the city of Antibes-Juan-les-Pins, the Archaeology Museum of Antibes and its director Éric Delaval, the Association pour la Diffusion des Connaissances Archéologiques (APDCA) and its president Carole Cheval, the CNRS, the ANR (ANR-16-CE27-0008, Projet OASIWAT), the British Foundation for the Study of Arabia (BFSA), the Centre Français d'Archéologie et de Sciences Sociales (CEFAS) directed by Michel Mouton and Abbès Zouache, the University Côte d'Azur, the University of Nice Sophia Antipolis and the Maison des Sciences de l'Homme et de la Société (MSHS) Sud-Est.

We are grateful to the members of the scientific committee, composed of Damien AGUT-LABORDÈRE (CNRS-ArScAn), Frank BRAEMER (CNRS-CEPAM), Laurent BRUXELLES (INRAP-IFAS), Ricardo GONZALEZ VILLAESCUSA (UCA-CEPAM), Joséphine LESUR (MNHN), Joy MCCORRISTON (Ohio State University), Michel MOUTON (CNRS-IFPO) and Margareta TENGBERG (MNHN), for their involvement in the selection of the abstracts and in the

peer-review process prior to the publication of these proceedings. The additional scientific expertise provided by the external reviewers was likewise indispensable to the realization of this publication.

The organization, management and logistics of the conference would not have been possible without Anne-Marie Gomez whose dynamism, energy and efficiency is without parallel, and whom we could not thank enough. We also thank our team of volunteers from the CEPAM including Benjamin Audiard, Juliette Guibert-Cardin, Joffrey Morin, Arnaud Raibaldi, Carlo Mologni, Marzia Gabriele, Arnaud Mazuy and Liliane Meignen for their help prior to and during the conference, as well as the personnel of the city of Antibes Juan les Pins who were on the spot during the conference for technical and logistical assistance.

In addition to thanking all of the contributors and the session chairs, we would like to thank Isabelle Théry, director of the CEPAM, for her support and presence throughout the process, Lamya Khalidi, Anne Guérin-Castell and Sophia Burnett for the proofreading, Sabine Sorin for her work on the graphics and illustrations, and last but not least, Antoine Pasqualini whose engagement, patience, and skills made this publication a reality.

Les XVIII<sup>s</sup> Rencontres Internationales d'Archéologie et d'Histoire d'Antibes se sont déroulées à Antibes du 10 au 12 octobre 2017. Cette manifestation scientifique a été organisée à l'initiative de l'UMR 7264 Cultures et Environnements. Préhistoire, Antiquité, Moyen Âge (CEPAM) et de l'Association pour la Diffusion des Connaissances Archéologiques (APDCA).

Nos remerciements s'adressent tout d'abord aux collectivités et organismes qui ont rendu possible la tenue de ce colloque international, de la conférence, et la publication de ses Actes : la ville d'Antibes Juan-les-Pins, le Musée d'Archéologie d'Antibes et son directeur Éric Delaval, l'Association pour la Diffusion des Connaissances Archéologiques (APDCA) et sa présidente Carole Cheval. Nous souhaitons également remercier le CNRS, l'ANR (ANR-16-CE27-0008, Projet OASIWAT), la British Foundation for the Study of Arabia (BFSA), le Centre Français d'Archéologie et de Sciences Sociales (CEFAS) dirigé par Michel Mouton et Abbès Zouache, l'université Côte d'Azur, l'Université de Nice Sophia Antipolis et la Maisons des Sciences de l'Homme et de la Société (MSHS) Sud-Est.

Nos très vifs remerciements vont au comité scientifique composé de Damien AGUT-LABORDÈRE (CNRS-ArScAn), Frank BRAEMER (CNRS-CEPAM), Laurent BRUXELLES (INRAP-IFAS), Ricardo GONZALEZ VILLAESCUSA (UCA-CEPAM), Joséphine LESUR (MNHN), Joy MCCORRISTON (Ohio State University), Michel MOUTON (CNRS-IFPO) et Margareta TENGBERG (MNHN), pour son aide précieuse lors de la sélection des résumés, pour la préparation du colloque, et pour les nombreuses relectures et sollicitations qui ont permis la publication de ces actes. Nous remercions également les relecteurs extérieurs qui ont accepté d'assurer l'expertise de ces contributions.

Nous n'oublions pas les personnes impliquées dans l'organisation, la gestion et la logistique de ces journées, notamment Anne-Marie Gomez et son aide si précieuse et son dynamisme, mais également les « volontaires » du CEPAM, Benjamin Audiard, Juliette Guibert-Cardin, Joffrey Morin, Arnaud Raibaldi, Carlo Mologni, Marzia Gabriele, Arnaud

Mazuy and Liliane Meignen, de même le personnel de la Ville d'Antibes Juan-les-Pins qui a assuré sur place le bon déroulement de ces rencontres.

Merci à tous les intervenants, les présidents de séance, et les participants qui ont nourris ce colloque par leurs échanges et réflexions scientifiques.

Enfin, un grand merci à Isabelle Théry-Parisot, directrice du CEPAM, pour son soutien tout au long de ces rencontres, Lamya Khalidi, Anne Guérin-Castell et Sophia Burnett pour leurs relectures, Sabine Sorin pour la conception graphique, et Antoine Pasqualini, pour la qualité de son travail, son engagement et sa patience.

#### Selected bibliography

- ACHILLI A., RENGO C., MAGRI C., BATTAGLIA V., OLIVIERI A., SCOZZARI R., CRUCIANI F., ZEVIANI M., BRIEM E., CARELLI V., MORAL P., DUGOUJON J. M., ROOSTALU U., LOOGVALI E. L., KIVISILD T., BANDELT H. J., RICHARDS M., VILLEMS R., SANTACHIARA-BENERECETTI A. S., SEMINO O., TORRONI A. 2004.—The molecular dissection of mtDNA haplogroup H confirms that the Franco-Cantabrian glacial refuge was a major source for the European gene pool. *The American Journal of Human Genetics* 75(5): 910-918.
- ABU EL-HAJ N., 2001. Facts on the ground: archaeological practice and territorial self-fashioning in Israeli society. Chicago & London: University of Chicago Press, 363 p.
- Basell L. S., 2008. Middle Stone Age (MSA) site distributions in eastern Africa and their relationship to Quaternary environmental change, refugia and the evolution of Homo sapiens. *Quaternary Science Reviews* 27: 2484 2498.
- BATTESTI V., 1998.– Les relations équivoques, approches circonspectes pour une socio-écologie des oasis sahariennes. Thèse d'anthropologie sociale, Paris V: MNHN, 357 p.
- BATTESTI V., 2005.— Jardins au désert. Évolution des pratiques et savoirs oasiens. Jérid tunisien. Paris: IRD Éditions, 440 p.
- Beresford-Jones D., Pullen A. G., Whaley O. Q., Moat J., Chauca G., Cadwallader L., Arce S., Orellana A., Alarcon C., Gorriti M., Maita P. K., Sturt F., Dupeyron A., Huaman O., Lane K. J., French C., 2015.— Re-evaluating the resource potential of lomas fog oasis environments for Preceramic hunter-gatherers under past ENSO modes on the south coast of Peru. *Quaternary Science Reviews* 129: 196-215.
- BERTRAND G., 1968. Paysage et géographie physique globale. Esquisse méthodologique. Revue géographique des Pyrénées et du Sud-Ouest 39: 249-271.
- Brunet R., Ferras R., Théry H., 1992.— Les mots de la géographie. Dictionnaire critique. Reclus La Documentation française, Paris.
- ČERNÝ V., MULLIGAN C. J., FERNANDES V., SILVA N. M., ALSHAMALI F., NON A., HARICH N., CHERNI L., EL GAAIED A. B., AL-MEERI A., PEREIRA L., 2011.— Internal diversification of mitochondrial haplogroup R0a reveals post-last glacial maximum demographic expansions in South Arabia. *Molecular Biology and Evolution* 28(1): 71-78.
- Charbonnier J., 2017.— The Genesis of oases in Southeast Arabia: rethinking current theories and models. *In*: Lavie E., Marshall A. (eds.), *Oases and Globalization. Ruptures and Continuities*: 53-72. Cham: Springer Geography.
- CHARBONNIER J., PURDUE L., CALASTRENC C., RÉGAGNON E., SAGORY T., BENOIST A., 2017.— Ancient agricultural landscapes in Southeast Arabia: Approach and first results of an

- archaeological, geo-archaeological, and spatial study of the Masāfi Palm Grove, Emirate of Fujairah. *In*: AL-TIKRITI W.Y., YULE P. A. (eds.), *Proceedings of Water & Life in Arabia Conference 14th 16th December, 2014*: 45-65. Abu Dhabi: Abu Dhabi Tourism and Culture Authority.
- CHILDE G. V., 1929.— The most Ancient East: the oriental prelude to European Prehistory. New York: Alfred A. Knopf, 257 p.
- Crassard R., Khalidi L., 2017. Dispersals, connectivity and indigeneity in Arabian prehistory. *In*: Boivin N., Crassard R., Petraglia M. (eds.), *Human dispersal and species movement-from Prehistory to the Present*: 219-236. Cambridge: Cambridge University Press.
- Delagnes A., Crassard R., Bertran P., Sitzia L. 2013.—Human and cultural dynamics in southern Arabia at the end of the Middle Paleolithic. *Quaternary International* 300: 234-243.
- Delson E., Harvati K., 2006. Palaeoanthropology: return of the last Neanderthal. *Nature* 443(7113): 762-763.
- FAURE H., WALTER R. C., GRANT D. R., 2002.—The coastal oasis: Ice age springs on emerged continental shelves. *Global and Planetary Change* 33: 47-56.
- DI BALDASSARRE G., VIGLIONE A., CARR G., KUIL L., SALINAS J.L., BLÖSCHL G., 2013.—Socio-hydrology: conceptualising human-flood interactions. *Hydrology and Earth System Sciences* 17: 3,295–3,303.
- GANDINI F., ACHILLI A., PALA M., BODNER M., BRANDINI S., HUBER G., EGYED B., FERRETTI L., GÓMEZ-CARBALLA A., SALAS A., SCOZZARI R., CRUCIANI F., COPPA A., PARSON W., SEMINO O., SOARES P., TORRONI A., RICHARDS M. B., OLIVIERI A., 2016.— Mapping human dispersals into the horn of Africa from Arabian Ice Age refugia using mitogenomes. *Scientific Reports* 6 25472. DOI: 10.1038/srep2547
- GARCIER R., BRAVARD J.-P., 2014.— La durabilité des oasis: aperçus de géographie historique à partir du cas de l'oasis de Kharga, Egypte. *In*: LAVIE E., MARSHALL A. (eds.), *Oasis in Globalization: Ruptures and Continuities:* 29-36. Cham.: Springer Geography.
- GAVASHELISHVILI A., TARKHNISHVILI D., 2016.— Biomes and human distribution during the last ice age. *Global Ecology and Biogeography* 25: 563–574.
- Gerbault P., Liebert A., Itan Y., Powell A., Currat M., Burger J., Swallow D. M., Thomas M. G., 2011.— Evolution of lactase persistence: an example of human niche construction. *Philos. Trans. R. Soc. Lond. B. Biol. Sci.* 366(1566): 863-877.
- Gunderson L. H., Holling C. S. (Eds.), 2002.— Panarchy: understanding transformations in human and natural systems. Washington D.C.: Island Press, 508 p.
- Hawks J., Hunley K., Lee S. H., Wolpoff M., 2000.– Population bottlenecks and Pleistocene human evolution. *Mol. Biol. Evol.* 17(1): 2-22.
- HILBERT Y. H., PARTON A., MORLEY M. W., LINNENLUCKE L. P., JACOBS Z., CLARK-BALZAN L., ROBERTS R. G., GALLETTI C. S., SCHWENNINGER J. L., ROSE J. I., 2015.— Terminal Pleistocene and Early Holocene archaeology and stratigraphy of the southern Nejd, Oman. *Quaternary International* 382: 250-263.
- HOLLING C.S., 2001.— Understanding the complexity of economic, ecological and social systems. *Ecosystems* 4: 390-405.
- KASSAH A., 1996.— Les oasis tunisiennes. Aménagement hydro-agricole et développement en zone aride. Tunis: CERES, série géographique n°13, 345 p.

- KASSAH A., 2010.— Oasis et aménagement en zones arides. Enjeux, défis et stratégies. *In*: MARLET S., MEKKI I. (eds.), *Gestion des ressources naturelles et développement durable des systèmes oasis du Nefzaoua*. Douz, Tunisia: Cirad, 6 p.
- KENDAL J., TEHRANI J. J., ODLING-SMEE J., 2011.—Human niche construction in interdisciplinary focus. *Philos. Trans. R. Soc. Lond. B. Biol. Sci.* 366(1566): 785-792.
- Khalidi L., Lewis K., 2018.—Tracing prehistory in highland Yemen: contributions of the Dhamar Survey Project in light of new discoveries in Arabia. *In*: Altaweel M., Hritz C. (eds.), *From sherds to landscapes: studies on the Ancient Near East in Honor of McGuire Gibson*: 149-165. Chicago: Studies in Ancient Oriental Civilization, vol. XX. The Oriental Institute of the University of Chicago Publications.
- LACOSTE Y., 1985. Oasis. Encyclopaedia Universalis.
- LAHR M. M., FOLEY R., 1994.- Multiple dispersals and modern human origins. *Evolutionary Anthropology* 3: 48-60.
- Laland K. N., O'Brien M. J., 2010. Niche Construction Theory and Archaeology. *Journal of Archaeological Method and Theory* 17: 303-322.
- LALAND K. N., ODLING-SMEE F. J., FELDMAN, M. W., 2000.— Niche construction, biological evolution and cultural change. *Behav. Brain Sciences* 23: 131-175.
- Laland K. N., 2008. Exploring gene-culture interactions: insights from handedness, sexual selection and niche-construction case studies. *Philos. Trans. R. Soc. Lond. B. Biol. Sci.* 363(1509): 3,577-3,589.
- Laureano P., 1998.— The Oasis Model: symbiosis, intensification, autopoesis. *In*: Pearce M., Tosi M. (eds.), *Papers from the EAA Third Annual Meeting at Ravenna 1997. Volume I: Pre- and Protohistory*: 71-74. Oxford: BAR International Series 717, Archaeopress.
- Lesur J., Hildebrand E. A., Abawa G., Gutherz X., 2014.— The advent of herding in the Horn of Africa: new data from Ethiopia, Djibouti and Somaliland. *Quaternary International* 343: 148-158.
- LEVEQUE C., MUXART T., ABBADIE L., WEIL A., VAN DER LEEUW S., 2003.—L'anthroposystème: entité structurelle et fonctionnelle des interactions sociétés-milieux. *In*: Lévêque C., VAN DER LEEUW S. (eds.), *Quelles natures voulons-nous*?: 110-129. Paris: Elsevier.
- MAGEE P., 2014.— The archaeology of prehistoric Arabia. Adaptation and social formation from the Neolithic to the Iron Age. New York: Cambridge University Press, 309 p.
- MARSHALL A., LAVIE E., 2017. Introduction. *In*: LAVIE E., MARSHALL A. (eds.), *Oases and Globalization. Ruptures and Continuities*: ix-xv. Cham: Springer Geography.
- Pala M., Olivieri A., Achilli A., Accetturo M., Metspalu E., Reidla M., Tamm E., Karmin M., Reisberg T., Kashani B. H., Perego U. A., Carossa V., Gandini F., Pereira J. B., Soares P., Angerhofer N., Rychkov S., Al-Zahery N., Carelli V., Sanati M. H., Houshmand M., Hatina J., Macaulay V., Pereira L., Woodward S. R., Davies W., Gamble C., Baird D., Semino O., Villems R., Torroni A., Richards M. B., 2012.— Mitochondrial DNA signals of Late Glacial recolonization of Europe from Near Eastern refugia. *The American Journal of Human Genetics* 90: 915–924.
- Pande S., Sivapalan M., 2017. Progress in socio-hydrology: a meta-analysis of challenges and opportunities. *WIREs Water* 4: e1193. Doi: 10.1002/wat2.1193.

- Parker A. G., Rose J. I., 2008. Climate change and human origins in southern Arabia. Proceedings of the Seminar for Arabian Studies 38: 25-42.
- Preston G. W., Parker A. G., Walkington H., Leng M. J., Hodson M. J., 2012.— From nomadic herder-hunters to sedentary farmers: the relationship between climate change and ancient subsistence strategies in South-eastern Arabia. *Journal of Arid Environments* 86: 122-130.
- POWER T., SHEEHAN P., 2012.—The origin and development of the oasis landscape of al-'Ain (UAE). *Proceedings of the Seminar for Arabian Studies* 42: 291-308.
- REDMAN C., 2005. Resilience theory in archaeology. American Anthropologist 107 (1): 70-77.
- REDMAN C., KINZIG A.P., 2003.— Resilience of past landscapes: resilience theory, society, and the longue durée. *Conservation Ecology* 7(1): 14 pp.
- RIOU C., 1990.— Bioclimatologie des oasis. *In*: DOLLÉ V., TOUTAIN G. (eds.), *Les systèmes agricoles oasiens*: 207-220. Montpellier: CIHEAM, Options Méditerranéennes: Série A, Séminaires Méditerranéens 11.
- Rose J. I., Černý V., Bayoumi R. 2013. Tabula rasa or refugia? Using genetic data to assess the peopling of Arabia. *Arabian archaeology and epigraphy* 24: 95-101.
- SAID E.W., 1978.- Orientalism. London: Routledge & Kegan, 368 p.
- Skouri M., 1990. Éléments de synthèse et conclusions. *In*: Dollé V. Toutain G. (eds.), *Les Systèmes Agricoles Oasiens*: 331-335. Montpellier: CIHEAM, Options Méditerranéennes: Série A, Séminaires Méditerranéens 11.
- SERENO P., GARCEA E. A. A., JOUSSE H., STOJANOWSKI C. M., SALIÈGE J.-F., MAGA A., IDE, O. A., KNUDSON K. J., MERCURI A. M., STAFFORD JR. T. W., KAYE T. G., GIRAUDI C., N'SIALA I. M., COCCA E., MOOTS H. M., DUTHEIL D. B., STIVERS J. P., 2008.—Lakeside cemeteries in the Sahara: 5,000 years of Holocene population and environmental change. *PLoS One* 3(8): 1-22.
- SIVAPALAN M., SAVENIJE H., BLOESCHL G., 2012.—Sociohydrology: A new science of people and water. *Hydrological Processes* 26 (8): 1,270-1,276
- STEWART J. R., DALEN L., 2008.— Is the glacial refugium concept relevant for northern species? A comment on Pruett and Winker 2005. *Climatic Change* 86: 19-22.
- Toutain G., Dollé V., Ferry M., 1990. Situation des systèmes oasiens en régions chaudes. In: Dollé V. Toutain G. (eds.), Les Systèmes Agricoles Oasiens: 7-18. Montpellier: CIHEAM, Options Méditerranéennes: Série A, Séminaires Méditerranéens 11.
- VEYRAC-BEN AHMED B., ABDEDAYEM S., 2017.— Oases in Southern Tunisia: the end or the renewal of a clever human invention? *In:* Lavie E., Marshall A. (eds.), *Oases and Globalization. Ruptures and Continuities*: 3-16. Cham: Springer Geography.
- WILKINSON T. J., 2009.— Environment and long-term population trends in Southwest Arabia. *In*: Petraglia M.D., Rose J.I. (eds.), *The Evolution of human populations in Arabia: paleoenvironments, prehistory and genetics: 51-66.* Dordrecht: Springer Science.

# **THEME 4 – Oases as agroscapes**

Les oasis : des paysages agraires

FROM REFUGIA TO OASES; LIVING IN ARID ENVIRONMENTS FROM PREHISTORIC TIMES TO THE PRESENT DAY

DES REFUGES AUX OASIS: VIVRE EN MILIEU ARIDE DE LA PRÉHISTOIRE À AUJOURD'HUI

XXXVIII<sup>e</sup> rencontres internationales d'archéologie et d'histoire d'Antibes Sous la direction de Louise Purdue, Julien Charbonnier, Lamya Khalidi

Éditions APDCA, Antibes, 2018

## The agricultural landscape of Ayn Manawir (Kharga Oasis, Egypt) through the Persian period ostraca (Vth-IVth century BC)

DAMIEN AGUT-LABORDÈRE

#### Abstract

This article proposes a first reconstruction of the agricultural landscape of the village located in a place called Ayn Manawir (south of Kharga Oasis, Egypt) during the Persian period (5<sup>th</sup> and 4<sup>th</sup> century BC). To this end, it uses the legal documentation relating to the sale of "water days", which made it possible to irrigate fields and gardens. A small number of these documents detail the immediate environment of the plots so that it is possible to provide an overview of the natural components of the landscape (part 2). Moreover, the systematic study of hydronyms allows us to reconstitute the local agricultural history initially dominated by pioneer families who brought water from the perched groundwater to its gradual exhaustion (part 3).

Keywords: Kharga Oasis, Persian Period, Irrigation, Foggara, Agricultural Landscape

#### Résumé

Cet article propose une première reconstitution du paysage agricole du village situé sur le lieu dit 'Ayn Manâwîr (sud de l'oasis de Kharga, Egypte) durant la période perse (ve et Ive siècle av. J.-C.) Il exploite pour cela la documentation juridique relative à la vente des « jours d'eau » qui permettaient d'irriguer champs et jardins. Un petit nombre de ces documents détaille en effet l'environnement immédiat des parcelles vendues de sorte qu'il est possible de proposer un aperçu des composantes naturelles du paysage (partie 2). Par ailleurs, l'étude systématique des hydronymes permet de reconstituer l'histoire agricole locale dominée initialement par des familles de pionniers qui firent surgir l'eau de la nappe perchée pour s'achever avec l'épuisement progressif de celle-ci (partie 3).

Mots clés: oasis de Kharga, période perse, irrigation, foggara, paysage agricole

a. CNRS, UMR-7041 ArScAn (Nanterre), Équipe HAROC. Achemenet Program.

In the Western desert, 200 km from the Nile Valley, the Oasis of Kharga stretches along a narrow depression 160 km long. Located at its southern end, in the close vicinity of Tell Dush, the sandy site of Ayn Manawir has been, since 1994, excavated under the direction of the late Michel Wuttmann (IFAO). In the middle of the first millennium BC, irrigated fields were established at the foot of the sandstone mound which dominates the site<sup>1</sup>. The perched water table contained at this height were drained through aqueducts, using the same process as Persian ganawat and Libyan foggara<sup>2</sup>. Water was then conducted by a network of canals to the fields. This *terroir* was cultivated by peasants living in a small village that appears to have been organized around a small mud-brick temple. The excavation of the temple and of different settlement sectors within the village, and a survey carried out on the adjacent site of Ayn Ziyada, yielded hundreds of Demotic ostraca (abbreviated in O.Man). Entrusted to Michel Chauveau (EPHE-IV) assisted by the author, 461 documents are now transliterated and translated. A first edition of these texts is available online on www.achemenet.com<sup>3</sup>. Within this vast archive are some fifty ostraca concerning irrigation transactions. The quantities of water were distributed according to a measured time designated as "day of water"  $(hrw\ mw)^4$ . The irrigation time connected to each canal corresponded to a "month of water" divided into 30 days shared by different owners. These days of water could be sold or rented. The sales documents contain indications concerning the agricultural microtopography of the oasis, allowing the proposition of a first reconstitution of the Ayn Manawir terroir.

### Overview of the documentation and corpus definition

Ayn Manawir demotic ostraca are part of a larger dossier gathering the documents dealing with the agricultural affairs of the Great Oasis. As an introduction, it seems useful to recall briefly the main elements of this dossier which spans more than a millennium and a half, from the  $10^{\rm th}$  century BC to the  $5^{\rm th}$  century AD.

- 1. The "larger Dakhla stela" (Ashmolean 1894.107a), dated to the second part of the 10<sup>th</sup> century BC bears an inscription engraved on the stela that records an arbitration rendered by an oracle of Seth to settle a local dispute relating to the sharing of water drawn from artesian wells<sup>5</sup>.
- 2. O.Man, wich will be discussed here.
- 3. Wells of Hibis, a cadastral register of cultivated lands written on papyrus after 164-165 AD by an amphodarch (local supervisor) which circulated in the region of Hibis (the modern Kharga city). This document is known as the

<sup>1.</sup> Bousquet, 1996; Wuttmann et alii, 2000; Wuttmann, 2001.

<sup>2.</sup> BOUCHARLAT, 2001 and 2016.

<sup>3.</sup> http://www.achemenet.com/fr/tree/?/sources-textuelles/textes-par-regions/egypte/ayn-manawir/ostraca-d-ayn-manawir#set.

<sup>4.</sup> Agut-Labordère (forth.).

<sup>5.</sup> Gardiner, 1930.

- "Wells Hibis" because it lists the *hydreumata*-springs and wells- which dot this part of the oasis<sup>6</sup>.
- 4. Two papyrus, P. Grenf. II 69-71, from Kysis (=Tell Dush) and dated respectively to 265 and 244 AD concern transactions relating to shares of *hydreuma*.
- 5. O.Waqfa, a group of 73 Greek ostraca found at 10 km from Tell Dush<sup>7</sup>. O.Waqfa give a glimpse of the Oasis countryside during the second half of the 4<sup>th</sup> century AD. As in the O.Man., irrigation time management is informed.
- 6. The Kellis Agricultural Books written on wooden tablets during the 4<sup>th</sup> century AD contain a set of accounts for an agricultural entity<sup>8</sup>.
- 7. Living in the 5<sup>th</sup> century AD, Olympiodorus evokes very deep artesian wells and their role in irrigation (FHG 4, 64, 33). This text remained for a long time the only reference concerning the irrigation of agricultural lands in the Egyptian oases of the western desert during Antiquity<sup>9</sup>.

Examining the chronological distribution of the Ayn Manawir ostraca, it appears that a huge part of the documents dates to between the middle of the 5<sup>th</sup> century to the middle of the 4<sup>th</sup> century BC (fig. 1). In other words the first part of the history of the site remains undocumented by written sources. It's possible to explain this situation by arguing that only the later part of the documents was preserved. This phenomenon is well-known by philologists, and in particular by assyriologists who forged the (French) expression "Phénomène de fin d'archive"<sup>10</sup>.

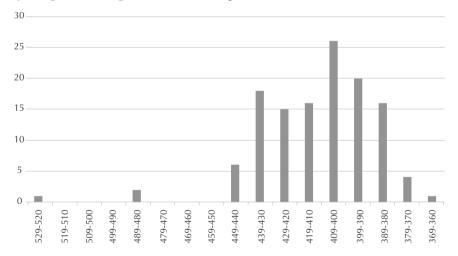


Fig. 1. Chronological distribution of the Ayn Manawir ostraca. (Abscissa: dates BC. Ordinate: Number of documents).

<sup>6.</sup> Parsons, 1971; Wagner, 1987: 162-164.

<sup>7.</sup> Cuvigny et alii, 1993.

<sup>8.</sup> Bagnall, 1997.

<sup>9.</sup> French translation in WAGNER, 1987: 279.

<sup>10.</sup> Joannès (dir.), 1995.

This explanation does not provide an answer to the whole question of the late chronological distribution of the ostraca. Part of them were found in sealed rubbish deposits while another part was discovered in the temple or in the houses. The Ayn Manawir documentation is therefore a mix of "dead" archives, composed of ostraca discarded in the trash, and "living" archives, suddenly interrupted by the abandonment of the site. Without any study on the archaeological context of the finding of the ostraca (it is a work in progress), the problem of the chronological distribution of the ostraca must remain open.

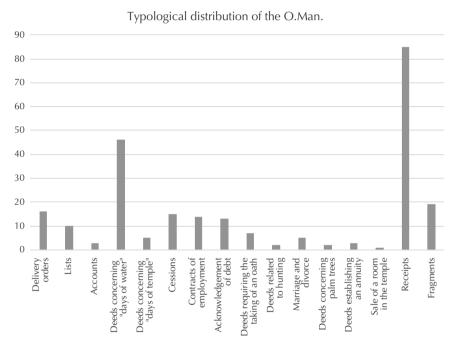


Fig. 2. Typological distribution of the Ayn Manawir ostraca.

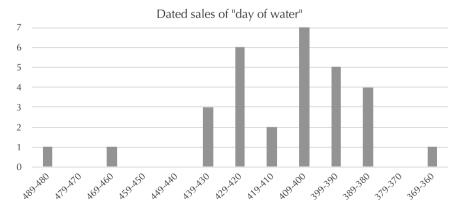


Fig. 3. Chronology of the dated document concerning sale of water. (Abscissa: dates BC. Ordinate: Number of documents).

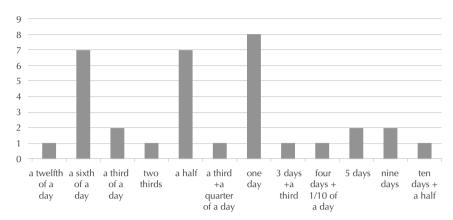


Fig. 4. Sizes of "days of water" attested in O.Man. (Abscissa: water day sizes. Ordinate: Number of documents).

Examining the distribution of the documents by type of document permits us to observe a clear pre-eminence of the more ephemeral type (fig. 2): the receipts (mainly drafted by the local temples). The receipts (85 documents) are followed by the deeds concerning the "day of water" (*hrw mw*) (47 documents). The chronology of these documents does not differ from that of the rest of the O.Man.

If we examine the size of the shares mentioned in the transactions, it appears that a large majority involved a small quantity of irrigation time, and a majority are inferior to one "day of water" (fig. 4).

The fragmentation of the "days of water" constitutes another enigma. Why the full "day of water" and why even more groups of "days of water" were so rarely sold? This question and the one concerning the chronological distribution could be enlightened by the examination of the agricultural landscape of Ayn Manawir.

The first pitfall is that if the "days of water" were sold with a plot of land, this field is never described precisely, and its surface area is never mentioned. In most cases, the notaries used a readymade formula saying that: the "days of water" were sold "with their field(s), their wood, their humus and their opening(s) (in) each plot" (irm n3y=f 3h.w n3y=f ht.w n3y=f kh(.w) n3y=f wn(.w) n ry.t nb.t, O. Man 3974 l. 5-7). This formula is not of great help for our goal of reconstructing the landscape through juridical documentation. It confirms, at most, that during the Persian period the agricultural landscape was very similar to that of today. The anthropologist Vincent Battesti gave a very vivid description of this type of landscape based on these observations of the Tunisian Jerid:

À l'exception de quelques rares terres blanches (ardj beyda), c'est-àdire sans culture, l'espace de l'oasis est un ensemble continu de jardins. Les jardins se touchent, les formes irrégulières de leur contour sont des frontières avec les jardins du voisin ou un chemin d'accès. Ces limites sont matérialisées au Jérid par une haie de palmes ou une butée de terre ou encore un drain. (Battesti, 2005: 45)

Reference	Date	Name of scribe	Archaeological location <sup>13</sup>
	From	n Ayn Manawir	
O.Man. 5525	394 BC	[ ]	MMA 516
O.Man. 5562	380 BC	Ounamenheb son of Harsiese	MMA 553
O.Man. 6817	380-362 BC	Nesinher son of Peteise	MMA 1163
O.Man. 5435	369 BC	Nesinher son of Peteise	MMAS (=South) House A
O.Man. 5440A	date in lacuna	Ounamenheb son of Harsiese	MMA 529
From the nearby site of Ayn Ziyada			
O. Man. 6997	313 BC	[ ]	Survey
O.Man. 6999-7003	288 BC	[ ]	Survey

**Tab. 1.** Lists of sales of "day of water" with the mention of "neighbours".

Most of the fields of Ayn Manawir could be cultivated *in infinito*, until exhaustion of the available water. Nevertheless at least seven deeds of sale mention, as in the case of the sale of fields or houses, "the neighbours of the water" ( $n_3$  hyn.w (n)  $p_3$  mw) designating the four lots surrounding the land attached to the water starting at the South (tab. 1) 12. A similar duality between undefined and delimited fields prevails in the Roman period documents from Kharga. In the so-called *Wells of Hibis* there's a clear distinction between the lands which were registered during surveys and the non-cadastral lands (ἐν απείρφ) which are not delimited.

The "neighbours" could be other "waters" but also topographic elements such as sand or rocks.

It is striking to note that none of the "waters" sold were surrounded by four other "waters" suggesting that they were situated at the edge of the village's terroir. This hypothesis is reinforced by the frequent attestations of "rocks" ( $\dot{\gamma}$ ) and "sands" ( $\dot{s}$ ') and clearly confirmed for O.Man. 6817 by the mention of "wells which are far away" on the northern side of the water.

<sup>11.</sup> Another ostracon concerning sale of "days of water" mentioning "neighbours" (dated to 375 BC) is kept at the Moscow Museum (Devauchelle, 1994 completed by Chauveau, 2001:139). Although this document has many common features with the ostraca of Ayn Manawir, its exact provenance within the Oasis of Kharga is not assured. Moreover, the fact that this text is still unpublished leads us to exclude it from the small corpus gathered here.

<sup>12.</sup> Posener, 1965, this practice was widely adopted in Greek papyrus of Egypt until about 300-350 AD (Clarysse, 2016).

<sup>13.</sup> Five of these deeds were found in one of the settlement areas (MMA) close to the temple of Osiris-iou in Ayn Manawir (MT), two come from the nearby site of Ayn Ziyada. The fact that at least two different scribes were the authors of these documents shows that the mention of the limits of a "water" does not correspond to the habit of a particular notary public but corresponds to a necessity.

Reference	Name of the water sold	South	North	East	West
O.Man. 5435	"the flow- ing wells"	"The water of Oudjarenef son of Thotirdis"	"the rock"	"The water of Rery"	"The water of Horoudja son of Paheb"
O.Man. 5562	"the water of the district [] of the village of Dush among the places of the upper side of Dush in the divine estate of the great god Amon of Hibis"	"The water of Petemouhe and the sands that we 'damaged' »	"The water of Onnophris son of AMENIRDIS"	"the rock of the necropolis path"	"the new upper land"
O.Man. 6817	Lacuna	"The water of [ ]"	"The wells which are far away"	"The rock"	"The sand »
O.Man. 5525		Lacuna			
O.Man. 5440A	Lacuna	"[ ]"	"[ ] Soutekhirdis"	"my fields of the water of Neshor"	"the sands of the upper side of Dush"
O. Man. 6997	"The water of Horkheby son of Amenirdis"	"the sb.w of the Water of the South with the lower water filled by it (=the water which is sold)"	"its fields"	" the <i>tww</i> "	"the water of Diameniry"

**Tab. 2.** Detailed presentation of the "neighbours".

The following analysis is first based on the group of five documents presented above. First of all, it will help us reconstitute a "landscape of boundaries". Then, by extracting and gathering all the names of the "waters" mentioned in the whole O.Man., I will suggest a hypothesis about the history of the site.

### Topography: between the rocks and the sand

Cadell and Remondon stressed the importance of the opposition between ằμμος "the desert of sand" and ὂρος "the rocky desert" in the Greek documentation<sup>14</sup>. The same duality exists in Arabic -the *raml* and the *ghard*- and obviously in Demotic. In three documents (5435; 5562; 6817) one of the water's boundaries consists of 'r "rocks"<sup>15</sup>. It could be the Demotic equivalent of the Greek ὂρος "mountain", attested in the Greek documentation of the oasis<sup>16</sup>. As pointed out by R. Bagnall, ὂρος is also, in this context, the "desert", the "Gebel" designating

<sup>14.</sup> Cadell, Rémondon, 1967: 343-349.

<sup>15.</sup> CDD '(03:1): 110. Dem. Gl. 68. Meeks 1972: 84 (104) about in r"rock" in toponymy.

<sup>16.</sup> Cadell, Rémondon, 1967: 343-349.

the end of the cultivated lands, delimited or not<sup>17</sup>. Besides this, three documents (O.Man. 5562; 6817; 5440A) mentions š' "sand" as spatial delimitation<sup>18</sup>. It should be noted that two of these mentions are positioned on the West side. The mention of the "sands of the upper side of Dush" (O. Man. 5540A) may come as a surprise since the site of Tell Dush is located just east of Ayn Manawir. The south "neighbour' of O. Man. 5562 – "The water of Petemouhe and the sands that we 'damaged'" – is extremely interesting from the point of view of agricultural practices since a sandy surface has been "damaged" meaning to repel sand, to extend the arable area linked to the "water of Petemouhe".

### Hydrography: "waters" and "wells"

The Egyptian  $p_3 mw n$  "the water of ..." is contracted in Greek as  $\pi \mu o \nu v^{-20}$ . In Greek Ostraca from Dush and Ayn Waqfa, we find thus the Greek toponym Mounosire/Pmousnosire which is the exact equivalent of the Demotic p3 mw n Wsir "the water of Osiris"<sup>21</sup>. In the same way, Michel Chauveau remarked that a parallel can be drawn between the Demotic toponym p<sub>3</sub> mw n n<sub>3</sub> nhy.w "The water of the Sycamores" (O.Man.) and the Greek πηγής Cυκαμινεια "Spring of the sycamores" (O. Waqfa)<sup>22</sup>. This example tends to illustrate the consistency that existed between the hydronyms of Egyptian origin and that of Greek origin within the oasis. The Demotic p3 mw n Iy-m-htp "The water of Imhotep" attested in the ostraca of Ayn Manawir<sup>23</sup> is therefore the exact parallel of the Greek *Pmoun Imouthou* present in the Kellis Agricultural Book (21 instances). The editor of this last document, Roger Bagnall gave a definition of these "The Pmoun toponyms" which were for the most part channels or "wells around which there was cultivation and perhaps a small settlement, even a few houses"24. "Channel or wells"? The same imprecision is present in the definition of the Egyptian toponyms p 3 mw as explained by Dimitri Meeks with regards to the Edfu donation Text:

Tout au long du texte *mw* a sans doute le plus souvent le sens de canal. Mais ce terme désigne en général un élément hydrographique quelconque. Il est donc difficile d'apprécier les différentes nuances qu'il est susceptible de revêtir ici.<sup>25</sup>

Moreover, the presence of this toponym of Egyptian origin does not exclude the use of the Greek hydronym  $\pi\eta\gamma\dot{\eta}$  "source" or an accumulation basin linked to

<sup>17.</sup> Bagnall 1997: 75.

<sup>18.</sup> Meeks, 1972: 106 (185) š'y "langue de sable cultivée".

<sup>19.</sup> Applied to things, the verb th takes the meaning "to damage", Wb. V. 319 thy §. II.

<sup>20.</sup> Parsons, 1971; Cuvigny et alii, 1993: 21; Chauveau, 2001.

<sup>21.</sup> Mounosire, O. Waqfa 42. 1; Pmounosire: 46,2; 47,2; 71,1. O. Dush 339, 2n. et O. Dush 210.

<sup>22.</sup>O.Waqfa 22.2 and 61.1. Chauveau, 2001:138 notes that these two toponyms designate two different sources.

<sup>23.</sup> O.Man. 3388.

<sup>24.</sup> Bagnall, 1997: 75.

<sup>25.</sup> Meeks, 1972: 63 (47).

an artesian spring (according to a proposal by Guy Wagner)<sup>26</sup>, which is attested in the North<sup>27</sup> as in the South<sup>28</sup> of the Oasis.

The contraction process identified for  $p_3$  mw  $n = \pi\mu$ ouv- is also attested for the Egyptian  $t_3$  hnm.t "the well" and the Greek  $\tau\chi$ ov-, both well attested in the toponymy of the Great Oasis. O.Man. 5435 contains twice the expression hnm.t hlt(.t). In the Dakhla Stela  $(10^{th}$  century BC), hnm.t could designate artesian well²9. The word hlt(.t) is in the position of an adjective as for the Coptic healtharpoonup synonymous with the Greek  $\chi$ e $holdsymbol{u}$ 0 and  $holdsymbol{u}$ 1. This term could most likely refer to wells whose water under pressure flowed continuously, such as those described by Olympiodorus (FHG4, 64, 33). The fact that the use of hnm(.t) hlt(.t) was governed by "days of water" confirms this assumption. The hnm(.t) hlt(.t), the "flowing wells" was most likely an autonomous source, located away from the  $holdsymbol{u}$ 1 has also documents mentioning "neighbours" concern land situated on the periphery of the main agricultural area.

## The name of the "waters" and the origin of the irrigation works at Ayn Manawir

Returning to the heart of the Ayn Manawir *terroir*, the Demotic documentation contains no less than 67 names of "water" (Annex 1). An overwhelming majority of them are composed with the names of male individuals<sup>32</sup>. The rest are formed with topographical or institutional elements (Annex 2). The importance of the hydronyms composed with names of private persons tends to prove that a large part of the irrigation system was created by local individuals whose names remained tied to the water channels they created, even after death. This fact weakens the assumption that the village settled in Ayn Manawir took part in a pioneering front initiated by the Persian power in the Oasis of Kharga. The French papyrologist Guy Wagner who frequently visited the oasis of the Western desert at the end of the last century describes that a similar situation prevailed in the surroundings of Kharga City:

Aujourd'hui à Khargeh, les sources et les puits portent souvent ces noms d'anciens propriétaires dont personne ne se soucie plus: Aïn el Cheikh, Aïn Abd el-Razek etc [...] Parfois, ils sont désignés d'une manière qui rappelle par qui ils ont été forés: ainsi, à Khargeh, il y a trois Bir Mohazfa « puits gouvernementaux », des puits forés par le Gouvernorat; d'autres sont désignés par leurs caractéristiques principales: Aïn Gouheita « la

<sup>26.</sup> Wagner, 1987: 281-282.

<sup>27.</sup> Parsons, 1971.

<sup>28.</sup> O. Waqfa 43, 3 πηγή Cενβορίνου "the spring of the northern places" (on Cενβορίνου, see O. Dush 60, 2 n).

<sup>29.</sup> Gardiner, 1930.

<sup>30.</sup> Crum, CD 630a.

<sup>31.</sup> The Online Liddell-Scott-Jones Greek-English Lexicon.

<sup>32.</sup> This situation is well attested in Egyptian agricultural hydronymy in both demotic and Greek, Chauveau, 2001:138.

source profon of », Aïn Ziyada « la source abondante », Aïn Héloua « La belle », « La douce », Aïn Murra « L'amère » (entendez la saumâtre) etc [...] (Wagner, 1987)

The empirical observation made by Wagner was verified by the anthropologist Jacques Hivernel in his book devoted to the city of Balat in Dakhla oasis:

Il existait par le passé une forte corrélation entre la possession de puits ou de sources et la distribution territorial des différents groupes sociaux présentés à Balât. A chaque lignage correspondait des puits ou des sources et des terres localisées dans des parties spécifiques de l'espace villageois. Selon le modèle idéal, l'eau d'un puit ou d'une source appartenait à un lignage qui en avait l'exploitation exclusive. Le système de parenté jouait un grand rôle dans les rapports sociaux de production et la division du travail. Puis le modèle s'est transformé, l'eau d'un puit ou d'une source a pu être aliéné à des gens qui n'appartenait pas au lignage, soit pour acquitter la dot d'un mariage soit, plus récemment, par vente. (HIVERNEL, 1989: 92)

In this passage, Jacques Hivernel proposes to distinguish two successive stages in the patrimonial history of the "waters" in the Balat. In a first stage, each "water" was in the hands of a single family. During this period the "waters" bore the names of the chief of the group who performed the digging operations. Then, in a second stage, through matrimonial and inheritance plays, the "waters" became progressively independent from the family groups. A significant part of the available irrigation time was held by people who were not members of the progeny of the pioneers. A hydronym such as "the water of the children of Horkheb" bears the trace of a transmission that may have taken place within the same family. However, the fact that this hydronym is unique tends to show that it was rather difficult for a family to control the totality of their "water" for more than two generations.

The patrimonial history of the "waters" constitutes a key to understanding the belated nature of the sales mentioning neighbours. In light of the anthropological parallels, we may assume that during a first stage of the history of the site, between the end of the 6th century and the middle of the 5th century BC, the transactions concerning the waters were primarily intra-familial exchanges due to inheritance or between brothers and sisters. Combined with the "phénomène de fin d'archives", this context could explain the scarcity of written sources; strong internal social control is more efficient than a contract to protect the transactions. In addition, after two or three generations, the sizes of the shares of water were still important, and it was easy for the family members to know who had what. In the second part, from the middle of the 5th century to the middle of the 4th century BC, the shares became increasingly fragmented. Without the help of the written agreements signed before a notary, the family members and the inhabitants of the village were unable to keep abreast of the names of the owners and the size of their shares. The water management system became both disconnected from the "pioneering families" and too complex to be managed orally. This evolution could explain the increasing number of written documents from the middle of the 5<sup>th</sup> century BC to the 80s of the 4<sup>th</sup> century BC (see fig. 1 & 3). The appearance, in later deeds concerning sale of water, of clauses devoted to the delimitation of the fields strengthens the hypothesis; after facing the fragmentation of the water shares with the help of the written agreements, the peasants of Ayn Manawir were confronted with the problem of the entanglement of the fields. They found a solution by importing the cadastral description used in the deeds of land sale<sup>33</sup>.

At the same time, chronological analysis of hydronyms shows that, since the beginning of the 4<sup>th</sup> century BC, names formed on topographical and/or institutional elements<sup>34</sup> were inserted alongside the anthroponymic forms, which largely dominated in the 5<sup>th</sup> century BC (see Annex 3). The names of the founders of water were gradually losing their importance in favour of topographical and institutional realities. The fact, underlined above, that the mentions of *hum.t.*, artesian wells, independent of the village's irrigation system, appear exclusively in very late documents (O.Man. 6817, 380-362 BC and 5435, 369 BC) must be interpreted in this context of transformation of the *terroir*. This could mean that the depletion of the perched aquifer that until then fed the irrigation canals forced the inhabitants to move the fields around the village closer to the artesian wells that remained active. The analysis of Ayn Manawir Demotic toponymy thus makes it possible to set the general framework of a local agricultural history of the village that probably began at the end of the 6<sup>th</sup> century BC with the arrival of pioneer families who opened the first *foggara* in the hillock of Ayn Manawir, only to finish a century and a half later with the gradual depletion of the perched aquifer.

### **Philogical Abbreviations**

Crum, CD = Crum W.E., Coptic Dictionary, Oxford: OUP, 1939.

CDD = JOHNSON J., Chicago Demotic Dictionary, The Oriental Institute Chicago (https://oi.uchicago.edu/research/publications/demotic-dictionary-oriental-institute-university-chicago).

Dem. Gl. = Erichsen W., Demotisches Glossar, Copenhagen, 1954.

Wb. = Wörterbuch der ägyptischen Sprache.

### **Bibliography**

Agut-Labordère D., forthcoming.— Qu'est-ce qu'un « jour d'eau »? L'eau et la terre à 'Ayn Manâwir (Oasis de Kharga) v<sup>e</sup>-Iv<sup>e</sup> siècle av. J.-C. *In*: Bouffier S. (ed.) *L'eau dans tous ses états. 5e colloque HYDRΩMED*.

Andrews C.A., 1994. – Pathyrite Waterways in documents of Ptolemaic date. *In*: Menu B. (ed.), *Les problèmes institutionnels de l'eau* en Égypte ancienne et dans l'Antiquité méditerranéenne: 29-36. Cairo: IFAO (Bibliothèque d'Étude 110).

BAGNALL R.S., 1997.— *The Kellis Agricultural Account Book* (P.Kell.IV gr.). Oxford: Oxbow books (Dakhleh Oasis Project: Monograph 7; Oxbow Monograph 92).

<sup>33.</sup> Chauveau, 2001.

<sup>34.</sup> The institution could be designated by its name or by a title as \$p\_3 mw n Pr-'3". The water of the king" (Andrews, 1994: 30 P.Adler 13 from Gebelein) or \$p\_3 mw n n\_3 w'hw". The water of the priests" (Meeks, 1972: 84 (103), Edfu Donation Text).

- BATTESTI V., 2005. Jardins au désert. Évolutions des pratiques et savoirs oasiens, Jérid tunisien. Paris: Éditions IRD (À travers champs).
- BOUCHARLAT R., 2001. Galeries souterraines de captage dans la Péninsule d'Oman au I<sup>er</sup> millénaire avant J.-C. Questions sur leurs relations avec les galeries du Plateau iranien. *In*: BRIANT P. (ed.), *Irrigation et drainage dans l'Antiquité. Qanat et canalisations souterraines en Iran, en Égypte et en Grèce*: 157-183. Paris: Thotm (Persika 2).
- BOUCHARLAT R., 2016.— *Qanāt* and *Falaj*: Polycentric and Multi-Period Innovations. Iran and the United Arab Emirates as Case Studies. *In*: Angelakis A., Chiotis E., Eslamian S., Weingartner H. (eds), *Underground Aqueducs Handbook*. New York: CRC Press: 279-301.
- BOUSQUET B., 1996.— Tell-Douch et sa région. Géographie d'une limite de milieu à une frontière d'Empire. Cairo: IFAO (Documents des fouilles de l'IFAO 31).
- CADELL H., RÉMONDON R., 1967. Sens et emplois de τὸ ὄρος dans les documents papyrologiques. *Revue des Études Grecques* 80: 343-349.
- Chauveau M., 2001. Les qanats dans les ostraca de Manâwir. In: Briant P. (ed.), Irrigation et drainage dans l'Antiquité. Qanat et canalisations souterraines en Iran, en Égypte et en Grèce: 137-142. Paris: Thotm (Persika 2).
- CLARYSSE W., 2016. La localisation topographique de maisons et de terres. *In*: Dhennin S., Somaglino C. (eds.), *Décrire, imaginer, construire l'espace: toponymie égyptienne de l'Antiquité au Moyen Âge. Actes des colloques du 30 novembre 2011 et 23-24 novembre 2012: 207-216. Cairo: IFAO.*
- Cuvigny H., Hussein A., Wagner G., 1993.– *Les ostraca grecs d'Aïn Waqfa—Oasis de Kharga*. Cairo. IFAO (Documents de Fouilles de l'IFAO 30).
- DEVAUCHELLE D., 1994.— Un contrat de vente de journées d'exploitation de l'eau d'un hydreuma. *In*: Menu B. (ed.), *Les problèmes institutionnels de l'eau en Égypte ancienne et dans l'Antiquité méditerranéenne*: 153-156. Cairo: IFAO (Bibliothèque d'Étude 110).
- Gardiner A. H., 1930. The larger Dakhla Stela. Journal of Egyptian Archaeology 19: 19-30.
- HIVERNEL J., 1996.— Balat, étude ethnologique d'une communauté rurale. Cairo: IFAO (Bibliothèque d'Étude 113).
- JOANNÈS F., 1995.— Table ronde « Les phénomènes de fin d'archives en Mésopotamie ». Revue d'Assyriologie 89/1-2: 1-147.
- MEEKS D., 1972.— Le grand texte des donations au temple d'Edfou. Cairo: IFAO (Bibliothèque d'Étude 59).
- Parsons J., 1971.—The Wells of Hibis. Journal of Egyptian Archaeology 57: 165-180.
- Posener G, 1965. Sur l'orientation et l'ordre des points cardinaux chez les Égyptiens. Nachrichten der Akademie der Wissenschaften in Göttingen I, Philologisch-Historische Klasse 1965 10: 65-78.
- WAGNER G., 1987.— Les oasis d'Égypte à l'époque grecque, romaine et byzantine d'après les documents grecs. Cairo: IFAO (Bibliothèque d'Étude 100).
- WUTTMANN M., GONON T., THIERS C., 2000.—The Qanats of 'Ayn-Manâwir (Kharga Oasis, Egypt), *Journal of Achaemenid Studies and Researches* 1: 1-9.
- WUTTMANN M., 2001. Les Qanats de 'Ayn-Manâwîr (oasis de Kharga, Égypte) In: BRIANT P. (ed.), Irrigation et drainage dans l'Antiquité. Qanat et canalisations souterraines en Iran, en Égypte et en Grèce: 109-136. Paris: Thotm (Persika 2).

### **Annex**

IFAO number of the document (ascending order)	Hydronym
3387; 3388; 3389	water of Paouher
3387; 3388; 5446	water of the children of Horkheb
3387; 4016; 4032; 4163; 4302; 4338A	water of the sycamores
3388	water of Paheb
3388	water of Pahoush
3388	water of Imhotep
3388; 4338A	water of Onnophris
3389	water of Paiouiouher
3389	water of Petosirisiou
3389	water of Imhotep son of Horkheb
3389	water of Setekhirdis
3389; 4603	water son of Oudjarenef
3389; 3437; 3487; 3974	water of Djedthot
3406; 4661; 6997	low water
3406; 3391	water of Berhor
3423	South water of the hunting grounds
3423	water of Petubastis
3423	South water of Horoudja son of Peteise
3424	water of Takhery
3927	water of Horkheb
3928	water of the basin
3935	water of the lower path
3975; 4980	water of Djedthot son of Tadis
4041	water of Khaousenmout
4149	South water of Horoudja which is in the lower side
4164	water of Khaous
4338A	water of Paiher
4338A	East water of Seten
4338A	West water of Horkheb
4603	water of Hor son of

IFAO number of the document (ascending order)	Hydronym
4613	North water of Horoudja
4990	water of Kheras
5256	water of Thot [ ]
5432	South water of Horoudja son of Peteise which is in the district of the peasants
5435	water of Horoudja son of Paheb
5435	water of Rery
5435	The flowing wells which are in the districts of the lower side of Dush
5435; 5470	water of Oudjarenef son of Thotirdis
5437	water [] which is in the territory of the lower side of Dush
5440; 5440A	water of Neshor
5445	water of Horkheb son of NP
5462	[water] of the lower channel
5482	water of Aou
5485	South water of Horoudja son of Peteise Dush in the divine domain of the great god Amenheb
5485	South water of Horoudja son of Peteise around the houses of the lower side of Dush in the divine domain of the great god Amenheb
5494	water of the channels
5504	water of Paoun
5509	water of Parerou
5557	South water of Horoudja son of Peteise which is in the divine domain
5560	water of Horoudja son of Ptahmes
5562	water of Petemehoue
5562	water of Onnophris son of Amenirdis
5562	water of the district of the village of Dush
5577; 6999-7003	South water
5578	South water of which is in the district of the lower side of Dush
5583	water of the divine domain
5994	water of the children of Horkheb which are the dis- trict of the goddess

IFAO number of the document (ascending order)	Hydronym
6817	The wells which are outside in the west
6837	water of Peteamenheb son of Petosiris
6841A; 3389; 4268	water of Horoudja
6855	water of Peteamenheb son of Es[ ]
6855	water of Peteamenheb son of Rery
6855	water which goes to the houses of the peasants in the lower side in the divine domain of the great god Amenheb
6997; 6999-7003	water of Diameniry
6997; 6999-7003	water of Horkheb son of Amenirdis
6999-7003	water of Paheb son of Osirkha
6999-7003; 3406	high water

**Annex 1.** List of hydronyms attested in the ostraca of Ayn Manawir (sorted by increasing inventory number).

Hydronyms with anthroponym (52)		
water of Paouher	3387; 3388; 3389	
water of the children of Horkheb	3387; 3388; 5446	
water of Paheb	3388	
water of Pahoush	3388	
water of Imhotep	3388	
water of Onnophris	3388; 4338A	
water of Paiouiouher	3389	
water of Petosirisiou	3389	
water of Imhotep son of Horkheb	3389	
water of Setekhirdis	3389	
water son of Oudjarenef	3389; 4603	
water of Djedthot	3389; 3437; 3487; 3974	
water of Berhor	3406; 3391	
water of Petubastis	3423	
South water of Horoudja son of Peteise	3423	
water of Takhery	3424	
water of Horkheb	3927	

Hydronyms with anthroponym (52)	
water of the basin	3928
water of the lower path	3935
water of Djedthot son of Tadis	3975; 4980
water of Khaousenmout	4041
South water of Horoudja which is in the lower side	4149
water of Khaous	4164
water of Paiher	4338A
East water of Seten	4338A
West water of Horkheb	4338A
water of Hor son of	4603
North water of Horoudja	4613
water of Kheras	4990
water of Thot [ ]	5256
South water of Horoudja son of Peteise which is in the district of the peasants	5432
water of Horoudja son of Paheb	5435
water of Rery	5435
water of Oudjarenef son of Thotirdis	5435; 5470
water of Neshor	5440; 5440A
water of Horkheb son of NP	5445
South water of Horoudja son of Peteise around the houses of the lower side of Dush in the divine domain of the great god Amenheb	5485
water of the channels	5494
water of Paoun	5504
water of Parerou	5509
South water of Horoudja son of Peteise which is in the divine domain	5557
water of Horoudja son of Ptahmes	5560
water of Petemehoue	5562
water of Onnophris son of Amenirdis	5562
South water of Horoudja son of Peteise Dush in the divine domain of the great god Amenheb	5485
water of Peteamenheb son of Petosiris	6837

Hydronyms with anthroponym (52)	
water of Horoudja	6841A; 3389; 4268
water of Peteamenheb son of Es[ ]	6855
water of Peteamenheb son of Rery	6855
water of Diameniry	6997; 6999-7003 (from Ayn Ziyada)
water of Horkheb son of Amenirdis	6997; 6999-7003
water of Paheb son of Osirkha	6999-7003
Hydronyms with landscape, topographic or institut	ional elements (13)
water of the sycamores	3387; 4016; 4032; 4163; 4302; 4338A
low water	3406; 4661; 6997
South water of the hunting grounds	3423
The flowing wells which are in the districts of the lower side of Dush	5435
water [] which is in the territory of the lower side of Dush	5437
[water] of the lower channel	5462
water of the district of the village of Dush	5562
South water	5577; 6999-7003
South water of which is in the district of the lower side of Dush	5578
water of the children of Horkheb which are the district of the goddess	5994
The wells which are outside in the West	6817
water which goes to the houses of the peasants in the lower side in the divine domain of the great god Amenheb	6855
high water	6999-7003; 3406

**Annex 2.** Composition of the Ayn Manawir hydronyms (sorted by increasing inventory number)

IFAO number of the document	Hydronym	Date
4613	North water of Horoudja	483
3391	water of Berhor	443
5560	water of Horoudja son of Ptahmes	438
6841A	water of Horoudja	438
5578	South water of which is in the district of the lower side of Dush	437
4980	water of Djedthot son of Tadis	436

IFAO number of the document	Hydronym	Date	
4164	water of Khaous	436	
5504	water of Paoun	429	
5437	water [] which is in the territory of the lower side of Dush	428	
3406	water of Berhor	427	
	South water of the hunting grounds		
3423	water of Petubastis	427	
	South water of Horoudja son of Peteise		
3935	water of the lower path	426	
5994	water of the children of Horkheb which are the district of the goddess	425	
5557	South water of Horoudja son of Peteise which is in the divine domain	420	
4302	water of the sycamores	417	
6837	water of Peteamenheb son of Petosiris	417	
3927	water of Horkheb	414	
4041	water of Khaousenmout	413	
	water of the sycamores		
	water of Onnophris		
4338A	water of Paiher	411	
	East water of Seten		
	West water of Horkheb		
3928	water of the basin	410	
3975	water of Djedthot son of Tadis	408	
4163	water of the sycamores	407	
3974	water of Djedthot	407	
5462	[water] of the lower channel	407	
5446	water of the children of Horkheb	406	
5445	water of Horkheb son of NP	406	
	water of Peteamenheb son of Es[ ]		
(055	water of Peteamenheb son of Rery	401	
6855	water which goes to the houses of the peasants in the lower side in the divine domain of the great god Amenheb	401	

5432         South water of Horoudja son of Peteise which is in the district of the peasants         396           5509         water of Parerou         393           5470         water of Oudjarenef son of Thotirdis         392           5485         South water of Horoudja son of Peteise Dush in the divine domain of the great god Amenheb         389           5485         South water of Horoudja son of Peteise around the houses of the lower side of Dush in the divine domain of the great god Amenheb         389           5494         water of Horoudja son of Peteise around the houses of the lower side of Dush in the divine domain of the great god Amenheb         389           5577         South water         383           6817         The wells which are outside in the West         362           5583         water of Horoudja son of Paheb         381           6482         water of Horoudja son of Paheb         381           5435         water of Oudjarenef son of Thotirdis         369           5435         water of Horoudja son of Amenirdis         369           6997         low water         313           6997         low water         313           6999-7003         water of Paheb son of Osirkha         313           6999-7003         water of Diameniry         251	IFAO number of the document	Hydronym	Date	
5470         water of Oudjarenef son of Thotirdis         392           5485         South water of Horoudja son of Peteise Dush in the divine domain of the great god Amenheb         389           5485         South water of Horoudja son of Peteise around the houses of the lower side of Dush in the divine domain of the great god Amenheb         389           5494         water of the channels         388           5577         South water         389/383           4990         water of Kheras         383           6817         The wells which are outside in the West         362           5583         water of the divine domain         388           5482         water of Aou         381           water of Horoudja son of Paheb         water of Oudjarenef son of Thotirdis         369           5435         water of Rery         369           The flowing wells which are in the districts of the lower side of Dush         369           6997         low water         313           6999-7003         South water         313           6999-7003         water of Diameniry         288	5432		396	
South water of Horoudja son of Peteise Dush in the divine domain of the great god Amenheb  South water of Horoudja son of Peteise around the houses of the lower side of Dush in the divine domain of the great god Amenheb  5494 water of the channels  5577 South water  388, 388  5577 South water  389,383  4990 water of Kheras  5183 water of Kheras  5583 water of the divine domain  388  5482 water of Aou  381  water of Horoudja son of Paheb  water of Oudjarenef son of Thotirdis  water of Rery  The flowing wells which are in the districts of the lower side of Dush  water of Horkheb son of Amenirdis  6997 low water  6999-7003  6999-7003  South water  water of Diameniry  288	5509	water of Parerou	393	
5485         the divine domain of the great god Amenheb         389           5494         water of the channels         388           5577         South water         389/383           4990         water of Kheras         383           6817         The wells which are outside in the West         380-362           5583         water of the divine domain         388           5482         water of Aou         381           water of Horoudja son of Paheb         water of Oudjarenef son of Thotirdis           water of Rery         The flowing wells which are in the districts of the lower side of Dush         369           6997         low water         313           6997-7003         South water         313           6999-7003         water of Paheb son of Osirkha         288           high water         water of Diameniry         288	5470	water of Oudjarenef son of Thotirdis	392	
South Water of Profoudja son of Peterse around the houses of the lower side of Dush in the divine domain of the great god Amenheb				
5577         South water         389/383           4990         water of Kheras         383           6817         The wells which are outside in the West         380-362           5583         water of the divine domain         388           5482         water of Aou         381           5435         water of Horoudja son of Paheb         water of Oudjarenef son of Thotirdis           water of Rery         The flowing wells which are in the districts of the lower side of Dush         369           6997         low water         313           South water         313           6999-7003         water of Paheb son of Osirkha high water         288	5485	the houses of the lower side of Dush in the divine	389	
4990       water of Kheras       383         6817       The wells which are outside in the West       380-362         5583       water of the divine domain       388         5482       water of Aou       381         5435       water of Horoudja son of Paheb         water of Rery       water of Rery       369         The flowing wells which are in the districts of the lower side of Dush       water of Horkheb son of Amenirdis         6997       low water       313         South water       water of Paheb son of Osirkha       high water         water of Diameniry       288	5494	water of the channels	388	
The wells which are outside in the West  380-362  5583 water of the divine domain  388  5482 water of Aou  381  water of Horoudja son of Paheb  water of Oudjarenef son of Thotirdis  water of Rery  The flowing wells which are in the districts of the lower side of Dush  water of Horkheb son of Amenirdis  6997 low water  South water  water of Paheb son of Osirkha  high water  water of Diameniry	5577	South water	389/383	
The wells which are outside in the West  362  5583  water of the divine domain  388  5482  water of Aou  381  water of Horoudja son of Paheb  water of Oudjarenef son of Thotirdis  water of Rery  The flowing wells which are in the districts of the lower side of Dush  water of Horkheb son of Amenirdis  6997  low water  South water  water of Paheb son of Osirkha  high water  water of Diameniry	4990	water of Kheras	383	
water of Aou  water of Horoudja son of Paheb  water of Oudjarenef son of Thotirdis  water of Rery  The flowing wells which are in the districts of the lower side of Dush  water of Horkheb son of Amenirdis  6997  low water  South water  water of Paheb son of Osirkha  high water  water of Diameniry  288	6817	The wells which are outside in the West		
water of Horoudja son of Paheb  water of Oudjarenef son of Thotirdis  water of Rery  The flowing wells which are in the districts of the lower side of Dush  water of Horkheb son of Amenirdis  6997  low water  South water  water of Paheb son of Osirkha  high water  water of Diameniry	5583	water of the divine domain	388	
water of Oudjarenef son of Thotirdis  water of Rery The flowing wells which are in the districts of the lower side of Dush water of Horkheb son of Amenirdis  6997 low water South water water of Paheb son of Osirkha high water water of Diameniry  288	5482	water of Aou	381	
5435  water of Rery The flowing wells which are in the districts of the lower side of Dush water of Horkheb son of Amenirdis  6997  low water South water water of Paheb son of Osirkha high water water of Diameniry  369  288		water of Horoudja son of Paheb		
The flowing wells which are in the districts of the lower side of Dush  water of Horkheb son of Amenirdis  6997 low water  South water  water of Paheb son of Osirkha high water  water of Diameniry  288		water of Oudjarenef son of Thotirdis		
lower side of Dush water of Horkheb son of Amenirdis  6997 low water  South water water of Paheb son of Osirkha high water water of Diameniry  288	5435	water of Rery	369	
South water   313		The flowing wells which are in the districts of the lower side of Dush		
South water  water of Paheb son of Osirkha  high water  water of Diameniry		water of Horkheb son of Amenirdis		
water of Paheb son of Osirkha high water water of Diameniry  288	6997	low water	313	
high water water of Diameniry	6999-7003	South water		
high water water of Diameniry		water of Paheb son of Osirkha		
,		high water	288	
4661 low water 251		water of Diameniry		
	4661	low water	251	

Annex 3. Chronology of Ayn Manawir hydronyms

Hydronyms mentioning an anthroponym in first position
Hydronyms with landscape or institutional elements
Unclassified hydronyms

### Dans la même collection

- 1983 Caractérisation, datation, technique de la peinture antique: la peinture funéraire, actes des III<sup>e</sup> rencontres d'archéologie et d'histoire d'Antibes, 12-14 octobre 1982, Valbonne, Éditions APDCA, 120 p.
- 1984 Tremblements de terre: histoire et archéologie, actes des IV<sup>e</sup> rencontres d'archéologie et d'histoire d'Antibes, 2-4 novembre 1983, Valbonne, Éditions APDCA, 320 p.
- 1985 L'exploitation de la mer de l'Antiquité à nos jours: la mer, lieu de production (t. 1), actes des V° rencontres d'archéologie et d'histoire d'Antibes, 24-26 octobre 1984, Valbonne, Éditions APDCA, 244 p.
- 1986 L'exploitation de la mer de l'Antiquité à nos jours: la mer comme lieu d'échanges et de communication (t. II), actes des VI<sup>e</sup> rencontres d'archéologie et d'histoire d'Antibes, 24-26 octobre 1985, Valbonne, Éditions APDCA, 320 p.
- **1987** Archéologie et médecine, actes des VII<sup>e</sup> rencontres d'archéologie et d'histoire d'Antibes, 23-25 octobre 1986, Juan-les-Pins, Éditions APDCA, 588 p. (épuisé).
- 1988 L'archéologie et son image, actes des VIIIe rencontres d'archéologie et d'histoire d'Antibes, 29-31 octobre 1987, Juan-les-Pins, Éditions APDCA, 340 p.
- 1989 Tissage, corderie et vannerie: approches archéologiques, ethnologiques, technologiques, actes des IX<sup>e</sup> rencontres d'archéologie et d'histoire d'Antibes, 20-22 octobre 1988, Juan-les-Pins, Éditions APDCA, 317 p. (épuisé).
- **1990** Archéologie et espaces, actes des X<sup>e</sup> rencontres d'archéologie et d'histoire d'Antibes, 19-21 octobre 1989, Juan-les-Pins, Éditions APDCA, 524 p. (épuisé).
- 1991 25 ans d'études technologiques en Préhistoire : bilan singulier et perspectives, actes des XI<sup>e</sup> rencontres d'archéologie et d'histoire d'Antibes, 18-20 octobre 1990, Juan-les-Pins, Éditions APDCA, 398 p. (épuisé).
- **1992** Ethnoarchéologie: justification, problèmes, limites, actes des XIIe rencontres d'archéologie et d'histoire d'Antibes, 17-19 octobre 1991, Juan-les-Pins, Éditions APDCA, 454 p. (épuisé).
- **1993** Exploitation des animaux sauvages à travers le temps, actes des XIII<sup>e</sup> rencontres d'archéologie et d'histoire d'Antibes, 15-17 octobre 1992, Juan-les-Pins, Éditions APDCA, 540 p. (épuisé).
- 1994 Terre cuite et société: la céramique, document technique, économique, culturel, D. Binder, J. Courtin (dir.), actes des XIVe rencontres d'archéologie et d'histoire d'Antibes, 21-23 octobre 1993, Juan-les-Pins, Éditions APDCA, 500 p. (épuisé).
- 1995 L'homme et la dégradation de l'environnement, S. Van der Leeuw (dir.), actes des XV<sup>e</sup> rencontres d'archéologie et d'histoire d'Antibes, 20-22 octobre 1994, Sophia Antipolis, Éditions APDCA, 516 p.
- **1996** L'identité des populations archéologiques, actes des XVI<sup>e</sup> rencontres d'archéologie et d'histoire d'Antibes, 19-21 octobre 1995, Sophia Antipolis, Éditions APDCA, 462 p.
- 1997 La dynamique des paysages protohistoriques, antiques, médiévaux et modernes, J. Burnouf, J.-P. Bravard, G. Chouquer (dir.), actes des XVIIe rencontres d'archéologie et d'histoire d'Antibes, 19-21 octobre 1996, Sophia Antipolis, Éditions APDCA, 624 p.
- 1998 Économie préhistorique: les comportements de subsistance au Paléolithique, J.-P. Brugal, L. Meignen, M. Pathou-Mathis (dir.), actes des XVIII<sup>e</sup> rencontres d'archéologie et d'histoire d'Antibes, 23-25 octobre 1997, Sophia Antipolis, Éditions APDCA, 467 p.
- **1999** Habitat et société, F. Braemer, S. Cleuziou, A. Coudart (dir.), actes des XIX<sup>e</sup> rencontres d'archéologie et d'histoire d'Antibes, 22-24 octobre 1998, Antibes, Éditions APDCA, 540 p.
- 2000 Arts du feu et productions artisanales, P. Pétrequin, P. Fluzin, J. Thiriot, P. Benoit (dir.), actes des XX<sup>e</sup> rencontres d'archéologie et d'histoire d'Antibes, 21-23 octobre 1999, Antibes, Éditions APDCA, 628 p.
- **2001** *Datation*, J.-N. Barrandon, P. Guibert, V. Michel (dir.), actes des XXI<sup>e</sup> rencontres d'archéologie et d'histoire d'Antibes, 19-21 octobre 2000, Antibes, Éditions APDCA, 438 p.
- 2002 Le travail du cuir de la Préhistoire à nos jours, F. Audoin-Rouzeau, S. Beyries (dir.), actes des XXII<sup>e</sup> rencontres d'archéologie et d'histoire d'Antibes, 18-20 octobre 2001, Antibes, Éditions APDCA, 496 p.

- 2003 Le traitement des récoltes : un regard sur la diversité du Néolithique au présent, P. C. Anderson, L. S. Cummings, T. K. Schippers, B. Simonel (dir.), actes des XXIIIe rencontres d'archéologie et d'histoire d'Antibes, 17-19 octobre 2002, Antibes, Éditions APDCA, 524 p.
- 2004 Petits animaux et sociétés humaines. Du complément alimentaire aux ressources utilitaires, J.-.P. Brugal, J. Desse (dir.), actes des XXIV<sup>e</sup> rencontres d'archéologie et d'histoire d'Antibes, 23-25 octobre 2003, Antibes, Éditions APDCA, 546 p.
- 2005 Temps et espaces de l'homme en société. Analyses et modèles spatiaux en archéologie, J.-F. Berger, F. Bertoncello, F. Braemer, G. Davtian, M. Gazenbeek (dir.), actes des XXV<sup>e</sup> rencontres d'archéologie et d'histoire d'Antibes, 21-23 octobre 2004, Antibes, Éditions APDCA, 534 p.
- Normes techniques et pratiques sociales. De la simplicité des outillages pré- et protohistoriques, L. Astruc, F. Bon, V. Léa, P.-Y. Milcent, S. Philibert (dir.), actes des XXVIe rencontres d'archéologie et d'histoire d'Antibes, 20-22 octobre 2005, Antibes, Éditions APDCA, 434 p.
- 2007 Les civilisations du renne d'hier et d'aujourd'hui, S. Beyries, V. Vaté (dir.), actes des XXVII<sup>e</sup> rencontres d'archéologie et d'histoire d'Antibes, 19-21 octobre 2006, Antibes, Éditions APDCA, 474 p.
- 2008 Archéologie du poisson. 30 ans d'archéo-ichtyologie au CNRS. Hommage aux travaux de Jean Desse et Nathalie Desse-Berset, P. Béarez, S. Grouard, B. Clavel (dir.), actes des XXVIII<sup>e</sup> rencontres d'archéologie et d'histoire d'Antibes, XIV<sup>th</sup> ICAZ Fish remains working group meeting, 18-20 octobre 2007, Antibes, Éditions APDCA, 426 p.
- 2009 Du matériel au spirituel. Réalités archéologiques et historiques des « dépots » de la Préhistoire à nos jours, S. Bonnardin, C. Hamon, M. Lauwers et B. Quilliec (dir.), actes des XXIXe rencontres d'archéologie et d'histoire d'Antibes, 16-18 octobre 2008, Antibes, Éditions APDCA, 484 p.
- 2010 Des hommes et des plantes. Exploitation du milieu et des ressources végétales de la Préhistoire à nos jours, C. Delhon, I. Théry-Parisot, S. Thiébault (dir.), actes des XXX<sup>e</sup> rencontres d'archéologie et d'histoire d'Antibes, 22-24 octobre 2009, Antibes, Éditions APDCA, 426 p.
- 2011 Prédateurs dans tous leurs états. Évolution, Biodiversité, Interactions, Mythes, Symboles, J.-P. Brugal, A. Gardeisen, A. Zucker (dir.), actes des XXXI<sup>e</sup> rencontres d'archéologie et d'histoire d'Antibes, 21-23 octobre 2010, Antibes, Éditions APDCA, 570 p.
- 2012 Variabilités environnementales, mutations sociales. Nature, intensités, échelles et temporalités des changements, F. Bertoncello, F. Braemer (dir.), actes des XXXII<sup>e</sup> rencontres d'archéologie et d'histoire d'Antibes, 20-22 octobre 2011, Antibes, Éditions APDCA, 354 p.
- 2013 Regards croisés sur les outils liés au travail des végétaux / An interdisciplinary focus on plantworking tools, P. C. Anderson, C. Cheval, A. Durand (dir.), actes des XXXIIIe rencontres d'archéologie et d'histoire d'Antibes, 23-25 octobre 2012, Antibes, Éditions APDCA, 421 p.
- 2014 Implantations humaines en milieu littoral méditerranéen : facteurs d'installation et processus d'appropriation de l'espace (Préhistoire, Antiquité, Moyen Âge), Laurence Mercuri, Ricardo González Villaescusa, Frédérique Bertoncello (dir.), actes des XXXIV<sup>e</sup> rencontres d'archéologie et d'histoire d'Antibes, 15-17 octobre 2013, Antibes, Éditions APDCA, 448 p.
- 2015 Les systèmes de mobilité de la Préhistoire au Moyen Âge, Nicolas Naudinot, Liliane Meignen, Didier Binder, Guirec Querré (dir.), actes des XXXV<sup>e</sup> rencontres d'archéologie et d'histoire d'Antibes, 14-16 octobre 2014, Antibes, Éditions APDCA, 446 p.
- **2016** Qu'est-ce qu'une sépulture? Humanités et systèmes funéraires de la Préhistoire à nos jours, Michel Lauwers, Aurélie Zemour (dir.), actes des XXXVI<sup>e</sup> rencontres d'archéologie et d'histoire d'Antibes, 13-15 octobre 2015, Antibes, Éditions APDCA, 496 p.
- 2017 L'exploitation des ressources maritimes de l'Antiquité: activités productives et organisation des territoires, Ricardo González Villaescusa, Katia Schörle, Frédéric Gayet, François Rechin (dir.), actes des XXXVII<sup>e</sup> rencontres d'archéologie et d'histoire d'Antibes & XXII<sup>e</sup> colloque de l'association AGER, 11-13 octobre 2016, Antibes, Éditions APDCA, 374 p.

# FROM REFUGIA TO OASES DES REFUGES AUX OASIS

Living in arid environments from prehistoric times to the present day Vivre en milieu aride de la Préhistoire à aujourd'hui

Louise Purdue, Julien Charbonnier, Lamya Khalidi

espite the scarcity of water resources, arid regions have been populated since prehistoric times. To survive, human populations established themselves in refugia, isolated spaces benefiting from sources of water, which they gradually transformed into artificial niches, or oases as we know them today. The XXXVIIIth Rencontres of Antibes aimed to better define and understand the natural development followed by the construction and evolution of these spaces, by crossing paleo-environmental, geoarchaeological, anthropological, archaeological and historical approaches. The case studies presented cover various arid regions of the world, from prehistoric times to the present day. They contribute to current debates on the preservation, rational exploitation and sustainability of oases. Four themes are thus developed in this volume. The first one is dedicated to the definition and relationship between refugia and oases, which are considered socio-environmental niches. The second theme focuses more specifically on the gradual anthropisation of refugia and the establishment of oases as we know them today. The role of water in the formation and evolution of oasitic niches is examined in the third theme. Finally, the fourth theme focuses on the spatial and temporal transformation of these spaces into food production systems.

Algré la rareté des ressources en eau, les régions arides ont été peuplées depuis la préhistoire. Pour survivre, les populations humaines se sont implantées dans des refuges, des espaces isolés bénéficiant de points d'eau, qu'elles ont progressivement aménagé en niches artificielles, les oasis. Les XXXIII<sup>es</sup> Rencontres d'Antibes ont eu pour objectif de mieux définir et comprendre la mise en place naturelle puis la construction et l'évolution de ces espaces, en croisant les approches paléo-environnementales, géoarchéologiques, anthropologiques, archéologiques et historiques. Les études de cas présentées, qui portent sur diverses régions arides du monde, de la préhistoire à nos jours, s'inscrivent dans un débat actuel sur la préservation et l'exploitation raisonnée des oasis. Quatre thèmes sont ainsi développés dans cet ouvrage. Le premier est dédié à la définition et la relation entre refuges et oasis, qui sont appréhendées comme des niches socio-environnementales. Le second thème s'attache plus spécifiquement à l'anthropisation progressive des refuges et à la mise en place des oasis, telles que nous les connaissons aujourd'hui. Le rôle de l'eau dans la formation et l'évolution des niches oasiennes est examiné dans le troisième thème. Enfin, le quatrième s'intéresse à la transformation spatiale et temporelle de ces espaces en systèmes de production alimentaire.





















