

Timing of Quaternary volcanism and its relationship with tectonics in the central segment of the Ecuadorian Andes

Santiago Santamaria, Xavier Quidelleur, Pablo Samaniego, Laurence Audin, Jean-Luc Le Pennec, Silvana Hidalgo, Herve Guillou, Céline Liorzou

▶ To cite this version:

Santiago Santamaria, Xavier Quidelleur, Pablo Samaniego, Laurence Audin, Jean-Luc Le Pennec, et al.. Timing of Quaternary volcanism and its relationship with tectonics in the central segment of the Ecuadorian Andes. Journal of Volcanology and Geothermal Research, 2023, 442, pp.107895. 10.1016/j.jvolgeores.2023.107895. hal-04191470

HAL Id: hal-04191470 https://hal.science/hal-04191470v1

Submitted on 31 Oct 2023

HAL is a multi-disciplinary open access archive for the deposit and dissemination of scientific research documents, whether they are published or not. The documents may come from teaching and research institutions in France or abroad, or from public or private research centers.

L'archive ouverte pluridisciplinaire **HAL**, est destinée au dépôt et à la diffusion de documents scientifiques de niveau recherche, publiés ou non, émanant des établissements d'enseignement et de recherche français ou étrangers, des laboratoires publics ou privés.

1 2	Ti	ming of Quaternary volcanism and its relationship with tectonics in the central segment of the Ecuadorian Andes
3	S	antiago Santamaria a, b, Xavier Quidelleur a, Pablo Samaniego c, Laurence Audin d,
4		Jean-Luc Le Pennec ^c , Silvana Hidalgo ^e , Hervé Guillou ^f , Céline Liorzou ^g
5		
6	^a GEC	PS, Université Paris-Saclay, CNRS, Rue du Belvédère, 91405 Orsay, France
7	^b Insti	tuto de Investigación Geológico y Energético, De las Malvas E15-142, Quito, Ecuador
8 9		oratoire Magmas et Volcans, Université Clermont Auvergne, CNRS, IRD, OPGC, F- Clermont-Ferrand, France
10 11		tut des Sciences de la Terre, IRD: UR219, Université Joseph Fourier–Grenoble I– –OSUG, Grenoble, France
12	e Instit	tuto Geofísico, Escuela Politécnica Nacional, Ap. 17-01-2759, Quito, Ecuador
13 14		pratoire des Sciences du Climat et de l'Environnement, LSCE/IPSL, CEA-CNRS- Q, Université Paris-Saclay, 91190 Gif-sur-Yvette, France
15 16	g Laboratoire Géosciences Océan, Institut Universitaire Européen de la Mer, Université de Bretagne Occidentale, Rue Dumont d'Urville, 29280 Plouzané, France	
17		
18		
19	Keyw	ords:
20	-	Ecuador
21	-	K-Ar dating
22	-	Quaternary
23	-	Eruptive history
24	-	Tectonics
25	Highli	ights:
26	-	Volcanic activity in the central Ecuadorian Andes occurred since at least ~1.3 Ma
27	-	An increase in volcanic activity took place to the south since ~0.6 Ma
28	-	The predominance of older volcanoes to the north suggests an extension of volcanism
29	-	Crustal tectonic structures had a key role in the spatial arrangement of volcanoes
30	-	The overall volcanic output rate has been roughly stable during the last ~ 0.6 Ma
31		

32 ABSTRACT

The unusually high number of volcanoes in the Ecuadorian Arc, located in the deformation zone of the continental North Andean Sliver, coincides with the projection of the major oceanic structures observed in the Nazca Plate, such as the Carnegie Ridge and the Grijalva fracture zone. Although the relationship between this tectonic setting and volcanism has been widely discussed in the literature, their temporal relationship has not been thoroughly investigated due to the lack of geochronological data. We present here 20 new K-Ar and 2 ⁴⁰Ar/³⁹Ar ages obtained for 7 volcanoes of the central segment of the Ecuadorian arc, which together with previous data show that volcanism in this area started at ~1.3 Ma. A notable increase in volcanic activity occurred since ~0.6 Ma, when the formation of a dozen volcanoes occurred in a relatively small area of the central segment. While this arrangement of volcanoes, here referred to as a "volcanic cluster", appears to be controlled by crustal tectonic structures, the order of onset of these volcanoes and their eruptive activity does not show clear migration patterns over time. However, the presence of older volcanoes in the north of the central segment suggests a possible southward extension of volcanism between ~1.3 and ~0.6 Ma. Finally, based on the cumulative bulk volumes calculated for the volcanic edifices over time, we infer that the magmatic productivity rate has been roughly constant during the last ~550 kyr in this area.

1. INTRODUCTION

The Northern Andean Volcanic Zone results from the subduction of the oceanic Nazca Plate beneath the northwestern margin of South America (Fig. 1a). In contrast to the narrow array of nearly 40 Quaternary volcanoes in Colombia, more than 80 Quaternary eruptive centers (21 with Holocene activity) form the broad Ecuadorian volcanic arc, which covers an area up to 130 km wide north of 2°S latitude (Hall and Wood, 1985; Pedraza Garcia et al., 2007). Usually, these volcanoes are grouped according to their distribution in along-arc alignments defined by their geographic relationship to the two subparallel mountain ranges that form the Ecuadorian Andes (i.e., the Western and Eastern Cordilleras), the tectonic depression that separates both ranges (i.e., the Inter-Andean Valley), and the sub-Andean Amazonian lowlands (Fig. 1b; e.g., Hall and Beate, 1991; Hall et al., 2008; Ancellin et al., 2017). Moreover, the distribution of volcanoes along the arc is not uniform. In fact, dozens of independent edifices occur in areas of a few square kilometers, with distances between their summits ranging from 6 to 12 km. These "volcanic clusters" alternate along the arc with areas with a small number of volcanoes, which define the three distinct segments of the Ecuadorian arc: northern, central, and southern (Fig., 1c).

Almost all of the Ecuadorian volcanic overlaps the in-land projection of notable subducting structures of the Nazca Plate (Fig. 1a), such as the Grijalva Fracture Zone, and the Carnegie Ridge, the latter created by the motion of the Nazca Plate over the Galápagos hotspot (Meschede and Barckhausen, 2001; Lonsdale, 2005; O'Connor et al., 2007). The presence of these oceanic structures, together with the convex shape of the continental margin, has been interpreted to be responsible for the slab flexure described beneath the Ecuadorian arc (Yepes et al., 2016; Portner et al., 2020). In addition, the oblique convergence of the Nazca Plate is responsible for the motion of the northwestern margin of South America, forming the North Andean Sliver (Witt et al., 2006; Alvarado et al., 2016). This displacement occurs through the Chingual-Cosanga-Pallatanga-Puná (CCPP) fault system (Fig. 1c), which traverses the Ecuadorian Andes and extends northward into Colombia (Witt and Bourgois, 2010; Nocquet et al., 2014; Alvarado et al., 2016). Although several studies have been carried out on the slab structure (e.g., Gutscher et al., 1999; Michaud et al., 2009; Yepes et al., 2016) and the kinematics along crustal faults

(e.g., Fiorini and Tibaldi, 2012; Alvarado et al., 2014, 2016; Baize et al., 2020; Jomard et al., 2021), their relationship with the volcanism is under discussion.

Volcanism in the central segment of the Ecuadorian arc occurs approximately between latitudes 0.1°S and 0.8°S, surrounding Quito, the capital of Ecuador. Twenty kilometers south of Quito, more than a dozen of volcanoes stand in an area 70 km wide (E-W) and 40 km long (N-S) that defines the central volcanic cluster of the Ecuadorian arc (Fig. 1c and 2). Although these volcanoes have been studied individually and on a regional scale for geochemical and stratigraphic purposes (e.g., Chemin, 2004; Hidalgo et al., 2007; Hall and Mothes, 2008; Hall et al., 2017b; Ancellin et al., 2017; Chiaradia et al., 2020; Santamaría et al., 2022), the geochronological data remain scarce and their eruptive histories remain poorly studied (especially for the oldest edifices). In order to investigate the temporal link between volcanism, tectonics and the geodynamic setting, we present here new geochronological data together with new field observations for the volcanoes of the central segment of Ecuador, focusing on its volcanic cluster. By combining the available ages, we describe for the first time the Pleistocene eruptive history of this part of the Ecuadorian arc. Furthermore, this work aims to investigate the relationship between ancient and recent tectonics and the development of volcanism in this area.

2. GEOLOGICAL CONTEXT

2.1. Ecuadorian geological setting

The Ecuadorian continental margin consists of a series of allochthonous and paraautochthonous terrains containing several fault systems and sutures roughly parallel to the trench (Cediel, 2019). The Oriente Foreland Basin (Fig. 1b) corresponds to a sedimentary sequence formed since the Mesozoic that overlies the Precambrian Guyanese craton (Vallejo et al., 2021). The Eastern Cordillera is formed by Paleozoic to Jurassic magmatic and metamorphic belts, whose protholites are of both sedimentary and igneous origin (Litherland et al., 1994; Spikings et al., 2015). The Western Cordillera consists of deformed Cretaceous mafic and ultramafic rocks which are overlain by sequences of marine sediments and volcanic deposits (Vallejo et al., 2019). Further west, the Coastal Forearc consists of several Mesozoic to Cenozoic sedimentary basins that were formed over an ultramafic basement (Luzieux et al., 2006; Witt et al., 2006; Vallejo et al., 2019). These oceanic terrains are interpreted as the remnants of an oceanic plateau accreted to the continental margin during the Late Cretaceous-Paleogene (Spikings et al., 2010; Vallejo et al., 2019; Jaillard, 2022). The Pujilí suture (Fig. 1c) was formed after this accretionary event. The transition between the terrains of the Western and Eastern Cordilleras is masked by the Inter-Andean Valley, an intramountain basin containing a thick sequence of Miocene-Pliocene volcanoclastic sediments overlying a tectonic *mélange* composed of continental and oceanic units (e.g., Aspden et al., 1995; Hungerbühler et al., 2002; Lavenu et al., 1995; Winkler et al., 2005). The Quaternary volcanic are overlies the Miocene-Pliocene volcanoclastic deposits found in both Cordilleras and in the Inter-Andean Valley. In particular, the volcanoes of the central segment were built on the sedimentary Silante (Late Oligocene-Middle Miocene) and volcanoclastic Zumbahua (Middle Miocene) formations in the Western Cordillera (Vallejo et al., 2019, 2020), and the Pisayambo volcanics (Miocene) in the Eastern Cordillera (Barberi et al., 1988; Lavenu et al., 1995; Egüez et al., 2017).

2.2. Volcanism in the central volcanic cluster of the Ecuadorian Andes

The central segment of the Ecuadorian volcanic arc occurs roughly between latitudes 0.1°S and 0.8°S (Fig. 1c). Although this distinction primarily includes volcanoes such as Pichincha (Robin et al., 2010), the Chacana caldera (Hall and Mothes, 2008b) and the group of edifices located in the Sub-Andean zone (e.g., Hoffer, 2008; Mothes and Hall, 2008; Salgado et al., 2021), the present study focuses on the volcanic cluster located between the Eastern and Western Cordilleras at 0.4-0.8°S latitudes (Fig. 2). Our study not only includes the volcanoes considered as active, but also those with confirmed or estimated Quaternary activity. The geological background of these volcanoes is summarized below.

The **Almas Santas** volcano (3786 m asl; lat. 0°35'S; long. 78°51'W), located on the western side of the Western Cordillera (Fig. 2), is one of the closest volcanic centers to the trench of the entire Ecuadorian arc (~240 km). This volcano comprises a basal andesitic edifice built during a mostly

effusive stage followed by the emplacement of dacitic to rhyolitic lava domes, such as Cerro Azul, a satellite lava dome located on the eastern flank of Almas Santas. A NW sector collapse partially destroyed the volcanic edifice, probably at the end of its eruptive history (Chemin, 2004; Eissen et al., 2005). No geochronological data are available for Almas Santas; a Middle Pleistocene age has been suggested based on its highly eroded morphology (Chemin, 2004; Eissen et al., 2005).

127

128

129

130

131

132

133

134

135

136

137

138

139

140

141

142

143

144

145

146

147

148

149

150

151

152

153

To the east, four volcanoes are located on the eastern edge of the Western Cordillera, adjacent to the Inter-Andean Valley (Fig. 2). La Carcacha edifice (3880 m asl; lat. 0°19'S; long. 78°36'W) is a volcano dated at ~1.29 Ma (Hidalgo, 2006) associated with the **Atacazo-Ninahuilca volcanic complex**, both located on the southern periphery of Quito. The Atacazo edifice (4455 m asl; lat. 0°21'S; long. 78°37'W), active between ~220 ka and ~83 ka (Hidalgo, 2006), partially covers La Carcacha edifice and experienced a major sector collapse followed by the extrusion of several satellite lava domes around 70 ka (Hidalgo, 2006). At least six Plinian eruptions associated with the Ninahuilca dome complex, formed within the sector collapse amphitheater of the Atacazo edifice, occurred during the Holocene (Hidalgo et al., 2008). To the south, Corazón volcano (4784 m asl; lat. 0°32'S; long. 78°40'W) was formed by andesite lava sequences and, like many other volcanic centers in the Western Cordillera, exhibits a prominent sector collapse amphitheater opened to the west (Robles, 2013). A pyramidal peak (glacial horn) created by the intense glacial erosion forms the summit of Corazón above 2800 m asl (Fig. 2b). This structure consists of a thick sequence of monolithical breccias overlain by a sequence of thin lavas. The satellite domes of Cerro Bomboli (with probable Holocene activity; Robles, 2013) and La Moya are located on the northern and eastern flanks of Corazón volcano, respectively. Further south, Iliniza volcano (5248 m asl; lat. 0°40'S; long. 78°43'W) is composed of two superimposed stratovolcanoes active between ~124 and ~116 ka, and ~45 and ~25 ka, respectively. Iliniza volcano is surrounded by the Pilongo (~353 ka) and Tishigcuchi (probably Holocene) domes (Hidalgo et al., 2007; Santamaría et al., 2022). The Pongo lava flow (~6 ka) represents its most recent activity (Santamaría et al., 2022).

Three highly eroded volcanoes are located in the Inter-Andean Valley (Fig. 2). East of Corazón, the **Pasochoa** volcano (4199 m asl; lat. 0°28'S; long. 78°29'W) is made up of voluminous basaltic

andesite lava sequences. A groundmass ⁴⁰Ar/³⁹Ar age of 1.33 ± 0.30 Ma was obtained from a southwest lava flow (Opdyke et al., 2006). To the south of Pasochoa, the **Rumiñahui** volcano (4722 m asl; lat. 0°35'S; long. 78°30'W) is formed by two lava sequences that differ in their andesitic composition of mid- to high-potassium, respectively (Starr, 1984). Both volcanoes exhibit eroded collapse amphitheaters on their western flanks. To the southwest, the **Santa Cruz** volcano (3978 m asl; lat. 0°39'S; long. 78°38'W) is composed of andesitic lavas and dacitic domes dated at about 700 ka (Santamaría et al., 2022). Recent data suggest a renewed activity between ~79 and ~60 ka, forming the Loma Saquigua dome (Santamaría et al., 2022). Between the Rumiñahui and Santa Cruz volcanoes stands the *Tiopullo plateau*, a topographic high (3500 m asl.) within the Inter-Andean Valley that divides the Machachi-Guayllabamba basin to the north and the Latacunga basin to the south. The Tiopullo plateau has an elongated NW-SE shape approximately 10 km wide and 5 km long, reaching an elevation of 400 m above the Inter-Andean Valley. The plateau shows flanks slopes of less than 7°, with shallow fluvial incisions, and a flat summit with no significant uplifts. Tiopullo, as well as most of the central segment, is covered by a thick sequence of tephra fall deposits associated with the Cotopaxi volcano (Hall et al., 2017a), making sampling of Tiopullo rocks difficult in this area.

East of Pasochoa, on the western edge on the Eastern Cordillera (Fig. 2), the **Sincholagua** volcano (4873 m asl; lat. 0°32′S; long. 78°22′W) is an eroded edifice for which no geochronological or geochemical data are available. Further south, **Cotopaxi** (5897 m asl; lat. 0°41′S; long. 78°26′W) is the only volcano of this volcanic cluster whose Holocene activity has been thoroughly studied (Cotopaxi II edifice; e.g., Mothes et al., 1998; Hall and Mothes, 2008; Pistolesi et al., 2013; Tsunematsu and Bonadonna, 2015; Vezzoli et al., 2017; Sierra et al., 2019). Its eruptive history began with an ancient rhyolitic volcanic center (Cotopaxi I - Barrancas stage), whose products are preserved on Cotopaxi's present-day southern flank. The remnants of the Cotopaxi-I caldera are overlain by a sequence of andesite lavas and breccias associated with the Morurco Edifice (Cotopaxi I - Morurco stage), located to the south of the ancient caldera rim. A voluminous andesite lava sequence, that flowed ~40 km northward from source through the Pita River valley, is associated with this stage (Hall and Mothes, 2008). The ages of the rhyolite and andesite sequences are not fully constrained. Two fission-track ages

of 0.56 ± 0.04 and 0.54 ± 0.05 Ma were obtained from biotite-rich obsidians by Bigazzi et al. (1997), but unfortunately the sampling sites were not provided. The Cotopaxi-I series and the southern flank of Sincholagua are covered by a thick ignimbrite deposit corresponding to the **Chalupas** caldera-forming eruption that occurred southeast of Cotopaxi (lat. $0^{\circ}47^{\circ}$ S; long. $78^{\circ}20^{\circ}$ W). The Chalupas eruption, dated at 216 ± 5 ka (Bablon et al., 2020b), was followed by the construction of the **Quilindaña** andesite edifice (4876 m asl) dated at \sim 184 and \sim 169 ka (Hammersley, 2003; Córdova et al., 2020). Several tephra fall deposits older than 43 ka represent its most recent dated activity (Córdova et al., 2020). **Huañuña** (4197 m asl; lat. $0^{\circ}37^{\circ}$ S; long. $78^{\circ}14^{\circ}$ W) and **Chaupiloma** (also called Rio Valle; 4126 m asl; lat. $0^{\circ}40^{\circ}$ S; long. $78^{\circ}16^{\circ}$ W) are rhyolitic domes located to the north of the Chalupas caldera. Based on stratigraphic evidence, these volcanic centers have been assigned an Holocene age (Mothes and Hall, 2008; Hall et al., 2017b). Northeast of Sincholagua and Huañuña, the **Antisana** volcano (5758 m asl; lat. $0^{\circ}29^{\circ}$ S; long. $78^{\circ}08^{\circ}$ W) consists of three successive andesite edifices constructed since \sim 400 ka (Hall et al., 2017b), including the voluminous Cuyuja lava sequence dated at 0.21 ± 0.03 Ma (groundmass $^{40}Ar/^{39}Ar$; Opdyke et al., 2006). Stratigraphic evidence suggests that the most recent activity at Antisana may have occurred prior to 800 yr BP (Hall et al., 2017b).

3. METHODS

3.1. Sampling strategy

Field campaigns were conducted between 2016 and 2020 to identify and describe the main volcanic units, to establish their stratigraphic relationships, and to collect fresh rock samples for K-Ar and ⁴⁰Ar/³⁹Ar dating, and whole-rock geochemical analyses. A sledgehammer was used to sample inner parts that were not exposed to ambient air and located away from the outer weathered crust. Due to the scarce information on the stratigraphy of some of the volcanoes in the central cluster, we studied the global structure of each edifice as explained below. In order to cover the maximum number of cone building stages, we sampled, whenever possible, the units located at the summit, mid-altitude, and base

of the studied volcanoes. Considering the arrangement of the access routes, our sampling was performed on several flanks of each volcano to ensure an adequate spatial and stratigraphic distribution of the data.

206

207

208

209

210

211

212

213

214

215

216

217

218

219

220

221

222

223

224

225

226

227

228

229

230

231

232

At Almas Santas volcano, one sample was recovered from the Tangan columnar jointed lava flow (19EQ36), located in a lower section of its southern flank, near the Río Toachi canyon (Fig. 2a). Based on its stratigraphic position, it corresponds to an early stage of Almas Santas. An additional sample was collected from a metrical andesitic block found at the base of the Cerro Azul satellite cone, on the eastern flank of Almas Santas (19EQ43). A total of thirteen samples were collected from Corazón volcano. Samples 19EQ05, 19EQ07 and 19EQ10 correspond to massive lava flows that form the southern and southwestern summit ridges of the volcano (Fig. 2b). These ridges were probably formed in a late stage of Corazón's history, as they are relatively well preserved from erosion. In addition, sample 19EQ11 was collected from the uppermost section of a lava sequence from the Quitasol river canyon, located at the base of the Bomboli satellite cone (northern foothills of Corazón; Fig. 2a). Further south, a massive lava flow exposed on the northern flank of Corazón was sampled (19EQ13). A juvenile block was collected from a nearby pyroclastic density current (PDC) deposit (19EQ14a). Two samples were taken from a sequence of tephra fall deposits exposed on the northern flank of Corazón (19EQ15a, 19EQ15b), probably corresponding to a recent activity at Cerro Bómboli. Finally, an andesitic block was recovered from the monolithological breccias at the base of the pyramidal peak of Corazón (19EQ09), as well as an interlayered lava flow (19EQ08). These breccias are overlain by a thick sequence of thin lava flows (~1-5 m) that form the upper part of the summit. These lavas were sampled at sites 20EQ83 and 20EQ84. Additionally, a dacite block was collected from an avalanche deposit on the northwestern flank (20EQ50) near Atacazo-Ninahuilca volcano.

Eight samples were collected at Pasochoa volcano. Four lava flows were sampled from the upper (19EQ31, 19EQ32, 19EQ33) and middle (19EQ34) sections of the radial ridges on the northern flank of the volcano (Fig. 2). Sample 19EQ37 belongs to a lava flow found at the bottom of the Millipaso ravine in the foothills of Pasochoa's southern flank. Samples 19EQ30 and 19EQ38 correspond to two voluminous lava flows observed in the margins of the southeastern and southwestern flanks of the volcano. The scarce exposure of massive lava flows in the summit area precluded sampling; instead,

we collected a sample (19EQ42b) for geochemical analysis from one of the numerous dykes that occur between the uppermost monolithological breccias. Likewise, the summit outcrops of Rumiñahui volcano consist mostly of weathered monolithological breccias and rare massive lava flows intersected by several andesitic dikes, which is suggestive of a highly eroded ancient edifice. An andesitic block was collected from a monolithological breccia exposed near the lower section of the central peak (19EQ35). Samples 19EQ27 and 19EQ39 correspond to massive lava flows observed on the southeastern and northwestern flanks, respectively, whose surface morphology is partially identifiable nowadays. Sample 19EQ28 corresponds to an eroded lava flow observed on the southeast ridge of the volcano, which underlies the 19EQ27 lava flow.

The scarcity of access roads and trails to Sincholagua, together with its eroded morphology and thick cover of Holocene deposits (soils and tephra fall deposits), prevented adequate sampling of this volcano. One sample was collected from a lava flow outcropping on the uppermost section of the southwestern ridge (19EQ41) and another from a distal lava flow located on the northeastern flank (20EQ86). Only sample 19EQ40 belongs to a lava flow from the basal section of the summit area. Following the description of Hall et al. (2008), we collected five samples from the older stages of Cotopaxi volcano. Sample 20EQ77 corresponds to a massive mica-rich obsidian flow (Cotopaxi I - Barrancas stage) outcropping at the base of Morurco peak. Two massive lavas (20EQ76, 20EQ78) were sampled from the overlying sequence composed of andesitic lava flows and monolithological breccias (Cotopaxi I - Morurco stage) outcropping in the upper section of the Morurco river canyon. Finally, two samples of the voluminous lava flow that filled the Pita River valley were collected in the Bocatoma (19EQ29) and Tanipamba (20EQ88) areas.

3.2. K-Ar dating

Twenty unaltered samples from the central volcanic cluster were selected on the basis of meticulous thin-section examinations (Appendix A) for K-Ar dating using the unspiked Cassignol-Gillot technique (Cassignol and Gillot, 1982). This technique has also been applied to date young

volcanic rocks from the Ecuadorian volcanic arc (e.g., Bablon et al., 2018, 2019, 2020a; Santamaría et al., 2022; Samaniego et al., 2022), as well as from other Andean volcanic arc segments (e.g., Germa et al., 2010; Pallares et al., 2016, 2019; Grosse et al., 2018) and worldwide (e.g., Germa et al., 2011; Hildenbrand et al., 2018; Dibacto et al., 2020). All analyses were performed on groundmass, except one on plagioclase phenocrysts (19EQ27) and one on obsidian shards (20EQ77). Samples were manually crushed with a steel mortar and sieved to the 63-80, 80-125, or 125-250 µm fraction sizes, according to their phenocrysts-to-groundmass size ratio. Following a 15 min cleaning in an ultrasonic bath with a 10% HNO3 solution, they were rinsed with de-ionized water. Magnetic and heavy liquids (bromoform) separation methods were then used to extract the groundmass in a narrow density range, removing phenocrysts potential carriers of excess ⁴⁰Ar* and any undetected weathered fraction. The Cassignol-Gillot technique was preferentially applied to the groundmass as it is the latest phase assumed to crystallize in equilibrium with the atmosphere, and thus would provide the most probable age of the sample and the emplacement of volcanic deposits.

The Cassignol-Gillot technique is suitable for the detection of minute amounts of radiogenic argon (⁴⁰Ar*) produced by the radioactive decay of ⁴⁰K, which may be diluted in ⁴⁰Ar derived from atmospheric contamination. The difference in the ⁴⁰Ar/³⁹Ar ratios obtained from the sample and from an air aliquot, measured under identical conditions using a 180° sector multi-collector mass spectrometer, allows quantification of the ⁴⁰Ar* content (%). The detection limit of the mass spectrometer, close to 0.1% for ⁴⁰Ar* (Quidelleur et al., 2001), allows dating volcanic products even of Holocene age with a relatively small uncertainty (Gillot et al., 2006). The ⁴⁰Ar signal is regularly calibrated with systematic measurements of the HD-B1 standard with an age of 24.18 ± 0.09 Ma (Schwarz and Trieloff, 2007). The potassium (K) concentration was measured by flame absorption spectroscopy, in conjunction with the standards MDO-G (Gillot et al., 1992) and BCR2 (Raczek et al., 2001) for comparison and correction. Then, the ⁴⁰K/K ratio in nature and the ⁴⁰K decay constant (Steiger and Jäger, 1977) allow the age of the sample to be calculated. Both potassium and argon measurements were carried out at the GEOPS laboratory (Paris-Saclay University, France) and were performed at least twice to verify their reproducibility within a 1-σ uncertainty range. For a full description of sample

preparation, analytical procedures, and age and uncertainty calculations, the reader is recommended to see Bablon et al. (2018).

3.3. 40 Ar/ 39 Ar dating

For the sake of comparison with the K-Ar technique, groundmass aliquots of samples 19EQ07 and 20EQ84 from the Corazón volcano were also dated using the ⁴⁰Ar/³⁹Ar technique. This exercise allows us to verify the accuracy of our dating and to highlight the presence or absence of external factors such as alteration and isotopic fractionation that could disturb the K-Ar clock (cf. Schaen et al., 2020). Both samples were irradiated for 60 min in the CLICIT facility of the TRIGA reactor at the Oregon State University. The Alder-Creek Sanidine standard ACs-2 with an age of 1.189 Ma (Niespolo et al., 2017) was used for neutron fluence determination. The complete experimental procedure is described in detail in Guillou et al. (2011). Samples were loaded into a double-vacuum resistance furnace for midtemperature (~600°C) pre-degassing under pumping, followed by a nine-step incremental heating experiment from approximately 700 to 1200°C. The extracted gases were purified using a Ti sublimation pump and two GP-MK3 SAES Zr-Al getters operating at 400°C. Analyses of the five argon isotopes were performed using a GV5400 instrument. Mass discrimination was calculated from repeated analyses of air pipettes using an ⁴⁰Ar/³⁶Ar ratio of 298.56 (Lee et al., 2006). Interfering isotope corrections, as well as other constants used are reported in Appendix B.

3.4. Whole-rock geochemical analyses

Whole-rock major and trace element contents were measured for all dated samples as well as for the other 15 additional samples collected specifically for geochemical analyses, completing a dataset of 35 new analyses. Agate-crushed powders were analyzed by Inductively Coupled Plasma-Atomic Emission Spectrometry (ICP-AES), at the Geo-Ocean Laboratory, Université de Bretagne Occidental (Brest, France), following the analytical procedure described in Cotten et al. (1995). Relative uncertainties are lower than 1% for SiO₂, and 2% for the other major elements, and 5% for trace

elements. Major element concentrations were recalculated to a total of 100% on a water-free basis and are presented in Appendix C.

3.5. Numerical reconstructions of paleotopographies for volume calculations

Numerical reconstructions of paleotopography provide a useful tool in the comprehension of the size and shape reached by a volcanic edifice while eluding its erosional features (e.g., Grosse et al., 2009, 2020, 2022; Lahitte et al., 2012; Germa et al., 2015; O'Hara and Karlstrom, 2023). Here, we consider the numerical reconstructions as a first approximation of the bulk volume of material accumulated by the volcanic edifice at the end of its construction stage, as well as the amount of material removed since the end of the volcanic activity. For this purpose, we used a 4-m resolution digital elevation model (DEM) developed by the Sigtierras program of the *Ministerio de Agricultura y Ambiente de Ecuador* (www.sigtierras.gob.ec). The structural features were mapped using a slope map obtained from this DEM, as well as field observations, Google Earth® satellite imagery and orthophotography.

Due to the limited stratigraphic constraints of most of the volcanoes studied, we opted for a simple procedure to reconstruct the volcanic edifices. Therefore, we followed the method described by Germa et al. (2015), Bablon et al. (2018, 2020a), and Santamaria et al. (2022), which is summarized as follows. The basal surface of each edifice S_{t0} was modeled using an ordinary kriging interpolation of the ArcGIS® software, which follows the surrounding topography starting from the basal outline of the edifice. We manually draw the basal outline of each volcanic edifice based on available geological maps, slope breaks, curvature maps and satellite imagery. The Kriging interpolation used points of known elevation within 1 km around the basal outline to get a better fit of the modeled S_{t0} surface. A regular 100 m point cloud was extracted from the Sigtierras DEM for each volcanic edifice. Based on previous results from other volcanoes in the region (Bablon et al., 2018, 2020a; Santamaría et al., 2022; Samaniego et al., 2022), we chose a conical model with a circular base and a concave profile shape, interpreted as the surface reached at the end of the construction stage S_{t1} . Such profile corresponds to

the exponential trend line obtained by plotting the elevation of the preserved points against their distance from a vertical symmetry axis. This trend line was shifted to obtain the best fit. Points located in highly eroded areas, such as deep glacial and fluvial valleys, were discarded for profile modeling. Thus, the points preserved in crests or interfluves ($plan\dot{e}zes$) were interpreted as low erosion surfaces. The surface uncertainty at each point $\sigma_{S_{tn}-i}$ is provided by the prediction standard error map resulting from ordinary kriging. The present-day surface topography S_{t2} is interpreted as the result of the erosion of the modeled cone S_{t1} after the quiescence period, including possible large sector collapses, thus maximizing the eroded volume. The construction stage volume v_{cs} and the erosion stage volume v_{es} were calculated by integrating the elevation difference between S_{t0} - S_{t1} , and S_{t1} - S_{t2} surfaces multiplied by the pixel area, respectively. The volume uncertainty σ_v corresponds to the combination of the elevation uncertainties of each point σ_{e-i} multiplied by the pixel area, where $\sigma_{e-i} = \sqrt{\sigma_{S_{tn}-i}^2 + \sigma_{S_{tn+1}-i}^2}$.

4. RESULTS

4.1. K-Ar dating

Twenty new K-Ar ages are presented in Table 1 and shown in Figure 2. K contents range from 0.76 to 1.75 wt.% for groundmass, reaching a minimum of 0.51 wt.% in plagioclase and a maximum of 2.4 wt.% in obsidian fractions. Radiogenic argon contents range from 0.5% to 28.9%, with a maximum of 47.7% for plagioclase.

Samples from the eastern and southern flanks of Almas Santas volcano yielded similar ages of 374 ± 7 ka (19EQ43) and 364 ± 7 ka (19EQ36), respectively. Considering the sampling bias favoring the upper exposed sections of the edifice, this narrow age range probably represents the youngest conebuilding stage of the volcano.

Further east, the Corazón volcano exhibits a wider range of ages between 178 ± 32 and 67 ± 4 ka. Notably, sample 19EQ08, taken from the base of the pyramidal peak was dated at 178 ± 32 ka and

probably represents an older phase of the volcano. A second sample taken slightly higher (Fig. 2b) and dated at 175 ± 30 ka (20EQ84) supports this result. However, we treat both ages with caution due to their high atmospheric contamination and low radiogenic argon content, reflected in their large uncertainty range. An age of 149 ± 6 ka was obtained for a dacite block (20EQ50) collected from a debris avalanche deposit located at the base of the northeastern flank of Corazón volcano. Finally, the ages obtained from the lavas with fresh morphologies at the top of the ridges sampled on the northern and southern flanks define a consistent range between 95 ± 3 ka and 67 ± 4 ka, the latter age being the youngest age obtained for this volcano.

In the Inter-Andean Valley, the five ages obtained for Pasochoa volcano exhibit a narrow range between 472 ± 8 and 423 ± 20 ka (Table 1). This range includes the voluminous lava flow outcropping in the Pita River valley (19EQ30), on the eastern flank of Pasochoa volcano, dated at 450 ± 7 ka. Further south, the highly weathered state of the Rumiñahui volcanic products precluded groundmass analyses. Therefore, we analyzed plagioclase phenocrysts recovered from the less weathered sample 19EQ27, which yielded an age of 207 ± 9 ka. This sample corresponds to a massive porphyritic lava flow from the eastern flank of the volcano, which belongs to the late volcanic stage characterized by high-K lavas (Starr, 1984). Given the possible presence of inherited radiogenic argon in plagioclase crystals (e.g., Singer et al., 1998), this result should be considered as a maximum value for the eruption age.

Similar to Rumiñahui, the Sincholagua lavas show intense weathering in most outcrops. However, a fresh lava sampled on the eastern flank (19EQ41) yielded a groundmass K-Ar age of 316 \pm 6 ka. Regarding Cotopaxi-I volcano, the obsidian flow at the base of the Morurco peak yielded an age of 537 \pm 11 ka (20EQ77), which is the oldest value obtained in this study. Finally, a lava flow exposed south of Morurco (20EQ78), and the voluminous Pita lava flows (20EQ88) yielded ages of 334 \pm 5 ka and 295 \pm 10 ka, respectively.

4.2. ⁴⁰Ar/³⁹Ar dating

Plateau ages, isochron regressions and probability of fit were calculated using ArArCalc (Koppers, 2002) following the criteria of Sharp and Renne (2005). An isochron includes the maximum number of consecutive steps with a probability of fit \geq 0.1. It consists of at least three or more steps that contain \geq 60% of the ³⁹Ar released and it defines a trapped ⁴⁰Ar/³⁶Ar ratio not statistically different from 298.56. Retained criteria for acceptable age plateau are: (1) it must have a minimum of 3 or more consecutive steps that contain 60% or more of the ³⁹Ar released, (2) no resolvable slope at 1σ analytical uncertainty, (3) no outliers or age trends within the initial and final steps.

The step-heating experiments conducted on these two samples allow the calculation of age plateaus with 87.5% (sample 20EQ84) to 97.0% (sample 19EQ07) of total gas released (Fig.3, Appendix B). This is evidence that the K-Ar clock of these samples is not disturbed and that the calculated ages are reliable. Indeed, according to the lost on ignition (LOI) values (-0.09 and 0.64%, Appendix C), both samples are considered unaltered but with a slightly higher value of LOI for sample 20EQ84. This would explain that its apparent age spectrum appears more scattered, with ages ranging from 72 ± 41 to 170 ± 97 ka. Although two consecutive steps (5 and 6) are slightly discordant, we calculated a plateau age of 115.1 ± 15.2 ka for sample 20EQ84. The inverse isochron age of 148.1 ± 48.3 ka appears to be poorly constrained due to the very high atmospheric contamination of this sample, with radiogenic 40 Ar content below 3% for all steps. The experiment of sample 19EQ17 yielded a relatively well constrained plateau age of 94.3 ± 4.9 ka and an inverse isochron age of 87.9 ± 11.9 ka. There is no evidence of 40 Ar* excess or mass fractionation, as the 40 Ar/ 36 Ar intercept values calculated for the two inverse isochrons (Fig.3) are within uncertainties the current atmospheric value. Therefore, the equivalent but more precise plateau ages will be used in our study.

4.3. Construction and erosion volumes of the central volcanic cluster

The numerical reconstructions allowed us to calculate the bulk volume of the volcanic edifices within the central volcanic cluster, as well as the volume of the material removed by erosion. It should be noted that the surface models used do not take into account the amount of material lost during the construction stages due to erosion or possible sectoral collapses, nor do they take into account far-

reaching products such as tephra fall deposits. Therefore, the edifice volumes obtained here (construction and present-day volumes) are considered as minimum values, while the erosion volumes are considered as maximum solely for their last quiescence period. On the other hand, the heterogeneity of the volcanic materials prevents us from expressing our values as dense rock equivalent (DRE) volumes, and therefore they are reported as bulk volumes. The calculated volumes are presented in Table 2, together with previous volume estimates published for other volcanic centers. Our calculations show that the most voluminous edifice (reconstructed volume) is the Almas Santas volcano with a bulk value of 90 ± 14 km³, while the smallest is La Carcacha volcano with a value of 8 ± 1 km³. The average volume reached by the volcanoes of the central volcanic cluster is 43 ± 12 km³, with Almas Santas being the largest (90 \pm 14 km³) and Carcacha the smallest (8 \pm 1 km³). The present-day volumes of the studied edifices range from $5 \pm 1 \text{ km}^3$ (Carcacha volcano) to $44 \pm 5 \text{ km}^3$ (Pasochoa volcano), with an average value of 20 km³. The minimum uncertainty in the volumetric calculations is 10 vol.%, with a maximum of 24 vol.%. The calculated volumes for volcanoes located in areas with irregular relief, such as Almas Santas and Corazón ($\sigma_v > 7 \text{ km}^3$), show larger uncertainties compared to volcanoes located in more regular or better-defined areas, such as Pasochoa or Cotopaxi ($\sigma_v < 6 \text{ km}^3$). Likewise, basement surface roughness in mountain areas may underestimate or overestimate the volumes of volcanoes such as Corazón or Almas Santas, respectively, due to the possible presence of ridges or hills in these regions. The present-day volume of eroded material is of at least 24% of the initial volume. Notably, the Almas Santas, Corazón and Sincholagua volcanoes exhibit the highest erosion percentages, up to 74 vol.% of the pre-erosion volume. Furthermore, the Santa Cruz volcano, partially covered by recent volcanic structures and edifices, presents considerable difficulties in estimating the volume preserved nowadays, thus preventing the calculation of the eroded volume.

415

416

417

418

419

420

421

422

423

424

425

426

427

428

429

430

431

432

433

434

435

436

437

438

439

440

441

Note that output and erosion rates have not been investigated here, given the multiplicity of factors that control these processes, and which are beyond the scope of this research. For instance, factors such as the heterogeneity of the constituent eruptive products in a volcanic edifice, their distribution around the main vent, and their mechanical resistance to erosion could cause noticeable discrepancies in the volume achieved at the end of the construction periods (e.g., Hora et al., 2007;

Zernack et al., 2009; Yamamoto et al., 2018). On the other hand, external factors may influence the rate of syn-eruptive erosion, which in turn biases the output rates. Examples of such factors include the elevation of the edifice and the geographic setting, which influence the precipitation range and/or the extent of glacial cover to which volcanic edifices are exposed through (Brook et al., 2011; Conway et al., 2016; Pure et al., 2020; O'Hara and Karlstrom, 2023). At the same time, tectonic activity can influence both the geometry of the volcanic edifice cone and its degree of degradation (Lagmay et al., 2000; Mathieu et al., 2011; Mathieu and van Wyk de Vries, 2011). Additionally, output and erosion rates are strongly influenced by the degree of knowledge of the eruptive history of each edifice, the dispersion of geochronological information and the uncertainty in radiometric ages (e.g., Bablon et al., 2020a).

4.4. Geochemical characterization

As shown in Figure 4a, most of the samples from this study are classified as medium-K basaltic andesites to dacites, with SiO₂ contents ranging from 53 wt.% to 64 wt.%. The Cotopaxi-I obsidian (20EQ77) is the only rhyolite in the group with 74 wt.% SiO₂. The K₂O contents vary between 0.7 wt.% and 2.7 wt.%. Notably, samples 19EQ37 and 19EQ39, collected from Rumiñahui volcano, lie in the boundary between the medium and high-K calc-alkaline series (Fig. 4a). Our data are consistent with previous studies carried out on the central volcanic cluster. For instance, the sampled lavas from Almas Santas volcano (19EQ36, 19EQ43) fall within the field defined by Chemin (2004) and Eissen et al. (2005). Likewise, the lavas and breccias from the Corazón volcano form a more constrained lower silica andesite field compared to the one provided by Schiano et al. (2010), which is defined by samples collected around Cerro Bómboli. The andesitic lavas of Pasochoa are consistent with the field defined by the same authors. Only two dacite lavas were found in both volcanoes: 19EQ14a and 19EQ33, respectively. The samples collected from Rumiñahui volcano belong to the two sequences described by Starr (1984), with samples 19EQ39 and the dated 19EQ27 belonging to the high-K series. Finally, the Cotopaxi-I samples are consistent with available geochemical data (Bryant et al., 2006; Garrison et al., 2006, 2011). In particular, the obsidian 20EQ77 shows silica and potassium contents similar to those

reported by Bellot-Gurlet et al. (2008), i.e., samples CTX45 and CTX 46 dated by Bigazzi et al. (1997). Considering the analogous mineralogical composition described by these authors, we can argue that our sample corresponds to the same obsidian flow. In addition, samples collected from the Cotopaxi-I southern flank (20EQ76 and 20EQ78) are consistent with the Morurco andesitic series (Garrison et al., 2006). Although the Pita lava flow (19EQ29, 20EQ88) exhibits a lower silica content, plotting close to the field described by the Pasochoa and Rumiñahui lavas, the Cotopaxi-I samples plot along a single trend. Note that the geochemical data available for Cotopaxi-I are scarce, and thus its compositional field is poorly defined.

469

470

471

472

473

474

475

476

477

478

479

480

481

482

483

484

485

486

487

488

489

490

491

492

493

494

Overall, the central volcanic cluster exhibits across-arc geochemical variations similar to those described in other areas of the Ecuadorian arc (e.g., Barragan et al., 1998; Bourdon et al., 2003; Hidalgo et al., 2012; Ancellin et al., 2017; Bablon et al., 2019, 2020a). Chondrite-normalized Rare-Earth Elements (REE) plots (Fig. 4b; Sun and McDonough, 1989) show weak fractionation patterns between Light REE (LREE; La, Ce, Nd) and Heavy REE (HREE; Dy, Er, Yb), with no significant Eu anomaly. Trace elements normalized to primitive mantle diagrams (Fig. 4c) show an overall enrichment of Large-Ion Lithophile Elements (LILE; Rb, Ba, and K) and Sr, and depletion of Nb, P, and Ti. The Cotopaxi-I obsidian (20EQ77) has the highest P and Ti negative anomalies. Samples from the volcanoes in the Eastern Cordillera (e.g., Cotopaxi, Sincholagua) exhibit a slight REE enrichment compared to those from the Inter-Andean Valley (e.g., Pasochoa, Rumiñahui), reaching stronger HREE depletions in the Western Cordillera (e.g., Almas Santas, Corazón). Accordingly, most incompatible element contents are higher (e.g., La, Ba, Rb, Sr, Nb) in the Eastern Cordillera volcanoes, i.e., with increasing distance from the trench, while the ratios of fluid-mobile to fluid-immobile (e.g., Ba/Th, Ba/Nb) elements are lower (e.g., Ba/Th vs La; Fig. 5). Variations in REE contents are also observed for each volcano. For instance, the andesite lavas from Almas Santas (19EQ36, 19EQ43) show a slight HREE enrichment compared to the rhyodacite-rhyolite series (Chemin, 2004; Eissen et al., 2005). Likewise, the high-K andesites from Rumiñahui volcano (e.g., 19EQ27, 19EQ39) and the dacite sample 19EQ33 from Pasochoa volcano show the highest LREE enrichments of the Inter-Andean Valley volcanoes. The Pita River lavas (Cotopaxi I - Morurco stage) are geochemically distinct from the Pasochoa lavas due to their higher contents of incompatible elements and lower fluid-mobile to fluid-immobile ratios (Fig. 5).

Overall, the geochemical evolution of the magmas in the central volcanic cluster is strongly influenced by crustal differentiation processes (cf. recharge, assimilation and fractional crystallization), as suggested by the negative correlation between the compatible elements and the SiO₂ contents (Fig. D1 and D2, Appendix D), as well as by several petrogenetic models proposed for the volcanoes in the area (Barragan et al., 1998; Bourdon et al., 2003; Bryant et al., 2006; Chiaradia et al., 2009; Hidalgo et al., 2012; Ancellin et al., 2017). These models support fractionation of variable amounts of plagioclase, pyroxene, amphibole, and olivine. However, the occurrence of certain lavas with strong Y and HREE depletion reported for volcanoes such as Ilinizas, Almas Santas, and Cotopaxi, can be explained by more complex petrogenetic processes leading to higher amphibole and/or garnet fractionation (cf. Chemin, 2004; Garrison et al., 2006; Hidalgo et al., 2007). Furthermore, the higher fluid-mobile to fluid-immobile ratios observed in volcanoes located closer to the trench (e.g., Almas Santas, Corazón, Pasochoa) suggest a significant role of aqueous slab fluids or melts in the mantle wedge metasomatism (Ancellin et al., 2017). In summary, the geochemical variation of the central volcanic cluster can be explained both by changes in the subducting slab inputs that metasomatize the mantle wedge, and by fractional crystallization, crustal assimilation and magma mixing (e.g., Garrison et al., 2006; Hidalgo et al., 2007, 2012; Chiaradia et al., 2009, 2020; Schiano et al., 2010; Bellver-Baca et al., 2020).

513

514

515

516

517

518

519

520

495

496

497

498

499

500

501

502

503

504

505

506

507

508

509

510

511

512

5. DISCUSSION

5.1. Comparison with previous geochronological data

Overall, the new radiometric ages obtained in this study are consistent with others reported in the central volcanic cluster. An unpublished 40 Ar/ 39 Ar age obtained at the Laboratoire Geoazur (Côte d'Azur University, Nice, France) was obtained for the Corazón volcano (M. Fornari pers. com.). Handpicked groundmass fragments from the sample BOM-5, collected north of the Bomboli cone (Fig. 2b), yielded a plateau age of 190 ± 10 ka, and a consistent inverse isochron age of 188 ± 10 ka. These values

are significantly older than our K-Ar age of 91 ± 10 ka obtained from a nearby lava flow (19EQ11). Considering the lower stratigraphic position of the BOM-5 sampling site (Fig. 2b; Fig. D3, Appendix D), the occurrence of two lava sequences of different ages is plausible. Indeed, the BOM-5 age falls within the range obtained here for the early cone-building stage of Corazón volcano, dated at 175 ± 30 ka (20EQ84) and 178 ± 32 ka (19EQ08), while the 19EQ11 age is consistent with the late stage, which occurred between 67 ± 4 ka (19EQ05) and 95 ± 3 ka (19EQ07). Nevertheless, the groundmass separation method used in BOM-5 does not prevent the occurrence of phenocrysts or weathered phases, which could have biased the resulting age. Unfortunately, the lack of detailed data, such as age spectrum and isochron age, makes this age difficult to interpret and prevents us from further investigation.

Opdyke et al. (2006) obtained a 40 Ar/ 39 Ar plateau (three steps only) age of 1.33 ± 0.30 Ma for a normal polarity lava flow (EC-47) sampled on the eastern flank of Pasochoa. The corresponding isochron yielded an age of 1.93 ± 2.88 Ma with an initial 40 Ar/ 39 Ar ratio of 271 ± 116, indicating high atmospheric contamination. The low precision of this age precludes comparison with the geomagnetic polarity timescale; nevertheless, we note that the geomagnetic field was dominantly reverse during the Matuyama Chron (i.e., 2.58 to 0.77 Ma; Cohen and Gibbard, 2019). Here we provide a K-Ar age of 450 ± 7 ka obtained from a nearby lava flow (19EQ30) belonging to the same unit. Our age is in good agreement not only with the normal polarity reported by Opdyke et al. (2006), but also with our new ages for Pasochoa volcano, which range from 423 ± 10 ka to 472 ± 8 ka (Table 1).

Two obsidian blocks belonging to the Cotopaxi-I rhyolitic stage were previously dated at 540 \pm 50 ka (CTX 46) and 560 \pm 40 ka (CTX 45) using the obsidian fission-tracks (Bigazzi et al., 1997). By applying the K-Ar method for dating an obsidian flow (20EQ77), we obtained a consistent and well-defined age of 537 \pm 11 ka. The geochemical and petrographic similarities observed between our samples and those of Bigazzi et al. (1997), including the presence of biotite and scarce quartz, suggest that we have successfully dated obsidian samples from the same sequence using two different techniques. Note that biotite crystals were removed here during sample preparation process.

5.2. Comparison between K-Ar and 40 Ar/39 Ar ages from this study

Two samples from Corazón volcano were dated here using two techniques, K-Ar and 40 Ar/ 39 Ar, showing contrasting results. This can be explained by the quality of the lava samples and their atmospheric argon contamination. Sample 19EQ07 has a total-gas relatively high radiogenic 40 Ar content (3.6-3.9%; Table 1), which allowed precise measurements. In fact, using K-Ar dating, which has a detection limit of 0.1% (Quidelleur et al., 2001), we obtained an age of 95 ± 3 ka. This value is in very good agreement with the 40 Ar/ 39 Ar plateau age of 94.3 ± 4.9 ka obtained for this sample (Fig. 3). On the other hand, sample 20EQ84 has a low total-gas radiogenic Ar content of only 0.6% (Table1), resulting in a rather poorly constrained K-Ar age of 175 ± 30 ka. This age is compatible at the one-sigma level with the 40 Ar/ 39 Ar inverse isochron age of 148 ± 48 ka, and at the two-sigma level with the 40 Ar/ 39 Ar plateau age of 115.1 ± 15.2 ka. This highlights the difficulty of dating groundmass separated from andesitic lavas with high atmosphere contamination using the K-Ar or 40 Ar/ 39 Ar techniques. Note that the K-Ar age of 178 ± 32 ka obtained for the nearby sample 19EQ08 (Fig. 2b), which is also highly contaminated (40 Ar* lower than 0.6%), is very close to the K-Ar age of 175 ± 30 ka obtained for 20EQ84, and that the four individual analyses for these samples cluster between 175 and 181 ka despite their large uncertainty (Table 1).

This comparison demonstrates that no systematic error has affected either of these dating techniques, and that K-Ar and ⁴⁰Ar/³⁹Ar ages are reliable when obtained for fresh rocks with relatively high radiogenic yields, such as sample 19EQ07.

5.3. Eruptive history of the central segment

Based on our new K-Ar ages, stratigraphic and morphological data, and previous studies carried out in the central segment volcanoes, we present the eruptive history for this area of the Ecuadorian arc as follows (Fig. 6; Table 3).

The oldest eruptive activity appears to have occurred in the north of the central segment. Several geochronological studies suggest that volcanoes such as Pichincha (Robin et al., 2010), Chacana

(Opdyke et al., 2006; Bellot-Gurlet et al., 2008), Cayambe (Samaniego et al., 2005) and Mojanda-Fuya Fuya (Bablon et al., 2020a) were active prior to \sim 1 Ma. In the central volcanic cluster area, only the Carcacha volcano (Atacazo-Ninahuilca complex; Western Cordillera), adjacent to the Pichincha volcano, has lava flows dated at \sim 1.30 Ma (Hidalgo, 2006). After a period of apparent quiescence, volcanic activity resumed southward, forming the Santa Cruz volcano in the Inter-Andean Valley at about 702 ± 11 ka (Santamaría et al., 2022). From \sim 550 ka, the volcanic activity seems to have increased in the central volcanic cluster (Fig. 6). The Cotopaxi-I caldera (Eastern Cordillera) showed large, highly explosive eruptions and effusive activity of rhyolitic affinity dated at 537 ± 11 ka (20EQ77). Later, the construction of the andesitic Pasochoa volcano occurred in the Inter-Andean Valley, which was already active between 472 ± 8 ka (19EQ34) and 423 ± 10 ka (19EQ37). Massive dacite lava flows and PDC deposits, corresponding to the pre-caldera Chalupas volcanic system, erupted in the Eastern Cordillera around 459 ± 9 ka and 418 ± 10 ka (plagioclase 40 Ar/ 39 Ar plateau ages; Hammersley, 2003).

Eruptive activity throughout the central volcanic cluster occurred between \sim 400 and \sim 300 ka. In the Western Cordillera, the onset of the Almas Santas volcano (dated at 374 \pm 7 and 364 \pm 7 ka) and the extrusion of the Pilongo lava dome (353 \pm 6 ka, Iliniza volcano; Santamaría et al., 2022) took place. We also note that the oldest dated activity of the Antisana (from 378 \pm 38 ka; Hall et al., 2017b), Cotopaxi-I Morurco (around 334 \pm 5 ka), and Sincholagua (around 312 \pm 6 ka) volcanoes in the Eastern Cordillera occurred during this period. Due to sampling bias, these ages may mostly correspond to the intermediate or more recent eruptive stages of these volcanoes. We propose that the emplacement of an older edifice of the Rumiñahui volcano occurred during this eruptive stage of the central volcanic cluster, or earlier, as suggested by (1) the widespread exposure of the dyke network in the summit area, which implies a much higher degree of erosion compared to other edifices in the area, and thus a longer-term erosional phase; (2) the upper bound provided by the 207 \pm 9 ka age (19EQ27), which belongs to the high-K andesite series defined by Starr (1984); and (3) the required presence of a prominent edifice at the site of Rumiñahui volcano to channel the Pita lava flows (295 \pm 10 ka) northward from the Morurco cone (Cotopaxi-I volcano) to its terminus position east of Pasochoa volcano.

The apparent quiescence period in the Western Cordillera since ~300 ka ended when the volcanic activity resumed south of Carcacha volcano, forming the basal edifice of Atacazo volcano. This early cone was dated at ~200 ka (groundmass ⁴⁰Ar/³⁹Ar ages; Hidalgo, 2006). Further south, the emplacement of the older Corazón series could have occurred at about 178 ± 32 ka (19EQ08). The block (20EQ50) collected from an avalanche deposit outcropping between Corazón and Atacazo volcanoes yielded a K-Ar age of 149 ± 6 ka. The Sr and Th contents compared to LILE (e.g., Ba) and LREE (e.g., La) of this sample are consistent with those observed at Atacazo volcano (Fig. D4, Appendix D), suggesting that this sample could be associated with Atacazo instead of Corazón. This implies a possible extension of the Atacazo volcanic activity up to ~150 ka, providing an older bound to its southwestern sector collapse.

In the Inter-Andean Valley, the activity resumed at Rumiñahui volcano around 207 ± 9 ka (19EQ27), as suggested by the plagioclase K-Ar age obtained from its terminal andesitic series. Nonetheless, since this age could be biased toward too old values by inherited argon (e.g., Singer et al., 2008), it is possible that Rumiñahui volcano was active in more recent times. Synchronously in the Eastern Cordillera, the voluminous Cuyuja lava flow (11 km³) was erupted from a fissure located to the southeast of Antisana volcano at 210 ± 30 ka (groundmass 40 Ar/ 39 Ar plateau age; Opdyke et al., 2006; Hall et al., 2017b). Further south, the Chalupas ignimbrite eruption (VEI 7) occurred southeast of Cotopaxi-I volcano at 216 ± 5 ka (Bablon et al., 2020b), forming a ~17 km-wide caldera and a widespread ignimbrite deposit that covered the Inter-Andean Valley (Mothes and Hall, 2008; Bablon et al., 2020b). The early cone-building stages of Quilindaña volcano, an intra-caldera stratovolcano with activity dated at 184 ± 3 ka (Buenavista dome; groundmass 40 Ar/ 39 Ar age; Córdova et al., 2020; Córdova et al., 2020) and 169 ± 1 ka (plagioclase 40 Ar/ 39 Ar age; Hammersley, 2003), followed the Chalupas eruption.

Finally, the volcanic activity appears to have been restricted to both cordilleras during the last ~100 kyr. In the Western Cordillera, the Atacazo (Hidalgo, 2006) and Corazón volcanoes were active until at least ~70 ka. Simultaneously, the construction of Iliniza volcano occurred to the south of the Pilongo dome, beginning with its northern edifice at ~123-116 ka. It was followed by the onset of its

southern edifice at ~46-25 ka (Santamaría et al., 2022). The growth of the Loma Saquigua cone (79-60 ka) in Santa Cruz volcano is the only eruptive activity documented in the Inter-Andean Valley during this period (Santamaría et al., 2022). Despite the lack of radiometric dates, the stratigraphic and morphological evidence suggests that the Antisana volcano was also active during this interval (Hall et al., 2017b). During the Holocene, the explosive activity of the Ninahuilca dome complex followed the sector collapse of Atacazo volcano (Hidalgo et al., 2008), while the activity of Iliniza volcano was mainly effusive (Santamaría et al., 2022). In the Eastern Cordillera, several explosive rhyolitic eruptions preceded the construction of the andesitic cone of Cotopaxi II (Hall and Mothes, 2008). The fallout stratigraphic relationships observed in the Eastern Cordillera suggest that the activity of the Huañuna and Rio Valle rhyolitic centers apparently occurred during the Holocene (Mothes and Hall, 2008; Hall et al., 2017b), as well as that of Antisana volcano and the Buenavista dome (Quilindaña volcano; Córdova et al., 2020).

5.4. Eruptive volumes

Volumetric calculations indicate that the volcanoes in the central cluster grew to roughly similar sizes (Table 2), reaching average bulk volumes of 43 ± 12 km³ (reconstructed volume). These volumes provide a first-order estimate of the amount of erupted material, although factors such as the type, distribution and bulk density of the volcanic deposits, as well as their syn-eruptive erosion, are not accounted for. Tephra dispersion outside the volcanic edifice is an additional factor that is not considered in our calculation. For instance, the bulk volume of fallout deposits of the Cotopaxi Holocene (< 4.5 ka) andesitic series is estimated to be between 4 and 9 km³ (DRE volume ~1.5 to 3.5 km³; Hall and Mothes, 2008), whereas the calculated bulk volume of the Cotopaxi edifice is 32 ± 3 km³. We emphasize that all our calculated values should be considered as rough estimates, as more detailed stratigraphic studies are required for each volcano. Figure 7b plots the accumulated bulk-volume of the central volcanic cluster edifices over time. Due to its low density, the bulk volume of the Chalupas ignimbrite of 230 \pm 30 km³ (Bablon et al., 2020b) was replaced by its Dense Rock Equivalent (DRE) of ~100 km³ (Hall and Mothes, 2008; Crosweller et al., 2012) for comparison purposes only. Figure 7b

shows that the cumulative cone-building volume in the central volcanic cluster has been roughly stable at a rate of 1.2 ± 0.2 km³/kyr ($R^2 = 0.958$) since ~550 ka. Thus, assuming that the cone-building volumes are proportional to the erupted volumes, we suggest that the magmatic production has been relatively constant for the central volcanic cluster during the last ~0.5 Ma. This observation also seems to apply to the clusters located in the northern and southern segments, according to data from Bablon et al. (2019, 2020a) and references therein. Significant variations in growth or magmatic production rates could have occurred throughout the eruptive history of each volcano, and thus, we strongly suggest that this value should be taken with caution due to the calculation assumptions made.

661

662

663

664

665

666

667

668

669

670

671

672

673

674

675

676

677

678

653

654

655

656

657

658

659

660

5.5. Temporal and spatial arrangement of the central segment volcanoes

The most common volcanic landforms in the central segment are composite stratovolcanoes, lava domes, and calderas which are distributed in NE-SW alignments following the morpho-structural units of the Ecuadorian arc (Fig. 1 and 2). The position of Almas Santas volcano, located 15 km west of the Volcanic Front, makes the central segment one of the widest in the Northern Andes. This location, geographically closer to the trench, is also shared by Quilotoa, a 3 km-wide caldera located 30 km to the south of Almas Santas. Notwithstanding this arrangement, the overall correlation between the temporal evolution and geographic location of these volcanoes is puzzling, especially in the central volcanic cluster. Indeed, Figures 6 and 7a show that although volcanic activity has been continuous in each alignment for the last ~550 ka, it was unevenly distributed. This observation contrasts with the dynamics of the northern and southern segments, for which Bablon et al. (2019, 2020a) described a relative migration to the northwest and south for the same period, respectively. Nevertheless, the occurrence of edifices older than ~1 Ma to the north of the central segment (e.g., Viejo Cayambe, Samaniego et al., 2005; La Carcacha, Hidalgo, 2006; Chacana Caldera, Opdyke et al., 2006; Ruco Pichincha, Robin et al., 2010; Pre-Mojanda lavas, Bablon et al., 2020a) suggests an overall southward extension of Ecuadorian volcanism in this area between roughly 1 Ma and 600 ka (Bablon et al., 2019). From the above considerations, the central segment appears as a key area to better understand the

formation of the Ecuadorian arc and the factors that controlled the emplacement of volcanoes in this area.

Evidence for the relationship between crustal architecture, and the position and timing of volcanism is still scarce. Nevertheless, we offer a short discussion on this subject with possible issues to be addressed in future research. As highlighted by Litherland and Aspden (1992), the distribution of the Quaternary volcanoes in the Ecuadorian arc seems to be influenced by the major tectonic structures of the continental crust (Fig. 8). In the central volcanic cluster, for instance, the Almas Santas volcano and the Atacazo-Corazón-Iliniza volcanoes occur above ancient NE-SW oriented fault systems that separate the Cretaceous oceanic units of the Western Cordillera (Hughes and Bermúdez, 1997; Hughes and Pilatasig, 2002), e.g., the Pujilí fault. To the east, the tectonic structures of the Eastern Cordillera are covered by thick Neogene volcanic sequences. Nevertheless, the position major structures such as of the Peltetec fault, is inferred in our study area based on the change in slope of the western edge of the Eastern Cordillera. This position coincides with the exposure of the Peltetec fault in the Chota Valley to the north and in the Pisayambo area to the south (Litherland et al., 1994; Winkler et al., 2005). The volcanoes of the Eastern Cordillera form NE-SW alignments that roughly coincide with the orientation and position of these structures. The arrangement of the ancient structures of the Inter-Andean Valley remains unclear due to the scarce basement exposures.

Regarding Quaternary tectonics, the central volcanic cluster is located in the interaction zone between the Quito and Latacunga reverse fault systems, which are expressed to the north and south of this area as parallel strands of folds over large major west dipping, blind, en-echelon thrust faults (Fig. 9; Fiorini and Tibaldi, 2012; Alvarado et al., 2014, 2016). These structures, which mainly affect the volcano-sedimentary deposits on the eastern margin of the Inter-Andean Valley, seem to converge towards the ancient Pujilí fault at deep (Western Cordillera; Alvarado et al., 2016) beneath the Iliniza and Corazón volcanoes. The relationship of this fault system to volcanism is not clear. Nevertheless, a progressive southward migration of volcanic activity appears to have occurred at the Iliniza volcano, following the NE-SW axis consistent with the projection of the Pujilí suture (Santamaría et al., 2022), while the preserved areas of the western flank of the Corazón volcano show NE-SW faults that possibly

contributed to its destabilization and sector collapse. Accordingly, Figure 9 illustrates that shallow seismicity is present in this area of the Western Cordillera along the volcanic and tectonic structures described above. Northeast of Iliniza, the Machachi right-lateral strike-slip fault is hypothesized to run across the Inter-Andean Valley, extending along the NW flank of Rumiñahui volcano toward the SE of Pasochoa volcano (Soulas et al., 1991; Egüez and Yepes, 1994). Although, we found no clear morphological evidence for the Machachi fault trace, its orientation is compatible with the strike-slip focal mechanisms observed south of Iliniza volcano (Pastocalle seismic zone; Basualto and Troncoso, 2003) and south of Pasochoa volcano (Pita Valley seismic zone; Hernández et al., 2020). The occurrence of intense historical earthquakes in these zones (Beauval et al., 2010) suggests a potentially higher degree of fault coupling. Furthermore, north of the Cotopaxi volcano, Fiorini and Tibaldi (2012) described several minor strike-slip faults with NNE-SSW orientation in the Pita Valley. For these authors, the Cotopaxi volcano zone acts as a fault transfer zone that accommodates the higher shortening observed in the Latacunga basin compared to the Guayllabamba basin. Therefore, based on these statements, we hypothesize the existence of a NE-SW system of active tectonic structures (albeit blinded) between the Iliniza, Rumiñahui, Pasochoa, and Sincholagua volcanoes, rather than a single failure. We recognize that the identification of active faulting is not straightforward in the central segment due to the continuous cover of this area during the Holocene (mainly by tephra from the Cotopaxi volcano). However, the above evidence suggests that Quaternary tectonics also played a significant role in promoting magma ascent in this area.

725

726

727

728

729

730

731

732

706

707

708

709

710

711

712

713

714

715

716

717

718

719

720

721

722

723

724

6. CONCLUSIONS

The 22 new radiometric ages presented in this article provide the first geochronological data for several edifices of the central volcanic cluster of the Ecuadorian Arc. Despite the significant erosion experienced by some edifices, suggesting long-term exposures, most of them were constructed during the Late Pleistocene. The earliest volcanic activity occurred between ~1.3 Ma and ~700 ka with the onset of La Carcacha and Santa Cruz volcanoes (Hidalgo, 2006; Santamaría et al., 2022). From ~550 ka onwards, the volcanic activity in the region increased with the gradual formation of a "volcanic

cluster" composed of at least a dozen of stratovolcanoes and some smaller volcanic cones and lava domes, spread over an area 70 km wide (E-W) and 40 km long (N-S). These volcanic features seem to have been constructed probably over or near basement-inherited fault systems and sutures. Although several Quaternary NE-SW fault systems have been described in this area (e.g., Soulas et al., 1991; Egüez and Yepes, 1994; Alvarado, 2012; Fiorini and Tibaldi, 2012), the low deformation associated with these systems suggests that they probably played a secondary, albeit important, role in the development of the volcanoes arrangement, however, more research is needed on this topic. Although the spatial development of volcanism in the central segment appears to be random in time, the occurrence of older volcanoes in the north of this area is suggestive of a southward extension of volcanism between ~1 Ma and ~550 ka. Numerical reconstructions show that the volcanic edifices from the central cluster reached typical volumes on the order of 43 ± 12 km³. Based on the proposed evolutionary history and our volumetric calculations, we infer that the overall volcanic output rate in the region (and presumably the magmatic production rate) has been roughly stable at 1.2 ± 0.2 km³/kyr during the last ~550 ka. However, we do not exclude the occurrence of sporadic magmatic pulses and short periods of quiescence that could affect this rate over at shorter timescales.

748 References

780

781

782

749 Alvarado, A., 2012. Néotectonique et cinématique de la déformation continentale en Equateur (Ph.D. 750 thesis). Université de Grenoble, Grenoble, France. 751 Alvarado, A., Audin, L., Nocquet, J.M., Jaillard, E., Mothes, P., Jarrín, P., Segovia, M., Rolandone, 752 F., Cisneros, D., 2016. Partitioning of oblique convergence in the Northern Andes subduction 753 zone: Migration history and the present-day boundary of the North Andean Sliver in Ecuador. 754 Tectonics 35, 1048–1065. https://doi.org/10.1002/2016TC004117 755 Alvarado, A., Audin, L., Nocquet, J.M., Lagreulet, S., Segovia, M., Font, Y., Lamarque, G., Yepes, 756 H., Mothes, P., Rolandone, F., Jarrín, P., Quidelleur, X., 2014. Active tectonics in Quito, 757 Ecuador, assessed by geomorphological studies, GPS data, and crustal seismicity. Tectonics 758 33, 67-83. https://doi.org/10.1002/2012TC003224 759 Ancellin, M.-A., Samaniego, P., Vlastélic, I., Nauret, F., Gannoun, A., Hidalgo, S., 2017. Across-arc 760 versus along-arc Sr-Nd-Pb isotope variations in the Ecuadorian volcanic arc. Geochemistry, 761 Geophysics, Geosystems 18, 1163–1188. https://doi.org/10.1002/2016GC006679 Aspden, J.A., Bonilla, W., Duque, P., 1995. The El Oro metamorphic complex, Ecuador: geology and 762 763 economic mineral deposits, Overseas geology and mineral resources. British Geological 764 Survey, Keyworth, Nottingham. 765 Bablon, M., Quidelleur, X., Samaniego, P., Le Pennec, J.-L., Audin, L., Jomard, H., Baize, S., 766 Liorzou, C., Hidalgo, S., Alvarado, A., 2019. Interactions between volcanism and 767 geodynamics in the southern termination of the Ecuadorian arc. Tectonophysics 751, 54–72. 768 https://doi.org/10.1016/j.tecto.2018.12.010 769 Bablon, M., Quidelleur, X., Samaniego, P., Le Pennec, J.-L., Lahitte, P., Liorzou, C., Bustillos, J.E., 770 Hidalgo, S., 2018. Eruptive chronology of Tungurahua volcano (Ecuador) revisited based on 771 new K-Ar ages and geomorphological reconstructions. Journal of Volcanology and 772 Geothermal Research 357, 378–398. https://doi.org/10.1016/j.jvolgeores.2018.05.007 773 Bablon, M., Quidelleur, X., Samaniego, P., Le Pennec, J.-L., Santamaría, S., Liorzou, C., Hidalgo, S., 774 Eschbach, B., 2020a. Volcanic history reconstruction in northern Ecuador: insights for 775 eruptive and erosion rates on the whole Ecuadorian arc. Bull Volcanol 82, 11. 776 https://doi.org/10.1007/s00445-019-1346-1 777 Bablon, M., Quidelleur, X., Siani, G., Samaniego, P., Le Pennec, J.-L., Nouet, J., Liorzou, C., 778 Santamaría, S., Hidalgo, S., 2020b. Glass shard K-Ar dating of the Chalupas caldera major 779 eruption: Main Pleistocene stratigraphic marker of the Ecuadorian volcanic arc. Quaternary

Geochronology 57, 101053. https://doi.org/10.1016/j.quageo.2020.101053

Baize, S., Audin, L., Alvarado, A., Jomard, H., Bablon, M., Champenois, J., Espin, P., Samaniego, P.,

Quidelleur, X., Le Pennec, J.-L., 2020. Active Tectonics and Earthquake Geology Along the

783	Pallatanga Fault, Central Andes of Ecuador. Frontiers in Earth Science 8, 193.
784	https://doi.org/10.3389/feart.2020.00193
785	Barberi, F., Coltelli, M., Ferrara, G., Innocenti, F., Navarro, J.M., Santacroce, R., 1988. Plio-
786	quaternary volcanism in Ecuador. Geological Magazine 125, 1-14.
787	Barragan, R., Geist, D., Hall, M., Larson, P., Mark Kurz, 1998. Subduction controls on the
788	compositions of lavas from the Ecuadorian Andes. Earth and Planetary Science Letters 154,
789	153-166. https://doi.org/10.1016/S0012-821X(97)00141-6
790	Basualto, D., Troncoso, L., 2003. Evidencias de sismicidad en la zona de Pastocalle y una eventual
791	actividad anómala del volcán Cotopaxi. Presented at the 10° Congreso Geológico Chileno,
792	Universidad de Concepción, Concepcion, Chile.
793	Beauval, C., Yepes, H., Bakun, W.H., Egred, J., Alvarado, A., Singaucho, JC., 2010. Locations and
794	magnitudes of historical earthquakes in the Sierra of Ecuador (1587-1996). Geophys J Int
795	181, 1613–1633. https://doi.org/10.1111/j.1365-246X.2010.04569.x
796	Bellot-Gurlet, L., Dorighel, O., Poupeau, G., 2008. Obsidian provenance studies in Colombia and
797	Ecuador: obsidian sources revisited. Journal of Archaeological Science 35, 272-289.
798	https://doi.org/10.1016/j.jas.2007.03.008
799	Bellver-Baca, M.T., Chiaradia, M., Beate, B., Beguelin, P., Deriaz, B., Mendez-Chazarra, N.,
800	Villagómez, D., 2020. Geochemical evolution of the Quaternary Chachimbiro Volcanic
801	Complex (frontal volcanic arc of Ecuador). Lithos 356-357, 105237.
802	https://doi.org/10.1016/j.lithos.2019.105237
803	Bernard, B., Andrade, D., 2011. Volcanes Cuaternarios del Ecuador Continental. IGEPN Poster
804	Informativo.
805	Bigazzi, G., Coltelli, M., Halder, J., Osorio, A.M., 1997. Provenance studies of obsidian artefacts
806	using fission track analyses in South America: an overview. Presented at the Congreso
807	Internacional del Americanistas (ICA), Quito, Ecuador, pp. 1-16.
808	Bourdon, E., Eissen, JP., Gutscher, MA., Monzier, M., Hall, M.L., Cotten, J., 2003. Magmatic
809	response to early aseismic ridge subduction: the Ecuadorian margin case (South America).
810	Earth and Planetary Science Letters 205, 123-138. https://doi.org/10.1016/S0012-
811	821X(02)01024-5
812	Brook, M.S., Neall, V.E., Stewart, R.B., Dykes, R.C., Birks, D.L., 2011. Recognition and
813	paleoclimatic implications of late-Holocene glaciation on Mt Taranaki, North Island, New
814	Zealand. The Holocene 21, 1151-1158. https://doi.org/10.1177/0959683611400468
815	Bryant, J.A., Yogodzinski, G.M., Hall, M.L., Lewicki, J.L., Bailey, D.G., 2006. Geochemical
816	Constraints on the Origin of Volcanic Rocks from the Andean Northern Volcanic Zone,
817	Ecuador. Journal of Petrology 47, 1147–1175. https://doi.org/10.1093/petrology/egl006

818	Cassignol, C., Gillot, PY., 1982. Range and effectiveness of unspiked potassium-argon dating:
819	experimental groundwork and applications, in: Odin, G.S. (Ed.), Numerical Dating in
820	Stratigraphy. John Wiley & Sons, pp. 159-179.
821	Cediel, F., 2019. Phanerozoic Orogens of Northwestern South America: Cordilleran-Type Orogens.
822	Taphrogenic Tectonics. The Maracaibo Orogenic Float. The Chocó-Panamá Indenter, in:
823	Cediel, F., Shaw, R.P. (Eds.), Geology and Tectonics of Northwestern South America: The
324	Pacific-Caribbean-Andean Junction, Frontiers in Earth Sciences. Springer International
825	Publishing, Cham, pp. 3–95. https://doi.org/10.1007/978-3-319-76132-9_1
326	Chemin, S., 2004. Le volcan quaternaire Almas Santas (Cordillère occidentale, Equateur). Etude
327	volcanologique, minéralogique et géochimique (Master's thesis). Université de Lausanne,
828	Lausanne, Suisse.
829	Chiaradia, M., Müntener, O., Beate, B., 2020. Effects of aseismic ridge subduction on the
830	geochemistry of frontal arc magmas. Earth and Planetary Science Letters 531, 115984.
831	https://doi.org/10.1016/j.epsl.2019.115984
832	Chiaradia, M., Müntener, O., Beate, B., Fontignie, D., 2009. Adakite-like volcanism of Ecuador:
833	lower crust magmatic evolution and recycling. Contrib Mineral Petrol 158, 563-588.
834	https://doi.org/10.1007/s00410-009-0397-2
835	Cohen, K.M., Gibbard, P.L., 2019. Global chronostratigraphical correlation table for the last 2.7
836	million years, version 2019 QI-500. Quaternary International, SI: Quaternary International
337	500 500, 20-31. https://doi.org/10.1016/j.quaint.2019.03.009
838	Conway, C.E., Leonard, G.S., Townsend, D.B., Calvert, A.T., Wilson, C.J.N., Gamble, J.A., Eaves,
839	S.R., 2016. A high-resolution 40Ar/39Ar lava chronology and edifice construction history for
340	Ruapehu volcano, New Zealand. Journal of Volcanology and Geothermal Research 327, 152-
841	179. https://doi.org/10.1016/j.jvolgeores.2016.07.006
342	Córdova, M.D., Mothes, P.A., Gaunt, H.E., Salgado, J., 2020. Post-Caldera Eruptions at Chalupas
843	Caldera, Ecuador: Determining the Timing of Lava Dome Collapse, Hummock Emplacement
844	and Dome Rejuvenation. Front. Earth Sci. 8. https://doi.org/10.3389/feart.2020.548251
845	Cotten, J., Le Dez, A., Bau, M., Caroff, M., Maury, R.C., Dulski, P., Fourcade, S., Bohn, M., Brousse
846	R., 1995. Origin of anomalous rare-earth element and yttrium enrichments in subaerially
847	exposed basalts: Evidence from French Polynesia. Chemical Geology 119, 115-138.
848	https://doi.org/10.1016/0009-2541(94)00102-E
849	Crosweller, H.S., Arora, B., Brown, S.K., Cottrell, E., Deligne, N.I., Guerrero, N.O., Hobbs, L.,
850	Kiyosugi, K., Loughlin, S.C., Lowndes, J., Nayembil, M., Siebert, L., Sparks, R.S.J.,
851	Takarada, S., Venzke, E., 2012. Global database on large magnitude explosive volcanic
352	eruptions (LaMEVE). J Appl. Volcanol. 1, 4. https://doi.org/10.1186/2191-5040-1-4
353	DeMets, C., Gordon, R.G., Argus, D.F., 2010. Geologically current plate motions. Geophysical
854	Journal International 181, 1–80. https://doi.org/10.1111/j.1365-246X.2009.04491.x

855	Dibacto, S., Lahitte, P., Karátson, D., Hencz, M., Szakács, A., Biró, T., Kovács, I., Veres, D., 2020.
856	Growth and erosion rates of the East Carpathians volcanoes constrained by numerical models:
857	Tectonic and climatic implications. Geomorphology 368, 107352.
858	https://doi.org/10.1016/j.geomorph.2020.107352
859	Egüez, A., Gaona, M., Albán, A., 2017. Mapa Geológico de la República del Ecuador.
860	Egüez, A., Yepes, H., 1994. Estudio neotectonico y de peligro sismico para el Proyecto Hidroelectrico
861	Toachi. Instituto Ecuatoriano de Electrificacion - INECEL, Quito, Ecuador.
862	Eissen, JP., Chemin, S., Bourdon, E., Cotten, J., 2005. Preliminary data on the Almas Santas
863	volcanic center from the Ecuadorian frontal arc, in: ISAG 2005 Extended Abstracts.
864	Presented at the 6th International Symposium on Andean Geodynamics, IRD Éditions,
865	Barcelona, pp. 242–245.
866	Fiorini, E., Tibaldi, A., 2012. Quaternary tectonics in the central Interandean Valley, Ecuador: Fault-
867	propagation folds, transfer faults and the Cotopaxi Volcano. Global and Planetary Change,
868	Coupled deep Earth and surface processes in System Earth: monitoring, reconstruction and
869	process modeling 90-91, 87-103. https://doi.org/10.1016/j.gloplacha.2011.06.002
870	Garrison, J., Davidson, J., Reid, M., Turner, S., 2006. Source versus differentiation controls on U-
871	series disequilibria: Insights from Cotopaxi Volcano, Ecuador. Earth and Planetary Science
872	Letters 244, 548-565. https://doi.org/10.1016/j.epsl.2006.02.013
873	Garrison, J.M., Davidson, J.P., Hall, M., Mothes, P., 2011. Geochemistry and Petrology of the Most
874	Recent Deposits from Cotopaxi Volcano, Northern Volcanic Zone, Ecuador. Journal of
875	Petrology 52, 1641–1678. https://doi.org/10.1093/petrology/egr023
876	Germa, A., Lahitte, P., Quidelleur, X., 2015. Construction and destruction of Mont Pelée volcano:
877	Volumes and rates constrained from a geomorphological model of evolution. Journal of
878	Geophysical Research: Earth Surface 120, 1206-1226. https://doi.org/10.1002/2014JF003355
879	Germa, A., Quidelleur, X., Gillot, P.Y., Tchilinguirian, P., 2010. Volcanic evolution of the back-arc
880	Pleistocene Payun Matru volcanic field (Argentina). Journal of South American Earth
881	Sciences 29, 717–730. https://doi.org/10.1016/j.jsames.2010.01.002
882	Germa, A., Quidelleur, X., Lahitte, P., Labanieh, S., Chauvel, C., 2011. The K-Ar Cassignol-Gillot
883	technique applied to western Martinique lavas: A record of Lesser Antilles arc activity from
884	2Ma to Mount Pelée volcanism. Quaternary Geochronology 6, 341-355.
885	https://doi.org/10.1016/j.quageo.2011.02.001
886	Gillot, PY., Cornette, Y., Max, N., Floris, B., 1992. Two reference materials, Trachytes MDO-G and
887	ISH-G, for Argon Dating (K-Ar and 40Ar/39Ar) of Pleistocene and Holocene rocks.
888	Geostandards Newsletter 16, 55-60. https://doi.org/10.1111/j.1751-908X.1992.tb00487.x
889	Gillot, P.Y., Hildenbrand, A., Lefèvre, J.C., Albore-Livadie, C., 2006. The K/Ar dating method:
890	principle, analytical techniques, and application to Holocene volcanic eruptions in Southern
891	Italy. Acta Vulcanologica 18, 55–66.

892 Grosse, P., Danišík, M., Apaza, F.D., Guzmán, S.R., Lahitte, P., Quidelleur, X., Self, S., Siebe, C., 893 van Wyk de Vries, B., Ureta, G., Guillong, M., De Rosa, R., Le Roux, P., Wotzlaw, J.-F., 894 Bachmann, O., 2022. Holocene collapse of Socompa volcano and pre- and post-collapse 895 growth rates constrained by multi-system geochronology. Bull Volcanol 84, 85. 896 https://doi.org/10.1007/s00445-022-01594-0 897 Grosse, P., Ochi Ramacciotti, M.L., Escalante Fochi, F., Guzmán, S., Orihashi, Y., Sumino, H., 2020. 898 Geomorphology, morphometry, spatial distribution and ages of mafic monogenetic volcanoes 899 of the Peinado and Incahuasi fields, southernmost Central Volcanic Zone of the Andes. 900 Journal of Volcanology and Geothermal Research 401, 106966. 901 https://doi.org/10.1016/j.jvolgeores.2020.106966 902 Grosse, P., Orihashi, Y., Guzmán, S.R., Sumino, H., Nagao, K., 2018. Eruptive history of Incahuasi, 903 Falso Azufre and El Cóndor Quaternary composite volcanoes, southern Central Andes. Bull 904 Volcanol 80, 1–26. https://doi.org/10.1007/s00445-018-1221-5 905 Grosse, P., Vries, B. van W. de, Petrinovic, I.A., Euillades, P.A., Alvarado, G.E., 2009. Morphometry 906 and evolution of arc volcanoes. Geology 37, 651-654. https://doi.org/10.1130/G25734A.1 907 Guillou, H., Nomade, S., Carracedo, J.C., Kissel, C., Laj, C., Perez Torrado, F.J., Wandres, C., 2011. 908 Effectiveness of combined unspiked K-Ar and 40Ar/39Ar dating methods in the 14C age 909 range. Quaternary Geochronology 6, 530-538. https://doi.org/10.1016/j.quageo.2011.03.011 910 Gutscher, M.-A., Malavieille, J., Lallemand, S., Collot, J.-Y., 1999. Tectonic segmentation of the 911 North Andean margin: impact of the Carnegie Ridge collision. Earth and Planetary Science 912 Letters 168, 255–270. https://doi.org/10.1016/S0012-821X(99)00060-6 913 Hall, M.L., Beate, B., 1991. El volcanismo plio cuaternario en los Andes del Ecuador, in: El paisaje 914 volcánico de la sierra ecuatoriana: geomorfología, fenómenos volcánicos y recursos 915 asociados, Estudios de Geografía. Corporación Editora Nacional, Quito, pp. 5-17. 916 Hall, M.L., Mothes, P., 2008. The rhyolitic-andesitic eruptive history of Cotopaxi volcano, Ecuador. 917 Bull Volcanol 70, 675–702. https://doi.org/10.1007/s00445-007-0161-2 918 Hall, M.L., Mothes, P., Vallance, J., Alvarado, A., 2017a. Deslizamientos del Yacupungo, in: Cabero, 919 A., Zúñiga, M.A., Le Pennec, J.-L., Narváez, D., Hernández, M.J., Nocquet, J.M., Gómez, 920 F.V. (Eds.), Memorias VIII Jornadas En Ciencias de La Tierra. Presented at the VIII Jornadas 921 en Ciencas de la Tierra, EPN Editorial, Quito, Ecuador, pp. 85–87. 922 Hall, M.L., Mothes, P.A., Samaniego, P., Militzer, A., Beate, B., Ramón, P., Robin, C., 2017b. 923 Antisana volcano: A representative andesitic volcano of the eastern cordillera of Ecuador: 924 Petrography, chemistry, tephra and glacial stratigraphy. Journal of South American Earth 925 Sciences 73, 50–64. https://doi.org/10.1016/j.jsames.2016.11.005 926 Hall, M.L., Samaniego, P., Le Pennec, J.L., Johnson, J.B., 2008. Ecuadorian Andes volcanism: A

review of Late Pliocene to present activity. Journal of Volcanology and Geothermal Research,

927

928	Recent and active volcanism in the Ecuadorian Andes 176, 1–6.
929	https://doi.org/10.1016/j.jvolgeores.2008.06.012
930	Hall, M.L., Wood, C.A., 1985. Volcano-tectonic segmentation of the northern Andes. Geology 13,
931	203-207. https://doi.org/10.1130/0091-7613(1985)13<203:VSOTNA>2.0.CO;2
932	Hammersley, L.C., 2003. Isotopic evidence for the relative roles of fractional crystallization, crustal
933	assimilation and magma supply in the generation of large volume rhyolitic eruptions (Ph.D.
934	thesis). University of California, Berkeley, CA.
935	Hernández, S., Acosta, E., Barros, J., Acero, W., 2020. Sismos en Ecuador - Pichincha (Informe
936	Sísmico Especial No. 2020–009). Instituto Geofísico, Escuela Politécnica Nacional, Quito,
937	Ecuador.
938	Hidalgo, S., 2006. Les intéractions entre magmas calco-alcalins "classiques" et adakitiques: exemple
939	du complexe volcanique Atacazo-Ninahuilca (Equateur) (Ph.D. thesis). Université Blaise
940	Pascal - Clermont-Ferrand II, Clermont-Ferrand, France.
941	Hidalgo, S., Gerbe, M.C., Martin, H., Samaniego, P., Bourdon, E., 2012. Role of crustal and slab
942	components in the Northern Volcanic Zone of the Andes (Ecuador) constrained by Sr-Nd-O
943	isotopes. Lithos 132–133, 180–192. https://doi.org/10.1016/j.lithos.2011.11.019
944	Hidalgo, S., Monzier, M., Almeida, E., Chazot, G., Eissen, JP., van der Plicht, J., Hall, M.L., 2008.
945	Late Pleistocene and Holocene activity of the Atacazo-Ninahuilca Volcanic Complex
946	(Ecuador). Journal of Volcanology and Geothermal Research, Recent and active volcanism in
947	the Ecuadorian Andes 176, 16-26. https://doi.org/10.1016/j.jvolgeores.2008.05.017
948	Hidalgo, S., Monzier, M., Martin, H., Chazot, G., Eissen, JP., Cotten, J., 2007. Adakitic magmas in
949	the Ecuadorian Volcanic Front: Petrogenesis of the Iliniza Volcanic Complex (Ecuador).
950	Journal of Volcanology and Geothermal Research 159, 366-392.
951	https://doi.org/10.1016/j.jvolgeores.2006.07.007
952	Hildenbrand, A., Marques, F.O., Catalão, J., 2018. Large-scale mass wasting on small volcanic
953	islands revealed by the study of Flores Island (Azores). Scientific Reports 8, 13898.
954	https://doi.org/10.1038/s41598-018-32253-0
955	Hoffer, G., 2008. Fusion partielle d'un manteau métasomatisé par un liquide adakitique : approches
956	géochimique et expérimentale de la genèse et de l'évolution des magmas de l'arrière-arc
957	équatorien (Ph.D. thesis). Université Blaise Pascal - Clermont-Ferrand II, Clermont-Ferrand,
958	France.
959	Hora, J.M., Singer, B.S., Wörner, G., 2007. Volcano evolution and eruptive flux on the thick crust of
960	the Andean Central Volcanic Zone: 40Ar/39Ar constraints from Volcán Parinacota, Chile.
961	GSA Bulletin 119, 343-362. https://doi.org/10.1130/B25954.1
962	Hughes, R.A., Bermúdez, R., 1997. Geology of the Cordillera Occidental of Ecuador between 0°00'
963	and 1°00'S (No. 4), Proyecto de Desarrollo Minero y Control Ambiental. Cogidem - Brithis
964	Geological Survey, Quito.

965	Hughes, R.A., Pilatasig, L.F., 2002. Cretaceous and Tertiary terrane accretion in the Cordillera
966	Occidental of the Andes of Ecuador. Tectonophysics, Andean Geodynamics ISAG 4 345, 29-
967	48. https://doi.org/10.1016/S0040-1951(01)00205-0
968	Hungerbühler, D., Steinmann, M., Winkler, W., Seward, D., Egüez, A., Peterson, D.E., Helg, U.,
969	Hammer, C., 2002. Neogene stratigraphy and Andean geodynamics of southern Ecuador.
970	Earth-Science Reviews 57, 75-124. https://doi.org/10.1016/S0012-8252(01)00071-X
971	Jaillard, E., 2022. Late Cretaceous-Paleogene orogenic build-up of the Ecuadorian Andes: Review
972	and discussion. Earth-Science Reviews 230, 104033.
973	https://doi.org/10.1016/j.earscirev.2022.104033
974	Jomard, H., Saqui, D., Baize, S., Alvarado, A., Bernard, B., Audin, L., Hidalgo, S., Pacheco, D., Ruiz
975	M., Segovia, M., 2021. Interactions between active tectonics and gravitational deformation
976	along the Billecocha fault system (Northern Ecuador): Insights from morphological and
977	paleoseismological investigations. Journal of South American Earth Sciences 111, 103406.
978	https://doi.org/10.1016/j.jsames.2021.103406
979	Lagmay, A.M.F., van Wyk de Vries, B., Kerle, N., Pyle, D.M., 2000. Volcano instability induced by
980	strike-slip faulting. Bull Volcanol 62, 331-346. https://doi.org/10.1007/s004450000103
981	Lahitte, P., Samper, A., Quidelleur, X., 2012. DEM-based reconstruction of southern Basse-Terre
982	volcanoes (Guadeloupe archipelago, FWI): Contribution to the Lesser Antilles Arc
983	construction rates and magma production. Geomorphology, Volcano Geomorphology:
984	landforms, processes and hazards 136, 148-164.
985	https://doi.org/10.1016/j.geomorph.2011.04.008
986	Lavenu, A., Winter, T., Dávila, F., 1995. A Pliocene-Quaternary compressional basin in the
987	Internadean Depression, Central Ecuador. Geophysical Journal International 121, 279-300.
988	https://doi.org/10.1111/j.1365-246X.1995.tb03527.x
989	Lee, JY., Marti, K., Severinghaus, J.P., Kawamura, K., Yoo, HS., Lee, J.B., Kim, J.S., 2006. A
990	redetermination of the isotopic abundances of atmospheric Ar. Geochimica et Cosmochimica
991	Acta 70, 4507–4512. https://doi.org/10.1016/j.gca.2006.06.1563
992	Litherland, M., Aspden, J.A., 1992. Terrane-boundary reactivation: A control on the evolution of the
993	Northern Andes. Journal of South American Earth Sciences 5, 71-76.
994	https://doi.org/10.1016/0895-9811(92)90060-C
995	Litherland, M., Aspden, J.A., Jemielita, R.A., 1994. The metamorphic belts of Ecuador, Overseas
996	Memoir Institute of Geological Sciences. British Geological Survey, Keyworth, Nottingham.
997	Lonsdale, P., 2005. Creation of the Cocos and Nazca plates by fission of the Farallon plate.
998	Tectonophysics 404, 237–264. https://doi.org/10.1016/j.tecto.2005.05.011
999	Luzieux, L.D.A., Heller, F., Spikings, R., Vallejo, C.F., Winkler, W., 2006. Origin and Cretaceous
000	tectonic history of the coastal Ecuadorian forearc between 1°N and 3°S: Paleomagnetic,

1001	radiometric and fossil evidence. Earth and Planetary Science Letters 249, 400-414.
1002	https://doi.org/10.1016/j.epsl.2006.07.008
1003	Mathieu, L., van Wyk de Vries, B., 2011. The impact of strike-slip, transtensional and transpressional
1004	fault zones on volcanoes. Part 1: Scaled experiments. Journal of Structural Geology 33, 907-
1005	917. https://doi.org/10.1016/j.jsg.2011.03.002
1006	Mathieu, L., van Wyk de Vries, B., Pilato, M., Troll, V.R., 2011. The interaction between volcanoes
1007	and strike-slip, transtensional and transpressional fault zones: Analogue models and natural
1008	examples. Journal of Structural Geology 33, 898-906.
1009	https://doi.org/10.1016/j.jsg.2011.03.003
1010	Meschede, M., Barckhausen, U., 2001. The relationship of the Cocos and Carnegie ridges: age
1011	constraints from paleogeographic reconstructions. Int J Earth Sci 90, 386-392.
1012	https://doi.org/10.1007/s005310000155
1013	Michaud, F., Witt, C., Royer, JY., 2009. Influence of the subduction of the Carnegie volcanic ridge
1014	on Ecuadorian geology: Reality and fiction, in: Ramos, V.A., Dickinson, W.R., Kay, S.M.
1015	(Eds.), Backbone of the Americas: Shallow Subduction, Plateau Uplift, and Ridge and
1016	Terrane Collision, Memoir - Geological Society of America. The Geological Society of
1017	America, pp. 217–228. https://doi.org/10.1130/2009.1204(10)
1018	Mothes, P.A., Hall, M.L., 2008. Rhyolitic calderas and centers clustered within the active andesitic
1019	belt of Ecuador's Eastern Cordillera, in: Volume 3: Collapse Calderas Workshop. Presented
1020	at the IOP Conference Series: Earth and Environmental Science, IOP Publishing, Querétaro,
1021	Mexico, p. 012007. https://doi.org/10.1088/1755-1307/3/1/012007
1022	Mothes, P.A., Hall, M.L., Janda, R.J., 1998. The enormous Chillos Valley Lahar: an ash-flow-
1023	generated debris flow from Cotopaxi Volcano, Ecuador. Bull Volcanol 59, 233-244.
1024	https://doi.org/10.1007/s004450050188
1025	Niespolo, E.M., Rutte, D., Deino, A.L., Renne, P.R., 2017. Intercalibration and age of the Alder
1026	Creek sanidine 40Ar/39Ar standard. Quaternary Geochronology 39, 205–213.
1027	https://doi.org/10.1016/j.quageo.2016.09.004
1028	Nocquet, JM., Villegas-Lanza, J.C., Chlieh, M., Mothes, P.A., Rolandone, F., Jarrin, P., Cisneros,
1029	D., Alvarado, A., Audin, L., Bondoux, F., Martin, X., Font, Y., Régnier, M., Vallée, M., Tran,
1030	T., Beauval, C., Mendoza, J.M.M., Martinez, W., Tavera, H., Yepes, H., 2014. Motion of
1031	continental slivers and creeping subduction in the northern Andes. Nature Geoscience 7, 287-
1032	291. https://doi.org/10.1038/ngeo2099
1033	O'Connor, J.M., Stoffers, P., Wijbrans, Jan.R., Worthington, T.J., 2007. Migration of widespread
1034	long-lived volcanism across the Galápagos Volcanic Province: Evidence for a broad hotspot
1035	melting anomaly? Earth and Planetary Science Letters 263, 339-354.
1036	https://doi.org/10.1016/j.epsl.2007.09.007

103/	O'Hara, D., Karlstrom, L., 2023. The arc-scale spatial distribution of volcano erosion implies coupled
1038	magmatism and regional climate in the Cascades arc, United States. Frontiers in Earth
1039	Science 11.
1040	Opdyke, N.D., Hall, M., Mejia, V., Huang, K., Foster, D.A., 2006. Time-averaged field at the equator
1041	Results from Ecuador. Geochemistry, Geophysics, Geosystems 7.
1042	https://doi.org/10.1029/2005GC001221
1043	Pallares, C., Quidelleur, X., Debreil, J.A., Antoine, C., Sarda, P., Tchilinguirian, P., Delpech, G.,
1044	Gillot, PY., 2019. Quaternary evolution of the El Tromen volcanic system, Argentina, based
1045	on new K-Ar and geochemical data: Insights for temporal evolution of magmatic processes
1046	between arc and back-arc settings. Journal of South American Earth Sciences 90, 338-354.
1047	https://doi.org/10.1016/j.jsames.2018.12.022
1048	Pallares, C., Quidelleur, X., Gillot, PY., Kluska, JM., Tchilinguirian, P., Sarda, P., 2016. The
1049	temporal evolution of back-arc magmas from the Auca Mahuida shield volcano (Payenia
1050	Volcanic Province, Argentina). Journal of Volcanology and Geothermal Research 323, 19-
1051	37. https://doi.org/10.1016/j.jvolgeores.2016.04.043
1052	Peccerillo, A., Taylor, S.R., 1976. Geochemistry of eocene calc-alkaline volcanic rocks from the
1053	Kastamonu area, Northern Turkey. Contr. Mineral. and Petrol. 58, 63-81.
1054	https://doi.org/10.1007/BF00384745
1055	Pedraza Garcia, P., Vargas, C.A., Monsalve J., H., 2007. Geometric model of the Nazca plate
1056	subduction in southwest Colombia. Earth Sciences Research Journal 11, 124-134.
1057	Pistolesi, M., Cioni, R., Rosi, M., Cashman, K.V., Rossotti, A., Aguilera, E., 2013. Evidence for
1058	lahar-triggering mechanisms in complex stratigraphic sequences: the post-twelfth century
1059	eruptive activity of Cotopaxi Volcano, Ecuador. Bull Volcanol 75, 1-18.
1060	https://doi.org/10.1007/s00445-013-0698-1
1061	Portner, D.E., Rodríguez, E.E., Beck, S., Zandt, G., Scire, A., Rocha, M.P., Bianchi, M.B., Ruiz, M.,
1062	França, G.S., Condori, C., Alvarado, P., 2020. Detailed Structure of the Subducted Nazca
1063	Slab into the Lower Mantle Derived From Continent-Scale Teleseismic P Wave Tomography
1064	Journal of Geophysical Research: Solid Earth 125, e2019JB017884.
1065	https://doi.org/10.1029/2019JB017884
1066	Pure, L.R., Leonard, G.S., Townsend, D.B., Wilson, C.J.N., Calvert, A.T., Cole, R.P., Conway, C.E.,
1067	Gamble, J.A., Smith, T. 'Bubs,' 2020. A high resolution 40Ar/39Ar lava chronology and
1068	edifice construction history for Tongariro volcano, New Zealand. Journal of Volcanology and
1069	Geothermal Research 403, 106993. https://doi.org/10.1016/j.jvolgeores.2020.106993
1070	Quidelleur, X., Gillot, PY., Soler, V., Lefèvre, JC., 2001. K/Ar dating extended into the last
1071	millennium: Application to the youngest effusive episode of the Teide Volcano (Spain).
1072	Geophysical Research Letters 28, 3067–3070. https://doi.org/10.1029/2000GL012821

1073	Raczek, I., Stoll, B., Hofmann, A.W., Peter Jochum, K., 2001. High-Precision Trace Element Data for
1074	the USGS Reference Materials BCR-1, BCR-2, BHVO-1, BHVO-2, AGV-1, AGV-2, DTS-1,
1075	DTS-2, GSP-1 and GSP-2 by ID-TIMS and MIC-SSMS. Geostandards Newsletter 25, 77-86.
1076	https://doi.org/10.1111/j.1751-908X.2001.tb00789.x
1077	Robin, C., Samaniego, P., Le Pennec, JL., Fornari, M., Mothes, P., van der Plicht, J., 2010. New
1078	radiometric and petrological constraints on the evolution of the Pichincha volcanic complex
1079	(Ecuador). Bull Volcanol 72, 1109-1129. https://doi.org/10.1007/s00445-010-0389-0
1080	Robles, A., 2013. Estudio de depósitos volcánicos del Cuaternario en la zona sur del Distrito
1081	Metropolitano de Quito (Engineer memoir). Escuela Politécnica Nacional, Quito, Ecuador.
1082	Salgado, J.A., Mothes, P.A., Córdova, M.D., 2021. New observations on the recent eruptive activity
1083	of Sumaco Volcano (Ecuador), based on geochronology, stratigraphy and petrography.
1084	Journal of South American Earth Sciences 112, 103568.
1085	https://doi.org/10.1016/j.jsames.2021.103568
1086	Samaniego, P., Martin, H., Monzier, M., Robin, C., Fornari, M., Eissen, JP., Cotten, J., 2005.
1087	Temporal Evolution of Magmatism in the Northern Volcanic Zone of the Andes: The
1088	Geology and Petrology of Cayambe Volcanic Complex (Ecuador). Journal of Petrology 46,
1089	2225–2252. https://doi.org/10.1093/petrology/egi053
1090	Samaniego, P., Ordóñez, J., Bablon, M., Hall, M.L., Quidelleur, X., Lahitte, P., Santamaria, S.,
1091	Liorzou, C., 2022. The eruptive chronology of the Carihuairazo volcano (Ecuador): Recurrent
1092	sector collapses of a Middle Pleistocene stratovolcano of the northern andes. Journal of South
1093	American Earth Sciences 116, 103865. https://doi.org/10.1016/j.jsames.2022.103865
1094	Santamaría, S., Quidelleur, X., Hidalgo, S., Samaniego, P., Le Pennec, JL., Liorzou, C., Lahitte, P.,
1095	Córdova, M., Espín, P., 2022. Geochronological evolution of the potentially active Iliniza
1096	Volcano (Ecuador) based on new K-Ar ages. Journal of Volcanology and Geothermal
1097	Research 424, 107489. https://doi.org/10.1016/j.jvolgeores.2022.107489
1098	Schaen, A.J., Jicha, B.R., Hodges, K.V., Vermeesch, P., Stelten, M.E., Mercer, C.M., Phillips, D.,
1099	Rivera, T.A., Jourdan, F., Matchan, E.L., Hemming, S.R., Morgan, L.E., Kelley, S.P.,
1100	Cassata, W.S., Heizler, M.T., Vasconcelos, P.M., Benowitz, J.A., Koppers, A.A.P., Mark,
1101	D.F., Niespolo, E.M., Sprain, C.J., Hames, W.E., Kuiper, K.F., Turrin, B.D., Renne, P.R.,
1102	Ross, J., Nomade, S., Guillou, H., Webb, L.E., Cohen, B.A., Calvert, A.T., Joyce, N.,
1103	Ganerød, M., Wijbrans, J., Ishizuka, O., He, H., Ramirez, A., Pfänder, J.A., Lopez-Martínez,
1104	M., Qiu, H., Singer, B.S., 2020. Interpreting and reporting 40Ar/39Ar geochronologic data.
1105	GSA Bulletin 133, 461–487. https://doi.org/10.1130/B35560.1
1106	Schiano, P., Monzier, M., Eissen, JP., Martin, H., Koga, K.T., 2010. Simple mixing as the major
1107	control of the evolution of volcanic suites in the Ecuadorian Andes. Contrib Mineral Petrol
1108	160, 297–312. https://doi.org/10.1007/s00410-009-0478-2

1109	Schwarz, W.H., Trieloff, M., 2007. Intercalibration of 40Ar–39Ar age standards NL-25, HB3gr
1110	hornblende, GA1550, SB-3, HD-B1 biotite and BMus/2 muscovite. Chemical Geology 242,
1111	218-231. https://doi.org/10.1016/j.chemgeo.2007.03.016
1112	Sierra, D., Vasconez, F., Andrade, S.D., Almeida, M., Mothes, P., 2019. Historical Distal Lahar
1113	Deposits on the Remote Eastern-Drainage of Cotopaxi Volcano, Ecuador. Journal of South
1114	American Earth Sciences 95, 102251. https://doi.org/10.1016/j.jsames.2019.102251
1115	Singer, B.S., Jicha, B.R., Harper, M.A., Naranjo, J.A., Lara, L.E., Moreno-Roa, H., 2008. Eruptive
1116	history, geochronology, and magmatic evolution of the Puyehue-Cordón Caulle volcanic
1117	complex, Chile. GSA Bulletin 120, 599-618. https://doi.org/10.1130/B26276.1
1118	Soulas, JP., Eguez, A., Yepes, Hugo, Perez, H., 1991. Tectónica activa y riesgo sísmico en los
1119	Andes Ecuatorianos y el extremo sur de Colombia. Bol. Geol. Ecuat. 2, 3–11.
1120	Spikings, R., Cochrane, R., Villagomez, D., Van der Lelij, R., Vallejo, C., Winkler, W., Beate, B.,
1121	2015. The geological history of northwestern South America: from Pangaea to the early
1122	collision of the Caribbean Large Igneous Province (290–75Ma). Gondwana Research 27, 95–
1123	139. https://doi.org/10.1016/j.gr.2014.06.004
1124	Spikings, R., Crowhurst, P.V., Winkler, W., Villagomez, D., 2010. Syn- and post-accretionary
1125	cooling history of the Ecuadorian Andes constrained by their in-situ and detrital
1126	thermochronometric record. Journal of South American Earth Sciences 30, 121-133.
1127	https://doi.org/10.1016/j.jsames.2010.04.002
1128	Starr, J.P., 1984. Geology and petrology of Rumiñahui volcano, Ecuador (Master's thesis).
1129	Departament of Geology of the University the Oregon, Oregon, USA.
1130	Steiger, R.H., Jäger, E., 1977. Subcommission on geochronology: Convention on the use of decay
1131	constants in geo- and cosmochronology. Earth and Planetary Science Letters 36, 359-362.
1132	https://doi.org/10.1016/0012-821X(77)90060-7
1133	Sun, SS., McDonough, W.F., 1989. Chemical and isotopic systematics of oceanic basalts:
1134	implications for mantle composition and processes. Geol. Soc. Lond. Spec. Publ. 42, 313-
1135	345. https://doi.org/10.1144/GSL.SP.1989.042.01.19
1136	Tsunematsu, K., Bonadonna, C., 2015. Grain-size features of two large eruptions from Cotopaxi
1137	volcano (Ecuador) and implications for the calculation of the total grain-size distribution. Bull
1138	Volcanol 77, 1–12. https://doi.org/10.1007/s00445-015-0949-4
1139	Vallejo, C., Almagor, S., Romero, C., Herrera, J.L., Escobar, V., Spikings, R., Winkler, W.,
1140	Vermeesch, P., 2020. Sedimentology, Provenance and Radiometric Dating of the Silante
1141	Formation: Implications for the Cenozoic Evolution of the Western Andes of Ecuador.
1142	Minerals 10, 929. https://doi.org/10.3390/min10100929
1143	Vallejo, C., Romero, C., Horton, B.K., Spikings, R.A., Gaibor, J., Winkler, W., Esteban, J.J.,
1144	Thomsen, T.B., Mariño, E., 2021. Jurassic to Early Paleogene sedimentation in the Amazon
1145	region of Ecuador: Implications for the paleogeographic evolution of northwestern South

1146	America. Global and Planetary Change 204, 103555.
1147	https://doi.org/10.1016/j.gloplacha.2021.103555
1148	Vallejo, C., Spikings, R., Horton, B.K., Luzieux, L., Romero, C., Winkler, W., Thomsen, T.B., 2019.
1149	Chapter 8 - Late cretaceous to miocene stratigraphy and provenance of the coastal forearc and
1150	Western Cordillera of Ecuador: Evidence for accretion of a single oceanic plateau fragment,
1151	in: Horton, B.K., Folguera, A. (Eds.), Andean Tectonics. Elsevier, pp. 209-236.
1152	https://doi.org/10.1016/B978-0-12-816009-1.00010-1
1153	Vezzoli, L., Apuani, T., Corazzato, C., Uttini, A., 2017. Geological and geotechnical characterization
1154	of the debris avalanche and pyroclastic deposits of Cotopaxi Volcano (Ecuador). A contribute
1155	to instability-related hazard studies. Journal of Volcanology and Geothermal Research 332,
1156	51–70. https://doi.org/10.1016/j.jvolgeores.2017.01.004
1157	Winkler, W., Villagómez, D., Spikings, R., Abegglen, P., Tobler, St., Egüez, A., 2005. The Chota
1158	basin and its significance for the inception and tectonic setting of the inter-Andean depression
1159	in Ecuador. Journal of South American Earth Sciences, Cenozoic Andean Basin Evolution 19,
1160	5–19. https://doi.org/10.1016/j.jsames.2004.06.006
1161	Witt, C., Bourgois, J., 2010. Forearc basin formation in the tectonic wake of a collision-driven,
1162	coastwise migrating crustal block: The example of the North Andean block and the
1163	extensional Gulf of Guayaquil-Tumbes Basin (Ecuador-Peru border area). GSA Bulletin 122,
1164	89–108. https://doi.org/10.1130/B26386.1
1165	Witt, C., Bourgois, J., Michaud, F., Ordoñez, M., Jiménez, N., Sosson, M., 2006. Development of the
1166	Gulf of Guayaquil (Ecuador) during the Quaternary as an effect of the North Andean block
1167	tectonic escape. Tectonics 25. https://doi.org/10.1029/2004TC001723
1168	Yamamoto, T., Kudo, T., Isizuka, O., 2018. Temporal variations in volumetric magma eruption rates
1169	of Quaternary volcanoes in Japan. Earth Planets Space 70, 1-12.
1170	https://doi.org/10.1186/s40623-018-0849-x
1171	Yepes, H., Audin, L., Alvarado, A., Beauval, C., Aguilar, J., Font, Y., Cotton, F., 2016. A new view
1172	for the geodynamics of Ecuador: Implication in seismogenic source definition and seismic
1173	hazard assessment. Tectonics 35, 1249-1279. https://doi.org/10.1002/2015TC003941
1174	Zernack, A.V., Procter, J.N., Cronin, S.J., 2009. Sedimentary signatures of cyclic growth and
1175	destruction of stratovolcanoes: A case study from Mt. Taranaki, New Zealand. Sedimentary
1176	Geology, Source to sink 220, 288-305. https://doi.org/10.1016/j.sedgeo.2009.04.024
1177	
1177 1178	

1179 Figure captions



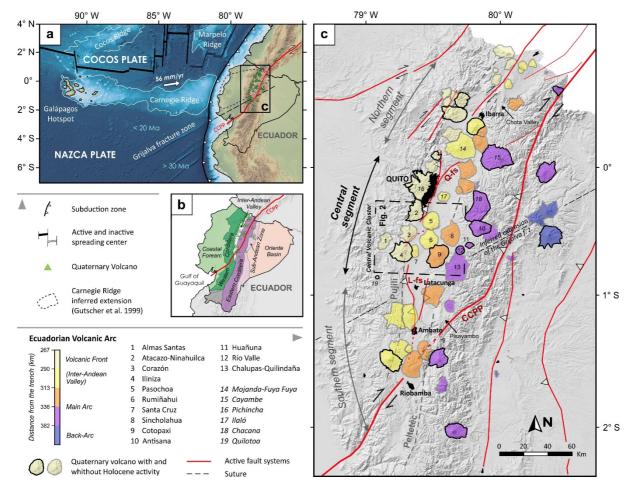


Figure 1. a) Regional geodynamic setting of the Ecuadorian margin. The white arrow indicates the direction of motion of the Nazca plate relative to South America (DeMets et al., 2010). Topography and bathymetry from the GEBCO 2020 program. b) Major geomorphologic provinces of Ecuador (modified from Litherland and Aspden, 1992). c) Schematic map of the Ecuadorian volcanic arc (modified from Bernard and Andrade, 2011). Volcanoes are colored according to their distance from the trench, which includes the N-S alignments of the Volcanic Front (Western Cordillera), Inter-Andean Valley, Main Arc (Eastern Cordillera), and Back-Arc. Variability in the number of volcanoes along-arc is represented by the northern, central, and southern across-arc segments. Active fault systems are represented by red lines according to Alvarado et al. (2016). CCPP: Chingual-Cosanga-Pallatanga-Puná Fault System; Q-fs: Quito Fault System; L-fs: Latacunga Fault System. Suture zones are shown by grey segmented lines. Major cities are shown in black.

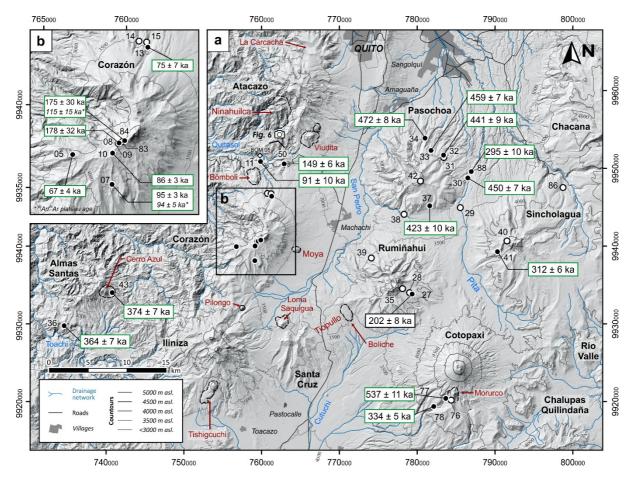


Figure 2. a) Hill-shaded digital surface model (from the Sigtierras program) of the central volcanic cluster of the Ecuadorian Arc showing the sampling locations and geochronological results. Numbers correspond to the last two digits of the sample's names (19EQxx or 20EQxx, depending on the year of recollection). K-Ar dated samples are shown as solid black dots. Volcanoes labelled in black. Satellite lava domes and cones are denoted by dashed lines and are labeled with red letters. Rivers and valleys names are labeled with blue letters. Coordinates are in Universal Transverse Mercator (UTM) zone 17. **b)** Extended view of the Corazón summit area. ⁴⁰Ar/³⁹Ar plateau ages are shown in italic letters.

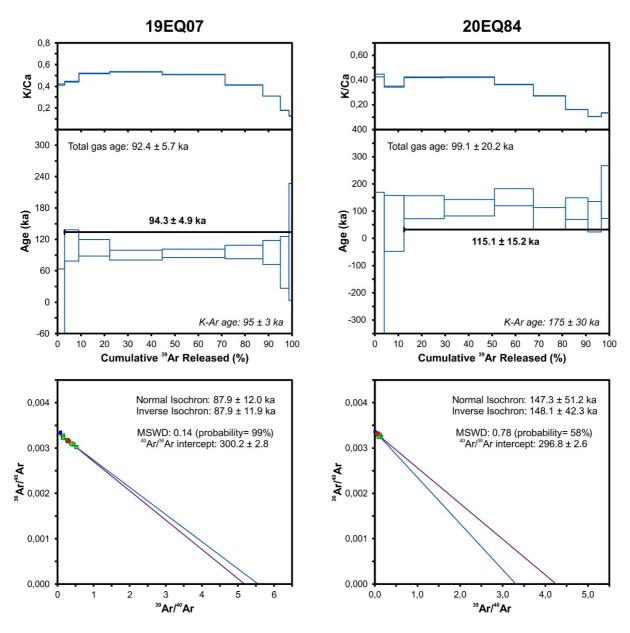


Figure 3. Results of ⁴⁰Ar/³⁹Ar analyses for samples 19EQ07 (left) and 20EQ84 (right). K/Ca ratio and apparent age spectra (in ka) are shown below as a function of the cumulative ³⁹Ar content (in %), inverse isochrons are shown below. Details are given in Appendix B.

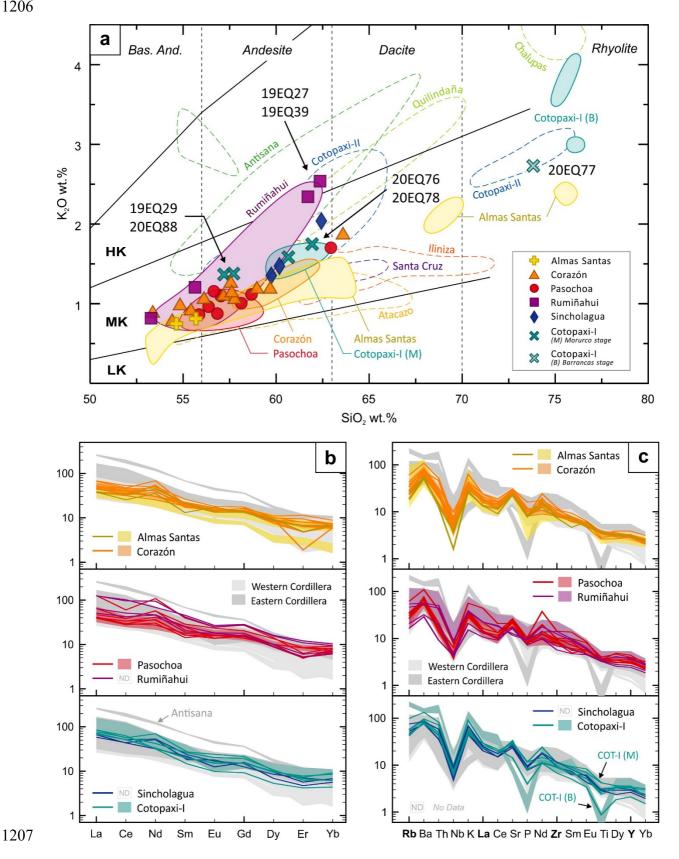


Figure 4. a) K₂O vs. SiO₂ diagram (Peccerillo and Taylor, 1976) for eruptive products of the central volcanic cluster. HK: high-K, MK: medium-K, and LK: low-K calc-alkaline series. Data from this study represented as point symbols. Shaded areas represent the compositional fields of volcanoes sampled in

this study while dashed areas are for other volcanoes, both areas with data taken from the Georoc database and other studies (Starr, 1984; Chemin, 2004; Garrison et al., 2006; Bellot-Gurlet et al., 2008; Schiano et al., 2010; Ancellin et al., 2017; Hall et al., 2017b; Bablon et al., 2020b; Chiaradia et al., 2020; Córdova et al., 2020; Santamaría et al., 2022). b) Rare Earth Elements normalized to chondrites, and c) Incompatible trace elements normalized to the primitive mantle diagrams (Sun and McDonough, 1989) for the same arrangements. The sampled volcanoes were organized according to their location in the Western Cordillera (yellow and orange lines), the Inter-Andean Valley (red and purple lines), and the Eastern Cordillera (blue and turquoise lines). The shaded areas represent the compositional fields from bibliographic data; volcanoes with insufficient data are denoted as ND fields.



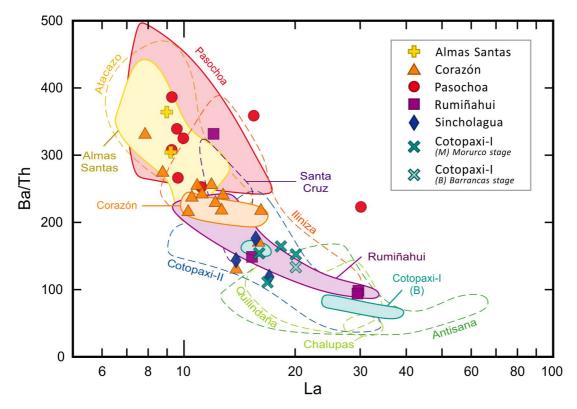


Figure 5. Ba/Th vs La diagram for eruptive products of the central volcanic cluster. Same data as Fig. 4a. Data from this study represented as point symbols. Shaded areas represent the compositional fields of volcanoes sampled in this study while dashed areas are for other volcanoes, both areas with data taken from the Georoc database and other studies (Starr, 1984; Chemin, 2004; Garrison et al., 2006; Bellot-Gurlet et al., 2008; Schiano et al., 2010; Ancellin et al., 2017; Hall et al., 2017b; Bablon et al., 2020b; Chiaradia et al., 2020; Córdova et al., 2020; Santamaría et al., 2022)

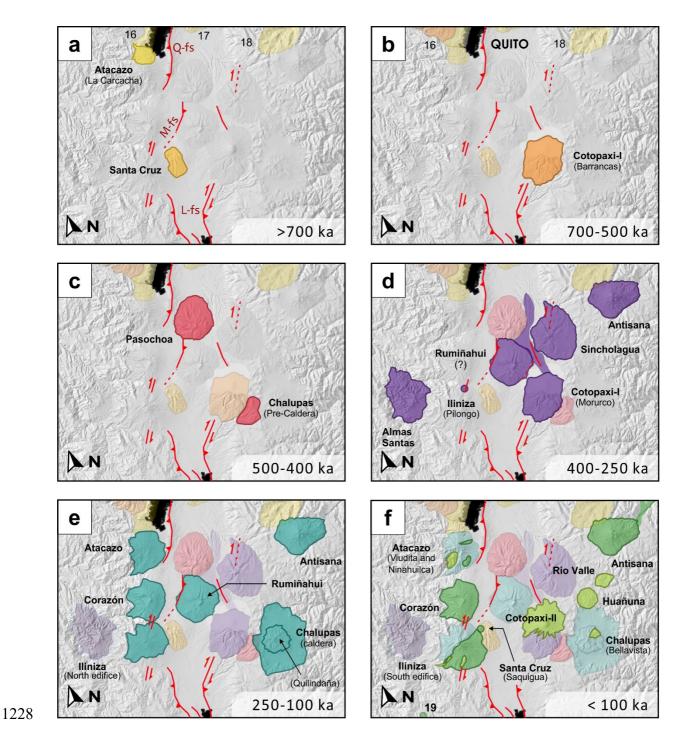


Figure 6. Synthesis cartoons of the eruptive history of the Ecuadorian central arc segment. **a)** Early stage of the Quaternary volcanic arc. Formation of the volcanoes Carcacha (1.3 Ma) and Santa Cruz (700 ka), as well as other contemporaneous edifices outside the study area: El Cinto (16), Ilaló (17), Chacana (18). **b)** Early construction of the volcanic cluster. Cotopaxi-I (Barrancas stage) at 550 ka. **c)** Pasochoa; Chalupas (pre-caldera deposits). **d)** Antisana-I; Almas Santas; Cotopaxi-I (Morurco stage); Pilongo lava dome of Iliniza; early stage of Rumiñahui; and Sincholagua. The distal flows of the Morurco cone are represented as a purple field north of Cotopaxi-I. **e)** Antisana; Atacazo; Chalupas caldera-forming eruption (216 ± 5 ka; Bablon et al., 2020b), and construction of the Quilindaña post-

caldera edifice; Corazón; North Iliniza edifice; late stage of Rumiñahui. f) Modern stage of the volcanic cluster (dark green) and its Holocene activity (light green). Antisana II and III; Atacazo satellite lava domes, and Ninahuilca lava dome complex; Corazón; Cotopaxi-II edifice; Bellavista lava dome; Huañuna lava dome; South Iliniza edifice, and its satellite lavas; Rio Valle lava dome; and Quilotoa caldera (19). Active fault systems are shown as red lines for all charts, according to Alvarado et al. (2016) and this study. Note that the maps are rotated slightly counterclockwise to match with the E-W orientation of the volcanic cluster. See text for full references.

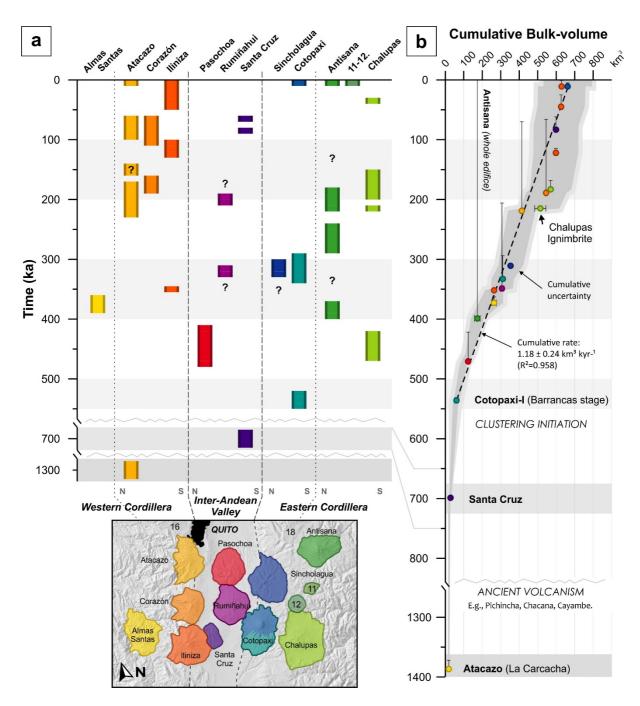


Figure 7. Temporal evolution of volcanism in the central segment of the Ecuadorian Arc. a) Schematic representation of the individual cone-building stages through time. See text for details. b) Cumulative bulk volume (km³) for the central volcanic cluster over time. Uncertainty bars indicate the extent of the considered construction periods in ka according to Table 2. The bulk volumes of Antisana, Rumiñahui, Corazón and Atacazo volcanoes do not distinguish the different cone-building stages due to the lack of detailed stratigraphic data. The dashed line symbolizes the cumulative volume rate over the last ∼550 ka, while the shaded area represents the cumulative volumetric uncertainty range. Volcano numbers as in Figure 1.

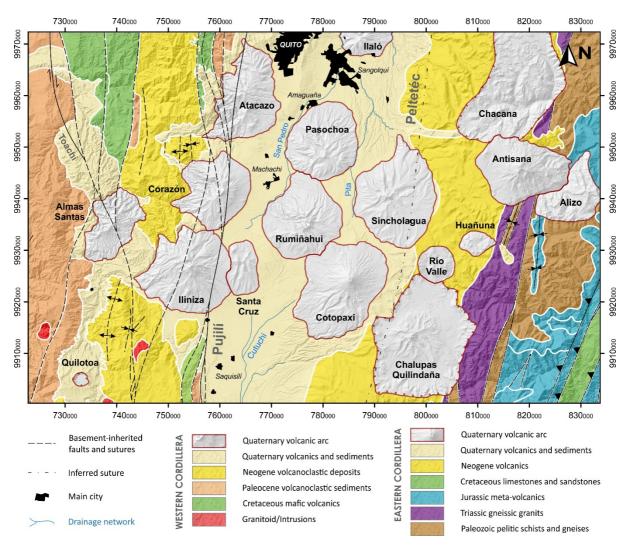


Figure 8. Geologic map of the central segment basement (modified from Litherland et al., 1994; Hughes and Bermúdez, 1997; Egüez et al., 2017; Vallejo et al., 2020). Dashed lines show tectonic structures inherited from the basement. The Pujilí suture is drawn as a continuous line, and the inferred location of the Peltetec suture as a dotted line.

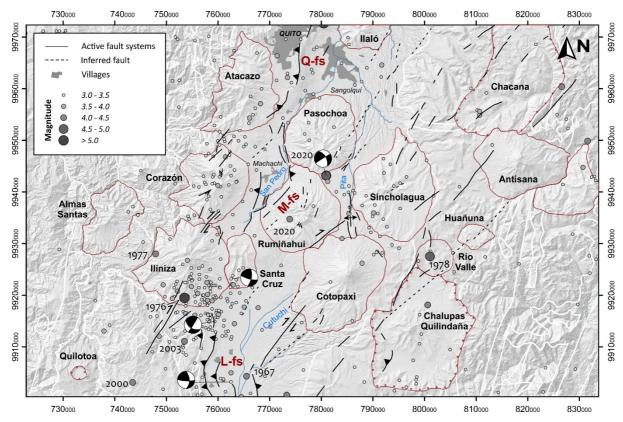


Figure 9. Schematic map of the Quaternary fault systems of the central segment focused in the Inter-Andean Valley (Egüez and Yepes, 1994; Alvarado, 2012; Alvarado et al., 2014; Fiorini and Tibaldi, 2012; and this study). Q-fs: Quito fault-system; L-fs: Latacunga fault-system; M-fs: Machachi fault-system. Locations of the historical earthquakes according to the "Catalogo Homogenizado 1587 – 2011" of the IG-EPN, with hypocenter depths less than 40 km. The location of the AD 2020 earthquake according to Hernández et al. (2020). Moment tensor solutions from Basualto and Troncoso (2003) and Hernández et al. (2020).

1268 Tables

Table 1. K-Ar ages obtained in this study for central segment volcanoes. Column headings indicate sample name, outcrop nature and relative location, sample coordinates projected using the Universal Transverse Mercator (UTM) coordinate system (Zone 17), potassium (K) content in percent, radiogenic argon (40 Ar*) content in percent and in 10^{11} atoms per gram, age obtained for each measurement, and weighted mean age in ka given with a 1- σ uncertainty. All measurements were performed on groundmass, except for one sample measured on plagioclase phenocrysts (P) and one sample measured on volcanic glass (G).

Sample	Location and Unit	UTM Easting	UTM Northing	K (%)	⁴⁰ Ar* (%)	⁴⁰ Ar* (10 ¹¹ at/g)	Age±1 σ(ka)	Mean age (ka)
Almas Santas volcano								
19EQ43	Lava flow, Cerro Azul	740786	9934033	0.992	8.4%	3.8562	372 ± 7	374 ± 7
					8.1%	3.8998	377 ± 7	
19EQ36	Lava flow, Tangan	734605	9929768	0.756	8.2%	2.8759	364 ± 7	364 ± 7
					7.4%	2.8822	365 ± 7	
Corazón v	volcano							
19EQ08	Lava flow, pyramidal peak	759536	9940634	1.579	0.6%	2.9028	176 ± 28	178 ± 32
					0.5%	2.9836	181 ± 38	
20EQ84	Lava flow, pyramidal peak	759883	9940775	0.972	0.6%	1.7824	176 ± 30	175 ± 30
					0.6%	1.7798	175 ± 29	
19EQ07	Lava flow, S flank	759112	9938136	1.334	3.9%	1.3350	96 ± 3	95 ± 3
					3.6%	1.2996	93 ± 3	
19EQ11	Lava flow, Cerro Bómboli	759847	9950892	1.323	0.9%	1.2223	88 ± 10	91 ± 10
					1.0%	1.3013	94 ± 10	
19EQ10	Lava flow, S flank	759148	9940026	1.057	2.8%	0.9700	88 ± 3	86 ± 3
					2.7%	0.9196	83 ± 3	
19EQ13	Lava flow, N flank	761280	9946424	1.279	1.1%	1.0225	77 ± 7	75 ± 7
					1.1%	0.9799	73 ± 6	
19EQ05	Lava flow, SW flank	756746	9939943	0.966	2.0%	0.7031	70 ± 4	67 ± 4
					1.9%	0.6539	65 ± 4	
Atacazo v	olcano							
20EQ50	Dacite block, S avalanche	762881	9950592	1.279	2.5%	1.9833	148 ± 6	149 ± 6
					2.8%	2.0019	150 ± 6	

Sample	Location and Unit	UTM Easting	UTM Northing	K (%)	⁴⁰ Ar* (%)	40Ar* (10 ¹¹ at/g)	Age±1 σ (ka)	Mean age (ka)		
Pasochoa	Pasochoa volcano									
19EQ34	Lava flow, N flank	780987	9953901	0.856	12.0%	4.1969	469 ± 8	472 ± 8		
					12.4%	4.2349	474 ± 8			
19EQ33	Lava flow, N flank	781758	9952313	1.807	26.5%	8.6492	458 ± 7	459 ± 7		
					28.9%	8.6627	459 ± 7			
19EQ30	Lava flow, E flank	786494	9948763	1.080	11.5%	5.1295	455 ± 8	450 ± 7		
					13.3%	5.0254	446 ± 7			
19EQ32	Lava flow, NW flank	783362	9951701	1.093	6.9%	5.0002	438 ± 9	441 ± 9		
					7.1%	5.0665	444 ± 9			
19EQ37	Lava flow, S flank	781599	9945191	1.086	5.2%	4.7482	419 ± 10	423 ± 10		
					5.1%	4.8376	427 ± 10			
Rumiñahu 19EQ27 ^p Sincholag	ni volcano Lava flow, E flank ua volcano	779336	9933840	0.523	47.7% 43.4%	1.0812 1.1254	198 ± 8 206 ± 8	202 ± 8		
19EQ41	Lava flow, summit area	790298	9939301	1.739	9.0%	5.6975	314 ± 6	312 ± 6		
	,				9.2%	5.6261	310 ± 6			
Cotopaxi	volcano									
20EQ77 ^G	Obsidian flow, Morurco peak base	783660	9920417	2.430	6.2%	13.5144	532 ± 11	537 ± 11		
					6.4%	13.7703	542 ± 11			
20EQ78	Lava flow, Morurco peak	782119	9919377	1.743	13.0%	6.1003	335 ± 5	334 ± 5		
					12.7%	6.0550	333 ± 5			
20EQ88	Lava flow, Tanipamba (Pita valley)	786939	9949596	1.746	3.0%	5.3977	296 ± 11	295 ± 10		
					3.9%	5.3573	294 ± 9			

Table 2. Construction and erosion volumes calculated from numerical reconstructions. Results are given with a 1- σ uncertainty (see text for details).

Volcano	Construction Volume (km³)	Uncertainty percentage	Present-day Volume (km³)	Erosion Volume (km³)	Erosion percentage	Reference
Almas Santas	90 ± 14	15%	25 ± 10	67 ± 3	74%	This study
Atacazo	61 ± 7	12%	25 ± 6	36 ± 1	60%	This study
Carcacha	8 ± 1	12%	5 ± 1	3 ± 0	41%	This study
Corazón	31 ± 7	21%	9 ± 7	22 ± 0	71%	This study
Pasochoa	63 ± 6	10%	44 ± 5	19 ± 1	30%	This study
Rumiñahui	43 ± 10	24%	22 ± 10	21 ± 1	49%	This study
Santa Cruz	21 ± 3	15%	~16	~5	24%	This study
Sincholagua	42 ± 7	16%	11 ± 5	31 ± 2	74%	This study
Cotopaxi II	32 ± 3	9%	29 ± 3			This study
Quilindaña	25 ± 3	18%	9 ± 1	16 ± 1	63%	This study
North Iliniza	28 ± 9	32%	~22	6 ± 2	21%	Santamaría et al. (2022)
South Iliniza	18 ± 6	33%	~12	6 ± 2	33%	Santamaría et al. (2022)
Iliniza (whole)	46 ± 15	32%	34 ± 14	12 ± 4	26%	Santamaría et al. (2022)
Cotopaxi I – Barrancas stage	~32					Hall and Mothes (2008)
Cotopaxi I – Morurco stage	~4					Hall and Mothes (2008)
Cotopaxi II	~51					Hall and Mothes (2008)
Antisana (whole)	~50					Hall et al. (2017b)
Chalupas (bulk)	230 ± 30	8%				Bablon et al. (2020b)
Chalupas (DRE)	~100					Hall and Mothes (2008) Crosweller et al. (2012)

Table 3. Generalized chronostratigraphy of the central volcanic cluster of the Ecuadorian arc showing the main cone-building stages of its volcanoes

Volcano	NW-SE Aligment	Location	Cone-building stage	Magma Composition	Age (ka)	References	
Ancient volcanism	All	North of lat. 0°20'S	E.g., Pichincha (El Cinto), Chacana (old lavas), Cayambe (Viejo Cayambe)		>1 Ma	Samaniego et al., (2005); Opdyke et al., (2006); Robin et al., (2010); Bablon et al., (2020a)	
Almas Santas	Volcanic	lat. 0°35'S	Early stage (andesite lavas)	53-57 wt.% SiO ₂ medium-K series 57-63 and 67-75 wt.%	~375 to ~365	Chemin, (2004); This study	
Almas Santas	Front	long. 78°51'W	Late stage and Cerro Azul satelite lavas	SiO ₂ medium-K series	< 365 ka	Chemin, (2004); This study	
		lat. 0°19'S long. 78°36'W	La Carcacha edifice	60-61 wt.% SiO ₂ medium-K series 57-63 and 66-67 wt.%	~1.3 Ma	Hidalgo, (2006)	
Atacazo- Ninahuilca	Volcanic Front	lat. 0°21'S long. 78°37'W	Atacazo edifice and satellite lava domes	SiO ₂ medium-K series	~200 to ~71 ka	Hidalgo, (2006); This study	
		lat. 0°23'S long. 78°39'W	Ninahuilca dome complex	61-66 wt.% SiO ₂ medium-K series	<8 ka	Hidalgo, (2006)	
Corazón	Volcanic Front	lat. 0°32'S long. 78°40'W	Main Edifice	53-64 wt.% SiO ₂ medium-K series	~115 to ~70 ka	Chiaradia et al., (2009); This study	
		lat. 0°37'S long. 78°41'W lat. 0°39'S	Pilonga lava dome	68-69 wt.% SiO ₂ medium-K series 62-65 wt.% SiO ₂	$353 \pm 6 \text{ ka}$	Hidalgo et al., (2007); Santamaría et al., (2022) Hidalgo et al., (2007);	
Iliniza	Volcanic Front	long. 78°43'W	North Iliniza edifice South Iliniza edifice	medium-K series 59-72 and 59-63 wt.%	~125 to ~115 ka	Santamaría et al., (2022)	
		lat. 0°40'S long. 78°43'W	and late satellite lavas	SiO ₂ medium-K series	~45 to ~6 ka	Hidalgo et al., (2007); Santamaría et al., (2022)	
Pasochoa	Inter- Andean Valley	lat. 0°28'S long. 78°29'W	Main Edifice	55-61 wt.% SiO ₂ medium-K series	~470 to ~425 ka	Schiano et al., (2010); This study	
Rumiñahui	Inter- Andean	lat. 0°35'S	Early stage	53-58 wt.% SiO ₂ medium-K series	>300 ka	Starr, (1984); This study	
	Valley	long. 78°30'W	Late stage	61-63 wt.% SiO ₂ high-K series	~210 ka	Starr, (1984); This study	
Santa Cruz	Inter- Andean	lat. 0°39'S long. 78°38'W	Main Edifice	56-66 wt.% SiO ₂ medium-K series 58-64 wt.% SiO ₂	~700 ka	Santamaría et al., (2022)	
	Valley	Valley 1	lat. 0°32'S	Loma Saquigua cone	medium-K series 59-61 wt.% SiO ₂	~80 to ~60 ka	Santamaría et al., (2022)
Sincholagua	Main arc	long. 78°22'W	Main Edifice	medium-K series	~310 ka	This study	
		lat. 0°43'S	Barrancas stage	74-77 wt.% SiO ₂ medium- to high-K series	~540 ka	Hall and Mothes, (2008); Garrison et al., (2011); This study	
Cotopaxi	Main arc	long. 78°27'W	Morurco stage	57-63 wt.% SiO ₂ medium-K series	~335 to ~295 ka	Hall and Mothes, (2008); Garrison et al., (2011); This study	
		lat. 0°41'S long. 78°26'W	Cotopaxi II	56-66 and 70-76 wt.% SiO ₂ medium- to high-K series	<13 ka	Hall and Mothes, (2008); Garrison et al., (2011)	
Antigono	Main ana	lat. 0°29'S	Main Edifice	54-68 wt.% SiO ₂ medium- to high-K series	~400 to <0.8 ka	Hall et al., (2017b)	
Antisana	Main arc	long. 78°08'W	Cuyuja lava flow	55-58 wt.% SiO ₂ high-K andesite series	$210 \pm 30 \text{ ka}$	Hall et al., (2017b)	
Huañuna	Main arc	lat. 0°37'S long. 78°14'W	Lava dome	Rhyolitic lavas high-K series	\sim 12 and \sim 10 ka	Mothes and Hall, (2008); Hall et al., (2017b)	
Chaupiloma (Rio Valle)	Main arc	lat. 0°40'S long. 78°16'W	Lava dome	Rhyolitic lavas high-K series	~15 to 6 ka	Mothes and Hall, (2008); Hall et al., (2017b)	
Chalupas- Quilindaña	Main arc	lat. 0°48'S long. 78°23'W	Pre-caldera lavas	55-71 wt.% SiO ₂ high-K series	~460 to ~420 ka	Hammersley, (2003); Córdova et al., (2020)	

	lat. 0°47'S long. 78°20'W	Caldera-forming ignimbrite eruption	73-76 wt.% SiO ₂ high-K series	$216 \pm 5 \text{ ka}$	Hammersley, (2003); Bablón et al., (2020b); Córdova et al., (2020)
	lat. 0°47'S long. 78°20'W	Quilindaña	57-70 wt.% SiO ₂ high-K series	~185 to ~45 ka	Hammersley, (2003); Córdova et al., (2020)
1283					