

Interbedded history of Holocene tufa and alkaline peat formations in the Somme valley (France)

Léa Beaumont, Chloé Garcia, Pierre Antoine, Boris Brasseur, Julie

Dabkowski, Nicole Limondin-Lozouet

▶ To cite this version:

Léa Beaumont, Chloé Garcia, Pierre Antoine, Boris Brasseur, Julie Dabkowski, et al.. Interbedded history of Holocene tufa and alkaline peat formations in the Somme valley (France). INQUA, Jul 2023, Roma, Italy. hal-04176817

HAL Id: hal-04176817 https://hal.science/hal-04176817

Submitted on 11 Oct 2023

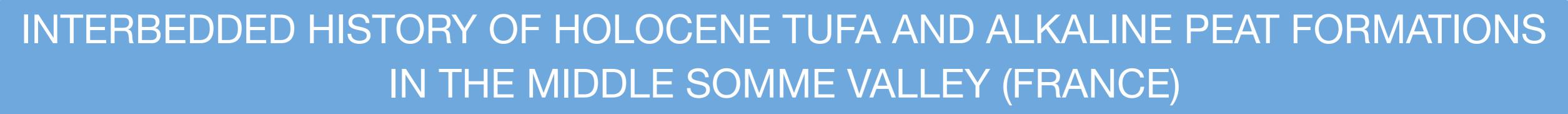
HAL is a multi-disciplinary open access archive for the deposit and dissemination of scientific research documents, whether they are published or not. The documents may come from teaching and research institutions in France or abroad, or from public or private research centers. L'archive ouverte pluridisciplinaire **HAL**, est destinée au dépôt et à la diffusion de documents scientifiques de niveau recherche, publiés ou non, émanant des établissements d'enseignement et de recherche français ou étrangers, des laboratoires publics ou privés.











Léa Beaumont¹, Chloé Garcia², Pierre Antoine¹, Boris Brasseur², Julie Dabkowski¹, Nicole Limondin-Lozouet¹

¹CNRS, Laboratoire de Géographie Physique : environnements quaternaires et actuels - UMR 8591 (CNRS-Paris 1-UPEC), 94320 Thiais, France ²CNRS, EDYSAN (Ecologie et Dynamique des Systèmes Anthropisés) - UMR 7058 (CNRS-Université de Picardie Jules Verne), 80037 Amiens, France

During the Holocene, concomitant formations of calcareous tufa and peat are recorded in the calcareous basins of north-western Europe (Belgium, the Netherlands, Germany, Poland). Since the 19th century, geologists have recorded tufa-peat formations in the middle Somme valley (France). Remains of Bronze Age swords in the upper part of the tufa suggest a minimum age for the deposit. However, the nature of these tufas (fluvial or spring) and their relationship to the alkaline peat was still poorly documented. Their exact geographical distribution in the valley was also unclear.

What is the distribution of Holocene calcareous tufas in the middle Somme valley?


What does the interbedding of tufa and peat suggest about the evolution of the valley during the Holocene?

Methods

1) Location and geometry of the tufas:

Stratigraphic survey (67 auger coring from 1 to 2 m depth) in a 2.5 km² area near Bourdon, compared with a GIS study (geological maps and DTM) of the entire middle valley floor.

2) Chronostratigraphy of two tufa-peat alternations:



- Topographic colluvium, Quaternary Slope colluvium, Quaternary Tufas, Holocene
- This study's tufas, Holocene
 - Recent fluvial alluvium, Holocene
- Ancient fluvial alluvium, Pleistocene
- Loessic silts, sandy silts, Pleistocene
- Residual flint formations, Cenozoic
- White chalk with local phosphate and rare flint, Santonian Campanian
- White chalk with local flint phosphate, Santonian
- White chalk poor in flint, Coniacian Santonian
- White chalk with numerous flints, Turonian Coniacian
- Chalky marl, marl, Lower to Middle Turonian
- Somme river

- \succ Bourdon : cross-section based on 4 boreholes and a stratigraphic section;
- \succ Tirancourt : cross-section based on 7 boreholes.

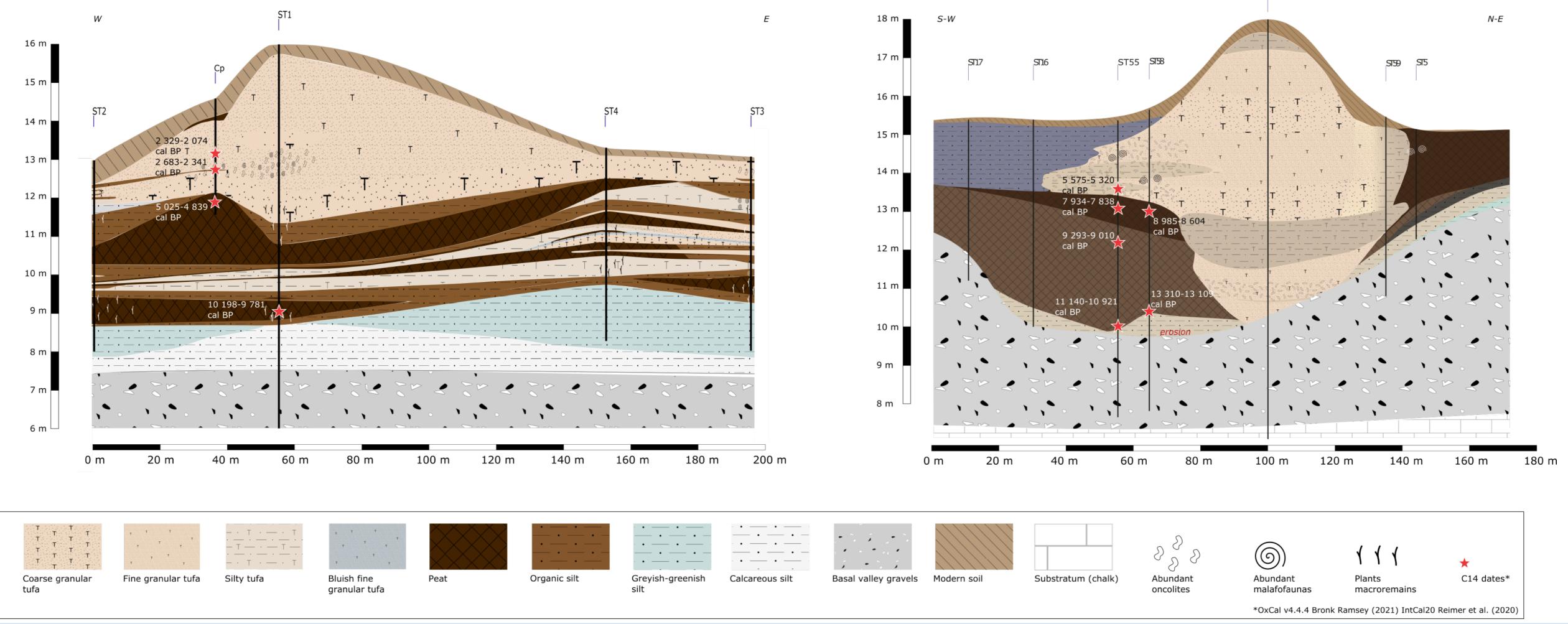
First results

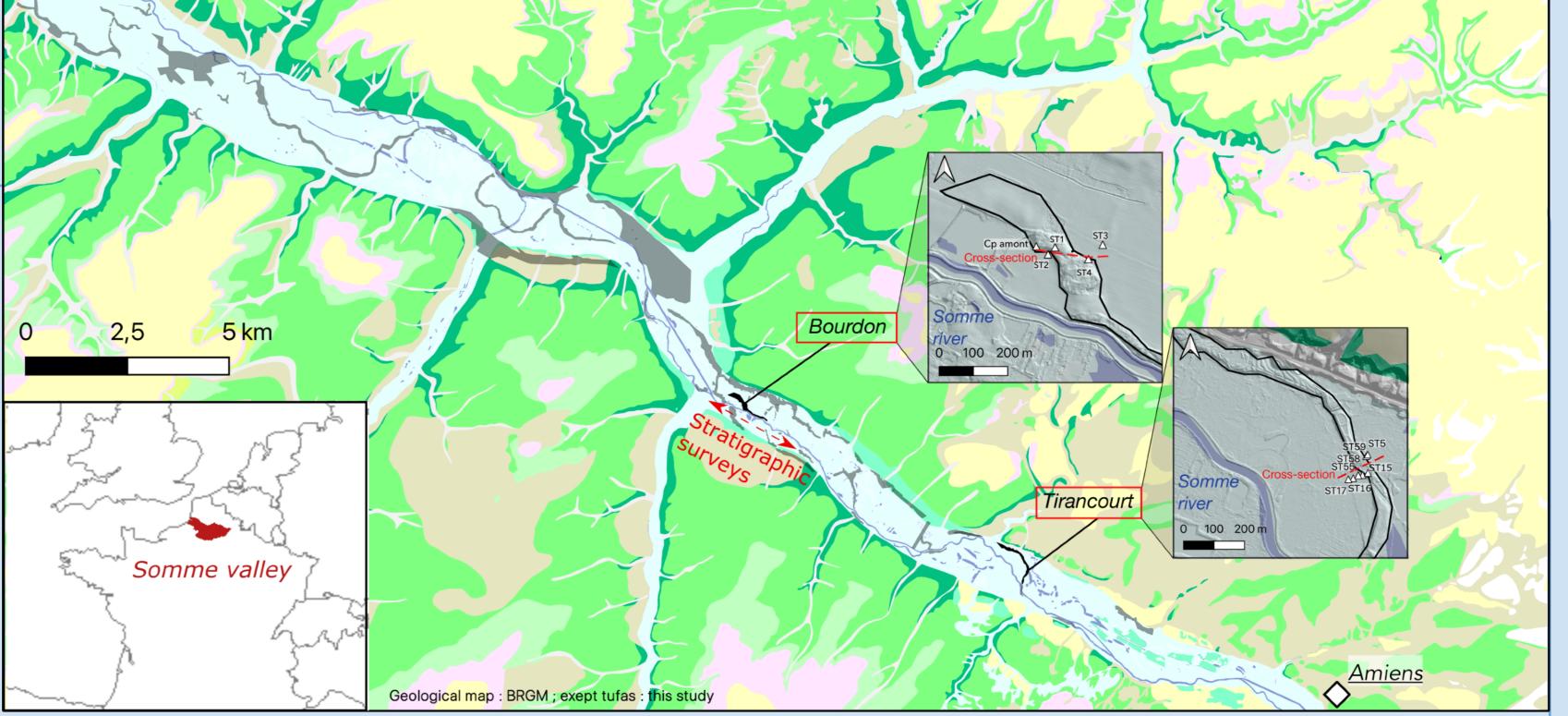
1) Location and geometry of the tufas:

In the midst of the peat deposits, the **tufas** are located 1) in in topographic bulge sometimes extending over several kilometres (e.g. : Bourdon and Tirancourt), which wind through the valley floor and 2) in lateral banks at the bottom of dry valleys. The morphology of the tufa's topographic bulges indicates that they were formed in a **paleochannel**, while the lateral-bank tufas suggest water inputs from dry valleys. The altitude of both is higher than that of the Somme waterlevel, suggesting a higher water table than is actually observed.

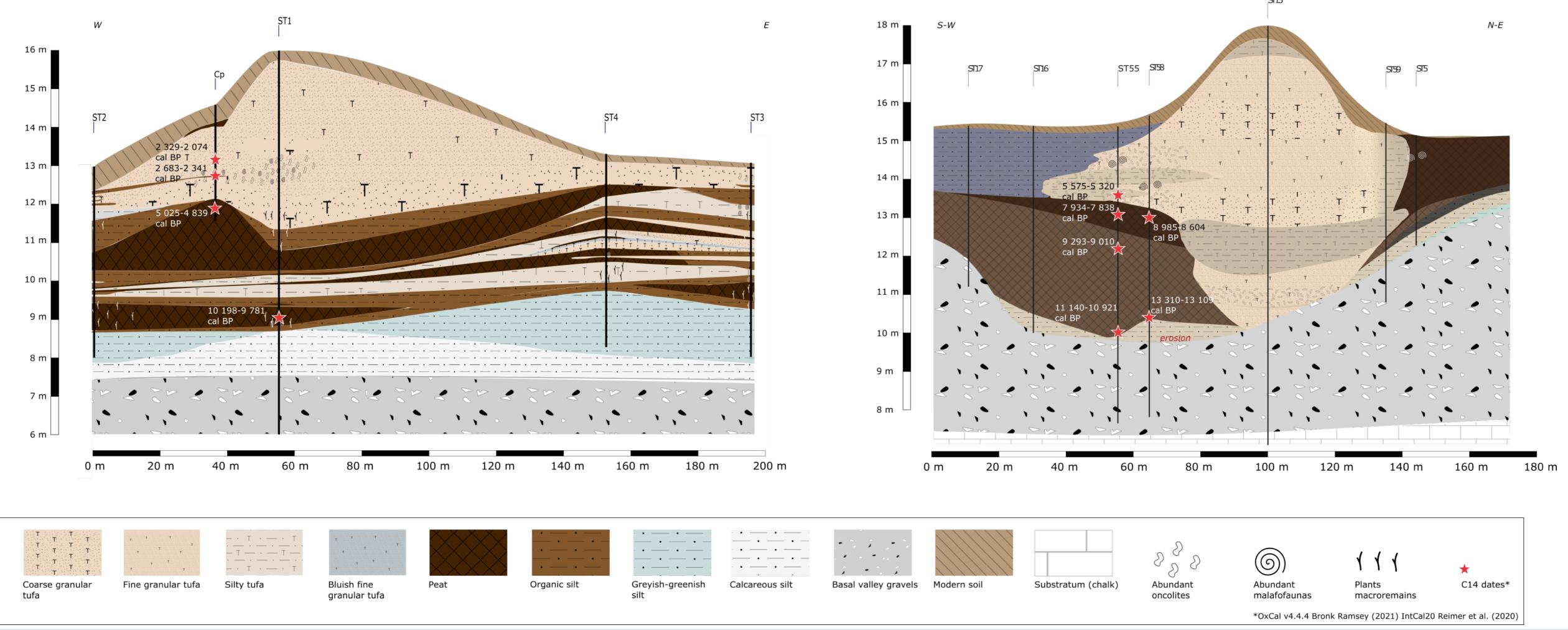
2) Chronostratigraphic evolution of two dome tufas:

Bourdon





Tirancourt



At <u>Bourdon</u>, the stratigraphy shows **5 main stages of sedimentation**. **1) Peat** on top of silt and basal valley gravels until at least 10 198-9 781 cal BP. 2) Silty tufa interbedded with peat and silt : elevation on the stream level. 3) A second episode of peat : lowering of the river level. 4) Coarse tufa with dam : more intense river flow. 5) Fine-grained tufa : decrease in the flow of the river. From 2 683-2 341 to 2 329-2 074 cal BP, the oncolithic facies on the river side of the tufa dome indicates an intense river flow on that side. Today, there is **no more** active tufa.

The overall profile of the Tirancourt tufa does not show the same morphology, 5 main stages of sedimentation have been recorded. 1) Both tufa and peat (from 13 310-13 109 cal BP to 7 934-7 838 cal BP) overlay the basal valley gravels. The tufa is fine-grained to silty. This indicates a low fluvial velocity, except for one oncolithic level. Peat is then no longer present. 2) Coarse-grained tufa : increase in river flow. 3) From 5 575-5 320 cal BP, fine-grained tufa : decrease in river flow. An oncolithic facies on the river side suggests an intense river flow on that side, while the other side contains silty tufa. 4) Another phase of coarse-grained tufas : increase of the river flow. 5) Tufa grain size of the dome becomes progressively thinner and ends in **silty tufa**. The **tufa is no longer active**.

Discussion and preliminary conclusion

Throughout the Middle Somme, tufas from 12 m to 18 m a.s.l. show a higher water table than today. Massive tufas below dry valleys indicate water inflow from these valleys. The meandering shape of the dome tufas suggests development in a former Somme channel. Both Bourdon and Tirancourt underwent a subcontinuous peat filling from 13 200 cal BP to 4 900 cal BP, interrupted or interbedded with

Main references

Dabkowski, J. (2020). The late-Holocene tufa decline in Europe: Myth or reality? Quaternary Science Reviews, 230.

Dobrowolski, R., Pidek, I.A., Alexandrowicz, W.P., Hałas, S., Pazdur, A., Piotrowska, N., Buczek, A., Urban, D., Melke, J.

fine or silty tufa, indicating a slow hydrodynamic and low water level. Then the peat stopped developing or have been eroded and the tufa became thicker. Around 5 450 cal BP - 2 200 cal BP, tufa dams and oncolithes in the channels indicate a more intense hydrodynamic. The sediments gradually became thinner, and the flow lighter. No active tufas are recorded today.

(2012). Interdisciplinary studies of spring mire deposits from Radzików (South Podlasie Lowland, East Poland) and their significance for palaeoenvironmental reconstructions. Geochronometria 39, 10–29.