



# Quantitative biochronology by unitary associations of late Albian ammonites from Europe and their biodiversity

Romain Jattiot, Claude Monnet, Jens Lehmann, Hugh Owen

## ► To cite this version:

Romain Jattiot, Claude Monnet, Jens Lehmann, Hugh Owen. Quantitative biochronology by unitary associations of late Albian ammonites from Europe and their biodiversity. Newsletters on Stratigraphy, In press, 10.1127/nos/2023/0773 . hal-04142994

**HAL Id: hal-04142994**

**<https://hal.science/hal-04142994>**

Submitted on 27 Jun 2023

**HAL** is a multi-disciplinary open access archive for the deposit and dissemination of scientific research documents, whether they are published or not. The documents may come from teaching and research institutions in France or abroad, or from public or private research centers.

L'archive ouverte pluridisciplinaire **HAL**, est destinée au dépôt et à la diffusion de documents scientifiques de niveau recherche, publiés ou non, émanant des établissements d'enseignement et de recherche français ou étrangers, des laboratoires publics ou privés.

# Quantitative biochronology by unitary associations of late Albian ammonites from Europe and their biodiversity

Romain Jattiot <sup>1\*</sup>, Claude Monnet <sup>2</sup>, Jens Lehmann <sup>3</sup>, and Hugh Gwyn Owen <sup>4</sup>

<sup>1</sup> UMR 7207 Centre de Recherche en Paléontologie – Paris MNHN, CNRS, Sorbonne Université, 8 rue Buffon, CP 38, F-75005, Paris, France; [romain.jattiot@sorbonne-universite.fr](mailto:romain.jattiot@sorbonne-universite.fr)

<sup>2</sup> Univ. Lille, CNRS, UMR 8198 – Evo-Eco-Paleo, F-59000 Lille, France; [claudemonnet@univ-lille.fr](mailto:claudemonnet@univ-lille.fr)

<sup>3</sup> Fachbereich 5 Geowissenschaften, Universität Bremen, Klagenfurter Strasse 4, 28357, Bremen, Germany; [jens.lehmann@uni-bremen.de](mailto:jens.lehmann@uni-bremen.de)

<sup>4</sup> Deceased (1st of November 1933–1st of March, 2022)

\* Corresponding author: [romain.jattiot@sorbonne-universite.fr](mailto:romain.jattiot@sorbonne-universite.fr), +33 1 44 27 49 87, UMR 7207 Centre de Recherche en Paléontologie – Paris MNHN, CNRS, Sorbonne Université, 8 rue Buffon, CP 38, F-75005, Paris, France

**Abstract.** The chronostratigraphic subdivision into an Early and Late Cretaceous is preceded by a global turnover in marine faunas, called the middle–late Albian Boundary Bio-Event. Thus, the late Albian is a critical time interval, especially with respect to the evolution and radiation of ammonites, which are by far the most abundant nektic organisms at that time. In this context, achieving the best possible biochronological resolution has direct implications on the various geological, geochemical, palaeoclimatic and biotic hypotheses related to this period. Over the past decades, several quantitative biochronological methods have been developed to achieve more accurate biozonations and correlations. Using strict and well-defined algorithms allow for the processing of large datasets and ensure a rigorous, exhaustive, and consistent treatment of the biostratigraphic data. Here, by means of the Unitary Association Method (UAM), we perform a quantitative biochronological analysis on a substantial dataset of late Albian ammonite occurrences from western Europe (comprising 175 species among 13

sections). This led to the construction of a sequence of 23 UAs for the whole late Albian, which represents a higher resolution than the standard empirical interval-based zonations for northwestern and southwestern Europe (7 zones and 9 subzones, respectively). These UAs can also be merged into 9 more geographically reproducible association zones, which correlate very well with the two standard zonations. Based on our results, the UAM enables accounting for and highlighting the range of actually all taxa, and not just a few selected index taxa whose ranges very often extend before and/or after their eponymous interval zone. Finally, the UA quantitative biochronology enables us to measure western European ammonite diversity throughout the whole Albian in detail. Consequently, we identified a major and sharp diversity decrease during the uppermost Albian (UAZ 8/9 boundary; = *M. perinflatum*/*A. briacensis* zones boundary), concomitant with the well-known Oceanic Anoxic Event OAE1d.

**Keywords.** Albian, Ammonoidea, Europe, quantitative biochronology, correlation, palaeobiodiversity.

## 1. Introduction

The Early Cretaceous is a highly-disturbed time interval witnessing global fluctuations in climate, sea-level and carbon cycle (e.g., Schlanger and Jenkyns 1976, Haq et al. 1987, Weissert et al. 1998, Leckie et al. 2002, Puc��at et al. 2003, Reboulet et al. 2005, Bornemann et al. 2005, Watkins et al. 2005, Bjerrum et al. 2006, Am��dro 2008, Gale et al. 2011, 2020, Littler et al. 2011, F��llmi 2012, Bodin et al. 2015, Xu et al. 2020). More specifically, the late Albian records the widening of the North Atlantic (Fenner 2001) and two Oceanic Anoxic Events: the OAE1c and the OAE1d (Reboulet et al. 2005, Watkins et al. 2005, Gale et al. 2011). The late Albian also includes a major double eustatic event with a third-order cycle as well as a transgression peak within a second-order cycle (Am��dro 2008). Simultaneously to these palaeoenvironmental changes, this period is also marked by major palaeoecological changes (e.g., Leckie et al. 2002). Regarding ammonites, this time interval is characterized by a remarkable increase in ammonite taxonomic diversity, a sudden rise of heteromorphic ammonites, as well as a protracted

trend toward more cosmopolitan faunas (Amédro 1992, Owen 1996, Reboulet et al. 2005, Amédro 2008, Lehmann 2015). In this context, resolution of correlations necessarily impacts the understanding and interpretation of the various geological, geochemical, palaeoclimatic and biotic evolutionary hypotheses related to this period. Therefore, achieving robust and high-resolution biochronological correlations remains critical. Regarding the Early Cretaceous, calpionellids, calcareous nannofossils, planktic foraminifers and ammonoids are the major groups providing exceptionally high-resolution marine biostratigraphic scales, as illustrated by the selected GSSP boundary markers (see Gale et al. 2020).

Albian ammonite faunas from the European province and associated biostratigraphy has been the focus of considerable work, beginning in the late 19<sup>th</sup> century (e.g., Hébert and Munier-Chalmas 1875, Jacob 1905, 1907, Spath 1923–1943, Breistroffer 1936, 1940a, b, 1946, 1947, Renz and Luterbacher 1965, Renz 1968, Kennedy 1970, Scholz 1973, 1979, Owen 1975, 1984a, 1984b, 1996, 1999, Cooper and Kennedy 1977, 1987, Wright and Kennedy 1979, 1994, Delanoy and Latil 1988, Latil 1989, 1994, Amédro 1992, 2002, 2008, Kennedy and Delamette 1994a, b, Gale et al. 1996, 2011, Amédro and Robaszynski 2000, Kennedy et al. 2000, 2008, 2014, 2017, Szives 2007, Kennedy and Latil 2007, Joly and Delamette 2008, Lehmann et al. 2007, 2008, Lehmann 2011, Robaszynski et al. 2008, Bujtor 2010, Cooper and Owen 2011a, b, Petrizzo et al. 2012, Amédro and Matrimon 2014, Kennedy and Machalski 2015, Tajika et al. 2017, 2018a, b, Reboulet et al. 2018, Jattiot et al. 2021, 2022). However, despite this considerable effort, correlation and subdivision of the Albian by ammonites remain debated, especially regarding the late Albian in Europe (e.g., Amédro 2002, 2008, Robaszynski et al. 2007, Amédro and Robaszynski 2008, Scott 2009). The late Albian is particularly highly debated since Renevier (1868), who proposed the establishment of a Vraconnian stage within this time interval. Noteworthy, based on a number of criteria and very detailed and reliable stratigraphic data, Amédro (2002, 2008) argued for the revival of the Vraconnian stage between the Albian *sensu stricto* and the Cenomanian. Conversely, Scott (2009), based on his biostratigraphic work, came to the conclusion that the reinstatement of a Vraconnian stage was not recommended. These contrasted opinions demonstrate that the current biostratigraphic schemes and their correlation for the late Albian in Europe are questionable.

Consequently, the timing of all palaeoenvironmental and palaeoecological events occurring during the late Albian in the European province is yet not well constrained.

Most previous ammonite zonations for the Albian were established by classical, empirical and non-quantitative approaches. However, an increasing number of available biostratigraphic data and increasing need of higher resolved correlation prompt to use modern quantitative biochronological analyses based on robust algorithms in order to overcome the correlative increasing amount of biostratigraphic contradictions. This is especially the case for the late Albian in Europe with ammonites highly endemic and most species found in very few sections only (Amédéo 2008), therefore hampering straightforward correlation. Scott (2009) already underlined the need of quantitative biostratigraphic approaches to achieve better biozonation and correlation for the late Albian in Europe. Although he applied Graphic Correlation (GC) to tackle this problem, his study focuses on a few key sections only, and GC remains a semi-quantitative technique requiring the empirical, subjective fit of a non-global correlation line for pairs of sections. Hence, the goal of this study is to revise the ammonite zonation of the entire late Albian in Europe (encompassing the Vraconnian) by means of an appropriate quantitative biochronological approach, namely the Unitary Association Method (UAM; Guex 1991, Guex et al. 2016). This approach has been already successfully applied to ammonites (e.g., Dommergues and Meister 1987, Pálffy et al. 1997, 2003, Pálffy and Vörös 1998, Monnet and Bucher 1999, 2002, 2007, Monnet et al. 2011, Galfetti et al. 2007a, b, Brühwiler et al. 2010, Guex et al. 2012, Jattiot et al. 2017) and other organisms (e.g., Abdelhady et al. 2018, 2021, Xiao et al. 2018, Chen et al. 2019, Wu et al. 2020, Leu et al. 2022, 2023), and it has proven appropriate to cope with conflicting data such as the necessarily incomplete fossil record (Baumgartner 1984, Boulard 1993, Galster et al. 2010, Monnet et al. 2011). Furthermore, the here reconstructed quantitative UA-zonation will be compared with the standard western European empirical ammonite zonations and will help gaining insights into the palaeobiodiversity changes recorded during the entire late Albian and their potential link with the Vraconnian substage.

## 2. Materials and Methods

## 2.1. Biostratigraphic data

This study focuses on Albian sedimentary successions, and more precisely the late Albian of western Europe. Biostratigraphic data are compiled from the literature by including all contributions providing adequate information on the (possibly bed-by-bed) occurrences of species, as well as possibly illustrations of these ammonites. This compilation leads to a dataset including 13 sections: from France, Col de Palluel (Gale et al. 2011), Mont Risou (Gale et al. 1996), Montlaux (Kennedy and Latil 2007), Salazac (Jattiot et al. 2021), Clansayes (Jattiot et al. 2022), as well as two cores near Marcoule (Amédéo and Robaszynski 2000); from Germany, Kirchrode (Wiedmann and Owen 2001) and Lahe (Lehmann 2011); from Belgium, Harchies (Amédéo 2008) and Strépy-Thieu (Kennedy et al. 2008); from England, the Upper Gault and Upper Greensand formations (unpublished data by one of us, HGO); and from northern Spain (Lopez-Horgue et al. 2009). The dataset is composed of 175 species belonging to 55 genera and 14 families.

Because the dataset is constructed from multiple sources with taxonomic definitions slightly different, the taxonomy has been revised if necessary before performing the biochronological analysis. Additionally, since the occurrences with some taxonomic uncertainties tend to create additional biostratigraphic contradictions and disjunctive taxon ranges (Guex 1991, Monnet et al. 2011), they have been discarded in our dataset. Importantly, the following changes were made at that stage: 1) the species *Mortoniceras* (*Subschloenbachia*) *perinflatum* was merged with *Mortoniceras* (*Subschloenbachia*) *rostratum*, following the suggestion of Jattiot et al. (2022) that firm evidence for the separation of *M. (S.) rostratum* and *M. (S.) perinflatum* as two distinct species is still lacking in the literature; 2) the taxon *Hysterocheras* *serpentinum* was removed from the Col de Palluel section since, in our opinion, it does not match the holotype; and 3) the occurrence of *Mariella* *bergeri* and *M. miliaris* from the level U8 in England are discarded because they were already questionable in the original dataset (unpublished data). The ‘initial’ dataset including these previous changes compared to the original publications is provided as supplementary material (Appendices A, B).

## 2.2. Biozonation based on unitary associations (UAs)

Over the past decades, several quantitative biochronological methods have been developed to achieve more accurate biozonations and correlations by using strict and well-defined algorithms that allow for the processing of large datasets and ensure a rigorous, exhaustive, and consistent treatment of the biostratigraphic data (see Hay and Southam 1978, Guex 1991, Agterberg and Gradstein 1999, Sadler 2004, Cody et al. 2008, Sheets et al. 2012, Monnet et al. 2015, Fan et al. 2020). Here, the biostratigraphic data of Albian ammonites are processed by means of the deterministic unitary associations (UAs; Guex 1977, 1991). For an in-depth description and review of the method, the reader is referred to Savary and Guex (1991, 1999), Monnet al. (2011, 2015) and Guex et al. (2016). The fundamentals of the method are that 1) it focuses on the observed co-existences among taxa (and not their appearance/disappearance), 2) it infers virtual associations (i.e., coexistences in time but not in space) of taxa to resolve the biostratigraphic contradictions (i.e., conflicting stratigraphic relationships among taxa), and 3) it outputs discrete biozonations composed of unique maximal sets of coexisting (actually or virtually) taxa (= UAs). The data are analysed with the widely distributed palaeontological analysis freeware PAST (Hammer et al. 2001) version 4.07b. With the software, a pre-processing procedure is applied to the data before the actual biochronological analysis: taxa found only in one section ('singletons') are removed as they are known to significantly increase the amount of biostratigraphic contradictions while being of no help for correlation purposes (Boulard 1993, Monnet and Bucher 1999, 2002, Savary and Guex 1999, Monnet et al. 2011).

Here, the biochronological analysis follows the stepwise protocol of Monnet et al. (2011): 1) first, the 'initial' biostratigraphic dataset (Appendix A) is directly analyzed by means of the unitary associations; 2) then, the preliminary results are post-processed to identify and remove the occurrences at the origin of the most critical biostratigraphic contradictions; 3) next, a second UA analysis is performed on this second 'optimized' biostratigraphic dataset; and 4) last, the reconstructed UAs are possibly merged to construct the biozonation. Because there is an unavoidable trade-off between the

intrinsic quality (completeness) of the data and the resolution of the constructed biozones, the ammonite biozonation is here reconstructed in two steps with an ‘optimization’ of the data in between. Importantly, the goal of this optimization is not to reduce the number of biostratigraphic contradictions to minimum (there will always be a large amount of them and UAs are designed to cope with them). Instead, the optimization consists in 1) identifying the most problematic occurrences, which could result from multiple sources (e.g. sparse data, taxonomic misidentification, reworking, diachronism, preservation, ecological exclusion, or endemism), and 2) removing inappropriate results such as cycles of cliques and residual virtual edges (the former can lead to partly uncertain results, while the latter can lead to UAs identified in a single section because based only on inferred coexistences). Noteworthy, this optimization step enables to get feedback on the data and to produce a more robust biozonation (Monnet et al. 2011). Importantly, the implementation of UAs in the PAST software contains several tools (lists of maximal cliques, their content and their graph of relationships, as well as lists of contradictions and their content; for details, see Monnet et al. 2011 and Guex et al. 2016) for tracing back the possible origin (in terms of occurrences) of the conflicting stratigraphic relationships among taxa. The optimization process iteratively and parsimoniously removes the few occurrences at the origin of the cliques’ cycles and of the residual virtual edges. The removal of such conflicting occurrences is recommended by the fact that UAs are sensitive to false coexistences and resolve the contradictions by extending some taxon ranges (i.e., the virtual coexistences). Finally, as suggested and discussed by Guex (1991; see herein for more details), some UAs may be merged into UA-Zones (UAZs) to increase their lateral reproducibility (for higher correlation power) and on the basis of the similarity of their faunal content (for other examples with such methodology, see Chen et al. 2019 and Leu et al. 2023, among others). Note that these UAZs are just secondary practical groupings of some UAs to ease correlation; the primary basic biostratigraphic units remain the UAs, which synthesize at best (after resolving the inter-taxon stratigraphic contradictions) the co-existences in time (not necessarily in space) and the relative bioevents (apparition/ extinction) of all taxa considered.



### 2.3. Ammonite palaeobiodiversity

As demonstrated by Escarguel and Bucher (2004), biochronozones based on the principle of maximal association (such as the unitary associations) provide a very robust and reliable basis for counts of taxonomic richness. Therefore, using the resulting species ranges of the 23 UAs covering the entire late Albian in western Europe (this study), we counted the values of species richness (total diversity) for all multiple-section taxa, as well as for Ancyloceratina (= heteromorphs) and other ammonites (= monomorphs), separately. Furthermore, the species richness of each family was quantified and reported in a spindle diagram. These biodiversity curves will enable to document the regional (western Europe) diversity patterns of ammonites at a high temporal resolution.

## 3. Results

### 3.1. European late Albian ammonite biozonation

The UA analysis of the ‘initial’ dataset of European late Albian ammonite occurrences (Appendix A) leads to 27 UAs after resolving 145 conflicting inter-taxa stratigraphic relationships (= biostratigraphic contradictions) distributed among 40 maximal cliques and based on 118 multiple-section taxa. Note that without removing the 57 single-section taxa, the dataset leads to 199 biostratigraphic contradictions. Importantly, this dataset leads to no cycle among maximal cliques and to 13 residual virtual edges.

The post-processing/optimization of these preliminary results highlights that the origin of the residual virtual edges results from four occurrences only, each of them creating virtual UAs. First, the occurrence of *Idiohamites tuberculatus* at the depth of 61.60 m in Kirchrode borehole (see Wiedmann and Owen 2001, pl. 1, fig. J) is at the origin of five residual virtual edges. In our opinion, the illustrated specimen is part of a very unusually large spiral, larger than any other *Idiohamites* species described from the Boreal realm, and therefore should better be considered as an indeterminate species. Second,

the occurrence of *Leptoplites pseudoplanus* at the depth of 136.82 m in Kirchrode borehole (see Wiedmann and Owen 2001, pl. 2, fig. C) is also at the origin of five residual virtual edges. In our opinion, the illustrated specimen does not belong to this species, and should instead be considered as an indeterminate species given its fragmentary state. Third, the occurrence of *Euhoplites vulgaris* at the depth of 204.08 m in Kirchrode borehole (see Wiedmann and Owen 2001, pl. 4, fig. C) is at the origin of one residual virtual edge; similarly, the illustrated specimen is, in our opinion, too fragmentary to reach a firm identification at the species level. And fourth, the occurrence of *Leptoplites ornatus* at the depth of 1168.53 m in MAR 402 borehole (Amédéo and Robaszynski 2000) is at the origin of two residual virtual edges; unfortunately, this occurrence is not supported by any figuration. Because these four occurrences are unusual, questionable, and contribute to the majority of identified biostratigraphic contradictions, they are removed from the dataset. Finally, the level at about 459 m in a section in northern Spain described by Lopez-Horgue et al. (2009) was also removed as it produces around 10% of all biostratigraphic contradictions; the lack of figuration prevents re-evaluating its taxonomy.

The second UA analysis on the post-processed, ‘optimized’ dataset leads to 24 unitary associations after resolving 130 conflicting stratigraphic relationships distributed among 39 maximal cliques and based on 115 multiple-section taxa; as expected, there are no more residual virtual edges. The final results of the biochronological analysis are based on this second analysis and are: 1) a range chart of the 115 multiple-section taxa through the succession of the 24 UAs (discrete maximal sets of mutually coexisting species; Fig. 1) complemented by 2) its reproducibility matrix (Fig. 2), which indicates the UAs identified in the studied sections. The range chart is a sequence synthesizing the association, superposition and exclusion relationships of the ammonite taxa included in the analysis; it defines the characteristic content of each biostratigraphic unit (UA). The single-section taxa automatically removed during the biochronological analysis are dated back with these UAs and their range chart is reported in Appendix C. Among all studied sections, only Clansayes, Salazac and Strépy-Thieu are ‘single-bed sections’ (Appendix A). We tested the influence of these ‘single-bed sections’ by doing the very same quantitative biostratigraphic analysis without these localities. The results remain overall the same, thus demonstrating the absence of faunal mixing in these beds.

### 3.2. Description of the biozones

The reconstructed UAs enable to revise and construct a quantitative ammonite biozonation for the entire late Albian of Europe. Because the UA24 marks the earliest Cenomanian, which is not fully covered by the studied dataset, this UA is not considered in this study. Noteworthy, since unitary associations focus on the coexistence of species, this method constructs discrete assemblage biozones and not interval-based (first/last appearances) zones; a UA is therefore characterized by the restricted occurrence of taxa and/or by the coexistence of specific pairs of taxa having their last occurrence (LO) and their first occurrence (FO), respectively, within this UA. The 23 unitary associations of the late Albian are merged into 9 UA-zones (UAZ; Fig. 2), which are briefly described below. Among all studied sections, the distribution of the UAs reveals Col de Palluel as by far the most complete section (16 out of the 23 late Albian UAs are documented there; Fig. 2). This supports Gale et al. (2011) who claims that this section provides the most detailed record known of the upper Albian substage with a thickness of nearly 330 m and with an excellent ammonite, inoceramid, planktic foraminiferal, nannofossil, geochemical, and cyclostratigraphic record (Kennedy et al. 2004).

UAZ 1: This zone composed by the UAs 1–2 contains 16 genera and 28 species, distributed mostly among the genera *Euhoplites*, *Dipoloceras*, *Hamites*, and *Hysterocheras* (Fig. 1). It is mainly characterized by *Euhoplites truncatus* in its lower part, and in its upper part by the pairs of *Dipoloceras cristatum* (LO) with *Mortoniceras cunningtoni* (FO), *Eoscapites circularis* (FO) or *Hysterocheras orbigny* (FO). *Euhoplites truncatus* is already known to occur both in the uppermost middle Albian and lowermost upper Albian (Gale et al. 2011); it is here the *Euhoplites truncatus* late form that characterizes this UAZ. The species *Dipoloceras cristatum* occurs throughout this zone, whereas the appearance of the genus *Mortoniceras* marks the upper part of this zone. The zone is documented (Fig. 2) in France (Col de Palluel) and in England. It correlates with the standard *Dipoloceras cristatum* Zone (lowermost

266 upper Albian; Fig. 3).

267

268 UAZ 2: This zone composed by the UAs 3–4 contains 18 genera and 36 species, distributed  
269 mostly among the genera *Mortoniceras*, *Dipoloceras*, *Euhoplites*, *Idiohamites*, *Hamites*, and  
270 *Hysterocheras* (Fig. 1). Noteworthy, this zone marks the first occurrence of *Mortoniceras pricei* and of  
271 *Hysterocheras varicosum*, as well as the last occurrence of the genus *Dipoloceras*. It is also characterized  
272 by the last occurrence of many *Euhoplites* species and by the first occurrence of *Idiohamites* spp. The  
273 zone is documented (Fig. 2) in France (Col de Palluel), Germany (Kirchrode and Lahe) and England. It  
274 correlates with the lower part of the *Mortoniceras pricei* and the *Hysterocheras varicosum* zones (lower  
275 upper Albian; Fig. 3).

276 UAZ 3: This zone composed by the UAs 5–7 contains 22 genera and 39 species, distributed  
277 mostly among the genera *Mortoniceras*, *Euhoplites*, *Epihoplites*, *Idiohamites*, *Hamites*, and  
278 *Hysterocheras* (Fig. 1). The species *Mortoniceras bipunctatum* is restricted and ranges throughout the  
279 entire zone, and is among the most widespread and diagnostic species of this zone by being present in  
280 France, England and Germany (Fig. 2). The middle part of the zone is characterized by the first  
281 representatives of the renowned genera *Anisoceras* and *Scaphites* with *A. subarcuatum* and *S.*  
282 *hugardianus*. The upper part of the zone is characterized by several species of *Epihoplites* and also  
283 marks the last occurrence of *Hysterocheras orbigny* and *H. varicosum*. The zone correlates with the  
284 upper part of the *Mortoniceras pricei* and *Hysterocheras varicosum* zones (lower upper Albian; Fig. 3).

285 UAZ 4: This zone composed only by the UA8 contains 19 genera and 31 species, distributed  
286 mostly among the genera *Callihoplites*, *Euhoplites*, *Mortoniceras* and *Idiohamites* (Fig. 1). It is mainly  
287 characterized by *Callihoplites auritus* and *Mortoniceras commune*, which are restricted to this zone, and  
288 by the coexistence of *Mortoniceras pricei* (LO) and/or *Anisoceras subarcuatum* (LO) with *Mortoniceras*  
289 *inflatum* (FO), as well as by the coexistence of the genus *Callihoplites* (FO) with the last occurrence of  
290 *Anahoplites* and *Euhoplites*. This zone is peculiar because it shows the coexistence of two *Mortoniceras*  
291 species (last occurrence of *M. pricei* and first occurrence of *M. inflatum*) usually considered as index of

their eponym zone. The zone is documented in Germany and England, but not in France (Fig. 2). It correlates with the lowermost part of the *Mortoniceras inflatum* Zone and to the *C. auritus* Subzone (lower upper Albian; Fig. 3).

UAZ 5: This zone composed by the UAs 9–11 contains 23 genera and 39 species, distributed mostly among the genera *Mortoniceras*, *Callihoplites*, *Anisoceras* and *Idiohamites* (Fig. 1). It is mainly characterized by the coexistence of *Mortoniceras inflatum* (LO) or *Callihoplites variabilis* (LO) with *Anisoceras armatum/perarmatum* (FO), *Cantabrigites minor* (FO) or *Callihoplites tetragonus* (FO). Noteworthy, the classical index *M. inflatum* occurs throughout this zone, which also marks its last occurrence. The zone is documented in France, Germany and England (Fig. 2). It correlates with the *Mortoniceras inflatum* Zone and the lower part of the *Callihoplites robustus* Subzone (middle upper Albian; Fig. 3).

UAZ 6: This zone composed by the UAs 12–14 contains 26 genera and 46 species, distributed mostly among the genera *Mortoniceras*, *Stoliczkaia*, *Callihoplites*, *Cantabrigites*, *Mariella*, and *Hamites* (Fig. 1). It is mainly characterized by the coexistence of *Hysterocheras binum* (LO) or *H. carinatum* (LO) with *Mortoniceras fallax* (FO), *Neophlycticeras blancheti* (FO), *Stoliczkaia dispar* (FO) or *Mariella nobilis* (FO). Therefore, this zone records the first occurrence of many classical index species. It also contains the first occurrence of *Anisoceras pseudoelegans* and of the major heteromorphic genus *Mariella* (*M. nobilis*, *M. gresslyi*). The zone is firmly documented (Fig. 2) only in France (Col de Palluel and Salazac). It correlates with the *Mortoniceras fallax* Zone and the upper part of the *C. robustus* Subzone (middle upper Albian; Fig. 3).

UAZ 7: This zone composed by the UAs 15–17 contains 23 genera and 49 species, distributed mostly among the genera *Mortoniceras*, *Stoliczkaia*, *Pleurohoplites*, *Lepthoplites*, *Callihoplites*, *Cantabrigites*, *Hamites*, *Anisoceras*, and *Scaphites* (Fig. 1). It is mainly characterized by the coexistence of *Neophlycticeras blancheti* (LO) or *Anisoceras campichei* (LO) with *Mortoniceras rostratum* (FO), *Callihoplites campichei* (FO) or *Ostlingoceras puzosianum* (FO). Noteworthy, *Mortoniceras fallax* still occurs throughout this zone, which also records the first representatives of *Pleurohoplites* and *Ostlingoceras*, as well as the first occurrence of *Stoliczkaia clavigera* in the upper part of the zone. The

zone is documented (Fig. 2) in France (Col de Palluel, Mont Risou), Germany (Kirchrode), England, and possibly Belgium (Harchies, Strépy). It roughly correlates with the *Mortoniceras rostratum* Zone (upper upper Albian; Fig. 3).

UAZ 8: This zone composed by the UAs 18–20 contains 24 genera and 48 species, distributed mostly among the genera *Mortoniceras*, *Stoliczkaia*, *Callihoplites*, *Pleurohoplites*, *Hyphoplites*, *Anisoceras*, *Mariella*, *Ostlingoceras*, and *Scaphites* (Fig. 1). It is mainly characterized by the coexistence of *Mortoniceras rostratum* (LO), *Anisoceras perarmatum* (LO), *Callihoplites vracensis* (LO) or *Ostlingoceras puzosianum* (LO) with *Mariella bergeri* (FO), *Hyphoplites campichei* (FO) or *Idiohamites elegantulus* (FO). Noteworthy, the zone records the occurrence of the first representatives of *Hyphoplites* and *Arrhaphoceras*, as well as the last occurrence of *M. fallax* and *M. rostratum*. Additionally, *Hyphoplites falcatus* and *Pleurohoplites renauxianus* have their first occurrence in the upper part of this zone. The zone is documented (Fig. 2) in France (Col de Palluel, Mont Risou, Montlaux, Marcoule, Clansayes), England, possibly Belgium (Harchies), but not in Germany; nevertheless, this zone is the most widely documented. It roughly correlates with the *Mortoniceras perinflatum* Zone (upper upper Albian; Fig. 3).

UAZ 9: This zone composed by the UAs 21–23 contains 19 genera and 22 species, distributed mostly among the genera *Stoliczkaia*, *Hyphoplites*, *Arrhaphoceras*, *Scaphites*, *Mariella*, and *Idiohamites* (Fig. 1). It is mainly characterized by the coexistence of *Stoliczkaia dispar* (LO), *S. clavigera* (LO), *Callihoplites tetragonus* (LO) or *Scaphites meriani* (LO) with *Arrhaphoceras briacensis* (FO). Noteworthy, the genus *Mortoniceras* is not documented in this zone, as well as many species from the previous zone, therefore reflecting an important diversity dropdown during this zone. The zone is documented (Fig. 2) in France (Col de Palluel, Mont Risou) and England. It correlates with the *Arrhaphoceras briacensis* Zone (uppermost Albian; Fig. 3).

### 3.3. Late Albian ammonite palaeobiodiversity

The ammonite palaeobiodiversity in terms of total richness and based on the reconstructed quantitative UAs is reported on Figure 4 for all ammonites and on Figure 5 at the family level. Late Albian ammonites show a slight protracted increase of total diversity throughout the entire late Albian that is sharply interrupted in the latest Albian (Fig. 4) by a major diversity dropdown at the boundary between the UAZ 8 (i.e., the *M. perinflatum* Zone) and the UAZ 9 (i.e., the *A. briacensis* Zone; see Fig. 3). Additionally, a short decrease of diversity is recorded in the UA 9 (= lower part of the *M. inflatum* Zone). Interestingly, these two diversity decreases impact almost equally all families (Fig. 5) and the relative proportion of heteromorphs/monomorphs remains rather stable (Fig. 4). There are yet slight differences: Brancoceratidae and Turrilitidae are more diverse before the diversity decrease at the UA 9, whereas Hoplitidae are more diverse and Lyelliceratidae appear and diversify thereafter (Fig. 5). Furthermore, this turnover is well marked at the species level with clearly two different sets of species before and after the UA 9 (Fig. 1). Therefore, the late Albian in Europe is marked by two different events: 1) an ammonite turnover not really associated with a diversity drop in the middle upper Albian (UA 9; = *M. inflatum* Zone), and 2) a major and sharp diversity decrease during the uppermost Albian (UAZ 8/9 boundary; = *M. perinflatum*/*A. briacensis* zones boundary).

#### 4. Discussion

The correlation of the UA-based biozonation built here with traditionally developed late Albian ammonite zonations of western Europe is reported on Figure 3. The two most classical ammonite zonations are those of southwestern Europe (Kennedy and Latil 2007 for SE France) and of northwestern Europe (Gallois and Owen 2020 for England). Noteworthy, the resolution between the quantitative association-based zonation (this work) and these two empirical interval-based zonations is almost similar at the zone/subzone level (9 UAZs versus 7 and 9 subdivisions, respectively; Fig. 3). Nevertheless, despite a roughly equal number of zones, the quantitative UA method produces a more than two-fold higher resolution with up to 23 UAs. Given its completeness (see Fig. 2), the Col de

Palluel section in SE France can be considered as the reference section for recognition of this empirical late Albian ammonite zonation in southwestern Europe. Besides, the zonation of this work underlines that many index taxa have their range extending outside their eponymous zone and often coexist. For instance, the ranges of *M. pricei* and *M. inflatum* overlap, as well as those of *M. fallax* and *M. rostratum* (Figs 1, 2; coexistences actually documented in England). Because the empirical zonations of western Europe rely on fewer data and on the bioevents (mostly first occurrence) of specific index taxa, there are inevitable discrepancies with the association-based zonation of this work and their correlation is thus discussed below.

#### 4.1. Correlation with the interval-based zonation for southwestern Europe

The ‘standard’ biostratigraphic scheme for late Albian ammonites in southwestern Europe has been established by Kennedy and Latil (2007). Historically, the late Albian is broadly subdivided by the *Mortoniceras inflatum* Zone and the overlying *Stoliczkaia dispar* Zone (Latil 1994, Owen 1999); the latter zone roughly correlates with the Vraconnian substage, and both taxa are known to be more restricted than their historical eponymous zone. Subsequently, the *S. dispar* Zone has been further subdivided into three zones (Owen 1999, Amédéo 2002), which are, in stratigraphic order: *Mortoniceras fallax* Zone, *Mortoniceras perinflatum* Zone, and *Arrhaphoceras briacensis* Zone. Finally, Kennedy and Latil (2007) further introduced a fourth zone before the *M. perinflatum* Zone, namely the *Mortoniceras rostratum* Zone. Then, this four-fold subdivision of the latest Albian (*ca.* the ‘old’ *S. dispar* Zone), has been widely used as the reference in western Europe (e.g., Kennedy et al. 2008, Amédéo and Matrimon 2014, Reboulet et al. 2018) and also worldwide (e.g., Kennedy et al. 1998, Kennedy, 2004).

Overall, the two zonations correlate relatively well with a slightly higher resolution for the UA-zones (*M. pricei* and *M. inflatum* zones are both subdivided into two UAZs; Fig. 3), notwithstanding the fact that the 23 UAs still reach a two-fold resolution. Since these two ammonite zonations are constructed on different principles (association among all data vs. first appearance of a few ‘index’ taxa)



their correlation is not straightforward. When comparing both zonations by focusing on the index taxa defining the interval zones, four major discrepancies between the two zonations can be highlighted.

First, the *C. auritus* Zone (i.e., UAZ 4), which is documented in Germany and England, but not in France (Fig. 2), already contains *M. inflatum*, which supposedly defines the overlying eponymous zone (Fig. 3). This *C. auritus* Zone is defined (here) mainly either by the restricted occurrence of its eponymous taxon or by the coexistence of *M. pricei* and *M. inflatum*. However, these two evidences are absent in SE France (Col de Palluel), therefore preventing the recognition of this intermediate zone between the *M. pricei* and *M. inflatum* zones. Referring to the Col de Palluel section (Gale et al. 2011), this interval possibly corresponds to the strata at about the level of the “Petite Vérole”, which is known to reflect a hiatus in the Col de Palluel section (that may represent as much as 2 Ma) as highlighted by cyclostratigraphic analysis (see Gale et al. 2011, p. 124) and previously identified as marking a significant firmground discontinuity (Bréhéret 1997). Therefore, in contrast to Gale et al. (2011), who claimed that there is no biostratigraphic gap at this level, we believe that there is indeed one preventing the recognition of this *C. auritus* Zone. Last but not least, considering only the FO of *M. inflatum* for correlation will *de facto* prevents the recognition of this *C. auritus* zone.

Another discrepancy is related to the ranges of the index species *M. fallax* and *M. rostratum*. On the basis of various sections from SE France, Kennedy and Latil (2007) proposed that *M. rostratum* succeeds *M. fallax*, with no temporal overlap. However, Owen (2012) stressed that in England *M. fallax* is fully associated with *M. rostratum* (Rockshaw section; see Owen 1976). According to this author, *M. fallax* is merely a slightly more coarsely tuberculate *M. rostratum*. Although we do not concur with synonymizing the two species, our study corroborates that *M. fallax* and *M. rostratum* coexist for a significant amount of time (Figs 1, 3). Consequently, on the one hand the FO of *M. fallax* is not sufficient by itself to identify its eponymous zone and differentiate it from the overlying *M. rostratum* Zone. On the other hand, our study supports the distinction of these two zones based on the associated taxa (Fig. 1): 1) the *M. fallax* Zone is clearly defined by the co-occurrence of *M. fallax* with *Hysterocheras binum*; and 2) the *M. rostratum* Zone is clearly characterized by the co-occurrence of *M. rostratum* with either *O. puzosianum* or *Callihoplites vraconensis*.

Third, a discrepancy is related to the *M. perinflatum* Zone. Kennedy et al. (1998) argued for the discrimination of *M. perinflatum* from *M. rostratum*. Then, Kennedy and Latil (2007) firmly established it as a zone by assuming that *M. perinflatum* succeeds *M. rostratum* without stratigraphic overlap. However, as recently discussed by Jattiot et al. (2022), evidence for the separation of *M. rostratum* and *M. perinflatum* as two distinct species is still lacking. Briefly, *M. rostratum* could supposedly be separated from *M. perinflatum* on the basis of its less depressed whorl section (Kennedy et al. 1998, Kennedy and Latil 2007). However, as underlined by Jattiot et al. (2022), there are published specimens not complying with this criterion (e.g., Latil et al. 2021), notwithstanding the fact that discriminating an ammonite species only on a ‘less depressed whorl section’ is somehow complicated when most described specimens are distorted (see, e.g., Kennedy and Latil 2007) and when this criterion is largely recognized as being typical of intraspecific variation (see, e.g., Monnet et al. 2015). Therefore, the identification of *M. perinflatum* is still puzzling and controversial and, thus, a *M. perinflatum* Zone following the *M. rostratum* Zone remains highly speculative and precarious. Consequently, in our study *M. perinflatum* was merged with *M. rostratum*, thus preventing the recognition of the so-called *M. perinflatum* Zone based solely on this species. However, despite the absence of it in our dataset, our association-based biochronological analysis still support the existence of a zone corresponding to the time interval usually attributed to the *M. perinflatum* Zone (i.e., the UAZ 8, see Fig. 3). As described in the results (Fig. 1), the UAZ 8 is clearly distinguishable, even in the absence of *M. perinflatum*, by the restricted occurrence of *Arrhaphoceras substuderi*, as well as by the co-occurrence of *M. rostratum* (LO), *M. fallax* (LO) or *Ostlingoceras puzosianum* (LO) with *Mariella bergeri* (FO) or *Hyphoplites campichei* (FO).

Fourth, regarding the latest Albian *A. briacensis* Zone, the correlation of its base is equivocal (Fig. 3). The *A. briacensis* Zone was introduced by Scholz (1973) for an uppermost Albian interval in which *Mortoniceras* and *Ostlingoceras puzosianum* are absent, and *Hyphoplites* have already appeared. The studies on the Mont Risou (Gale et al. 1996) and Col de Palluel (Gale et al. 2011) corroborated this pattern, but led their authors to the statement that the *A. briacensis* Zone remains an ambiguous unit, mostly characterized by what taxa are absent rather than by what taxa are present. This is especially

evident in the current analysis, which highlights a sharp diversity dropdown at the UAZ 8/9 boundary leading to a depauperate terminal Albian zone (see results). In this context, the index species *A. briacensis* is absent at the base of the UAZ 9 (i.e., the UA 21), while *Mortoniceras* and *O. puzosianum* have already disappeared. Therefore, this zone cannot be recognized by the FO of its eponymous species.

#### 4.2. Correlation of the UA zonation with the standard interval-based zonation for west northern Europe

Another major interval-based zonation has been proposed for northwestern Europe (i.e., England; Wiedmann and Owen 2001, Owen and Mutterlose 2006, Cooper and Owen 2011a, b, Gallois and Owen 2020), which is well-known to contain ammonite faunas with Boreal affinities during the Cretaceous ('Hoplitid Arctic–European province'; Fenner 2001, Amédéo and Robaszynski 2005, Lehmann et al. 2015). Overall, the two zonations correlate relatively well with both 9 zones/subzones, while the association-based zonation reach a two-fold resolution with 23 UAs (Fig. 3). However, there is a partial mismatch among some zones (e.g., UAZs 2–3 vs. the *H. orbignyi*, *H. binum*, and *H. choffati* subzones, and UAZs 5–6 vs. the *C. robustus* Subzone). Furthermore, similarly to southwestern Europe (see discussion above), our association-based analysis highlights that many index taxa have their range extending outside their eponym zone and often coexist such as *Hysterocheras orbignyi* and *H. binum* (Fig. 3). When comparing both zonations by focusing on the index taxa defining the interval zones, two major discrepancies between the two zonations can be highlighted.

First, although the *Hysterocheras varicosum* Zone fully correlates with the UAZs 2–3 (its index species ranging throughout these two UAZs), the three subzones of the *H. varicosum* Zone (*H. orbignyi*, *H. binum* and *H. choffati* subzones) cannot be directly correlated with UAZ 2 and UAZ 3. Indeed, *H. choffati* is a 'single-section' taxon, only occurring in the Upper Gault and Upper Greensand formations (England), and was not taken into account in our UA analysis. Nevertheless, the level containing *H. choffati* can be dated back to UA 7 (England level U4; see Appendix C); therefore, despite absence of its eponymous species in our analyzed data, the *H. choffati* subzone can be tentatively correlated with the upper part of the UAZ 3. Noteworthy, the UA 7 is characterized by a peculiar assemblage with the

restricted occurrence of several *Epihoplites* species (Fig. 1, Appendix C). Regarding the *H. binum* Subzone, the species has its FO in the UA 4, therefore within the UAZ 2. Thus, the base of this subzone does not correlate with the base of a UAZ. Then, regarding the *H. orbignyi* Subzone, the species has its FO in the UA 2, thus within the UAZ 1 (i.e., within the preceding *Dipoloceras cristatum* Zone). Altogether, although the index species of the three subzones have their FO in the expected order (*orbignyi* → *binum* → *choffati*), they do not match with the bases of the reconstructed UA-zones. Additionally, the fact that the biostratigraphic ranges of *H. binum* and *H. orbignyi* largely extend outside their eponymous interval zone (Fig. 3) could actually impede their use as interval index taxa.

Second, the *Mortoniceras inflatum* Zone correlates with three UA-zones (UAZs 4–6). However, the name of this zone in northwestern Europe is inopportune because the index species is largely restricted to the lower part of the zone and this zone only partially matches the southwestern zone based on the same index species (Fig. 3). Noteworthy, the *Callihoplites auritus* Subzone correlates particularly well with the UAZ 4, whereas this zone is poorly recognized in southwestern Europe (see above). The overlying *Callihoplites robustus* Subzone fully correlates with both UAZs 5–6. Again, *C. robustus* is only documented in England and therefore cannot be used as a reliable taxon for correlation. Nevertheless, this species is documented in association with *M. inflatum*, *C. tetragonus*, and *Cantabrigites minor* indicative of the upper part of the UAZ 5. It must be stressed that the interval of UAZs 5–6 is poorly documented in England. At that time, this area contains just a few assemblages predominated by endemic species of *Callihoplites*. For example, there is currently no evidence for the UAZ 6 (= *M. fallax* Zone; Fig. 2); *M. fallax* is actually documented in England but already with *M. rostratum*, thus indicating the overlying UAZ 7 and highlighting a late FO for *M. fallax* compared to southwestern Europe. This case clearly illustrates that association-based zones are more reliable for correlation than interval zones based on a single FO.

Finally, above the *C. robustus* Subzone, the interval-based zonation for northwestern Europe does not differ from that of southwestern Europe with the succession of *M. rostratum*, *M. perinflatum*, and *A. briacensis*, corresponding to the three UAZs 7–9 (Fig. 3). However, fewer UAs are recognized in England compared to SE France. This difference in resolution is probably induced by the state of data

available: in England only synthetic ranges among already defined biostratigraphic units are available, whereas in SE France bed-by-bed occurrence data are available. Only the latter case is able to produce high resolution biozonations and, therefore, are nowadays the recommended data type, not only for quantitative biostratigraphy and correlation, but also for palaeobiodiversity analyses (see Fan et al. 2020).

#### 4.3. About the *Vraconnian* substage

The position of the *Vraconnian* chronostratigraphic unit (uppermost Early Cretaceous) as an independent stage or a late Albian substage is still debated (see, e.g., Amédéo 2002, 2008 *contra* Scott 2009) with arguments mostly related to faunal changes and shortening of the very long Albian stage. Although the present work does not aim to close the debate, the application of the quantitative UA method allows to bring a few more elements to this discussion. According to Amédéo (2008), the base of the *Vraconnian* (*ca.* the historical *S. dispar* Zone) is marked by the FO of *Mortoniceras fallax*, which in this work correlates with the base of the UAZ 6 (i.e., the UA 12; Fig. 3). Noteworthy, the reconstructed late Albian ammonite diversity in western Europe based on the UA-zonation (Fig. 4) does not show any diversity drop and/or high turnover rates at UAZ 6; instead, the ammonite turnover and slight diversity decrease documented here occurred one UA-zone earlier (UA 9; Figs 1, 4, 5). Importantly, it is commonly recognized that a change of stage should be linked with a marked change of faunas. Yet, this is not the case for the proposed *Vraconnian* and, therefore, this constitutes an argument against its reinstatement as a stage. Furthermore, this UAZ6/*M. fallax* Zone is poorly documented through space and, thus, is not an excellent correlation marker (based on ammonite evidence).

#### 4.4. Late Albian ammonite palaeobiodiversity

The newly reconstructed quantitative biochronology of late Albian ammonites in western Europe enables investigating their palaeobiodiversity changes at a high-resolution. It highlights two different biotic events among ammonites: 1) a turnover not really associated with a diversity drop in the middle late Albian (UA 9; = *M. inflatum* Zone; Figs 1, 4, 5), and 2) a major and sharp diversity decrease during the latest Albian (UAZ 8/9 boundary; = *M. perinflatum*/*A. briacensis* zones boundary; Fig. 4). Although these two diversity events correspond to time intervals with a lower sampling in terms of available outcrops and collected ammonites, at least the second one is probably not an artefact. Interestingly, the depauperate state of the *A. briacensis* zone is already known (see Owen 1989, Gale et al. 1996, Wiedmann and Owen 2001), and this uppermost Albian ammonite diversity dropdown is concomitant with a well-known Oceanic Anoxic Event, namely the OAE1d. In Western Tethys, the latest Albian OAE1d is mainly characterized by the deposition of organic-rich sediments and carbon isotope fluctuations (Gale et al. 1996, Wilson and Norris 2001, Bornemann et al. 2005, Jenkyns 2010, Richey et al. 2018). Although the mechanisms responsible for OAEs have been strongly debated and are not yet definitely understood, there is no doubt that they significantly contributed to changes and evolution of the biological marine community, especially particularly in the planktic assemblages (Erbacher and Thurow 1997, Erbacher et al. 1998, Leckie et al. 2002, Giraud et al. 2003, Reboulet et al. 2005, Watkins et al. 2005). Therefore, this OAE1d also impacted nektonic communities as illustrated here with ammonites.

#### 4. Conclusions

The use of the unitary association method on a large dataset led to the construction of a quantitative biochronology constituted of 23 UAs (merged into 9 UA-zones to increase their geographical reproducibility) for the whole late Albian. We showed that the UA method enables accounting for and highlighting the range of actually all taxa, and not just a few selected index taxa whose ranges very often extend before and/or after their eponymous interval zone. The UA approach also enables tracing back

the possible origin of the conflicting stratigraphic occurrences. Besides, although the resolution between the quantitative association-based zonation and these two empirical interval-based zonations is almost similar at the zone/subzone, the quantitative UA method produces a more than two-fold higher resolution. Therefore, in our opinion, this work demonstrates that the UA method proved itself very appropriate and efficient for improving the ammonite biostratigraphy and biozonation of the late Albian in western Europe.

Furthermore, we correlated the UA-based biozonation with the two most classical ammonite zonations of southwestern and northwestern Europe. Overall, these correlate relatively well with the UA-based biozonation, although we could highlight major discrepancies often due to ranges of index species that extend outside their eponymous zones. All these discrepancies underline that it is better, if not mandatory, to establish a biozonation by accounting for as much data as possible (as done in this work) and not focusing on a single section to avoid missing zones due to local sedimentary/preservation hiatuses. Additionally, it may be risky to correlate using only the first occurrence (or the LO) of a single taxon for the very same reasons. Last but not least, in our opinion, trying to make the various species of *Mortoniceras* follow an anagenetic pattern (chronospecies) as done in previous analyses (e.g., Kennedy and Latil 2007, p. 457) to obtain a perfect succession of FOs is completely elusive, as underlined by the fact that many *Mortoniceras* species coexisted in time (if not in space; see Figs. 1, 3 and discussion above).

Finally, since biochronozones based on the principle of maximal association (such as the unitary associations) provide a very robust and reliable basis for counts of taxonomic richness, we were able to measure ammonite species richness through the late Albian in western Europe based on the reconstructed UA-biozonation (Fig. 4). We showed that the late Albian in Europe is marked by a major and sharp ammonite diversity decrease during the latest Albian (UAZ 8/9 boundary; = *M. perinflatum*/*A. briacensis* zones boundary), which is concomitant with the well-known Oceanic Anoxic Event OAE1d.

**Acknowledgments.** This paper is dedicated to the memory of H.G. Owen who significantly contributed to the knowledge of Cretaceous ammonites. We are deeply indebted to all colleagues who

helped collecting field data at Clansayes and Salazac, with a special mention for Benjamin Latutrie.

The two reviewers (Andy Gale and anonymous) are thanked for their comments and corrections.

## Figure captions.

**Fig. 1.** Range chart of the 115 studied ammonites among the reconstructed 24 unitary associations for the entire late Albian of Europe (see text for explanations).

**Fig. 2.** UA-based ammonite zonation of the late Albian and identification of the UAs in the studied European sections. Abbreviations: FO, first occurrence; LO, last occurrence.

**Fig. 3.** Correlation of the UA-based ammonite zonation (this study) of the European late Albian with the standard zonation of west southern Europe (Kennedy and Latil 2007) and of west northern Europe (Gallois and Owen 2020).

**Fig. 4.** Species richness of heteromorphic and monomorphic ammonites through the late Albian in western Europe based on the reconstructed UA-biozonation. Notably, the sharp diversity dropdown at the UAZ 8/9 boundary correlates with the spreading of the Oceanic Anoxic Event OAE1d (Breistroffer level).

**Fig. 5.** Species richness of each ammonite family through the late Albian in western Europe based on the reconstructed UA-biozonation. The sharp diversity dropdown in the UAZ 9 correlates with the Oceanic Anoxic Event OAE1d.

## References

- Abdelhady, A.A., Seuss, B., El-Dawy, M.H., Obaidalla, N.A., Mahfouz, K.H., & Wahed, S.A.A. (2018). The Unitary Association method in biochronology and its potential stratigraphic power between benthic and planktic organisms: A case study on foraminifers from Paleocene–Eocene strata of southern Egypt. – *Geobios*, 51, 259–268. <https://doi.org/10.1016/j.geobios.2018.06.005>
- Abdelhady, A.A., Farouk, S., Ahmad, F., Elamri, Z., & Al-Kahtany, K. (2021). Impact of the late Cenomanian sea-level rise on the south Tethyan coastal ecosystem in the Middle East (Jordan,



- 610 Egypt, and Tunisia): a quantitative eco-biostratigraphy approach. – *Palaeogeography*,  
611 *Palaeoclimatology, Palaeoecology*, 574, 110446.
- 612 Agterberg, F.P., & Gradstein, F.M. (1999). The RASC method for ranking and scaling of  
613 biostratigraphic events. – *Earth-Science Reviews*, 46, 1–25. [https://doi.org/10.1016/S0012-](https://doi.org/10.1016/S0012-8252(99)00007-0)  
614 [8252\(99\)00007-0](https://doi.org/10.1016/S0012-8252(99)00007-0)
- 615 Amédéo, F. (1992). L’Albien du bassin anglo-parisien: ammonites, zonation phylétique, séquences. –  
616 *Bulletin des Centres de Recherches Exploration-Production Elf-Aquitaine*, 16, 187–233.
- 617 Amédéo, F. (2002). Plaidoyer pour un étage Vraconnien entre l’Albien sensu stricto et le Cénomanién  
618 (système Crétacé). – *Académie Royale de Belgique, Classe des Sciences*, 4, 128 pp.
- 619 Amédéo, F. (2008). Support for a Vraconnian Stage between the Albian *sensu stricto* and the  
620 Cenomanian (Cretaceous System). – *Carnets de Géologie / Notebooks on Geology, Memoir*  
621 *2008/02*, 1–83. <https://doi.org/10.4267/2042/17063>
- 622 Amédéo, F. & Matrimon, B. (2014). L’étage Albien dans sa région-type, l’Aube (France): une synthèse  
623 dans un contexte sédimentaire global. – *Carnets de Géologie / Notebooks on Geology* 14(5),  
624 69–128.
- 625 Amédéo, F., & Robaszynski, F. (2000). La formation des argiles silteuses de Marcoules dans les  
626 sondages ANDRA du Gard rhodanien (SE France): La limite Albien terminal (“Vraconnien”)–  
627 Cénomanién au moyen des ammonites et comparaison avec les affleurements de Salazac. –  
628 *Géologie Méditerranéenne*, 27, 175–201. <https://doi.org/10.3406/geolm.2000.1675>
- 629 Amédéo, F., & Robaszynski, F. (2005). Corrélation des successions de l’Albien par les ammonites  
630 entre la Province Nord-Pacifique et les Provinces européenne et arctique du Domaine boréal:  
631 zonation, eustatisme et paléobiogéographie. – *Geobios*, 38, 585–607.  
632 <https://doi.org/10.1016/j.geobios.2004.04.004>
- 633 Amédéo, F., & Robaszynski, F. (2008). Zones d’ammonites et de foraminifères du Vraconnien au  
634 Turonien : Une comparasion [sic] entre les domaines boréal et téhysien (NW Europe / Tunisie  
635 centrale). – *Carnets de Géologie / Notebooks on Geology, Note Brève 2008/02-fr*, 6–10.
- 636 Baumgartner, P.O. (1984). Comparison of unitary associations and probabilistic ranking and scaling as

- 637 applied to Mesozoic radiolarians. – *Computer and Geosciences*, 10, 167–183.  
638 [https://doi.org/10.1016/0098-3004\(84\)90015-3](https://doi.org/10.1016/0098-3004(84)90015-3)
- 639 Bjerrum, C.J., Bendtsen, J., & Legarth, J.J.F. (2006). Modeling organic carbon burial during sea level  
640 rise with reference to the Cretaceous. – *Geochemistry Geophysics Geosystems*, 7 (5), Q05008.  
641 <https://doi.org/10.1029/2005GC001032>
- 642 Bodin, S., Meissner, P., Janssen, N.M., Steuber, T., & Mutterlose, J. (2015). Large igneous provinces  
643 and organic carbon burial: Controls on global temperature and continental weathering during  
644 the Early Cretaceous. – *Global and Planetary Change*, 133, 238–253.  
645 <https://doi.org/10.1016/j.gloplacha.2015.09.001>
- 646 Bornemann, A., Pross, J., Reichelt, K., Herrle, J.O., Hemleben, C., & Mutterlose, J. (2005).  
647 Reconstruction of short-term palaeoceanographic changes during the formation of the Late  
648 Albian ‘Niveau Breistroffer’ black shales (Oceanic Anoxic Event 1d, SE France). – *Journal of*  
649 *the Geological Society*, 162, 623–639. <https://doi.org/10.1144/0016-764903-171>
- 650 Boulard, C. (1993). Biochronologie quantitative: concepts, methodes et validité. – *Documents des*  
651 *Laboratoires de Géologie de Lyon*, 128, 1–259. [https://www.persee.fr/doc/geoly\\_0750-](https://www.persee.fr/doc/geoly_0750-6635_1993_mon_128_1)  
652 [6635\\_1993\\_mon\\_128\\_1](https://www.persee.fr/doc/geoly_0750-6635_1993_mon_128_1)
- 653 Bréhéret, J.G. (1997). L’Aptien et l’Albien de la Fosse Vocontienne (des bordures au bassin).  
654 Evolution de la sédimentation et renseignements sur les événements anoxiques. – *Publication de*  
655 *la Société Géologique du Nord*, 25, 1–644.
- 656 Breistroffer, M. (1936). Les subdivisions du Vraconien dans le Sud-Est de la France. – *Bulletin de la*  
657 *Société Géologique de France*, 5(6), 63–68.
- 658 Breistroffer, M. (1940a). Révision des ammonites du Vraconien de Salazac (Gard) et considérations  
659 générales sur ce sous-étage albien. – *Travaux du Laboratoire de Géologie de l’Université de*  
660 *Grenoble*, 22, 101 pp.
- 661 Breistroffer, M. (1940b). Sur la découverte de *Knemiceras* aff. *saadense* Thom. et Per. sp. dans le  
662 Vraconien de Salazac (Gard). – *Compte Rendu sommaire des Séances de la Société Géologique*  
663 *de France*, 8, 87–89.

- 664 Breistroffer, M. (1946). Sur l'âge exact des grès verts de Cambridge (Angleterre). – *Compte Rendu*  
665 *sommaire des Séances de la Société Géologique de France*, 15, 309–312.
- 666 Breistroffer, M. (1947). Sur les zones d'ammonites dans l'Albien de France et d'Angleterre. – *Travaux*  
667 *du Laboratoire de Géologie de la Faculté des Sciences de Grenoble*, 26, 17–104.
- 668 Brühwiler, T., Bucher, H., Brayard, A., & Goudemand, N. (2010). High-resolution biochronology and  
669 diversity dynamics of the Early Triassic ammonoid recovery: the Smithian faunas of the  
670 Northern Indian Margin. – *Palaeogeography, Palaeoclimatology, Palaeoecology*, 297, 491–  
671 501.
- 672 Bujtor, L., (2010). Systematics, phylogeny and homeomorphy of the Engonoceratidae Hyatt, 1900  
673 (Ammonoidea, Cretaceous) and revision of *Engonoceras duboisi* Latil, 1989. – *Carnets de*  
674 *Géologie/Notebooks on Geology*, 2010/08 (CG2010\_A00), 31 p.
- 675 Chen, Y., Richoz, S., Krystyn, L., & Zhang, Z. (2019). Quantitative stratigraphic correlation of  
676 Tethyan conodonts across the Smithian–Spathian (Early Triassic) extinction event. – *Earth-*  
677 *Science Reviews*, 195, 37–51. <https://doi.org/10.1016/j.earscirev.2019.03.004>
- 678 Cody, R.D., Levy, R.H., Harwood, D.M., & Sadler, P.M. (2008). Thinking outside the zone: high-  
679 resolution quantitative diatom biochronology for the Antarctic Neogene. – *Palaeogeography*  
680 *Palaeoclimatology Palaeoecology*, 260, 92–121. <https://doi.org/10.1016/j.palaeo.2007.08.020>
- 681 Cooper, M.R. and Kennedy, W.J. (1977). A revision of the Baculitidae of the Cambridge Greensand. –  
682 *Neues Jahrbuch für Geologie und Paläontologie, Monatshefte*, 1977, 641–658.
- 683 Cooper, M.R. and Kennedy, W.J. (1987). A revision of the Puzosiinae (Cretaceous ammonites) of the  
684 Cambridge Greensand. – *Neues Jahrbuch für Geologie und Paläontologie, Abhandlungen*, 174,  
685 105–121.
- 686 Cooper, M.R. and Owen, H.G. (2011a). Evolutionary relationships within Hoplitidae (Cretaceous  
687 Ammonoidea). – *Neues Jahrbuch für Geologie und Paläontologie, Abhandlungen*, 261, 337–  
688 351.
- 689 Cooper, M.R., Owen, H.G., (2011b). The phylogeny and classification of primitive Placenticeratidae  
690 (Cretaceous Hoplitina, Hoplitoidea). – *Neues Jahrbuch für Geologie und Paläontologie*,

- 691 *Abhandlungen* 260, 331–342.
- 692 Delanoy, G., & Latil, J.L. (1988). Découverte d'un nouveau gisement albien dans les environs de Drap  
693 (Alpes-Maritimes, France) et description d'une riche ammonitofaune d'âge Albien terminal. –  
694 *Geobios*, 21, 749–771. [https://doi.org/10.1016/S0016-6995\(88\)80092-5](https://doi.org/10.1016/S0016-6995(88)80092-5)
- 695 Dommergues, J.L., & Meister, C. (1987). La biostratigraphie des ammonites du Carixien (Jurassique  
696 inférieur) d'Europe occidentale: un test de la méthode des associations unitaires. – *Eclogae*  
697 *geologicae Helvetiae*, 80, 919–938. <http://doi.org/10.5169/seals-166033>
- 698 Erbacher, J., & Thürow, J. (1997). Influence of oceanic anoxic events on the evolution of mid-  
699 Cretaceous radiolaria in the North Atlantic and western Tethys. – *Marine Micropaleontology*,  
700 30, 139–158. [https://doi.org/10.1016/S0377-8398\(96\)00023-0](https://doi.org/10.1016/S0377-8398(96)00023-0)
- 701 Erbacher, J., Gerth, W., Schmiedl, G., & Hemleben, C. (1998). Benthic foraminiferal assemblages of  
702 late Aptian-early Albian black shale intervals in the Vocontian Basin, SE France. – *Cretaceous*  
703 *Research*, 19, 805–826. <https://doi.org/10.1006/cres.1998.0134>
- 704 Escarguel, G., & Bucher, H. (2004). Counting taxonomic richness from discrete biochronozones of  
705 unknown duration: a simulation. – *Palaeogeography Palaeoclimatology Palaeoecology*, 202,  
706 181–208. [https://doi.org/10.1016/S0031-0182\(03\)00630-8](https://doi.org/10.1016/S0031-0182(03)00630-8)
- 707 Fan, J.X., Shen, S.Z., Erwin, D.H., Sadler, P.M., MacLeod, N., Cheng, Q.M., Hou, X.D., Yang, J.,  
708 Wang, X.D., Wang, Y., Zhang, H., Chen, X., Li, G.X., Zhang, Y.C., Shi, Y.K., Yuan, D.X.,  
709 Chen, Q., Zhang, L.N., Li, C., & Zhao, Y.Y. (2020). A high-resolution summary of Cambrian to  
710 Early Triassic marine invertebrate biodiversity. – *Science*, 367 (6475), 272–277.  
711 <https://doi.org/10.1126/science.aax4953>
- 712 Fenner, J. (2001). Middle and Late Albian geography, oceanography, and climate and the setting of  
713 the Kirchrode I and II borehole sites. – *Palaeogeography Palaeoclimatology Palaeoecology*,  
714 174, 5–32. [https://doi.org/10.1016/S0031-0182\(01\)00285-1](https://doi.org/10.1016/S0031-0182(01)00285-1)
- 715 Föllmi, K. B. (2012). Early Cretaceous life, climate and anoxia. – *Cretaceous Research*, 35, 230–257.
- 716 Gale, A.S., Kennedy, W.J., Burnett, J.A., Caron, M., & Kidd, B.E. (1996). The Late Albian to Early  
717 Cenomanian succession at Mont Risou near Rosans (Drôme, SE France): an integrated study

- (ammonites, inoceramids, planktonic foraminifera, nannofossils, oxygen and carbon isotopes). – *Cretaceous Research*, 17, 515–606. <https://doi.org/10.1006/cres.1996.0032>
- Gale, A.S., Bown, P., Caron, M., Crampton, J., Crowhurst, S.J., Kennedy, W.J., Petrizzo, M.R., & Wray, D.S. (2011). The uppermost Middle and Upper Albian succession at the Col de Palluel, Hautes-Alpes, France: An integrated study (ammonites, inoceramid bivalves, planktonic foraminifera, nannofossils, geochemistry, stable oxygen and carbon isotopes, cyclostratigraphy). – *Cretaceous Research*, 32, 59–130. <https://doi.org/10.1016/j.cretres.2010.10.004>
- Gale, A.S., Mutterlose, J., Batenburg, S., Gradstein, F.M., Agterberg, F.P., Ogg, J.G., & Petrizzo, M.R. (2020). The Cretaceous Period. In F.M. Gradstein, J.G. Ogg, M.D. Schmitz, G.M. Ogg (Eds.), *Geologic Time Scale 2020* (pp. 1023–1086). Elsevier. <https://doi.org/10.1016/B978-0-12-824360-2.00027-9>
- Galfetti, T., Bucher, H., Ovtcharova, M., Schaltegger, U., Brayard, A., Brühwiler, T., Goudemand, N., Weissert, H., Hochuli, P. A., Cordey, F., & Guodun, K. (2007a). Timing of the Early Triassic carbon cycle perturbations inferred from new U–Pb ages and ammonoid biochronozones. – *Earth and Planetary Science Letters*, 258(3), 593–604.
- Galfetti, T., Bucher, H., Brayard, A., Hochuli, P. A., Weissert, H., Guodun, K., Atudorei, V., & Guex, J. (2007b). Late Early Triassic climate change: insights from carbonate carbon isotopes, sedimentary evolution and ammonoid paleobiogeography. – *Palaeogeography, Palaeoclimatology, Palaeoecology*, 243(3-4), 394–411.
- Gallois, R., & Owen, H. (2020). The stratigraphy of the Cretaceous (Albian stage) Gault and Upper Greensand formations: Dorset to Buckinghamshire and the western Weald, UK. – *Proceedings of the Geologists' Association*, 131(3-4), 360–382.
- Galster, F., Guex, J., & Hammer, O. (2010). Neogene biochronology of Antarctic diatoms: a comparison between two quantitative approaches, CONOP and UAgaph. – *Palaeogeography, Palaeoclimatology, Palaeoecology*, 285, 237–247. <https://doi.org/10.1016/j.palaeo.2009.11.015>
- Giraud, F., Olivero, D., Baudin, F., Reboulet, S., Pittet, B., & Proux, O. (2003). Minor changes in surface-water fertility across the oceanic anoxic event 1d (latest Albian, SE France) evidenced

- 745 by calcareous nannofossils. – *International Journal of Earth Sciences*, 92, 267–284.
- 746 <https://doi.org/10.1007/s00531-003-0319-x>
- 747 Guex, J. (1977). Une nouvelle méthode d'analyse biochronologique. – *Bulletin de la Société vaudoise*
- 748 *des Sciences naturelles*, 73, 309–322.
- 749 Guex, J. (Ed.), (1991). *Biochronological correlations*. Springer.
- 750 Guex, J., Schoene, B., Bartolini, A., Spangenberg, J., Schaltegger, U., O'Dogherty, L., Taylor, D.,
- 751 Bucher, H., & Atudorei, V. (2012). Geochronological constraints on post-extinction recovery of
- 752 the ammonoids and carbon cycle perturbations during the Early Jurassic. – *Palaeogeography*
- 753 *Palaeoclimatology Palaeoecology*, 346, 1–11. <https://doi.org/10.1016/j.palaeo.2012.04.030>
- 754 Guex, J., Galster, F., & Hammer, Ø. (Eds.), (2016). *Discrete biochronological time scales*. Springer.
- 755 <https://doi.org/10.1007/978-3-319-21326-2>
- 756 Hammer, Ø., Harper, D.A.T., & Ryan, P.D. (2001). PAST: paleontological statistics software package
- 757 for education and data analysis. – *Palaeontologia electronica*, 4(1), 9. [https://palaeo-](https://palaeo-electronica.org/2001_1/past/issue1_01.htm)
- 758 [electronica.org/2001\\_1/past/issue1\\_01.htm](https://palaeo-electronica.org/2001_1/past/issue1_01.htm)
- 759 Haq, B.U., Hardenbol, J., & Vail, P.R. (1987). Chronology of fluctuating sea levels since the Triassic.
- 760 – *Science*, 235 (4793), 1156–1167. <https://doi.org/10.1126/science.235.4793.1156>
- 761 Hay, W.W., & Southam, J.R. (1978). Quantifying biostratigraphic correlation. – *Annual Review of*
- 762 *Earth and Planetary Sciences*, 6, 353–375.
- 763 <https://doi.org/10.1146/annurev.ea.06.050178.002033>
- 764 Hébert, E. and Munier-Chalmas, E.P.A. (1875). Fossiles du bassin d'Uchaux. – *Annales des Sciences*
- 765 *Géologiques, Paris*, 6, 113–132.
- 766 Jacob, C. (1905). Étude sur les ammonites et sur l'horizon stratigraphique du gisement de Clansayes. –
- 767 *Bulletin de la Société Géologique de France*, 5, 399–432.
- 768 Jacob, C. (1907). Études paléontologiques et stratigraphiques sur la partie moyenne des terrains
- 769 crétacés dans les Alpes Françaises et les régions voisines, 314 pp. Typographie et Litographie
- 770 Allier Frères; Grenoble.
- 771 Jattiot, R., Bucher, H., Brayard, A., Brosse, M., Jenks, J. F., & Bylund, K. G. (2017). Smithian

- 772 ammonoid faunas from northeastern Nevada: implications for Early Triassic biostratigraphy and  
773 correlation within the western USA basin. – *Palaeontographica, Abteilung A: Palaeozoology-  
774 Stratigraphy*, 309(1-4), 1–89.
- 775 Jattiot, R., Lehmann, J., Latutrie, B., Vuarin, P., Tajika, A., & Vennin, E. (2021). Reappraisal of the  
776 latest Albian (*Mortoniceras fallax* Zone) cephalopod fauna from the classical Salazac locality  
777 (Gard, southeastern France). – *Geobios*, 64, 1–46. <https://doi.org/10.1016/j.geobios.2021.01.001>
- 778 Jattiot, R., Lehmann, J., Latutrie, B., Tajika, A., Vennin, E., Vuarin, P., Brayard, A., Fara, E., &  
779 Trincal, V. (2022). Upper upper Albian (*Mortoniceras rostratum* Zone) cephalopods from  
780 Clansayes (Drôme, south-eastern France). – *Acta Geologica Polonica*, 72, 187–233.  
781 <https://doi.org/10.24425/agp.2021.139308>
- 782 Jenkyns, H.C. (2010). Geochemistry of oceanic anoxic events. – *Geochemistry Geophysics  
783 Geosystems*, 11 (3), Q03004. <https://doi.org/10.1029/2009GC002788>
- 784 Joly, B., & Delamette, M. (2008). Les Phylloceratoidea (Ammonoidea) aptiens et albiens du bassin  
785 vocontien (Sud-Est de la France). – *Carnets de Géologie / Notebooks on Geology*, 2008/04, 60  
786 pp.
- 787 Kennedy, W.J., (1970). A correlation of the uppermost Albian and the Cenomanian of south-west  
788 England. – *Proceedings of the Geologists' Association*, 81, 613–677.
- 789 Kennedy, W.J., & Delamette, M. (1994a). *Neophlycticeras* Spath, 1922 (Ammonoidea) from the  
790 Upper Albian of Ain, France. – *Neues Jahrbuch für Geologie und Paläontologie,  
791 Abhandlungen*, 191(1), 1–24.
- 792 Kennedy, W.J., & Delamette, M. (1994b). Lyelliceratidae and Flickiidae (Ammonoidea) from the  
793 Upper Albian of the Helvetic shelf (western Alps, France and Switzerland). – *Journal of  
794 Paleontology*, 68, 1263–1284.
- 795 Kennedy, W.J. (2004). Ammonites from the Pawpaw Shale (Upper Albian) in northeast Texas. –  
796 *Cretaceous Research*, 25(6), 865–905.
- 797 Kennedy, W.J., & Latil, J.L. (2007). The Upper Albian ammonite succession in the Montlaux section,  
798 Hautes-Alpes, France. – *Acta Geologica Polonica*, 57, 453–478.



- 799 <https://geojournals.pgi.gov.pl/agp/article/view/9808>
- 800 Kennedy, W.J., & Machalski, M. (2015). A late Albian ammonite assemblage from the mid-  
801 Cretaceous succession at Annopol, Poland. – *Acta Geologica Polonica*, 65(4), 545–553.
- 802 Kennedy, W.J., Cobban, W.A., Gale, A.S., Hancock, J.M., & Landman, N.H. (1998). Ammonites  
803 from the Weno limestone (Albian) in northeast Texas. – *American Museum Novitates*, 3236, 1–  
804 46. <http://hdl.handle.net/2246/3243>
- 805 Kennedy, W.J., Gale, A.S., Bown, P.R., Caron, M., Davey, R.J., Gröcke, D., & Wray, D.S. (2000).  
806 Integrated stratigraphy across the Aptian-Albian boundary in the Marnes Bleues, at the Col de  
807 Pré-Guittard, Arnayon (Drôme), and at Tartonne (Alpes-de-Haute-Provence), France: a  
808 candidate Global Boundary Stratotype Section and Boundary Point for the base of the Albian  
809 Stage. – *Cretaceous Research*, 21(5), 591–720.
- 810 Kennedy, W. J., Gale, A. S., Lees, J. A., & Caron, M. (2004). The global boundary stratotype section  
811 and point (GSSP) for the base of the Cenomanian Stage, Mont Risou, Hautes-Alpes, France. –  
812 *Episodes*, 27(1), 21–32.
- 813 Kennedy, W.J., Jagt, J.W.M., Amédéo, F., & Robaszynski, F. (2008). The late Late Albian  
814 (*Mortoniceras fallax* Zone) cephalopod fauna from the Bracquegnies formation at Strépy-Thieu  
815 (Hainaut, southern Belgium). – *Geologica Belgica*, 11, 35–69. [https://popups.uliege.be/1374-](https://popups.uliege.be/1374-8505/index.php?id=2401)  
816 [8505/index.php?id=2401](https://popups.uliege.be/1374-8505/index.php?id=2401)
- 817 Kennedy, W.J., Gale, A.S., Huber, B.T., Petrizzo, M.R., Bown, P., Barchetta, A., & Jenkyns, H.C.  
818 (2014). Integrated stratigraphy across the Aptian/Albian boundary at Col de Pré-Guittard  
819 (southeast France): A candidate Global Boundary Stratotype Section. – *Cretaceous Research*,  
820 51, 248–259.
- 821 Kennedy, W.J., Gale, A.S., Huber, B.T., Petrizzo, M.R., Bown, P., Barchetta, A., & Jenkyns, H.C.  
822 (2017). The Global Boundary Stratotype Section and Point (GSSP) for the base of the Albian  
823 Stage, of the Cretaceous, the Col de Pré-Guittard section, Arnayon, Drôme, France. – *Episodes*,  
824 40(3), 177–188.
- 825 Latil, J.L. (1989). Les genres *Engonoceras* Neumayr & Uhlig, 1881 et *Hypengonoceras* Spath, 1922



- 826 dans l'Albien supérieur (Z. à Dispar) de Salazac, Gard, France. – *Revue de Paléobiologie*, 8(1),  
827 51–63.
- 828 Latil, J.L. (1994). The Dispar Zone in South-East France and comments about the biozonation of  
829 Albian in the Tethyan realm: biostratigraphy and paleontology (Ammonites). – *Géologie Alpine*,  
830 *Mémoire H.S.*, 20, 67–111.
- 831 Latil, J.L., Jaillard, E., Bardet, N., Raisossadat, N., & Vincent, P. (2021). The Albian-Cenomanian  
832 transition in a shelf-basin transect: Biostratigraphy, sedimentology and paleontology of Jebel  
833 Mghila, Central Tunisia. – *Cretaceous Research*, 124, 104809.  
834 <https://doi.org/10.1016/j.cretres.2021.104809>
- 835 Leckie, R.M., Bralower, T.J., & Cashman, R. (2002). Oceanic anoxic events and plankton evolution:  
836 Biotic response to tectonic forcing during the mid-Cretaceous. – *Paleoceanography*, 17 (3).  
837 <https://doi.org/10.1029/2001PA000623>
- 838 Lehmann, J. (2011). Ammonite biostratigraphy and correlation of Middle/Late Albian drilling cores in  
839 the Hannover area (northern Germany). – *Newsletters on Stratigraphy*, 44, 123–135.  
840 <https://doi.org/10.1127/0078-0421/2011/0008>
- 841 Lehmann, J. (2015). Ammonite biostratigraphy of the Cretaceous – An overview. In C. Klug, D. Korn,  
842 K. De Baets, I. Kruta, & R.H. Mapes (Eds.), *Ammonoid Paleobiology: From macroevolution to*  
843 *paleogeography* (pp. 403–429). Dordrecht, Springer. [https://doi.org/10.1007/978-94-017-9633-](https://doi.org/10.1007/978-94-017-9633-0_15)  
844 [0\\_15](https://doi.org/10.1007/978-94-017-9633-0_15)
- 845 Lehmann, J., Friedrich, O., Luppold, F.W., Weiß, W., & Erbacher, J. (2007). Ammonites and  
846 associated macrofauna from around the Middle/Upper Albian boundary of the Hannover-Lahe  
847 core, northern Germany. – *Cretaceous Research*, 28, 719–742.
- 848 Lehmann, J., Tröger, K.-A., & Owen, H.G. (2008). Ammonites and associated macrofauna from the  
849 early Late Albian of the Zippelsförde 1/64 core, NE-Germany. – *Acta Geologica Polonica*, 58,  
850 437–453.
- 851 Lehmann, J., Ifrim, C., Bulot, L., & Frau, C. (2015). Paleobiogeography of Early Cretaceous  
852 ammonoids. In C. Klug, D. Korn, K. De Baets, I. Kruta, & R.H. Mapes (Eds.), *Ammonoid*

- 853 *Paleobiology: From macroevolution to paleogeography* (pp. 229–257). Dordrecht, Springer.  
854 [https://doi.org/10.1007/978-94-017-9633-0\\_9](https://doi.org/10.1007/978-94-017-9633-0_9)
- 855 Leu, M., Bucher, H., Vennemann, T., Bagherpour, B., Ji, C., Brosse, M., & Goudemand, N. (2022). A  
856 Unitary Association-based conodont biozonation of the Smithian–Spathian boundary (Early  
857 Triassic) and associated biotic crisis from South China. – *Swiss Journal of Palaeontology*, 141,  
858 19. <https://doi.org/10.1186/s13358-022-00259-x>
- 859 Leu, M., Bucher, H., Baud, A., Vennemann, T., Luz, Z., Hautmann, M., & Goudemand, N. (2023). An  
860 expanded Smithian–Spathian (Lower Triassic) boundary from a reefal build-up record in Oman:  
861 implications for conodont taxonomy, high-resolution biochronology and the carbon isotope  
862 record. – *Papers in Palaeontology*, 9(1), e1481. <https://doi.org/10.1002/spp2.1481>
- 863 Littler, K., Robinson, S.A., Bown, P.R., Nederbragt, A.J., & Pancost, R.D. (2011). High sea-surface  
864 temperatures during the Early Cretaceous Epoch. – *Nature Geoscience*, 4(3), 169–172.  
865 <https://doi.org/10.1038/ngeo1081>
- 866 Lopez-Horgue, M.A., Owen, H.G., Aranburu, A., Fernández-Mendiola, P.A., & García-Mondéjar, J.  
867 (2009). Early late Albian (Cretaceous) of the central region of the Basque-Cantabrian Basin,  
868 northern Spain: biostratigraphy based on ammonites and orbitolinids. – *Cretaceous Research*,  
869 30, 385–400. <https://doi.org/10.1016/j.cretres.2008.08.001>
- 870 Monnet, C., Brayard, A., & Bucher, H. (2015). Ammonoids and quantitative biochronology – a  
871 Unitary Association perspective. In C. Klug, D. Korn, K. De Baets, I. Kruta, & R.H. Mapes  
872 (Eds.), *Ammonoid Paleobiology: From macroevolution to paleogeography* (pp. 277–298).  
873 Dordrecht, Springer. [https://doi.org/10.1007/978-94-017-9633-0\\_11](https://doi.org/10.1007/978-94-017-9633-0_11)
- 874 Monnet, C., & Bucher, H. (1999). Biochronologie quantitative (associations unitaires) des faunes  
875 d’ammonites du Cénomanién du Sud-Est de la France. – *Bulletin de la Société géologique de*  
876 *France*, 170, 599–610.
- 877 Monnet, C., & Bucher, H. (2002). Cenomanian (early Late Cretaceous) ammonoid faunas of Western  
878 Europe. Part I: biochronology (unitary associations) and diachronism of datums. – *Eclogae*  
879 *geologicae Helvetiae*, 95, 57–73. <https://doi.org/10.5169/seals-168946>

- 880 Monnet, C., & Bucher, H. (2007). Ammonite-based correlations in the Cenomanian–lower Turonian  
881 of north-west Europe, central Tunisia and the Western Interior (North America). – *Cretaceous*  
882 *Research*, 28, 1017–1032. <https://doi.org/10.1016/j.cretres.2007.01.007>
- 883 Monnet, C., Klug, C., Goudemand, N., De Baets, K., & Bucher, H. (2011). Quantitative  
884 biochronology of Devonian ammonoids from Morocco and proposals for a refined unitary  
885 association method. – *Lethaia*, 44, 469–489. <https://doi.org/10.1111/j.1502-3931.2010.00256.x>
- 886 Monnet, C., De Baets, K., & Yacobucci, M.M. (2015). Buckman’s rules of covariation. In C. Klug, D.  
887 Korn, K. De Baets, I. Kruta, & R.H. Mapes (Eds.), *Ammonoid Paleobiology: From*  
888 *macroevolution to paleogeography* (pp. 67–94). Dordrecht, Springer.  
889 [https://doi.org/10.1007/978-94-017-9633-0\\_4](https://doi.org/10.1007/978-94-017-9633-0_4)
- 890 Owen, H.G. (1975). The stratigraphy of the Gault and Upper Greensand of the Weald. – *Proceedings*  
891 *of the Geologists’ Association*, 86, 475–498.
- 892 Owen, H.G. (1976). The stratigraphy of the Gault and Upper Greensand of the Weald. –  
893 *Proceedings of the Geologists’ Association*, 86, 475–498.
- 894 Owen, H.G. (1984a). The Albian stage: European province chronology and ammonite zonation. –  
895 *Cretaceous Research*, 5(4), 329–344.
- 896 Owen, H.G. (1984b). Albian stage and substage boundaries. – *Bulletin of the Geological Society of*  
897 *Denmark*, 33, 183–189.
- 898 Owen, H.G. (1989). Late Albian (*Stoliczkaia dispar* Zone) ammonites from Misburg, Hannover. –  
899 *Geologisches Jahrbuch*, A113, 373–395.
- 900 Owen, H.G. (1996). Boreal and Tethyan late Aptian to late Albian ammonite zonation and  
901 palaeobiogeography. – *Mitteilungen aus dem Geologisch-Paläontologischen Institut der*  
902 *Universität Hamburg*, 77, 461–481.
- 903 Owen, H.G. (1999). Correlation of Albian European and Tethyan ammonite zonations and the  
904 boundaries of the Albian Stage and substages: some comments. – *Scripta Geologica, special*  
905 *issue 3*, 129–149.
- 906 Owen, H. G. (2012). The Gault Group (Early Cretaceous, Albian), in East Kent, SE England; its

- 907 lithology and ammonite biozonation. – *Proceedings of the Geologists' Association*, 123(5), 742–  
908 765.
- 909 Owen, H. G., & Mutterlose, J. (2006). Late Albian ammonites from offshore Suriname: implications  
910 for biostratigraphy and palaeobiogeography. – *Cretaceous Research*, 27(6), 717–727.
- 911 Pálffy, J., & Vörös, A. (1998). Quantitative ammonoid biochronological assessment of the Anisian –  
912 Ladinian (Middle Triassic) stage boundary proposals. – *Albertiana*, 21, 19–26.
- 913 Pálffy, J., Parrish, R. R., & Smith, P. L. (1997). A U–Pb age from the Toarcian (Lower Jurassic) and its  
914 use for time scale calibration through error analysis of biochronologic dating. *Earth and*  
915 *Planetary Science Letters*, 146(3–4), 659–675.
- 916 Pálffy, J., Parrish, R. R., David, K., & Vörös, A. (2003). Mid-Triassic integrated U–Pb geochronology  
917 and ammonoid biochronology from the Balaton Highland (Hungary). – *Journal of the*  
918 *Geological Society*, 160(2), 271–284.
- 919 Petrizzo, M.R., Huber, B.T., Gale, A.S., Barchetta, A., & Jenkyns, H.C. (2012). Abrupt planktic  
920 foraminiferal turnover across the Niveau Kilian at Col de Pre-Guittard (Vocontian Basin,  
921 southeast France): new criteria for defining the Aptian/Albian boundary. – *Newsletters on*  
922 *Stratigraphy*, 45, 55–74.
- 923 Pucéat, E., Lécuyer, C., Sheppard, S.M., Dromart, G., Reboulet, S., & Grandjean, P. (2003). Thermal  
924 evolution of Cretaceous Tethyan marine waters inferred from oxygen isotope composition of  
925 fish tooth enamels. – *Paleoceanography*, 18 (2). <https://doi.org/10.1029/2002PA000823>
- 926 Reboulet, S., Giraud, F., & Proux, O. (2005). Ammonoid abundance variations related to changes in  
927 trophic conditions across the Oceanic Anoxic Event 1d (Latest Albian, SE France). – *Palaios*,  
928 20, 121–141. <https://doi.org/10.2110/palo.2003.p03-104>
- 929 Reboulet, S., Szives, O., Aguirre-Urreta, B., Barragán, R., Company, M., Frau, C., Kakabadze, M.V.,  
930 Klein, J., Moreno-Bedmar, J.A., Lukeneder, A., Pictet, A., Ploch, I., Raisossadat, S.N., Vašíček,  
931 Z., Baraboshkin, E.J., & Mitta, V.V. (2018). Report on the 6th International Meeting of the  
932 IUGS Lower Cretaceous Ammonite Working Group, the Kilian Group (Vienna, Austria, 20th  
933 August 2017). – *Cretaceous Research*, 91, 100–110.

- 934 Renevier, E. (1868). Notices géologiques et paléontologiques sur les Alpes Vaudoises et les régions  
935 environnantes. V. Complément de la faune de Cheville. – *Bulletin de la Société Vaudoise des*  
936 *Sciences Naturelles, Lausanne*, 9(58), 389–482.
- 937 Renz, O. (1968). Die Ammonoidea im Stratotyp des Vraconnien bei Sainte-Croix (Kanton Waadt). –  
938 *Schweizerische Paläontologische Abhandlungen*, 87, 99 pp.
- 939 Renz, O., & Luterbacher, H. (1965). Die Mittlere Kreide von La Vraconne bei Ste-Croix (Kt. Waadt).  
940 – *Bulletin der Vereinigung Schweizerischer Petroleum-Geologen und Ingenieure*, 31(81), 76–  
941 101.
- 942 Richey, J.D., Upchurch, G.R., Montañez, I.P., Lomax, B.H., Suarez, M.B., Crout, N.M.J., Joeckel,  
943 R.M., Ludvigson, G.A., & Smith, J.J. (2018). Changes in CO<sub>2</sub> during Ocean Anoxic Event 1d  
944 indicate similarities to other carbon cycle perturbations. – *Earth and Planetary Science Letters*,  
945 491, 172–182. <https://doi.org/10.1016/j.epsl.2018.03.035>
- 946 Robaszynski, F., Amédéo, F., González-Donoso, J. M., & Linares, D. (2007). Les bioévénements de la  
947 limite Albien (Vraconnien)–Cénomaniens aux marges nord et sud de la Téthys (SE de la France  
948 et Tunisie centrale). – *Carnets de Géologie / Notebooks on Geology, Memoir 2007/02*, 3–15.
- 949 Robaszynski, F., Amédéo, F., González-Donoso J.M., & Linares, D. (2008). The Albien  
950 (Vraconnian)–Cenomanian boundary at the western Tethyan margins (Central Tunisia and  
951 southeastern France). – *Bulletin de la Société Géologique de France*, 179(3), 245–266.
- 952 Sadler, P.M. (2004). Quantitative biostratigraphy – achieving finer resolution in global correlation. –  
953 *Annual Review of Earth and Planetary Sciences*, 32, 187–213.  
954 <https://doi.org/10.1146/annurev.earth.32.101802.120428>
- 955 Savary, J., & Guex, J. (1991). BioGraph: un nouveau programme de construction des corrélations  
956 biochronologiques basées sur les associations unitaires. – *Bulletin de la Société vaudoise des*  
957 *Sciences naturelles*, 80, 317–340.
- 958 Savary, J., & Guex, J. (1999). Discrete biochronological scales and unitary associations: description of  
959 the BioGraph computer program. – *Mémoires de Géologie (Lausanne)*, 34, 1–281.
- 960 Schlanger, S.O., & Jenkyns, H.C. (1976). Cretaceous oceanic anoxic events: causes and consequences.

- 961 – *Geologie en Mijnbouw*, 55, 179–184.
- 962 Scholz, G. (1973). Sur l'âge de la faune d'ammonites au Château près de St-Martin-en-Vercors  
963 (Drôme) et quelques considérations sur l'évolution des Turrilitidés et des Hoplitidés vracono-  
964 cénomaniens. – *Géologie Alpine*, 49, 119–129.
- 965 Scholz, G. (1979). Die Ammoniten des Vracon (Oberalb, *Dispar*-Zone) des Bakony-Gebirges  
966 (Westungarn) und eine Revision der wichtigsten Vracon-arten der Westmediterranen  
967 Faunenprovinz. – *Palaeontographica*, 165, 1–136.
- 968 Scott, R.W. (2009). Uppermost Albian biostratigraphy and chronostratigraphy. – *Carnets de Géologie*,  
969 9, CG2009\_A03. <https://doi.org/10.4267/2042/24969>
- 970 Sheets, H.D., Mitchell, C.E., Izard, Z.T., Willis, J.M., Melchin, M.J., & Holmden, C. (2012). Horizon  
971 annealing: a collection-based approach to automated sequencing of the fossil record. – *Lethaia*,  
972 45, 532–547. <https://doi.org/10.1111/j.1502-3931.2012.00312.x>
- 973 Spath, L.F. (1923–1943). A Monograph of the Ammonoidea of the Gault, (1923) 1, pp. 1–72, pls 1–4;  
974 (1925) 2, pp. 73–110, pls 5–8; 3, pp. 111–146, pls 9–12; (1926) 4, pp. 147–186, pls 13–16;  
975 (1927) 5, pp. 187–206, pls 17–20; (1928) 6, pp. 207–266, pls 21–24; (1930), 7, pp. 265–311, pls  
976 25–30; (1931) 8, pp. 313–378, pls 30–36; (1932) 9, pp. 779–410, pls 37–42; (1933) 10, pp.  
977 411–442, pls 43–48; (1934) 11, pp. 443–496, pls 49–56; (1937) 12, pp. 497–540, pls 57, 58;  
978 (1939) 13, pp. 541–608, pls 59–64; (1941) 14, pp. 609–668, pls 65–72; (1942) 15, pp. 669–  
979 720; (1943) 16, pp. 721–787 et i–x. Palaeontographical Society; London.
- 980 Szives, O. (2007). Albian stage. In O., Szives (Ed.), Csontos, L., Bujtor, L., Fosz, I., *Aptian-*  
981 *Campanian Ammonites of Hungary* (pp. 75–122). Geologica Hungarica, Series Palaeontologica,  
982 57.
- 983 Tajika, A., Kürsteiner, P., Pictet, A., Lehmann, J., Tschanz, K., Jattiot, R., & Klug, C. (2017).  
984 Cephalopod associations and palaeoecology of the Cretaceous (Barremian–Cenomanian)  
985 succession of the Alpstein, northeastern Switzerland. – *Cretaceous Research*, 70, 15–54.  
986 <https://doi.org/10.1016/j.cretres.2016.09.010>
- 987 Tajika, A., Kürsteiner, P., Pictet, A., Jattiot, R., Lehmann, J., & Klug, C. (2018a). Ammoniten

- 988 (Ammonoidea). In P. Kürsteiner, & C. Klug (Eds.), *Fossilien im Alpstein. Kreide und Eozän der*  
989 *Nordostschweiz* (pp. 238–284). Appenzeller Verlag; Schwellbrunn.
- 990 Tajika, A., Tschanz, K., & Klug, C. (2018b). New Albian ammonite faunas from Semelenberg  
991 (Alpstein, Switzerland) and their paleoecology. – *Swiss Journal of Palaeontology*, 137(1), 65–  
992 76.
- 993 Watkins, D.K., Cooper, M.J., & Wilson, P.A. (2005). Calcareous nannoplankton response to late  
994 Albian oceanic anoxic event 1d in the western North Atlantic. – *Paleoceanography*, 20 (2),  
995 PA2010. <https://doi.org/10.1029/2004PA001097>
- 996 Weissert, H., Lini, A., Föllmi, K. B., & Kuhn, O. (1998). Correlation of Early Cretaceous carbon  
997 isotope stratigraphy and platform drowning events: a possible link? – *Palaeogeography*  
998 *Palaeoclimatology Palaeoecology*, 137, 189–203. [https://doi.org/10.1016/S0031-](https://doi.org/10.1016/S0031-0182(97)00109-0)  
999 [0182\(97\)00109-0](https://doi.org/10.1016/S0031-0182(97)00109-0)
- 1000 Wiedmann, J., & Owen, H.G. (2001). Late Albian ammonite biostratigraphy of the Kirchrode I  
1001 borehole, Hannover, Germany. – *Palaeogeography Palaeoclimatology Palaeoecology*, 174,  
1002 161–180. [https://doi.org/10.1016/S0031-0182\(01\)00292-9](https://doi.org/10.1016/S0031-0182(01)00292-9)
- 1003 Wilson, P., & Norris, R. (2001). Warm tropical ocean surface and global anoxia during the mid-  
1004 Cretaceous period. – *Nature*, 412, 425–429. <https://doi.org/10.1038/35086553>
- 1005 Wright, C.W., & Kennedy, W.J. (1979). Origin and evolution of the Cretaceous micromorph  
1006 ammonite family Flickiidae. – *Palaeontology*, 22, 685–704.
- 1007 Wright, C.W., & Kennedy, W.J. (1994). Evolutionary relationships among Stoliczkaia (Cretaceous  
1008 ammonites) with an account of some species from the English *Stoliczkaia dispar* Zone. –  
1009 *Cretaceous Research*, 15(5), 547–582.
- 1010 Wu, K., Tong, J., Metcalfe, I., Liang, L., Xiao, Y., & Tian, L. (2020). Quantitative stratigraphic  
1011 correlation of the Lower Triassic in South China based on conodont unitary associations. –  
1012 *Earth-Science Reviews*, 200, 102997. <https://doi.org/10.1016/j.earscirev.2019.102997>
- 1013 Xiao, Y., Suzuki, N., & He, W. (2018). Low-latitudinal standard Permian radiolarian biostratigraphy  
1014 for multiple purposes with Unitary Association, Graphic Correlation, and Bayesian inference

methods. – *Earth-Science Reviews*, 179, 168–206.

<https://doi.org/10.1016/j.earscirev.2018.02.011>

Xu, Y., Hu, X., BouDagher-Fadel, M.K., Sun, G., Lai, W., Li, J., & Zhang, S. (2020). The major Late Albian transgressive event recorded in the epeiric platform of the Langshan Formation in central Tibet. In M. Wagreich, M.B. Hart, B. Sames, & I.O. Yilmaz (Eds.), *Cretaceous Climate Events and Short-Term Sea-Level Changes* (pp. 211–232). Geological Society, London, Special Publications 498.

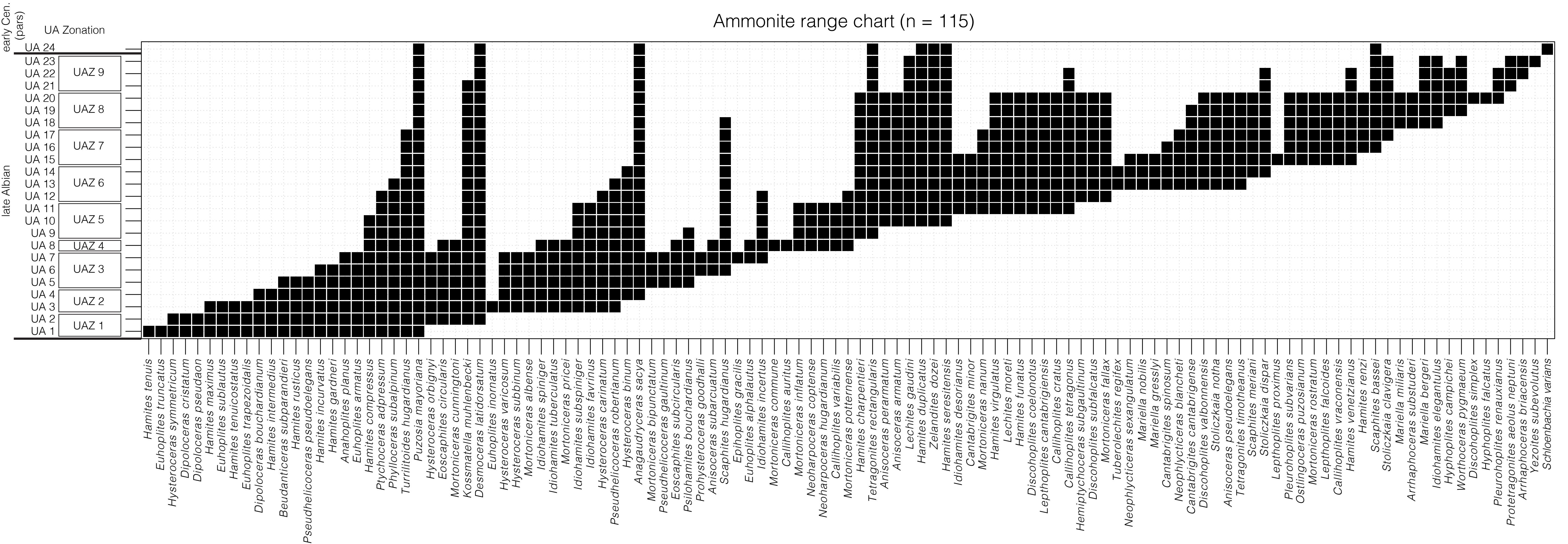
## Electronic Supplementary Material

**Appendix A.** Occurrence (‘initial’) dataset of late Albian ammonites in western Europe used to perform the quantitative biochronological analysis by means of the unitary associations.

**Appendix B.** Synthetic range chart of the late Albian ammonites from the Gault and Greensand formations, England.


**Appendix C.** Range chart of the 60 single-section ammonites from the ‘initial’ dataset dated with the reconstructed unitary associations of the late Albian from Europe (this study).












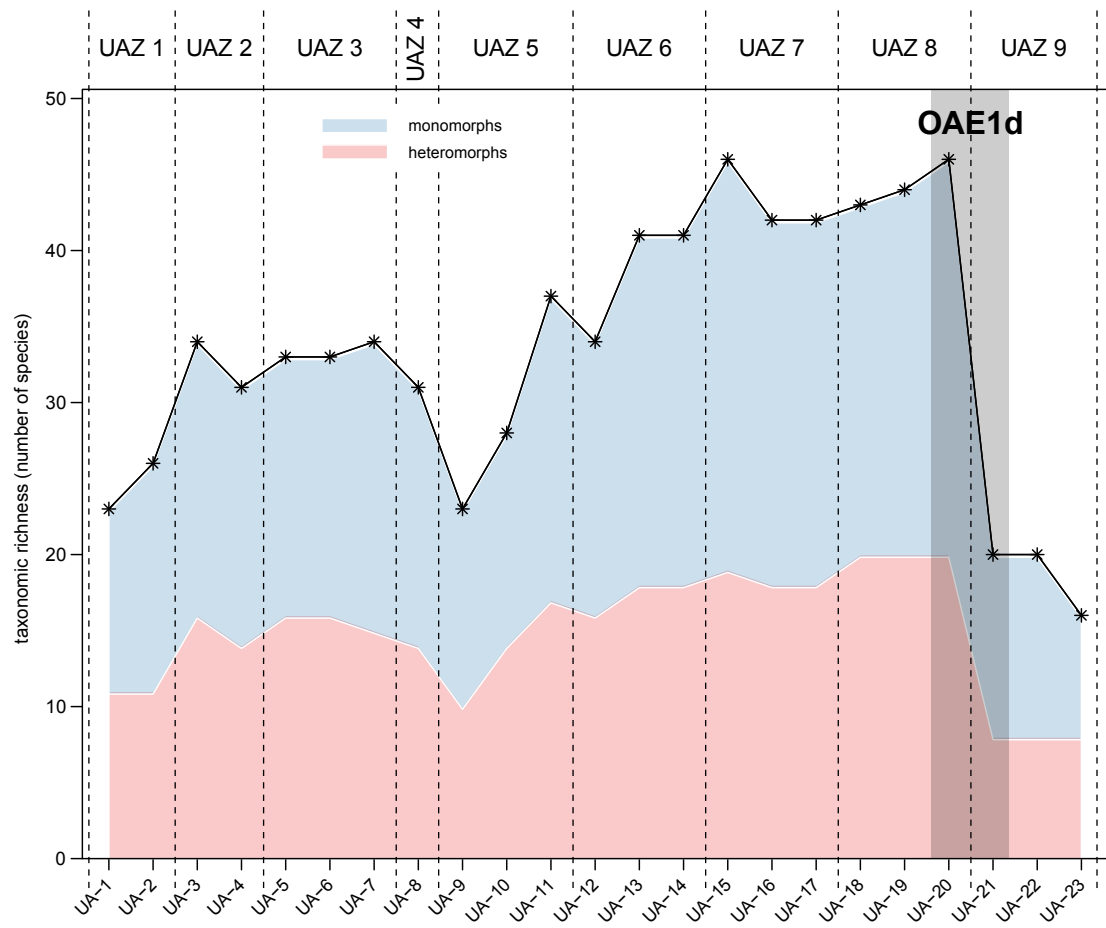


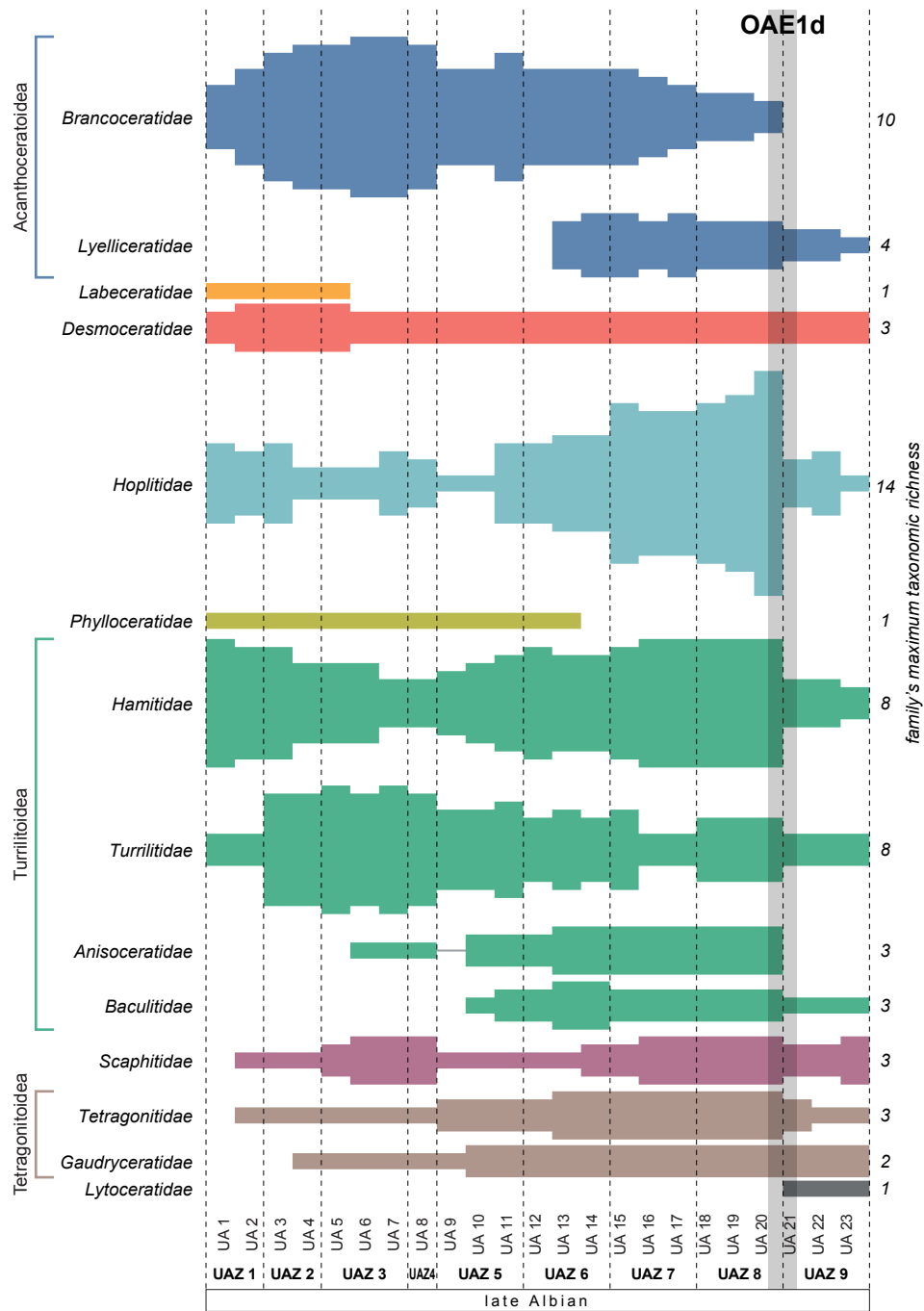
unitary associations-based zonation  
(this work)

| UAs | UA-Zones |      |
|-----|----------|------|
| 23  | UAZ 9    | LO ↑ |
| 22  |          | FO ↑ |
| 21  |          | FO ↑ |
| 20  | UAZ 8    | LO ↑ |
| 19  |          | FO ↑ |
| 18  |          | FO ↑ |
| 17  | UAZ 7    | LO ↑ |
| 16  |          | FO ↑ |
| 15  |          | FO ↑ |
| 14  | UAZ 6    | LO ↑ |
| 13  |          | FO ↑ |
| 12  |          | FO ↑ |
| 11  | UAZ 5    | LO ↑ |
| 10  |          | FO ↑ |
| 9   |          | FO ↑ |
| 8   | UAZ 4    | LO ↑ |
| 7   |          | FO ↑ |
| 6   |          | FO ↑ |
| 5   | UAZ 3    | LO ↑ |
| 4   |          | FO ↑ |
| 3   |          | FO ↑ |
| 2   | UAZ 2    | LO ↑ |
| 1   |          | FO ↑ |
| 1   |          | FO ↑ |



| unitary associations-based zonation<br>(this work) |                                                                                                         | interval-based zonation<br>of southwestern Europe<br>(Kennedy and Latil 2007) | interval-based zonation of northwestern Europe<br>(Wiedmann and Owen 2001, Gallois and Owen 2020) |                                 |
|----------------------------------------------------|---------------------------------------------------------------------------------------------------------|-------------------------------------------------------------------------------|---------------------------------------------------------------------------------------------------|---------------------------------|
| UAs                                                | UA-Zones                                                                                                |                                                                               | Zone                                                                                              | Subzone                         |
| 23<br>22<br>21                                     |  <p><b>UAZ 9</b></p>   | <i>Arrhaphoceras briacensis</i> Zone                                          | <i>Stoliczkaia</i><br>( <i>Stoliczkaia</i> )<br>spp.                                              | <i>Arrhaphoceras briacensis</i> |
| 20<br>19<br>18                                     |  <p><b>UAZ 8</b></p>   | <i>Mortoniceras perinflatum</i> Zone                                          |                                                                                                   | <i>Mortoniceras perinflata</i>  |
| 17<br>16<br>15                                     |  <p><b>UAZ 7</b></p>   | <i>Mortoniceras rostratum</i> Zone                                            |                                                                                                   | <i>Mortoniceras rostratum</i>   |
| 14<br>13<br>12                                     |  <p><b>UAZ 6</b></p>   | <i>Mortoniceras fallax</i> Zone                                               | <i>Mortoniceras inflatum</i>                                                                      | <i>Callihoplites robustus</i>   |
| 11<br>10<br>9                                      |  <p><b>UAZ 5</b></p>   | <i>Mortoniceras inflatum</i> Zone                                             |                                                                                                   |                                 |
| 8                                                  |  <p><b>UAZ 4</b></p>   | <i>Mortoniceras pricei</i> Zone                                               | <i>Hysterocheras varicosum</i>                                                                    | <i>Callihoplites auritus</i>    |
| 7<br>6<br>5                                        |  <p><b>UAZ 3</b></p>   |                                                                               |                                                                                                   | <i>Hysterocheras choffati</i>   |
| 4<br>3                                             |  <p><b>UAZ 2</b></p>  |                                                                               |                                                                                                   | <i>Hysterocheras binum</i>      |
| 2<br>1                                             |  <p><b>UAZ 1</b></p> | <i>Dipoloceras cristatum</i> Zone                                             | <i>Dipoloceras cristatum</i>                                                                      |                                 |







**Table of ammonite ranges in the English Upper Gault and Upper Greensand Formations  
(Gault Group), Late Albian**

**Key to Subzones**

- U1 = early *Dipoloceras cristatum*  
 U2 = late *Dipoloceras cristatum*  
 U3 = *Hysterocheras orbigny*  
 U4 = *Hysterocheras binum*  
 U5 = *Hysterocheras choffati*  
 U6 = early *Procallioplites auritus*  
 U7 = late *Procallioplites auritus*  
 U8 = *Mortoniceras rostratum*  
 U9 = *Durnovarites perinflatum*  
 U10 = early *Praeschloenbachia briacensis*

|                                                      | <i>cristatum</i> |    | <i>varicosum</i> |    |    | <i>inflatum</i> |    | <i>dispar</i> |    |     |
|------------------------------------------------------|------------------|----|------------------|----|----|-----------------|----|---------------|----|-----|
| Subzones                                             | U1               | U2 | U3               | U4 | U5 | U6              | U7 | U8            | U9 | U10 |
| <i>Hamites maximus maximus</i> J. Sowerby            | X                | X  | X                |    |    |                 |    |               |    |     |
| <i>Hamites maximus rectus</i> Brown                  | X                |    |                  |    |    |                 |    |               |    |     |
| <i>Hamites tenuicostatus</i> Spath                   | X                | X  | X                |    |    |                 |    |               |    |     |
| <i>Hamites gardneri</i> Spath                        | X                | X  | X                |    |    |                 |    |               |    |     |
| <i>Hamites gibbosus</i> J. Sowerby                   | ?                |    |                  |    |    |                 |    |               |    |     |
| <i>Hamites tenuis</i> J. Sowerby                     | ?                |    |                  |    |    |                 |    |               |    |     |
| <i>Hamites intermedius intermedius</i> J. Sowerby    | X                | X  | X                | X  |    |                 |    |               |    |     |
| <i>Hamites intermedius opalinus</i> Spath            | X                | X  | X                | X  |    |                 |    |               |    |     |
| <i>Hamites intermedius distinctus</i> Spath          | X                | X  | X                | X  |    |                 |    |               |    |     |
| <i>Hamitella annulatum</i> (d'Orbigny)               | X                |    |                  |    |    |                 |    |               |    |     |
| <i>Planohamites compressus</i> J. Sowerby            | X                |    |                  |    |    |                 |    |               |    |     |
| <i>Planohamites incurvatus</i> Brown                 | X                | X  | X                |    |    |                 |    |               |    |     |
| <i>Stomohamites virgulatus</i> (Brongniart ?) P & C. |                  |    |                  |    |    |                 |    | X             | X  |     |
| <i>Stomohamites venetianus</i> Pictet                |                  |    |                  |    |    |                 |    | X             | X  | X   |
| <i>Stomohamites duplicatus</i> Pictet & Campiche     |                  |    |                  |    |    |                 | X  | X             | X  |     |
| <i>Stomohamites charpentieri</i> Pictet              |                  |    |                  |    |    |                 | X  | X             | X  |     |
| <i>Stomohamites subvirgulatus</i> Spath              |                  |    |                  |    |    |                 | X  | X             | X  |     |



|                                                          | <i>cristatum</i> |    | <i>varicosum</i> |    |    | <i>inflatum</i> |    | <i>dispar</i> |    |     |
|----------------------------------------------------------|------------------|----|------------------|----|----|-----------------|----|---------------|----|-----|
| Subzones                                                 | U1               | U2 | U3               | U4 | U5 | U6              | U7 | U8            | U9 | U10 |
| <i>Stomohamites ibex</i> Spath                           |                  |    |                  |    |    |                 |    | X             | X  |     |
| <i>Stomohamites funatus</i> Brongniart                   |                  |    |                  |    |    |                 | X  | X             | X  |     |
| <i>Stomohamites ptychoceratoides</i> Spath               |                  |    |                  |    |    |                 | ?  | X             |    |     |
| <i>Stomohamites parkinsoni</i> (Fleming)                 |                  |    |                  |    |    |                 | X  | X             | X  |     |
| <i>Lytohamites similis</i> Casey                         |                  |    |                  |    |    |                 |    | X             | X  |     |
| <i>Psilohamites bouchardianus</i> d'Orbigny              |                  |    |                  | X  | X  |                 |    |               |    |     |
| <i>Lechites gaudini</i> Pictet & Campiche                |                  |    |                  |    |    |                 |    | X             | X  |     |
| <i>Lechites moreti</i> Breistroffer                      |                  |    |                  |    |    |                 | X  | X             | X  |     |
| <i>Lechites communis</i> Spath                           |                  |    |                  |    |    |                 |    | X             | X  |     |
| <i>Sciponoceras skipperae</i> Monks                      |                  |    |                  |    |    |                 |    |               | X  | X   |
| <i>Ptychoceras (Mastigoceras) adpressum</i> (J. Sowerby) |                  |    |                  | X  |    |                 |    |               |    |     |
| <i>Hamitoides? rusticus</i> Spath                        | X                |    |                  |    |    |                 |    |               |    |     |
| <i>Hamitoides</i> sp.                                    |                  |    |                  |    |    | X               |    |               |    |     |
| <i>Idiohamites tuberculatus</i> (J. Sowerby)             |                  |    | X                | X  | X  | X               |    |               |    |     |
| <i>Idiohamites spiniger</i> (J. Sowerby)                 |                  |    | X                | X  | X  | X               |    |               |    |     |
| <i>Idiohamites subspiniger</i> Spath                     |                  |    | X                | X  |    |                 | X  |               |    |     |
| <i>Idiohamites intermedius opalinus</i> Spath            |                  |    | X                | X  |    |                 |    |               |    |     |
| <i>Idiohamites intermedius distinctus</i> Spath          |                  |    | X                | X  |    |                 |    |               |    |     |
| <i>Idiohamites turgidus turgidus</i> (J. Sowerby)        |                  |    | X                | X  | ?  |                 |    |               |    |     |
| <i>Idiohamites turgidus robustus</i> Spath               |                  |    |                  | X  | X  |                 |    |               |    |     |
| <i>Idiohamites turgidus subannulatus</i> Spath           |                  |    |                  | X  | X  | X               | X  |               |    |     |
| <i>Idiohamites spinulosus</i> (J. Sowerby)               |                  |    |                  | X  | X  | X               |    |               |    |     |
| <i>Idiohamites favrinus</i> (Pictet)                     |                  |    | ?                | X  | X  | X               | X  |               |    |     |
| <i>Idiohamites ellipticoides</i> Spath                   |                  |    |                  | X  |    |                 |    |               |    |     |



|                                                    | cristatum |    | varicosum |    |    | inflatum |    | dispar |    |     |
|----------------------------------------------------|-----------|----|-----------|----|----|----------|----|--------|----|-----|
| Subzones                                           | U1        | U2 | U3        | U4 | U5 | U6       | U7 | U8     | U9 | U10 |
| <i>Idiohamites? incertus incertus</i> Spath        |           |    |           | X  | X  | X        |    |        |    |     |
| <i>Idiohamites? incertus costatus</i> Spath        |           |    |           | X  | X  | X        |    |        |    |     |
| <i>Idiohamites desorianus</i> (Pictet)             |           |    |           |    |    |          | X  | X      |    |     |
| <i>Idiohamites dorsetensis</i> Spath               |           |    |           |    |    |          |    | ?      | X  |     |
| <i>Idiohamites elegantulus</i> Spath               |           |    |           |    |    |          |    |        | X  |     |
| <i>Anisoceras subarcuatum</i> Spath                |           |    |           | X  | X  | X        |    |        |    |     |
| <i>Anisoceras saussureanum</i> (Pictet)            |           |    |           |    |    |          | X  | X      |    |     |
| <i>Anisoceras armatum</i> (J. Sowerby)             |           |    |           |    |    |          | ?  | X      | X  |     |
| <i>Anisoceras perarmatum</i> (Pictet & Campiche)   |           |    |           |    |    |          | ?  | X      | X  |     |
| <i>Anisoceras picteti</i> Spath                    |           |    |           |    |    |          |    |        | X  |     |
| <i>Anisoceras exoticum</i> Spath                   |           |    |           |    |    |          |    | X      | X  |     |
| <i>Anisoceras pseudoelegans</i> Pictet & Campiche  |           |    |           |    |    |          |    | ?      | X  |     |
| <i>Anisoceras campichei</i> Spath                  |           |    |           |    |    |          |    | X      | X  |     |
| <i>Pseudhelicoceras pseudoelegans</i> Spath        | X         |    |           |    |    |          |    |        |    |     |
| <i>Pseudhelicoceras robertianum</i> (d'Orbigny)    |           |    | X         | X  | X  | X        |    |        |    |     |
| <i>Pseudhelicoceras robertianum ornatum</i> Spath  |           |    | X         | X  | X  | X        |    |        |    |     |
| <i>Pseudhelicoceras gaultinum</i> Spath            |           |    |           | X  |    |          |    |        |    |     |
| <i>Eoscaphtes circularis</i> (J. de C. Sowerby)    |           |    | ?         | X  | ?  | ?        |    |        |    |     |
| <i>Eoscaphtes circularis depressus</i> Spath       |           |    |           | X  | ?  |          |    |        |    |     |
| <i>Eoscaphtes circularis rugosus</i> Spath         |           |    |           | X  | ?  |          |    |        |    |     |
| <i>Eoscaphtes subcircularis</i> Spath              |           |    |           | X  | X  | X        |    |        |    |     |
| <i>Scaphites simplex</i> Jukes-Browne              |           |    |           | X  | X  | X        | ?  |        |    |     |
| <i>Scaphites hugardianus hugardianus</i> d'Orbigny |           |    |           |    |    |          | ?  | X      |    |     |
| <i>Scaphites hugardianus nodata</i> Spath          |           |    |           |    |    |          | ?  | X      |    |     |



|                                                                | <i>cristatum</i> |    | <i>varicosum</i> |    |    | <i>inflatum</i> |    | <i>dispar</i> |    |     |
|----------------------------------------------------------------|------------------|----|------------------|----|----|-----------------|----|---------------|----|-----|
| Subzones                                                       | U1               | U2 | U3               | U4 | U5 | U6              | U7 | U8            | U9 | U10 |
| <i>Scaphites hugardianus sublaevis</i> Spath                   |                  |    |                  |    |    |                 | ?  | X             |    |     |
| <i>Mariella bergeri</i> (Brongniart)                           |                  |    |                  |    |    |                 |    | ?             | X  |     |
| <i>Mariella miliaris</i> (Pictet & Campiche)                   |                  |    |                  |    |    |                 |    | ?             | X  |     |
| <i>Mariella gresslyi</i> (Pictet & Campiche)                   |                  |    |                  |    |    |                 |    | X             |    |     |
| <i>Mariella cantabrigiensis</i> (Jukes Browne)                 |                  |    |                  |    |    |                 |    | X             |    |     |
| <i>Mariella nobilis</i> (Jukes Browne)                         |                  |    |                  |    |    |                 |    | X             |    |     |
| <i>Mariella cf. escheriana</i> (Pictet)                        |                  |    |                  |    |    |                 |    | X             |    |     |
| <i>Ostlingoceras puzosianum</i> (d'Orbigny)                    |                  |    |                  |    |    |                 |    | X             | X  |     |
| <i>Turrilitoides hugardianus hugardianus</i> (d'Orbigny)       |                  |    |                  |    |    |                 |    | X             |    |     |
| <i>Turrilitoides hugardianus crassicosata</i> Spath            |                  |    |                  |    |    |                 |    | X             |    |     |
| <i>Turrilitoides toucasi</i> (Hébert & Munier-Chalmas)         |                  |    |                  |    |    |                 |    | X             |    |     |
| <i>Hypophylloceras subalpinum</i> (d'Orbigny)                  | X                |    |                  |    |    |                 |    |               |    |     |
| <i>Hypophylloceras seresitense</i> Pervinquièr                 |                  |    |                  |    |    |                 |    | ?             | X  |     |
| <i>Gaudryceras aff. madraspatanum</i> (Blandford)<br>Stoliczka |                  |    |                  |    |    |                 |    | ?             | X  |     |
| <i>Tetragonites timotheanus</i> (Pictet)                       |                  |    |                  |    |    |                 |    |               | X  |     |
| <i>Desmoceras latidorsatum</i> (Michelin)                      |                  |    |                  |    |    |                 |    | ?             | X  |     |
| <i>Uhligella derancei</i> Casey                                | X                |    |                  |    |    |                 |    |               |    |     |
| <i>Beudanticeras beudanti beudanti</i> (Brongniart)            | X                | X  | X                |    |    |                 |    |               |    |     |
| <i>Beudanticeras beudanti ibeciforme</i> Spath                 |                  |    |                  | X  |    |                 |    |               |    |     |
| <i>Beudanticeras subparandieri</i> Spath                       | X                | X  | X                |    |    |                 |    |               |    |     |
| <i>Beudanticeras sphaerotum</i> (Seeley)                       |                  |    | X                |    |    |                 |    |               |    |     |



1



## Subzones

*Dimorphoplites? silenus* Spath

*Metaclavites metamorphicus* (Spath)

*Metaclavites compressus* (Parona & Bonarelli)

*Metaclavites trifidus* (Spath)

*Metaclavites trifidus plana* Spath

*Epihoplites iphitus* Spath

*Epihoplites gracilis* Spath

*Epihoplites denarius* (J. de C. Sowerby)

*Epihoplites deluci* (Brongniart)

*Epihoplites costosus* Spath

*Epihoplites glyptus* Spath

*Epihoplites gibbosus* Spath

### *Epihoplites-Procallihoplites* transitions

*Procallioplites auritus* (J. Sowerby)  
(syn. *Procallioplites srigosus cristata* Spath)

*Procallihoplites formosus* Spath

*Procallihoplites strigosus* Spath

*Procallihoplites patella* Spath

*Procallihoplites horridus* Spath

*Callihoplites variabilis* Spath

*Callihoplites potternensis* Spath

*Callihoplites catillus* (J. de C. Sowerby)  
(syn. *Callihoplites fuscus* Spath)

*Callihoplites advena* Spath

*Callihoplites glossonotus* (Seeley)

*Callihoplites leptus* Spath



[illegible]



|                                                     | <i>cristatum</i> |    | <i>varicosum</i> |    |    | <i>inflatum</i> |    | <i>dispar</i> |    |     |
|-----------------------------------------------------|------------------|----|------------------|----|----|-----------------|----|---------------|----|-----|
| Subzones                                            | U1               | U2 | U3               | U4 | U5 | U6              | U7 | U8            | U9 | U10 |
| <i>Arrhaphoceras studeri</i> (Pictet & Campiche)    |                  |    |                  |    |    |                 |    |               | X  |     |
| <i>Arrhaphoceras substuderi</i> Spath               |                  |    |                  |    |    |                 |    |               | X  |     |
| <i>Arrhaphoceras precoupei</i> Spath                |                  |    |                  |    |    |                 |    |               | X  |     |
| <i>Arrhaphoceras transitorium</i> Spath             |                  |    |                  |    |    |                 |    |               | X  |     |
| <i>Arrhaphoceras woodwardi</i> (Seeley)             |                  |    |                  |    |    |                 |    |               | X  |     |
| <i>Pleurohoplites subvarians</i> Spath              |                  |    |                  |    |    |                 |    | ?             | X  |     |
| <i>Pleurohoplites renauxianus</i> (d'Orbigny)       |                  |    |                  |    |    |                 |    |               | X  | ?   |
| <i>Pleurohoplites renauxianus gracilis</i> Spath    |                  |    |                  |    |    |                 |    |               | X  | ?   |
| <i>Pleurohoplites epigonus</i> Spath                |                  |    |                  |    |    |                 |    | ?             | X  |     |
| <i>Pleurohoplites serpentinus</i> Spath             |                  |    |                  |    |    |                 |    |               | X  |     |
| <i>Pleurohoplites serpentinus subglabra</i> Spath   |                  |    |                  |    |    |                 |    |               | X  |     |
| <i>Euhoplites truncatus</i> Spath late form         | X                |    |                  |    |    |                 |    |               |    |     |
| <i>Euhoplites opalinus</i> Spath late form          | X                |    |                  |    |    |                 |    |               |    |     |
| <i>Euhoplites proboscideus proboscideus</i> Spath   | X                | X  | X                | X  | X  |                 |    |               |    |     |
| <i>Euhoplites proboscideus intermedius</i> Spath    | X                | X  |                  |    |    |                 |    |               |    |     |
| <i>Euhoplites proboscideus ultimus</i> Spath        |                  |    |                  | X  |    |                 |    |               |    |     |
| <i>Euhoplites armatus</i> Spath                     | X                | X  | X                | X  | X  |                 |    |               |    |     |
| <i>Euhoplites trapezoidalis trapezoidalis</i> Spath | X                | X  | X                |    |    |                 |    |               |    |     |
| <i>Euhoplites trapezoidalis formosus</i> Spath      | X                | X  |                  |    |    |                 |    |               |    |     |
| <i>Euhoplites serotinus</i> Spath                   | X                | X  | X                |    |    |                 |    |               |    |     |
| <i>Euhoplites solenotus</i> (Seeley)                | X                | X  | X                |    |    |                 |    |               |    |     |
| <i>Euhoplites ochetonotus</i> (Seeley)              | X                | X  | X                |    |    |                 |    |               |    |     |
| <i>Euhoplites ochetonotus nodosa</i> Spath          |                  | X  |                  |    |    |                 |    |               |    |     |
| <i>Euhoplites sublautus sublautus</i> Spath         | X                | X  | X                |    |    |                 |    |               |    |     |
| <i>Euhoplites sublautus monocantha</i> Spath        |                  | X  | X                |    |    |                 |    |               |    |     |
| <i>Euhoplites subcrenatus</i> Spath                 |                  | X  | X                |    |    |                 |    |               |    |     |

|                                                                         | <i>cristatum</i> |    | <i>varicosum</i> |    |    | <i>inflatum</i> |    | <i>dispar</i> |    |     |
|-------------------------------------------------------------------------|------------------|----|------------------|----|----|-----------------|----|---------------|----|-----|
| Subzones                                                                | U1               | U2 | U3               | U4 | U5 | U6              | U7 | U8            | U9 | U10 |
| <i>Euhoplites vulgaris</i> Spath                                        |                  |    | X                | X  | X  |                 |    |               |    |     |
| <i>Euhoplites boloniensis</i> Spath                                     | X                | X  | X                |    |    |                 |    |               |    |     |
| <i>Euhoplites alphalautus</i> Spath                                     |                  |    |                  | X  | X  | X               |    |               |    |     |
| <i>Discohoplites coelonotus</i> (Seeley)                                |                  |    |                  |    |    |                 | ?  | ?             | X  |     |
| <i>Discohoplites subfalcatus</i> (Semenov)                              |                  |    |                  |    |    |                 |    |               | X  |     |
| <i>Discohoplites simplex</i> Wright & Wright                            |                  |    |                  |    |    |                 |    |               | X  |     |
| <i>Savelievella varicosus</i> (Spath)                                   |                  |    |                  |    |    |                 |    |               | X  |     |
| <i>Savelievella valbonnensis valbonnensis</i> (Hébert & Munier-Chalmas) |                  |    |                  |    |    |                 |    | X             | X  |     |
| <i>Savelievella valbonnensis dorsetensis</i> (Wright & Wright)          |                  |    |                  |    |    |                 |    |               | X  |     |
| <i>Spathoplites transitorius</i> (Spath)                                |                  |    |                  |    |    |                 |    |               | X  |     |
| <i>Spathoplites anomalus</i> (Spath)                                    |                  |    |                  |    |    |                 |    | X             | X  |     |
| <i>Spathoplites arkelli</i> (Wright & Wright)                           |                  |    |                  |    |    |                 |    |               | X  |     |
| <i>Wrightoplites pylorus</i> (Wright & Wright)                          |                  |    |                  |    |    |                 |    |               | X  |     |
| <i>Wrightoplites daedalius</i> (Wright & Wright)                        |                  |    |                  |    |    |                 |    |               | X  |     |
| <i>Hyphoplites campichei</i> Spath                                      |                  |    |                  |    |    |                 |    |               | X  | X   |
| <i>Hyphoplites falcatus aurora</i> Wright & Wright                      |                  |    |                  |    |    |                 |    |               | X  |     |
| <i>Hyphoplites falcato-coelonotus</i> (Semenov)                         |                  |    |                  |    |    |                 |    |               | X  |     |
| <i>Neophlycticeras brottianum</i> (d'Orbigny)                           |                  |    | X                |    |    |                 |    |               |    |     |
| <i>Neophlycticeras gibbosum</i> Spath                                   |                  |    | X                |    |    |                 |    |               |    |     |
| <i>Neophlycticeras sexangulatum</i> (Seeley)                            |                  |    |                  |    |    |                 |    | X             |    |     |
| <i>Eotropitoides jayet</i> Breistroffer                                 | X                | X  |                  |    |    |                 |    |               |    |     |







| Subzones                                                                                   | cristatum |    | varicosum |    |    | inflatum |    | dispar |    |     |
|--------------------------------------------------------------------------------------------|-----------|----|-----------|----|----|----------|----|--------|----|-----|
|                                                                                            | U1        | U2 | U3        | U4 | U5 | U6       | U7 | U8     | U9 | U10 |
| <i>Hysterocheras simplicicostata</i> Spath                                                 | X         |    |           |    |    |          |    |        |    |     |
| <i>Hysterocheras serpentinum</i> Spath                                                     | X         |    |           |    |    |          |    |        |    |     |
| <i>Hysterocheras varicosum</i> (J. de C. Sowerby)                                          |           |    | X         | X  | X  |          |    |        |    |     |
| <i>Hysterocheras binodosum</i> (Stieler)                                                   |           |    |           | X  | X  |          |    |        |    |     |
| <i>Hysterocheras orbigny</i> (Spath)                                                       |           | X  | X         | X  |    |          |    |        |    |     |
| <i>Hysterocheras binum</i> (J. Sowerby)                                                    |           |    |           | X  |    |          |    |        |    |     |
| <i>Hysterocheras subbinum</i> Spath                                                        |           |    | X         | X  | X  |          |    |        |    |     |
| <i>Hysterocheras carinatum</i> Spath                                                       |           |    | X         | X  | X  | X        |    |        |    |     |
| <i>Hysterocheras carinatum ascendens</i> Spath                                             |           |    |           |    | ?  | X        |    |        |    |     |
| <i>Hysterocheras choffati</i> Spath                                                        |           |    |           |    | X  |          |    |        |    |     |
| <i>Hysterocheras bucklandi</i> (Spath)                                                     |           |    |           |    |    | X        |    |        |    |     |
| <i>Rhytodoceras</i> cf. <i>undatum</i> van Hoepen                                          |           |    |           |    |    | X        |    |        |    |     |
| <i>Aidoceras</i> sp                                                                        |           |    |           |    | X  |          |    |        |    |     |
| <i>Cechenoceras</i> sp.                                                                    |           |    |           |    | X  |          |    |        |    |     |
| <i>Mortoniceras</i> ( <i>Deiradoceras</i> ) <i>cunningtoni</i><br><i>cunningtoni</i> Spath |           |    |           | X  | X  | X        |    |        |    |     |
| <i>Mortoniceras</i> ( <i>Deiradoceras</i> ) <i>cunningtoni</i><br><i>flexuosum</i> Spath   |           |    |           | ?  | ?  |          |    |        |    |     |
| <i>Mortoniceras</i> ( <i>Deiradoceras</i> ) <i>bipunctatum</i> Spath                       |           |    |           | X  |    |          |    |        |    |     |
| <i>Mortoniceras</i> ( <i>Deiradoceras</i> ) <i>devonense devonense</i><br>Spath            |           |    |           | X  |    |          |    |        |    |     |
| <i>Mortoniceras</i> ( <i>Deiradoceras</i> ) <i>devonense</i><br><i>compressa</i> Spath     |           |    |           | X  |    |          |    |        |    |     |
| <i>Mortoniceras</i> ( <i>Deiradoceras</i> ) <i>albense albense</i> Spath                   |           |    |           | X  |    |          |    |        |    |     |
| <i>Mortoniceras</i> ( <i>Deiradoceras</i> ) <i>albense transitoria</i><br>Spath            |           |    | X         | X  |    |          |    |        |    |     |
| <i>Mortoniceras</i> ( <i>Mortoniceras</i> ) <i>pricei</i> Spath                            |           |    | X         | X  | X  | X        |    |        |    |     |
| <i>Mortoniceras</i> ( <i>Mortoniceras</i> ) <i>pricei intermedius</i><br>Spath             |           |    |           |    |    | X        |    |        |    |     |











## Notes

1. The above list is compiled from my own collecting or other material examined by me or sent to me for identification from known stratigraphical horizons. In some cases, specimens in Museum collections (including BGS) without specific stratigraphical horizons, have had these determined by lithological matching where possible.
2. The list does not include undescribed taxa or transitions between genera (for example between *Euhoplites alphalautus* and *Discohoplites* occurring in the *Procallihoplites auritus* Subzone).
3. *Mortoniceras* (*Mortoniceras*) is capable of further taxonomic revision and in my view some of van Hoepen's genera are applicable to the English species. However, *Pervinquieria*, *Inflatoceras* (*inflatum* group) and *Subschloenbachia* (*rostratum* group) are synonyms of *Mortoniceras* as understood currently. However, if the type of *Mortoniceras* (*M. vespertinum* (Morton)) is proved to be generically separate from the English forms, *Pervinquieria* Bohm 1910 becomes valid for the *inflatum-rostratum* lineage,

## References

- Casey, R. 1959. Field meeting at Wrotham and the Maidstone By-Pass. *Proceedings of the Geologists' Association* **70**, 206-209.
- Casey, R. 1960. *Hengestites*, a new genus of Gault ammonite. *Palaeontology* **2**, 200-209, pl. 29.
- Casey, R. 1960 - . A Monograph of the Ammonoidea of the Lower Greensand. Pt.I (1960) i-xxxvi, 1-44, pls I-X; Pt.II (1961) 45-118, pls XI-XXV; Pt.III (1961) 119-216, pls XXVI-XXXV; Pt.IV (1962) 217-288, pls XXXVI-XLII; Pt.V (1964) 289-398, pls XLIII-LXVI; Pt VI (1965) 399-546, pls LXVII-XC; Pt VII (1966) 547-582, pls XC-XCVII; Pt VIII (1978) 583-632, pls XCVIII-C; Pt IX (1980) 633-660, pls CI-CXII. Not yet completed. *Monographs of the Palaeontographical Society*.
- Cooper, M.A. and Owen, H.G. 2011. The phylogeny and classification of primitive Placenticeratidae (Cretaceous Hoplitina Hoplitoidea). *Neues Jahrbuch für Geologie und Paläontologie Abhandlungen* **260**, 331-342
- Cooper, M.A. and Owen, H.G. 2011. Evolutionary relationships within Hoplitidae (Cretaceous Ammonoidea). – *Neues Jahrbuch für Geologie und Paläontologie Abhandlungen* **261**, 337-351
- Cooper, M.A. and Owen, H.G. 2011: Evolutionary relationships within Schloenbachiidae (Cretaceous Ammonoidea: Hoplitoidea), with a revised classification of the family. – *Neues Jahrbuch für Geologie und Paläontologie Abhandlungen* **262**, 289-307
- Hamblin, R.J.O. & Wood, C.J. 1976. The Cretaceous (Albian-Cenomanian) stratigraphy of the Haldon Hills, south Devon, England. *Newsletters on Stratigraphy* **4**, 135-149.



- Hollis, J.D. 1971. Occurrences of the ammonite *Ptychoceras adpressum* (J. Sowerby) in the Upper Albian of Kent, England. *Palaeontology*. **14**, 592-4.
- Monks, N. 1999. Cladistic analysis of Albian heteromorph ammonites. *Palaeontology*. **42**, 907-925
- Owen, H.G. 1976. The stratigraphy of the Gault and Upper Greensand of the Weald. *Proceedings of the Geologists' Association* **86**, 475-498.
- Owen, H. G. 1996. The Upper Gault and Upper Greensand of the M23/M25/M26 motorway systems and adjacent sections, Surrey & Kent. *Proceedings of the Geologists' Association*. **107**, 167-188.
- Owen, H.G. 2012. The Gault Group (Early Cretaceous, Albian), in East Kent, S.E. England; its lithology and ammonite biozonation. *Proceedings of the Geologists' association* **123** 742-765.
- Owen, H.G., Craig, J.K. & O'Dell, M.A., 2010. 12. Non-Heteromorph Ammonites. In Young, J.R., Gale, A.S., Knight, R.I. and Smith A. B., (editors) 2010. *Fossils of the Gault Clay*. Palaeontological Association Field Guide to Fossils **12**, 161-193, pls. 28-35.
- Spath, L. F. 1923-1943. A monograph of the Ammonoidea of the Gault. *Palaeontographical Society (Monographs)*, London, 2 volumes, 1-787, 72 pls. **1**, Part 1 (1923), 1-72, pls 1-4; Part 2 (1925), 73-110, pls 5-8; Part 3 (1925), 111-146, pls 9-12; Part 4 (1926), 147-186, pls 13-16; Part 5 (1927), 197-206, pls 17-20; Part 6 ((1928), 207-266, pls 21-24; Part 7 (1930), i-x, 267-311, pls 25-30; **2**, Part 8 (1931), 313-378, pls 31-36; Part 9 (1932), 379-410, pls 37-42; Part 10 (1933), 411-442, pls 43-48; Part 11 (1934), 443-496, pls 49-56; Part 12 (1937), 497-540, pls 57-58; Part 13 (1939), 541-608, pls 59-64; Part 14 (1941), 609-668, pls 65 -72; Part 15 (1942) 669-720; Part 16 (1943) i-x, 721-787.
- Wright, C. W. 1947. The Albian Stage. In, Arkell, W. J. The Geology of the Country around Weymouth, Swanage, Corfe and Lulworth (Sheets 341, 342, 343 and parts of 327, 328 & 329). *Memoirs of the Geological Survey of the United Kingdom*
- Wright, C.W. & Wright, E.V. 1949. The Cretaceous ammonite genera *Discohoplites* Spath and *Hyphoplites* Spath. *Quarterly Journal of the geological Society of London*, **104** (4) (for 1948), 477-498, pls 28-32, 1 fig.

H.G. Owen  
July 2014

