

#### Influence of karst conduits morphology on tracer tests breakthrough curves (Fontaine de Nîmes, France)

Pierre Fischer, Hervé Jourde, Pascal Brunet, Lionel Lapierre, Vincent Bailly-Comte

#### ► To cite this version:

Pierre Fischer, Hervé Jourde, Pascal Brunet, Lionel Lapierre, Vincent Bailly-Comte. Influence of karst conduits morphology on tracer tests breakthrough curves (Fontaine de Nîmes, France). Eurokarst 2022 - 3rd European Conference on Karst Hydrogeology and Carbonate Reservoirs, Jun 2022, Malaga, Spain. , 2022. hal-04128722

#### HAL Id: hal-04128722 https://hal.science/hal-04128722

Submitted on 14 Jun2023

**HAL** is a multi-disciplinary open access archive for the deposit and dissemination of scientific research documents, whether they are published or not. The documents may come from teaching and research institutions in France or abroad, or from public or private research centers. L'archive ouverte pluridisciplinaire **HAL**, est destinée au dépôt et à la diffusion de documents scientifiques de niveau recherche, publiés ou non, émanant des établissements d'enseignement et de recherche français ou étrangers, des laboratoires publics ou privés.

# Influence of karst conduits morphology on tracer tests breakthrough curves (Fontaine de Nîmes, France)

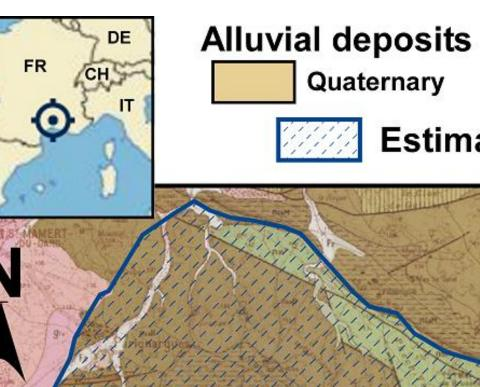


<u>Pierre Fischer</u><sup>1</sup>, Hervé Jourde<sup>1</sup>, Pascal Brunet<sup>1</sup> Lionel Lapierre<sup>2</sup>, Vincent Bailly-Comte<sup>3</sup>

<sup>1</sup> HydroSciences Montpellier, Univ. Montpellier, CNRS, IRD, Montpellier, France

<sup>2</sup> LIRMM, Univ. Montpellier, CNRS, Montpellier, France <sup>3</sup> NRE, BRGM, University of Montpellier, Montpellier, France

## **Context, experimentations and measurements**



<u>1 km</u>

Cretaceous limestones & marls

Hauterivian Barremian

NIMES


Estimated hydrogeological watershed

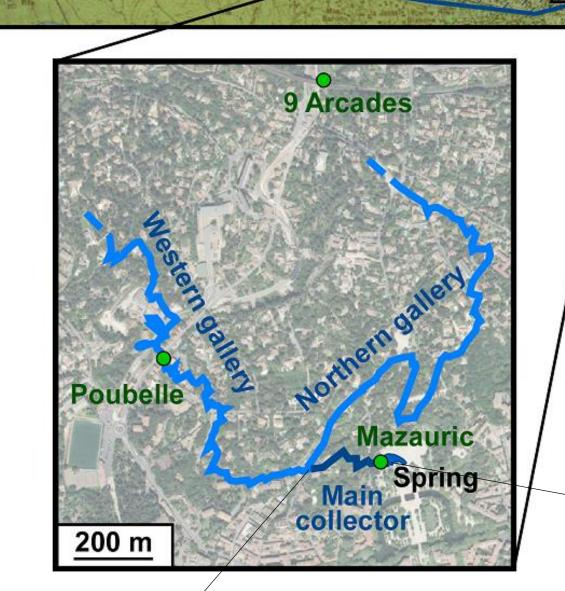
The Lez2020 research program is based on a collaboration between roboticists (LIRMM lab.), hydrogeologists (HSM lab.) and divers in order to develop new devices for karst hydrology.

Within the framework of this project, in-situ experiments have been conducted in the karst conduits upstream Fontaine de Nîmes. This spring is located in the city of Nîmes (Southern France). These experiments consisted in:

## 1) <u>3D mapping of the main collector:</u>

Divers visit the main karst conduit with the Navscoot, a device acquiring the geomorphology of the conduit in 3D.





### Hectometer scale tracer tests:

Spring

50

40

Tracer is injected in-situ with the Traci, an automated device installed 100 to 200m upstream the spring, in the karst conduit. Restitutions are measured near the spring with GGUN fluorimeters.

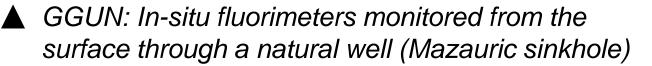
- Geological map associated to the karst catchment of the Nîmes spring (Fontaine de Nîmes)
  - Aerial map highlighting the terminal karst conduits network upstream from the spring (in blue) and wells intersecting these conduits (in green)

2

Mazauric

sinkhole



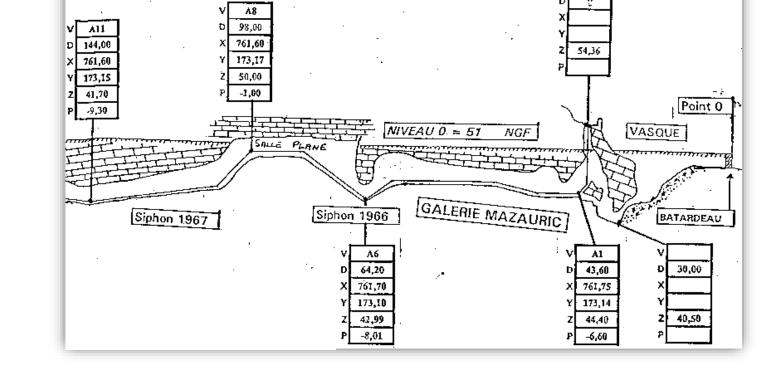


NAVSCOOT: Device acquiring the 3D morphology of the conduits trough acoustic resonance and measurements of the direction and velocity of its movements (guided by divers)

**TRACI:** Device injecting a given volume of solution of tracer after a 30min timer (installed and activated by divers)







50

A

Simplified 3D geometry of the main karst conduit arriving in the Nîmes spring, built based on plans and crosssections produced by speleologists



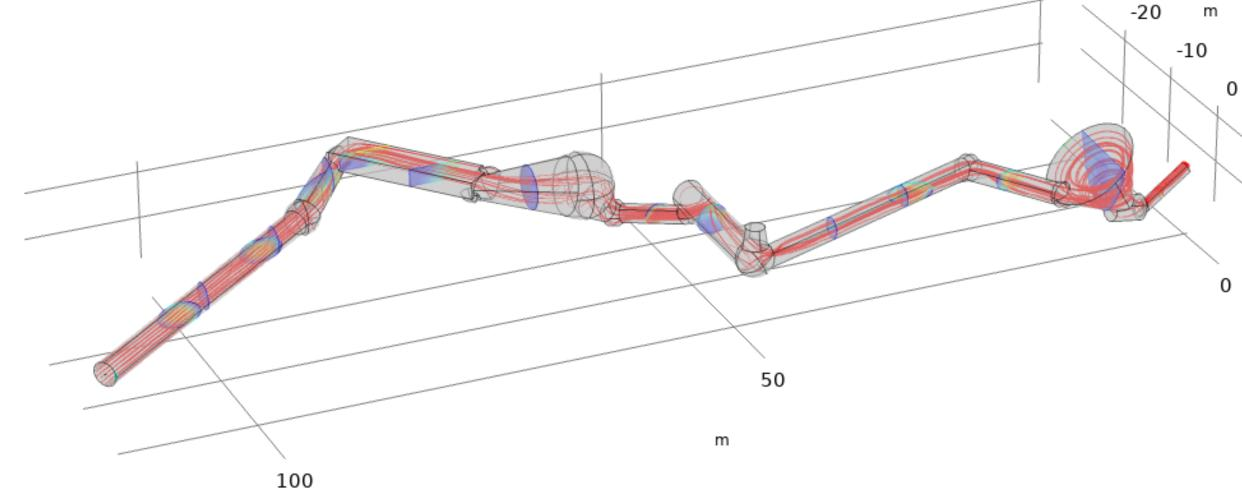


# Numerical modeling

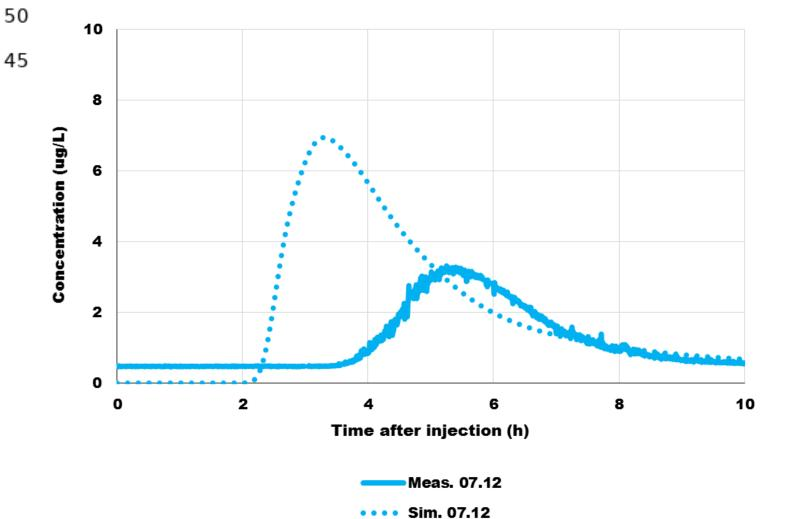
A 3D numerical model is built to simulate with accuracy the tracer tests experiments within the karst conduit. The aim of this model is to study the effects of the conduits morphology on both the tracer plume propagation and the breakthrough curves at the spring, by comparing the results obtained with either a simplified or precise geometry to a controlled tracer experiment.


## 1) <u>Inputs:</u>

- As a first step, a simplified geometry of the main collector is built based on cross-section maps.
- In a second step, the precise geometry acquired with the Navscoot will be used in the model.
- Experimental conditions (flowrate, quantity of tracer).
- ▼ Simulated stream lines (in red) in a steady state regime for a flow rate of 250L/s with the simplified geometry (Navier-Stokes flow physics)



Measured versus simulated breakthrough curve (tracer restitution) at the spring.
Measurements from the 07.12.2021 experiment.
Simulations with the simplified geometry






- Flows are simulated in steady state based on Navier-Stokes physics.
  - Tracer concentrations are simulated in time domain with the diluted transport physics.

# Aims of the project

- Develop devices able to acquire 3D precise geometry and morphology of flooded karst conduits
- Study the effects of conduits morphology on both the tracer plume propagation and tracer restitutions based on an accurate physic-based numerical model and hundred meter scales fully controlled field experiments
- ▼ Simulated tracer concentration in time domain in the simplified geometry of the main collector of the Nîmes spring (diluted species transport physics)



## Next steps

• Accurate acoustic imagery of the karst conduit

• Simulations of the experiments with the precise karst conduit's morphology

 Same application at the Lez spring, providing water supply for the city of Montpellier