

Termite constructions as patches of soil fertility in Cambodian paddy fields

Ratha Muon, Pinnara Ket, David Sebag, Hanane Aroui Boukbida, Pascal Podwojewski, Vincent Hervé, Vannak Ann, Pascal Jouquet

▶ To cite this version:

Ratha Muon, Pinnara Ket, David Sebag, Hanane Aroui Boukbida, Pascal Podwojewski, et al.. Termite constructions as patches of soil fertility in Cambodian paddy fields. Geoderma Régional, 2023, 33, pp.e00640. 10.1016/j.geodrs.2023.e00640. hal-04098870

HAL Id: hal-04098870

https://hal.science/hal-04098870

Submitted on 25 Sep 2023

HAL is a multi-disciplinary open access archive for the deposit and dissemination of scientific research documents, whether they are published or not. The documents may come from teaching and research institutions in France or abroad, or from public or private research centers.

L'archive ouverte pluridisciplinaire **HAL**, est destinée au dépôt et à la diffusion de documents scientifiques de niveau recherche, publiés ou non, émanant des établissements d'enseignement et de recherche français ou étrangers, des laboratoires publics ou privés.

1 Termite constructions as patches of soil fertility in

2 Cambodian paddy fields

3 Ratha Muon^{1,2*}, Pinnara Ket¹, David Sebag^{3,4}, Hanane Aroui Boukbida², Pascal 4 Podwojewski², Vincent Hervé⁵, Vannak Ann¹, Pascal Jouquet² 5 6 7 Addresses 8 1. Faculté d'Hydrologie et des Ressources en eau, RIC-WAE Research Unit, Institute of 9 Technology of Cambodia. Russian Federation Blvd, PO Box 86, 120404 Phnom Penh, 10 Cambodia 2. Sorbonne University, University Paris Est Creteil, IRD, CNRS, INRAe, Institute of 11 12 Ecology and Environmental Sciences (iEES-Paris), F-75005 Paris, France 13 3. Normandie University, UNIROUEN, UNICAEN, CNRS, M2C, 76000 Rouen, France 14 4. IFP Energies Nouvelles, Earth Sciences and Environmental Technologies Division, 1 et 4 15 avenue de Bois-Préau 92852 Rueil-Malmaison, France 5. Institut de Recherche sur la Biologie de l'Insecte, UMR7261, CNRS-University of Tours, 16 17 Parc Grandmont, 37200 Tours, France 18 19 20 21 22 23

^{*} Corresponding author: Ms. Ratha Muon, Tel: +85515 88 18 90, Email: ratha.muon@itc.edu.kh

Abstract

- 2 In Cambodia, termite mounds are commonly used by farmers as amendments to increase the fertility of their paddy fields. However, despite their utilization, their chemical and physical 3 properties have not been described yet. Therefore, the aim of this study was to analyze the 4 5 chemical and physical properties of two termite constructions commonly found in paddy fields: 6 (a) termitaria built and occupied by the fungus-growing termite *Macrotermes gilvus* and (b) 7 lenticular mounds that are initially built by termites but host a large diversity of other 8 invertebrates and plants. This study shows that these biogenic structures have very specific 9 properties. Termitaria were characterized by higher clay, phosphorus and electrical 10 conductivity than the surrounding soil. However, their effect on carbon dynamics was limited 11 to a modification of the interactions between soil organic matter and minerals and to the 12 presence of carbonates. At the same time, lenticular mounds appeared as patches of nutrients 13 in paddy fields because they were always enriched in carbon, nitrogen, and phosphorus in comparison with the surrounding cultivated soil. Lenticular mounds were also enriched in clay, 14 15 although this effect was only measured when the sand content in the surrounding environment was > 60%. Together with these changes, lenticular mounds were characterized by a lower bulk 16 17 density, higher saturated hydraulic conductivity (Ksat), and higher water holding capacity. In 18 conclusion, this study shows that termite constructions can be considered fertility and 19 biogeochemical hotspots in paddy fields, thus explaining their use by farmers for improving the fertility of their lands. 20
- 21 **Keywords:** Bioturbation, ecosystem services, water holding capacity, C sequestration, gley
- 22 soil

1. Introduction

1

2 Termites are among the most important soil invertebrates across the tropics (Wood and Sands 3 1978) due to their high abundance and impact on the decomposition of litter and other plantderived materials (Collins 1981; Schuurman 2005; Griffiths et al. 2019). However, what makes 4 termites almost unique among soil invertebrates is their capacity to regulate soil biological, 5 6 chemical, and physical properties through the construction of soil biogenic structures, such as 7 galleries, sheeting, and mounds (Jouquet et al. 2016b). For this reason, termites are commonly 8 considered key soil bioturbators and soil engineers (Dangerfield et al. 1988; Black and 9 Okwakol 1997; Jouquet et al. 2006). 10 Through their bioturbation activity, termites impact the dynamics of soil and water at different spatial and temporal scales (Bottinelli et al. 2015; Jouquet et al. 2016a). At a small 11 12 scale, termites have been compared to weathering agents because they influence the mineralogy 13 of clay and the properties of soil aggregates, which in turn influence soil organic matter and nutrient dynamics (Abbadie and Lepage 1989; Jouquet et al. 2002) as well as soil water-holding 14 15 capacity (Konaté et al. 1999; Suzuki et al. 2007; Traoré et al. 2019). At the soil profile scale, 16 termites use soils from various soil depths or specifically select soil particles of small sizes (i.e., clays) for the construction of their nest structures (Abe et al. 2009; Jouquet et al. 2017, 2002). 17 18 If the capacity of termites to enrich the soil in clay particles seems to be the rule (Holt and 19 Lepage 2000), their impact on soil organic matter is highly variable. For instance, several 20 studies showed higher C content in termite mounds than in the surrounding soil (De Souza et 21 al. 2020; Chen et al. 2021; Wakbulcho and Kenea 2021), while Cheik et al. (2018) found a negative or neutral effect of termite bioturbation activity. Finally, termites act as heterogeneity 22 23 drivers and shape the distribution of natural resources such as water and nutrients at the 24 landscape scale through the edification of mounds that are comparable to nutrient patches or

1 fertility islands (Dangerfield et al. 1988; Sileshi et al. 2010; Van der Plas et al. 2013; Cramer 2 and Midgley 2015; Davies et al. 2016; Jouquet et al. 2016a, 2011; Muvengwi et al. 2017; 3 Muvengwi and Witkowski 2020; Chen et al. 2021). The specific soil biological, chemical, and physical properties of termite mounds have 4 5 largely been described, especially in Africa, where they play a key role in the dynamics of 6 vegetation (e.g., Traoré et al. 2008) and increase the robustness and resilience of African 7 dryland ecosystems against water shortages and desertification (Bonachela et al. 2015). In 8 Brazil, termite activity is considered to be at the origin of the "murundus" structures, which 9 represent a quantity of soil equivalent to approximately 4,000 great pyramids of Giza (De Souza 10 and Delabie 2018; Martin et al. 2018; De Souza et al. 2020). In Asia, studies considering the 11 properties of termite mounds have mainly been restricted to India (Jouquet et al. 2020, 2017, 2015) and China (Chen et al. 2021). However, termite mounds are also conspicuous features 12 13 of the landscapes in the Lower Mekong Basin (Choosai et al. 2009; Miyagawa et al. 2011). In 14 Laos, lenticular mounds provide numerous ecosystem services, and their soil is also used for growing vegetables or as an amendment for increasing the soil fertility of paddy fields 15 16 (Miyagawa et al. 2011). In northeastern Thailand, their higher concentrations of C and nutrients 17 and higher clay content in comparison with the surrounding topsoil explain why farmers spread 18 termite mound soil in their lands to increase their soil fertility (Noble et al. 2004; Suzuki et al. 19 2007; Choosai 2010). Despite the fact that termite mounds are also commonly observed in 20 paddy fields in Cambodia and that their soil is often used as an amendment for increasing the 21 soil fertility of paddy fields or for growing vegetables (Muon pers. com.), there is a dearth of 22 information on their chemical and physical properties. The question of the impact of termites 23 on soil properties is, however, very important in paddy fields in Cambodia, where soils are mainly sandy and are characterized by low soil fertility and poor soil physical properties (i.e., 24 25 soils are highly compact with a low water-holding capacity) (White et al. 2006; Seng et al.

- 1 2007). In this environment, any enrichment in clay particles is likely to have a positive impact
- 2 on soil chemical and physical properties, especially the retention of organic matter and water
- 3 (Noble et al. 2004).
- Therefore, the aim of this study was to analyse the impact of termite bioturbation on soil
- 5 properties in Cambodian paddy fields. Our main hypothesis was that termite mounds can be
- 6 considered biogeochemical hotspots in paddy fields with higher clay, organic matter, and
- 7 nutrient contents, as well as higher water hydraulic conductivity and a higher water-holding
- 8 capacity.

9

10

11

2. Materials and methods

2.1. Study site and sampling procedure

- 12 The study was carried out in the Chrey Bak catchment, Cambodia, a long-term observatory and
- 13 research infrastructure of the Institute of Technology of Cambodia. This catchment is located
- in the watershed of Tonle Sap Lake (12°15'3.62"N, 104°40'6.21"E) and in the southwest of the
- provincial capital of Kampong Chhnang Province. It is covered by two districts, namely Tuek
- 16 Phos and Rolea Biér, approximately 700 km². 34% of the catchment is covered by forests, and
- the remaining is used for agriculture (32%) or consists of shrublands (27.4%) and grasslands
- 18 (5.4%) (JICA, 2003). The catchment is influenced by the tropical monsoon and has two distinct
- seasons: the dry season from November to April and the rainy season from May to October,
- with annual rainfall varying between 1400 and 2000 mm (MOWRAM 2014). Soils are mainly
- 21 Gleysols (Bridges et al. 1998) with varying sand contents (Muon, 2022). Soils were sampled
- 22 in three positions in the catchment (see supplementary file 1). Three soil categories were
- identified based on their sand contents: Group I (GI, very sandy soils with > 80% sand), Group
- 24 II (GII, moderately sandy, ~60% sand), and Group III (GIII, low sandy soils, ~40% sand) (see

1 supplementary file 2. GI was found in the lower part of the catchment, while GIII was found in 2 the upper reaches of the soil gradient. GII was sampled in both the lowland and upland. The slope of the catchment is variable and high (~37% on average) in the mountainous area in the 3 4 southwest region, while it is very gentle (slope < 12%) or almost flat in the cultivated area 5 (Mekong River Commission 2003), which is dominated by rain-fed paddy fields. Rice plots 6 were separated by small dikes for irrigation purposes. In this environment, soil bioturbation is 7 mainly carried out by termites, especially *Macrotermes gilvus* (Bathellier, 1927) which builds 8 termite mound nests, also called termitaria (TN) that are only occupied by M. gilvus (i.e., they 9 do not host inquiline species) and which are usually found on large lenticular mounds (LM, ~6 m³ and 16.88 m² on average) (see Josens et al., 2016; Harit and Jouquet, 2021 for examples of 10 'termite lenticular mounds'; see supplementary file 3 for a description of the method used for 12 the identification of M. gilvus). Although the origin and dynamics of LM are unknown, it is 13 commonly considered by local villagers that they come from the degradation and colonization 14 of abandoned TN by other termite species (e.g., Odontotermes spp. and Globitermes sulphureus), invertebrates (e.g., ants and earthworms) and plants (Figure 1; and see Inoue et al. 16 1997 for a description of LM), then suggesting very different properties and dynamics than those of TN. 17 18 Soil sampling occurred during the dry season in February 2020 because sampling sites 19 are unavailable during the rainy season when paddy fields are flooded. Five LM were selected 20 per soil group based on the presence of TN (n = 5 per soil group). The influence of termite bioturbation on soil properties was measured via the sampling of soil in three locations: (i) in 22 the topsoil (0-10 cm depth) of LM, (ii) from the outer wall of TN located on LM, and (iii) in the surrounding soil environment in the paddy field (CTRL) at 0–10 cm depth and at a distance of ~5 m ahead of each LM (Figure 1). The same procedure was repeated in the three soil groups 24 25 (GI, II and III), giving a total of 3 soil groups × 3 locations (LM, TN and CTRL) × 5 replicates

11

15

21

- 1 = 45 soil samples. Soil samples were air-dried in shade at air temperature for one week and
- 2 then sieved to 2 mm and stored in air tight plastic bags.

3

4 2.2. Soil chemical and physical analyses

5 The soil pH and electrical conductivity (EC) were determined in a 1:5 soil:water suspension 6 (Pansu and Gautheyrou, 2006) with portable pH and EC devices. The soil particle size distribution was measured after the destruction of organic matter by 30% hydrogen peroxide 7 8 (H₂O₂) and dispersion with sodium hexametaphosphate (Na₆O₁₈P₆). The proportion of sand 9 $(50-2000 \mu m)$ was obtained by sieving, while the proportions of silt $(2-50 \mu m)$ and clay (< 210 μm) were obtained by using ASTM 152H hydrometers (Gee and Or, 2002). The bulk densities of LM and CTRL were measured using 100 cm³ sample rings and dried at 105°C for 48 h. 11 12 Because of the hardness of TN soil, this method could not be used for measuring the soil bulk density of TN, that is why the paraffin-clod method (Blake 1965) was used for TN using large 13 size soil samples (~20-25 g in average). Concentrations of C and N were analysed using a 14 15 Thermo Scientific Flash 2000 organic elemental analyser. Total P was analysed by a spectrophotometer using a blank and standards prepared in the Olsen P extracting solution 16 (Estefan et al. 2013) with a Thermo Scientific GENESYS 30 Visible Spectrophotometer. 17 18 Exchangeable K was measured by the flame photometer method (Black et al. 1965) using S20 19 Superspec Series flame photometers. The saturated hydraulic conductivity (Ksat) of CTRL and 20 LM soils was analysed in the laboratory using the falling head method (Reynolds and Elrick 21 2002) with a Ksat device. Finally, the soil water holding capacity was determined at pF 0 by 22 the sand box (Eijkelkamp) and pF 2.5, 3, 3.2, and 4.2 by the pressure plate method (Dane and Hopmans 2002) using "Richards" pressure plate extractors. Because of the hardness of TN soil 23

and the difficulty to collect non-disturbed TN soil samples, *Ksat* and the soil water holding capacity were measured only for CTRL and LM.

3

4

5

6

7

8

9

10

11

12

13

14

15

16

17

18

19

20

21

22

23

24

25

Soil samples were analysed at IFPEN laboratory (Institut Français du Pétrole Énergies Nouvelles) with a Rock-Eval 6 device. This technique has been recommended for characterizing soil organic matter (Derenne and Quéné 2015; Disnar et al. 2003) and has proven relevance in various contexts (Malou et al. 2020; Romanens et al. 2019; Sebag et al. 2016; Thoumazeau et al. 2020), and for studying the impact of soil engineering organisms (Schomburg et al. 2019, 2018; Le Mer et al. 2020). The method uses ramped pyrolysis of organic matter under an artificial air supply (N2) between 200 and 650°C and then the combustion of residual carbon under oxidative conditions between 200 and 850°C. The released gases are quantified using a flame ionization detector (FID) for hydrocarbon compounds (HC) and infrared detectors (IR) for CO and CO₂. Qualitative and quantitative parameters are calculated by integrating the amounts of HC, CO, and CO₂ produced during thermal cracking of organic matter between defined temperature limits (Behar et al. 2001; Lafargue et al. 1998). Carbon contents were calculated by integrating the C moieties produced during thermal cracking and combustion-defined temperature limits, with TOC (%) calculated as the sum of all released carbon released at low temperatures from organic compounds and OrgC and MinC (%) consisting of organic and mineral carbon pools released at high temperatures. Soil organic matter quality was assessed with the hydrogen index (HI in mg HC/g TOC), calculated as the total amount of HC normalized to the TOC content. Soil organic matter thermal stability was assessed by combining two indices (denoted R- and I-index) calculated from five subdivided areas of the S2 thermograms related to HC (Sebag et al. 2016). By construction, the R-index relates to the thermally resistant and refractory pools of organic matter, while the I-index is related to the ratio between the thermally labile and resistant pools. As derived from a mathematical construct, these two indices may be inversely correlated when

OM stabilization results from progressive decomposition of labile organic compounds and relative enrichment in refractory compounds. Then, in the I/R diagram, the same "decomposition line model" describes the decreasing labile pools and concomitant increase in more thermally stable pools, as observed in compost (Albrecht et al. 2015) and in soils (Sebag et al. 2016; Matteodo et al. 2018; Thoumazeau et al. 2020). I/R diagrams were used to calculate the deviation of I-index values from LM and TN to those predicted from the regression line of the control soil.




Figure 1. Termite constructions in paddy fields in the Chrey Bak catchment, Cambodia: (a) Lenticular mounds covered by vegetation (LM), (b) Termitaria built by *M. gilvus* on the top of a lenticular mounds (TN), (c) control soil (photos: R. Muon, 2021; Jouquet, 2022).

2.3. Statistical analyses

- 2 Since soils were sampled in different locations in the catchment, linear mixed models with
- 3 elevation as random factor and Tukey tests were performed to assess differences between
- 4 means for the different soil structures (TN, LM and CTRL) and soil groups (GI to III). Prior to
- 5 running linear mixed models, data were tested for homogeneity of variance and normality using
- 6 Levene and Shapiro-Wilk tests. Differences among treatments were declared significant at the
- 7 P < 0.05 probability level. All statistical analyses and visualizations were carried out with R
- 8 version 4.1.1 (https://www.r-project.org/) using mainly lme4, ggplot2 and emmeans packages.

9

10

1

3. Results

- 3.1 Soil physical and chemical properties
- 12 The three soil groups were mostly differentiated from their soil particle size distribution (i.e.,
- no significant differences in C, N, or P contents, C:N ratio, pH or EC) (Figure 2 and Table 1).
- 14 The K content was higher in GIII than in GI, with intermediate value for GII. Conversely, the
- amount of sand was the highest in GI and the lowest in GIII, while intermediate sand contents
- were measured in GII. The opposite was found for the clay and silt contents, which were the
- 17 highest in GIII and the lowest in GI.



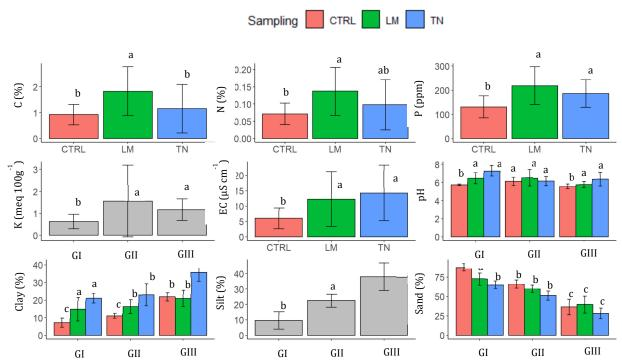


Figure 2. Histograms showing the impact of termite bioturbation (control soil "CTRL" in orange, lenticular mounds "LM" in green, and termitaria "TN" in blue) in the three soil groups (GI, GII and GIII) on the C, N, and P contents, pH and electrical conductivity (EC), and soil particle sizes (clay and sand contents) (n = 5), and on K and silt contents (no termite bioturbation effect, n = 10). Histograms with different letters are significantly different at P < 0.05 (mixed linear model with elevation as random factor).

Table 1 Results of the linear mixed models testing the influence of termite bioturbation

(i.e., termite mound nests, lenticular mounds, and reference soil) and soil groups

(i.e., GI, GII and GIII) on soil properties with elevation as random factor.

*** < 0.001, ** < 0.01, * < 0.05

	Bioturbation (a)		Soil Groups (b)		(a) \times (b)	
	<i>F</i> -values			<i>P</i> -values	<i>F</i> -values	<i>P</i> -values
C (%)	5.53	0.008 **	2.30	0.302	32.87	0.829
N (%)	5.20	0.011 *	5.42	0.156	0.46	0.760
C:N	1.68	0.201	4.64	0.177	0.10	0.980
P (ppm)	9.028	< 0.001 ***	0.15	0.899	1.09	0.377
K (meq 100g ⁻¹)	3.67	0.036 *	2.05	0.328	4.09	0.008 **
EC (μS cm ⁻¹)	6.32	0.005 **	1.18	0.458	1.60	0.197
pН	8.92	< 0.001 ***	4.47	0.182	3.21	0.024 *
Clay (%)	35.02	< 0.001 ***	11.75	0.078	3.15	0.026 *
Silt (%)	0.45	0.637	32.18	0.030 *	1.61	0.193
Sand (%)	16.48	< 0.001 ***	115.74	< 0.001 ***	2.14	0.096

Bioturbation by termites significantly influenced soil properties apart from the C:N ratio, which was influenced neither by termite bioturbation nor by the soil groups (Table 1). The C, N and P contents and EC were only influenced by termite bioturbation (i.e., not influenced by soil groups). Higher C, N and P contents were measured in LM than in CTRL (Figure 2). LM was also characterized by intermediate EC value between those measured in CTRL and TN (P > 0.05 for both CTRL and TN). TN had similar C content to CTRL but intermediate N content to those measured in CTRL and LM (P > 0.05 for both). TN was also characterized by a higher P content and a higher EC than that of CTRL (P < 0.05 for both).

Termite bioturbation did not influence the soil pH, except in the sandiest soil group (GI) where a higher soil pH was measured in TN than in CTRL (Figure 2). In GI, LM had intermediate soil pH values between those of CTRL and TN (P > 0.05 in both cases). Clay and sand contents were also influenced by termite bioturbation. The clay content was always higher

1 in TN than in CTRL, while the enrichment in clay was only measured in GI and GII for LM. 2 Conversely, the sand content was reduced in TN in comparison with CTRL, although this impact was only measured in the first soil group (i.e., P > 0.05 for GII and GIII). 3 4 3.2 Carbon pools measured by Rock-Eval® analysis 5 6 Soil groups had no influence on the soil properties measured by Rock-Eval (Table 2). Higher 7 OrgC content was measured in LM than in TN and CTRL (P > 0.05 between TN and CTRL). In general, MinC content was very low. However, their concentrations were the highest in TN 8 9 in comparison with the other treatments for all soil groups (P > 0.05 in all cases). While HI was 10 lower in TN than in LM and CTRL, the differences were nonsignificant. Finally, no significant 11 differences in R-index values were measured (P > 0.05). 12 Comparatively, I/R values from LM and CTRL were lower than those of the general regression model (Figure 3). The distribution of the data was more variable for TN, with values 13 both higher and lower than those of the general model. This difference in variability shows a 14 15 higher deviation of the I-index from control soils for TN than for LM (Figure 4).

16

18

19

20

21

22

23

24

17 3.3 Soil porosity and water dynamics

The soil bulk density (BD) reached between 1.4 and almost 1.7 g cm⁻³ in CTRL. The BD value was influenced by both the location (i.e., soil group effect, P < 0.001) and the termite bioturbation (P < 0.001) (Table 3). CTRL and TN had similar BD values, independent of the soil groups. Conversely, the soil BD was lower in LM than in CTRL and TN, except in GI, where BD in TN was similar to that in LM and CTRL. The lower BD in LM was also associated with a higher *Ksat* in LM soil than in CTRL (P = 0.005), independent of the soil groups (P = 0.084) (Figure 5). Water-holding capacity was also significantly higher in LM than in CTRL

- at pF 4.2, 3.2 and 2.5, independent of the location (soil group effect, P > 0.05) (Table 4 and
- 2 Figure 6).
- 3 Table 2. Results from the Rock Eval analysis showing the percentages of organic (OrgC) and
- 4 mineral C contents (MinC) and HI (in mg HC g⁻¹ TOC) and the R index for termite mound
- 5 nests (TN), lenticular mounds (LM), and the surrounding paddy field (control, CTRL) found
- 6 in the three soil groups (GI, GII, and GIII) in the Chrey Bak catchment. Numbers in parentheses
- 7 are standard errors of the means (n = 5).
- 8 P-values correspond to the results of the linear mixed models testing the influence of termite
- 9 bioturbation (i.e., LM, TN, and CTRL) and soil groups (i.e., groups I, II and III) on soil
- properties with elevation as random factor. Values with similar letters are significantly similar
- 11 at P > 0.05.
- 12 *** P < 0.001, * P < 0.05

	Soil types	OrgC (%)	MinC (%)	HI (mg HC g ⁻¹ TOC)	R index
	CTRL	$0.49^{b}(0.12)$	$0.01^{b}(0.00)$	238.6 (9.15)	0.58 (0.02)
GI	LM	$1.06^{a}(0.16)$	$0.00^{b}(0.01)$	215.8 (10.28)	0.60 (0.01)
	TN	$0.62^{b}(0.06)$	$0.07^{a}(0.02)$	191.0 (20.60)	0.61 (0.01)
	CTRL	$0.85^{b} (0.09)$	$0.00^{b} (0.00)$	253.4 (14.22)	0.53 (0.02)
GII	LM	$1.63^{a} (0.40)$	$0.02^{b}(0.02)$	215.4 (23.63)	0.56 0.01)
	TN	$0.74^{b} (0.19)$	$0.03^{a} (0.00)$	158.6 (10.43)	0.55 (0.03)
	CTRL	$1.08^{b}(0.11)$	$0.00^{b} (0.00)$	191.2 (7.96)	0.61 (0.01)
GIII	LM	$1.94^{a} (0.45)$	$0.01^{b} (0.00)$	197.4 (18.72)	0.58 (0.02)
	TN	$1.60^{b} (0.59)$	$0.05^{a}(0.01)$	136.6 (28.48)	0.61 (0.01)
Bioturbation (a)		P = 0.011 *	<i>P</i> < 0.001***	P = 0.7531	P = 0.490
Soil groups (b)		P = 0.285	P = 0.117	P = 0.139	P = 0.092
$(a) \times (b)$		P = 0.786	P = 0.320	P = 0.489	P = 0.435

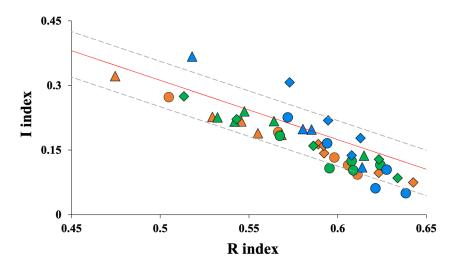


Figure 3. I- vs. R-index diagram for termitaria and lenticular mounds, and control soils. The dashed line represents the 'humic trend' measured by Sebag et al. (2016). The I-index is shown on the vertical axis (control 'CTRL' in orange, lenticular mounds 'LM' in green, and termitaria 'TN' in blue). Soil groups are GI in circles, GII in triangles, and GIII in squares.

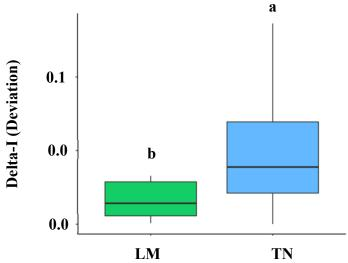


Figure 4. Histogram showing the deviation of I-index values of lenticular mounds (LM) and termitaria (TN) from those of the control soils (CTRL) (average values for the three soil groups). Vertical bars are standard errors (n = 15). Differences are significantly different

1 at P < 0.05.

Table 3 Differences in soil bulk density (BD, in g cm⁻³) in termite mound nests (TN), lenticular mounds (LM), and control soils (CTRL) in the three groups of soil. Numbers in parentheses are standard errors of the mean. P-values correspond to the results of the linear mixed models testing the influence of termite bioturbation (i.e., LM, TN, and CTRL) and soil groups (i.e., GI, GII and GIII) on soil properties with elevation as random factor. Values with similar letters are significantly similar at P > 0.05. *** P < 0.001

	Soil types	$BD (g cm^{-3})$
	CTRL	1.66 ^a (0.08)
GI	LM	$1.41^{ab}(0.06)$
	TN	$1.58^{a}(0.05)$
	CTRL	$1.51^{a}(0.03)$
GII	LM	$1.18^{b}(0.10)$
	TN	$1.54^{a}(0.04)$
	CTRL	$1.38^{ab}(0.04)$
GIII	LM	$1.21^{b}(0.06)$
	TN	$1.45^{ab}(0.06)$
Bioturbation (a)		<i>P</i> < 0.001 ***
Soil groups (b)		P < 0.001***
$(a) \times (b)$		P = 0.436

4. Discussion

4.1 Termite constructions as nutrient patches

In the Lower Mekong Basin, LM are conspicuous features of the landscape. At our study site, their density was not influenced by the location within the catchment or by the soil types, reaching 2 mounds ha⁻¹, which corresponds to ~6 m³ soil ha⁻¹ on average. One striking conclusion of this study is that LM always constitutes patches of nutrients in paddy fields, with higher C and nutrient (N and P) contents than the surrounding topsoil. TN was also enriched in

1	P in comparison with the reference soil, but no difference in C or N content was found.
2	Enhancement in C content in LM was confirmed by Rock-Eval® analysis. However, termite
3	bioturbation did not influence the R- index and HI value, suggesting similar soil organic matter
4	quality (Barré et al., 2016; Sebag et al., 2016). Nevertheless, the I/R diagram showed specific
5	SOM-mineral interactions in TN in comparison with both LM and CTRL. Indeed, while LM
6	and CTRL samples were distributed along the 'decomposition line' (i.e., the red line in Figure
7	3), TN samples were characterized by high variability. This result suggests the presence of
8	variable proportions of labile but unstable organic matter fractions in TN, most likely of saliva
9	origin and/or of organic fractions stabilized by adsorption on mineral surfaces. Such changes
10	could be attributed to the total reorganization of the interactions between SOM and minerals
11	during the molding of individual soil pellets by termites, as well as the enrichment of clay
12	particles in TN. Indeed, TN was always enriched in clay in comparison with the surrounding
13	soil, although a reduction in sand was only measured when the sand content of the paddy field
14	was > 80% (i.e., GI). LM was also enriched in clay, but this effect was only measured when
15	the sand content of the paddy field was $> 60\%$ (i.e., GI and GII). Therefore, these findings
16	confirm the general assumption that termites' impact on soil texture is preponderant in sandy
17	and poor soils, while it is more limited in more clayey soil (e.g., Jouquet et al. 2015; Bera et al.
18	2020). In sandy soil, the construction of termitaria usually requires the selection of clay
19	particles, which might come from the deeper soil layers (Abe et al., 2009; Jouquet et al., 2017),
20	and the incorporation of organic matter (C and N), i.e., mostly saliva that fungus-growing
21	termites use for ensuring cohesion between particles (Holt and Lepage, 2000; Jouquet et al.,
22	2022; Zachariah et al., 2017).
23	As observed by others (Bera et al. 2020; Cheik et al. 2018; Jouquet et al. 2015; Subi and
24	Sheela 2020), a higher soil pH was found in termite constructions in comparison with the
25	surrounding soil in GI. Interestingly, this higher soil pH was associated with the highest MinC

1

2

3

4

5

6

7

8

9

10

11

12

13

14

15

16

17

18

19

20

21

22

23

24

25

values in TN. Although its concentration was very low (< 1%), the presence of mineral C was highly surprising in the Chrey Bak catchment, where the soil is acidic. Since a Pisoplinthic horizon was found at approximately 80 cm depth, we consider it unlikely that mineral C came from the deeper soil layers. Examination of the thermograms measuring the fluxes of CO₂ and CO during pyrolysis shows the presence of 2 synchronous peaks between 500 and 525 °C, observed in oxalate-rich samples (see supplementary file 4). These peaks are not observed in CTRL and suggest that high MinC value in TN could correspond to biogenic carbonate, which could be derived from the oxalotrophic activity of termite-associated fungi and bacteria feeding on decaying oxalogenic plant tissues (Cailleau et al. 2011; Mujinya et al. 2011; Suryavanshi et al. 2016; Francis and Poch 2019; Jouquet et al. 2022). Additionally, these oxalate crystals could also have a bacterial (Hervé et al. 2016) or fungal origin (Hervé et al. 2021). Since termite constructions harbour microbial communities distinct from those present in the surrounding soil (Baker et al. 2020), oxalogenic microorganisms could be more abundant in termite constructions than in soil. To form CaCO₃ from the oxidation of calcium oxalate, the soil pH needs to reach the stability of calcite, i.e., pH 8.4 under conventional surface conditions of temperature and pressure. This pH is likely to be reached during the digestion of organic residues by termites (pH = 9.5 in the paunch of *Macrotermes subhyalinus*, Anklin-Mühlemann et al. 1995). Even if the soil pH is lower than 8.4 in TN, it is also possible that such a value could be reached at a very small scale (e.g., Kim and Or 2019) within the soil pellets produced by termites by building their nests. Finally, the oxidation of oxalate by oxalotrophic bacteria can also locally increase the soil pH, making CaCO3 precipitation possible in an overall acidic environment. Enhancement in soil pH increases the cationic exchange capacity of soil organic matter and 1:1 minerals in soil (Brady and Weil 2010) and therefore its ability to hold nutrients. Indeed, together with these enrichments in clay, C and N contents, termites also enhanced the concentrations of exchangeable basic cations and nutrients in their constructions (Jouquet et al.

2011; Abe et al. 2011; Bera et al. 2020; Chisanga et al. 2020). Our study confirmed this increase in soil fertility with higher amount of total P in termite constructs. The impact of termite bioturbation activity on the amount of available P is usually related to the functional groups to which termite species belong (López-Hernández et al. 2006). Previous studies showed that fungus-growing termites increase the sorption of P in soil (i.e., reduce the amount of available P) in comparison with the surrounding soil (López-Hernández et al. 2006; Bera et al. 2020). Therefore, more research is needed to determine whether the higher amount of total P in LM and TN is associated with a higher availability of P in soil.

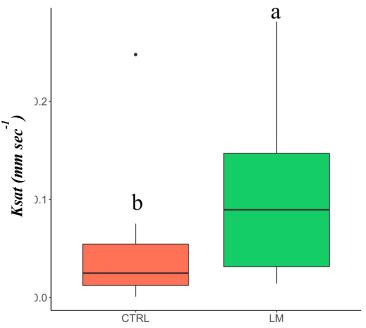


Figure 5. Saturated hydraulic conductivity (Ksat) in lenticular mounds (LM) and control soil (CTRL) (average values for the three soil groups). Vertical bars are standard errors (n = 13). Histograms with different letters for the same location are significantly different at P < 0.05.

- Table 4. Results of the linear mixed models testing the influence of termite bioturbation (i.e.,
- termite mound nests, lenticular mounds, and reference soil) and soil groups (i.e., GI, GII and
- GIII) on water the content at pF 0, 2.5, 3, 3.5 and 4.2 with elevation as random factor.
- *** < 0.001, ** < 0.01, * < 0.05

	Biotu	Bioturbation (a)		Soil Groups (b)		(a) × (b)	
	F-values	<i>P</i> -values	F-values	<i>P</i> -values	<i>F</i> -values	P-values	
pF0	0.38	0.545	0.69	0.590	0.81	0.455	
pF2	.5 8.24	0.009 **	7.79	0.114	0.02	0.975	
pF3	3.31	0.082	13.74	0.068	0.02	0.978	
pF3	.2 4.95	0.036 *	12.66	0.073	0.11	0.893	
pF4	.2 14.71	< 0.001 ***	5.96	0.144	0.46	0.638	



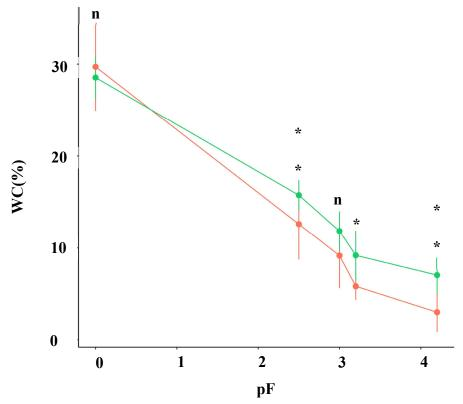


Figure 6. Soil water content at different pFs for the lenticular mound (LM) in green and control soils (CTRL) in orange in the different soil groups. Vertical bars are the standard errors, and the stars are significantly different at P < 0.05.

4.2 Termite bioturbation improves soil water dynamics

As shown in other ecosystems, sandy soils can be highly susceptible to compaction (Huang and Hartemink, 2020). This is especially true in the Lower Mekong Basin when the ploughing of soil and the harvesting of rice are mechanized (Gürsoy 2021). At our study site, the high compaction of soil is unlikely to be a problem for the cultivation of rice when it is submerged by water, and it can even be looked at to avoid the leaching of nutrients (Patel and Singh 1981). However, a high bulk density can become a real issue in periods of water shortage (Hoque and Kobata 2000) because of the hardness of soil, which can reduce the ability of rice roots to grow

(Hasegawa et al., 1985; Iijima et al., 1991). In Cambodia, agriculture is hampered by erratic rainfall at the beginning of the rainy season, with a temporary period of drought threatening the seedlings and the growth of rice and thus, rice productivity (Tsubo et al. 2009). Therefore, the lower bulk density measured in lenticular mounds is interesting because it shows that bioturbation (i.e., the production of subterranean tunnels by termites and other invertebrates and the production of macropores by roots) associated with a limited increase in clay particles and organic matter can significantly improve soil structure and both the infiltration of water and the water-holding capacity of soil. This was evidenced by the higher values of Ksat measured in lenticular mounds in comparison with the surrounding topsoil, as well as by the significantly higher water retention measured at pF 2.5, 3.2, and 4.2.

The high compaction (i.e., extremely low soil porosity) of *Macrotermes* spp. termitaria has been described in several ecosystems (Holt and Lepage 2000; Abe et al. 2009; Traoré et al. 2019; Bera et al. 2020) and explains the extremely high resistance of these soil structures to the attack of predators and to the weathering impact of rain (Jouquet et al. 2004). Our study confirmed the very high bulk density of *M. gilvus* termitaria. The water retention curves and *Ksat* could not be measured from TN samples. However, the higher clay content in TN but similar soil bulk density than in CTRL suggested a very specific organization of the soil porosity and a very low diffusion of water within termitaria.

5. Conclusion

Two key conclusions and perspectives came out from this study. First, we confirmed that termite constructions could be seen as nutrient patches in paddy fields, explaining why farmers use these soil types to improve the fertility of their lands (Noble et al. 2004; Suzuki et al. 2007; Sarcinelli et al. 2013; Subi and Sheela 2020; Chisanga et al. 2020). In addition to increasing

- the chemical fertility of soil, the amendment of LM and TN by farmers is also likely to improve
- 2 the physical properties of soil. More research is now needed to determine if the amendment of
- 3 LM soil can also enhance the water holding capacity of cultivated soils. This impact could be
- 4 very important in Cambodian paddy fields, where the management of water is considered to be
- 5 a key issue (Chem et al. 2011).
- 6 Second, we evidenced the presence of carbonates in TN, most likely due to the
- 7 stimulation of specific bacteria and fungi associated with the production of carbonate nodules
- 8 within microhabitats. This result is especially interesting because, although the concentration
- 9 of carbonate is very low, it can favourably impact both the soil fertility and the sequestration
- of C in paddy fields, which are known to be important emitters of methane (Li 2010). Therefore,
- more research is also needed to identify the ecological processes and biological actors
- 12 associated with the production of carbonates in TN and to determine if they could be used to
- increase the soil fertility and the sequestration of C in cultivated soils.

14

15

Acknowledgements

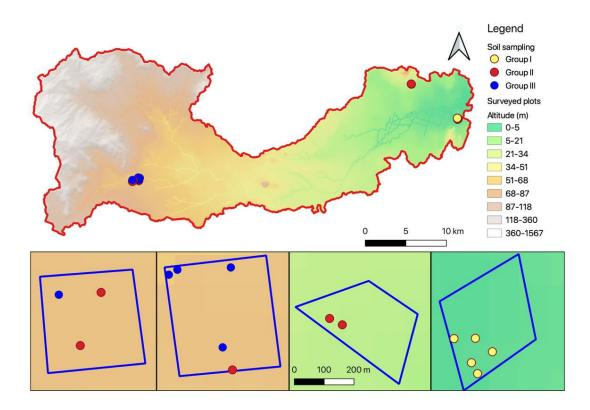
- We are particularly grateful to Boreborey Ty for her access to the laboratory and to Daniel
- 17 Pillot and Herman Ravelojaona (IFPEN, France) for their technical supports in Rock-Eval®
- analysis, a trademark registered by IFP Energies Nouvelles. This work is part of the PhD of
- 19 Ratha Muon who was supported by a grant co-funded by the French Embassy (BGF) in
- 20 Cambodia, the Cambodian Ministry of Education, Youth and Sports, the Institute of
- 21 Technology of Cambodia (ITC) and the French Institute of Research for Development (IRD,
- program ARTS).

1 Conflict of interest

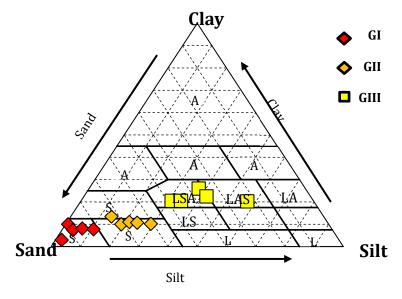
2 Authors declare no competing interests.

3

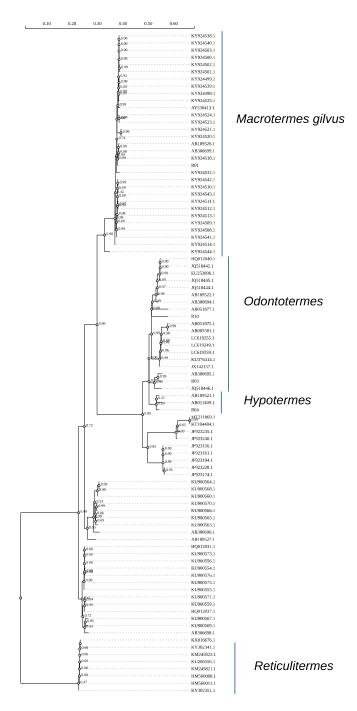
1 Supplementary file.



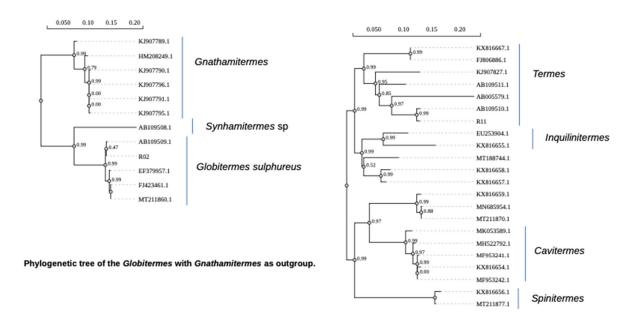
- 3 S1. Map of the Chrey Bak catchment showing the location of the sampling plots for the three
- 4 soil groups. The coordinate positions of the centre of the plots are displayed.



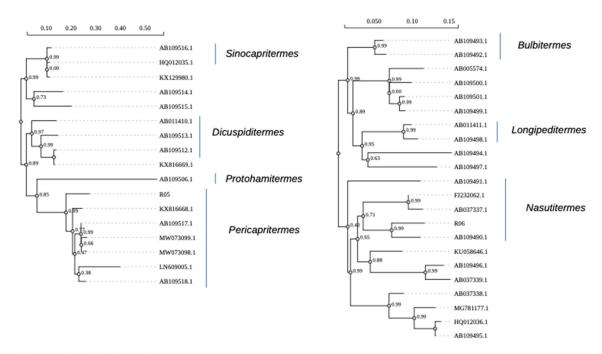
2 S2. Soil texture triangle showing the different soil groups (GI to GIII)



Phylogenetic tree of the Macrotermitinae with Reticulitermes as outgroup.

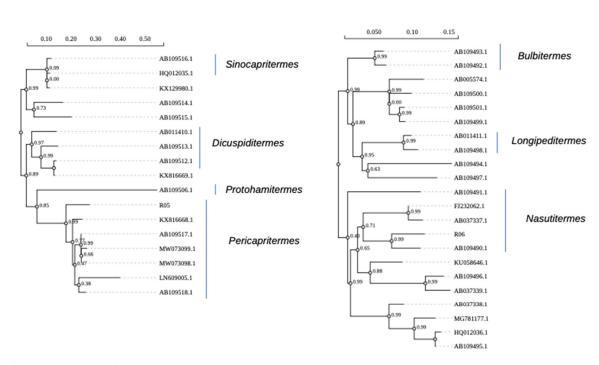


Phylogenetic tree of the Termes group.



Phylogenetic tree of the Pericapritermes group.

Phylogenetic tree of the Nasutitermes group.



Phylogenetic tree of the Pericapritermes group.

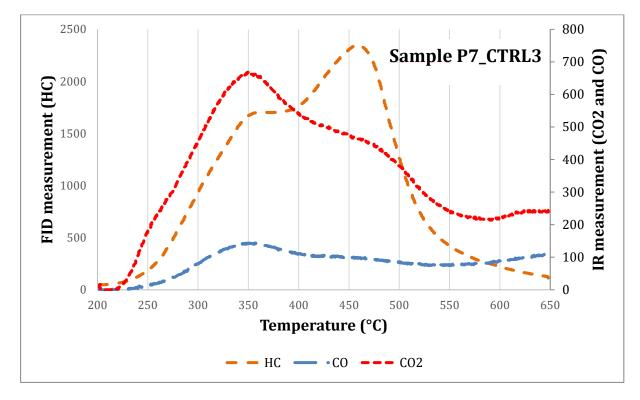
Phylogenetic tree of the Nasutitermes group.

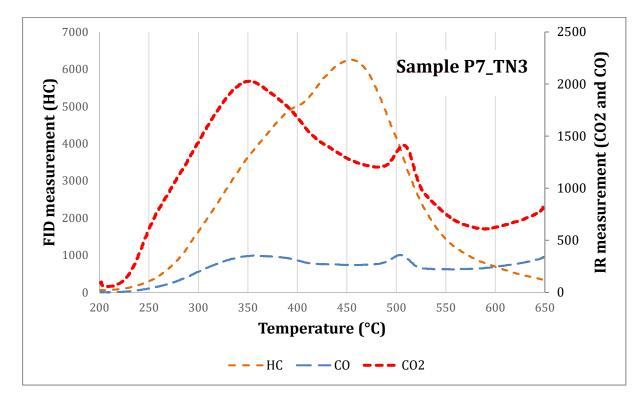
2

3

1

S3. DNA extraction and termite identification





- S4. Examples of thermograms (S2HC, S3CO and S3CO2) obtained by Rock-Eval® pyrolysis
- 5 of (A) CTRL samples and (B) TN samples. The existence of a sharp peak between 500 and

- 1 525°C on the S3CO and S3CO2 themograms of the N sample is characteristic of the presence
- 2 of oxalates, most likely CaC₂O₄.

3

1	References:
2	Abbadie, L., Lepage, M., 1989. The role of subterranean fungus comb chambers (isoptera,
3	macrotermitinae) in soil nitrogen cycling in a preforest savanna (côte divoire). Soil Biol
4	Biochem. 21, 1067–1071. https://doi.org/10.1016/0038-0717(89)90045-X
5	Abe, S.S., Watanabe, Y., Onishi, T., Kotegawa, T., Wakatsuki, T., 2011. Nutrient storage in
6	termite (Macrotermes bellicosus) mounds and the implications for nutrient dynamics in
7	a tropical savanna Ultisol. Soil Sci. Plant Nutr. 57, 786–795.
8	https://doi.org/10.1080/00380768.2011.640922
9	Abe, S.S., Yamamoto, S., Wakatsuki, T., 2009. Soil-particle selection by the mound-building
10	termite Macrotermes bellicosus on a sandy loam soil catena in a Nigerian tropical
11	Savanna. J. Trop. Ecol. 25, 449–452. https://doi.org/10.1017/S0266467409006142
12	Albrecht, R., Sebag, D., Verrecchia, E., 2015. Organic matter decomposition: bridging the
13	gap between Rock-Eval pyrolysis and chemical characterization (CPMAS13C NMR).
14	Biogeochemistry 122, 101–111. https://doi.org/10.1007/s10533-014-0033-8
15	Anklin-Mühlemann, R., Bignell, D.E., Veivers, P.C., Leuthold, R.H., Slaytor, M., 1995.
16	Morphological, microbiological and biochemical studies of the gut flora in the fungus-
17	growing termite Macrotermes subhyalinus. J. Insect Physiol. 41, 929–940.
18	https://doi.org/10.1016/0022-1910(95)00062-Y
19	Baker, C.C.M., Castillo Vardaro, J.A., Doak, D.F., Pansu, J., Puissant, J., Pringle, R.M.,
20	Tarnita, C.E., 2020. Spatial patterning of soil microbial communities created by fungus-
21	farming termites. Mol. Ecol. 29, 4487–4501. https://doi.org/10.1111/mec.15585
22	Barré, P., Plante, A.F., Cécillon, L., Lutfalla, S., Baudin, F., Bernard, S., Christensen, B.T.,
23	Eglin, T., Fernandez, J.M., Houot, S., Kätterer, T., Le Guillou, C., Macdonald, A., van
24	Oort, F., Chenu, C., 2016. The energetic and chemical signatures of persistent soil

- Bathellier, J., 1927. Contribution à l'étude systématique et biologique des termites de
- 2 l'Indochine. Société d'éditions géographiques, maritimes et coloniales.
- 3 Behar, F., Beaumont, V., De B. Penteado, H.L., 2001. Rock-Eval 6 Technology:
- 4 Performances and Developments. Oil Gas Sci. Technol. 56, 111–134.
- 5 https://doi.org/10.2516/ogst:2001013
- 6 Bera, D., Bera, S., Chatterjee, N. Das, 2020. Termite mound soil properties in West Bengal,
- 7 India. Geoderma Reg. 22, e00293. https://doi.org/10.1016/j.geodrs.2020.e00293
- 8 Black, C.A., Evans, D.D., White, J.L., Ensminger, L.E., Clark, E.E., 1965. Methods of soil
- 9 analysis, Part 2. Am. Soc. Agron. Monogr.
- 10 Black, H.I.J., Okwakol, M.J.N., 1997. Agricultural intensification, soil biodiversity and
- agroecosystem function in the tropics: the role of termites. Appl. Soil Ecol. 6, 37–53.
- 12 https://doi.org/10.1016/S0929-1393(96)00153-9
- 13 Blake, G.R., 1965. Bulk Density 1. Methods soil Anal. Part 1. Phys. Mineral. Prop. Incl. Stat.
- 14 Meas. Sampl. 374–390.
- Bonachela, J.A., Pringle, R.M., Sheffer, E., Coverdale, T.C., Guyton, J.A., Caylor, K.K.,
- Levin, S.A., Tarnita, C.E., 2015. Termite mounds can increase the robustness of dryland
- ecosystems to climatic change. Science (80-.). 347, 651–655.
- 18 https://doi.org/10.1126/science.1261487
- Bottinelli, N., Jouquet, P., Capowiez, Y., Podwojewski, P., Grimaldi, M., Peng, X., 2015.
- Why is the influence of soil macrofauna on soil structure only considered by soil
- 21 ecologists? Soil Tillage Res. 146, 118–124. https://doi.org/10.1016/j.still.2014.01.007
- Brady, N.C., Weil, R.R., 2010. Elements of the nature and properties of soils.
- Bridges, E.M., Batjes, N.H., Nachtergaele (EDS.), F.O., 1998. World Reference Base for Soil
- 24 Resources: Atlas. ISSS Working Group RB, ISRIC-FAO-ISSS.
- 25 Cailleau, G., Braissant, O., Verrecchia, E.P., 2011. Turning sunlight into stone: The oxalate-

1	carbonate pathway in a tropical tree ecosystem. Biogeosciences 8, 1755–1767.
2	https://doi.org/10.5194/bg-8-1755-2011
3	Cheik, S., Bottinelli, N., Sukumar, R., Jouquet, P., 2018. Fungus-growing termite foraging
4	activity increases water infiltration but only slightly and temporally impacts soil physical
5	properties in southern Indian woodlands. Eur. J. Soil Biol. 89, 20–24.
6	https://doi.org/10.1016/j.ejsobi.2018.09.001
7	Chem, P., Hirsch, P., Someth, P., 2011. Hydrological analysis in support of irrigation
8	management. CDRI Work. Pap. Ser. No. 59.
9	Chen, C., Zou, X., Wu, J., Zhu, X., Jiang, X., Zhang, W., Zeng, H., Liu, W., 2021.
10	Accumulation and spatial homogeneity of nutrients within termite (Odontotermes
11	yunnanensis) mounds in the Xishuangbanna region, SW China. Catena 198, 105057.
12	https://doi.org/10.1016/j.catena.2020.105057
13	Chisanga, K., Mbega, E.R., Ndakidemi, P.A., 2020. Prospects of using termite mound soil
14	organic amendment for enhancing soil nutrition in Southern Africa. Plants 9, 649.
15	https://doi.org/10.3390/plants9050649
16	Choosai, C., 2010. Biological activity in paddy fields: the role of soil engineers in ecosystem
17	functioning.
18	Choosai, C., Mathieu, J., Hanboonsong, Y., Jouquet, P., 2009. Termite mounds and dykes are
19	biodiversity refuges in paddy fields in north-eastern Thailand. Environ. Conserv. 36, 71.
20	https://doi.org/10.1017/S0376892909005475
21	Collins, N.M., 1981. The role of termites in the decomposition of wood and leaf litter in the
22	Southern Guinea savanna of Nigeria. Oecologia 51, 389–399.
23	https://doi.org/10.1007/BF00540911
24	Cramer, M.D., Midgley, J.J., 2015. The distribution and spatial patterning of mima-like
25	mounds in South Africa suggests genesis through vegetation induced aeolian sediment

- deposition. J. Arid Environ. 119, 16–26. https://doi.org/10.1016/j.jaridenv.2015.03.011
- 2 Dane, J.H., Hopmans, J.W., 2002. Pressure plate exractor, in: Methods of Soil Analysis: Part
- 3 4 Physical Methods. Soil Science Society of America, Madison, Wisconsin., pp. 688–
- 4 690.
- 5 Dangerfield, A.J.M., Mccarthy, T.S., Ellery, W.N., Journal, S., 1988. The mound-building
- 6 termite *Macrotermes michaelseni* as an ecosystem engineer. Trop. Ecol. 14, 507–520.
- 7 Davies, A.B., Baldeck, C.A., Asner, G.P., 2016. Termite mounds alter the spatial distribution
- 8 of African savanna tree species. J. Biogeogr. 43, 301–313.
- 9 https://doi.org/10.1111/jbi.12633
- 10 De Souza, H.J., Delabie, J.H.C., 2018. Fine-scale spatial distribution of murundus structures
- in the semi-arid region of Brazil. Austral Ecol. 43, 268–279.
- 12 https://doi.org/10.1111/aec.12562
- De Souza, H.J., Delabie, J.H.C., Sodré, G.A., 2020. Termite participation in the soil-forming
- processes of "murundus" structures in the semi-arid region of Brazil. Rev. Bras. Ciência
- do Solo 44, 1–18. https://doi.org/10.36783/18069657rbcs20190133
- Derenne, S., Quéné, K., 2015. Analytical pyrolysis as a tool to probe soil organic matter. J.
- 17 Anal. Appl. Pyrolysis 111, 108–120. https://doi.org/10.1016/j.jaap.2014.12.001
- Disnar, J.R., Guillet, B., Keravis, D., Di-Giovanni, C., Sebag, D., 2003. Soil organic matter
- 19 (SOM) characterization by Rock-Eval pyrolysis: Scope and limitations. Org. Geochem.
- 20 34, 327–343. https://doi.org/10.1016/S0146-6380(02)00239-5
- Estefan, G., Sommer, R., Ryan, J. 2013. Methods of soil, plant, and water analysis. *A manual*
- for the West Asia and North Africa region, 3, 65-119
- Francis, M.L., Poch, R.M., 2019. Calcite accumulation in a South African heuweltjie: Role of
- the termite *Microhodotermes viator* and oribatid mites. J. Arid Environ. 170, 103981.
- 25 https://doi.org/10.1016/j.jaridenv.2019.05.009

- 1 Gee, G.W., Or, D., 2002. 2.4 Particle-Size Analysis, in: Vadose Zone Journal. pp. 255–293.
- 2 https://doi.org/10.2136/sssabookser5.4.c12
- 3 Griffiths, H.M., Ashton, L.A., Evans, T.A., Parr, C.L., Eggleton, P., 2019. Termites can
- 4 decompose more than half of deadwood in tropical rainforest. Curr. Biol. 29, R118–
- 5 R119. https://doi.org/10.1016/j.cub.2019.01.012
- 6 Gürsoy, S., 2021. Soil compaction due to increased machinery intensity in agricultural
- 7 production: its main causes, effects and management, in: Technology in Agriculture.
- 8 IntechOpen. https://doi.org/10.5772/intechopen.98564
- 9 Harit, A.K., Jouquet, P., 2021. Origin and dynamics of termite mound soils in Southern India.
- Asian Soil Res. J. 5, 19–23. https://doi.org/10.9734/asrj/2021/v5i430115
- Hasegawa, S., Thangaraj, M., O'Toole, J.C., 1985. Root behavior: field and laboratory
- studies for rice and nonrice crops. Soil Phys. rice 383–395.
- Hervé, V., Junier, T., Bindschedler, S., Verrecchia, E., Junier, P., 2016. Diversity and ecology
- of oxalotrophic bacteria. World J. Microbiol. Biotechnol. 32, 28.
- 15 https://doi.org/10.1007/s11274-015-1982-3
- Hervé, V., Simon, A., Randevoson, F., Cailleau, G., Rajoelison, G., Razakamanarivo, H.,
- Bindschedler, S., Verrecchia, E., Junier, P., 2021. Functional diversity of the litter-
- associated fungi from an oxalate–carbonate pathway ecosystem in madagascar.
- Microorganisms 9, 1–12. https://doi.org/10.3390/microorganisms9050985
- Holt, J.A., Lepage, M., 2000. Termites: Evolution, Sociality, Symbioses, Ecology. Springer
- 21 Netherlands, Dordrecht. https://doi.org/10.1007/978-94-017-3223-9
- Hoque, M., Kobata, T., 2000. Effect of soil compaction on the grain yield of rice (*Oryza*
- 23 sativa L.) under water-deficit stress during the reproductive stage. Plant Prod. Sci. 3,
- 24 316–322. https://doi.org/10.1626/pps.3.316
- Huang, J., Hartemink, A.E., 2020. Soil and environmental issues in sandy soils. Earth-

1	Science Rev. 208, 103295. https://doi.org/10.1016/j.earscirev.2020.103295
2	Iijima, M., Kono, Y., Yamauchi, A., Pardales, J.R., 1991. Effects of soil compaction on the
3	development of rice and maize root systems. Environ. Exp. Bot. 31, 333-342.
4	https://doi.org/10.1016/0098-8472(91)90058-V
5	Inoue, T., Vijarnsorn, P., Abe, T., 1997. Mound structure of the fungus-growing termite
6	Macrotermes gilvus in Thailand. Journal of Tropical Ecology 13, 115-124.
7	JICA, 2003. The study on the establishment of GIS Base Data for the Kingdom of Cambodia.
8	Josens, G., Dosso, K., Konaté, S., 2016. Lenticular mounds in the African savannahs can
9	originate from ancient Macrotermes mounds. Insectes Soc. 63, 373-379.
10	https://doi.org/10.1007/s00040-016-0476-0
11	Jouquet, P., Airola, E., Guilleux, N., Harit, A., Chaudhary, E., Grellier, S., Riotte, J., 2017.
12	Abundance and impact on soil properties of cathedral and lenticular termite mounds in
13	Southern Indian woodlands. Ecosystems 20, 769–780. https://doi.org/10.1007/s10021-
14	016-0060-5
15	Jouquet, Pascal, Barré, P., Lepage, M., Velde, B., 2005. Impact of subterranean fungus-
16	growing termites (Isoptera, Macrotermitiane) on chosen soil properties in a West African
17	savanna. Biol. Fertil. Soils 41, 365–370. https://doi.org/10.1007/s00374-005-0839-6
18	Jouquet, P., Bottinelli, N., Shanbhag, R.R., Bourguignon, T., Traoré, S., Abbasi, S.A., 2016a.
19	Termites: The neglected soil engineers of tropical soils. Soil Sci. 181, 157–165.
20	https://doi.org/10.1097/SS.00000000000119
21	Jouquet, P., Chintakunta, S., Bottinelli, N., Subramanian, S., Caner, L., 2016b. The influence
22	of fungus-growing termites on soil macro and micro-aggregates stability varies with soil
23	type. Appl. Soil Ecol. 101, 117–123. https://doi.org/10.1016/j.apsoil.2016.02.001
24	Jouquet, P., Dauber, J., Lagerlöf, J., Lavelle, P., Lepage, M., 2006. Soil invertebrates as
25	ecosystem engineers: Intended and accidental effects on soil and feedback loops. Appl.

l	Soil Ecol. 32, 153–164. https://doi.org/10.1016/j.apsoil.2005.07.004
2	Jouquet, P., Guilleux, N., Shanbhag, R.R., Subramanian, S., 2015. Influence of soil type on
3	the properties of termite mound nests in Southern India. Appl. Soil Ecol. 96, 282-287.
4	https://doi.org/10.1016/j.apsoil.2015.08.010
5	Jouquet, P., Harit, A., Hervé, V., Moger, H., Carrijo, T., Donoso, D.A., Eldridge, D., Ferreira
6	da Cunha, H., Choosai, C., Janeau, JL., Maeght, JL., Thu, T.D., Briandon, A., Skali,
7	M.D., van Thuyne, J., Mainga, A., Pinzon Florian, O.P., Issa, O.M., Podwojewski, P.,
8	Rajot, JL., Henri-des-Tureaux, T., Smaili, L., Labiadh, M., Boukbida, H.A., Shanbhag,
9	R., Muon, R., Ann, V., Cheik, S., Fall, S., Traoré, S., Dupont, S., Chouvenc, T., Mullins,
10	A.J., Syaukani, S., Zaiss, R., Tien, T.M., Šobotník, J., Auclerc, A., Qiu, R., Tang, YT.,
11	Huot, H., Sillam-Dussès, D., Bottinelli, N., 2022. The impact of termites on soil sheeting
12	properties is better explained by environmental factors than by their feeding and building
13	strategies. Geoderma 412, 115706. https://doi.org/10.1016/j.geoderma.2022.115706
14	Jouquet, P., Jamoteau, F., Majumdar, S., Podwojewski, P., Nagabovanalli, P., Caner, L.,
15	Barboni, D., Meunier, JD., 2020. The distribution of Silicon in soil is influenced by
16	termite bioturbation in South Indian forest soils. Geoderma 372, 114362.
17	https://doi.org/10.1016/j.geoderma.2020.114362
18	Jouquet, P., Mamou, L., Lepage, M., Velde, B., 2002. Effect of termites on clay minerals in
19	tropical soils: fungus-growing termites as weathering agents. Eur. J. Soil Sci. 53, 521-
20	528. https://doi.org/10.1046/j.1365-2389.2002.00492.x
21	Jouquet, P., Ranjard, L., Lepage, M., Lata, J.C., 2005. Incidence of fungus-growing termites
22	(Isoptera, Macrotermitinae) on the structure of soil microbial communities. Soil Biol.
23	Biochem. 37, 1852–1859. https://doi.org/10.1016/j.soilbio.2005.02.017
24	Jouquet, P., Tessier, D., Lepage, M., 2004. The soil structural stability of termite nests: role
25	of clays in Macrotermes bellicosus (Isoptera, Macrotermitinae) mound soils. Eur. J. Soil

1	Biol. 40, 23–29. https://doi.org/10.1016/j.ejsobi.2004.01.006
2	Jouquet, P., Traoré, S., Choosai, C., Hartmann, C., Bignell, D., 2011. Influence of termites on
3	ecosystem functioning. Ecosystem services provided by termites. Eur. J. Soil Biol. 47,
4	215–222. https://doi.org/10.1016/j.ejsobi.2011.05.005
5	Kim, M., Or, D., 2019. Microscale pH variations during drying of soils and desert biocrusts
6	affect HONO and NH3 emissions. Nat. Commun. 10, 1-12.
7	https://doi.org/10.1038/s41467-019-11956-6
8	Konaté, S., Le Roux, X., Tessier, D., Lepage, M., 1999. Influence of large termitaria on soil
9	characteristics, soil water regime, and tree leaf shedding pattern in a West African
10	savanna. Plant Soil 206, 47-60. https://doi.org/10.1023/A:1004321023536
11	Lafargue, E., Marquis, F., Pillot, D., 1998. Rock-Eval 6 applications in hydrocarbon
12	exploration, production, and soil contamination studies. Rev. l'Institut Fr. du Pet. 53,
13	421–437. https://doi.org/10.2516/ogst:1998036
14	Le Mer, G., Barthod, J., Dignac, M.F., Barré, P., Baudin, F., Rumpel, C., 2020. Inferring the
15	impact of earthworms on the stability of organo-mineral associations, by Rock-Eval
16	thermal analysis and 13C NMR spectroscopy. Org. Geochem. 144, 104016.
17	https://doi.org/10.1016/j.orggeochem.2020.104016
18	Li, C., 2010. Quantifying greenhouse gas emissions from soils: Scientific basis and modeling
19	approach. Soil Sci. Plant Nutr. 53, 344-352. https://doi.org/10.1111/j.1747-
20	0765.2007.00133.x
21	López-Hernández, D., Brossard, M., Fardeau, JC., Lepage, M., 2006. Effect of different
22	termite feeding groups on P sorption and P availability in African and South American
23	savannas. Biol. Fertil. Soils 42, 207–214. https://doi.org/10.1007/s00374-005-0017-x
24	Malou, O.P., Sebag, D., Moulin, P., Chevallier, T., Badiane-Ndour, N.Y., Thiam, A.,
25	Chapuis-Lardy, L., 2020. The Rock-Eval® signature of soil organic carbon in arenosols

- of the Senegalese groundnut basin. How do agricultural practices matter? Agric.
- 2 Ecosyst. Environ. 301, 107030. https://doi.org/10.1016/j.agee.2020.107030
- 3 Martin, S.J., Funch, R.R., Hanson, P.R., Yoo, E.H., 2018. A vast 4,000-year-old spatial
- 4 pattern of termite mounds. Curr. Biol. 28, R1292–R1293.
- 5 https://doi.org/10.1016/j.cub.2018.09.061
- 6 Matteodo, M., Grand, S., Sebag, D., Rowley, M.C., Vittoz, P., Verrecchia, E.P., 2018.
- 7 Decoupling of topsoil and subsoil controls on organic matter dynamics in the Swiss
- 8 Alps. Geoderma 330, 41–51. https://doi.org/10.1016/j.geoderma.2018.05.011
- 9 Mekong River Commission, 2003. Digital Terrain Model (DTM) for the Lower Mekong
- 10 Basin [WWW Document]. URL
- http://archive.iwlearn.net/mrcmekong.org/spatial/meta_html/topo10.htm#Metadata_Info
- 12 rmation
- 13 Miyagawa, S., Koyama, Y., Kokubo, M., Matsushita, Y., Adachi, Y., Sivilay, S., Kawakubo,
- N., Oba, S., 2011. Indigenous utilization of termite mounds and their sustainability in a
- rice growing village of the central plain of Laos. J. Ethnobiol. Ethnomed. 7, 24.
- 16 https://doi.org/10.1186/1746-4269-7-24
- MOWRAM, 2014. The National Water Status Report 2014, ADB TA 7610-CAM Supporting
- Policy and Institutional Reforms for Capacity Development in the Water Sector. Phnom
- Penh.
- 20 Mujinya, B.B., Mees, F., Boeckx, P., Bodé, S., Baert, G., Erens, H., Delefortrie, S., Verdoodt,
- A., Ngongo, M., Van Ranst, E., 2011. The origin of carbonates in termite mounds of the
- Lubumbashi area, D.R. Congo. Geoderma 165, 95–105.
- 23 https://doi.org/10.1016/j.geoderma.2011.07.009
- 24 Muon, R., 2022. Termite bioturbation in Cambodia From characterization to application. PhD
- 25 thesis, Sorbonne University, 137 pp.

- 1 Muvengwi, J., Mbiba, M., Ndagurwa, H.G.T., Nyamadzawo, G., Nhokovedzo, P., 2017.
- 2 Termite diversity along a land use intensification gradient in a semi-arid savanna. J.
- 3 Insect Conserv. 21, 801–812. https://doi.org/10.1007/s10841-017-0019-7
- 4 Muvengwi, J., Witkowski, E.T.F., 2020. Cascading effects of termite mounds in African
- 5 savannas. New Zeal. J. Bot. 58, 167–193.
- 6 https://doi.org/10.1080/0028825X.2020.1767162
- Noble, A.D., Ruaysoongern, S., Vries, F.W.T., Hartmann, C., Webb, M.J., 2004. Enhancing
- 8 the agronomic productivity of degraded soils in Northeast Thailand through caly-based
- 9 interventions. Water Agric. 147–160.
- 10 Pansu, M., Gautheyrou, J., 2006. Handbook of soil analysis: Mineralogical, organic and
- inorganic methods, Handbook of Soil Analysis: Mineralogical, Organic and Inorganic
- 12 Methods. https://doi.org/10.1007/978-3-540-31211-6
- 13 Patel, M.S., Singh, N.T., 1981. Changes in bulk density and water intake rate of a coarse
- textured soil in relation to different levels of compaction. J. Indian Soc. Soil Sci. 29,
- 15 110–112.
- Reynolds, W.D., Elrick, D.E., 2002. Falling head soil core (tank) method. Methods soil Anal.
- 17 Part 4, 809–812.
- Romanens, R., Pellacani, F., Mainga, A., Fynn, R., Vittoz, P., Verrecchia, E.P., 2019. Soil
- diversity and major soil processes in the Kalahari basin, Botswana. Geoderma Reg. 19,
- 20 e00236. https://doi.org/10.1016/j.geodrs.2019.e00236
- 21 Sarcinelli, T.S., Schaefer, C.E.G.R., Fernandes Filho, E.I., Mafia, R.G., Neri, A.V., 2013.
- Soil modification by termites in a sandy-soil vegetation in the Brazilian Atlantic rain
- 23 forest. J. Trop. Ecol. 29, 439–448. https://doi.org/10.1017/S0266467413000497
- Schomburg, A., Sebag, D., Turberg, P., Verrecchia, E.P., Guenat, C., Brunner, P., Adatte, T.,
- Schlaepfer, R., Le Bayon, R.C., 2019. Composition and superposition of alluvial

- deposits drive macro-biological soil engineering and organic matter dynamics in
- 2 floodplains. Geoderma 355, 113899. https://doi.org/10.1016/j.geoderma.2019.113899
- 3 Schomburg, A., Verrecchia, E.P., Guenat, C., Brunner, P., Sebag, D., Le Bayon, R.C., 2018.
- 4 Rock-Eval pyrolysis discriminates soil macro-aggregates formed by plants and
- 5 earthworms. Soil Biol. Biochem. 117, 117–124.
- 6 https://doi.org/10.1016/j.soilbio.2017.11.010
- 7 Schuurman, G., 2005. Decomposition rates and termite assemblage composition in semiarid
- 8 Africa. Ecology 86, 1236–1249. https://doi.org/10.1890/03-0570
- 9 Sebag, D., Disnar, J.R., Guillet, B., Di Giovanni, C., Verrecchia, E.P., Durand, A., 2006.
- Monitoring organic matter dynamics in soil profiles by "Rock-Eval pyrolysis": Bulk
- characterization and quantification of degradation. Eur. J. Soil Sci. 57, 344–355.
- 12 https://doi.org/10.1111/j.1365-2389.2005.00745.x
- 13 Sebag, D., Verrecchia, E.P., Cécillon, L., Adatte, T., Albrecht, R., Aubert, M., Bureau, F.,
- 14 Cailleau, G., Copard, Y., Decaens, T., Disnar, J.R., Hetényi, M., Nyilas, T., Trombino,
- L., 2016. Dynamics of soil organic matter based on new Rock-Eval indices. Geoderma
- 284, 185–203. https://doi.org/10.1016/j.geoderma.2016.08.025
- 17 Seng, V., Bell, R.W., White, P.F., Schoknecht, N., Hin, S., Vance, W., 2007. Sandy soils of
- 18 Cambodia.
- 19 Sileshi, G.W., Arshad, M.A., Konaté, S., Nkunika, P.O.Y., 2010. Termite-induced
- 20 heterogeneity in African savanna vegetation: mechanisms and patterns. J. Veg. Sci. 21,
- 21 923–937. https://doi.org/10.1111/j.1654-1103.2010.01197.x
- Subi, S., Sheela, A.M., 2020. Review on termite mound soil characteristics and agricultural
- importance. J. Agric. Ecol. Res. Int. 21, 1–12.
- 24 https://doi.org/10.9734/jaeri/2020/v21i730152
- Suryavanshi, M. V., Bhute, S.S., Bharti, N., Pawar, K., Shouche, Y.S., 2016. Eubacterial

1	diversity and oxalate metabolizing bacterial species (OMBS) reflect oxalate metabolism
2	potential in Odontotermes gut. J. Pure Appl. Microbiol. 10, 2035–2044.
3	Suzuki, S., Noble, A.D., Ruaysoongnern, S., Chinabut, N., 2007. Improvement in water-
4	holding capacity and structural stability of a sandy soil in Northeast Thailand. Arid L.
5	Res. Manag. 21, 37–49. https://doi.org/10.1080/15324980601087430
6	Thoumazeau, A., Chevallier, T., Baron, V., Rakotondrazafy, N., Panklang, P., Marichal, R.,
7	Kibblewhite, M., Sebag, D., Tivet, F., Bessou, C., Gay, F., Brauman, A., 2020. A new
8	in-field indicator to assess the impact of land management on soil carbon dynamics.
9	Geoderma 375, 114496. https://doi.org/10.1016/j.geoderma.2020.114496
10	Traoré, S., Bottinelli, N., Aroui, H., Harit, A., Jouquet, P., 2019. Termite mounds impact soil
11	hydrostructural properties in southern Indian tropical forests. Pedobiologia (Jena). 74, 1-
12	6. https://doi.org/10.1016/j.pedobi.2019.02.003
13	Traoré, S., Nygård, R., Guinko, S., Lepage, M., 2008. Impact of Macrotermes termitaria as a
14	source of heterogeneity on tree diversity and structure in a Sudanian savannah under
15	controlled grazing and annual prescribed fire (Burkina Faso). For. Ecol. Manage. 255,
16	2337–2346. https://doi.org/10.1016/j.foreco.2007.12.045
17	Tsubo, M., Fukai, S., Basnayake, J., Ouk, M., 2009. Frequency of occurrence of various
18	drought types and its impact on performance of photoperiod-sensitive and insensitive
19	rice genotypes in rainfed lowland conditions in Cambodia. F. Crop. Res. 113, 287–296.
20	https://doi.org/10.1016/j.fcr.2009.06.006
21	Van der Plas, F., Howison, R., Reinders, J., Fokkema, W., Olff, H., 2013. Functional traits of
22	trees on and off termite mounds: understanding the origin of biotically-driven
23	heterogeneity in savannas. J. Veg. Sci. 24, 227–238. https://doi.org/10.1111/j.1654-
24	1103.2012.01459.x

Wakbulcho, G., Kenea, O., 2021. Impact of termite activities on soil physicochemical

1	characteristics in different land use types in Lalo Asabi District, Western Ethiopia 7, 8–
2	14.
3	Watson, J.P., 1976. The composition of mounds of the termite Macrotermes Falciger
4	(Gerstacker) on soil derived from granite in three fainfall zones of Rhodesia. J. Soil Sci.
5	27, 495–503. https://doi.org/10.1111/j.1365-2389.1976.tb02019.x
6	White, P., Dobermann, A., Oberthür, T., Ros, C., 2006. The rice soils of Cambodia. I. Soil
7	classification for agronomists using the Cambodian Agronomic Soil Classification
8	system. Soil Use Manag. 16, 12–19. https://doi.org/10.1111/j.1475-2743.2000.tb00164.x
9	Wood, T.G., Sands, W.A., 1978. The role of termites in ecosystems. Production ecology of
10	ants and termites (ed. M.V. Brian), pp. 245-292. Cambridge University Press,
11	Cambridge, UK.
12	Zachariah, N., Das, A., Murthy, T.G., Borges, R.M., 2017. Building mud castles: a
13	perspective from brick-laying termites. Sci. Rep. 7, 4692.
14	https://doi.org/10.1038/s41598-017-04295-3
15	