

Socio-spatial differentiations of energy consumption in the metropolitan area of Paris

Rodrigue Houesse, Cécilia Bobée, Frédéric Alexandre, Catherine Méring

▶ To cite this version:

Rodrigue Houesse, Cécilia Bobée, Frédéric Alexandre, Catherine Méring. Socio-spatial differentiations of energy consumption in the metropolitan area of Paris. The 3rd International Land Use Symposium on Land Use Changes, Trends and Projections, Dec 2019, Paris, France. hal-03974505

HAL Id: hal-03974505 https://hal.science/hal-03974505

Submitted on 5 Feb 2023

HAL is a multi-disciplinary open access archive for the deposit and dissemination of scientific research documents, whether they are published or not. The documents may come from teaching and research institutions in France or abroad, or from public or private research centers.

L'archive ouverte pluridisciplinaire **HAL**, est destinée au dépôt et à la diffusion de documents scientifiques de niveau recherche, publiés ou non, émanant des établissements d'enseignement et de recherche français ou étrangers, des laboratoires publics ou privés.



Distributed under a Creative Commons Attribution - NonCommercial - NoDerivatives 4.0 International License

3rd International Land Use Symposium, Paris 4-6 December 2019

SOCIO-SPATIAL DIFFERENTIATIONS OF ENERGY CONSUMPTION IN THE METROPOLITAN AREA OF PARIS

Rodrigue Houesse⁽¹⁾ Cécilia Bobée⁽¹⁾, Frédéric Alexandre⁽²⁾, Catherine Mering⁽¹⁾

(1) UMR LIED – Université Paris Diderot (2) EA 7338 Pléiade - Université Paris 13 Contact: rhouesse@yahoo.fr

Introduction


The reconfiguration of rural suburban areas is the most immediate effect of the metropolization process in the Île-de-France region. It also has consequences in terms of energy consumption, which is significantly differenciated in landscape, depending both in household incomes and in the way of living.

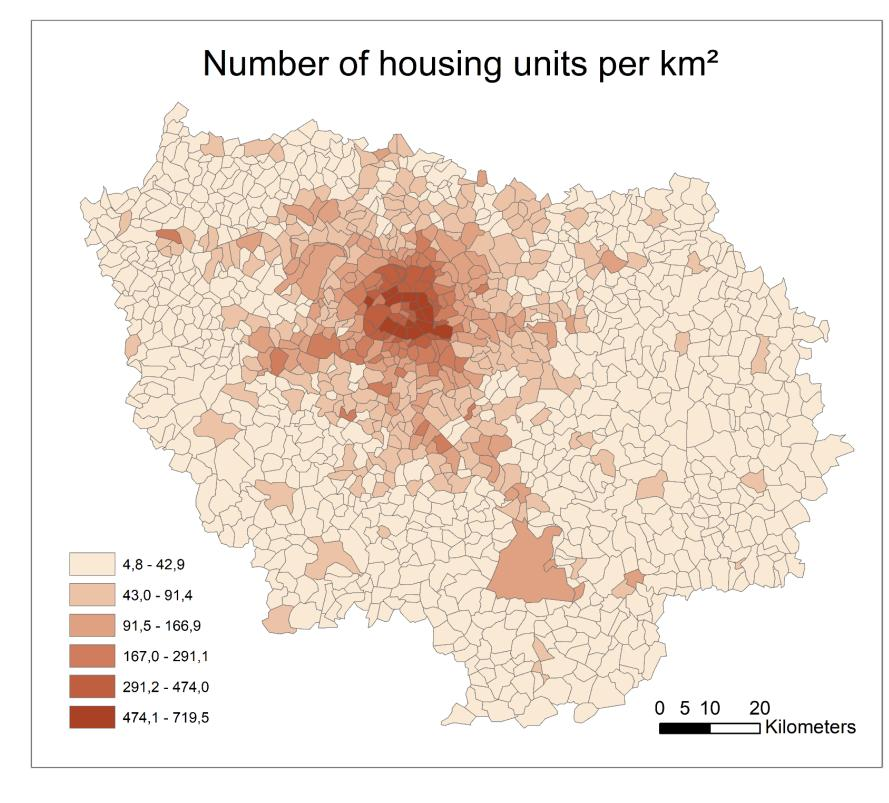
Material and methods

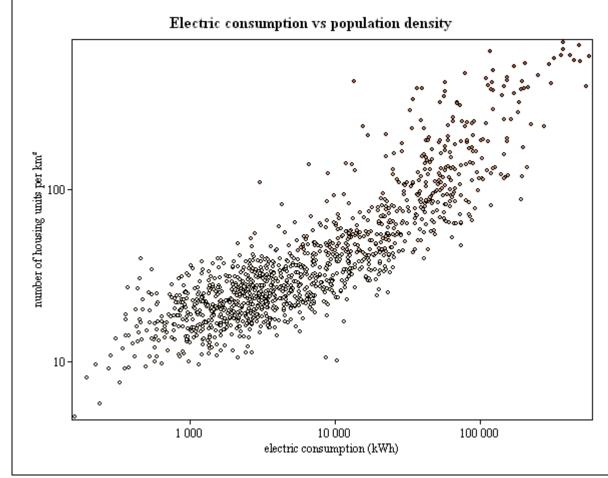
Electric consumption data (SOeS) as well as socio-ecoconomic and demographic datasets (INSEE) were collected at the municipal and sub-municipal (IRIS, aggregated unit for statistical information) scales, and integrated in a Geographical information System (GIS). Cross analyses and bivariate analyses were performed using geomatic tools.

Household energy consumption vs density of population

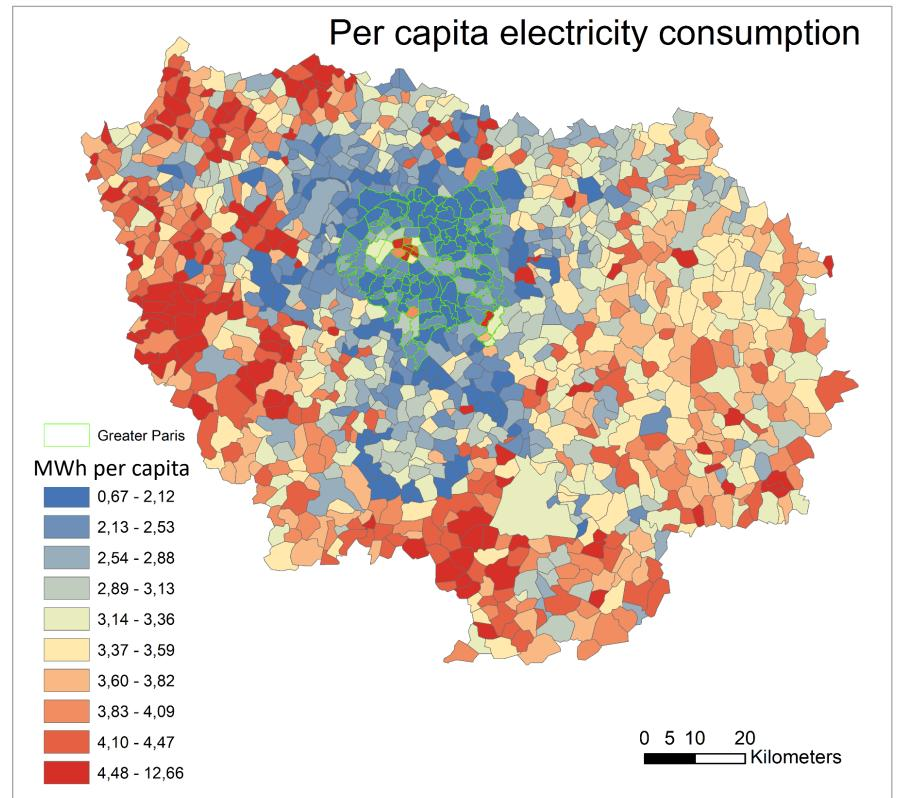
The domestic elctric conumption (given in MWh) reveales to be highly variable: Paris and its inner suburds present the highest values of household electric consumption, which can reach till 5.10⁵ MWh for several Parisian districts. At a regional scale, this tendency follows the surface density of housing units, showing a power law behavior.







> Household energy consumption is relevant for studying metropolization processes and their inherent increase in global energy needs due to the way of living. Electric consumption (C) vs population density (p) present a power law dependance, such as $\rho = A. C^{\alpha}, A > 0 and \alpha > 0$

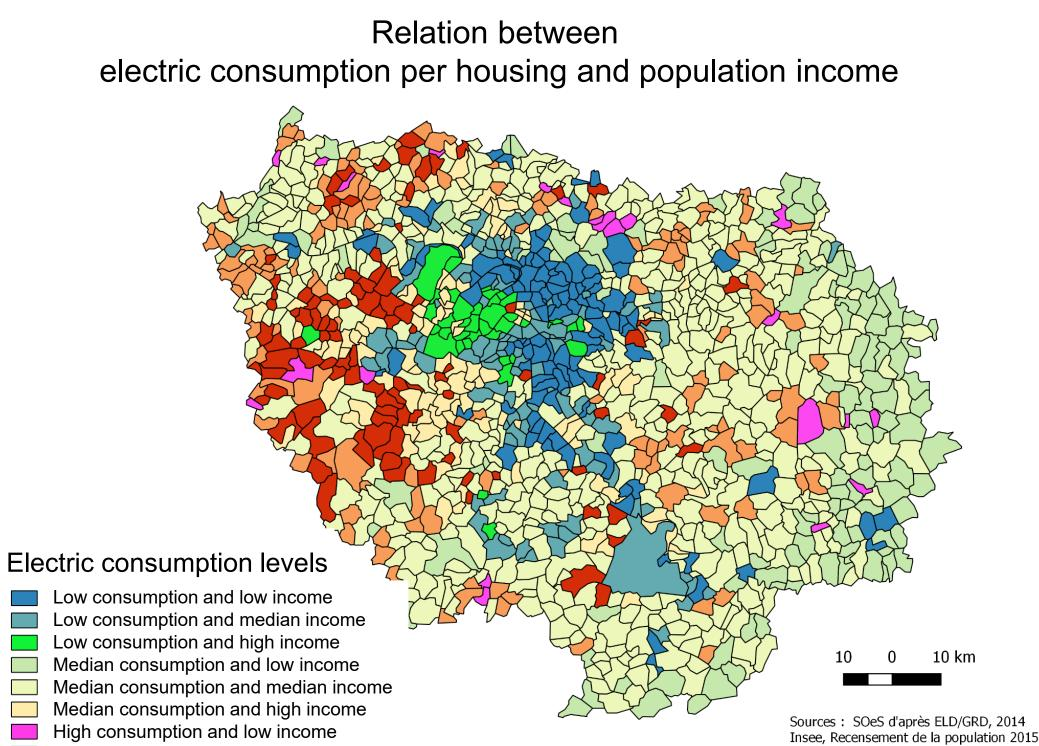


Household per capita electric consumption reveales to be higher in peri-urban and rural areas, where scattered individual housing constitutes the main way of living. Central Parisian disctricts still present a high energy consumption.

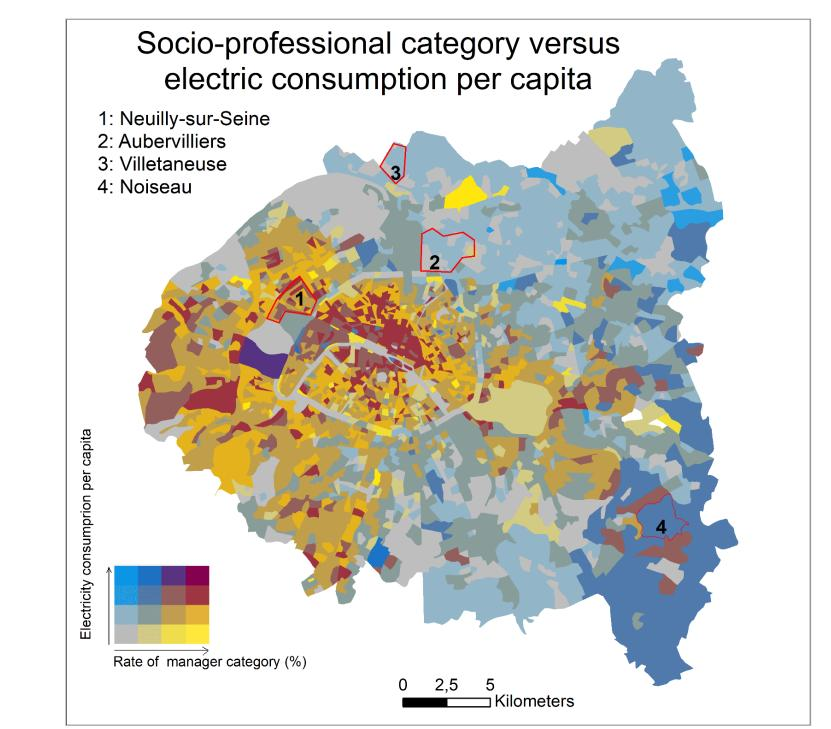
>> Spatial differences in energy needs can be explained by housing spatial distribution, with a higher eletricity consumption for individual housing than for collective housing, except for the central districts of Paris, the latter being very energy-intensive.

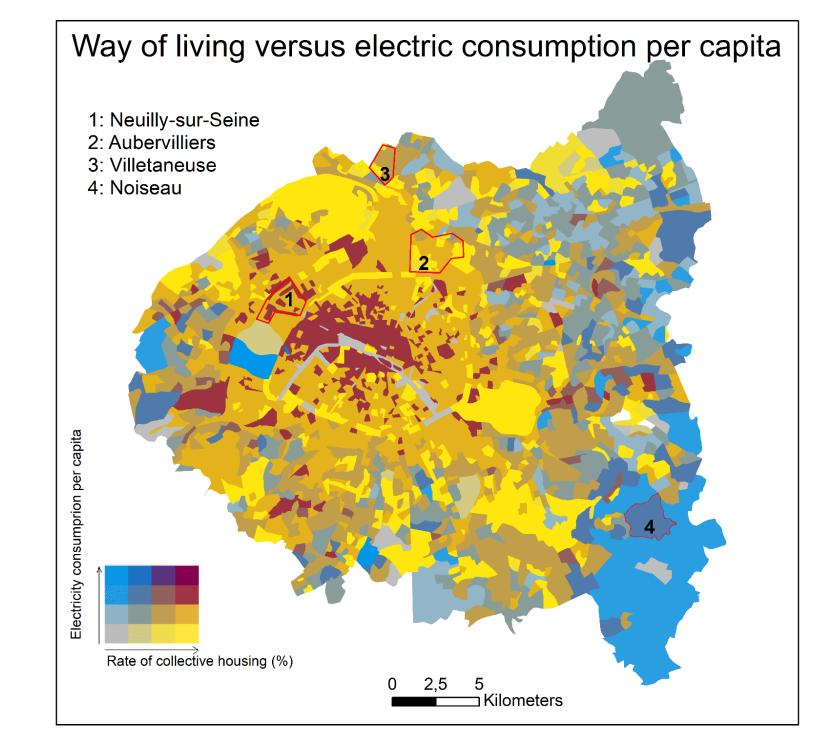
Household energy consumption vs population incomes

Cross-correlation between domestic electric consumption and household incomes shows that living standards of population can in certain cases explain the differences in energy consumtion. However, no evident correlation can be extracted at a regional scale.



Energy consumption, a focus on the the Greater Paris at the IRIS scale





- High consumption and median income High consumption and high income
- In areas densely populated, the differencial of energy consumption is lower in the first-ring of Parisian suburbs, despite the living standard gaps (deep blue and green areas).
- The low domestic energy consumption in rich > municipalities (green areas), a sign of housing efficiency energy improvement?

	Neuilly-sur-Seine (1)	Aubervilliers (2)	Villetaneuse (3)	Noiseau (4)
Demography in en 2015	60 910	83 782	12658	4671
Electric consumption (MWh)	183 041	153 565	23 918	12 811
Electric consumption per capita (MWh/hab)	3	1,83	1,77	1,91
Electric consumption per housing unit (MWh/hu.)	5,21	4,64	4,87	6,66
Median income (€/year)	42 765	13 061	14574	26043
Poverty rate (%)	8,2 %	44,3 %	25%	5%

