

On the relation of GNSS phase center offsets and the terrestrial reference frame scale: a semi-analytical analysis

Oliver Montenbruck, Peter Steigenberger, Arturo Villiger, Paul Rebischung

▶ To cite this version:

Oliver Montenbruck, Peter Steigenberger, Arturo Villiger, Paul Rebischung. On the relation of GNSS phase center offsets and the terrestrial reference frame scale: a semi-analytical analysis. Journal of Geodesy, 2022, 96 (11), pp.90. 10.1007/s00190-022-01678-x. hal-03958193

HAL Id: hal-03958193

https://hal.science/hal-03958193

Submitted on 27 Jan 2023

HAL is a multi-disciplinary open access archive for the deposit and dissemination of scientific research documents, whether they are published or not. The documents may come from teaching and research institutions in France or abroad, or from public or private research centers.

L'archive ouverte pluridisciplinaire **HAL**, est destinée au dépôt et à la diffusion de documents scientifiques de niveau recherche, publiés ou non, émanant des établissements d'enseignement et de recherche français ou étrangers, des laboratoires publics ou privés.



ORIGINAL ARTICLE



On the relation of GNSS phase center offsets and the terrestrial reference frame scale: a semi-analytical analysis

Oliver Montenbruck¹ • Peter Steigenberger¹ • Arturo Villiger² • Paul Rebischung^{3,4}

Received: 10 August 2022 / Accepted: 17 October 2022 / Published online: 9 November 2022 © The Author(s) 2022

Abstract

Phase center offsets (PCOs) of global navigation satellites systems (GNSS) transmit antennas along the boresight axis introduce line-of-sight-dependent range changes in the modeling of GNSS observations that are strongly correlated with the estimated station heights. As a consequence, changes in the adopted PCOs impact the scale of GNSS-based realizations of the terrestrial reference frame (TRF). Vice versa, changes in the adopted TRF scale require corrections to the GNSS transmit antenna PCOs for consistent observation modeling. Early studies have determined an approximate value of $\alpha = -0.050$ for the ratio of station height changes and satellite PCO changes in GPS orbit determination and phase center adjustment. However, this is mainly an empirical value and limited information is available on the actual PCO-scale relation and how it is influenced by other factors. In view of the recurring need to adjust the IGS antenna models to new ITRF scales, a semi-analytical model is developed to determine values of α for the four current GNSSs from first principles without a need for actual network data processing. Given the close coupling of satellite boresight angle and station zenith angle, satellite PCO changes are essentially compensated by a combination of station height, zenith troposphere delay, and receiver clock offset. As such, the value of α depends not only on the orbital altitude of the considered GNSS but also on the elevation-dependent distribution of GNSS observations and their weighting, as well as the elevation mask angle and the tropospheric mapping function. Based on the model, representative values of $\alpha_{GPS} = -0.051$, $\alpha_{GLO} = -0.055$, $\alpha_{GAL} = -0.041$, and $\alpha_{BDS-3} = -0.046$ are derived for GPS, GLONASS, Galileo, and BeiDou-3 at a 10° elevation cutoff angle. These values may vary by $\Delta \alpha \approx 0.003$ depending on the specific model assumptions and data processing parameters in a precise orbit determination or precise point positioning. Likewise changes of about ± 0.003 can be observed when varying the cutoff angle between 5° and 15°.

Keywords GNSS \cdot Terrestrial reference frame \cdot Scale \cdot Phase center offsets

☑ Oliver Montenbruck oliver.montenbruck@dlr.de

Peter Steigenberger peter.steigenberger@dlr.de

Arturo Villiger arturo.villiger@aiub.unibe.ch

Paul Rebischung paul.rebischung@ign.fr

- German Space Operations Center (GSOC), Deutsches Zentrum für Luft- und Raumfahrt (DLR), 82234 Weßling, Germany
- Astronomical Institute, University of Bern, 3012 Bern, Switzerland
- Université Paris Cité, Institut de physique du globe de Paris, CNRS, IGN, 75005 Paris, France
- Institut national de l'information géographique et forestière (IGN), ENSG-Géomatique, 77455 Marne-la-Vallée, France

1 Introduction

Compared to other space geodetic techniques, terrestrial reference frames (TRFs) based on global navigation satellites systems (GNSSs) benefit from a particularly dense network, which facilitates TRF access to common users. On the other hand, the technique still suffers from limitations in the independent realization of the TRF scale. As a one-way measurement system, GNSS station heights are strongly correlated with the receiver clock and other parameters. Most notably, the long-standing lack of absolute phase center calibrations for GNSS satellite transmit antennas has, until recently (Villiger et al. 2020; Zajdel et al. 2022), inhibited the use of GNSS observations for TRF scale determination. Instead, phase center offsets (PCOs) of GNSS satellite antennas had to be estimated from observations of a global network to align GNSS station heights with the TRF scale derived



from Very Long Baseline Interferometry, VLBI, and Satellite Laser Ranging, SLR (Schmid et al. 2007, 2016).

Among the first studies on this subject, Springer (1999) describes selected experiments to assess the relation of GPS PCO and scale changes in precise orbit determination (POD). For a 1 m PCO change, a -53 mm shift in station height, corresponding to a -8.3 ppb change in the TRF scale, was obtained along with a 5 mm change in tropospheric zenith delay. In a related effort, the impact of GNSS PCOs on scale changes in POD and in network solutions based on precise point positioning (PPP) is assessed in Zhu et al. (2003). Using a network of 42 stations, and observations to 24 GPS satellites with an elevation mask of 15°, the authors demonstrate a -51 mm change in station height h, when increasing the z_{PCO} component of all satellites by a common value of 1 m. The same ratio $\alpha = \Delta h/\Delta z_{PCO}$ was obtained when adjusting the GPS orbits as well as working with fixed orbits. This reflects the fact that the orbital radius in GNSS POD solutions is tightly constrained by the dynamical models and largely insensitive to the assumed phase center location.

The coupling between GNSS satellite PCOs, tropospheric zenith delays, station clocks offsets, and the terrestrial reference scale was further analyzed by Rebischung (2014), who studied the correlation of these parameters in quantitative terms based on dedicated simulations. Among others, the author highlights the adverse impact of high elevation cutoff angles and a down-weighting of low-elevation observations in the POD process, which may result in an almost full correlation of those parameters. With respect to multi-GNSS solutions, a decreased correlation is identified when jointly processing two constellations with different orbital radius due the use of a common station height and troposphere zenith delay parameter.

Building on the results of Zhu et al. (2003), Ge et al. (2005) assessed the impact of satellite block-specific PCO errors and showed that the overall TRF scale varies with the fraction of individual block types within the constellation. Complementary to these studies that focused on the global scale impact of satellite PCOs, Cardellach et al. (2007) examined geographically dependent errors in the position and velocity fields of global networks caused by PCO errors. Using a simulation approach based on a simplified observation model, the authors demonstrate the presence of vertical network distortions at the level of 1% of the PCO uncertainty for the GPS constellation.

As a consequence of the aforementioned limitations, satellite-specific PCOs have repeatedly been estimated by the International GNSS Service (IGS; Johnston et al. 2017) to achieve consistency of IGS products with specific TRF versions (Ray et al. 2013). For GPS, Schmid et al. (2007) present PCO estimates adjusted to match the scale of the IGb00 reference frame, which is itself aligned to the year 2000 release of the International Terrestrial Reference Frame

(ITRF2000; Altamimi et al. 2002). Later, these values were complemented with ITRF2005 (Altamimi et al. 2007) compatible GLONASS-M PCO estimates derived by Dilssner et al. (2010) and Dach et al. (2011). Following the release of ITRF2008, consistent PCOs for GPS and GLONASS were adjusted in Schmid et al. (2016) and a new IGS antenna model, igs08.atx, compatible with the respective scale was introduced for IGS processing. Latest updates for igs14.atx and IGb14 are discussed in Rebischung and Schmid (2016) and Rebischung (2020).

With the public release of manufacturer calibrations for the PCOs of OZSS (Cabinet Office 2022), Galileo (GSC 2022), BeiDou (CSNO 2019), and GPS III satellites (USCG 2022), a new interest has been raised to study the potential contributions of GNSS to the TRF scale and to understand the relation between PCO and station height or scale changes. Villiger et al. (2020) study the impact of manufacturer calibrated Galileo transmit antenna PCOs and demonstrate a 6.4 mm offset in station height, i.e., a 1 ppb scale difference, compared to the scale of ITRF2014 (Altamimi et al. 2016), when working with chamber-based receiver antenna calibrations for the Galileo frequencies. In a similar context, Xia et al. (2020) and Zajdel et al. (2022) analyze the consistency of manufacturer calibrated BeiDou-3 transmit antennas with the ITRF2014 reference frame for different signal combinations. More specifically, Zajdel et al. (2022) obtain a ratio of -0.052 between estimated station heights and PCO shifts of the BeiDou-3 MEO satellites, which is close to and even slightly larger by magnitude than the value derived by Zhu et al. (2003) for GPS.

The most recent ITRF2020 reference frame release offers improved consistency of the SLR and VLBI scales with a difference of 0.15 ppb as compared to a 1.38 ppb offset between the SLR and VLBI contributions in ITRF2014 (Altamimi et al. 2022; Pavlis et al. 2022). However, the scale changes with respect to ITR2014 necessitate a renewed adjustment of GNSS transmit antenna PCOs for the IGS antenna model. For a consistent translation of scale changes to PCO changes for all current GNSSs, it is important to know the respective ratios $\alpha = \Delta h/\Delta z_{PCO}$ for each individual constellation and to understand the respective uncertainties.

With this background, the present study aims to investigate the mutual relation of station heights and satellite PCOs in GNSS POD and PPP as well as the various parameters that affect their ratio for each GNSS. A tailored observation model is used for this purpose that enables a semi-analytical computation of α without a need of performing full-scale network solutions with real observations. Constellation-specific parameters of interest in this framework are summarized in Table 1 for the medium Earth orbit (MEO) satellites of the four current GNSSs. After introducing a tailored observation model in Sect. 2, the semi-analytical adjustment of station height, receiver clock offset, and zenith



 Table 1
 Orbital parameters of MEO GNSS satellites (Hugentobler and Montenbruck 2017)

Constellation	a (km)	i (°)	T (h)	n/m	$n_{\rm sat}$
GPS	26 5 6 0	55	12.0	2/1	31
GLONASS	25510	64.8	11.3	17/8	23
Galileo	29600	56	14.1	17/10	22
BeiDou-3	27910	55	12.9	13/7	24

The table provides the mean orbital radius a, inclination i, orbital period T, and the ground repeat period ratio characterized by the ratio n/m of the integer number of revolutions n completed in m sidereal days. Furthermore, the number of operational satellites in May 2022 is given

path delay is described in Sect. 3 along with an analysis of the elevation-dependent distribution of GNSS observations in global receiver networks. Results for the four GNSS constellations are presented and discussed in Sect. 4, considering different choices of POD/PPP processing models and standards. Finally, an independent validation of the semi-analytical results using selected network solutions is given in Sect. 5, before presenting a summary and conclusions.

2 Observation model

The transmit antennas of the four global navigation satellite systems (GPS, GLONASS, Galileo, and BeiDou) are permanently oriented in nadir direction. From the law of sines in the Earth-station-satellite triangle, the zenith angle z of a satellite observed at elevation $E=\pi/2-z$ and the associated off-boresight (or off-nadir) angle ζ are thus related by the expression

$$a\sin(\zeta) = R\sin(z) \,, \tag{1}$$

where $R\approx 6378\,\mathrm{km}$ is the radius of the Earth and a is the orbital radius (or semi-major axis) of the circular satellite orbit (Fig. 1). A change of the GNSS station height by Δh results in a variation of the modeled satellite-to-station pseudorange by

$$\Delta \rho_h = -\Delta h \cdot \cos(z) , \qquad (2)$$

while a change of the phase center location in boresight direction, i.e., in the z-direction of the spacecraft and antenna reference system, by Δz_{PCO} changes the pseudorange by

$$\Delta \rho_h = -\Delta z_{\text{PCO}} \cdot \cos(\zeta) = -\Delta z_{\text{PCO}} \cdot \sqrt{1 - \left(\frac{R}{a}\sin(z)\right)^2}$$
. (3)

Despite a somewhat different zenith angle dependence, both functions exhibit a monotonic decrease with z. In combination with the receiver clock offset, PCO changes can thus

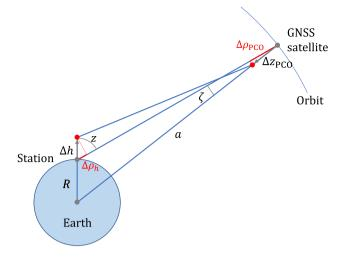


Fig. 1 Geometric relation of range, height, and phase center changes for GNSS observations

be partly compensated by station height changes of opposite sign, and vice versa.

In practice, zenith-angle-dependent changes of the modeled pseudorange are also caused by variations in the tropospheric delays, which are commonly expressed as the product

$$\Delta \rho_{\text{trop}} = \Delta T \cdot M(z) \tag{4}$$

of a zenith delay change ΔT and an elevation- or zenithangle-dependent mapping function M(z). For the present study, we compare three mapping functions of different complexity including two fully analytical models and a tabular model representative of more elaborate tropospheric mapping functions used in state-of-the-art GNSS processing software.

Neglecting Earth curvature and assuming a plane atmosphere, the mapping function can be approximated as

$$M_{\text{planar}}(z) = 1/\cos(z) . ag{5}$$

A more realistic formulation for the wet troposphere established by Chao (1972) is given by

$$M_{\text{Chao}}(z) = \frac{1}{\cos(z) + \frac{0.00035}{\cot(z) + 0.017}}.$$
 (6)

Other than more refined mapping functions used in actual GNSS data processing, the Chao mapping function does not depend on site- and time-dependent meteorological data. It is thus convenient to use for assessing the impact of the tropospheric delay adjustment on the relation of PCO and station height changes in a GNSS PPP and POD.

For further analysis, we also evaluated the mean values and the scatter of the global mapping function (GMF; Böhm



et al. 2006) for the wet troposphere over a one-year period with meteorological data from the global pressure and temperature model (GPT; Böhm et al. 2007) for a network of 85 globally distributed stations over the elevations of interest. Differences between the mean GMF value and the Chao mapping function are less than 2.5% of the mapping function value for elevations down to 5° and the difference between both mapping functions overbounds the $1-\sigma$ value of the regional and temporal GMF variations down to elevations of 1° . Despite the lack of a closed-form analytical formulation, a tabular representation of the mean-GMF can be used as an independent model to assess the influence of tropospheric models on the ratio of PCO and station height variations and complements the two analytical mapping functions in our semi-analytical study.

Since the mean effect of station height changes, PCO changes, and tropospheric delay on the modeled pseudorange over all observed satellites will usually be absorbed in the estimated receiver clock offset dt_{rcv} , we also consider an associated contribution

$$\Delta \rho_{\rm clk} = +\Delta (c \cdot dt_{\rm rcv}) \tag{7}$$

in our model, where c denotes the speed of light. Overall, the pseudorange change related to the above impact factors is then described by the relation

$$\Delta \rho(z) = -\cos(z) \cdot \Delta h + \Delta (cdt_{\text{rev}}) + M(z) \cdot \Delta T - \sqrt{1 - \left(\frac{R}{a}\sin(z)\right)^2} \cdot \Delta z_{\text{PCO}}$$
(8)

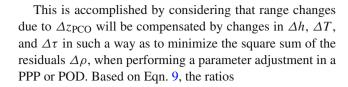
or,

$$\Delta \rho(z) = (1 - \cos(z)) \cdot \Delta h + \Delta \tau + M(z) \cdot \Delta T + \left(1 - \sqrt{1 - \left(\frac{R}{a}\sin(z)\right)^2}\right) \cdot \Delta z_{\text{PCO}}$$
(9)

with $\Delta \tau = \Delta (cdt_{\rm rev}) - \Delta h - \Delta z_{\rm PCO}$, when normalizing the height and PCO contribution at zenith (z=0) to zero.

3 Parameter adjustment

Equation (9) represents a reduced observation model that focuses on contributions with an explicit zenith-angle dependence of the modeled pseudorange. While ignoring numerous other contributions that are commonly considered in the modeling of GNSS observations, it is particularly suited to assess the influence of changes in station height, zenith troposphere delay, receiver clock offset, and PCO that are common to all observations of a given GNSS constellation. In particular, it allows us to assess the impact of common PCO changes on estimated station coordinates when solving for site coordinates of a global receiver network in a PPP or POD.



$$\alpha = \Delta h / \Delta z_{PCO}$$

$$\beta = \Delta \tau / \Delta z_{PCO}$$

$$\gamma = \Delta T / \Delta z_{PCO}$$
(10)

between a given PCO change and the corresponding changes in height, clock, and troposphere can thus be determined by solving the relation

$$y(z) = f^{T}(z)x \tag{11}$$

with

$$y(z) = \left(\sqrt{1 - \left(\frac{R}{a}\sin(z)\right)^2} - 1\right)$$

$$f(z) = (1 - \cos(z), 1, M(z))^T$$

$$x = (\alpha, \beta, \gamma)^T$$
(12)

in a least-squares sense over the set of observations covering all stations and all satellites of the constellation. Given a discrete set of observations i = 1, ..., n with elevation dependent weighting $w_i = (\sigma_0/\sigma(z_i))^2$, the solution of the respective normal equations is given by

$$\mathbf{x} = (\mathbf{A}^T \mathbf{W} \mathbf{A})^{-1} (\mathbf{A}^T \mathbf{W} \mathbf{y}) \tag{13}$$

with $A_{ij} = f_i(z_j)$, $y_i = y(z_i)$, and $W_{ik} = w_i \delta_{ik}$ for i, k = 1, ..., n and j = 1, ..., 3. In the limiting case of an infinite number of observations, the elements of the normal matrix $N = (N_{ij}) = A^T W A$ and the right-hand side $B = (B_{ij}) = A^T W v$ can be replaced by continuous integrals

$$N_{ij} = \int_0^{z_{\text{max}}} f_i(z) f_j(z) w(z) v(z) dz \quad i, j = 1, 2, 3$$
 (14)

and

$$B_i = \int_0^{z_{\text{max}}} f_i(z) y(z) w(z) \nu(z) dz \quad i, j = 1, 2, 3$$
 (15)

covering the visible hemisphere from zenith down to the limiting elevation $E_{\min} = \pi/2 - z_{\max}$ considered in the PPP or POD.

The distribution function v(z) in the integrands describes the observation density, i.e., the fractional number of observations per interval dz at zenith angle z. For a random distribution with a constant number of satellites per solid angle, it would be given by $v(z) = \sin(z)$, while a constant function $v(z) = 2/\pi$ would apply for a uniform distribution in elevation as assumed by Cardellach et al. (2007). However,



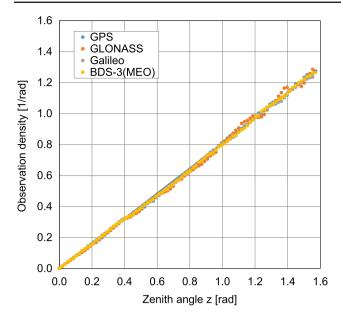


Fig. 2 Average distribution of GNSS observations versus zenith angle for a global receiver network of 85 stations based on the actual orbits of operational GNSS satellites in May 2022

neither of these is fully realistic, and the actual distribution for all current GNSSs is in fact more closely described by a linear function

$$\nu(z) = 8z/\pi^2 \approx 0.8z \ . \tag{16}$$

This is illustrated in Fig. 2, which shows the observation density functions for the four GNSS constellations as obtained for a representative global station network and the actual satellite orbits over one or more full ground repeat cycles (Table 1). While notable elevation dependencies may be observed for individual stations, the linear relation (16) provides a very good approximation of the globally averaged distribution and is thus well suited for the current analysis.

Similar to the observation density, the elements of the normal equations depend on the weighting function w(z) = $(\sigma(0)/\sigma(z))^2$ that accounts for the increase of the GNSS measurement error standard deviation σ with zenith angle. For the present study, we make use of five different weighting functions

$$w_1(z) = \cos^2(z)$$
, (17)

$$w_2(z) = \begin{cases} 1\\ 4\cos^2(z) & \text{for } z \le 60^{\circ} , \end{cases}$$
 (18)

$$w_3(z) = \cos(z) , \qquad (19)$$

$$w_4(z) = (a + (1 - a)\cos(z))^2$$
 $(a = 0.15)$, and (20)

$$w_4(z) = (a + (1 - a)\cos(z))^2 \quad (a = 0.15) \text{, and}$$
 (20)
 $w_5(z) = \frac{a^2 + b^2}{a^2 + b^2/\cos^2(z)} \quad (a = 5.5, b = 3.5)$ (21)

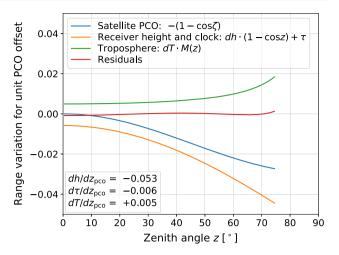


Fig. 3 Zenith angle dependence of PCO-induced range changes (blue) and their compensation by changes in station height and receiver clock offset (orange), as well as tropospheric zenith delay (green) for GPS satellites. See text for further explanations

for carrier phase observations, which are currently used in the GNSS orbit and products generation by individual IGS analysis centers (Dach et al. 2015; B. Männel, priv. comm.; Desai et al. 2014; Perosanz et al. 2018; T. Herring, priv. comm.).

4 Results

The relations given in the previous section provide a mathematical framework for a semi-analytical computation of PCO-related station height changes in PPP or POD solutions for a global network. Overall, the solution of the normal equations and thus the ratio of station height change and PCO change depend on the orbital radius a of the GNSS, the weighting function w(z), the elevation threshold E_{\min} , the tropospheric mapping function M(z), and the observation density v(z). Even though some of the integrals in Eqs. (14) and (15) allow for a fully analytical treatment, we prefer numerical quadrature when forming the normal equations for selected test cases, to benefit from greater flexibility in the choice of w(z), M(z), and v(z).

Figure 3 illustrates the compensation of satellite antenna PCO changes by joint adjustment of the station height, the receiver clock offset, and the tropospheric zenith delay using the GPS constellation as an example. The test case is based on a 15° elevation mask and the w_2 weighting function that aim to replicate the conditions of the experiment described in Zhu et al. (2003). Except for a small difference of $\Delta \alpha = 0.002$, which possibly reflects the limited traceability of the actual processing models in that study, a good agreement of the semi-analytical model ($\alpha = -0.053$) with the result of $\alpha =$ -0.051 given in Zhu et al. (2003) is obtained. The relative contributions of clock and troposphere changes are described



Table 2 Ratios $\alpha = \Delta h/\Delta z_{PCO}$ of station height and PCO changes for the four GNSSs, sorted by orbital altitude

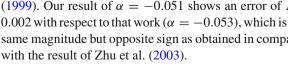
Case	<i>E</i> _{min} (°)	Weight	ν	M(z)	GLONASS	GPS	BeiDou-3	Galileo
1	15	w_2	Linear	Chao	-0.057	-0.053	-0.047	-0.042
2	15	w_1	Linear	Chao	-0.059	-0.055	-0.049	-0.044
3	10	w_1	Linear	Chao	-0.055	-0.051	-0.046	-0.041
4	5	w_1	Linear	Chao	-0.051	-0.047	-0.043	-0.038
5	5	w_2	Linear	Chao	-0.048	-0.045	-0.040	-0.036
6	5	w_3	Linear	Chao	-0.047	-0.044	-0.039	-0.035
7	5	w_4	Linear	Chao	-0.048	-0.045	-0.040	-0.036
8	5	w_5	Linear	Chao	-0.049	-0.045	-0.041	-0.036
9	5	w_1	Linear	Mean GMF	-0.051	-0.047	-0.043	-0.038
10	5	w_1	Linear	Planar	-0.051	-0.047	-0.042	-0.038

by the corresponding ratios $\beta = -0.006$ and $\gamma = +0.005$ that are roughly ten times smaller than α .

For completeness, we note that the estimated parameters exhibit notable correlations of about $+0.66 (\alpha, \beta)$, -0.94 (α, γ) , -0.86 (β, γ) , which result from a similar elevation dependence of the individual components of f(z) in the functional model (11). Lower elevation masks offer a better decorrelation and result in reduced values of +0.31, -0.90. and -0.66 at 10° as well as -0.11, -0.84, and -0.39 at 5° .

Corresponding results for the three other constellations are given in Case 1 of Table 2. As a general trend, the absolute value of α decreases with the altitude of the constellation and is typically about 30% smaller for Galileo than for GLONASS. This relates to the fact that the maximum offboresight angle amounts to 14.5° for GLONASS, but only 12.4° for Galileo. As such, PCO-induced range variations are smaller for that constellation and require a reduced change in station height for compensation. As already noted in Zhu et al. (2003), pronounced variations may also be recognized when considering different elevation thresholds (Cases 2–4). Here, lower α values are obtained, when using a lower cutoff angle E_{\min} . Even though lower elevation limits imply a larger range of off-boresight angles and therefore more pronounced pseudorange changes for a given PCO shift, their impact on station heights is reduced in this case due to an improved condition of the normal equations (Eq. (13)).

Use of different weighting functions (Cases 4–8) causes peak variations of ± 0.002 , which corresponds to ± 2 mm station height change per 1 m of PCO shift. On the other hand, virtually no changes ($\Delta \alpha \leq 0.001$) were found when selecting different tropospheric mapping functions (Cases 4 and 9–10). For completeness, we note that test Case 3 largely reflects the conditions adopted in the experiment of Springer (1999). Our result of $\alpha = -0.051$ shows an error of $\Delta \alpha =$ 0.002 with respect to that work ($\alpha = -0.053$), which is of the same magnitude but opposite sign as obtained in comparison



5 Validation

For validation of the semi-analytical model, dedicated PPP solutions were computed with two independent software packages, namely NAPEOS (Springer 2009) and the Bernese GNSS Software (Dach et al. 2015), using code and carrier phase observations from a global network of 60 stations in 1day batches over a 10-day period. Tropospheric delays were consistently modeled in both cases with the GMF (Böhm et al. 2006) and global pressure and temperature (GPT; Böhm et al. 2007) models, adjusting one zenith delay per 2h interval along with daily gradients. Next to the nominal PCOs as given in the IGS antenna model, solutions with few-decimeter-level offsets on the PCOs of one constellation at a time were computed. Based on these, the corresponding ratios of station height and PCO changes were obtained (Table 3). A 5° elevation mask and the $w_1 = \cos^2(z)$ observation weighting were applied in these PPP tests in correspondence to Case 4 of Table 2. The PPP simulation results obtained with the two software packages show a good agreement at the ± 0.001 level among each other and with Table 2 for all constellations, thus indicating the overall validity of the semi-analytical model.

Complementary to the PPP solutions, dedicated POD solutions with the Bernese S/W were computed to study the impact of PCO changes in the joint adjustment of GNSS satellite orbits and monitoring stations. Considering ten consecutive 1-day data sets, changes of less than 3 mm in orbital radius per meter of PCO change were observed for the individual GNSSs. This confirms the finding of Zhu et al. (2003), that the orbital radius is largely unaffected by the adopted PCO due to the dynamical constraints of the employed orbit models and provides additional justification that orbit changes can be neglected in the simplified semi-analytical model. As shown in Table 3, the ratios of station height and PCO changes obtained in POD and PPP solutions show indeed a good consistency among each other and with the analytical model. Despite inevitable limitations in the num-



Table 3 Ratios $\alpha = \Delta h/\Delta z_{PCO}$ of station height and PCO changes for the four GNSSs as obtained in two independent PPP solutions and a POD solution for global networks using a 5° elevation mask and the $w_1 = \cos^2(z)$ observation weighting

Туре	Software	GLONASS	GPS	BeiDou-3	Galileo
PPP	NAPEOS	-0.054	-0.048	-0.043	-0.039
PPP	Bernese S/W	-0.052	-0.048	-0.041	-0.039
POD	Bernese S/W	-0.051	-0.049	-0.043	-0.038
Semi-analytica	al	-0.051	-0.047	-0.043	-0.038

For comparison, the semi-analytical results from Case 4 of Table 2 are also given

ber and coverage of the presented test cases, the reference PPP and POD solutions thus provide additional confidence in the validity of the semi-analytical model and support its use for parametric studies covering various impact factors such as data weighting, elevation cutoff angles, and tropospheric models.

6 Summary and conclusions

A semi-analytical framework is presented that allows us to assess the mutual relation of global station height changes and constellation-wide satellite phase center changes in GNSS point positioning and orbit determination without a need for comprehensive network solutions. It builds on the consideration that elevation-dependent range variations introduced by PCO changes can, to a large extent, be reproduced by a linear combination of station height changes, receiver clock offset changes, and tropospheric zenith path delay changes in the pseudorange and carrier phase observation model. For global navigation satellite systems in medium Earth orbit, representative ratios $\alpha = \Delta h/\Delta z_{PCO}$ of station height and z-PCO shift between -0.04 and -0.06 are obtained. A 10 cm PCO reduction common to all satellites in a constellation will thus translate into a global increase in station heights of 4-6 mm and thus a TRF scale change of 0.6-0.9 ppb.

Aside from the dominant impact of the elevation cutoff angle already identified in earlier studies for GPS, the impact of other factors such as orbit altitude, elevation dependent weighting, and the tropospheric mapping function can conveniently be studied in the semi-analytical formulation. Considering the currently operational four GNSSs, α varies by roughly 0.015 between GLONASS at about 25 000 km and Galileo at about 30 000 km altitude. It may be recognized that α is not proportional to the orbital radius, but exhibits a clearly nonlinear dependence. In the relevant altitude range of current MEO GNSSs, a 20% change in semi-major axis translates into a 25% change of α .

Variations in the elevation cutoff angle between 5° and 15° result in changes of α by up to 0.008, while different weighting functions in current use by IGS analysis centers result in a 0.004 spread of the associated α values. Vice versa, almost no influence is obtained for changes of the tropospheric mapping

function. In comparison with network solutions for selected test cases, the semi-analytical model offers an RMS accuracy of about 0.001 in the predicted station-height-to-PCO ratios.

The results of this study are considered of particular interest in the context of GNSS PCO adjustments that are routinely required within the IGS to adjust GNSS satellite PCOs to GNSS station heights upon the release of new ITRF versions. They provide relevant background information for the understanding of differences between analysis-center-specific PCO solutions as well as the combination of results from different GNSS constellations in a multi-GNSS processing and enable a consistent translation of existing antenna models in case of TRF scale changes.

By its very nature, the semi-analytical model presented here builds on the assumption of a globally distributed station network and uniform visibility conditions. These prerequisites are adequately met by the GLONASS, GPS, and Galileo constellation as well as the MEO component of the BeiDou-3 system, which all represent Walker constellations with multiple orbital planes and several tens of satellites. On the other hand, they do not apply equally well for the purely regional systems or regional supplements made up of geosynchronous satellite in either inclined or equatorial orbits. As a general rule, an overall decrease of α values down to roughly 0.02 is obtained for these satellites in view of their higher altitude. This means that PCO changes will only have a low impact on station height, but small station height changes will map into much larger PCO shifts than for MEO satellites. However, the exact relation cannot be predicted with the semi-analytical model and will depend more critically on the specific distribution of monitoring stations and the employed processing standards in a specific network solution.

Author Contributions OM proposed the study concept and developed the relevant algorithms building on initial ideas and contributions of PR. OM, PS, and AV performed the semi-analytical simulations and complementary PPP/POD network solutions. OM formulated the draft manuscript and prepared the individual figures. All authors contributed to the discussion and interpretation of results and critically reviewed the final manuscript.

Funding Open Access funding enabled and organized by Projekt DEAL.

Data availability Orbital parameters of GNSS satellites as used for simulating the distribution of GNSS satellites are freely provided at https://www.space-track.org/. GNSS observations used for validation of the



semi-analytical results through PPP and POD network solutions are publicly available at https://cddis.nasa.gov/archive/gnss/data/ and other IGS data centers.

Declaration

Conflict of interest The authors have no conflicts of interest that are relevant to the content of this article.

Open Access This article is licensed under a Creative Commons Attribution 4.0 International License, which permits use, sharing, adaptation, distribution and reproduction in any medium or format, as long as you give appropriate credit to the original author(s) and the source, provide a link to the Creative Commons licence, and indicate if changes were made. The images or other third party material in this article are included in the article's Creative Commons licence, unless indicated otherwise in a credit line to the material. If material is not included in the article's Creative Commons licence and your intended use is not permitted by statutory regulation or exceeds the permitted use, you will need to obtain permission directly from the copyright holder. To view a copy of this licence, visit http://creativecommons.org/licenses/by/4.0/.

References

- Altamimi Z, Sillard P, Boucher C (2002) ITRF2000: A new release of the International Terrestrial Reference Frame for earth science applications. J Geophys Res: Solid Earth 107(B10):2214. https:// doi.org/10.1029/2001JB000561
- Altamimi Z, Collilieux X, Legrand J, Garayt B, Boucher C (2007) ITRF2005: A new release of the International Terrestrial Reference Frame based on time series of station positions and Earth Orientation Parameters. J Geophys Res: Solid Earth 112:B09401. https://doi.org/10.1029/2007JB004949
- Altamimi Z, Rebischung P, Métivier L, Collilieux X (2016) ITRF2014: A new release of the International Terrestrial Reference Frame modeling nonlinear station motions. J Geophys Res: Solid Earth 121(8):6109–6131. https://doi.org/10.1002/2016JB013098
- Altamimi Z, Rebischung P, Collilieux X, Metivier L, Chanard K (2022) ITRF2020: main results and key performance indicators. In: EGU General Assembly 2022, EGU22-3958. https://doi.org/10.5194/egusphere-egu22-3958
- Böhm J, Niell A, Tregoning P, Schuh H (2006) Global mapping function (GMF): a new empirical mapping function based on data from numerical weather model data. Geophys Res Lett 33:L07304. https://doi.org/10.1029/2005GL025546
- Böhm J, Heinkelmann R, Schuh H (2007) Short note: a global model of pressure and temperature for geodetic applications. J Geod 81(10):679–683. https://doi.org/10.1007/s00190-007-0135-3
- Cabinet Office (2022) QZSS satellite information. https://qzss.go.jp/en/technical/qzssinfo/index.html
- Cardellach E, Elósegui P, Davis J (2007) Global distortion of GPS networks associated with satellite antenna model errors. J Geophys Res: Solid Earth 112:B07405. https://doi.org/10.1029/ 2006JB004675
- Chao C (1972) A model for tropospheric calibration from daily surface and radiosonde balloon measurement. Tech. Mem. 391-350, Jet Propulsion Laboratory, Pasadena, CA
- CSNO (2019) Satellite antenna phase centers of BDS. China Satellite Navigation Office, 2019/12/29. http://en.beidou.gov.cn/SYSTEMS/Officialdocument/201912/P020200323536112807882.atx
- Dach R, Schmid R, Schmitz M, Thaller D, Schaer S, Lutz S, Steigenberger P, Wübbena G, Beutler G (2011) Improved antenna phase

- center models for GLONASS. GPS Solut 15(1):49–65. https://doi.org/10.1007/s10291-010-0169-5
- Dach R, Lutz S, Walser P, Fridez P (eds) (2015) Bernese GNSS Software Version 5.2. Astronomical Institute, University of Bern, Switzer-land, https://doi.org/10.7892/boris.72297
- Desai S, Bertiger W, Garcia-Fernandez M, Haines B, Ries P, Selle C, Sibois A, Sibthorpe A (2014) International GNSS Service (IGS) JPL analysis center strategy summary. https://files.igs.org/pub/center/analysis/jpl.acn
- Dilssner F, Springer T, Flohrer C, Dow J (2010) Estimation of phase center corrections for GLONASS-M satellite antennas. J Geod 84(8):467–480. https://doi.org/10.1007/s00190-010-0381-7
- Ge M, Gendt G, Dick G, Zhang F, Reigber C (2005) Impact of GPS satellite antenna offsets on scale changes in global network solutions. Geophys Res Lett 32(6):L06310. https://doi.org/10.1029/ 2004GL022224
- GSC (2022) Galileo satellite metadata, March 2022. https://www.gsc-europa.eu/support-to-developers/galileo-satellite-metadata
- Hugentobler U, Montenbruck O (2017) Satellite orbits and attitude. In: Teunissen P, Montenbruck O (eds) Springer Handbook of Global Navigation Satellite Systems, chap 3. Springer, pp 59–90. https://doi.org/10.1007/978-3-319-42928-1_3
- Johnston G, Riddell A, Hausler G (2017) The International GNSS Service. In: Teunissen P, Montenbruck O (eds) Springer Handbook of Global Navigation Satellite Systems, chap 33. Springer, pp 967–982. https://doi.org/10.1007/978-3-319-42928-1_33
- Pavlis EC, Luceri V, Basoni A, Sarrocco D, Kuzmicz-Cieslak M, Evans K, Bianco G (2022) The ILRS analysis centers' report on the evaluation of ITRF2020P. In: EGU General Assembly 2022, EGU22-5212. https://doi.org/10.5194/egusphere-egu22-5212
- Perosanz F, Loyer S, Capdeville H, Mercier F (2018) GRG (GRGS-CNES/CLS) analysis strategy summary (version 8.0 October 2018). https://files.igs.org/pub/center/analysis/GRG0MGXFIN.
- Ray JR, Rebischung P, Schmid R (2013) Dependence of IGS products on the ITRF datum. In: Altamimi Z, Collilieux X (eds) Reference Frames for Applications in Geoscience, International Association of Geodesy Symposia, vol 138, pp 63–67. https://doi.org/10.1007/ 978-3-642-32998-2_11
- Rebischung P (2014) Can GNSS contribute to improving the ITRF definition? PhD thesis. Observatoire de Paris
- Rebischung P (2020) Switch to IGb14 reference frame. IGSMAIL-7921, 14 April 2020. https://lists.igs.org/pipermail/igsmail/2020/007917.html
- Rebischung P, Schmid R (2016) IGS14/igs14.atx: a new framework for the IGS products. In: AGU Fall Meeting, G41A-0998
- Schmid R, Steigenberger P, Gendt G, Ge M, Rothacher M (2007) Generation of a consistent absolute phase-center correction model for GPS receiver and satellite antennas. J Geod 81(12):781–798. https://doi.org/10.1007/s00190-007-0148-y
- Schmid R, Dach R, Collilieux X, Jäggi A, Schmitz M, Dilssner F (2016)
 Absolute IGS antenna phase center model igs08.atx: status and potential improvements. J Geod 90(4):343–364. https://doi.org/10.1007/s00190-015-0876-3
- Springer TA (1999) Modeling and validating orbits and clocks using the Global Positioning System. PhD thesis, University of Bern
- Springer TA (2009) NAPEOS mathematical models and algorithms. DOPS-SYS-TN-0100-OPS-GN 1.0, ESA/ESOC, Darmstadt
- USCG (2022) GPS-III satellites: Phase center offsets, group delay and inter-signal correction values. https://www.navcen.uscg.gov/gps-technical-references
- Villiger A, Dach R, Schaer S, Prange L, Zimmermann F, Kuhlmann H, Wübbena G, Schmitz M, Beutler G, Jäggi A (2020) GNSS scale determination using calibrated receiver and Galileo satellite antenna patterns. J Geod 94(9):93. https://doi.org/10.1007/s00190-020-01417-0



90

- Xia F, Ye S, Chen D, Wu J, Wang C, Sun W (2020) Estimation of antenna phase center offsets for BeiDou IGSO and MEO satellites. GPS Solut 24(4):90. https://doi.org/10.1007/s10291-020-01002-0
- Zajdel R, Steigenberger P, Montenbruck O (2022) On the potential contribution of BeiDou-3 to the realization of the terrestrial reference frame scale. GPS Solut 26(4):109. https://doi.org/10.1007/s10291-022-01298-0
- Zhu S, Massmann FH, Yu Y, Reigber C (2003) Satellite antenna phase center offsets and scale errors in GPS solutions. J Geod 76(11):668–672. https://doi.org/10.1007/s00190-002-0294-1

