

Assessment of spatio-temporal fusion and super-resolution algorithms between the proposed Sentinel-HR and Sentinel-2 (NG) missions

Julien Michel, Olivier Hagolle, Jordi Inglada, Vinasco-Salinas Juan

▶ To cite this version:

Julien Michel, Olivier Hagolle, Jordi Inglada, Vinasco-Salinas Juan. Assessment of spatio-temporal fusion and super-resolution algorithms between the proposed Sentinel-HR and Sentinel-2 (NG) missions. Recent Advances in Quantitative Remote Sensing, Sep 2022, Torrent (Valencia), Spain. hal-03924054

HAL Id: hal-03924054 https://hal.science/hal-03924054v1

Submitted on 5 Jan 2023

HAL is a multi-disciplinary open access archive for the deposit and dissemination of scientific research documents, whether they are published or not. The documents may come from teaching and research institutions in France or abroad, or from public or private research centers.

L'archive ouverte pluridisciplinaire **HAL**, est destinée au dépôt et à la diffusion de documents scientifiques de niveau recherche, publiés ou non, émanant des établissements d'enseignement et de recherche français ou étrangers, des laboratoires publics ou privés.

Assessment of spatio-temporal fusion and super-resolution algorithms between the proposed Sentinel-HR and Sentinel-2 (NG) missions





Julien MICHEL, Olivier HAGOLLE, Jordi INGLADA, Juan VINASCO CESBIO, Université de Toulouse, CNES/CNRS/INRAe/IRD/UPS, Toulouse, FRANCE

What is Sentinel-HR? A phase-0 mission study

Sentinel-HR would be a VHR and 3D Sentinel mission complementary to Sentinel-2 (NG)

All land and coats (similar to S2) Coverage

Ground Sampling Distance ≤ 2.5 meters Revisit time

20 days

Blue, Green, Red, Near Infra Red (similar to S2 10m bands) Spectral bands

Viewing angles Constant Nadir (at center of swath)

Stereoscopic capability Systematic with height accuracy better than 4m CE90

Orbit Sun-synchronous

Tasking no tasking, instrument always on over lands

Mission lifetime 7 years or more Proposed launch date 2028

Analysis Ready, free and open data Products

Aim: gather multi-temporal, high resolution observations for land surface change detection

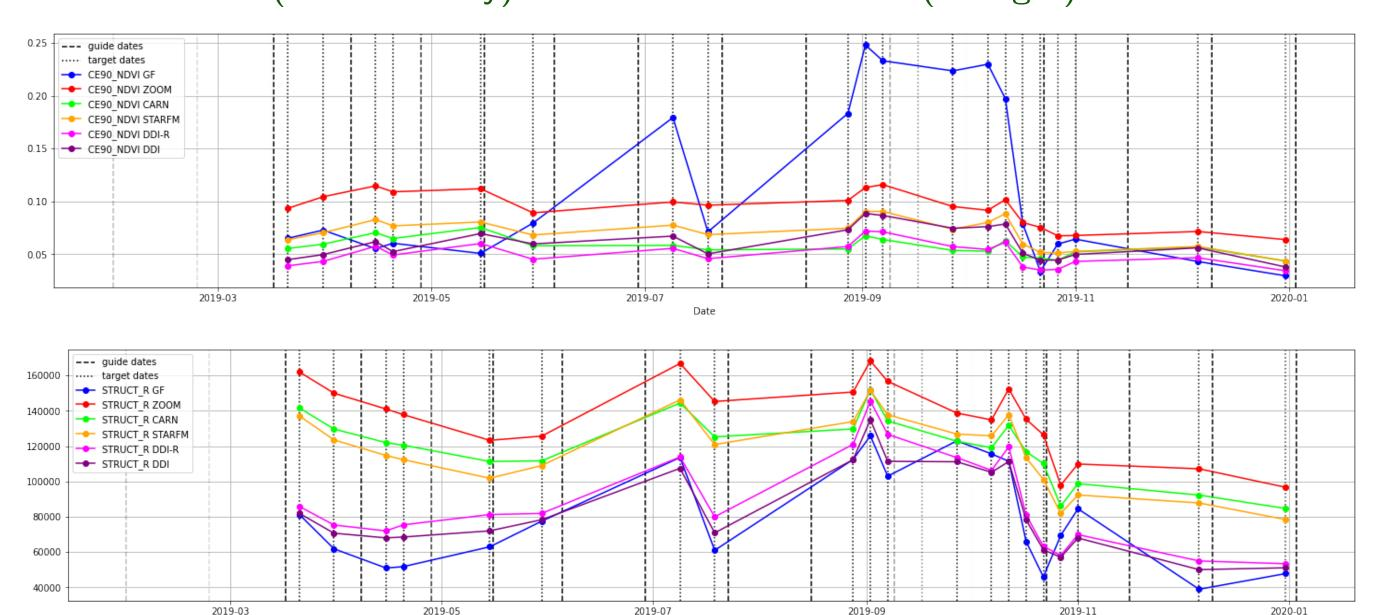
Hybridation: Dataset

- Use Venus and Sentinel-2 L2A products from Theia archives
- Search for Venus 5m "guide" series with \approx 20 days revisit (will act as Sentinel-HR)
- Cross-search "target" series of Sentinel-2 and Venus less than 1 day apart (will act as S2 with its high resolution reference)
- Downsample Sentinel-2 to 25m (ratio of 5 SHR+S2) or 12.5m (ratio of 2.5 for SHR+S2NG)
- Spatial registration and radiometric harmonization by linear regression

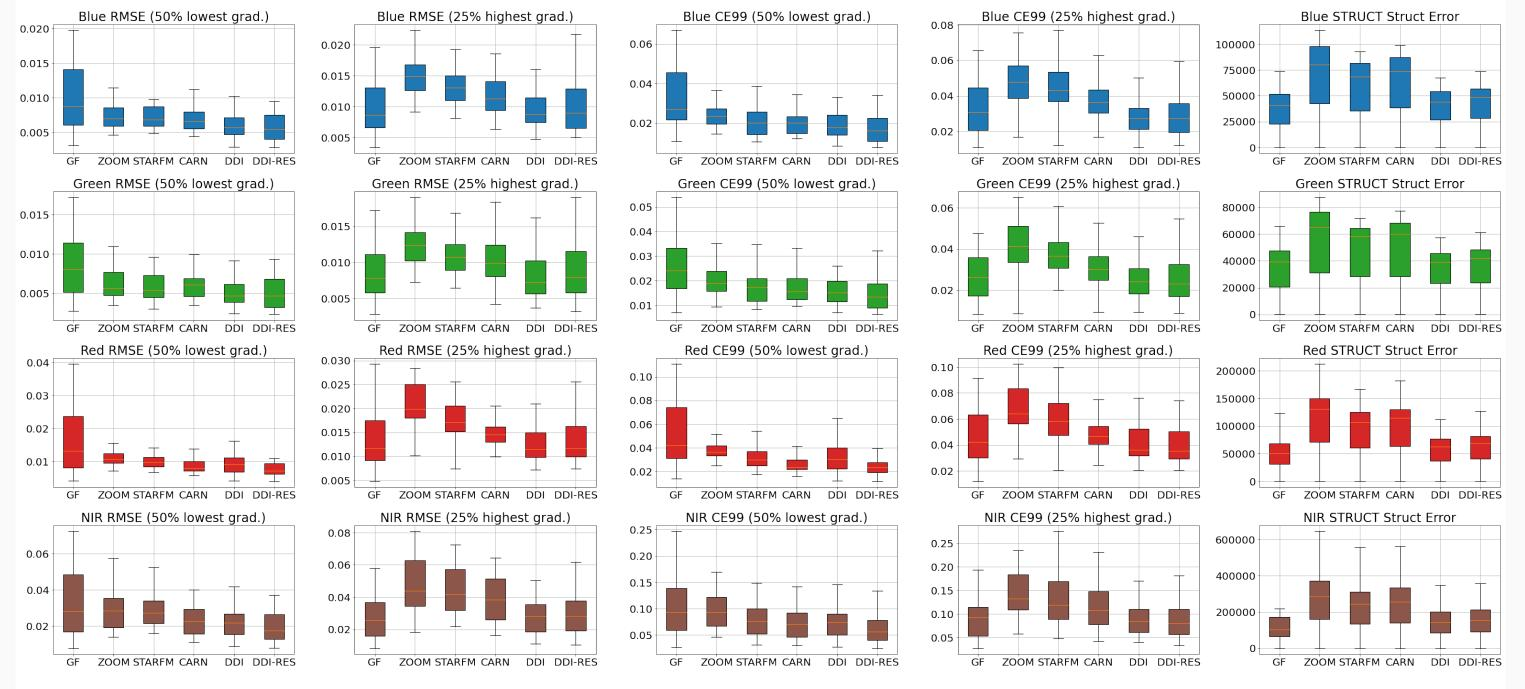
Site Name	Location	Landscape	Guide	Target	Time range
SUDOE-4	France	Mountains	10	14	2019.07 - 2020.01
MAD-AMBO	Madagascar	Desert	17	39	2018.11 - 2020.01
FR-LQ1	France	Mixed	9	27	2020.04 - 2020.10
FR-BIL	France	Agricultural, urban	12	16	2020.03 - 2020.11
ARM	USA	Agricultural	16	23	2019.03 - 2020.01
ESGISB-2	France	Agricultural, urban	10	14	2018.11 - 2019.05

Benchmark results for resolution factor ×5

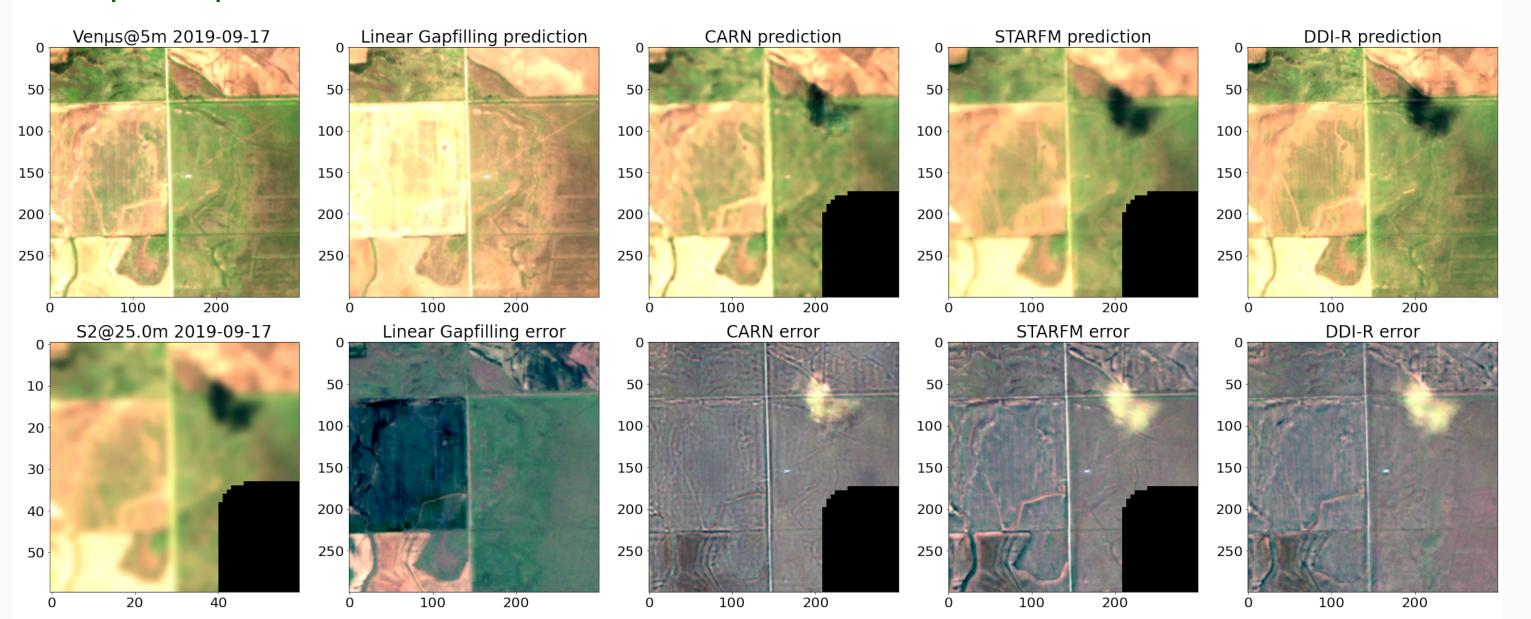
CE90 NDVI metric (\approx radiometry) and STRUCT R metric (\approx edges) on ARM site



Metrics on all sites, reference and prediction on same day (54 images)



Example of prediction for ARM site



Conclusion

- Super Resolution seems competitive for a ratio of 2.5 (provided that training data are available). Also very simple to use after offline training (only requires the low resolution S2 date)
- DDI more interesting for higher ratios, and provides gap-filling as well, but requires (fast) training for each date and SHR dates buffering
- Clear interest on mixing SHR with S2(NG) with any method (instead of temporal interpolation)

Hybridation: Problem statement

Problem

- Some use-cases require both 2m resolution and revisit better than 20 days
- Cloud cover will impair the 20 days revisit in most locations

Idea

- Combine Sentinel-HR images (2m, 20 days) with:
 - Sentinel-2 (10m, 5 days)
- Sentinel-2 NG (5m, 2 days)
- To make 2 meters prediction with revisit < 20 days

Phase 0 Objective

Demonstrate feasibility of hybrid products and assess expected performances

Hybridation: Benchmark

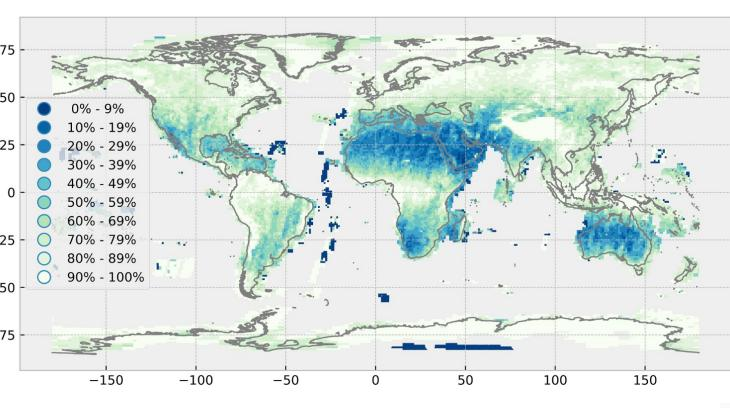
Principle

- Predict all target dates at 5m using 5m guide dates and 25m or 12.5m target dates
- Derive different metrics (RMSE, MAE, PSNR, UIQI, CE90, CE99, SAM, Structural, ERGAS ...)
- Computed on bands + NDVI, for whole image, 50% of lowest gradient pixels, 25% of highest gradient pixels

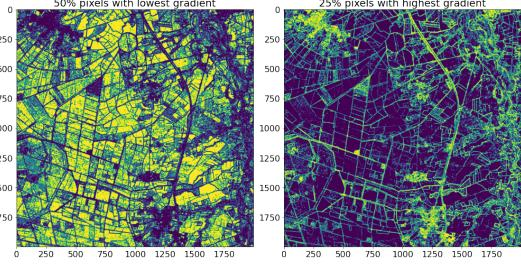
Methods overview

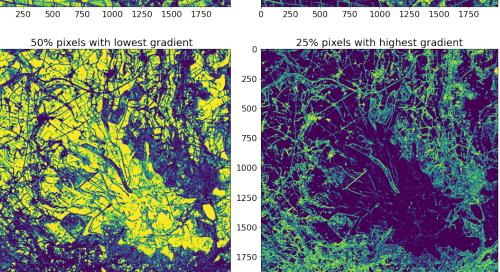
Method	Use HR images	Use LR images
Temporal interpolation	yes	no
Spatial interpolation	no	yes
SISR (CARN)	training	inference
Data Driven Interpolation (ours)	inference	training*
STARFM / ESTARFM	yes	yes

Percentage of S2 cloud contaminated scenes in 2017



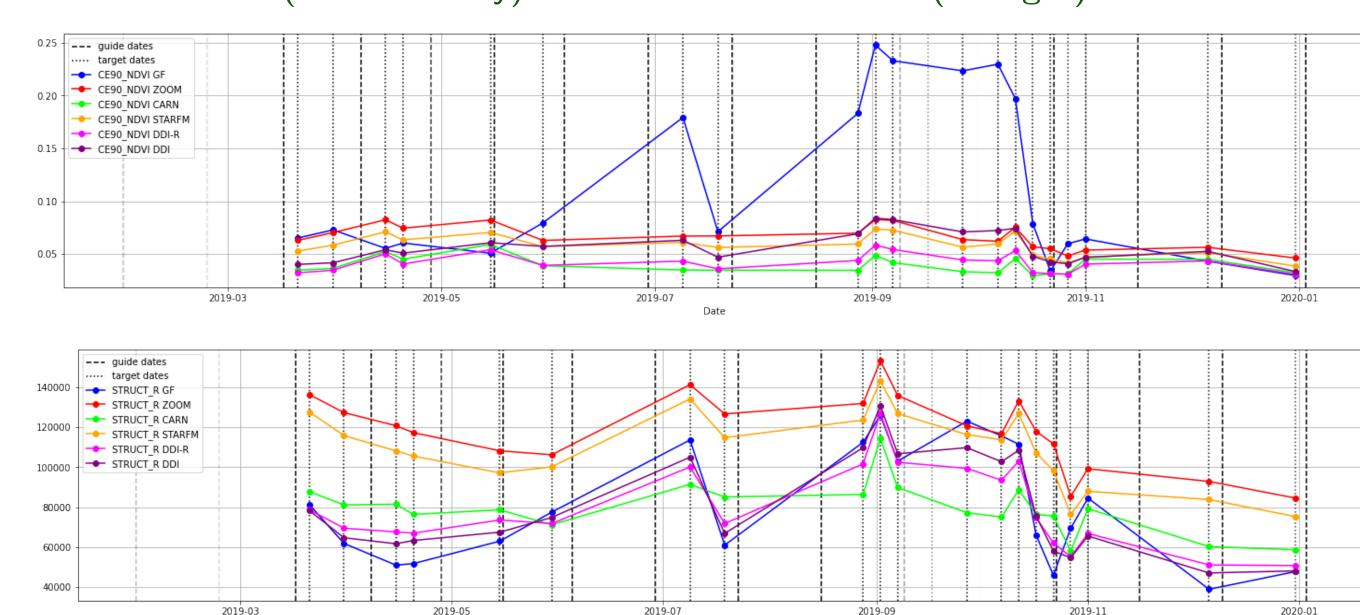
Low / High gradient magnitude stratas



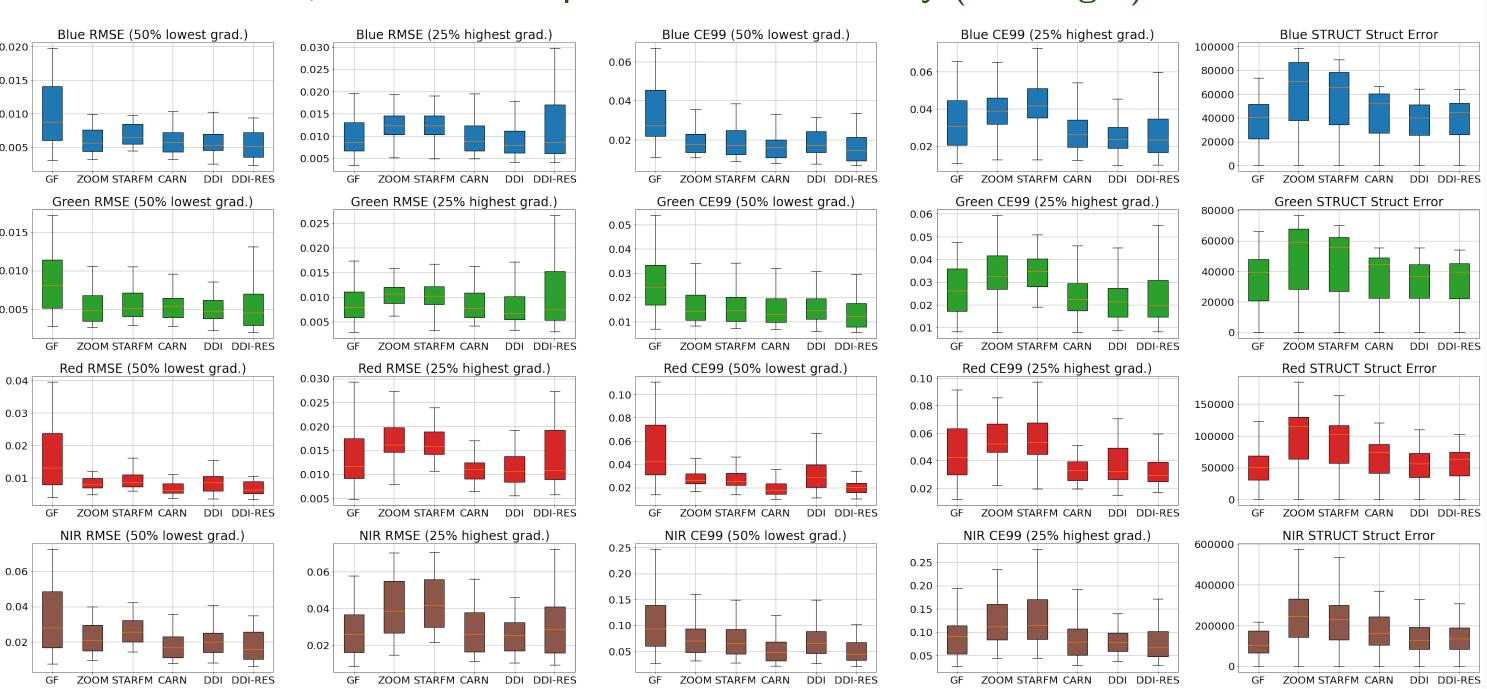


Benchmark results for resolution factor ×2.5


CE90 NDVI metric (pprox radiometry) and STRUCT R metric (pprox edges) on ARM site



Metrics on all sites, reference and prediction on same day (54 images)



Example of prediction for ARM site



Full report of Sentinel-HR phase-0 available on HAL



• Covers hybridation study but also user requirements and mission design Julien Michel, Olivier Hagolle, Anne Puissant, Pierre-Alexis Herrault, Thomas Corpetti, et al... Sentinel-HR Phase 0 Report. [Research Report] CNES - Centre national d'études spatiales; CESBIO. 2022. (hal-03643411)