

Valuing the ocean carbon sink in light of national climate action plans

Johannes Karstensen, Wilfried Rickels, Pierre Testor, Maciej Telszewski

▶ To cite this version:

Johannes Karstensen, Wilfried Rickels, Pierre Testor, Maciej Telszewski. Valuing the ocean carbon sink in light of national climate action plans. Oceanography, 2021, Frontiers in Ocean Observing: Documenting Ecosystems, Understanding Environmental Changes, Forecasting Hazards., 34 (supp. 4), pp.50-51. 10.5670/oceanog.2021.supplement.02-21. hal-03870013

HAL Id: hal-03870013 https://hal.science/hal-03870013

Submitted on 24 Nov 2022

HAL is a multi-disciplinary open access archive for the deposit and dissemination of scientific research documents, whether they are published or not. The documents may come from teaching and research institutions in France or abroad, or from public or private research centers. L'archive ouverte pluridisciplinaire **HAL**, est destinée au dépôt et à la diffusion de documents scientifiques de niveau recherche, publiés ou non, émanant des établissements d'enseignement et de recherche français ou étrangers, des laboratoires publics ou privés.



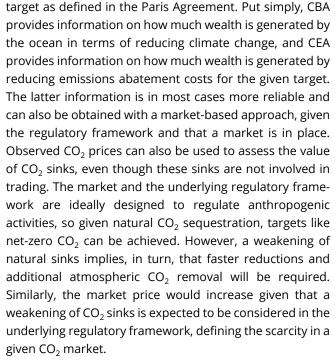
Distributed under a Creative Commons Attribution 4.0 International License

Valuing the Ocean Carbon Sink in Light of National Climate Action Plans

By Johannes Karstensen, Wilfried Rickels, Pierre Testor, and Maciej Telszewski

Signatory states to the Paris Agreement are required to formulate and implement national climate action (NCA) plans to direct their nationally determined contributions (NDCs) in reducing greenhouse gases (GHGs) and in particular carbon dioxide (CO₂) emissions (UNFCCC, 2015). The NCA plans address CO₂ management for all components of society, be it food, mobility, energy, or consumption. The extent to which NCA plans are in line with the overall targets will be assessed during global stocktakings, with the first one scheduled for 2023. Limiting global temperature increase by reducing GHG and CO₂ emissions will depend crucially on natural, non-anthropogenic sink efficiency. The ocean currently removes 25%–30% of the CO₂ emitted to the atmosphere by human activities (Friedlingstein et al., 2020), thereby providing, alongside other critical ecosystem services, an important societal wealth contribution via CO₂ sequestration.

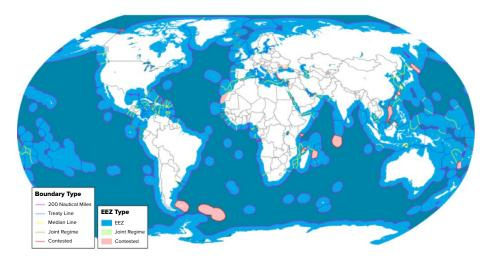
From the above results, it is obvious that the ocean CO₂ monitoring system must be able to determine the present and future CO₂ uptake with sufficient accuracy. To justify the effort involved, it is also useful to determine the monetary value of the oceanic sink. This can be done in three ways: a cost-benefit analysis (CBA), a cost-effectiveness analysis (CEA), or a market-based CO₂ pricing approach. CBA and CEA both use shadow prices in their calculations that measure the social costs of emitting a marginal tonne of carbon¹, whereas market prices are used in national accounting to compute, for example, the gross domestic product. In CBA, shadow prices are derived from estimates of costs of climate change impacts. In CEA, shadow prices are derived under a given target, such as a temperature



Hence, highly reliable information about current and future ocean CO_2 sinks provides value information for policymakers to properly align the regulatory framework, and for the business community to form realistic CO_2 price expectations. Furthermore, CO_2 sequestration by ocean sinks varies regionally—and 38% of the global ocean comprises territorial waters (Figure 1). Considering the regional variations in CO_2 emissions and in sink activity implies that the CO_2 wealth effects vary considerably for different countries (Bertram et al., 2021). Although regional differences in terrestrial CO_2 sinks are considered in national emissions

> inventories, regional ocean sink contributions are not yet included in the determination of international burden sharing regarding CO_2 emissions abatement. Thus, the current framework favors countries with large terrestrial CO_2 sinks to the disadvantage of countries with large territorial ocean sinks. However, costs of ocean CO_2 fluxes are highly interconnected: variability in the global ocean CO_2 uptake of atmospheric CO_2 will influence the CO_2 uptake in territorial waters.

> ¹ Marginal cost of the impacts caused by emitting one extra tonne of carbon dioxide at any point in time.





Therefore, improved and reliable estimates of ocean CO₂ uptake are required to properly steer the ambitious levels included in the NDCs, to allow for improved burden sharing, to attribute territorial ocean CO₂ uptake appropriately to countries, and to account for ocean carbon dioxide removal (CDR). Current scenarios still focus predominantly on terrestrial CDR, mostly because economic integrated assessment models are not yet capable of properly modeling ocean CDR. Given an increasing requirement for CDR due to the weakening of CO₂ sinks, the necessary net CO₂ emissions path is unlikely to be achievable without ocean CDR solutions, for example, ocean alkalinity management. However, properly assessing CDR via ocean-based measurements, which will be part of future NDCs, requires accounting for the feed-

back of territorial ocean CO₂ uptake on global CO₂ uptake. In general, the assessment of ocean CO₂ sequestration must be based on understanding the processes of and monitoring both fluxes and storage of CO₂ in the ocean from regional to global scales. The processes controlling CO₂ in the ocean are often separated into "solubility pump" (controlled by physics and biogeochemistry) and "biological pump" (controlled by biochemistry and biology) concepts. However, these two pumps are interlinked via underlying processes and may also counteract each other in the matter of net CO₂ uptake; for example, in highly productive upwelling regions, the CO₂ sink created by the biological pump may compensate for the outgassing of CO₂ driven by the solubility pump (Figure 2). Carbon assessments require determining the efficiency of both pumps and coordination of the underlying ocean observations that make use of multiple platforms (ships, underwater as well as surface autonomous vehicles, floats, moorings, and satellites) equipped with sensors and samplers employing a diverse pool of sensing technology (optical, particle probes, electrochemical) and operating at varying levels of technological readiness.

Data harmonization and quality control along with FAIR (Findable, Accessible, Interoperable and Reusable) access to data permit a wide spectrum of applications across disciplines and needs, and they must be ensured to enable integration of the various data streams into regional and global carbon products. Regional (and global) carbon data products with sufficient temporal and spatial resolutions are required for assigning values to Exclusive Economic Zone CO₂ sinks. Global coordination of observational efforts, science approaches, and coordination with global syntheses are performed under the auspices of the International Ocean Carbon Coordination Project (IOCCP).

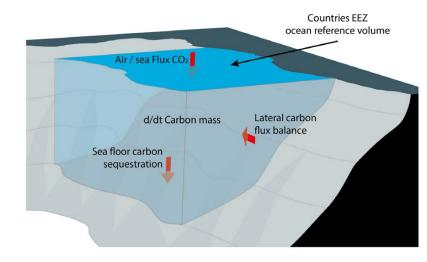


FIGURE 2. Sketch of carbon fluxes for an arbitrary EEZ bounded by a seafloor (gray).

A key aspect for use of data in the context of NCA plans is the global harmonization of error/uncertainties estimates that, for the ocean interior, are based on Reference Material (RM). In order to integrate the benefits of RM into a multiplatform observing system, a reference grid of longterm, sustained observations made using RM needs to be maintained. That in turn is used as a reference for secondary quality control of observations that do not allow direct RM traceability (e.g., expendable sensors or devices with exceptionally long endurance under harsh conditions and impacted by biofouling). IOCCP works directly with the Surface Ocean CO₂ NETwork (SOCONET) and the Global Ocean Ship-based Hydrographic Investigations Program (GO-SHIP) to assure global coordination related to data quality standards and protocols. At a regional scale, the station labeling procedure of the Ocean Thematic Center (OTC) of the European Research Infrastructure Integrated Carbon Observation System-Ocean Thematic Centre (ICOS-OTC) is a prime example of successful implementation of data management procedures that result in delivery of high-quality information with known uncertainty. ICOS-OTC also focuses on other greenhouse gases, and the OTC maintains thematic centers to coordinate atmospheric and terrestrial domains to deliver sustained, truly integrated observations that benefit a variety of stakeholders.

REFERENCES

- Bertram, C., M. Quaas, T.B.H. Reusch, A.T. Vafeidis, C. Wolff, and W. Rickels. 2021. The blue carbon wealth of nations. *Nature Climate Change* 11:704–709, <u>https://doi.org/10.1038/s41558-021-01089-4</u>.
- Friedlingstein, P., M. O'Sullivan, M.W. Jones, R.M. Andrew, J. Hauck, A. Olsen, G.P. Peters, W. Peters, J. Pongratz, S. Sitch, and others. 2020. Global carbon budget 2020. *Earth System Science Data* 12:3,269–3,340, <u>https://doi.org/10.5194/essd-12-3269-2020</u>.
- UNFCCC (United Nations Framework Convention on Climate Change). 2015. Adoption of the Paris Agreement, 21st Conference of the Parties, United Nations, Paris.

ARTICLE DOI: https://doi.org/10.5670/oceanog.2021.supplement.02-21

AUTHORS

Johannes Karstensen (jkarstensen@geomar.de), GEOMAR Helmholtz Centre for Ocean Research Kiel, Germany. Wilfried Rickels, Kiel Institute for the World Economy, Germany. Pierre Testor, CNRS – Sorbonne Université, Laboratoire d'Océanographie et de Climatologie, Institut Pierre Simon Laplace, Observatoire Ecce Terra, France. Maciej Telszewski, International Ocean Carbon Coordination Project, Institute of Oceanology, Polish Academy of Sciences, Poland.

ARTICLE CITATION

Karstensen, J., W. Rickels, P. Testor, and M. Telszewski. 2021. Valuing the ocean carbon sink in light of national climate action plans. Pp. 50–51 in *Frontiers in Ocean Observing: Documenting Ecosystems, Understanding Environmental Changes, Forecasting Hazards.* E.S. Kappel, S.K. Juniper, S. Seeyave, E. Smith, and M. Visbeck, eds, A Supplement to *Oceanography* 34(4), <u>https://doi.org/10.5670/oceanog.2021.</u> supplement.02-21.

COPYRIGHT & USAGE

This is an open access article made available under the terms of the Creative Commons Attribution 4.0 International License (<u>https://creativecommons.org/</u><u>licenses/by/4.0/</u>), which permits use, sharing, adaptation, distribution, and reproduction in any medium or format as long as users cite the materials appropriately, provide a link to the Creative Commons license, and indicate the changes that were made to the original content.