

PyNAPLE: Lunar Surface Impact Crater Detection

Daniel Sheward, Chrysa Avdellidou, Anthony Cook, Elliot Sefton-Nash, Marco Delbo, Bruno Cantarella, Luigi Zanatta

▶ To cite this version:

Daniel Sheward, Chrysa Avdellidou, Anthony Cook, Elliot Sefton-Nash, Marco Delbo, et al.. Py-NAPLE: Lunar Surface Impact Crater Detection. Monthly Notices of the Royal Astronomical Society, 2022, 514 (3), pp.4320-4328. 10.1093/mnras/stac1495 . hal-03854447

HAL Id: hal-03854447 https://hal.science/hal-03854447

Submitted on 18 Nov 2022

HAL is a multi-disciplinary open access archive for the deposit and dissemination of scientific research documents, whether they are published or not. The documents may come from teaching and research institutions in France or abroad, or from public or private research centers. L'archive ouverte pluridisciplinaire **HAL**, est destinée au dépôt et à la diffusion de documents scientifiques de niveau recherche, publiés ou non, émanant des établissements d'enseignement et de recherche français ou étrangers, des laboratoires publics ou privés. Advance Access publication 2022 June 2

PyNAPLE: Lunar Surface Impact Crater Detection

D. Sheward[®],¹★ C. Avdellidou,^{2,3} A. Cook,¹ E. Sefton-Nash,³ M. Delbo,² B. Cantarella⁴ and L. Zanatta⁴

¹Department of Physics, Aberystwyth University, Ceredigion, SY23 3BZ, UK

²Université Côte d'Azur, Laboratoire Lagrange, Observatoire de la Côte d'Azur, CS 34229-F 06304 Nice Cedex 4, France

³ESTEC, European Space Agency, Keplerlaan 1, NL-2201 AZ Noordwijk, The Netherlands

⁴Sezione di Ricerca Luna dell'Unione Astrofili Italiani

Accepted 2022 May 23. Received 2022 May 23; in original form 2022 March 21

ABSTRACT

In the last 20 yr, over 600 impact flashes have been documented on the lunar surface. This wealth of data presents a unique opportunity to study the meteoroid flux of the Earth–Moon environment, and in recent years the physical properties of the impactors. However, other than through serendipitous events, there has not been yet a systematic search and discovery of the craters associated to these events. Such a meteoroid-crater link would allow us to get insight into the crater formation via these live observations of collisions. Here, we present the PYNAPLE (PYTHON NAC Automated Pair Lunar Evaluator) software pipeline for locating newly formed craters using the location and epoch of an observed impact flash. We present the first results from PYNAPLE, having been implemented on the 2017-09-27 impact flash. A rudimentary analysis on the impact flash and linked impact crater is also performed, finding that the crater's ejecta pattern indicates an impact angle between 10–30°, and although the rim-to-rim diameter of the crater is not resolvable in current LRO NAC images, using crater scaling laws we predict this diameter to be 24.1–55.3 m, and using ejecta scaling predict a diameter of 27.3–37.7 m. We discuss how PYNAPLE will enable large scale analyses of sub-kilometer scale cratering rates and refinement of both scaling laws, and the luminous efficiency.

Key words: Techniques: Image Processing – meteorites, meteors, meteoroids – Moon – Planets and Satellites: Surfaces.

1 INTRODUCTION

Impact craters have been observed on several types of Solar system bodies, such as planets, natural satellites, asteroids, comets, and transneptunian objects. Moreover, the larger atmosphereless bodies such as Mercury, the Moon, and Ganymede have impact craters covering the majority of the surface. By studying these impact craters, we aim to understand how the most violent process of impacts shape the planetary surfaces, reveal the chronology of surfaces (Neukum, Ivanov & Hartmann 2001; Hartmann 2005), as well as the mixing of materials on them (Avdellidou, Delbo' & Fienga 2018; DellaGiustina et al. 2021; Tatsumi et al. 2021).

Cratering studies are predominately done in hypervelocity impact laboratories where the impact conditions can be controlled, such as the impact speed, impact angle, and the materials of the target and impactor. Moreover, in the laboratory the impact outcome can also be monitored both during and post-impact such as the amount and speed of the ejecta (Housen & Holsapple 2011, 2012), the size and morphology of the crater (Housen, Holsapple & Voss 1999; Housen & Holsapple 2003; Housen, Sweet & Holsapple 2018; Avdellidou et al. 2020), the survival of the projectile (Daly & Schultz 2015, 2016; Avdellidou et al. 2016, 2017), etc. However, laboratory experiments are restricted by the relatively low speeds (<8 km s⁻¹, Burchell et al. 1999) and the small size of the projectile (a few mm) that can be used as an impactor at such speeds. A number of crater scaling laws have also been developed which describe the relationship between the impactor energy and the size of the resulting crater (Horedt & Neukum 1984; Melosh 1989). These crater scaling laws however are of questionable accuracy; each scaling law proposed is generally accurate only for the energy, mass, and velocity ranges of the experiments from which the laws were derived, becoming increasingly inaccurate as these ranges are deviated from.

The study of the impacts themselves have been the subject of several missions. ISRO's Chandrayaan-1 Moon Impact Probe (Goswami & Annadurai 2009), and NASA's Lunar Crater Observation and Sensing Satellite (LCROSS) (Heldmann et al. 2008) missions were both impacted into the Lunar surface in order to observe for volatiles in the ejecta cloud, and the formed impact craters have been subsequently studied using NASA Lunar Reconnaissance Orbiter (LRO) data (Colaprete et al. 2010; Hayne et al. 2010; Schultz et al. 2010). Furthermore, the sample return mission Hayabusa2 (JAXA) performed an artificial impact on the surface of the near-Earth asteroid Ryugu (Arakawa et al. 2020). Nevertheless such largescale experiments are rare and expensive for systematic studies.

Every year the Earth is bombarded by over 12 000 tonnes of rock, metal, and ice, from space in the form of meteoroids (Drolshagen et al. 2017). While the majority of this material ablates in the atmosphere as a meteor, this material can cause substantial damage through both direct collisions with the ground, and through exploding as an air-burst such as in Chelyabinsk in 2013 (see e.g. Popova et al. 2013, and references therein), and Tunguska in 1908 (see e.g. Bagnall 1988, and references therein). It is estimated that the frequency of

2 DATA SETS impacts on Earth by a cm-size object is 1000 times greater than a meter-size one (Suggs et al. 2014). However, such small impactors never reach the ground to form a crater, due to them completely ablating in the atmosphere. For this reason, in the last 20 yr the

attention is shifted towards the atmosphereless Moon, where the most common impact study is the monitoring for transient luminous event caused by impacting meteoroids, known as lunar impact flashes (LIF). During an impact event the kinetic energy (KE) of the impactor is partitioned, and a small fraction (<0.5 per cent) is transformed to luminous energy (E_{lum}) .

These LIF are bursts of light, typically lasting a few milliseconds but are detectable through moderately sized telescopes, are therefore available for observing by both professionals and amateur astronomers alike. These LIFs have been observed since 1999 (Ortiz, Aceituno & Aceituno 1999; Ortiz et al. 2000), with unconfirmed reports as early as 1953 (Johnson & Buratti 2001), and in total over 600 LIFs have been reported in the literature or in LIF data bases (Ortiz et al. 2002, 2006, 2015; Madiedo et al. 2014, 2015b; Ait Moulay Larbi et al. 2015; Bonanos et al. 2018; Madiedo, Ortiz & Morales 2018; Zuluaga et al. 2020; Avdellidou et al. 2021).

There have been analysis methods developed where several parameters of the impact process itself (Suggs et al. 2014; Madiedo et al. 2015a; Avdellidou et al. 2021) as well as physical properties of the impactors (Avdellidou & Vaubaillon 2019; Avdellidou et al. 2021) can be determined. These methods allowed the construction of the size frequency distribution of the cm-dm meteoroids (Suggs et al. 2014; Avdellidou et al. 2021) as well as the distribution of the temperatures (Avdellidou & Vaubaillon 2019; Avdellidou et al. 2021) of the flash events that appear to verify the theoretical estimations (Cintala 1992; Nemtchinov et al. 1998). The identification of the craters caused by the impacts observed as LIFs is of a paramount importance, in order to establish the desired link between the size of the impactor and the size of the crater. In the recent past, the Lunar Reconnaissance Orbiter discovered over 220 fresh craters (Speyerer et al. 2016). Only two fresh impact craters, however, have been located following LIF observations; one by the Marshall Space Flight Center on 2013-03-17 (Moser, Suggs & Suggs 2014; Robinson et al. 2015), and the other by MIDAS on 2013-09-11 (Madiedo et al. 2014; Robinson 2014). The detection of the first crater was serendipitous rather than systematic, and the detection of the second crater involved performing targeted LRO observations to aid in their search - a process which is not viable for the general scientific community.

In this work, we present the PYNAPLE (PYTHON Nac Automated Pair Lunar Evaluator) algorithm pipeline, developed to use LIF observations and subsequently identify new craters on the Moon using the images from the LRO. PYNAPLE utilizes broadly the same methodology as described by Speyerer et al. (2016), however applying it in a more targeted manner. PYNAPLE has been designed with the intention of being utilized as a publicly available tool for both amateurs and professionals to use, and its primary aim is to produce a substantial data set of impact flash linked impact craters.

In Section 2, we discuss the data sets that PYNAPLE is designed to utilize, which are also used to calibrate and test the algorithm. In Section 3 we discuss its operating procedure, Section 4 discusses the tests performed on PYNAPLE, and Section 5 presents the first result of a confirmed crater. In Section 6, we perform a short analysis on the crater and we discuss how PYNAPLE will enable larger scale statistical analyses of impact crater formation at the sub-metre impactor scale, with the intent of utilizing this data to refine crater scaling laws, and examine the accuracy of the luminous efficiency values used for lunar impacts.

2.1 Images from LROC instrument

The Lunar Reconnaissance Orbiter Camera (LROC) consists of a Wide Angle Camera (WAC), and two Narrow Angle Cameras (NAC) (Robinson et al. 2010). These NACs are panchromatic linescan cameras with 5064 pixels, which combine to give 0.5 m px^{-1} resolution at 50 km altitude. As of 2022 February, the LROC has obtained over 3 million images, totaling over 1 petabyte of data. The LROC began its imaging of the lunar surface 2009-09-15, and is expected to keep operating at least until 2026, giving a 17-yr span over which impact flash linked craters can be detected by PYNAPLE.

LROC images are released publicly on a monthly basis approximately three months after collection, giving the minimum time between observation to crater detection of 3 months. While the imaging performed by the LRO is not continuous, having readout times between subsequent images, the area covered by the LRO WAC in the month-long image release period generally encompasses the whole Moon. The surface area covered by LRO NAC images in this time is approximately an order of magnitude less than the area the LRO WAC covers, having only partial coverage of the lunar surface in a stochastic pattern. Due to the nature of the LRO mission having targets of interest for which the spacecraft will re-orient to observe, and inconsistent capture and readout times for images, the gap between LRO NAC images can be erratic. The ability to predict whether a certain point on the lunar surface will be imaged in a given month is therefore not possible without knowledge of the LROs target schedule.

PYNAPLE utilizes LRO NAC images as its basis for locating changes. While WAC images offer greater surface coverage of the lunar surface, its nominal resolution of 100 m px⁻¹ is not sensitive enough for the majority of impact crater detection; the ejecta blankets caused by the most common observable impact flashes would be less than a pixel in size at this scale. NAC images are instead used, and provide almost total coverage between 75° and -75° , with the sub-metre resolution being more suitable to resolve finer details of the typically >50 m craters. Using this large data set of images provides a consistency between images which aids to simplify image processing and prevent any artefacts produced from using dissimilar images collected by differing instruments.

2.2 Lunar impact flash observations

The main function of PYNAPLE is to search for new craters at locations where impacts have been recorded on the Moon via the observation of their impact flashes.

Several observational campaigns exist for the purpose of observing and recording LIFs. NASAs Meteoroid Environment Office (MEO) runs an observational campaign since 2005 and collates observed events into a publicly available list of events,¹ however, the actual video frames are not made available (Suggs et al. 2008). Over 120 events have been analysed and published by their team (Suggs et al. 2014). NELIOTA is an ESA-funded project running since 2017 and provides publicly available data² from the LIFs observed (Xilouris et al. 2018). MIDAS is a Spanish based observation campaign that releases findings in published works. The MIDAS team developed

¹https://www.nasa.gov/centers/marshall/news/lunar/lunar_impacts.html ²https://neliota.astro.noa.gr

their own software for LIF detection and analysis which is not publicly available (Madiedo et al. 2015a). While these campaigns each have different methods of observing, the general concepts are the same; observing during local night using mostly visible systems to monitor the lunar night-side. Currently, only NELIOTA provides observations detected simultaneously in visible (R-Band) and nearinfrared (I-Band) wavelength range.

LIFs are usually reported together with the time of the impact, the peak magnitude and the duration of the flash as well as the selenographic coordinates where it occurred. These publicly available LIF observations are the input in PYNAPLE, which allows searches for the resultant impact craters.

3 PYNAPLE ALGORITHM

PYNAPLE was designed with three main focuses; simplicity, full automation, and configurability. In order to meet the first two components, PYNAPLE has been built to run with only a latitude, longitude, and epoch of a LIF, and run until all temporal pairs have been processed within the search space without the need for further user input, using the optimized default values. Moreover, the configurability of PYNAPLE is important, and therefore tolerances, matching algorithms, and search space size and increment are all able to be altered from the default through the use of a the configuration file. For the purposes of discussion, the default values are used within this section.

The PYNAPLE algorithm works in two stages, data collection, and data processing. The data collection stage requires an online connection, as PYNAPLE utilizes online repositories to collate the image and SPICE data. The data processing step is implemented using the United States Geological Survey (USGS) Integrated Software for Imagers and Spectrometers (ISIS3) to process the images (Sides et al. 2017). PYNAPLE serves as a PYTHON based wrapper for these two stages, serving to simplify and automate the entire process. The general flow of the PYNAPLE algorithm is shown in Fig. 1.

The data collection stage of PYNAPLE utilizes two publicly available online LROC data repositories to generate the image lists, the Lunar Orbital Data Explorer³ (LODE) (Wang et al. 2009), and Arizona State University's (ASU) LROC Image Search.⁴ The decision was made to operate this way for two reasons. First, PYNAPLE is already resource intensive for both storage and processing - by using an online service the amount of local data could be kept to a minimum. Secondly, the nature of the two online repositories meant both were faster for different tasks - LODE is faster for looking up the ephemeris data and parameters of all the images in a given area, and ASU LROC Image Search is quicker for downloading the required images. An added benefit of this decision is that it limits the number of requests to either service, and therefore keeps the server load caused by PYNAPLE's requests distributed and at a minimum.

By connecting to LODE, PYNAPLE generates two lists of images of the location, before and after the impact. These image lists are then checked, and any images with incidence angle, $\theta_i > 70^\circ$ with respect to the normal are discarded, in order to minimize the amount of shadows present in the image. These two lists are then checked for temporal pairs that can be formed. Temporal pairs are a pair of 'before' and 'after' images, which can be aligned and divided in order to attenuate areas where no change has occurred, as the pixel digital number, $DN \rightarrow 0$, and accentuate details which have changed between images, as $DN \rightarrow 255$.

In order to successfully identify physical changes of the lunar surface, distinguishing them from changes in illumination conditions, images selected for use in temporal pairs are subject to constraints. The change in incidence angle, $\Delta \theta_i$, should be $< 15^\circ$. This is done to minimize the difference in illumination of the images; when $\theta_{iA} = \theta_{iB}$ shadows within the image will be the similar and cancel out during division. As $\Delta \theta_i$ increases, shadows in the images will start to differ, and therefore the number of false detections will increase. Similarly, the sub-solar longitude with respect to the target longitude - the relative sub-solar longitude, λ_s , of the two images must be either both positive or both negative, such that $\lambda_{sa}\lambda_{sb} > 0$. Alternatively $\Delta \lambda < 15^\circ$ is accepted in lieu; either one of these thresholds can be met to ensure the direction and size of any shadows present are similar between images.

These tolerances are important, as forming temporal pairs outside them causes the images to be too observationally different for the 'cancellation' effect of the image division to occur. This visual dissimilarity can be seen in Fig. 2. Although Speyerer et al. (2016) in their survey implemented the stricter values of $\theta_i < 50^\circ$, and $\Delta \theta_i < 3^\circ$ in their search for surface changes, their work took a broader approach to change detection and was more focused on finding any changes which had occurred within the any temporal pairs at any location. Conversely, our work focuses on finding a specific crater within a specific locale, and we thus define looser tolerances in order to increase the number of potential temporal pairs, giving a higher probability of detection.

Once the temporal pairs are selected in compliance with the constraints described have been identified, the experimental data records (EDRs) for each image are downloaded from ASU's LROC Image Search.

The image pairs are then processed through several USGS ISIS3 programs. For each pair, both images are first initialized using SPICE data with SPICEINIT and SPICEFIT, and then calibrated using LRONACCAL and LRONACECHO. This ensures that both the images have accurate location and instrument pointing data, and processes the images to remove the average bias, dark current, and remove the channel echo effect discovered in LRO NAC images in 2011 (Humm et al. 2016).

The images are then map projected into the same user-specified projection using CAM2MAP, and TONEMATCH is run to normalize the images. A control network is then generated for the image pair, first using AUTOREGTEMPLATE to define the matching algorithm and chip sizes, and then registering the images using COREG. This control network is a list of points on the surface which have been correctly matched between the two images, and serves as the basis for warping the image to remove any inconsistencies due to the camera instrument being in differing locations between images.

Using WARP, the 'after' image is warped on to the 'before' image, ideally creating an 'after' image with the same observational geometry as the 'before' image with sub-pixel accuracy. As this accuracy is not ensured at this stage, the registration and warp process is then repeated with smaller chip size and more strict matching algorithm tolerance, in order to bring each pixel in the 'after' image into alignment with the 'before' image pixel which corresponds to the same part of the lunar surface. Any pixels which do not have a corresponding pixel at this stage are removed, in order to keep file sizes and processing time to a minimum.

Once sub-pixel accuracy has been ensured, division can occur using RATIO and the 'before' image as the denominator, producing an image which highlights any changes that have occurred between

³ode.rsl.wustl.edu/moon/indexProductSearch.aspx

⁴https://wms.lroc.asu.edu/lroc/search

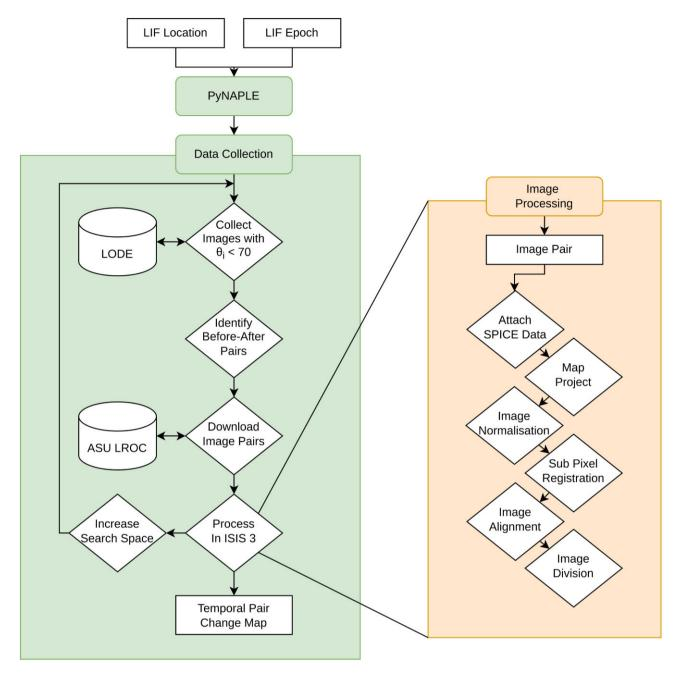


Figure 1. The PYNAPLE algorithm works in two distinct sections, data collection and image processing, and utilizes the publicly-available online LROC image repositories; the *Lunar Orbital Data Explorer*, and ASUs *LROC Image Search*, and the image processing capabilities of USGSs ISIS3. Rectangular boxes are data, diamond boxes are processes, and cylindrical boxes are online resources.

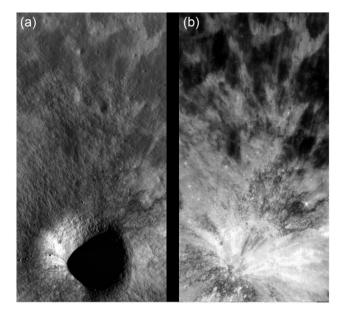
the images. This process is then repeated for each temporal pair in the list. Upon completing the final pair, the search space in which image pairs are evaluated is increased by 0.25° in both the latitude and longitude direction. If the search space is not yet at the user-defined maximum, the process will repeat using the larger search space.

3.1 Dependencies and requirements

PYNAPLE has several dependencies on third-party software. Due to the image processing taking place in ISIS3, the base ISIS3 software is required with LRO module and SPICE kernels, which in total occupies approximately 260 Gb. Several PYTHON packages are also required, most of which are ubiquitous, however a list of any missing packages is generated upon first running PYNAPLE.

The size of the NAC images also factors into the storage requirements, each image once having SPICE data attached occupies between 1-2 Gb of space. Due to the large size of the images, and the operations being performed on them, PYNAPLE also requires a fair amount of computing resources. As each image is processed on a single core, the processor speed of the machine greatly affects the speed at which temporal pairs can be processed.

Due to the resource intensive and pipeline critical step of registering the image pairs with sub-pixel accuracy 8 Gb of RAM is a necessity to handle image registration. While this could be reduced by using a control network containing less control points, this would



20170927 20:56:10:203

Figure 3. Top: The full frame of the 2017-09-27 impact flash at its peak.

Figure 2. Two LROC images, (A) M146255155RE, and (B) M187520776LE, taken at incidence angles $\theta_i = 68.0^\circ$, and $\theta_i = 8.3^\circ$, respectively. While both images are of the same location, the differing illumination causes the images to be visually dissimilar, preventing the formation of a temporal pair. Images cropped from NAC images, NASA/GSFC/ASU.

lower the quality of the image alignment, and is not a favourable trade off.

4 TESTING

Before applying PYNAPLE to locate newly formed craters, we first tested the algorithm using an impact crater discovered by the LRO team, following the LIF report by the MEO on 2013-03-17 (Suggs et al. 2014).

The first test performed was to input the coordinates and epoch of the 2013-03-17 impact flash, to confirm that the crater could be located under best-case-scenario parameters. In this test, the crater was located in the first temporal pair processed, showing that the algorithm was effective. The second test was again performed using the 2013-03-17 impact, however the coordinates were changed so that the crater was 1° outside the initial search area in both latitude and longitude. This tested the PYNAPLE algorithms effectiveness when the crater is further away from the supplied coordinates, as is typically expected when using coordinates estimates from an impact flash. The third test performed was to provide the exact coordinates of the impact crater to PYNAPLE, however changing the epoch to be later than the crater formation time frame. As there were now images from before the event which contained the crater, the newly formed crater would only appear in some of the temporal pairs, and therefore not be possible to be the linked crater.

Once PYNAPLE sufficiently passed these tests, the algorithm used publicly available LIF data for which the produced craters have not yet been identified.

5 RESULTS

5.1 2017-09-27 impact flash

At 18:56:12 UT on 2017-09-27, a meteoroid impacted the lunar surface releasing a flash of light observed by La Sezione di Ricerca Bottom: The cropped sequence of the impact flash from Camera 1.

Luna dell'Unione Astrofili Italiani (SdR UAI), from Melazzo, AL, Italy. The flash was observed by two separate telescope-camera systems, and is shown in Fig. 3. The first system consisted of a 20 cm Newtonian telescope (f/5 reduced to f/2.9) equipped with an ASI120MM CMOS camera with resolution 640×480 pixels. while the second system consisted of a 10 cm Newtonian telescope (f/4) with an ASI120MM running at resolution 512×384 pixels. Both cameras operated with fast acquisition at 25 and 30 fps respectively, and 2×2 binning. No photometric filters were attached to the telescope-camera system, and therefore provided a sensitivity window dictated by the spectral response of the cameras, from approximately 400 nm to 700 nm.

The flash was resolvable above the background noise in 30 frames in the first system, and 24 frames in the second system, giving a minimum duration of approximately 1 s. After applying a Gaussian fit correction to the saturated flash, photometry can be applied to the reconstructed point spread function to obtain the apparent magnitude of the flash.

While there were no observations of an ideal reference star, Gaia DR2 4094972869712553088, was observable within the flash frames. As this is a variable star with only a small number of scientific observations the exact magnitude of the star at the time of observation is unknown, and therefore the mean value of magnitude 7, as observed by Gaia Data Release 2 (Gaia Collaboration 2018), was used for photometry.

The evolution of the first 17 frames of the flash from each camera are shown in Fig. 4. Only 17 frames are shown as after this point the signal from the flash is dominated by the noise level, and the calculated values for magnitude are unreliable. Photometry on the Gaussian corrected flash gives the apparent magnitude of the peak as approximately + 4.0. Multiple aperture photometry was performed on the Gaussian corrected flash in ASTROIMAGEJ, using the star Gaia DR2 4094972869712553088 as the flux reference.

The coordinates of the lunar impact flash were obtained by performing geolocation through visual comparisons between the impact frames and LRO WAC images, using USGS lunar maps for reference.

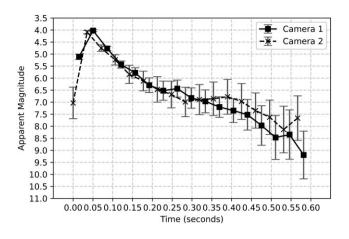


Figure 4. The calculated apparent magnitudes from the first 17 frames of the 2017-09-27 impact flash.

5.2 Crater detection

In total, PYNAPLE searched an area of $2^{\circ} \times 2^{\circ}$ centred on the estimated selenographic coordinates of latitude, ϕ =8.0, longitude, λ = -76.5. 169 images were evaluated for suitability, 100 'before' and 69 'after' images, from which 82 temporal pairs were formed covering 48 per cent of the search space.

After examining the resultant ratio images, a candidate crater was discovered at latitude, ϕ =8.0288, longitude, λ = -76.546 in three images, M1315871095R, M1344064055L, and M1359341218L; Fig. 5 shows the crater imaged in the temporal pair of M1180620010R and M1315871095R.

While there is an interval of 1156 days between the latest 'before' image and the earliest 'after' image, due to the fact the crater is observed in all images taken later than 2017-09-27, and is not present in any images from before 2017-09-27, it is a reasonable assumption that the crater was resultant from the observed 2017-09-27 LIF.

Further evidence supporting this hypothesis is that an impact flash of this duration occurs much less frequently than typical 1–2 frame (a few 10s of ms) LIFs more commonly observed (Suggs et al. 2014; Avdellidou et al. 2021). As the impact crater has a much greater extent than typically observed newly formed impact craters, the coincidence of these being independent events has a low probability.

6 DISCUSSION

Due to the nature of the LRO's orbit, the time between subsequent images of a point on the lunar surface can be multiple years. This means that while the LROC collects a high volume of image data, the available images for a given point can be scarce. This scarcity can be exacerbated further when forming 'before' and 'after' image lists when the event is only a few years old. Consequently, in the case of our identified crater, the number of 'after' images of the formed crater is limited, and in each of the available 'after' images the crater rim is unresolvable above the high albedo of the freshly excavated regolith. This limits the analyses that can be performed for the refinement of crater scaling laws using this impact event, until more images are obtained of the impact site where the crater morphology and rim diameter can be observed.

As an upper limit for crater size can be obtained, however, and morphology can be inferred from the ejecta pattern. The main contiguous ejecta blanket is elliptical with a major axis diameter of 90 m, and a minor axis diameter of 65 m. From these measurements, and the relationship for continuous ejecta size from crater diameter by Moore, Hodges & Scott (1974), shown in equation (1), we can estimate the rim-to-rim diameter of the crater to be between 27.3–37.7 m.

$$R_{ce} = 2.348 R^{1.006}, \tag{1}$$

where R_{ce} is the radius of the continuous ejecta blanket, and R is the radius of the crater.

The asymmetrical nature of the ejecta blanket indicates that the impact was oblique; the butterfly ejecta pattern with an up-range exclusion zone indicates that the angle of impact $\theta_i < 30^o$, and the lack of a down-range exclusion zone indicates $\theta_i > 10^o$ (Melosh 1989).

In order to achieve the desired link between impactor and crater, the physical properties of the former upon the impact should be estimated. In recent years there have been methods developed to estimate the impact speed, V, as well as the mass of the impactor, m (Suggs et al. 2014; Madiedo et al. 2015a; Avdellidou et al. 2021). The luminous energy, E_{lum} , radiated by the flash and recorded at each frame during the observations is calculated as:

$$E_{lum} = 3.75 \times 10^{-8} \times 10^{-\frac{mag}{2.5}} \pi f \Delta \lambda D^2 t, \qquad (2)$$




Figure 5. (A) The 'before' image, M1180620010R, taken on 2015-03-10. (B) The 'after' image, M1315871095R, taken on 2019-06-22, (C) The ratio of the two images. All three images are at the same scale of 1.12 m pix^{-1} , the scale bar is 500 m, and each segment 100 m. Cropped from PYNAPLE processed NAC images from NASA/GSFC/ASU.

Table 1. The active streams at the time of the 2017-09-27 impact. V_G is the group velocity of the stream. Values for solar longitude, λ_{\odot} , and V_G are taken from Jenniskens et al. (2016).

Stream	Code	λ_{\odot}	ZHR	$V_G (\mathrm{km}\mathrm{s}^{-1})$
Daytime Sextantids	DSX	188°	20	32.9
Southern Taurids	STA	216°	5	26.6
Southern Delta Piscids	SPI	176°	3	28.6

where *mag* is the apparent magnitude at each frame, *f* is a unitless parameter denoting the isotropy of the flash, taken here as f=2, denoting the light originated from the lunar surface, $\Delta\lambda$ is the wavelength range, $\Delta\lambda = 300$ nm, and *D* is the Earth–Moon distance. Integrating the E_{lum} for all the time that the flash was observed we estimated that the total E_{lum} released was 1.3×10^7 J. As mentioned before, the released E_{lum} is a small fraction η (luminous efficiency) of the total *KE* of the impactor and is given by:

$$KE = \frac{E_{lum}}{\eta}.$$
(3)

Using two frequently-used estimations for the luminous efficiency $\eta_1 = 5 \times 10^{-4}$ and $\eta_2 = 1.5 \times 10^{-3}$ (Bouley et al. 2012), we calculated the *KE* of the impacting meteoroid to be $KE_1 = 2.6 \times 10^{10}$ J, and $KE_2 = 8.7 \times 10^9$ J respectively.

Knowing the *KE*, the next step is to estimate the impact speed *V*. By computing the angle between known active meteoroid streams at the time of impact and the location of the impact, an estimate can be made as to the parent stream responsible for the impactor. While it cannot solve for certain the parent stream of the meteoroid, some exclusions can be made to eliminate candidate streams. Meteoroid streams not active at the time of impact can be immediately eliminated as candidates. Meteoroid streams which have a radiant more than 90° offset from the normal of the impact can be eliminated, as the gravitational effect of the Moon on the trajectory is negligible, and therefore only streams with a radiant visible to the impact site are valid. If after exclusions there are no remaining candidate parent streams, the impactor belongs to the sporadic meteoroid background.

The active streams during the 2017-09-27 impact are shown in Table 1. Due to the radiant being $>90^{\circ}$ from the impact site, the Daytime Sextantids can be immediately excluded. Both the Southern Taurids, and Southern Delta Piscids have the radiant visible to the impact site, and can both be considered candidate streams. Usually, in order to distinguish between two candidate streams, the stream with the smaller angular separation between the lunar solar longitude, and the solar longitude of the meteoroid streams peak. This parameter can be somewhat ignored if one of the streams has a much higher Zenithal Hourly Rate (ZHR) and the separation between stream peaks is not large.

There is some debate over whether the Southern Taurids and Southern Delta Piscids are distinct streams, with indication they could infact originate from the same source (Triglav Cekada & Arlt 2005). Consequently impactors from these two streams would comprise of similar materials with similar densities. Due to the streams having $\Delta V_G = 2.0 \text{ km s}^{-1}$, and the radiant of the two streams having an angular separation of only 11°, distinguishing between these streams would have a negligible effect on any subsequent calculations. Thus we used the average speed of the streams $V_G = 27.6 \text{ km s}^{-1}$ for the mass estimation.

However, because the parent stream was not determined for certain and we cannot exclude the possibility the impactor to originate from the background population of the meteoroids, we estimate its

Origin	θ_i	D_{n1}	D_{n2}
ongin	01	$D_{\eta 1}$	$D_{\eta 2}$
SPI/STA	10°	55.3 m	41.6 m
	30°	52.3 m	39.4 m
Sporadic	10°	32.0 m	24.1 m
	30°	50.7 m	38.1 m

mass also in this case. Several average values for the speed of the background population have been adopted so far from the different LIF studies, ranging from 16 to 24 km s⁻¹ (Steel 1996 ;McNamara et al. 2004; Ivanov 2006; Le Feuvre & Wieczorek 2011). Here we adopt an intermediate one of V = 20.0 km s⁻¹.

Using equation (3), we estimated the mass of the impactor to be between 22.8 and 130 kg, following both scenarios where the impactor originates from a stream or from the background population, repeated for the two different η values.

The next step was to use the impactors parameters and utilizing an impact scaling law to predict the diameter of the crater. The crater scaling law by Melosh, described in equations (4) and (5), was selected as it is the most recent and is frequently-used in recent lunar impact analysis (Schmidt & Housen 1987; Melosh 1989).

$$D_c = \gamma^{-0.26} m^{0.26} V^{0.44},\tag{4}$$

$$\gamma = 0.31 g^{0.84} \rho_p^{-0.26} \rho_t^{1.26} \left(\frac{\sin 45}{\sin \theta}\right)^{1.67},\tag{5}$$

where D_c is the crater diameter, *m* is the impactor mass, *V* is the impactor velocity, *g* is the gravitational acceleration, ρ_p is the impactor density, ρ_t is the target density, θ is the impact angle with respect to the vertical. The units are in the MKS system.

Following the same logic, D_c calculations were performed for both cases of impactors origin; the sporadic background population, and for the STA/SPI meteoroid streams. As previously discussed, the STA and SPI meteoroid streams are similar in velocity, direction and projectile density. For this reason, a nominal value of $V = 27.6 \text{ km s}^{-1}$ was used. The projectile density was taken as $\rho_p = 2500 \text{ kg m}^{-3}$, the bulk density of the STA meteoroids (Matlovic et al. 2017). For calculations assuming a sporadic background meteoroid, $V = 20.0 \text{ km s}^{-1}$ and $\rho_p = 1800 \text{ kg m}^{-3}$ were used. For both calculations target the bulk density of lunar soil was used, $\rho_t = 1500 \text{ kg m}^{-3}$, and the value of lunar gravity $g = 1.625 \text{ m s}^{-2}$ was used. A minimum and maximum impacting angle were taken as $\theta_i = 10^\circ$ and $\theta_i = 30^\circ$ respectively, as denoted by the range of angles possible for the morphology of the observed crater.

Assuming an STA/SPI and sporadic origin of the meteoroid, calculations estimated a D_c between 39.4–55.3 m and 24.1–50.7 m respectively, Table 2 contains a more in depth breakdown of this range. Both of these ranges are in agreement with the crater diameter estimated from the continuous ejecta blanket (27.3–37.7 m), showing that the small difference in the impact speed did not affect the result. However, further assessment to distinguish the most likely candidate would require unsaturated images of the crater.

As PYNAPLE has now located its first linked crater from an observed impact flash, a larger scale implementation of the PYNAPLE algorithm can commence. By utilizing the publicly-available lunar impact flash data collected since 2009 (LROs mission start), a wide scale mission to locate and identify the linked craters can be performed. This is done with the intention of forming a data set of

craters for which the impact energy and resultant size are precisely known, therefore enabling a statistical analysis of the craters formed. Furthermore, discovering and measuring craters for which we also have the physical properties of their impactor will allow the more precise estimation of the luminous efficiency, which currently may vary by an order of magnitude. A fresh crater could also act as a good surface exploration site to study how space weathering affects fresh craters in the short term.

7 CONCLUSIONS

We presented a fully automated pipeline for the collation, formation, and processing of LRO NAC temporal pairs. PYNAPLE is the first algorithm designed to detect fresh craters using the coordinates and epoch of LIF. PYNAPLE is fully configurable, offering the ability to fine tune the matching algorithms, map projections, and tolerances of the data selection and pattern matching stages to optimize PYNAPLE for individual needs. We discussed the trio of tests performed on PYNAPLE, and the successful location of a newly formed crater with high probability of being formed from the flash.

Preliminary analyses were performed on the 2017-09-27 linked impact crater, allowing us to conclude that the impact occurred at an angle of between $10-30^{\circ}$, forming a crater predicted by scaling laws to be between 24.1-55.3 m in size, and the ejecta blanket to crater rim relationship predicting a diameter between 27.3-37.7 m. This finding demonstrated that PYNAPLE is a functioning tool for the detection of new craters from new lunar impact flash data.

ACKNOWLEDGEMENTS

This work was supported by the Programme National de Planetologie (PNP) of CNRS/INSU, co-funded by CNES and by the program 'Flash!' supported by Credits Scientifiques Incitatifs (CSI) of the Universite Nice Sophia Antipolis. CA was supported by the French National Research Agency under the project 'Investissements d' Avenir' UCA^{*JED1*} with the reference number ANR-15-IDEX-01. DJS, CA, and MD acknowledge support from the *ANR* '*ORIGINS*' (ANR-18-CE31-0014).

This work presents results from the European Space Agency (ESA) space mission Gaia. Gaia data are being processed by the Gaia Data Processing and Analysis Consortium (DPAC). Funding for the DPAC is provided by national institutions, in particular the institutions participating in the Gaia MultiLateral Agreement (MLA). The Gaia mission website is https://www.cosmos.esa.int/gaia. The Gaia archive website is https://archives.esac.esa.int/gaia.

ISIS3 software courtesy of the United States Geological Survey.

DATA AVAILABILITY

With PYNAPLE's completion it is now publicly available at github.c om/dsheward-astro/PyNAPLE for both professionals and amateurs to use. The data underlying this article will be shared on reasonable request to the corresponding author. The datasets were derived from sources in the public domain: LROC Image Search - https://wms.lr oc.asu.edu/Iroc/search, LODE - https://ode.rsl.wustl.edu/moon/pro ductsearch.

REFERENCES

Ait Moulay Larbi M., Daassou A., Baratoux D., Bouley S., Benkhaldoun Z., Lazrek M., Garcia R., Colas F., 2015, Earth Moon Planets, 115, 1 Arakawa M. et al., 2020, Science, 368, 67

- Avdellidou C., Vaubaillon J., 2019, MNRAS, 484, 5212
- Avdellidou C., Price M. C., Delbo M., Ioannidis P., Cole M. J., 2016, MNRAS, 456, 2957
- Avdellidou C., Price M. C., Delbo M., Cole M. J., 2017, MNRAS, 464, 734
- Avdellidou C., Delbo' M., Fienga A., 2018, MNRAS, 475, 3419
- Avdellidou C. et al., 2020, Icarus, 341, 113648
- Avdellidou C. et al., 2021, Planet. Space Sci., 200, 105201
- Bagnall P. M., 1988, J. Br. Astron. Assoc., 98, 184
- Bonanos A. Z. et al., 2018, A&A, 612, A76
- Bouley S. et al., 2012, Icarus, 218, 115
- Burchell M. J., Cole M. J., McDonnell J. A. M., Zarnecki J. C., 1999, Meas. Sci. Technol., 10, 41
- Cintala M. J., 1992, J. Geophys. Res., 97, 947
- Colaprete A. et al., 2010, Science, 330, 463
- Daly R. T., Schultz P. H., 2015, in 46th Lunar and Planetary Science Conference. The Woodlands, Texas, Abstract #1972
- Daly R. T., Schultz P. H., 2016, Icarus, 264, 9
- DellaGiustina D. N. et al., 2021, Nature Astron., 5, 31
- Drolshagen G., Koschny D., Drolshagen S., Kretschmer J., Poppe B., 2017, Planet. Space Sci., 143, 21
- Gaia Collaboration, 2018, A&A, 616, A1
- Goswami J. N., Annadurai M., 2009, in 40th Annual Lunar and Planetary Science Conference. The Woodlands, Texas, Abstract #2571
- Hartmann W. K., 2005, Icarus, 174, 294
- Hayne P. O., Greenhagen B. T., Foote M. C., Siegler M. A., Vasavada A. R., Paige D. A., 2010, Science, 330, 477
- Heldmann J. et al., 2008, Bulletin of the American Astronomical Society, 40, 406
- Horedt G. P., Neukum G., 1984, Earth Moon Planets, 31, 265
- Housen K. R., Holsapple K. A., 2003, Icarus, 163, 102
- Housen K. R., Holsapple K. A., 2011, Icarus, 211, 856
- Housen K. R., Holsapple K. A., 2012, Icarus, 219, 297
- Housen K. R., Holsapple K. A., Voss M. E., 1999, Nature, 402, 155
- Housen K. R., Sweet W. J., Holsapple K. A., 2018, Icarus, 300, 72
- Humm D. C. et al., 2016, Space Sci. Rev., 200, 431
- Ivanov B. A., 2006, Icarus, 183, 504
- Jenniskens P. et al., 2016, Icarus, 266, 355
- Johnson L., Buratti B. J., 2001, Bulletin of the American Astronomical Society, 33, 1037
- Le Feuvre M., Wieczorek M. A., 2011, Icarus, 214, 1
- Madiedo J. M., Ortiz J. L., Morales N., Cabrera-Caño J., 2014, MNRAS, 439, 2364
- Madiedo J. M., Ortiz J. L., Morales N., Cabrera-Caño J., 2015a, Planet. Space Sci., 111, 105
- Madiedo J. M., Ortiz J. L., Organero F., Ana-Hernández L., Fonseca F., Morales N., Cabrera-Caño J., 2015b, A&A, 577, A118
- Madiedo J. M., Ortiz J. L., Morales N., 2018, MNRAS, 480, 5010
- Matlovic P., Tóth J., Rudawska R., Kornoš 0161; L., 2017, Planet. Space Sci., 143, 104
- McNamara H., Jones J., Kauffman B., Suggs R., Cooke W., Smith S., 2004, Earth Moon Planets, 95, 123
- Melosh H. J., 1989, Impact cratering : a geologic process. Oxford University Press, New York
- Moore H. J., Hodges C. A., Scott D. H., 1974, Lunar Planet. Sci. Conf. Proc., 1, 71
- Moser D., Suggs R., Suggs R. J., 2014 Asteroids, Comets, Meteors 2014 Conference. Abstract # 365
- Nemtchinov I. V., Shuvalov V. V., Artemieva N. A., Ivanov B. A., Kosarev I. B., Trubetskaya I. A., 1998, in 29th Annual Lunar and Planetary Science Conference. Houston, Texas
- Neukum G., Ivanov B. A., Hartmann W. K., 2001, Space Sci. Rev., 96, 55
- Ortiz J. L., Aceituno F. J., Aceituno J., 1999, A&A, 343, L57
- Ortiz J. L., Sada P. V., Bellot Rubio L. R., Aceituno F. J., Aceituno J., Gutiérrez P. J., Thiele U., 2000, Nature, 405, 921
- Ortiz J. L., Quesada J. A., Aceituno J., Aceituno F. J., Bellot Rubio L. R., 2002, ApJ, 576, 567
- Ortiz J. L. et al., 2006, Icarus, 184, 319

- Ortiz J. L., Madiedo J. M., Morales N., Santos-Sanz P., Aceituno F. J., 2015, MNRAS, 454, 344
- Popova O. P. et al., 2013, Science, 342, 1069
- Robinson M., 2014, Another New Crater!, Webpage:http://lroc.sese.asu.edu/ posts/810
- Robinson M. S. et al., 2010, Space Sci. Rev., 150, 81
- Robinson M. S. et al., 2015, Icarus, 252, 229
- Schmidt R. M., Housen K. R., 1987, Int. J. Impact Eng., 5, 543
- Schultz P. H., Hermalyn B., Colaprete A., Ennico K., Shirley M., Marshall W. S., 2010, Science, 330, 468
- Sides S. C. et al., 2017, in 48th Annual Lunar and Planetary Science Conference. The Woodlands, Texas, Abstract #2739
- Speyerer E. J., Povilaitis R. Z., Robinson M. S., Thomas P. C., Wagner R. V., 2016, Nature, 538, 215
- Steel D., 1996, Space Sci. Rev., 78, 507

- Suggs R. M., Cooke W. J., Suggs R. J., Swift W. R., Hollon N., 2008, Earth Moon Planets, 102, 293
- Suggs R. M., Moser D. E., Cooke W. J., Suggs R. J., 2014, Icarus, 238, 23
- Tatsumi E. et al., 2021, Nature Astron., 5, 39
- Triglav Cekada M., Arlt R., 2005, WGN, J. Int. Meteor Organ., 33, 41
- Wang J. et al., 2009, in 40th Annual Lunar and Planetary Science Conference. The Woodlands, Texas, Abstract #1193
- Xilouris E. M. et al., 2018, A&A, 619, A141
- Zuluaga J. I., Tangmatitham M., Cuartas-Restrepo P., Ospina J., Pichardo F., López S. A., Peña K., Gaviria-Posada J. M., 2020, MNRAS, 492, 1432

This paper has been typeset from a $T_{\ensuremath{E}} X/I \!\! \ensuremath{\Delta} T_{\ensuremath{E}} X$ file prepared by the author.