

# Développement d'une nouvelle méthodologie de prélèvements des invertébrés benthiques sur une rivière en tresses restaurée

Lise Devreux, Margot Chapuis, Barbara Belletti

### ▶ To cite this version:

Lise Devreux, Margot Chapuis, Barbara Belletti. Développement d'une nouvelle méthodologie de prélèvements des invertébrés benthiques sur une rivière en tresses restaurée. I.S. Rivers, Jul 2022, Lyon, France. hal-03794756

## HAL Id: hal-03794756 https://hal.science/hal-03794756v1

Submitted on 3 Oct 2022

**HAL** is a multi-disciplinary open access archive for the deposit and dissemination of scientific research documents, whether they are published or not. The documents may come from teaching and research institutions in France or abroad, or from public or private research centers.

L'archive ouverte pluridisciplinaire **HAL**, est destinée au dépôt et à la diffusion de documents scientifiques de niveau recherche, publiés ou non, émanant des établissements d'enseignement et de recherche français ou étrangers, des laboratoires publics ou privés.

















# Development of a new sampling methodology of benthic invertebrates on a restored braided river

Développement d'une nouvelle méthodologie de prélèvements des invertébrés benthiques sur une rivière en tresses restaurée

Devreux L.<sup>1</sup>, Chapuis M.<sup>1</sup> et Belletti B.<sup>2</sup>

<sup>1</sup> Université Côte d'Azur, Laboratoire ESPACE/CNRS UMR 7300 ESPACE | <sup>2</sup> Université de Lyon, UMR 5600 CNRS EVS

Idevreux@unice.fr

Braided rivers are dynamic hydrosystems characterised by a multiple channels morphology and a marked hydrology with high amplitude variations and high diversity of macro-, meso- and microhabitats: channel types, geomorphic units and flowing conditions.

After the WFD publication and the objective to achieve good ecological status, restoration operations increased. In this context, several indices are used to assess the good ecological status. However, in the case of the benthic invertebrate index, the methodology is based on a general sampling method adapted to all river types, which is not adapted to the specificities of the braided morphology.

We developed a new sampling methodology of benthic invertebrates that better accounts for habitat diversity. We hypothesise that the consideration of the habitats diversity, through several spatial scales, allows a better representation of the benthic invertebrates community.

- 1) Count of water channel by cross sections > braiding intensity
- 2) Identification of channel types according to size and connectivity<sup>2</sup> > macrohabitat
- 3) Identification of the geomorphic units<sup>3</sup> > mesohabitat
- 4) Distribution of 10 sampling sites according to the aquatic habitat diversity
- 5) Sampling collected by group of 2 within a same sampling site with varying conditions (velocity, depth and substrate) > microhabitat
- 6) Sampling of environmental variables:

Substrate identification + physico-chemical measures + localisation, size and shape of geomorphic unit (mobile mapping, GIS)

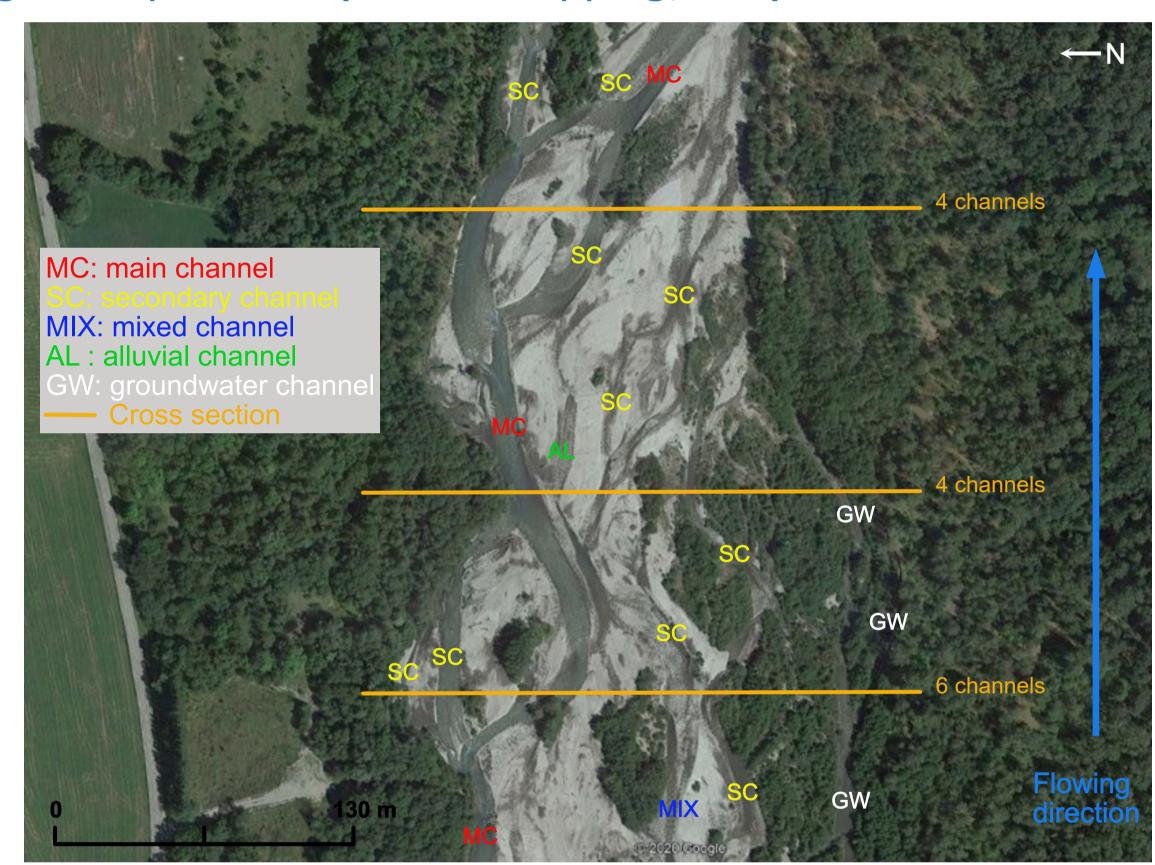
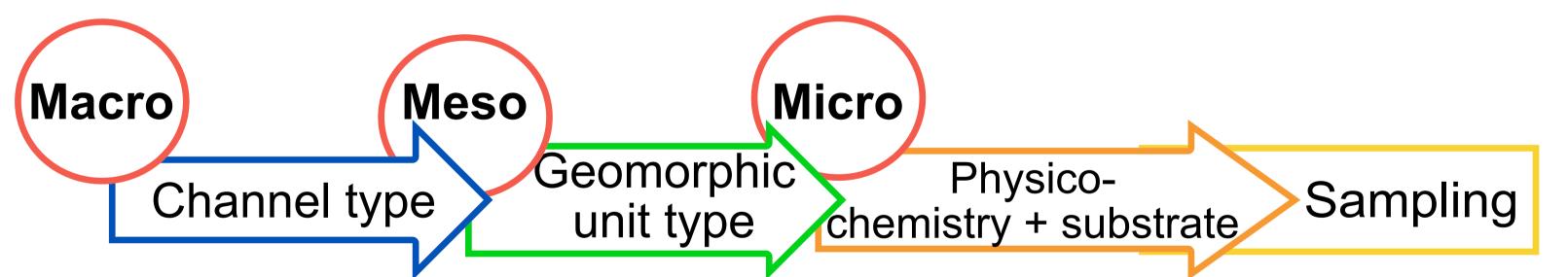


Fig 1: Count of the flowing channels by cross sections and identification of the channel types.



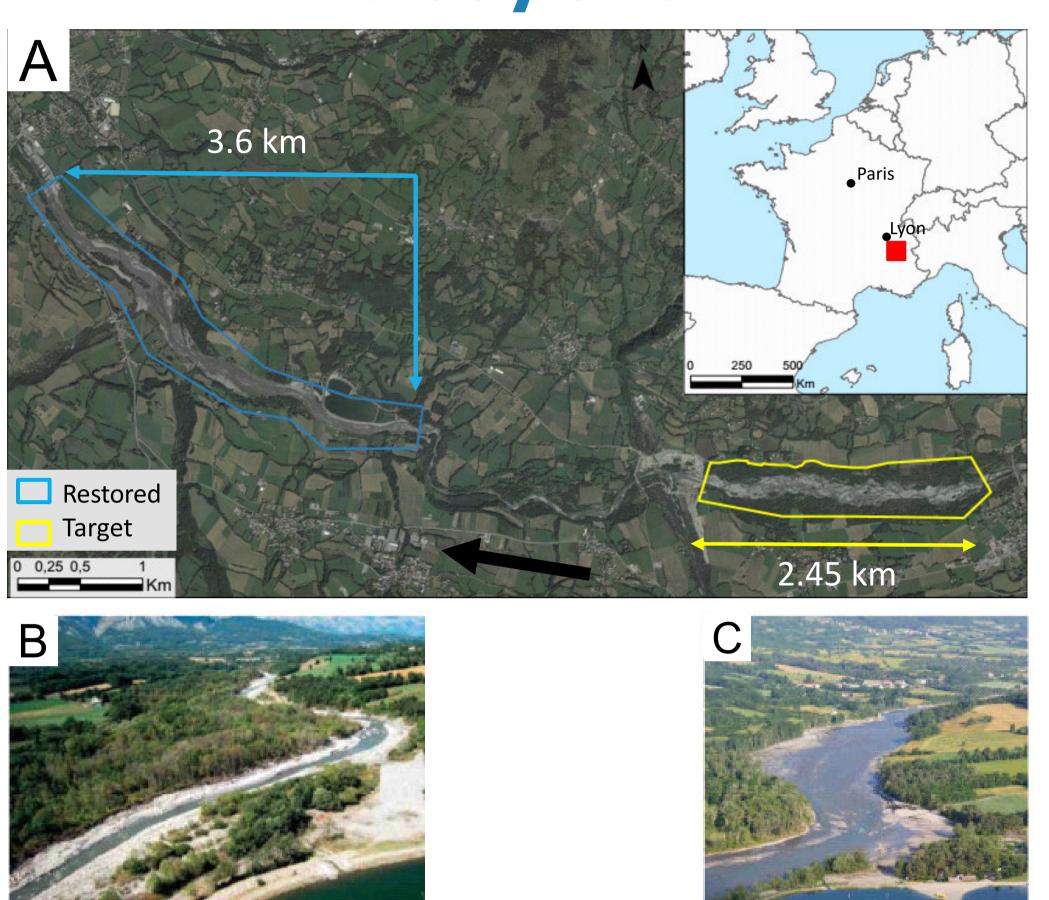


Fig 2: A) Localisation of the restored and target reach on the Drac, B) Photo of the restored reach before restoration, C) Photo of the restored reach after restoration.

Two study reaches have been selected on the Drac:

Restored reach before restoration<sup>4</sup>:

Before restoration (2013)

- Narrow and incised active channel (~ 4 m)
- Single-thread channel
- Groundwater table disconnection
- Habitats alteration
- Landslide and dykes failure risks
- Restoration operation (2013-2014):
  - Active channel widening (+ ~ 65 m)
  - Gravel augmentation (360,000m<sup>4</sup>)
- Target reach: well developed braided morphology, rich mosaic of habitats, few human impacts.

# Preliminary results and discussion

- been samples have collected in July 2019 (1st application)
- Better representation of the aquatic habitats mosaic
- 30% of the sampled habitats are traditionally neglected
- Less channel types are present restored reach compared to the target one
- 3 main geomorphic unit types were sampled on both reaches

applied on other braided rivers.

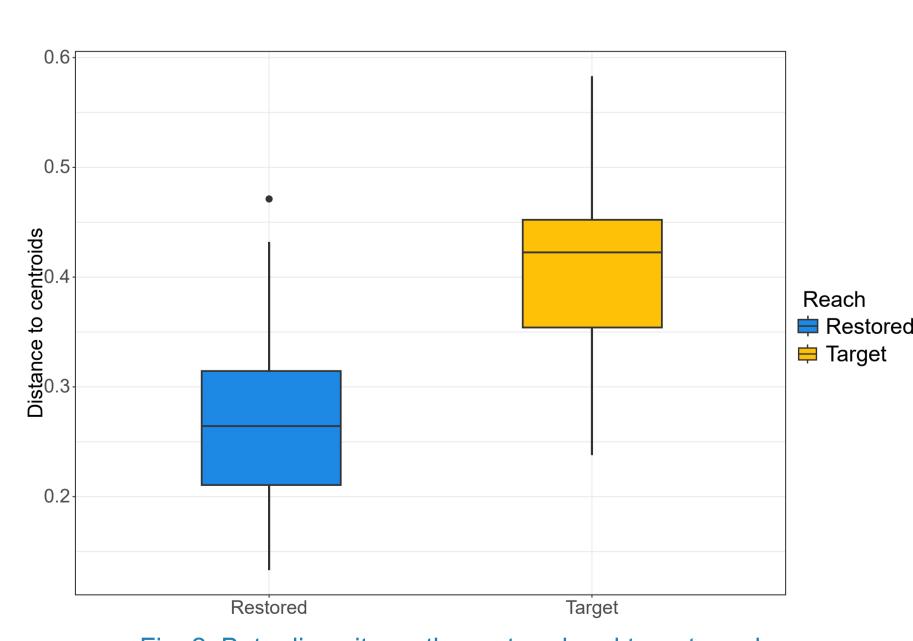
Table 1: Sampled channels and geomorphic units			
Reach	Channel type	Geomorphic unit	Number
	MC	Riffle	4
		Glide	2
Restored	b	Pool	2
	SC	Riffle	4
		Pool	8
Target	MC	Riffle	2
		Glide	2
		Pool	2
	SC	Riffle	4
		Glide	2
		Pool	2
	AL	Riffle	2
	MIX	Pool	2
	Р	Pool	2

This new sampling methodology allows to collect informations that are usually neglected and

to **exhaustively** represent the aquatic habitats mosaic and the benthic community. The **first** 

applications of this method have been conclusive. To complete, the method should be

- Differences benthic community composition and diversity between the restored and target reaches
- Higher beta diversity on the target reach
- Different composition between totally or partially disconnected channels connected channels (MC and SC)



After restoration (2014)

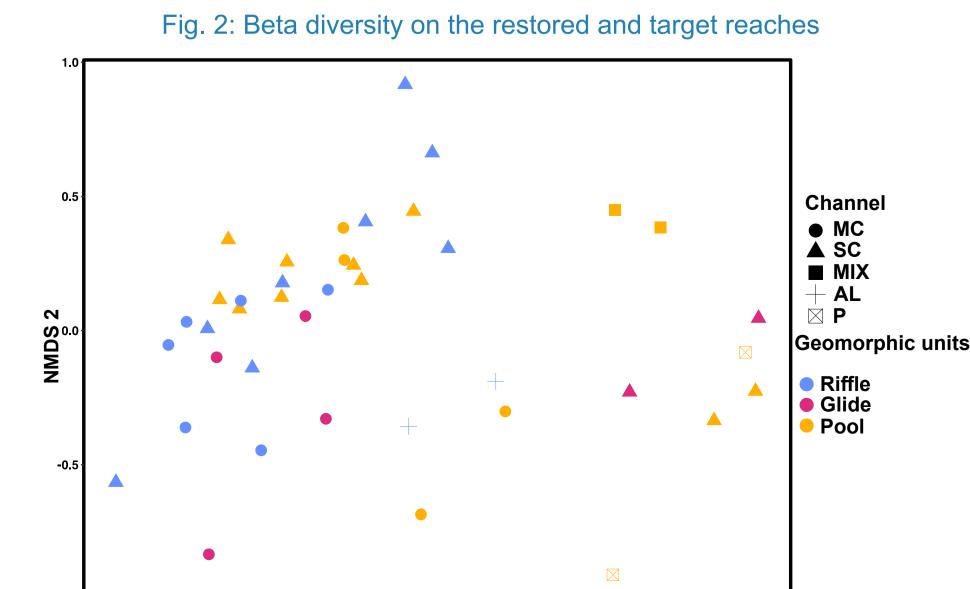


Fig 3: nMDS on the composition of the communities of the restored and

target reaches

# **References:**