

Split westerlies over Europe in the early Little Ice Age

Hsun-Ming Hu, Chuan-Chou Shen, John Chiang, Valerie Trouet, Véronique Michel, Hsien-Chen Tsai, Patricia Valensi, Christoph Spötl, Elisabetta Starnini, Marta Zunino, et al.

► To cite this version:

Hsun-Ming Hu, Chuan-Chou Shen, John Chiang, Valerie Trouet, Véronique Michel, et al.. Split westerlies over Europe in the early Little Ice Age. Nature Communications, 2022, 13 (1), pp.4898. 10.1038/s41467-022-32654-w. hal-03761447

HAL Id: hal-03761447 https://hal.science/hal-03761447

Submitted on 26 Aug 2022

HAL is a multi-disciplinary open access archive for the deposit and dissemination of scientific research documents, whether they are published or not. The documents may come from teaching and research institutions in France or abroad, or from public or private research centers. L'archive ouverte pluridisciplinaire **HAL**, est destinée au dépôt et à la diffusion de documents scientifiques de niveau recherche, publiés ou non, émanant des établissements d'enseignement et de recherche français ou étrangers, des laboratoires publics ou privés.



Distributed under a Creative Commons Attribution 4.0 International License

Article

Split westerlies over Europe in the early Little Ice Age

Received: 10 February 2022	 Hsun-Ming Hu ^{1,2}, Chuan-Chou Shen ^{1,2} ⊠, John C. H. Chiang ^{3,4}, Valerie Trouet ⁵, Véronique Michel^{6,7}, Hsien-Chen Tsai^{1,2}, Patricia Valensi^{8,9}, Christoph Spötl ¹⁰, Elisabetta Starnini ^{11,12}, Marta Zunino¹³, Wei-Yi Chien^{1,2}, Wen-Hui Sung^{1,2}, Yu-Tang Chien ¹⁴, Ping Chang ¹⁵ & Robert Korty¹⁵
Accepted: 9 August 2022	
Published online: 20 August 2022	
Check for updates	
	The Little Ice Age (LIA; ca. 1450–1850 C.E.) is the best documented cold period of the past millennium, characterized by high-frequency volcanism, low solar activity, and high variability of Arctic sea-ice cover. Past studies of LIA Atlantic circulation changes have referenced the North Atlantic Oscillation (NAO), but recent studies have noted that LIA climate patterns appear to possess com- plexity not captured by an NAO analogue. Here, we present a new precipitation-sensitive stalagmite record from northern Italy that covers the past 800 years. We show that in the early LIA (1470–1610 C.E.), increased atmospheric ridging over northern Europe split the climatological westerlies away from central and northern Europe, possibly caused by concurrent Artic sea-ice reduction. With ongoing ice melting in the northern high latitudes and decreasing solar irradiance in the coming years, the early LIA may potentially serve as an analogue for European hydroclimatic conditions in the coming decades.

The westerlies over the North Atlantic sector are the primary source of moisture transport to Europe, especially in winter half-year (October-March). A well-known influence on their path and strength is the pressure difference between the Icelandic Low and the Azores High; variations in this pressure difference give rise to the North Atlantic Oscillation (NAO; Supplementary Fig. 1A)¹ and affect the precipitation patterns in Europe (Supplementary Fig. 1B). Another feature that gives rise to variation in the westerlies are atmospheric blocking events, i.e., persistent and stationary high-pressure systems that block the regular westerly flow for several days to weeks². Atmospheric blocking over the North Atlantic sector and in particular Scandinavia plays an

important role in extreme winter weather over Europe by modulating the trajectory of the westerlies and associated storm tracks (Supplementary Text 1)³⁻⁶. Their presence prevents the transport of warm and moist air masses, leading to cold spells in northern and central Europe such as the winter of 2010 C.E⁷⁻⁹. To better understand the variability of the westerlies and the occurrence of atmospheric blockings on different timescales, natural archives that extend back beyond the instrumental era are needed.

Several proxy records have recorded variability in the North Atlantic westerlies over the past millennia^{10,11} and especially during the Little Ice Age (LIA; ca. 1450–1850 C.E.)¹². This was the coldest episode of

¹High-Precision Mass Spectrometry and Environment Change Laboratory (HISPEC), Department of Geosciences, National Taiwan University, Taipei 10617 Taiwan, ROC. ²Research Center for Future Earth, National Taiwan University, Taipei 10617 Taiwan, ROC. ³Department of Geography, University of California, Berkeley, CA 94720, USA. ⁴Research Institute for Environmental Changes, Academia Sinica, Taipei 11529 Taiwan, ROC. ⁵Laboratory of Tree-Ring Research, University of Arizona, Tucson, AZ 85721, USA. ⁶Université Côte d'Azur, CNRS, CEPAM, Nice 06300, France. ⁷Université Côte d'Azur, CNRS, OCA, IRD, Géoazur, 06560 Valbonne, France. ⁸HNHP, UMR 7194: CNRS-MNHN-UPVD, Paris 75013, France. ⁹Fondation IPH, Laboratoire de Préhistoire Nice-Côte d'Azur, Nice 06300, France. ¹⁰Institute of Geology, University of Innsbruck, Innsbruck 6020, Austria. ¹¹Department of Civilizations and Forms of Knowledge, University of Pisa, Pisa 56126, Italy. ¹²Archaeological Superintendency of Liguria, Genova 16126, Italy. ¹³Toirano Cave, Piazzale D. Maineri 1, Toirano (SV) 17055, Italy. ¹⁴National Science and Technology Center for Disaster Reduction, New Taipei City 23143 Taiwan, ROC. ¹⁵Texas A&M University, College Station, TX 77843, USA. ¹⁴e-mail: river@ntu.edu.tw the past millennium and featured low solar irradiance¹³, high variability in sea ice extent^{14,15}, and frequent volcanic eruptions¹⁶. An early reconstruction of the NAO over the last millennium suggested a persistent positive NAO during the Medieval Climate Anomaly prior to a shift to negative NAO conditions during the LIA¹⁰, but this conclusion has since been questioned by other NAO reconstructions of the LIA^{17,18}. A more recent multiproxy reconstruction suggests instead that the NAO was neutral to weak positive during the LIA¹¹. There have been attempts to reconcile differing proxy reconstructions within the NAO framework¹⁷⁻¹⁹, but another possibility is that diverse patterns of largescale atmospheric circulation may instead be at play.

Here, we present a new autumn-winter precipitation-sensitive stalagmite-based record from northern Italy that spans the past 800 years. Our record documents enhanced atmospheric ridging (anticyclone) over northern Europe accompanied by a split in the climato-logical westerlies, with the main branch extending towards the Mediterranean and a weaker branch northward towards Greenland. This circulation is characteristic of a pronounced positive phase of the Scandinavian teleconnection pattern, a mode of wintertime large-scale atmospheric circulation variability over the North Atlantic and Europe that is dynamically distinct from the NAO^{20–25}.

Results

Bàsura cave (44.13 °N, 8.2 °E, 200 m above sea level [a.s.l.]), featuring a Mediterranean climate with dry summers and humid winters, is located in Toirano, northern Italy (Supplementary Fig. 2). Instrumental data from Genoa meteorological station (44.41 °N, 8.93 °E, 55 m a.s.l., 70 km northeast of Bàsura cave; 1950–2008 C.E.) show that more than 70% of the annual precipitation of 1269 ± 331 mm (1-sigma) falls during the rainy season from September to February (Sep–Feb). The interior of the 1 km-long cave is characterized by 97–100% relative humidity and a stable annual temperature of 15.6 °C. Stalagmite BA18-4 (Supplementary Fig. 3A) was collected in a narrow chamber 350 m from the main entrance in 2018 C.E for Mg/Ca, Sr/Ca and Ba/Ca analysis and U-Th dating (Methods). X-ray diffraction analysis shows that this stalagmite is composed of calcite.

Over the past 800 years, Bàsura Mg/Ca, Sr/Ca, and Ba/Ca vary between 20-30 mmol/mol, 0.035-0.055 mmol/mol, and 4.0-8.0 µmol/mol, respectively (Supplementary Fig. 4). The trace element/ calcium (TE/Ca) ratio in stalagmites is a proxy of hydroclimate above the cave modulated by prior carbonate precipitation (PCP)²⁶⁻³¹. PCP, i.e., precipitation of carbonate in the karst aquifer before the dripwater reaches the stalagmite, is enhanced during dry climate conditions due to reduced recharge, long residence time, and low CO₂ concentration in the cave air. Covariation of Mg/Ca, Sr/Ca, and Ba/Ca ratios in dripwater and in the stalagmite suggests a strong PCP effect when the partition coefficients $(D_{Me} = (TE/Ca)_{calcite}/(TE/Ca)_{dripwater})$ of these elements are less than one²⁹⁻³¹. In the Bàsura stalagmite BA18-4, Ba/Ca and Sr/Ca ratios are strongly positively correlated ($r^2 = 0.90$, n = 230, p < 0.01, Supplementary Fig. 5A), indicating a strong PCP effect²⁶⁻³¹. A lower correlation coefficient ($r^2 = 0.59$, n = 232, p < 0.01) for Mg/Ca versus Sr/Ca (Supplementary Fig. 5b) suggests additional controls on Mg/Ca (Supplementary Text 2).

This inconsistency between Mg/Ca and Sr/Ca can be potentially attributed to a temperature effect on Mg/Ca²⁶⁻³¹. For example, Northern Hemisphere temperature records (Supplementary Fig. 4a)³² and Bàsura Mg/Ca (Supplementary Fig. 4b) show a clear decreasing multidecadal trend from 1500 to 1600 C.E. and an increasing trend from 1850 C.E. onwards, suggesting a temperature effect on stalagmite Mg/Ca, with high Mg/Ca corresponding to high temperature. Stalagmite Mg/Ca variations were also proposed to be affected by the source effect in the Mediterranean region³³. Strong westerly winds could lead to the deposition of Mg-enriched particles (derived from dolomite-dominated coastal regions) in the catchment of the cave, which results in high Mg/Ca ratio in the speleothem³³.

Nature Communications | (2022)13:4898

Compared to Mg/Ca, Sr/Ca and Ba/Ca are less influenced by temperature^{26–29} and thus are more suitable for reconstructing paleohydrology. Bàsura Sr/Ca is significantly negatively correlated (r = -0.63, n = 36, p < 0.05) with instrumental Sep–Feb (rainy seasons) precipitation records from the weather stations of Genoa (G; 44.41 °N, 8.93 °E, 55 m a.s.l.), Milan (M; 45.47 °N, 9.19 °E, 150 m a.s.l.), and Nice (N; 43.65 °N, 7.21 °E, 2 m a.s.l.) for 1855-1965 C.E. within dating uncertainties (Supplementary Fig. 6; Supplementary Text 2). This linkage is supported by in situ dripwater monitoring results, which show deceasing of dripwater Sr/Ca and Ba/Ca corresponding to intervals with high rainfall (Supplementary Text 2). We therefore use the Bàsura stalagmite Sr/Ca record to represent Toirano autumnwinter (Sep–Feb) precipitation history.

Southern European precipitation pattern

Toirano autumn-winter precipitation is strongly related to variability in autumn-winter North Atlantic sea-level pressure. Instrumental autumn-winter precipitation data averaged for the G/M/N stations (1950-2008 C.E.) show a strong positive correlation with sea-level pressure (SLP) anomalies, with a ridge over Scandinavia and a trough over western Europe (Fig. 1a, shades). The correlation pattern closely resembles the SLP pattern associated with the Scandinavian teleconnection (SCAND; Fig. 1a, contours)⁶, and is distinguished from NAO-correlation pattern (Supplementary Fig. 1a and c). Indeed, G/M/N Sep-Feb precipitation is strongly positively correlated with an index of the Scandinavian pattern (SCAND index; https://www.cpc. ncep.noaa.gov/data/teledoc/scand.shtml) averaged over Sep-Feb (r = 0.63, n = 70, p < 0.05, 1950–2020 C.E.), suggesting that SCAND exerts a strong control on autumn-winter precipitation in Toirano. Positive winter SCAND phases are associated with synoptic highpressure anomalies over eastern Scandinavia and low-pressure anomalies over western Europe. Wind field analysis (Fig. 1b; vectors) shows that a positive SCAND index is associated with a split configuration of the climatological westerlies, with the northern branch extending towards Greenland and the southern branch flowing into the Mediterranean. The altered moisture transport by the changing westerlies affects the hydroclimate in Greenland and the Mediterranean region (Fig. 1b, shades), with increasing precipitation in the northern Mediterranean and SE Greenland.

In the observed wintertime synoptic circulation over the Euro-Atlantic sector, Scandinavia is a preferred location for atmospheric blocking and the associated blocking high structure produce a bifurcation in the storm track leading to increased precipitation over the southernmost Europe, northernmost of Norway, and SE Greenland (Supplementary Fig. 1d)²⁰. An increase in the frequency of atmospheric blocking events over Scandinavia would thus lead on climate timescales to atmospheric ridging, split climatological westerlies and associated rainfall changes as expressed by the positive SCAND pattern. Given the demonstrated modern-day relationship between Toirano rainfall and the SCAND pattern (Fig. 1b), we thus argue that Bàsura stalagmite Sr/Ca and Ba/Ca record the frequency of wintertime atmospheric blocking events over Scandinavia, with more rainfall indicating an increased occurrence of blocking and split westerlies over the Europe.

Little Ice Age

During the LIA, the climate in the North Atlantic/European realm was mostly cold¹², but proxy records show considerable variability on multi-decadal to centennial time-scales within this period. On centennial time-scales, the Bàsura record reveals a distinct wet interval in northern Italy during the early LIA (1470–1610 C.E.), suggesting possible strong and persistent positive SCAND-like conditions. Within this period, however, the Bàsura record (Fig. 2f) shows strong multidecadal variability: precipitation increased at the beginning of the LIA, peaked in -1550 C.E., and then decreased until 1620 C.E. Precipitation

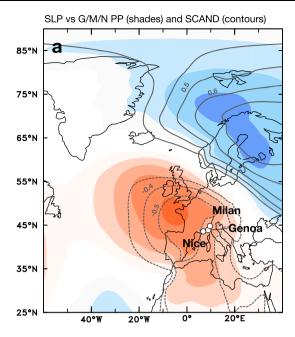
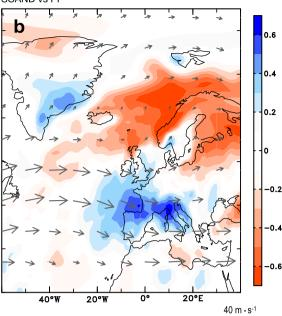


Fig. 1 | Climate and Atlantic sea-level pressure (SLP) variability. a Correlation between SLP and (i) average precipitation at Genoa, Milan and Nice stations (G/M/N PP) (shades); (ii) Climate Prediction Center (CPC) Scandinavia index (SCAND) (contours) during September–February in 1950–2008 C.E. **b** Vectors: climatological winds at 200-mb level plus regression of 200-mb winds on SCAND

SCAND vs PP



index multiplied by two standard deviations of SCAND index during September-February in 1950–2008 C.E., indicating a positive SCAND condition. Shades: correlation between SCAND and ground precipitation during September-February in 1950–2008 C.E. The shades and contours indicate the correlation coefficient(s) above 90% confident level. Climate data are from 20th century reanalysis v3.

reached a second peak in the late 1700 s, followed by a decreasing trend until the end of the LIA.

The early LIA wet interval in northern Italy corresponds to a period of strong westerlies over the North Atlantic (1470-1610 C.E.), as suggested by a sodium ion record in a Greenland ice core (Fig. 2a)³⁴. concurrent with a neutral-positive NAO mode as indicated by a composite NAO reconstruction (Fig. 2a)¹¹. The British Isles, however, experienced a relatively dry and less windy climate during this interval. as recorded in a stalagmite-based reconstruction of Roaring cave (Fig. 2c, green)³⁵ and the aeolian sediment Bromine record from Scotland (Fig. 2c; mustard)³⁶. Dry and cold conditions are also inferred for Germany, based on stalagmite δ^{18} O data from Bunker cave (Fig. 2d, dark green)^{37,38} and Bleßberg cave (Fig. 2d, light green)³⁹, and for highlatitude Sweden (Supplementary Fig. 7a)⁴⁰, based on stalagmite δ^{18} O data and lacustrine records⁴¹. The precipitation and wind minima in these regions thus do not reflect a neutral-positive NAO mode³⁵. Our Sr/Ca record from Bàsura cave (Fig. 2f), on the other hand, suggests that southern Europe experienced warm and humid conditions, as also documented by a stalagmite δ^{18} O record from Spannagel cave, Austria (Fig. 2e)⁴². Similarly, warm and wet conditions are registered by stalagmite records from Portugal (Supplementary Fig. 7b)⁴³, Spain (Supplementary Fig. 7c)⁴⁴, and Turkey (Supplementary Fig. 7d)⁴⁵, whereas stalagmite records from Morocco record a dry interval (Fig. 2g and Supplementary Fig. 7f)^{46,47}.

Atmospheric ridging over Scandinavia during 1470-1610 C.E.

The dry/cold climate in northern Europe during 1470–1610 C.E. can be reconciled with a neutral-positive NAO phase during this period as suggested by Ortega et al. (2015)¹¹ through increased atmospheric ridging and hence increased frequency of atmospheric blocking events over Scandinavia. Comas-Bru and McDermott (2013)²² have argued that the additional influence of the SCAND pattern on top of an NAO can explain the nonstationarity in the relationship between European winter climate and the NAO. The combination of the Greenland record and our Bàsura record suggests that such ridging split the

westerlies during the early LIA, with a northern branch directed towards the Arctic, consistent with the windy/warm/humid climate over southeastern Greenland, and a southern branch directed towards the Mediterranean, consistent with increased rainfall at Bàsura cave (Fig. 2h). This climatic setting is similar to the anomalously wet conditions in southeastern Greenland and the northwestern Mediterranean during positive SCAND phases (Fig. 1b and Supplementary Fig. 1d)^{4,48}. The positive SCAND phase does not explain the early LIA drying over North Africa^{46,47}, but this could be attributed to an enhanced Azores High during a neutral-positive NAO phase (Fig. 2a)¹¹, which prevented moisture transport into Morocco (Fig. 2b).

Connections to reduced Arctic sea ice and solar forcing

Ice-rafted debris (IRD) records from the Fram Strait (Fig. 3b)⁴⁹, foraminiferal-inferred sea-ice records on the North Greenland shelf (Fig. 3b)⁵⁰, and diatom-based sea-ice reconstructions from the west Greenland shelf (Fig. 3c)⁵¹ all show extensive sea-ice cover in the North Atlantic during the middle to late 1300 s. This extensive sea-ice cover in the North Atlantic was presumably induced by intense volcanism¹⁶ (Fig. 3a) and low solar irradiance¹² (Fig. 3g) in the late 1200 s to early 1300 s (refs. 14,52) and in turn it triggered a change in ocean circulation and cooling in Europe starting around 1400 C.E. (ref. 15,53). From the 1400 s C.E. onwards, sea ice extent decreased significantly (Fig. 3b, c) due to an intrusion of warm Atlantic Water into the North Atlantic⁵⁴, as reflected by a positive phase of the Atlantic Multidecadal Variability (Fig. 3g)⁵⁵. Considering the dating uncertainties of major Bàsura Sr/Ca decreases between 1466 ± 20 and 1559 ± 40 C.E., the period with Scandinavian ridging we inferred falls in the interval with Artic sea-ice maximum at 1450 C.E. to minimum at 1586 C.E., as this interval was identified as a "decreased sea ice extent" event⁵⁶. Such Scandinavian ridging can be triggered by sea ice loss in the Barent-Kara seas^{57,58}. While direct sea-ice proxy records from Barent-Kara seas are not available, coupled model simulations constrained by the assimilation of available global proxy data indicate a reduction of Barent-Kara sea ice during 1470–1520 C.E⁵⁹. Reduced sea ice results in increased heat

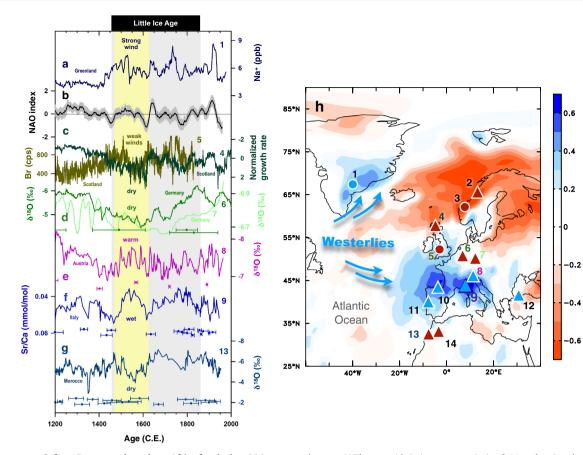


Fig. 2 | Climate records from Europe and northern Africa for the last 800 years.
a Na⁺ concentration in ice core GISP2 as an indicator of wind strength³⁴.
b Reconstructed North Atlantic Oscillation (NAO) index¹¹. c Green: Stalagmite growth rate from Roaring cave (Scotland) as a proxy of precipitation amount. Low growth rate indicates positive NAO phase³⁵. Mustard: Bromine concentration from aeolian sediments as a proxy of wind strength. High values indicate strong winds³⁶.
d Bunker (dark green) and Bleßberg (light green) δ¹⁸O record from Germany³⁷⁻³⁹. Low values reflect a warm and wet climate. e Spannagel δ¹⁸O record from Austria⁴². Low values denote a warm climate. f Bàsura Sr/Ca record from northern Italy.
g Ifoulki δ¹⁸O record from Morocco⁴⁶. Grey vertical band marks the Little Ice Age. The yellow vertical bar highlights the period 1470-1610 C.E. Colored-coded dots and

bars are U-Th ages with 2-sigma uncertainties. **h** Map showing the climate configuration and location of the cited records. The red-blue shades show the correlation coefficient(s) between Scandinavia index and ground precipitation during September-February in 1950–2008 C.E. Climate data are from 20th century reanalysis v3. Triangles and circles mark westerly-affected sites with a wet/warm (blue) or dry/cold (red) climate. The Bàsura cave is highlighted by a dark blue edge. 1: GISP2³⁴. 2: Korallgrottan cave⁴⁰. 3: Neflon⁴¹. 4: Roaring cave³⁵. 5: Outer Hebrides³⁶. 6: Bunker cave^{37,38}. 7: Bleßberg cave³⁹ 8: Spannagel cave⁴². 9. Bàsura cave. 10: Kaite cave⁴³. 11: Buraca Gloriosa cave⁴³. 12: Sofular cave⁴⁵. 13: Ifoulki cave³⁴. 14: Chaara cave⁴⁷.

fluxes into the atmosphere that, in turn, excite a stationary Rossby wave propagating towards the southeast and can increase atmospheric ridging over northern Europe^{60–62}. This ocean-atmosphere feedback could thus provide a mechanism for the link between reduced sea-ice extent and the Scandinavian ridging during 1470–1610 C.E. suggested by our results (Fig. 2g).

The atmospheric ridging in the early LIA could have been further amplified by low solar irradiation (Fig. 3g). Model simulations^{63,64} and proxy records⁶⁵ suggest that solar irradiation changes can have a significant effect on ozone chemistry in the stratosphere that disturbs the polar vortex and thus influences the tropospheric jet stream and atmospheric circulation⁶³⁻⁶⁷. Our Bàsura stalagmite Sr/Ca data, decreasing from 0.055 mmol/mol at 1460 C.E. to 0.035 mmol/mol at 1550 C.E., suggest that Scandinavian ridging progressively strengthened during this interval (Fig. 3e). This 90-yr interval falls during the Spörer Minimum (1388–1558 C.E., Fig. 3g)¹², supporting this linkage between atmospheric changes and solar variability⁶⁸.

Complex climate patterns in the late LIA

During the second-half of the LIA, the Bàsura record shows a wetting trend from 1610 to 1750 C.E., similar to records from Bunker cave (Germany; Fig. 2d)^{37,38}, Sofular cave (Turkey; Supplementary Fig. 7d)⁴⁵,

and Chaara cave (Morocco; Supplementary Fig. 7f)⁴⁶. However, records from Roaring cave (Scottland; Fig. 2c)³⁵, Ifoulki cave (Morocco; Fig. 2g)³⁴ and Kaite cave (Spain; Supplementary Fig. 7c)⁴³ show an opposite trend, whereas there is no clear trend in the records from Spannagel cave (Austria; Fig. 2e)⁴². The diverse climatic conditions during the second half of the LIA suggest that this period could be more complex than the first half. The NAO reconstruction (Fig. 2b)¹¹ also shows a neutral phase for the late LIA with trivial fluctuations, suggesting that the NAO did not play an important role in orchestrating European climate during this period. The NAO, Scandinavian patterns, and/or other leading climate modes (such as the East Atlantic pattern)⁶ could contribute equally (or weakly) to late LIA European climate, which leads to complex regional precipitation patterns over Europe.

The decreased sea ice extent from 1450–1620 C.E. arguably shows a long duration over the past 1400 years and is more pronounced than that during the Medieval Climate Anomaly (ca. 800–1300 C.E.)⁵⁶. Our results present proxy-based evidence of enhanced atmospheric ridging over northern Europe during this multi-decadal interval at the early LIA, possibly in response to the sea ice reduction and solar minimum. Our results thus potentially provide an analogue for the coming decades, when the sun could enter a grand minimum⁶⁹ and the Arctic is projected to be ice free by 2030 C.E⁷⁰.

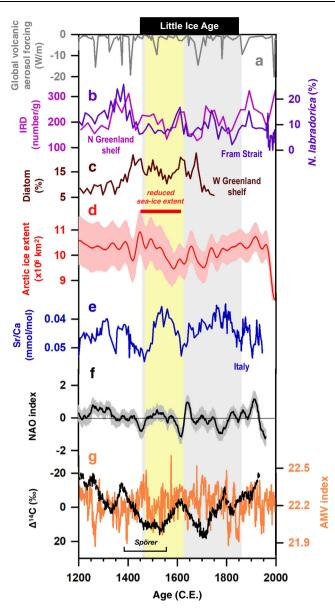


Fig. 3 | **Comparison of volcanic forcing, solar activity, sea-ice variability, and Bàsura record. a** Global volcanic aerosol forcing¹⁶. **b** Violet: concentration of benthic foraminifera from the North Greenland shelf (PS2641-4; Supplementary Fig. 2) as an indicator of sea-ice cover⁵⁰. Pink: ice-rafted debris (IRD) (MSM5/5; Supplementary Fig. 2) from the Fram Strait⁴⁹. High values of these two records denote large sea-ice cover. **c** Five-point averaged diatom concentration (*Thalassiosira nordenskioeldii*) from the west Greenland shelf (GA306-4; Supplementary Fig. 2)⁵¹. High value denotes large sea-ice cover. **d** Red: 40-year smoothed reconstructed late summer Arctic sea-ice extent⁵⁶. **e** Bàsura Sr/Ca record. **f** Reconstructed NAO index¹¹. **g** Orange: Atlantic Multidecadal Variability index⁵⁵. Black: total solar irradiance¹². The intervals of the Spörer Minimum (1388–1558 C.E.)¹² and decreased sea-ice event (1450–1620 C.E.)⁵⁶ are marked. The grey vertical bar denotes the Little Ice Age. The yellow vertical bar highlights the period 1470–1610 C.E.

Methods

Chronology of BA18-4 was established using StalAge⁷¹ based on 15 ²³⁰Th dates, measured on a Thermo-Finnigan Neptune multi-collector inductively coupled plasma mass spectrometer⁷² at National Taiwan University, with a two-sigma dating uncertainty of \pm 4 to 37 years (Supplementary Fig. 3B). A total of 214 subsamples were drilled for Mg, Sr, and Ba and analyzed using external matrix-matched in-house standards for every 4-5 samples on an inductively coupled plasma sector-field mass spectrometer (ICP-SF-MS, Finnigan Element II)⁷³

(Supplementary Data 1) at National Taiwan University, with a two-sigma reproducibility of \pm 0.5%.

Data availability

The trace element data generated in this study are provided in the Source Data file.

References

- 1. Hurrell, J. W. Decadal trends in the North Atlantic Oscillation: regional temperatures and precipitation. *Science* **269**, 676–679 (1995).
- 2. Woollings, T. et al. Blocking and its response to climate change. *Curr. Clim. Change Rep.* **4**, 287–300 (2018).
- Grams, C. M., Beerli, R., Pfenninger, S., Staffell, I. & Wernli, H. Balancing Europe's wind-power output through spatial deployment informed by weather regimes. *Nat. Clim. Chang.* 7, 557–562 (2017).
- Madonna, E., Li, C., Grams, C. M. & Woollings, T. The link between eddy-driven jet variability and weather regimes in the North Atlantic-European sector. Q. J. R. Meteorol. Soc. 143, 2960–2972 (2017).
- Tyrlis, E. & Hoskins, B. J. Aspects of a northern hemisphere atmospheric blocking climatology. J. Atmos. Sci. 65, 1638–1652 (2008).
- Barnston, A. G. & Livezey, R. E. Classification, seasonality and persistence of low-frequency atmospheric circulation patterns. *Mon. Weather Rev.* 115, 1083–1126 (1987).
- 7. Cattiaux, J. et al. Winter 2010 in Europe: A cold extreme in a warming climate. *Geophys. Res. Lett.* **37**, 1–6 (2010).
- Barriopedro, D., García-Herrera, R., Lupo, A. R. & Hernández, E. A climatology of northern hemisphere blocking. *J. Clim.* 19, 1042–1063 (2006).
- Brunner, L., Hegerl, G. C. & Steiner, A. K. Connecting atmospheric blocking to European temperature extremes in spring. *J. Clim.* **30**, 585–594 (2017).
- Trouet, V. et al. Persistent positive North Atlantic Oscillation mode dominated the Medieval Climate Anomaly. *Science* **324**, 78–80 (2009).
- 11. Ortega, P. et al. A model-tested North Atlantic Oscillation reconstruction for the past millennium. *Nature* **523**, 71–74 (2015).
- 12. Moffa-Sánchez, P. et al. Variability in the northern North Atlantic and Arctic Oceans across the last two millennia: A review. *Paleoceanogr. Paleoclimatology* **34**, 1399–1436 (2019).
- Brehm, N. et al. Eleven-year solar cycles over the last millennium revealed by radiocarbon in tree rings. *Nat. Geosci.* 14, 10–15 (2021).
- 14. Miles, M. W., Andresen, C. S., & Dylmer, C. V. Evidence for extreme export of Arctic sea ice leading the abrupt onset of the Little Ice Age. Sci. Adv. **6**, aba4320 (2020).
- Lapointe, F. & Bradley, R. S. Little Ice Age abruptly triggered by intrusion of Atlantic waters into the Nordic Seas. Sci. Adv. 7, 1–13 (2021).
- 16. Sigl, M. et al. Timing and climate forcing of volcanic eruptions for the past 2,500 years. *Nature* **523**, 543–549 (2015).
- Pinto, J. G. & Raible, C. C. Past and recent changes in the North Atlantic oscillation. *Wiley Interdiscip. Rev. Clim. Chang.* 3, 79–90 (2012).
- Lehner, F., Raible, C. C. & Stocker, T. F. Testing the robustness of a precipitation proxy-based North Atlantic Oscillation reconstruction. *Quat. Sci. Rev.* 45, 85–94 (2012).
- Trouet, V., Scourse, J. D. & Raible, C. C. North Atlantic storminess and Atlantic Meridional Overturning Circulation during the last Millennium: Reconciling contradictory proxy records of NAO variability. *Glob. Planet. Chang.* 84–85, 48–55 (2012).
- Sousa, P. M. et al. Responses of European precipitation distributions and regimes to different blocking locations. *Clim. Dynam.* 48, 1141–1160 (2017).

Article

- Bueh, C. & Nakamura, H. Scandinavian pattern and its climatic impact. Q. J. Roy. Meteor. Soc. 133, 2117–2131 (2007).
- Comas-Bru, L. & Mcdermott, F. Impacts of the EA and SCA patterns on the European twentieth century NAO-winter climate relationship. Q. J. Roy. Meteorol. Soc. 140, 354–363 (2014).
- Moore, G. W. K., Renfrew, I. A. & Pickart, R. S. Multidecadal mobility of the North Atlantic Oscillation. J. Clim. 26, 2453–2466 (2013).
- 24. Woollings, T. J., Hoskins, B., Blackburn, M. & Berrisford, P. A new Rossby wave-breaking interpretation of the North Atlantic Oscillation. *J. Atmos. Sci.* **65**, 609–626 (2008).
- Sousa, P. M., Barriopedro, D., García-Herrera, R., Woollings, T. & Trigo, R. M. A new combined detection algorithm for blocking and subtropical ridges. *J. Clim.* **34**, 1–64 (2021).
- Fairchild, I. J. et al. Controls on trace element (Sr-Mg) compositions of carbonate cave waters: Implications for speleothem climatic records. *Chem. Geol.* **166**, 255–269 (2000).
- Fairchild, I. J. et al. Modification and preservation of environmental signals in speleothems. *Earth-Sci. Rev.* 75, 105–153 (2006).
- Wassenburg, J. A. et al. Calcite Mg and Sr partition coefficients in cave environments: Implications for interpreting prior calcite precipitation in speleothems. *Geochim. Cosmochim. Acta* 269, 581–596 (2020).
- Fairchild, I. J. & Treble, P. C. Trace elements in speleothems as recorders of environmental change. *Quat. Sci. Rev.* 28, 449–468 (2009).
- Day, C. C. & Henderson, G. M. Controls on trace-element partitioning in cave-analogue calcite. *Geochim. Cosmochim. Acta* **120**, 612–627 (2013).
- Wassenburg, J. A. et al. Determination of aragonite trace element distribution coefficients from speleothem calcite-aragonite transitions. *Geochim. Cosmochim. Acta* **190**, 347–367 (2016).
- Moberg, A. et al. Highly variable Northern Hemisphere temperatures reconstructed from low- and high-resolution proxy data. *Nature* **433**, 613–617 (2005).
- Carolin, S. A. et al. Precise timing of abrupt increase in dust activity in the Middle East coincident with 4.2 ka social change. *Proc. Natl Acad. Sci.* **116**, 67–72 (2019).
- Mayewski, P. A. et al. Major features and forcing of high-latitude northern hemisphere atmospheric circulation using a 110,000-yearlong glaciochemical series. J. Geophys. Res. Ocean 102, 26345–26366 (1997).
- Baker, A., Hellstrom, J. C., Kelly, B. F. J., Mariethoz, G. & Trouet, V. A composite annual-resolution stalagmite record of North Atlantic climate over the last three millennia. *Sci. Rep.* 5, 10307 (2015).
- Orme, L. C. et al. Aeolian sediment reconstructions from the Scottish Outer Hebrides: Late Holocene storminess and the role of the North Atlantic Oscillation. *Quat. Sci. Rev.* 132, 15–25 (2016).
- Fohlmeister, J. et al. Bunker Cave stalagmites: An archive for central European Holocene climate variability. *Clim* 8, 1751–1764 (2012).
- Waltgenbach, S. et al. Climate variability in central Europe during the last 2500 years reconstructed from four high-resolution multiproxy speleothem records. *Geosci.* 11, 116 (2021).
- Breitenbach, S. F. M. et al. Holocene interaction of maritime and continental climate in Central Europe: New speleothem evidence from Central Germany. *Glob. Planet. Chang.* 176, 144–161 (2019).
- Sundqvist, H. S., Holmgren, K., Moberg, A., Spötl, C. & Mangini, A. Stable isotopes in a stalagmite from NW Sweden document environmental changes over the past 4000 years. *Boreas* 39, 77–86 (2010).
- 41. Vasskog, K., Paasche, Ø., Nesje, A., Boyle, J. F. & Birks, H. J. B. A new approach for reconstructing glacier variability based on lake

sediments recording input from more than one glacier. *Quat. Res.* **77**, 192–204 (2012).

- 42. Fohlmeister, J., Vollweiler, N., Spötl, C. & Mangini, A. COMNISPA II: Update of a mid-European isotope climate record, 11 ka to present. *Holocene* **23**, 749–754 (2013).
- Thatcher, D. L. et al. Hydroclimate variability from western Iberia (Portugal) during the Holocene: Insights from a composite stalagmite isotope record. *Holocene* **30**, 966–981 (2020).
- 44. Martín-Chivelet, J. et al. Land surface temperature changes in Northern Iberia since 4000 yr BP, based on δ^{13} C of speleothems. *Glob. Planet. Change* **77**, 1–12 (2011).
- 45. Fleitmann, D. et al. Timing and climatic impact of Greenland interstadials recorded in stalagmites from northern Turkey. *Geophys. Res. Lett.* **36**, L19707 (2009).
- 46. Ait Brahim, Y. et al. Speleothem records decadal to multidecadal hydroclimate variations in southwestern Morocco during the last millennium. *Earth Planet. Sci. Lett.* **476**, 1–10 (2017).
- Ait Brahim, Y. et al. Ocean and atmospheric circulation during the Holocene: Insights from western Mediterranean speleothems. *Geophys. Res. Lett.* 46, 7614–7623 (2019).
- Fabiano, F. et al. Euro-Atlantic weather regimes in the PRIMAVERA coupled climate simulations: impact of resolution and mean state biases on model performance. *Clim. Dyn.* 54, 5031–5048 (2020).
- 49. Müller, J. et al. Holocene cooling culminates in sea ice oscillations in Fram Strait. *Quat. Sci. Rev.* **47**, 1–14 (2012).
- Perner, K., Moros, M., Lloyd, J. M., Jansen, E. & Stein, R. Mid to late Holocene strengthening of the East Greenland Current linked to warm subsurface Atlantic water. *Quat. Sci. Rev.* **129**, 296–307 (2015).
- Sha, L., Jiang, H. & Knudsen, K. L. Diatom evidence of climatic change in Holsteinsborg Dyb, west of Greenland, during the last 1200 years. *Holocene* 22, 347–358 (2012).
- 52. Miller, G. H. et al. Abrupt onset of the Little Ice Age triggered by volcanism and sustained by sea-ice/ocean feedbacks. *Geophys. Res. Lett.* **39**, 1–5 (2012).
- Lehner, F., Born, A., Raible, C. C. & Stocker, T. F. Amplified inception of European little Ice Age by sea ice-ocean-atmosphere feedbacks. *J. Clim.* 26, 7586–7602 (2013).
- 54. Spielhagen, R. F. et al. Enhanced modern heat transfer to the Arctic by warm Atlantic water. *Science* **331**, 450–453 (2011).
- 55. Lapointe, F. et al. Annually resolved Atlantic sea surface temperature variability over the past 2,900 years. *Proc. Natl Acad. Sci.* **117**, 27171–27178 (2020).
- 56. Kinnard, C. et al. Reconstructed changes in Arctic sea ice over the past 1,450 years. *Nature* **479**, 509–512 (2011).
- Ringgaard, I. M., Yang, S., Kaas, E. & Christensen, J. H. Barents-Kara sea ice and European winters in EC-Earth. *Clim. Dyn.* 54, 3323–3338 (2020).
- Sato, K., Inoue, J. & Watanabe, M. Influence of the Gulf Stream on the Barents Sea ice retreat and Eurasian coldness during early winter. *Environ. Res. Lett.* 9, 084009 (2014).
- Crespin, E., Goosse, H., Fichefet, T. & Mann, M. E. The 15th century Arctic warming in coupled model simulations with data assimilation. *Clim. Past* 5, 389–401 (2009).
- Honda, M., Inoue, J. & Yamane, S. Influence of low Arctic sea-ice minima on anomalously cold Eurasian winters. *Geophys. Res. Lett.* 36, 1–6 (2009).
- Gong, T. & Luo, D. Ural blocking as an amplifier of the Arctic sea ice decline in winter. J. Clim. **30**, 2639–2654 (2017).
- Liu, J., Curry, J. A., Wang, H., Song, M. & Horton, R. M. Impact of declining Arctic sea ice on winter snowfall. *Proc. Natl Acad. Sci.* 109, 4074–4079 (2012).
- 63. Moffa-Sánchez, P., Born, A., Hall, I. R., Thornalley, D. J. R. & Barker, S. Solar forcing of North Atlantic surface temperature and salinity over the past millennium. *Nat. Geosci.* **7**, 275–278 (2014).

- Article
- Schwander, M., Rohrer, M., Brönnimann, S. & Malik, A. Influence of solar variability on the occurrence of Central European weather types from 1763 to 2009. *Clim. Past* 13, 1199–1212 (2017).
- Martin-Puertas, C. et al. Regional atmospheric circulation shifts induced by a grand solar minimum. *Nat. Geosci.* 5, 397–401 (2012).
- 66. Ineson, S. et al. Solar forcing of winter climate variability in the northern hemisphere. *Nat. Geosci.* **4**, 753–757 (2011).
- Woollings, T., Lockwood, M., Masato, G., Bell, C. & Gray, L. Enhanced signature of solar variability in Eurasian winter climate. *Geophys. Res. Lett.* 37, L20805 (2010).
- Ait Brahim, Y. et al. Multi-decadal to centennial hydro-climate variability and linkage to solar forcing in the Western Mediterranean during the last 1000 years. Sci. Rep. 8, 1–8 (2018).
- 69. Zolotova, N. V. & Ponyavin, D. I. Is the new Grand minimum in progress? J. Geophys. Res. Sp. Phys. **119**, 3281–3285 (2014).
- Guarino, M. V. et al. Sea-ice-free Arctic during the Last Interglacial supports fast future loss. *Nat. Clim. Chang.* 10, 928–932 (2020).
- Scholz, D. & Hoffmann, D. L. StalAge An algorithm designed for construction of speleothem age models. *Quat. Geochronol.* 6, 369–382 (2011).
- Shen, C.-C. et al. High-precision and high-resolution carbonate ²³⁰Th dating by MC-ICP-MS with SEM protocols. *Geochim. Cosmochim. Acta* **99**, 71–86 (2012).
- Lo, L. et al. Determination of element/Ca ratios in foraminifera and corals using cold- and hot-plasma techniques in inductively coupled plasma sector field mass spectrometry. J. Asian Earth Sci. 81, 115–122 (2014).

Acknowledgements

We are thankful for the financial support provided by grants from the Science Vanguard Research Program of the Ministry of Science and Technology (MOST) (110–2123-M-002-009), the National Taiwan University (110L8907 to C.-C.S.), and the Higher Education Sprout Project of the Ministry of Education (110L901001 and 110L8907). H.-M.H. thanks the Japan-Taiwan Exchange Association and Dr. Ai-Ti Chen for providing useful and constructive comments. J.C.H.C. acknowledges support from a Visiting Professorship at Academia Sinica, funded by the Ministry of Science and Technology, Taiwan, under grant number 110-2811-M-001-554. V.T. was supported by a National Science Foundation CAREER grant (AGS-1349942).

Author contributions

C.-C.S. directed this research. C.-C.S. and H.-M.H. conceived the project. C.-C.S., H.-M.H., E.S., M.Z., V.M. and P.V. conducted field surveys and collected the samples. H.-M.H., W.-Y.C., H.-C.T. and W.-H.S. conducted subsample preparation. H.-M.H., W.-Y.C. and H.-C.T. performed U-Th dating. H.-M.H., V.T., P.C., R.K., C.S., J.C.H.C., Y.-T.C. and C.-C.S. interpreted results and wrote the manuscript.

Competing interests

The authors declare no competing interests.

Additional information

Supplementary information The online version contains supplementary material available at

https://doi.org/10.1038/s41467-022-32654-w.

Correspondence and requests for materials should be addressed to Chuan-Chou Shen.

Peer review information *Nature Communications* thanks Yassine Ait Brahim, Sebastian Breitenbach and the other, anonymous, reviewer(s) for their contribution to the peer review of this work.

Reprints and permission information is available at http://www.nature.com/reprints

Publisher's note Springer Nature remains neutral with regard to jurisdictional claims in published maps and institutional affiliations.

Open Access This article is licensed under a Creative Commons Attribution 4.0 International License, which permits use, sharing, adaptation, distribution and reproduction in any medium or format, as long as you give appropriate credit to the original author(s) and the source, provide a link to the Creative Commons license, and indicate if changes were made. The images or other third party material in this article are included in the article's Creative Commons license, unless indicated otherwise in a credit line to the material. If material is not included in the article's Creative Commons license and your intended use is not permitted by statutory regulation or exceeds the permitted use, you will need to obtain permission directly from the copyright holder. To view a copy of this license, visit http://creativecommons.org/ licenses/by/4.0/.

© The Author(s) 2022