

Stalagmite-inferred European westerly drift in the early Weichselian with centennial-scale variability in marine isotope stage 5a

Yun-Chuan Chung, Laurie Menviel, Arianna Marchionne, Horng-Sheng Mii, Véronique Michel, Patricia Valensi, Xiuyang Jiang, Patrick Simon, Elena Rossoni-Notter, Abdelkader Moussous, et al.

▶ To cite this version:

Yun-Chuan Chung, Laurie Menviel, Arianna Marchionne, Horng-Sheng Mii, Véronique Michel, et al.. Stalagmite-inferred European westerly drift in the early Weichselian with centennial-scale variability in marine isotope stage 5a. Quaternary Science Reviews, 2022, 288, pp.107581. 10.1016/j.quascirev.2022.107581. hal-03687628

HAL Id: hal-03687628 https://hal.science/hal-03687628

Submitted on 5 Oct 2022

HAL is a multi-disciplinary open access archive for the deposit and dissemination of scientific research documents, whether they are published or not. The documents may come from teaching and research institutions in France or abroad, or from public or private research centers. L'archive ouverte pluridisciplinaire **HAL**, est destinée au dépôt et à la diffusion de documents scientifiques de niveau recherche, publiés ou non, émanant des établissements d'enseignement et de recherche français ou étrangers, des laboratoires publics ou privés. 1 Stalagmite-inferred European westerly drift in the early Weichselian with 2 centennial-scale variability in marine isotope stage 5a

- 3 Yun-Chuan Chung ^{a,b,c}, Laurie Menviel ^d, Arianna Marchionne ^e, Horng-Sheng Mii ^f, Véronique
- 4 Michel^{g,h}, Patricia Valensi^{i,j}, Xiuyang Jiang^k, Patrick Simon¹, Elena Rossoni-Notter¹, Abdelkader
- 5 Moussous¹, Heikki Seppä^c, Yu-Tang Chien^m, Chung-Che Wuⁿ, Hsun-Ming Hu^{a,b,*}, Chuan-
- 6 Chou Shen ^{a,b,*}
- 7
- ⁸ ^a High-Precision Mass Spectrometry and Environment Change Laboratory (HISPEC), Department of
- 9 Geosciences, National Taiwan University, Taipei 10617, Taiwan, ROC
- ^bResearch Center for Future Earth, National Taiwan University, Taipei 10617, Taiwan, ROC
- ^c Department of Geosciences and Geography, University of Helsinki, Finland
- ¹² ^d Climate Change Research Centre, School of Biological, Earth and Environmental Sciences, UNSW
- 13 Sydney, Sydney, New South Wales, Australia
- ^e Department of Mathematics and Statistics, University of Helsinki, Finland
- ¹⁵ ^f Department of Earth Sciences, National Taiwan Normal University, Taipei 11677, Taiwan, ROC
- 16 ^g Université Côte d'Azur, CNRS, CEPAM, 06300 Nice, France
- ¹⁷ ^h Université Côte d'Azur, CNRS, Observatoire de la Côte d'Azur, IRD, Géoazur, 06560, Valbonne, France
- ¹⁸ ⁱ HNHP (MNHN-CNRS-UPVD), Département Homme et Environment, MNHN, 75013 Paris, France
- ^j Musée de Préhistoire, 06690 Tourrette-Levens, France
- 20 ^k Key Laboratory of Humid Subtropical Eco-Geographical Processes, Ministry of Education, College of
- 21 Geography Science, Fujian Normal University, Fuzhou 350117, China
- ¹ Musée d'Anthropologie préhistorique de Monaco, 98000 Monaco, Monaco
- ²³ ^m National Science and Technology Center for Disaster Reduction, New Taipei City 23143, Taiwan, ROC
- ⁿ Laboratory of Inorganic Chemistry, Department of Chemistry and Applied Biosciences, ETH Zurich,
- 25 8093 Zurich, Switzerland
- 26
- *Corresponding should be addressed to: Chuan-Chou Shen (river@ntu.edu.tw) or Hsun-Ming
 Hu (hsunming.hu@gmail.com)

29	Abstract: The Weichselian glaciation is characterized by significant ocean circulation
30	variations starting from ~115 thousand years ago (ka) and terminating at ~11.5 ka. The early
31	Weichselian (115–74 ka), especially marine isotope stage (MIS) 5a at 85–74 ka, provides a
32	window for understanding the linkage between the European westerlies and Mediterranean
33	climate. However, lack of highly-resolved paleoclimate records with absolute chronologies
34	hampers our knowledge of decadal- to centennial-scale climate changes and forcings in the
35	circum-Mediterranean realm. Here, we present ²³⁰ Th-dated stalagmite-inferred hydroclimate
36	records from Observatoire cave (43°44' N, 7°25' E), Monaco, for the period between 88.7 ± 0.4
37	and 80.3 ± 0.1 ka, covering portions of MIS 5b and 5a. Agreement between Observatoire and
38	circum-Mediterranean stalagmite records confirm large-scale warming over the Atlantic-Europe
39	territory during the transition from MIS 5b to 5a. Subdecadally-resolved Observatoire δ^{18} O and
40	δ^{13} C records express four multi-centennial arid intervals in southern Europe at 84-80 ka in the
41	first-half of MIS 5a, suggesting centennial westerly drifts, a finding supported by a model
42	simulation. Westerly changes and associated arid events can be attributed to slowdowns of the
43	Atlantic meridional overturning circulation, North Atlantic Oscillation states, and solar activity.
44	Keywords: Southern Europe, Stalagmite, Model simulation, Precipitation, Weichselian,
45	MIS 5a, Multi-centennial arid intervals, AMOC
46	
47	Highlights

48 1. Stalagmite δ^{18} O and δ^{13} C records from Monaco show precipitation changes in southern Europe 49 from 89-80 ka at MIS 5b-5a.

Multi-centennial arid intervals at 84-80 ka in southern Europe during MIS 5a could be linked to
 AMOC slowdowns, NAO states, and solar activity.

A transient simulation of MIS 5a suggests that centennial-scale AMOC slowdowns could induce
 reduced precipitation over western Europe.

1. Introduction

The last glacial cycle, starting from marine isotope stage (MIS) 5e at ~130 thousand years 55 ago (ka, relative to AD 1950, hereafter), features rapid and recurrent millennial climate 56 variations, as documented in Greenland ice cores with relatively warm interstadials (GI) and cold 57 stadials (GS) (Johnsen et al., 1992; Dansgaard et al., 1993; NorthGRIP-Members, 2004) (Fig. 58 59 1a). Northern hemisphere summer insolation (NHSI) peaks (Fig. 1b) brought warm temperatures and ice volume reductions, interrupting the Earth's transition from the last interglacial to last 60 glacial maximum (Lambeck and Chappell, 2001). In the early Weichselian (~115-74 ka), two 61 62 warm intervals, MIS 5c and 5a (Fig. 1) started following the NHSI maximum at 105 and 85 ka (Fig. 1b), with the global sea-level maximum reaching -10 to -20 m at 100 and 83 ka, 63 respectively (Fig. 1e). These two warm intervals featured unstable ice-sheet configurations in 64 Fennoscandia, Greenland, and North America (Chapman and Shackleton, 1999; Mokeddem and 65 McManus, 2016; Batchler et al., 2019). Ice-sheet instability and the associated meltwater input in 66 the North Atlantic may have resulted in multi-centennial to millennial oscillations in Asian 67 stalagmite δ^{18} O values associated with Asian monsoon intensity variations (Cheng et al., 2016) 68 (Fig. 1b). Fluctuations in Atlantic planktic foraminiferal $\delta^{18}O(\delta^{18}O_{pf})$ values (Fig. 1c; de Abreu 69 et al., 2003) and sea surface temperatures (SST) off the Iberian margin (Fig. 1c; Martrat et al., 70 2004) during MIS 5c and 5a also suggest variations in the Atlantic meridional overturning 71 72 circulation (AMOC), which can modulate the hydroclimate of the North Atlantic and Europe (Stouffer et al., 2006; Margari et al., 2010; Kageyama et al., 2013; Jackson et al., 2015; 73 Stockhecke et al., 2016; Tzedakis et al., 2018). For example, abrupt δ^{18} O shifts in Alpine 74 stalagmite records (NALPS; Fig. 1d) which correspond to the δ^{18} O shifts in Greenland ice cores 75 (Fig. 1a; NorthGRIP-Members, 2004) could have been affected by ocean circulation changes 76

77	(Boch et al., 2011). At the end of MIS 5b (~85 ka), the abrupt positive shift in NALPS δ^{18} O has
78	been linked to the end of GS22, accompanying warming in the North Atlantic (Boch et al.,
79	2011).

80	The circum-Mediterranean region has a classical Mediterranean climate featuring hot/dry
81	summers and mild/wet winters (Beck et al., 2018). Over the past two decades, droughts in
82	southern Europe have threatened water supply, ecosystem, and agricultural instabilities over the
83	past two decades (Hoerling et al., 2012; Naumann et al., 2021). Complex forcings from rising
84	greenhouse gases, ice-sheet meltwater input, and changes in the strength of AMOC hinder our
85	ability to reliably predict Mediterranean hydroclimate over the next century. As NHSI values
86	during MIS 5a are as high as those in the Holocene (Berger, 1978; Laskar et al., 2011), highly-
87	resolved proxy records during MIS 5a offer important clues to better understand the future
88	climate. Previous studies have highlighted centennial-to-millennial scale climatic variability in
89	the North Atlantic during MIS 5 (e.g., Oppo et al., 1997; Mokeddem and McManus, 2016),
90	especially in southern Europe (Budsky et al., 2019; Denniston et al., 2018, Tzedakis et al., 2018).
91	Most cases, however, have focused on the Eemian warm period (MIS 5e; e.g., Allen and
92	Huntley, 2009; Drysdale et al., 2005; Milner et al., 2013; Tzedakis et al., 2003, 2018). Less
93	attention has been given to subcentennial- to centennial-scale variability during MIS 5a due to
94	the limitation of archive resolution and dating precision.
95	Here, we present a subdecadal- to multidecadal-resolved stalagmite-inferred precipitation

record with robust chronology, from Monaco (northern Mediterranean) to understand
hydroclimate variability associated with the westerly changes during 88.7–80.3 ka in the early
Weichselian, especially focusing on MIS 5a. This is complemented by results from a transient

100

experiment for the period 86–80 ka performed with the Earth system model (LOVECLIM), to assess the potential hydroclimatic variability drivers in southern Europe.

101

2. Material and Methods.

102 <u>2.1. Cave and regional settings</u>

Observatoire Cave ([43°43' N, 7°24' E], 103 m above sea level) (Figs. 2 and 3) preserves 103 104 evidence of the oldest human occupations in Monaco, southern Europe (Rossoni-Notter et al., 2016). The cave is located along the northwestern Mediterranean coastline, in upper Jurassic 105 bedrock - a limestone block from the "Arc de Nice" subalpine mountain chain (Gilli, 1999). This 106 107 600 m-long cave opens to the south and its entrance hall is 17 m in length, 6 m in width, and 7 m in height (Fig. 3a). After the entrance, the cave splits into two long and narrow 500 m passages, 108 1-2 m in width and height, with an innermost chamber, 5 m in width and 6 m in height at the 109 terminus (Fig. 3a). A thin 0-5-cm clay soil lies above the 90 m cap rock of Jurassic limestone. 110 The average annual rainfall and temperature during AD 2003–2012 was 631 ± 400 mm (2 σ) 111 and 21.1 \pm 2.6 °C (2 σ ; Monaco weather station, [43°43' N, 7°24' E], 131 m above sea level, 1 112 km from the cave), with monthly temperatures ranging from 9–37 °C. Modern climate in 113 Monaco is a typical Mediterranean climate with hot/dry summers and mild/wet winters. Over 114 80% of the annual precipitation, brought by prevailing westerly winds, falls between September 115 and February. The cave is situated in the transition zone between the subtropical high-pressure 116 belt and the westerlies. During summer, a subtropical high-pressure system promotes dry sinking 117 118 air and causes regional arid conditions. In the winter, precipitation is supplied from the westerlies and winter storms (García-Ruiz et al., 2011). 119

120 <u>2.2. Samples and U-Th dating</u>

121	Two candle-shaped stalagmites, OV12-1 and OV12-5, were collected from Observatoire
122	cave ([43°43' N, 7°24' E], 103 m above sea level) (Fig. 3) in November, 2012. OV12-1 is a 350-
123	mm-long calcitic stalagmite (Fig. 3b) and OV12-5 a 180 mm-long aragonitic stalagmite (Fig.
124	3c). The collection chamber features high humidity (98-100%) and an annual temperature of
125	18.5 °C, within the modern range of 21.1 \pm 2.6 °C (1 σ , AD 2003–2012). Both stalagmites feature
126	clear growth bands with milky white and light tan layers, without visible porosity or detritus.
127	Five powdered subsamples, 50 mg each, were drilled from OV12-1 and forty-seven chipped
128	subsamples, 75-230 mg each, were cut from OV12-5 for U-Th chemistry and instrumental
129	analyses (Fig. 3b and c). Chemistry procedure was performed on class-100 benches in the class-
130	10000 subsampling room at the High-Precision Mass Spectrometry and Environment Change
131	Laboratory (HISPEC), Department of Geosciences, National Taiwan University (NTU) (Shen et
132	al., 2003; 2008). U and Th isotopic compositions were measured on a multiple collector
133	inductively coupled plasma mass spectrometer, Thermo-Fisher Neptune at the NTU. A dry
134	sample introduction system, Cetec Aridus, was used (Shen et al., 2012). Half-lives of U-Th
135	nuclides used are listed in Cheng et al. (2013). ²³⁰ Th age was calculated using an assumed initial
136	atomic 230 Th/ 232 Th ratio of 4 (±2) × 10 ⁻⁶ . Uncertainties in the isotopic data and 230 Th dates are
137	given at two-sigma (2 σ) uncertainty level or two standard deviations of the mean (2 σ_m). StalAge
138	algorithm techniques (Scholz and Hoffmann, 2011) were used to build age model.
139	2.3. C/O Stable Isotope Analysis
140	One layer on OV12-1 at 130 mm from the top and seven layers on OV12-5 at 14, 60, 70,
141	114, 120, 156, and 178 mm from the top were selected for the Hendy test (Hendy, 1970) (Fig. 3b
142	and c), with five to seven coeval powdered subsamples on each layer. A total of 238 powdered
143	subsamples on OV12-1 at 1-mm intervals and 710 powdered subsamples on OV12-5 at 0.1 to 1.0

144	mm intervals, 50-100 μ g each, drilled along the central growth axis on the polished surface (Fig.
145	3b and c) using a 0.2-mm dental drill, were analyzed. Instrumental measurements were
146	conducted on a Micromass IsoPrime isotope ratio mass spectrometer at the Stable Isotope
147	Laboratory of the Department of Earth Sciences, National Taiwan Normal University, and on a
148	Finnigan MAT 253 IRMS connected to an on-line, automated carbonate preparation system,
149	Gasbench II, at the College of Geography Science, Fujian Normal University. Stable oxygen and
150	carbon isotope values are reported as δ^{18} O and δ^{13} C, respectively, relative to the reference
151	standard, Vienna Pee Dee Belemnite (VPDB), calibrated with the NBS-19 standard ($\delta^{18}O = -$
152	2.20‰). One-sigma external errors of δ^{18} O and δ^{13} C measurements were ± 0.12 ‰ and ± 0.06 ‰,
153	respectively.
154	2.4. Model simulation
155	A transient simulation of MIS 5 was performed with the Earth system model of intermediate
156	complexity LOVECLIM (Goosse et al., 2010). This simulation includes an ocean general
157	circulation model (3×3 degree and 20 vertical levels), a dynamic thermodynamic sea-ice model,
158	a quasi-geostrophic T21 atmospheric model, as well as a land surface scheme and a vegetation
159	model (VECODE). This model is forced by transient changes in orbital parameters (Berger,
160	1978), greenhouse gases (Köhler et al., 2017), northern hemispheric ice-sheet, and associated
161	albedo (Abe-Ouchi et al., 2007). The experiment starts at MIS 5e (Tzedakis et al., 2018) and was
162	integrated forward in time until 80 ka, to investigate the impact of changes in boundary
163	conditions on climate across MIS 5a.
164	3. Results

165 <u>3.1. U-Th data and age model</u>

166	Detailed U-Th isotopic and concentration data and dating results of Observatoire stalagmite
167	OV12-1 and 12-5 are given in Table S1. Stalagmite OV12-1 has 238 U content of 0.4–0.7 × 10 ⁻⁶
168	g/g and 232 Th context of 10–2200 × 10 ⁻⁹ g/g. Stalagmite OV12-5 features high 238 U contents of
169	$1.5-8.5 \times 10^{-6}$ g/g and low ²³² Th contents of $0.01-2.1 \times 10^{-9}$ g/g. The uncertainties of corrected
170	^{230}Th dates are from \pm 368 to \pm 597 years on OV12-1 and from \pm 19 to \pm 180 years on OV12-5.
171	The dates are in stratigraphic order except for one outlier on OV12-5 at 136 mm (~82.7 ka) from
172	the top. The uncertainties of StalAge model range from \pm 277 to \pm 1723 years (average \pm 486
173	years) on OV12-1 (Fig. S1a) and \pm 10 to \pm 176 years (average \pm 48 years) on OV12-5 (Fig. S1b).
174	Stalagmite OV12-1 and OV12-5 deposited from 88.75 ± 0.4 to 81.96 ± 1.7 ka and 83.6 ± 0.2 to
175	80.3 ± 0.1 ka, respectively. The average growth rate is 56 μ m/yr for OV12-1 and 54 μ m/yr for
176	OV12-5. No noticeable hiatus can be distinguished with the current age models (Fig. S1).
177	<u>3.2. Stalagmite δ^{18}O and δ^{13}C time series</u>
177 178	<u>3.2. Stalagmite δ^{18}O and δ^{13}C time series</u> Results of stalagmite OV12-1 and 12-5 δ^{18} O and δ^{13} C values are given in Table S2. The
178	Results of stalagmite OV12-1 and 12-5 δ^{18} O and δ^{13} C values are given in Table S2. The
178 179	Results of stalagmite OV12-1 and 12-5 δ^{18} O and δ^{13} C values are given in Table S2. The StalAge model reveals an average temporal resolution of 28 years for each stable isotope data
178 179 180	Results of stalagmite OV12-1 and 12-5 δ^{18} O and δ^{13} C values are given in Table S2. The StalAge model reveals an average temporal resolution of 28 years for each stable isotope data point on OV12-1 and 5 years on OV12-5. The isotope series of OV12-1 and OV12-5 cover MIS
178 179 180 181	Results of stalagmite OV12-1 and 12-5 δ^{18} O and δ^{13} C values are given in Table S2. The StalAge model reveals an average temporal resolution of 28 years for each stable isotope data point on OV12-1 and 5 years on OV12-5. The isotope series of OV12-1 and OV12-5 cover MIS 5b-5a and overlap from 83.7–81.7 ka. The δ^{18} O values range from -6.5 to -3.6‰ on OV12-1 and
178 179 180 181 182	Results of stalagmite OV12-1 and 12-5 δ^{18} O and δ^{13} C values are given in Table S2. The StalAge model reveals an average temporal resolution of 28 years for each stable isotope data point on OV12-1 and 5 years on OV12-5. The isotope series of OV12-1 and OV12-5 cover MIS 5b-5a and overlap from 83.7–81.7 ka. The δ^{18} O values range from -6.5 to -3.6‰ on OV12-1 and from -4.6 to -2.8‰ on OV12-5 (Fig. 4a). OV12-1 δ^{18} O display millennial fluctuations with
178 179 180 181 182 183	Results of stalagmite OV12-1 and 12-5 δ^{18} O and δ^{13} C values are given in Table S2. The StalAge model reveals an average temporal resolution of 28 years for each stable isotope data point on OV12-1 and 5 years on OV12-5. The isotope series of OV12-1 and OV12-5 cover MIS 5b-5a and overlap from 83.7–81.7 ka. The δ^{18} O values range from -6.5 to -3.6‰ on OV12-1 and from -4.6 to -2.8‰ on OV12-5 (Fig. 4a). OV12-1 δ^{18} O display millennial fluctuations with relatively high values of -3,8‰ centered at 87 ± 0.4 ka. OV12-5 δ^{18} O record shows a 1.2‰
178 179 180 181 182 183 184	Results of stalagmite OV12-1 and 12-5 δ^{18} O and δ^{13} C values are given in Table S2. The StalAge model reveals an average temporal resolution of 28 years for each stable isotope data point on OV12-1 and 5 years on OV12-5. The isotope series of OV12-1 and OV12-5 cover MIS 5b-5a and overlap from 83.7–81.7 ka. The δ^{18} O values range from -6.5 to -3.6‰ on OV12-1 and from -4.6 to -2.8‰ on OV12-5 (Fig. 4a). OV12-1 δ^{18} O display millennial fluctuations with relatively high values of -3,8‰ centered at 87 ± 0.4 ka. OV12-5 δ^{18} O record shows a 1.2‰ increase from -4.6 to -3.4‰ between 83.5 ± 0.1 and 82.9 ± 0.1 ka, a 0.7‰ decrease from 82.9 ±

188	OV12-1 δ^{13} C data range from -10.1 to -8.1‰ and OV12-5 δ^{13} C from -7.6 to -6.4‰ (Fig.
189	4b). OV12-1 δ^{13} C record reveals relative positive values of average -8.8‰ from 88.8 ± 0.4 to
190	85.6 ± 0.3 ka and relative negative values of average of -9.7‰ from 84.0 ± 0.5 to 82.0 ± 1.7 ka.
191	Both δ^{13} C records are characterized by clear multi-centennial timescale variability.
192	We adopted the method described by Fohlmeister et al. (2012) to combine the OV12-1 and
193	OV12-5 stalagmite records. OV12-1 was tuned to the OV12-5 δ^{18} O record, at a 95% confidence
194	level (Fig. 4a). The OV12-1 δ^{13} C record using the δ^{18} O-tuned age is shown in Fig. 4b. The
195	tuning method utilizes a Monte Carlo approach to optimize the correlation between the two
196	series.
197	3.3. Climate simulations
198	Simulated AMOC strengths are presented in a six thousand year-long window at 86-80 ka
199	in Figure 5b. The modelled regional precipitation series on the [42–46 °N, 5–10 °E] sector is
200	plotted in Figure 5c and simulated Greenland temperature record in Figure 5a. The two records
201	(Fig. 5b and c) show that multi-centennial regional hydrological changes in Monaco are
202	synchronous with those of AMOC strength in the North Atlantic. Atmosphere pressure field and
203	wind field anomalies from two 200 year-long intervals with weak AMOC and with strong
204	AMOC are illustrated in Figures 5d and e.
205	4. Discussion
206	4.1. Tests for stalagmite isotopic equilibrium conditions
207	Factors affecting isotopic compositions in stalagmites depend on a variety of isotopic
208	fractionation processes during rainfall condensation and water infiltration in karst systems
209	(McDermott, 2004). Unexpected kinetic effects that are usually associated with degassing during
210	carbonate precipitation could bias the isotope signals from the climatic imprint. The Hendy test

211	(Hendy, 1971) and duplication test (Dorale and Liu, 2009) have been widely used for evaluating
212	isotopic equilibrium. The results of the Hendy tests in this study all show a 1-sigma variations of
213	less than \pm 0.13‰ for $\delta^{18}O$ (Fig. S2a) and \pm 0.16‰ for $\delta^{13}C$ (Fig. S2b). On these layers, the
214	absolute differences between the isotopic values, $\delta^{18}O$ and $\delta^{13}C$, at $\pm 2 \text{ mm}$ and center range
215	from 0.01 to 0.16‰, except for one layer at 178 mm (OV12-5), which has a difference of 0.30‰
216	for δ^{18} O and 0.39‰ for δ^{13} C. The standard deviations of all differences to center for all layers
217	are \pm 0.09‰ for δ^{18} O and \pm 0.10‰ for δ^{13} C. Considering that the measurement external errors of
218	$\delta^{18}O$ and $\delta^{13}C$ are \pm 0.12‰ and \pm 0.06‰, respectively, the results suggest that kinetic
219	fractionation is insignificant at an interval of ± 2 mm from the layer center.
220	Good agreement of concurrent variations between contemporaneous stalagmite OV12-1 and
221	OV12-5 δ^{18} O records during 83.7–81.7 ka satisfy a sound duplication test (Dorale and Liu,
222	2009). The agreement indicates little kinetic effect on $\delta^{18}O$ data. An observed $\delta^{18}O$ offset of -1‰
223	of calcitic OV12-1 is observed from aragonitic OV12-5. This offset can be attributed to different
224	fractionation of 0.6–1.4‰ (Lachniet, 2009) between the calcite-water and aragonite-water
225	system. The OV12-1 δ^{13} C values are 2.5‰ lower than those of OV12-5. This difference is
226	compatible with reported calcite-aragonite offsets of between 1.1 and 2.3‰ (Romanek et al.,
227	1992; Fohlmeister et al., 2018). The similarity of both δ^{13} C records suggests that the δ^{13} C time
228	series captures environmental signals. In summary, the duplication between isotope records in
229	OV12-1 and OV12-5 suggests an insignificant kinetic effect and implies that isotopic variations
230	are mainly of environmental origin.
231	<u>4.2 Climatic significance of δ^{18}O and δ^{13}C</u>
232	Mediterranean stalagmite δ^{18} O could be controlled by various factors, such as dripwater

 δ^{18} O, temperature, precipitation amount, and moisture source (e.g. Bar-Matthews et al., 1996;

234	Mangini et al., 2005; Fairchild et al., 2006; Lachniet, 2009). Precipitation $\delta^{18}O(\delta^{18}O_p)$ mainly
235	governs dripwater δ^{18} O values that are eventually registered in the stalagmite. Based on modern
236	observed precipitation data from Monaco (AD 1999-2016, GNIP-IAEA), the temperature effect
237	on modern monthly $\delta^{18}O_p$ data is $0.30 \pm 0.10\%$ C (2 σ , $r = 0.42$, $n = 177$, $p < 0.01$) (Fig. S3a).
238	This gradient is largely counterbalanced by the temperature-dependence fractionation of \sim –
239	0.23‰ /°C (O'Neil et al., 1969). Considering estimated marine temperature changes of ~3 °C
240	between 87.5 and 77.5 ka (Drysdale et al., 2020), the net temperature effect on speleothem $\delta^{18}O$
241	is only ~0.1‰ and negligible. Studies in the Mediterranean (Bar-Matthews and Ayalon, 2011;
242	Domínguez-Villar et al., 2017; Baldini et al., 2019) also consider the regional temperature effect
243	on Mediterranean stalagmite δ^{18} O to be negligible.
244	The amount effect, which is a negative correlation between $\delta^{18}O_p$ and rainfall amount due to
245	vapor-water δ^{18} O fractionation in air masses, is one of the key factors that control Mediterranean
246	stalagmite δ^{18} O (Ruan et al., 2016; Columbu et al., 2019, 2020; Regattieri et al., 2019; Thatcher
247	et al., 2020). Monthly modern precipitation data (1999-2016 AD, GNIP-IAEA) indicate average
248	values of $-2.4 \pm 0.8\%$ per 100 mm/month precipitation (2σ , $r = 0.40$, $n = 186$, $p < 0.01$) (Fig.
249	S3b), consistent with a simulated amount effect of $-2.0 \pm 0.6\%$ per 100 mm/month (Bard et al.,
250	2002) and regional mean values of $-1.6 \pm 0.2\%$ per 100 mm/month in the western
251	Mediterranean (Bard et al., 2002).
252	Precipitation originating from the Mediterranean region displays more positive δ^{18} O values
253	of -4.62‰ (weighted mean) than from the Atlantic (-8.48‰) (Celle-Jeanton et al., 2001).
254	Proportional changes of the moisture sourced from the two regions could alter $\delta^{18}O_p$. As
255	Observatoire cave is located < 100 m from the coast, it receives Mediterranean-sourced moisture,
256	and the "source effect" could be important on Observatoire stalagmite isotope records. While it

257	is difficult to track moisture sources during MIS 5b–5a, modern Monaco precipitation is sourced
258	primarily from the Atlantic, with minor Mediterranean or mixed sources (Columbu et al., 2019,
259	2020). Significant Mediterranean-sourced moisture can, however, be observed along with large
260	ice-sheets (Merz et al., 2015; Drysdale et al., 2009). For example, the presence of the Laurentide
261	ice-sheet could disturb Rossby wave configuration and push the region where the eddies form
262	equatorially (Merz et al., 2015; Ludwig et al., 2016), shifting westerly tracks towards the south
263	and increasing Mediterranean-sourced moisture at Monaco (Luetscher et al., 2015). Strong
264	AMOC, usually observed in warm periods, can lead to high moisture transport from the Atlantic
265	into the Mediterranean (Sanchez Goni et al., 1999), seen as relatively negative Mediterranean
266	stalagmite δ^{18} O (Drysdale et al., 2009; Dumitru et al., 2018). Intense vapor advection and high
267	efficiency of Atlantic moisture transport can accompany strong westerly winds and high rainfall
268	in Monaco, modulating $\delta^{18}O_p$ in a negative way. Observatoire stalagmite $\delta^{18}O$ can, therefore, be
269	considered as a qualitative indicator of the strength of the westerlies at this region, with strong
270	westerlies associated with intense precipitation and a high proportion of Atlantic-sourced
271	moisture corresponding to low δ^{18} O, and <i>vice versa</i> .
272	The source of carbon for stalagmites is soil CO ₂ , mainly governed by plant roots'
273	respiration and organic matter decomposition. The roots form carbonic acid in contact with
274	water, which dissolves cave host-rock (e.g., Columbu et al., 2018). Pedogenic carbonate $\delta^{13}C$
275	values are related to surrounding vegetation (McDermott, 2004), such as C3 and C4 plants. The
276	respective aragonitic OV12-1 and calcitic OV12-5 $\delta^{13}C$ values of -8 to -10.4‰ and -7.6 to -6.5‰
277	are within the predicted stalagmite δ^{13} C range of -14 to -6‰ dominated by C3 type vegetation
278	(McDermott, 2004), similar to the plants in Monaco today (Mediterranean bush). C3 plants
279	dominated the land surface in the Mediterranean region during both glacial and interglacial

280	periods (Columbu et al., 2020), and stalagmite δ^{13} C during MIS 5b-5a was not dominated by
281	vegetation shifts between C4 and C3 plants. OV12-5 δ^{13} C variations are mainly governed by soil
282	microbial activity and/or vegetation density (Columbu et al., 2019, 2020), both affected by
283	regional alternation of wet/warm or dry/cold conditions in the Mediterranean. High soil
284	microbial activity and dense vegetation can lead to negative stalagmite δ^{13} C values.
285	Prior carbonate precipitation (PCP), a process of progressive CO ₂ degassing and carbonate
286	formation in the percolation pathway, can also influence stalagmite $\delta^{13}C$ (Fairchild et al., 2000).
287	In wet (dry) conditions with high (low) precipitation, diminished (enhanced) CO ₂ degassing and
288	short (long) water residence time during the pathway disfavor (favor) the formation of PCP, and
289	then lower (elevate) δ^{13} C in dripwater. Accordingly, multi-centennial δ^{13} C variability in
290	Observatoire stalagmite could mainly reflect precipitation changes and related bioproductivity.
291	Low (high) stalagmite δ^{13} C values reflect high (low) precipitation or bioproductivity.
292	Increasing rainfall can lower $\delta^{18}O$ by the amount effect and $\delta^{13}C$ by increasing soil moisture
293	content and soil respiration rates or by reducing PCP, resulting in a positive correlation of $\delta^{13}C$
294	and δ^{18} O. OV12-5 δ^{13} C data express a degree of correlation with δ^{18} O values ($r = 0.48$, $n = 710$,
295	$p < 0.05$), supporting our argument that stalagmite δ^{18} O and δ^{13} C reflect precipitation changes.
296	General similarity of multi-centennial variations between records of carbon and oxygen isotopes
297	on OV12-5 (Fig. S4a and b) and uranium concentration (Fig. S4c) could further support this
298	argument. Uranium is easily leached out of bedrock and the high content in the stalagmite
299	suggests enhanced water leaching associated with increased precipitation. Initial δ^{234} U
300	$(\delta^{234}U_{initial})$ (Fig. S4d) and growth rate (Fig. S4e) can sometimes be used to infer hydroclimate
301	changes (e.g., Columbu et al., 2020). In Observatoire cave, however, $\delta^{234}U_{initial}$ and growth rate
302	are distinctively different from C/O isotopic time series (Fig. S4a, b, d and e), indicating

additional complicated effects from changing redox conditions, percolation pathway on both, and possibly growth rate on δ^{234} U (Zhou et al., 2005, Day and Henderson, 2011).

4.3. Circum-Mediterranean climate patterns during MIS 5b-5a

306	Over the entire MIS 5 period, MIS 5b was notable as a cold period with minimum
307	temperatures anchored around 87.8 ± 0.4 ka (NorthGRIP-Members, 2004; Lisiecki and Raymo,
308	2005). MIS 5b ended at 84.7 ± 0.4 ka, when NH summer insolation reached a maximum (Fig.
309	1b; Laskar, 2011; NorthGRIP-Members, 2004). At 84.7 \pm 0.4 ka, Greenland ice core δ^{18} O
310	feature a positive excursion (Fig. 1a), suggesting warming in the North Atlantic, concurrent with
311	Iberian warming (Fig. 1c). In line with positive δ^{18} O shifts in the NALPS stalagmite series at
312	85.0 ± 0.4 ka (Fig. 1d), these geological proxy records confirm large-scale warming over the
313	Atlantic-European sector during the transition from MIS 5b to 5a. During this transition, 87–85
314	ka, Observatoire stalagmite δ^{18} O decreased (Fig. 4a), along with δ^{13} C (Fig. 4b), suggesting
315	increased precipitation at Monaco, similar to Portugal (Fig. 4c; Denniston et al., 2018), Spain
316	(Fig. 4d; Budsky et al., 2019), Sardinia (Fig. 4e; Columbu et al., 2019) and southern Italy (Fig.
317	4f; Columbu et al., 2020), all with negative shifts in stalagmite δ^{18} O and δ^{13} C. The consistency
318	suggests that westerly winds were enhanced in the Mediterranean at the onset of MIS 5a
319	(Denniston et al., 2018; Budsky et al., 2019; Columbu et al., 2019, 2020). The increasing water
320	budget in the Mediterranean realm and the concurrent strengthening of the African monsoon, and
321	sea-level rise, may have been responsible for Sapropel event 3 (S3, 86-81 ka; Rohling et al.,
322	2015). Increased ¹⁸ O-depleted freshwater input into the Mediterranean region is manifest as a
323	negative δ^{18} O shift in Israel speleothems (Fig. 4g) and marine planktonic foraminifera from core
324	LC21 (Fig. 4g; Grant et al., 2012; Rohling et al., 2015).

325	From the onset of MIS 5a, Portugal (Fig. 4c; Denniston et al., 2018) and Spanish (Fig. 4d;
326	Budsky et al., 2019) stalagmite records both show relatively stable δ^{13} C values until the end of
327	S3 at 81 ka. Sardinia stalagmite δ^{18} O (Fig. 4e; Columbu et al., 2019) display a persistent value of
328	\sim -4.7‰, while southern Italy stalagmite $\delta^{18}O$ (Fig. 4f; Columbu et al., 2020) show a depletion of
329	\sim 1‰. Taken together, these records suggest that strong westerly winds may have prevailed
330	during the whole of S3. These climate patterns are consistent with the relatively low $\delta^{13}C$ values
331	in OV12-5, as compared with those during MIS 5b (Fig. 4b).
332	The millennial increasing trend of ~1‰ in the OV12-5 δ^{18} O record from 83.5–80.5 ka could
333	be attributable to increasing Mediterranean seawater-sourced δ^{18} O. This agreement is supported
334	by a $\sim 0.8\%$ enrichment in $\delta^{18}O_{pf}$ of a Mediterranean sediment core, LC21, in Figure 6g (Bar-
335	Matthews et al., 2003; Grant et al., 2012), as the concurrent decrease of NHSI led to a weakened
336	African monsoon that reduced the proportion of freshwater with depleted- ¹⁸ O in the
337	Mediterranean Sea at the end of S3 (Rohling et al., 2015). Another possibility is an increase in
338	Mediterranean-sourced moisture at the Monaco cave when the NHSI shifted the intertropical
339	convergent zone southward, promoting more southerly water advections in southern Europe
340	(Vanghi et al., 2018; Columbu et al., 2019)
341	4.4. Multi-centennial dry events of early MIS 5a
342	Both OV12-5 δ^{18} O and δ^{13} C series are characterized by four concurrent multi-centennial
343	high-value intervals, centered at 83.1 ± 0.1 , 82.4 ± 0.1 , 81.6 ± 0.1 , and 80.7 ± 0.1 ka (Fig. 6b,
344	events i to iv). These events show multi-centennial dry conditions at MIS 5a in Monaco,
345	probably caused by shifting of the westerlies. Similar drought 8.2-k and 4.2-k events in the
346	Holocene (e.g., Ait-Brahim et al., 2019; Thatcher et al., 2020) were proposed to be caused by
347	migrations of the westerlies under the changing phase of centennial North Atlantic Oscillation

348	(NAO)-like states (Hurrel, 1995). A positive NAO state can enhance both the Icelandic Low and
349	Azores High, and divert the westerlies towards northern Europe, resulting in dry climate in the
350	Mediterranean (e.g., Ait-Brahim et al., 2019). Modern instrumental rainfall data around Monaco
351	reveal a strong dipole correlation with zonal winds centered at \sim 42 and \sim 62 °N (Fig. S5),
352	suggesting that a latitudinal westerly migration could be an important factor in determining
353	precipitation patterns in Monaco. Hence, we argue that the multi-centennial dry conditions
354	recorded in OV12-5 isotopic records could be attributed to the drift of the westerlies.
355	Over centennial scales, studies have indicated that the westerlies could shift latitudinally
356	under different Atlantic Multidecadal Oscillation states (e.g., Morley et al., 2014) or NAO (e.g.,
357	Deininger et al., 2017; Ait-Brahim et al., 2019). Meltwater input in the North Atlantic and
358	Atlantic oceanic circulation changes could also alter westerly trajectories that penetrate into
359	Europe (e.g., Wassenburg et al., 2016). During MIS 5a, some ice-sheet remnants still covered
360	North America, Greenland, and northern Europe (Batchelor et al., 2019). The meltwater input
361	from ice-sheets in the North Atlantic and associated AMOC variations (e.g., Ait-Brahim et al.,
362	2019) could contribute to the Monaco stalagmite-inferred dry events during the early MIS 5a
363	(Fig. 5a).
364	4.5. Connecting the multi-centennial dry events to Atlantic Ocean circulation
365	The LOVECLIM simulation in Figure 5a-c features multi-centennial scale AMOC
366	reductions centered at 85.2, 84.5, 83.5, and 82.6 ka (Fig. 5b) associated with relatively cold
367	conditions in Greenland (Fig. 5a) and dry conditions in southern Europe ([42-46°N, 5-10°E], Fig.
368	5c). The duration and frequency of multicontinental dry conditions observed in our simulation
369	(Fig. 5c) are similar to those inferred from Observatoire stalagmite $\delta^{18}O$ and $\delta^{13}C$ records (Fig.
370	6b). One simulated cold period in the North Atlantic and dry phase in southern Europe centered

at 83.5 ka generally matches the one recorded in marine sediment cores and stalagmite records(Fig. 6b-d).

373	Our model reveals an AMOC slowdown can trigger a deepened Icelandic Low and
374	enhanced the Azores High in winter (December-February; Fig. 5d), as seen in Tzedakis et al
375	(2018). Simulated winter (December-February) zonal winds at 800 mb over the Atlantic basin
376	[60°W-0] (Fig. 5d) reveal that the westerlies migrated slightly poleward when AMOC was weak.
377	An enhanced Azores High connecting high pressures at Barents Sea is also observed (Fig. 5d).
378	This atmospheric configuration could weaken the westerlies with moisture blowing into the
379	northern Mediterranean region and most of mainland Europe (Ionita et al., 2016), as evidenced
380	by negative (westward) wind anomalies at 45–55 °N over Europe shown in our simulation (Fig.
381	5d).
382	Two cold periods inferred from low Globigerinoides ruber abundances of the marine
383	sedimentary core ODP 963 in the central Mediterranean at 83.5–82.5 ka and 81.6–81.1 ka,
384	defined by Sprovieri et al. (2006) (orange intervals in Fig. 6c), match dry events ii and iv
385	observed in Observatoire records (Fig. 6b). These two events are also synchronous with cold
386	periods identified in the western Atlantic (Heusser and Oppo, 2003) and recorded in Greenland
387	ice cores (Fig. 6a) (Kindler et al., 2014). The cooling events in the high-latitude North Atlantic
388	and arid events in southern Europe could be attributable to periods with weakened AMOC. A
389	weakened AMOC could also explain concurrent relatively high Ca/Sr ratios in marine cores of
390	U1302 and U1303, which are associated with enhanced meltwater input and detrital carbonate in
391	the Atlantic (Fig. 6d; Channell et al., 2012). Similar to the Holocene and the last glacial cycle,
392	these AMOC slowdowns are not necessarily associated with ice-rafted detrital (IRD) events (Air-
393	Brahim et al., 2019; Channell et al., 2012). Indeed, only one IRD event was registered in marine

394	core MD99-2304 from the Nordic Sea (Fig. 6e; Risebrobakken et al., 2005) with high values at
395	83.6-82.8 ka and no other IRD events were discovered so far in the rest of MIS 5a.
396	Stalagmite-inferred droughts i and iii (Fig. 6b) was not captured by marine records,
397	probably attributable to relatively low temporal resolution and chronology uncertainty. They
398	could be still induced by centennial-scale intrinsic AMOC variability. Previous studies suggest
399	that the triggering of internally generated AMOC could be initiated by stochastic atmospheric
400	forcing (Drijfhout et al., 2013; Kleppin et al., 2015), with enhanced atmospheric blocking over
401	the eastern subpolar gyre inducing a southward progression of the sea-ice margin. Another
402	possible process is linked to stochastic changes in sea ice (Friedrich et al., 2010). Sea ice shifts
403	that cover a large portion of the sinking region could cause a reduction in the strength of
404	overturning. For example, Yin et al. (2021) highlighted a major centennial-scale AMOC
405	periodicity induced by the interaction between sea ice and ocean circulation. AMOC can be
406	weakened when sea ice in Nordic Sea increases and impedes overturning, as the Nordic Sea is
407	one of the major sinking areas for AMOC. Once AMOC slows, ocean heat accumulates in the
408	subsurface seawater and the heat further elevates sea temperature. As surface waters warm, sea
409	ice in the Nordic Sea could melt again, increasing overturning.
410	4.6. Other possible forcings for centennial Monaco hydroclimate changes
411	Model simulations show that AMOC slowdowns lead to distinct air temperature drops over
412	Greenland (Fig. 5a and b). However, low Greenland temperature is observed at events ii and iv,
413	but only slightly observed at drought event i and obscure during event iii (Fig. 6a and b). We
414	argue that centennial NAO-state variations could also induce low precipitation in southern
415	Europe in addition to the occurrence of AMOC slowdown. Ait Brahim et al. (2019) proposed
416	that a positive-NAO-like condition lead to a northward shift of the westerlies and centennial-

417 scale dry conditions in western and northern Mediterranean regions in the Holocene. The NAO-418 correlated 100s-yr dry events are also observed since the middle Holocene in stalagmite δ^{18} O 419 records from Bàsura cave in northern Italy (Hu et al., 2022), where is located in the same climate 420 territory of Observatoire cave in Monaco. The evidence supports that change in NAO phase 421 could be one of forcings to cause multi-centennial arid intervals at MIS 5a expressed in Figure 422 6b.

Spectral analyses of Observatoire δ^{18} O and δ^{13} C records (Fig. 7) show several significant 423 multi-decadal to multi-centennial periodicities. A 210-year periodicity is revealed in both $\delta^{18}O$ 424 (Fig. 7a) and δ^{13} C (Fig. 7b) above the 90% and 80% confidence levels, respectively. This 425 bicentennial cycle is close to the De Vries-Suess 210-year solar cycle (Suess, 1980) and was not 426 observed in existing MIS 5a proxy records. Previous studies have revealed the similar impact of 427 solar activity on the regional Holocene hydroclimate in the western Mediterranean (e.g., Frisia et 428 al., 2003; Scholz et al., 2012; Smith et al., 2016; Ait-Brahim et al., 2018, 2019). For example, the 429 210-year periodicity is observed in the Holocene stalagmite δ^{18} O record from northern Morocco 430 (Ait-Brahim et al., 2019). During solar minima, an enhanced blocking frequency at Greenland 431 could shift the westerly trajectory towards the Mediterranean region, resulting in more 432 precipitation in the western Mediterranean (Ait-Brahim et al., 2019). The downward-propagation 433 of the solar signal from the stratosphere to the surface induces a southward shift of the northern 434 subtropical jet and a decrease in temperature in northern high latitudes (Bond et al., 2001; 435 Kodera, 2002; Thiéblemont et al., 2015; Yukimoto et al., 2017). Our stalagmite records suggest 436 that centennial-scale hydroclimate oscillations at MIS 5a in Monaco could also be influenced by 437 solar activity (Ait-Brahim et al., 2019), as the case in the Holocene. 438

439 **5.** Conclusions

440	We present stalagmite δ^{18} O and δ^{13} C-inferred precipitation records from 88.7 ± 0.4 to 80.3
441	\pm 0.1 ka covering parts of MIS 5b to 5a from Observatoire cave, Monaco, southern Europe. The
442	inferred precipitation record features four multi-centennial arid events during MIS 5a, suggesting
443	that the westerlies moved away from Monaco. New transient simulation suggests that AMOC
444	slowdowns can divert the westerlies from the Mediterranean region, which would result in
445	stalagmite-inferred dry conditions in Monaco. A positive NAO-like scenario is also one possible
446	forcing. A bicentennial periodicity revealed in Observatoire isotope records highlight the
447	potential of additional solar forcing on Mediterranean hydroclimate during MIS 5a. Our findings
448	provide a clue for future climate prediction as the AMOC was observed to slow down over the
449	past decade (Smeed et al., 2018).
450	
451	Acknowledgments: We would like to deeply thank G.S. Burr of the Research Center for Future
451 452	Acknowledgments: We would like to deeply thank G.S. Burr of the Research Center for Future Earth, National Taiwan University, for his constructive suggestions. We are thankful for the
452	Earth, National Taiwan University, for his constructive suggestions. We are thankful for the
452 453	Earth, National Taiwan University, for his constructive suggestions. We are thankful for the financial support provided by grants from the Science Vanguard Research Program of the Ministry
452 453 454	Earth, National Taiwan University, for his constructive suggestions. We are thankful for the financial support provided by grants from the Science Vanguard Research Program of the Ministry of Science and Technology, Taiwan, ROC (110-2123-M-002-009), the Higher Education Sprout
452 453 454 455	Earth, National Taiwan University, for his constructive suggestions. We are thankful for the financial support provided by grants from the Science Vanguard Research Program of the Ministry of Science and Technology, Taiwan, ROC (110-2123-M-002-009), the Higher Education Sprout Project of the Ministry of Education, Taiwan, ROC (110L901001 and 110L8907), and the National
452 453 454 455 456	Earth, National Taiwan University, for his constructive suggestions. We are thankful for the financial support provided by grants from the Science Vanguard Research Program of the Ministry of Science and Technology, Taiwan, ROC (110-2123-M-002-009), the Higher Education Sprout Project of the Ministry of Education, Taiwan, ROC (110L901001 and 110L8907), and the National Taiwan University (109L8926). We are also grateful the Government of Monaco and the Museum
452 453 454 455 456 457	Earth, National Taiwan University, for his constructive suggestions. We are thankful for the financial support provided by grants from the Science Vanguard Research Program of the Ministry of Science and Technology, Taiwan, ROC (110-2123-M-002-009), the Higher Education Sprout Project of the Ministry of Education, Taiwan, ROC (110L901001 and 110L8907), and the National Taiwan University (109L8926). We are also grateful the Government of Monaco and the Museum of Prehistoric Anthropology of Monaco for the sample collections. L.M. acknowledges support
452 453 454 455 456 457 458	Earth, National Taiwan University, for his constructive suggestions. We are thankful for the financial support provided by grants from the Science Vanguard Research Program of the Ministry of Science and Technology, Taiwan, ROC (110-2123-M-002-009), the Higher Education Sprout Project of the Ministry of Education, Taiwan, ROC (110L901001 and 110L8907), and the National Taiwan University (109L8926). We are also grateful the Government of Monaco and the Museum of Prehistoric Anthropology of Monaco for the sample collections. L.M. acknowledges support from the Australian Research Council, grant FT180100606.
452 453 454 455 456 457 458 459	Earth, National Taiwan University, for his constructive suggestions. We are thankful for the financial support provided by grants from the Science Vanguard Research Program of the Ministry of Science and Technology, Taiwan, ROC (110-2123-M-002-009), the Higher Education Sprout Project of the Ministry of Education, Taiwan, ROC (110L901001 and 110L8907), and the National Taiwan University (109L8926). We are also grateful the Government of Monaco and the Museum of Prehistoric Anthropology of Monaco for the sample collections. L.M. acknowledges support from the Australian Research Council, grant FT180100606. Author contributions: CC.S. directed this research. CC.S., YC.C. and HM.H
452 453 454 455 456 457 458 459 460	Earth, National Taiwan University, for his constructive suggestions. We are thankful for the financial support provided by grants from the Science Vanguard Research Program of the Ministry of Science and Technology, Taiwan, ROC (110-2123-M-002-009), the Higher Education Sprout Project of the Ministry of Education, Taiwan, ROC (110L901001 and 110L8907), and the National Taiwan University (109L8926). We are also grateful the Government of Monaco and the Museum of Prehistoric Anthropology of Monaco for the sample collections. L.M. acknowledges support from the Australian Research Council, grant FT180100606. Author contributions: CC.S. directed this research. CC.S., YC.C. and HM.H conceived the project. CC.S., V.M., P.V., P.S., E.RN. and A.M. conducted field surveys and
452 453 454 455 456 457 458 459 460 461	 Earth, National Taiwan University, for his constructive suggestions. We are thankful for the financial support provided by grants from the Science Vanguard Research Program of the Ministry of Science and Technology, Taiwan, ROC (110-2123-M-002-009), the Higher Education Sprout Project of the Ministry of Education, Taiwan, ROC (110L901001 and 110L8907), and the National Taiwan University (109L8926). We are also grateful the Government of Monaco and the Museum of Prehistoric Anthropology of Monaco for the sample collections. L.M. acknowledges support from the Australian Research Council, grant FT180100606. Author contributions: CC.S. directed this research. CC.S., YC.C. and HM.H conceived the project. CC.S., V.M., P.V., P.S., E.RN. and A.M. conducted field surveys and collected stalagmites. YC.C. and HM.H. conducted subsample preparation. YC.C. and H

465 to manuscript completion.

466

Competing interests: Authors declare no competing interests.

468 **Reference**

- Abe-Ouchi, A., Segawa, T., Saito, F., 2007. Climatic conditions for modelling the Northern
 Hemisphere ice sheets throughout the ice age cycle. Clim. Past 3, 423-438.
- Ait Brahim, Y., Wassenburg, J. A., Sha, L., Cruz, F.W., Deininger, M., Sifeddine, A., Bouchaou,
 L., Spötl, C., Edwards, R.L., Cheng, H. 2019. North Atlantic ice-rafting, ocean and
 atmospheric circulation during the Holocene: Insights from western Mediterranean
 speleothems. Geophys. Res. Lett. 46, 7614–7623.
- Ait Brahim, Y., Wassenburg, J.A., Cruz, F.W., Sifeddine, A., Scholz, D., Bouchaou, L., Dassié,
 E.P., Jochum, K.P., Edwards, R.L., Cheng, H., 2018. Multi-decadal to centennial hydroclimate variability and linkage to solar forcing in the Western Mediterranean during the last 1000 years. Sci. Rep. 8, 1–8.
- Allen, J.R., Huntley, B., 2009. Last Interglacial palaeovegetation, palaeoenvironments and chronology: A new record from Lago Grande di Monticchio, southern Italy. Quat. Sci. Rev. 28, 1521–1538.
- Baldini, L.M., Baldini, J.U., McDermott, F., Arias, P., Cueto, M., Fairchild, I.J., Hoffmann. D.L.,
 Mattey, D.P., Müller, W., Nita, D.C., Ontañón, R., Garciá-Moncó, C., Richards, D.A., 2019.
 North Iberian temperature and rainfall seasonality over the Younger Dryas and Holocene.
 Quat. Sci. Rev. 226, 105998.
- Bard, E., Delaygue, G., Rostek, F., Antonioli, F., Silenzi, S., Schrag, D.P., 2002. Hydrological
 conditions over the western Mediterranean basin during the deposition of the cold Sapropel
 6 (ca. 175 kyr BP). Earth Planet. Sci. Lett. 202, 481–494.
- Bar-Matthews, M., Ayalon, A., Matthews, A., Sass, E., Halicz, L.,1996. Carbon and oxygen isotope study of the active water-carbonate system in a karstic Mediterranean cave:
 Implications for paleoclimate research in semiarid regions. Geochim. Cosmochim. Acta 60, 337-347.
- Bar-Matthews, M., Ayalon, A., Gilmour, M., Matthews, A., Hawkesworth, C. J., 2003. Sea–land
 oxygen isotopic relationships from planktonic foraminifera and speleothems in the Eastern
 Mediterranean region and their implication for paleorainfall during interglacial intervals.
 Geochim. Cosmochim. Acta 67, 3181–3199.
- Bar-Matthews, M., Ayalon, A., 2011. Mid-Holocene climate variations revealed by high resolution speleothem records from Soreq Cave, Israel and their correlation with cultural
 changes. Holocene 21, 163-171.
- Batchelor, C. L., Margold, M., Krapp, M., Murton, D. K., Dalton, A. S., Gibbard, P. L., Stokes, C.
 R., Murton, J. B., & Manica, A. 2019. The configuration of Northern Hemisphere ice sheets
 through the Quaternary. Nat. Commun. 10, 1–10.
- Beck, H. E., Zimmermann, N. E., McVicar, T. R., Vergopolan, N., Berg, A., Wood, E. F. 2018.
 Present and future köppen-geiger climate classification maps at 1-km resolution. Sci. Rep. 5, 180214.
- Berger, A.L., 1978. Long-term variations of caloric insolation resulting from the earth's orbital
 elements1. Quat. Res. 9,139-167.
- Boch, R., Cheng, H., Spötl, C., Edwards, R. L., Wang, X., Häuselmann, P., 2011. NALPS: A
 precisely dated European climate record 120-60 ka. Clim. Past, 7, 1247–1259.

- Bond, G., Kromer, B., Beer, J., Muscheler, R., Evans, M.N., Showers, W., Hoffmann, S., LottiBond, R., Hajdas, I., Bonani, G., 2001. Persistent solar influence on North Atlantic climate
 during the Holocene. Science 294, 2130–2136.
- Budsky, A., Wassenburg, J.A., Mertz-Kraus, R., Spötl, C., Jochum, K.P., Gibert, L., Scholz, D.,
 2019. Western Mediterranean climate response to Dansgaard/Oeschger events: New insights
 from speleothem records. Geophys. Res. Lett. 46, 9042-9053.
- Celle-Jeanton, H., Travi, Y., Blavoux, B., 2001. Isotopic typology of the precipitation in the
 Western Mediterranean region at the three different time scales. Geophys. Res. Lett. 28,
 1215–1218.
- Channell, J. E. T., Hodell, D. A., Romero, O., Hillaire-Marcel, C., de Vernal, A., Stoner, J. S.,
 Mazaud, A., & Röhl, U. (2012). A 750-kyr detrital-layer stratigraphy for the North Atlantic
 (IODP Sites U1302-U1303, Orphan Knoll, Labrador Sea). Earth Planet. Sci. Lett. 317–318,
 218–230.
- Chapman, M.R., Shackleton, N.J., 1999. Global ice-volume fluctuations, North Atlantic ice-rafting
 events, and deep-ocean circulation changes between 130 and 70 ka. Geology 27, 795–798.
- Cheng, H., Edwards, R.L., Shen, C.-C., Polyak, V.J., Asmerom, Y., Woodhead, J., Hellstrom, J.,
 Wang, Y., Kong, X., Spötl, C., Wang, X., Alexander Jr, E.C., 2013. Improvements in ²³⁰Th
 dating, ²³⁰Th and ²³⁴U half-life values, and U-Th isotopic measurements by multi-collector
 inductively coupled plasma mass spectrometry. Earth Planet. Sci. Lett. 371, 82–91.
- Cheng, H., Edwards, R.L., Sinha, A., Spötl, C., Yi, L., Chen, S., Kelly, M., Kathayat, G., Wang,
 X., Li, X., Kong, X., Wang, Y., Ning, Y., Zhang, H. 2016 The Asian monsoon over the past
 640,000 years and ice age terminations. Nature, 534, 640–646.
- Columbu, A., Sauro, F., Lundberg, J., Drysdale, R., de Waele, J., 2018. Palaeoenvironmental
 changes recorded by speleothems of the southern Alps (Piani Eterni, Belluno, Italy) during
 four interglacial to glacial climate transitions. Quat. Sci. Rev. 197, 319-335.
- Columbu, A., Spötl, C., De Waele, J., Yu, T.-L., Shen, C.-C., Gázquez, F., 2019. A long record of
 MIS 7 and MIS 5 climate and environment from a western Mediterranean speleothem (SW
 Sardinia, Italy). Quat. Sci. Rev. 220, 230–243.
- Columbu, A., Chiarini, V., Spötl, C., Benazzi, S., Hellstrom, J., Cheng, H., De Waele, J., 2020.
 Speleothem record attests to stable environmental conditions during Neanderthal-modern human turnover in southern Italy. Nat. Ecol. Evol. 4, 1188–1195.
- Dansgaard, W., Johnsen, S.J., Clausen, H.B., Dahl-Jensen, D., Gundestrup, N.S., Hammer, C.U.,
 Hvidberg, C.S., Steffensen, J.P., Sveinbjörnsdottir, A.E., Jouzel, J., Bond, G., 1993. Evidence
 for general instability of past climate from a 250-kyrice-core record. Nature 364, 218-220
- 544 Day, C.C., Henderson, G.M. 2013. Controls on trace-element partitioning in cave-analogue calcite.
 545 Geochim. Cosmochim. Acta 120, 612–627.
- de Abreu, L., Shackleton, N.J., Schönfeld, J., Hall, M., Chapman, M. 2003. Millennial-scale
 oceanic climate variability off the Western Iberian margin during the last two glacial periods.
 Mar. Geol. 196, 1–20.
- 549 Deininger, M., McDermott, F., Mudelsee, M., Werner, M., Frank, N., Mangini, A. 2017. 550 Coherency of late Holocene European speleothem δ^{18} O records linked to North Atlantic 551 Ocean circulation. Clim. Dynam. 49, 595–618.

- Denniston, R.F., Houts, A.N., Asmerom, Y., Wanamaker, A.D., Haws, J.A., Polyak, V.J.,
 Thatcher, D.L., Altan-Ochir, S., Borowske, A.C., Breitenbach, S.F.M., Ummenhofer, C.C.,
 Regala, F.T., Benedetti, M.M., Bicho, N.F., 2018. A stalagmite test of North Atlantic SST
 and Iberian hydroclimate linkages over the last two glacial cycles. Clim. Past 14, 1893–1913.
- Domínguez-Villar, D., Wang, X., Krklec, K., Cheng, H., Edwards, R.L., 2017. The control of the
 tropical North Atlantic on Holocene millennial climate oscillations. Geology 45, 303-306.
- 558 Dorale, J. A., Liu, Z. 2009. Limitations of hendy test criteria in judging the paleoclimatic suitability 559 of speleothems and the need for replication. J. Cave Karst Stud. 71, 73–80.
- Drijfhout, S., Gleeson, E., Dijkstra, H.A., Livina, V., 2013. Spontaneous abrupt climate change
 due to an atmospheric blocking–sea-ice–ocean feedback in an unforced climate model
 simulation. Proc. Natl Acad. Sci. 110, 19713-19718.
- Drysdale, R.N., Zanchetta, G., Hellstrom, J.C., Fallick, A.E., Zhao, J.X., 2005. Stalagmite
 evidence for the onset of the Last Interglacial in southern Europe at 129±1 ka. Geophys. Res.
 Lett. 32, L24708.
- Drysdale, R.N., Hellstrom, J.C., Zanchetta, G., Fallick, a E., Sánchez Goñi, M.F., Couchoud, I.,
 McDonald, J., Maas, R., Lohmann, G., Isola, I., 2009. Evidence for obliquity forcing of
 glacial Termination II. Science 325, 1527–1531.
- Drysdale, R., Couchoud, I., Zanchetta, G., Isola, I., Regattieri, E., Hellstrom, J., Govin, A.,
 Tzedakis, P.C., Ireland, T., Corrick, E., Greig, A., Wong, H., Piccini, L., Holden, P.,
 Woodhead, J., 2020. Magnesium in subaqueous speleothems as a potential palaeotemperature
 proxy. Nat. Commun. 11, 1-11.
- Dumitru, O.A., Onac, B.P., Polyak, V.J., Wynn, J.G., Asmerom, Y., Fornós, J.J., 2018. Climate
 variability in the western Mediterranean between 121 and 67 ka derived from a Mallorcan
 speleothem record. Palaeogeogr. Palaeoclimatol. Palaeoecol. 506, 128-138.
- Fairchild, I.J., Borsato, A., Tooth, A.F., Frisia, S., Hawkesworth, C.J., Huang, Y., McDermott, F.,
 Spiro, B., 2000. Controls on trace element (Sr–Mg) compositions of carbonate cave waters:
 implications for speleothem climatic records. Chem. Geol. 166, 255-269.
- Fairchild, I.J., Smith, C.L., Baker, A., Fuller, L., Spötl, C., Mattey, D., McDermott, F., 2006.
 Modification and preservation of environmental signals in speleothems. Earth Sci. Rev. 75, 105-153.
- 582 Fohlmeister, J. (2012). A statistical approach to construct composite climate records of dated 583 archives. Quatern. Geochron. 14, 48–56.
- Fohlmeister, J., Arps, J., Spötl, C., Schröder-Ritzrau, A., Plessen, B., Günter, C., Frank, N., &
 Trüssel, M. (2018). Carbon and oxygen isotope fractionation in the water-calcite-aragonite
 system. Geochim. Cosmochim. Acta 235, 127–139.
- Friedrich, T., Timmermann, A., Menviel, L., Elison Timm, O., Mouchet, A., Roche, D.M., 2010.
 The mechanism behind internally generated centennial-to-millennial scale climate variability
 in an earth system model of intermediate complexity. Geosci. Model Dev. 3, 377–389.
- Frisia, S., Borsato, A., Preto, N., McDermott, F., 2003. Late Holocene annual growth in three
 Alpine stalagmites records the influence of solar activity and the North Atlantic Oscillation
 on winter climate. Earth Planet. Sci. Lett. 216, 411–424.

- García-Ruiz, J.M., López-Moreno, J.I., Vicente-Serrano, S.M., Lasanta-Martínez, T., Beguería, S.,
 2011. Mediterranean water resources in a global change scenario. Earth Sci. Rev. 105, 121 139.
- Gilli, E., 1999. Evidence of palaeoseismicity in a flowstone of the observatoire cave (Monaco).
 Geodin. Acta 12, 159–168.
- Goosse, H., Brovkin, V., Fichefet, T., Haarsma, R., Huybrechts, P., Jongma, J., Mouchet, A.,
 Selten, F., Barriat, P.-Y., Campin, J.-M., Deleersnijder, E., Driesschaert, E., Goelzer, H.,
 Janssens, I., Loutre, M.-F., Morales Maqueda, M.A., Opsteegh, T., Mathieu, P.-P.,
 Munhoven, G., Pettersson, E.J., Renssen, H., Roche, D.M., Schaeffer, M., Tartinville, B.,
 Timmermann, A., Weber, S.L., 2010. Description of the earth system model of intermediate
 complexity LOVECLIM version 1.2. Geosci. Model Dev., 3, 603–633.
- Grant, K.M., Rohling, E.J., Bar-Matthews, M., Ayalon, A., Medina-Elizalde, M., Ramsey, C.B.,
 Satow, C., Roberts, A.P., 2012. Rapid coupling between ice volume and polar temperature
 over the past 150,000 years. Nature 491, 744–747.
- Hendy, C.H., 1971. The isotopic geochemistry of speleothems-I. The calculation of the effects of
 different modes of formation on the isotopic composition of speleothems and their
 applicability as palaeoclimatic indicators. Geochim. Cosmochim. Acta 35, 801–824.
- Heusser, L., Oppo, D.W., 2003. Millennial- and orbital-scale climate variability in southeastern
 United States and in the subtropical Atlantic during Marine Isotope Stage 5: Evidence from
 pollen and isotopes in ODP Site 1059. Earth Planet. Sci. Lett. 214, 483–490.
- Hoerling, M., Eischeid, J., Perlwitz, J., Quan, X., Zhang, T., Pegion, P., 2012. On the increased
 frequency of Mediterranean drought. J. Clim. 25, 2146–2161.
- Hurrell, J. W. 1995. Decadal trends in the North Atlantic oscillation: Regional temperatures and
 precipitation. Science, 269, 676–679.
- Ionita, M., Scholz, P., Lohmann, G., Dima, M., Prange, M., 2016. Linkages between atmospheric
 blocking, sea ice export through Fram Strait and the Atlantic meridional overturning
 circulation. Sci. Rep., 6, 1-10.
- Jackson, L.C., Kahana, R., Graham, T., Ringer, M.A., Woollings, T., Mecking, J.V., Wood, R.A.,
 2015. Global and European climate impacts of a slowdown of the AMOC in a high resolution
 GCM. Clim. Dynam., 45, 3299–3316.
- Johnsen, S.J., Clausen, H.B., Dansgaard, W., Fuhrer, K., Gundestrup, N., Hammer, C.U., Iversen,
 P., Jouzel, J., Stauffer, B., Steffensen, J.P., 1992. Irregular glacial inter-stadials recorded in a
 new Greenland ice core. Nature 359, 311-313.
- Kageyama, M., Merkel, U., Otto-Bliesner, B., Prange, M., Abe-Ouchi, A., Lohmann, G., Ohgaito,
 R., Roche, D.M., Singarayer, J., Swingedouw, D., Zhang, X., 2013. Climatic impacts of fresh
 water hosing under last glacial maximum conditions: A multi-model study. Clim. Past 9, 935953.
- Kleppin, H., Jochum, M., Otto-Bliesner, B., Shields, C.A., Yeager, S., 2015. Stochastic
 atmospheric forcing as a cause of Greenland climate transitions. J. Clim. 28, 7741–7763.
- Kodera, K., 2002. Solar cycle modulation of the North Atlantic Oscillation: Implication in the
 spatial structure of the NAO. Geophys. Res. Lett. 29, 59-1.

- Köhler, P., Nehrbass-Ahles, C., Schmitt, J., Stocker, T.F., Fischer, H., 2017. A 156 kyr smoothed
 history of the atmospheric greenhouse gases CO₂, CH₄, and N₂O and their radiative forcing.
 Earth Syst. Sci. Data 9, 363–387.
- Lachniet, M. S. 2009. Climatic and environmental controls on speleothem oxygen-isotope values.
 Quat. Sci. Rev., 28, 412–432.
- Lambeck, K., Chappell, J. 2001. Sea level change through the last glacial cycle. Science, 292, 679–
 686.
- Laskar, J., Fienga, A., Gastineau, M., Manche, H., 2011. La2010: A new orbital solution for the
 long-term motion of the Earth. Astron. Astrophys. 532, A89.
- 643 Lisiecki, L. E., Raymo, M. E. 2005. A Pliocene-Pleistocene stack of 57 globally distributed benthic 644 δ^{18} O records. Paleoceanography 20, PA1003.
- Ludwig, P., Schaffernicht, E. J., Shao, Y., Pinto, J. G. 2016. Regional atmospheric circulation over
 Europe during the Last Glacial Maximum and its links to precipitation. J. Geophys. Res. 121,
 2130–2145.
- Luetscher, M., Boch, R., Sodemann, H., Spötl, C., Cheng, H., Edwards, R. L., Frisia, S., Hof, F.,
 Müller, W. 2015. North Atlantic storm track changes during the last glacial maximum
 recorded by Alpine speleothems. Nat. Commun. 6, 6344.
- 651 Mangini, A., Spötl, C., Verdes, P., 2005. Reconstruction of temperature in the central Alps during 652 the past 2000 yr from a δ^{18} O stalagmite record. Earth Planet. Sci. Lett. 235, 741-751.
- Margari, V., Skinner, L.C., Tzedakis, P.C., Ganopolski, A., Vautravers, M., Shackleton, N.J.,
 2010. The nature of millennial-scale climate variability during the past two glacial periods.
 Nature Geosci. 3, 127–131.
- Martrat, B., Grimalt, J.O., Lopez-Martinez, C., Cacho, I., Sierro, F.J., Flores, J.A., Zahn, R.,
 Canals, M., Curtis, J.H., Hodell, D.A. 2004. Abrupt temperature changes in the Western
 Mediterranean over the past 250,000 years. Science 306, 1762–1765.
- Merz, N., Raible, C.C., Woollings, T. 2015. North Atlantic eddy-driven jet in interglacial and
 glacial winter climates. J. Clim., 28, 3977–3997.
- 661 McDermott, F. (2004). Palaeo-climate reconstruction from stable isotope variations in 662 speleothems: A review. Quat. Sci. Rev. 23, 901–918.
- Menviel, L.C., Skinner, L.C., Tarasov, L., Tzedakis, P.C., 2020. An ice–climate oscillatory
 framework for Dansgaard–Oeschger cycles. Nat. Rev. Earth Environ. 1, 677-693.
- Milner, A.M., Müller, U.C., Roucoux, K.H., Collier, R.E., Pross, J., Kalaitzidis, S., Christanis, K.,
 Tzedakis, P.C., 2013. Environmental variability during the last interglacial: A new high resolution pollen record from Tenaghi Philippon, Greece. J. Quat. Sci. 28, 113-117.
- Mokeddem, Z., McManus, J.F., 2016. Persistent climatic and oceanographic oscillations in the 668 subpolar North Atlantic during the MIS 6 glaciation and MIS 5 669 interglacial. Paleoceanography 31, 758-778. 670
- Morley, A., Rosenthal, Y., DeMenocal, P., 2014. Ocean-atmosphere climate shift during the mid to-late Holocene transition. Earth Planet. Sci. Lett. 388, 18–26.
- Naumann, G., Cammalleri, C., Mentaschi, L., Feyen, L., 2021. Increased economic drought
 impacts in Europe with anthropogenic warming. Nat. Clim. Change 11, 485–491.

- NorthGRIP-Members, 2004. High-resolution record of Northern Hemisphere climate extending
 into the last interglacial period. Nature 431, 147-151
- O'Neil, J.R., Clayton, R.N., Mayeda, T.K., 1969. Oxygen isotope fractionation in divalent metal
 carbonates. J. Chem. Phys. 51, 5547–5558.
- Oppo, D.W., Horowitz, M., Lehman, S.J., 1997. Marine core evidence for reduced deep water
 production during Termination II followed by a relatively stable substage 5e
 (Eemian). Paleoceanography 12, 51-63.
- Regattieri, E., Zanchetta, G., Isola, I., Zanella, E., Drysdale, R.N., Hellstrom, J.C., Zerboni, A.,
 Dallai, L., Tema, E., Lanci, L., Costa, E., Magrì, F., 2019. Holocene critical zone dynamics
 in an Alpine catchment inferred from a speleothem multiproxy record: disentangling climate
 and human influences. Sci. Rep. 9, 1-9.
- Risebrobakken, B., Dokken, T., Jansen, E., 2005. Extent and variability of the meridional Atlantic
 circulation in the eastern Nordic seas during marine isotope stage 5 and its influence on the
 inception of the last glacial. Geoph. Monog. Series 158, 323-339.
- Rohling, E.J., Marino, G., Grant, K.M., 2015. Mediterranean climate and oceanography, and the
 periodic development of anoxic events (sapropels). Earth Sci. Rev. 143, 62-97.
- Romanek, C.S., Grossman, E.L., Morse, J.W. 1992. Carbon isotopic fractionation in synthetic
 aragonite and calcite: Effects of temperature and precipitation rate. Geochim. Cosmochim.
 Acta 56, 419-430
- Rossoni-Notter, E., Notter, O., Simone, S., Simon, P., 2016. Acheulean in Monaco: Observatoire
 cave and its singular occupations. Quat. Int. 411, 212-235.
- Ruan, J., Kherbouche, F., Genty, D., Blamart, D., Cheng, H., Dewilde, F., Hachi, S., Edwards,
 R.L., Régnier, E., Michelot, J.L., 2016. Evidence of a prolonged drought ca. 4200 yr BP
 correlated with prehistoric settlement abandonment from the Gueldaman GLD1 Cave,
 Northern Algeria. Clim. Past 12, 1-14.
- Sánchez Goñi, M.F., Eynaud, F., Turon, J. L., Shackleton, N.J., 1999. High resolution
 palynological record off the Iberian margin: Direct land-sea correlation for the last
 interglacial complex. Earth Planet. Sci. Lett. 171, 123–137.
- Scholz, D., Hoffmann, D.L., 2011. StalAge An algorithm designed for construction of
 speleothem age models. Quat. Geochronol. 6, 369–382.
- Scholz, D., Frisia, S., Borsato, A., Spötl, C., Fohlmeister, J., Mudelsee, M., Miorandi, R., Mangini,
 A., 2012. Holocene climate variability in north-eastern Italy: Potential influence of the NAO
 and solar activity recorded by speleothem data. Clim. Past 8, 1367–1383.
- Schulz, M., Mudelsee, M., 2002. REDFIT: Estimating red-noise spectra directly from unevenly
 spaced paleoclimatic time series. Comput. Geosci., 28, 421-426.
- Shen, C.-C., Cheng, H., Edwards, R.L., Moran, S.B., Edmonds, H.N., Hoff, J.A., Thomas, R.B.,
 2003. Measurement of attogram quantities of ²³¹Pa in dissolved and particulate fractions of
 seawater by isotope dilution thermal ionization mass spectroscopy. Anal. Chem. 75, 1075–
 1079.
- Shen, C.-C., Li, K.-S., Sieh, K., Natawidjaja, D., Cheng, H., Wang, X., Edwards, R.L., Lam, D.D.,
 Hsieh, Y.-Te, Fan, T.-Y., Meltzner, A.J., Taylor, F.W., Quinn, T.M., Chiang, H.-W.,

716 717	Kilbourne, K.H., 2008. Variation of initial ²³⁰ Th/ ²³² Th and limits of high precision U-Th dating of shallow-water corals. Geochim. Cosmochim. Acta 72, 4201–4223.
718 719 720 721	Shen, CC., Wu, CC., Cheng, H., Edwards, R.L., Hsieh, YTe, Gallet, S., Chang, CC., Li, T Y., Lam, D.D., Kano, A., Hori, M., Spötl, C., 2012. High-precision and high-resolution carbonate ²³⁰ Th dating by MC-ICP-MS with SEM protocols. Geochim. Cosmochim. Acta 99, 71–86.
722 723 724	Smeed, D.A., Josey, S.A., Beaulieu, C., Johns, W.E., Moat, B.I., Frajka-Williams, E., Rayner, D., Meinen, C.S., Baringer, M.O., Bryden, H.L., McCarthy, G.D., 2018. The North Atlantic Ocean is in a state of reduced overturning. Geophys. Res. Lett. 45, 1527–1533.
725 726	Smith, A.C., Wynn, P.M., Barker, P.A., Leng, M.J., Noble, S.R., Tych, W., 2016. North Atlantic forcing of moisture delivery to Europe throughout the Holocene. Sci. Rep. 6, 1-7.
727	Spratt, R.M., Lisiecki, L.E., 2016. A late Pleistocene sea level stack. Clim. Past 12, 1079-1092.
728 729 730	Sprovieri, R., Di Stefano, E., Incarbona, A., Oppo, D.W., 2006. Suborbital climate variability during Marine Isotopic Stage 5 in the central Mediterranean basin: evidence from calcareous plankton record. Quat. Sci. Rev. 25, 2332–2342.
731 732 733	Stockhecke, M., Timmermann, A., Kipfer, R., Haug, G.H., Kwiecien, O., Friedrich, T., Menviel, L., Litt, T., Pickarski, N., Anselmetti, F.S., 2016. Millennial to orbital-scale variations of drought intensity in the Eastern Mediterranean. Quat. Sci. Rev. 133, 77–95.
734 735 736 737 738	 Stouffer, R.J., Yin, J., Gregory, J.M., Dixon, K.W., Spelman, M.J., Hurlin, W., Weaver, A.J., Eby, M., Flato, G.M., Hasumi, H., Hu, A., Jungclaus, J.H., Kamenkovich, I. V., Levermann, A., Montoya, M., Murakami, S., Nawrath, S., Oka, A., Peltier, W.R., Robitaille, D.Y., Sokolov, A., Vettoretti, G., Weber, S.L., 2006. Investigating the causes of the response of the thermohaline circulation to past and future climate changes. J. Clim. 19, 1365-1387.
739 740	Suess, H.E., 1980. The radiocarbon record in tree rings of the last 8000 years. Radiocarbon 22, 200–209.
741 742 743	Thatcher, D.L., Wanamaker, A.D., Denniston, R.F., Ummenhofer, C.C., Regala, F.T., Jorge, N., Haws, J., Chormann, A., Gillikin, D.P., 2020. Linking the karst record to atmospheric, precipitation, and vegetation dynamics in Portugal. Chem. Geol. 558, 119949.
744 745 746 747	Thatcher, D.L., Wanamaker, A.D., Denniston, R.F., Asmerom, Y., Polyak, V.J., Fullick, D., Ummenhofer, C.C., Gillikin, D.P., Haws, J.A., 2020. Hydroclimate variability from western Iberia (Portugal) during the Holocene: Insights from a composite stalagmite isotope record. Holocene 30, 966-981.
748 749	Thiéblemont, R., Matthes, K., Omrani, N.E., Kodera, K., Hansen, F., 2015. Solar forcing synchronizes decadal North Atlantic climate variability. Nat. Commun. 6, 1–8.
750 751	Tzedakis, P.C., Frogley, M.R., Heaton, T.H.E., 2003. Last Interglacial conditions in southern Europe: evidence from Ioannina, northwest Greece. Global Planet. Change 36, 157-170.
752 753 754 755 756	 Tzedakis, P.C., Drysdale, R.N., Margari, V., Skinner, L.C., Menviel, L., Rhodes, R.H., Taschetto, A.S., Hodell, D.A., Crowhurst, S.J., Hellstrom, J.C., Fallick, A.E., Grimalt, J.O., McManus, J.F., Martrat, B., Mokeddem, Z., Parrenin, F., Regattieri, E., Roe, K., Zanchetta, G., 2018. Enhanced climate instability in the North Atlantic and southern Europe during the last interglacial. Nat. Commun. 9, 1–14.

- Vanghi, V., Borsato, A., Frisia, S., Drysdale, R., Hellstrom, J., Bajo, P., 2018. Climate variability
 on the Adriatic seaboard during the last glacial inception and MIS 5c from Frasassi Cave
 stalagmite record. Quat. Sci. Rev. 201, 349-361.
- Wassenburg, J.A., Dietrich, S., Fietzke, J., Fohlmeister, J., Jochum, K.P., Scholz, D., Richter, D.
 K., Sabaoui, A., Spötl, C., Lohmann, G., Andreae, M.O., Immenhauser, A., 2016.
 Reorganization of the North Atlantic Oscillation during early Holocene deglaciation. Nature
 Geosci. 9, 6–11.
- Wolff, E.W., Chappellaz, J., Blunier, T., Rasmussen, S.O., Svensson, A., 2010. Millennial-scale
 variability during the last glacial: The ice core record. Quat. Sci. Rev. 29, 2828-2838.
- Yin, Q.Z., Wu, Z.P., Berger, A., Goosse, H., Hodell, D., 2021. Insolation triggered abrupt
 weakening of Atlantic circulation at the end of interglacials. Science 373, 1035–1040.
- Yukimoto, S., Kodera, K., Thiéblemont, R., 2017. Delayed North Atlantic response to solar forcing
 of the stratospheric polar vortex. SOLA 13, 53–58.
- Zhou, J., Lundstrom, C.C., Fouke, B., Panno, S., Hackley, K., Curry, B., 2005. Geochemistry of
 speleothem records from southern Illinois: Development of (²³⁴U)/(²³⁸U) as a proxy for
 paleoprecipitation. Chem. Geol., 22, 1-20.

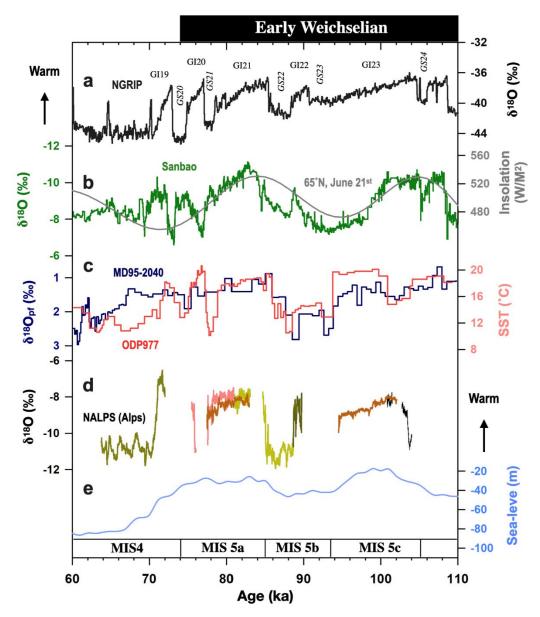
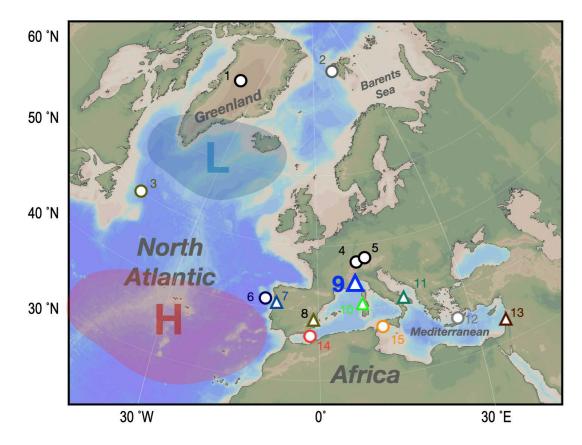
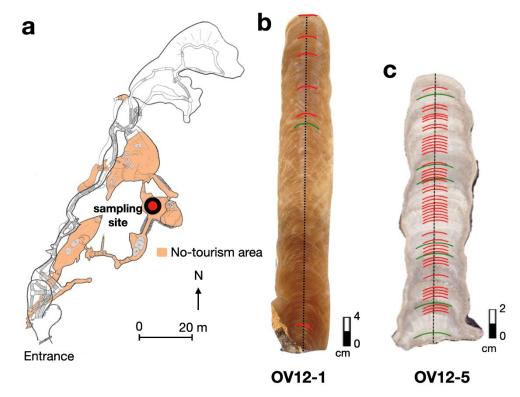




Figure 1. Paleoclimate records during the early Weichselian. (a) δ^{18} O values in NGRIP 775 Greenland ice core (NorthGRIP-Members, 2004). High δ^{18} O values imply warm climate in the N 776 Atlantic. GI: Greenland interstadial. GS: Greenland stadial. (b) Grey: North hemisphere insolation 777 at 65°N, June 21st (Laskar, 2011). Green: Stalagmite δ^{18} O from Sanbao cave, China, as a proxy for 778 Asian summer monsoon intensity (Cheng et al., 2016). Negative δ^{18} O values represent a strong 779 Asian summer monsoon. (c) Orange: sea surface temperature (SST) from marine core ODP977 at 780 Iberia (Martrat et al., 2004). Dark blue: Planktonic foraminiferal δ^{18} O (δ^{18} O_{pf}) from marine core 781 MD95-2040 (de Abreu et al., 2003). (d) Stalagmite δ^{18} O from the Alps (NALPS) (Boch et al., 782 2011). High δ^{18} O values indicate warm conditions. (e) Global stacked sea level record (Spratt et 783 al., 2016). 784



787 Figure 2. Locations of Observatoire cave and other terrestrial and marine sites mentioned 788 in this text. Triangles and circles denote cave records and other sites, respectively. 1. Greenland ice core NGRIP (NorthGRIP-Members, 2014; Wolff et al., 2010). 2. Marine sediment core MD99-789 2304 (Risebrobakken et al., 2005). 3. Marine cores U1302 and U1303 (Channell et al., 2012). 4 790 791 and 5. Beatus cave (Switzerland), Baschg cave (Austria), Klaus-Cramer- and Schneckenloch caves. All contribute to NALPS records (Boch et al., 2011). 6. Marine core MD95-2040 (de Abreu 792 793 et al., 2003). 7. Buraca Gloriosa cave, Portugal (Denniston et al., 2018). 8. Cueva Victoria cave, 794 Spain (Budsky et al., 2019). 9. Observatoire cave, Monaco (this study). 10. Crovassa Azzurra cave, Sardinia (Columbu et al., 2019). 11. Pozzo Cucù cave, southern Italy (Columbu et al., 2020). 12. 795 Marine sediment core LC21 (Grant et al., 2012). 13. Soreq cave, Israel (Bar-Matthews et al., 2003). 796 797 14. Marine core ODP977 (Martrat et al., 2004). 15. Marine sediment core ODP963 (Sprovieri et al., 2006). Blue and red shades indicate the schematic positions of the Icelandic Low and the 798 Azores High, respectively. Map was generated using Ocean Data View. 799



801

Figure 3. Cave map and stalagmites. (a) Sketch map of Observatoire cave. Red circle indicates the location of stalagmites OV12-1 and OV12-5. Photographs of (b) OV12-1 and (c) OV12-5. In (b) and (c), Green lines represent layers for the Hendy test (Hendy, 1971). Subsamples for δ^{13} C and δ^{18} O analyses were drilled from the black dashed line along the central growth axis. Red layers are depths for U-Th dating.

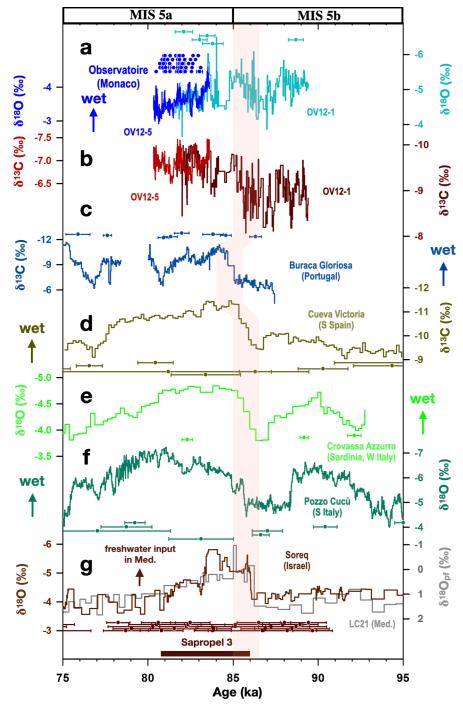




Figure 4. Circum-Mediterranean paleoclimate records at 95-75 ka. (a) Tuned OV12-1 809 (tiffany) and OV12-5 (blue) δ^{18} O. (b) Tuned OV12-1 (brown) and OV12-5 (red) δ^{13} C. (c) 810 Stalagmite δ^{13} C from Buraca Gloriosa, Portugal (Denniston et al., 2018). (d) Stalagmite δ^{13} C from 811 Cueva Victoria, southern Spain (Budsky et al., 2019). (e) Stalagmite δ^{18} O from Crovassa Azzurra, 812 Sardinia (Columbu et al., 2019). (f) Stalagmite δ^{18} O from Pozzo Cucu (Columbu et al., 2020). (g) 813 Stalagmite δ^{18} O from Soreq cave (brown; Bar-Matthews et al., 2003) and planktonic foraminiferal 814 $\delta^{18}O(\delta^{18}O_{pf})$ from marine LC21, Mediterranean Sea (Grant et al., 2012). ²³⁰Th ages and errors are 815 color-coded by records. 816 817

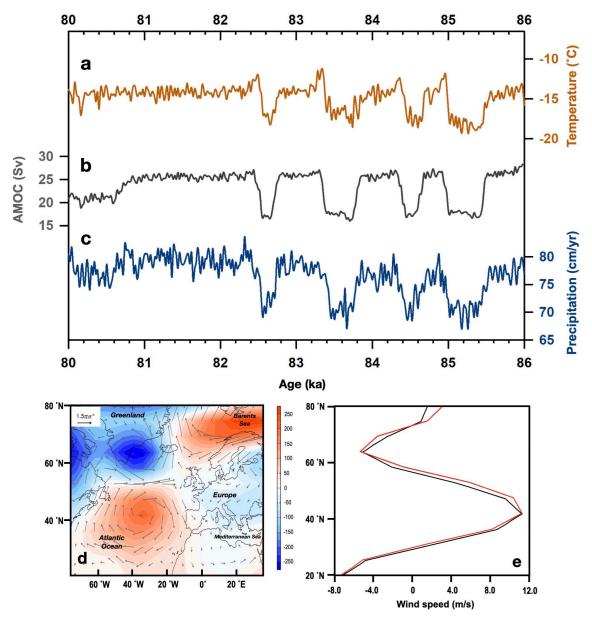


Figure 5. Results of a transient experiment with LOVECLIM. (a) Simulated Greenland temperature variations. (b) Simulated AMOC (unit: Sv). (c) Simulated annual precipitation at [42-46 °N, 5-10 °E]. (d) 800 mb geopotential height (hPa, shades) and 800 mb wind (m/s, vectors) anomalies between winters (December-February) with weak AMOC and strong AMOC. (e) Zonal winter (December-February) wind speed at 800 mb averaged over the Atlantic basin [60°W-0] for periods with strong AMOC (black) and weak AMOC (red).

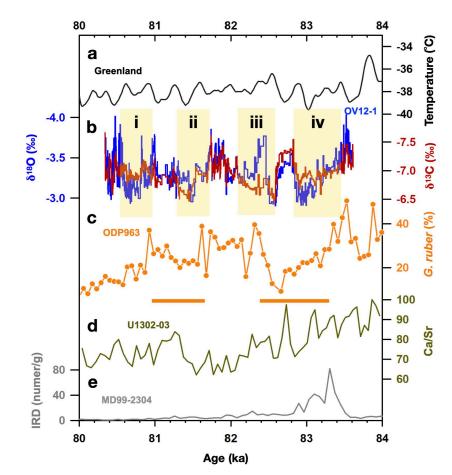


Figure 6. North Atlantic proxy records during 84-80 ka. (a) Greenland NGRIP temperature reconstruction on the ss09sea06bm timescale (Kindler et al., 2014). (b) Stalagmite OV12-5 δ^{18} O (blue; detrended, this study) and δ^{13} C (red). Light yellow bars denote dry events, i-iv, identified by stalagmite OV12-5 records. (c) Abundance percentage of G. ruber (orange) in marine core ODP963, Mediterranean Sea (Sprovieri et al., 2006). Orange bars indicate the periods with cooling in the North Atlantic, defined by Sprovieri et al. (2006). (d) Ca/Sr ratio in two marine cores of U1302 and U1303, North Atlantic, as proxy of ice-sheet melting histories (Channell et al., 2012). (e) Ice rafted debris (IRD) in marine core MD99-2304, Nordic sea (Risebrobakken et al., 2005).

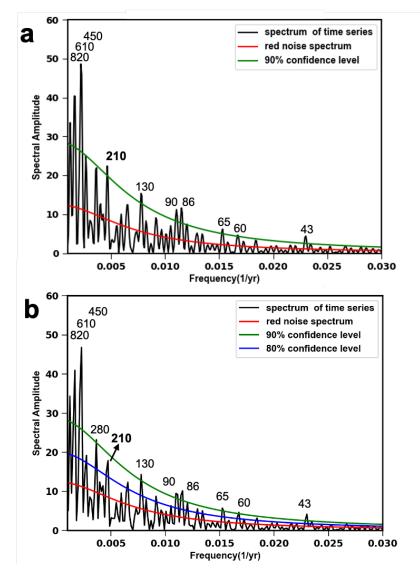


Figure 7. Results of spectral analyses for Observatoire OV12-5 isotope time series. (a) δ^{18} O and (b) δ^{13} C spectral amplitude against red noise (Schulz and Mudelsee, 2002). Numbers indicate periodicities in years for the peak.