

#### Seismic and hydro-geophysical monitoring in the Jura mountains

Anthony Abi Nader, Julie Albaric, Marc Steinmann, Jean-Philippe Malet, Benjamin Pohl, Benjamin Fores, Anaïs Marchand, Camille Geley, Marine Gros, Kusnahadi Susanto, et al.

#### ▶ To cite this version:

Anthony Abi Nader, Julie Albaric, Marc Steinmann, Jean-Philippe Malet, Benjamin Pohl, et al.. Seismic and hydro-geophysical monitoring in the Jura mountains. 5èmes Rencontres Scientifiques et Techniques Résif, Nov 2021, Obernai (67210), France. 10.5802/crgeos.69. hal-03442422

HAL Id: hal-03442422

https://hal.science/hal-03442422

Submitted on 23 Nov 2021

**HAL** is a multi-disciplinary open access archive for the deposit and dissemination of scientific research documents, whether they are published or not. The documents may come from teaching and research institutions in France or abroad, or from public or private research centers. L'archive ouverte pluridisciplinaire **HAL**, est destinée au dépôt et à la diffusion de documents scientifiques de niveau recherche, publiés ou non, émanant des établissements d'enseignement et de recherche français ou étrangers, des laboratoires publics ou privés.



## Seismic and hydro-geophysical monitoring in the Jura mountains

Anthony Abi-Nader\*1, Julie Albaric1, Marc Steinmann1, Jean-Philippe Malet2, Benjamin Pohl3, Benjamin Fores1, Anaïs Marchand1, Camille Geley<sup>1</sup>, Marine Gros<sup>1</sup>, Kusnahadi Susanto<sup>2</sup>, Gilbert Ferhat<sup>2</sup>, Vanessa Stefani<sup>1</sup>, Anne Boetsch<sup>1</sup>, Déborah Pellecuer<sup>1</sup>, Mario Rega<sup>3</sup>, Claude Fontaine<sup>4</sup>, Hélène Celle<sup>1</sup>, and Christian Sue<sup>1</sup>

- 1 Laboratoire Chrono-environnement UMR 6249, Université de Bourgogne Franche-Comté, Besançon
- 2 Institut Terre et Environnement de Strasbourg UMR7063, Ecole et Observatoire des Sciences de la Terre, Strasbourg
- 3 Biogéosciences UMR 6282, Université de Bourgogne Franche-Comté, Dijon
- 4 Geotopo, Gleize

#### . Introduction

Seismic activity in the Jura-bresse area has been investigated based on the CEA catalog (see Fig. 1, Larroque et al., CRG, 2021). The station coverage has been recently improved with the developpement of **RESIF-EPOS**.

In 2018, the regional seismic network JURAQUAKE has been deployed. The objective is to better characterize the **local microseismicity** affecting the northern part of the Jura arc and investigate the potential role of fluids in triggering earthquakes in this faulted and karstified region.

#### Seismicity in the Bresse-Jura area

- about 1642 events recorded between 1996-2019
- superficial events in the SW (z>15 km) and deeper events in the NE (down to 25 km)

#### **Largest events**

- 1. Besançon-Roulans 2004/02/23, Mw 4.5 (Delouis-Géoazur)
- 2. Rumisberg 2005/05/12, ML 4.1 (Deichmann et al., 2006)
- beth and Pavoni, 1988) 4. Epagny 1996/07/15, ML 5.3,
- 5. Bresse 2018/11/21, Mw 3.8, (Delouis-Géoazur)

(Thouvenot et al., 1998)

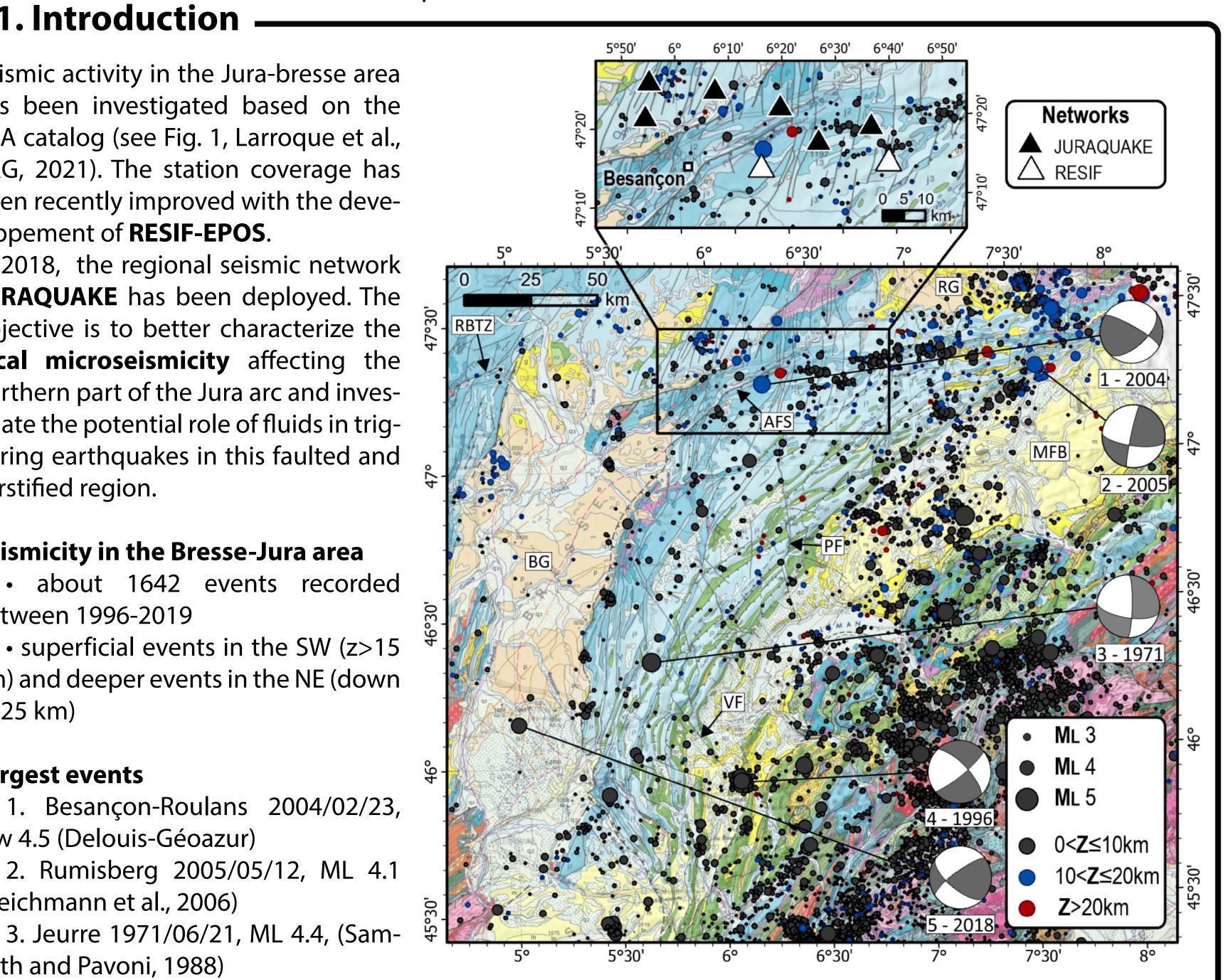


Fig. 1 : Seismicity overlaid on the geological map of the Jura area, from the CEA\_1996-2019 catalog (all magnitudes) and Chantraine et al. (2003) (from Larroque et al., CRG, 2021)

## 2. The Fourbanne observatory Artificial well head (0 m) Fast currents -23m Cascade 2m Fossil galery CTD probe Fig.2: Description of the recharge zone of the Fourbanne karst aquifer (modified from Cholet et al., 2017) The Fourbanne karst aquifer is located in the Jura Mountains, in the north-east of Besançon. The watershed is about 30 km2 and its outlet flows in the Doubs river. It is part of **JURASSIC** KARST (SNO KARST) and is instrumented at Optical fiber Fourbanne (outlet), Fontenotte (artificial well) (see part 4) and Verne (natural well). (see zoom in Fig. 10) N mag Fiber ending Fossile 100 m Fig. 4: Sketch of the underground conduit (© Asso-

## 3. Seismic monitoring of hydrogeological events

# Spectral analysis 2019-10-20 2019-10-22

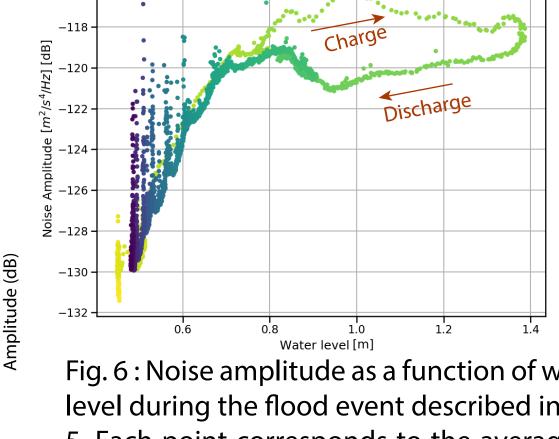


Fig. 5: Hydrograph of the Fontenotte underground river and spectrogram of the underground seismic station for the Z component (see part 2 for the station location).

Fig. 6: Noise amplitude as a function of water level during the flood event described in Fig. 5. Each point corresponds to the average of the values over 2 hour signals.

Three seismic stations have been installed on the karst aquifer of Fourbanne and coupled to the existing hydrogeological observatory, allowing to monitor water flow and sediment transport . **Charge** and discharge cycles are very well detected above ~0.75 m of water level.

#### **Velocity change estimations**

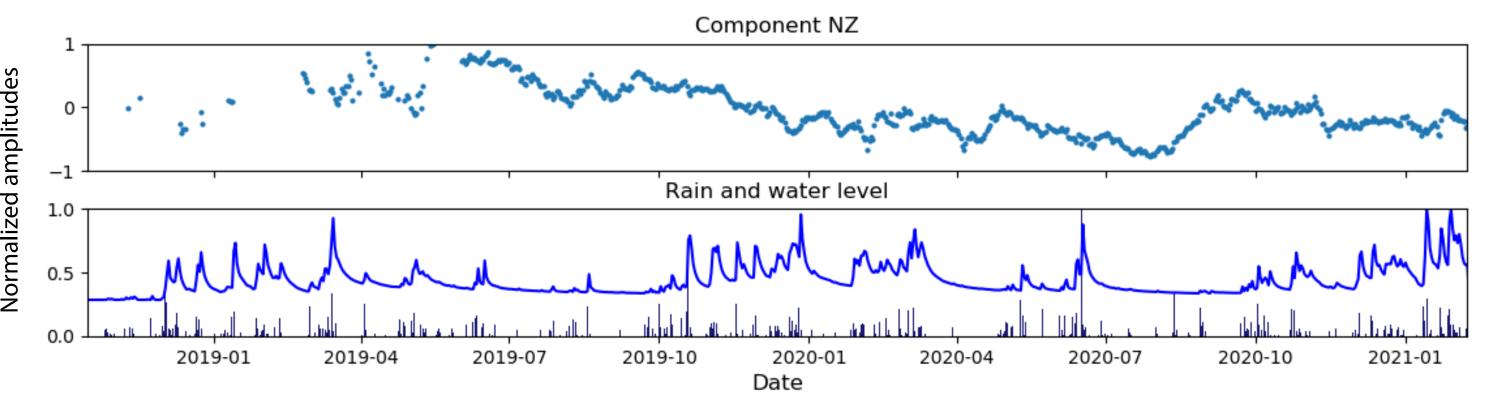


Fig. 7: Normalized amplitudes of the NZ component velocity variation (dv/V with a 20-day moving average for the 2-4 Hz frequency band), rain and underground river water level.

Preliminary outcomes of the autocorrelation applied on the signals collected from the station in depth show a long term decrease of velocity potentially related to a long term water level increase/soil saturation at Fontenotte.

#### Perspectives

An aquisition period of 4 months will be held in winter 2021 in wich data will be collected from a 60-node seismic array and 20 rain gauges. Combining seismological and atmospheric data, the target will be to image the flow of water over time and space on the whole of the watershed (SISMEAU-**CLIM** project).

Christophe Larroque; Stéphane Baize; Julie Albaric; Hervé Jomard; Jenny Trévisan; Maxime Godano; Marc Cushing; Anne Deschamps; Christian Sue; Bertrand Delouis; Bertrand Potin; Françoise Courboulex; Marc Régnier; Diane Rivet. Seismotectonics of southeast France: from the Jura mountains to Corsica. Comptes Rendus. Géoscience, Online first (2021), pp. 1-47. doi : 10.5802/crgeos.69.











REGION

BOURGOGNE **FRANCHE** 

COMTE

#### Acknowledgements This project has been funded by the Région Bourgogne-Franche-Comté (projects JURAQUAKE and SISMEAUCLIM) and the OSU THETA (project FIBROKARST). We are very thankful to the members of the Association Spéléologique du Doubs Central (ASDC), Jean-Pierre Simonnet, students and collegues from UFC and EOST for their active support in the field work. We thank Denis Motte for his scientific contribution and for giving us access to its topographical data of the Fontenotte cavity. We are also thankful to the land owners and tenants of the differents instrumented sites as well as the municipality actors for their help and availability.

## 4. Detecting water recharge with fiber-optics

500 m of **fiber optic** cable has been placed along the underground karstic conduit for Distributed Temperature Sensing to detect points of recharge since rain water will be hotter/colder than the karst water. A high resolution 3D scan of the cavity was also acquired with a long-range Zeb-REVO (GEOTOPO) to document the geological structures. The objective is to process jointly data from the fiber optic and the 3D scan to obtain a better understanding of the recharge and transfer process of the system.

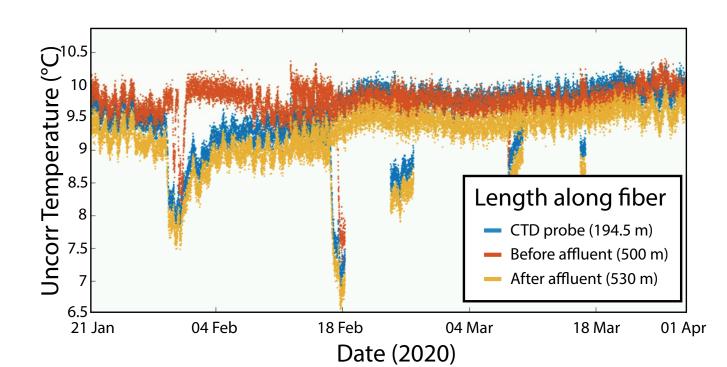
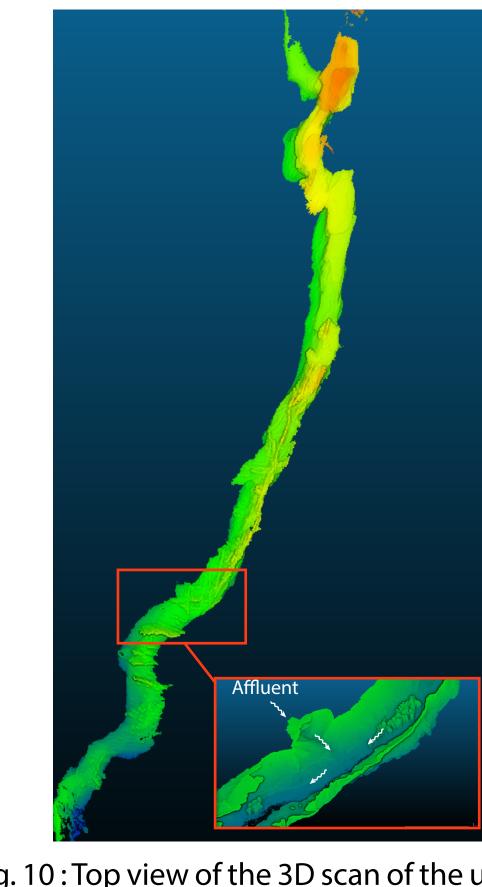


Fig. 3: Underground river at Fontenotte

Fig. 8 : Plot of the uncorrected fiber temperature in function of the date for 3 positions: at the vicinity of the CTD probe, right before a potential affluent and right after it. The fiber indicates cooler water is entering through the affluent.



Fig. 9 : Installation of the optic fiber in a vertical plane for water level detection inside the cavity.



ciation Spéléologique du Doubs Central - 2020)

Fig. 10: Top view of the 3D scan of the underground conduit; the northern part shows fractures that are oriented in the direction of the conduit (N-S), in the last quarter of the conduit appears a change in the geomorphology with fractures oriented E-W that can be also observed through the appearence of the affluent (zoomed section).

## 5. Conclusion

To have a finer investigation of this area, the JURAQUAKE network has been deployed in the north of Besançon to capture local microseismicity and monitor hydromechanic behavior of karstic reservoirs.

The heterogeneity of karst aquifers makes the use of multidisciplinary approaches mandatory to discern their functioning, as well as the spatio-temporal variation that occurs along their networks.