

Giant seabed polygons and underlying polygonal faults in the Caribbean Sea as markers of the sedimentary cover extension in the Grenada Basin

Aurelien Gay, Crelia Padron, Solene Meyer, Daniel Beaufort, Emilien Oliot, Serge Lallemand, Boris Marcaillou, Mélody Philippon, Jean-Jacques Cornee, Franck Audemard, et al.

▶ To cite this version:

Aurelien Gay, Crelia Padron, Solene Meyer, Daniel Beaufort, Emilien Oliot, et al.. Giant seabed polygons and underlying polygonal faults in the Caribbean Sea as markers of the sedimentary cover extension in the Grenada Basin. 2021. hal-03363874

HAL Id: hal-03363874

https://hal.science/hal-03363874

Preprint submitted on 4 Oct 2021

HAL is a multi-disciplinary open access archive for the deposit and dissemination of scientific research documents, whether they are published or not. The documents may come from teaching and research institutions in France or abroad, or from public or private research centers. L'archive ouverte pluridisciplinaire **HAL**, est destinée au dépôt et à la diffusion de documents scientifiques de niveau recherche, publiés ou non, émanant des établissements d'enseignement et de recherche français ou étrangers, des laboratoires publics ou privés.



Giant seabed polygons and underlying polygonal faults in the

Caribbean Sea as markers of the sedimentary cover extension in

the Grenada Basin

- 5 A. $Gay^{1,*}$, C. Padron^{2,3}, S. Meyer^{1,4}, D. Beaufort⁵, E. Oliot¹, S. Lallemand¹, B.
- 6 Marcaillou⁴, M. Philippon¹, J-J. Cornée¹, F. Audemard⁶, J-F. Lebrun¹, F.
- Klingelhoefer³, B. Mercier de Lepinay⁴, P. Münch¹, C. Garrocq¹, M. Boucart^{1,4}, M.
- 8 Laigle⁴, L. Schenini⁴ and the GARANTI cruise team.
- 1 Géosciences Montpellier, CNRS, Université de Montpellier, Université des Antilles, Place Eugène
 Bataillon, 34095 Montpellier, France
- 2 Departamento de Ciencias de la Tierra, Universidad Simón Bolívar (USB), Caracas, Venezuela.
- 3 Géosciences Marines, Ifremer, ZI de la Pointe du Diable, CS 10070, 29280 Plouzané, France
- 4 Géoazur, Université Côte d'Azur, CNRS, IRD, Observatoire de la Côte d'Azur, Géoazur, 250 Avenue
 Albert Einstein, 06560 Valbonne, France
- 5 Université de Poitiers, IC2MP UMR 7285 CNRS, Rue Michel Brunet, F-86073 Poitiers cedex 9,
 France
- 22 6 Universidad Nacional de San Luis, San Luis, Argentina
 - * corresponding author: aurelieng.gay@umontpellier.fr

27 **Key points:**

1

2

3

4

9

12

14

18

21

23 24 25

26

33

- > Seabed giant polygons were identified in the Grenada Basin, covering the widest area (55000 km²) ever
 found on Earth
- > The local ellipse of strains provided major orientations for extension needed for polygons to initiate
- > Polygonal faults orientations are indicative of the modern strain state in the upper sedimentary column,
- defining two major tectonic domains

Abstract

- Based on an extensive seismic and multibeam dataset, 1-5 km wide giant polygons were identified at the
- bottom of the Grenada basin, covering a total area of ~55000 km². They represent the top part of an active
- 36 underlying polygonal fault system due to the volumetric contraction of clay- and smectite-rich sediments
- during burial. To date, this is the widest area of outcropping polygonal faults ever found on Earth. The seabed
- 38 polygons are bounded by rectilinear ~1000-1500 m wide and ~10-60 m deep furrows, depending on the

location in the basin. They are relatively regular in the north Grenada Basin, whereas they are getting longer and more elongated in the south Grenada Basin. The polygonal faults consist in a set of discrete normal faults affecting a 700 to 1200 m thick interval, initiated in the shallow sub-surface at the transition between Early to Middle Pliocene and then having propagated both upward and downward during sedimentation. The centre-to-centre method has been applied to determine the local ellipse of strains, providing a major orientation for extension needed for polygons to initiate. In the north, the minor axes are oriented N40°, indicating a general NE-SW extension of the upper part of the sedimentary cover consistent with the forearc/backarc regional extension. In the south Grenada Basin, minor axes are progressively turning towards the south, pointing out the actual maximum subsidence point. This implies that seabed polygonal faults could thus be indicative of the present-day (or recent) strain state within the upper sedimentary column.

Introduction

Polygonal fault systems (PFS) have been recognised in many basins worldwide (Klitgord & Grow, 1980;

Clausen & Korstgård, 1993; Cartwright, 1994; Oldham & Gibbins, 1995; Lonergan & Cartwright, 1998;

Clausen et al., 1999; Gay et al., 2004; Hansen et al., 2004; Gay et al., 2007; Gay et al., 2009; He et al., 2010;

Sun et al., 2010; Cartwright, 2011, Laurent et al., 2012; Ghalayini & Eid, 2020). They are a special type of

non-tectonic normal faults forming polygons in plane view and prisms in 3D, similar to other environments,

such as thermal contraction of cooling lavas, ice-wedge polygons (Lachenbruch, 1962) or desiccation cracks

(Weinberger, 1999).

Four main hypotheses are proposed to explain the PFS formation: i) syneresis related to colloidal properties of fine-grained sediments (Dewhurst et al., 1999), ii) density inversions and associated hydrofracturing (Watterson et al., 2000), iii) smectite-rich clays causing residual friction at low burial depth (Goulty, 2002; 2008) and iv) grain dissolution in uncemented media inducing a decrease in horizontal stress that leads to shear failure and shear strain localization (Shin et al., 2008; 2010). Other mechanisms different from lithology variation have been referenced in the literature as responsible for polygonal fault initiation, propagation or reactivation, such as sediment loading (Gay et al., 2007). In any case, this kind of shrinkage is due to diagenetic reactions in the host-rock unit during early burial causing volumetric contraction of fine-grained clay-rich sediments accommodated by small scale normal faults (Gay et al., 2004; Neagu et al., 2010; Ireland et al., 2011; Davies et al., 2009; Wrona et al., 2017).

PFS are usually interpreted as layer-confined because they occur within sub-horizontal intervals, a few hundreds of m thick, associated with lithological variations of the host sediments. They do not abruptly end at a specific stratigraphical horizon and they can locally connect to major faults structuring the basin (Gay et al., 2007). Some of these faults almost reach the modern seabed, thus representing the top of a modern or recently active polygonal fault system (Hansen et al., 2005; Ireland et al., 2011). Even if a polygonal fault interval (PFI) is generally buried from a few tens of meters to hundreds of meters, only a few examples have been reported outcropping at the present-day seabed such as in the Hatton Basin (Berndt et al., 2012).

In the investigated area, extending from the Saba Bank southwest of Virgin Islands in the north Grenada Basin (NGB) to the south Grenada Basin (SGB) west off Grenada island, the Grenada Basin is in the backarc basin of the subducting North American Plate beneath the Caribbean Plate (Fig. 1). Giant polygons, 1 to 5 km wide, have been identified outcropping at the seabed during the GARANTI Cruise in May-June 2017. They cover the widest area of outcropping polygonal faults ever found on Earth, with a surface of ~55000 km². They are directly linked to a unique underlying 1000 m thick PFI that thins towards the modern volcanic arc where it abruptly ends and towards the North where sedimentary sequences are getting thinner. However, the PFI also extends towards the Venezuela Basin covering a total area of ~75000 km² in the study area, meaning that its total extent is probably much more.

Recent studies have attempted to link PFS with structural context using topology of the faults (Morley & Binazirnejad, 2020 and references therein) and/or rose diagram orientations (Jimahantakul et al., 2020 and references therein). Even if the fault pattern can be influenced by the slope of underlying units, causing different amounts of horizontal stress anisotropy within the faulted units (Gay et al., 2004; Li et al., 2020), the fault orientations are generally used as a direct marker of extension related to local paleo-stress fields during PFS formation (Laurent et al., 2012, Ho et al., 2018). The large extent of acquired data from north to south in the Grenada Basin gives the opportunity to investigate whether these polygonal faults are related to the current state of stress in the sedimentary cover by using a novel approach involving the centre-to-centre method. This method applied to adjacent polygons provided unexpected results with the evolving orientation of the sedimentary cover extension in the entire Grenada Basin.

Figure 1: Regional map of the eastern Caribbean Sea displaying the extension of giant seabed polygons (green line) and underlying polygonal faults (blue line) developing in the north Grenada Basin (NGB) and the south Grenada Basin (SGB). The multibeam bathymetry data and corresponding MCS profiles (noted GA-) were acquired during the GARANTI cruise in 2017. Additional seismic profiles (BOL30, 124VB-11 and 124VB-12) were used to extend the interpretation in the south. The grab cores GR-07 and GR-08 were collected within the area of seabed polygons. The shaded relief map is extracted from GEBCO datasets.

Data and methods

100

101

102

103

104

105106

107

108 109

110

111

Deep-penetration multichannel seismic reflection (MCS) data were acquired onboard *R/V L'Atalante* during the GARANTI cruise in 2017 (Lebrun & Lallemand, 2017) (**Fig. 1**). MCS data were collected using a 6473 in³ airgun array of 16 seismic sources emitting signals with a 9-40 Hz frequency range, and a 4.5 km long, 720-channel solid streamer. The data were quality-controlled and binned in common midpoint (CMP) gathers every 12.5 meters using the SolidQC software of IFREMER and they were processed using the Geovation Software. EM122 multibeam bathymetric data and high-resolution CHIRP profiles were also recorded along all seismic profiles. Additional profiles BOL30, 124VB-11 and 124VB-12 were used to connect our interpretation with previous studies in the SGB (**Fig. 1**).

Clay mineralogy of the core samples GR-07 and GR-08 collected during the GARANTI cruise (**Fig. 1**) was determined from X-ray diffractograms of oriented powder mounts of the bulk material and the less than 2 µm

granulometric fraction which is usually considered as representative of the clay fraction of sedimentary rocks. Oriented preparations are a prerequisite for a detailed characterization of the $d00\ell$ reflections of phyllosilicates. The disaggregation of the bulk sediments and the dispersion of clay particles was made by ultrasonic treatment in distilled water without any preliminary grinding to strongly limit the contamination with fine grained fragments of detrital minerals. The less than 2 μ m fraction was then extracted from the previous suspension by centrifugation. X-ray diffractograms were acquired on a Bruker D8 Advance diffractometer (40 kV and 40 kV)

mA) coupled with a copper anticathode (Cu $K\alpha^{1+2}$ radiation) in the 2-30°2 Θ angular range with 0.02°2 Θ steps

and a counting time of 2 seconds per step. Relative humidity was not controlled during data acquisition.

SEM observation of clay particles in sediments was performed on freshly broken fragments of core previously coated with a carbon film using a JEOL JSM IT500 scanning electron microscope equipped with Secondary Electron (SE), Backscatter Electron (BSE) detectors and coupled with a Bruker linxeye Energy Dispersive X-ray Spectrometer (EDX). The analytical conditions for quantitative EDX analysis of clay minerals were as follows: acceleration voltage $15 \, kV$, current beam $1 \, nA$, counting time $60 \, s$, working distance $11 \, mm$, and analytical area of $\sim 2 \, \mu m$. The standards used for the EDX quantitative analysis consisted of albite (Na, Al, Si), almandine (Mg, Fe), diopside (Ca), orthoclase (K) and spessartite (Mn). Matrix corrections were performed using an integrated program called PhiRhoz correction. The reproducibility of the standard analyses was 1.5% for all chemical elements, except Na, for which the reproducibility was 3%.

From north to south, five subzones (A to E) have been selected based on available data (seismic profiles, multibeam bathymetry and CHIRP profiles) in order to perform a statistical analysis on the length and orientation of polygon edges. The centre-to-centre distances between every pair of polygons were measured and plotted on a polar diagram using a sheet of tracing film repeatedly placed with its centre over an object, similar to the method of strain analysis (Ramsay, 1967). The relative positions of all surrounding objects are plotted until a central vacancy field emerges, defining well-defined fabric ellipses. The method requires the assumption of a statistically isotropic initial distribution of objects in which objects are unlikely to be closer than a minimum distance apart. It means that fabric ellipses are due to anisotropic conditions during polygon initiation, with a minor axis parallel the direction of the minimum horizontal stress.

Geological settings

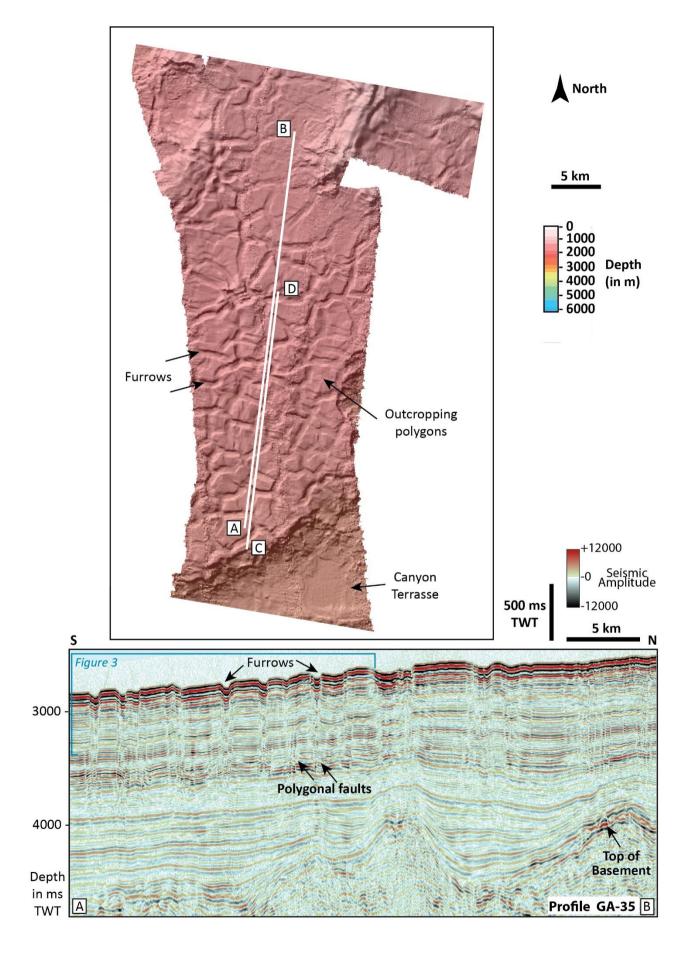
 The present-day crescent-shaped Grenada Basin (according to Mann, 1999 and Picard et al., 2006) results from the latter 56-Ma geodynamical evolution of the Caribbean plate movement forming the Greater Arc of the Caribbean (GAC) subduction zone (Ladd & Sheridan, 1987; Iturralde-Vinent & MacPhee, 1999; Audemard et al., 2009; Pindell et al., 2012; Boschman et al., 2014; Münch et al., 2014; Legendre et al., 2018). It is bounded to the west by the Aves Ridge, to the east by the Lesser Antilles Arc (LAA), to the south by the shallow Venezuelan continental shelf and to the north by the Saba Bank (Fig. 1). Currently, the American plates are subducting below the Caribbean plate at a mean rate of 2 cm/y (DeMets et al., 2000). The LAA subduction zone marks the eastern boundary of the Caribbean Plate, whereas the Aves Ridge corresponds to the southern part of the remnant GAC that was exposed between approximately 88 and 59 Ma (Fox et al.,

1971; Bouysse et al., 1985; Bouysse & Westercamp, 1990; Neill et al., 2011). The Grenada Basin has long been considered a typical backarc basin between the Aves Ridge and the LAA. However, its morphology varies from a rough ~1000-2000 m deep bathymetry and a Moho ~25 km deep in the North and a flat ~3100 m bathymetry and a ~10-15 km deep Moho in the South (Gómez-García et al., 2019; Padron et al., 2021). This is a marginal basin partly underlain by oceanic crust (Christeson et al., 2008; Allen et al., 2019; Padron et al., 2021), adjacent to an oceanic island arc, that receives volcaniclastic debris from the bordering volcanic arc and, to a lesser degree, the remnant arc (Carey & Sigurdsson, 1984; Parra et al., 1986; Murray et al. 2018). However, previous sedimentological and geochemical studies have indicated that Grenada Basin sediments are originated from two principal sources: volcanogenic material from the LAA, and terrigenous material eroded from the South American continent (Pautrizel & Pons, 1981; Kinder et al., 1985; Bowles & Fleischer, 1985; Parra et al., 1986).

Seabed giant polygons and related polygonal faults

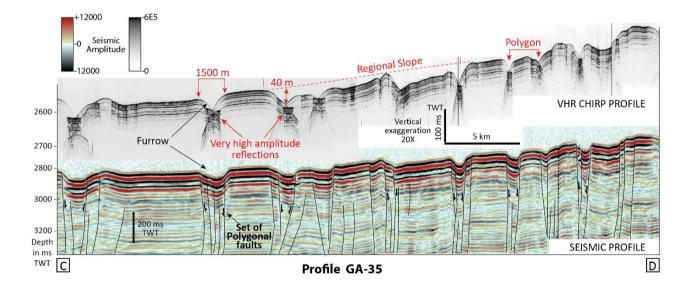
Seabed polygons are separated from the neighbouring polygons by 700-1500 m wide and 10-60 m deep furrows (compared to the regional seafloor) with a flat bottom (**Fig. 2**). The polygons are ranging from 2000 to 3000 m on average. However, in the SGB the seabed polygons are much wider by a factor of 50-to-100% where they can reach 5000 m in length, suggesting that the size of polygons depends on the location within the basin.

Figure 2: Top: Shaded relief map of seafloor along the seismic profile GA-35 showing 2 to 3 km wide polygons bounded by ~40 m deep furrows. Bottom: Seismic profile AB (GA-35 close-up view) displaying polygonal faults affecting a ~1000 ms TWT thick interval. The polygonal faults are organized in set of small-throw normal faults distributed beneath seafloor furrows. The furrows are the result of stacked depressions down to ~300 ms TWT below seafloor.

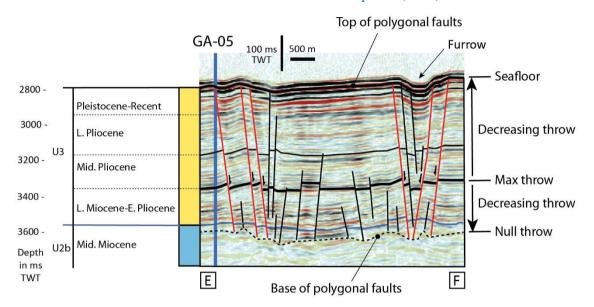


 On profile AB (GA-35 close-up view in sub-zone B), seafloor furrows are generally seen as small depressions affecting underlying horizons down to 200-300 ms TWT below seafloor (**Fig. 2**). The vertically stacked furrows are consistently located above small-scale faults affecting an interval ranging from 700 to 1200 ms TWT. The faults are characterized by various reflectors offsets, typically a few tens of ms TWT and they reach the seabed where they bound furrows. On high-resolution Chirp profiles, and despite a 20X vertical exaggeration, the polygons have very steep flanks (~3°), defining depressions (or furrows) that are 800-1500 m wide and 40 m deep compared to the 0,3° smooth regional slope (**Fig. 3**). Very high amplitude reflections occur right beneath the seabed creating large hyperbolae. A seismic profile displayed at the identical horizontal scale shows that each depression is bounded by faults reaching the seabed (**Fig. 3**). The polygonal faults are characterized on seismic profiles by an intense dimming of reflections on both edges of the fault planes suggesting that fluids are currently migrating upward.

Figure 3: Very high-resolution seismic profile (CHIRP) at the identical horizontal scale than the corresponding seismic profile GA-35. The furrows are affecting the present-day seafloor and they are ~1500 m wide and ~40 m deep. The seabed furrows represent the top of an underlying polygonal fault system (PFS). The bottom of furrows is characterized by very high amplitude reflections compared to well-bedded horizons between furrows.



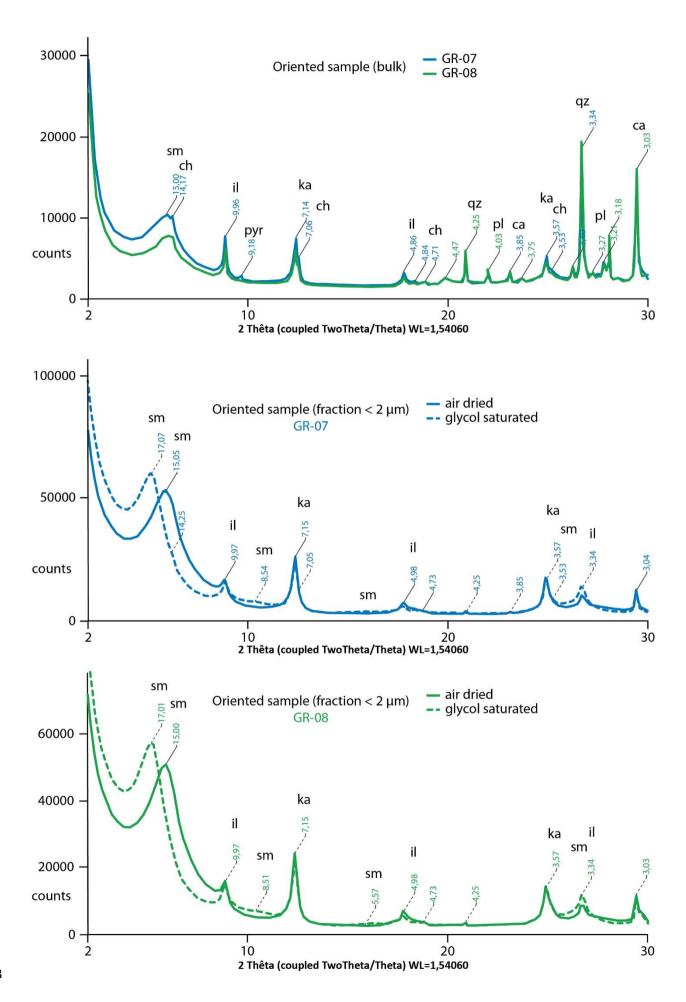
In more details all faults are normal and they are organised in set of 2-5 parallel faults (**Fig. 4**). Within the set of faults, the depressed reflections are vertically stacked and the offset along the fault plane is decreasing towards the seabed. At depth, the throw along a fault plane is progressively decreasing at the base of the polygonal fault interval where the lowest horizons do not appear affected (**Fig. 4**). The maximum throw along the fault planes has been identified at the transition between Early and Middle Pliocene (**Fig. 4**).



Nature of sediments

The present-day Antillean sediments are mainly of mafic-affinity, rich in pyroxenes and amphiboles but poor in quartz and biotite (in agreement with the andesitic composition of the volcanogenic material related to the LAA activity), whereas the South American supply is essentially of felsic-affinity, composed of quartz and phyllosilicate minerals, such as biotite, muscovite, and chlorite (Pautrizel & Pons, 1981). Clay mineralogy of two grab cores (GR-07 and GR-08) collected during the GARANTI cruise display very similar patterns. The bulk analysis shows a high clay content, mostly composed of smectite, illite/muscovite and kaolinite with subordinate chlorite and pyrophyllite, mixed with non-clay minerals such as pyroxenes, plagioclases, quartz and calcite (Fig. 5). The disappearance of chlorite and pyrophyllite X-ray reflections as well as the strong decrease in the peak intensity of illite/muscovite present in the XRD pattern of the fraction $<2 \mu m$ indicate that these minerals are coarse grained and probably related to clastic metamorphic-derived source (Fig. 5). The XRD patterns of the fraction $<2 \mu m$ are similar for both samples, with a very high smectite content and lower amounts of kaolinite and illite/muscovite. Based on cation exchange capacity measurement for the bulk material, the smectite content has been estimated to about 50% in both samples.


Figure 5: XRD analysis of grab cores GR-07 and GR-08. Top: bulk analysis displaying very similar patterns with a high clay content (smectite: sm, illite: Il, chlorite: ch and kaolinite: ka) and some other minerals (pyroxenes: py, plagioclases: pl, quartz: qz and calcite: ca). Bottom: analysis of the fraction <2 μm for both samples GR-07 (blue curves) and GR-08 (green curve) displaying very high smectite content, high kaolinite peaks and low illite peaks.




The SEM photographs shows that the sediments are dominated by smectite and kaolinite (**Fig. 6**). The calcite content is provided by the pelagic sedimentation of foraminifers although other minerals, such as feldspars (plagioclases), pyroxenes and quartz represent a minor contribution. The collected seabed sediments are primarily composed (>50%) of smectite at the grab cores location.

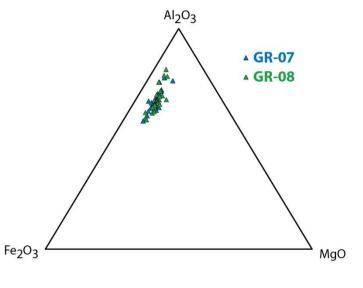
Chemical point analyses of the clay particles observed with SEM indicate that smectite is dioctahedral and is rich in Al and Fe with a layer charge mostly satisfied by K in interlayer position (Fig. 6). Such a chemical composition is similar to that of the potassic ferriferous beidellites characterized in the volcanogenic clay material in recent marine sediments (Desprairies and Bonnot-Courtois, 1980; Parra et al., 1985). In these sediments, smectite is generally derived from the diagenetic transformation of volcanogenic material (including volcanic ashes) into clay minerals. Conversely, kaolinite is usually derived from the weathering or the hydrothermal alteration of Al-bearing silicates in low pH environments and it is considered as a clastic material in marine sediments.


Figure 6: Top and bottom: SEM photographs of samples GR-07 (blue) and GR-08 (green). Both samples are dominated by smectite and kaolinite but smectite represents more than 50% of the bulk volume. The calcite peaks are derived from pelagic foraminifers; Middle left: Representative chemical analyses of smectites and the corresponding calculated structural formulae. Total iron was arbitrarily considered as Fe³⁺; Middle right: Al₂O₃-Fe₂O₃-MgO plots of the point chemical analyses of smectite particles from the two grab cores (GR-07 and GR-08) collected during the GARANTI cruise.






	GR-07	GR-08
SiO ₂	48.57	46.36
Al ₂ O ₃	19.65	19.84
Fe ₂ O ₃	7.12	10.17
MgO	2.53	2.13
TiO ₂	0.12	0.21
MnO	0	0
CaO	1.2	1.49
Na ₂ O	0.08	0.08
K ₂ O	3.13	3.16
Total	82.4	83.44
Number of c	ations (basis 11	oxygens)
Si	3.63	3.48
Al ^{IV}	0.37	0.52
Al ^{VI}	1.36	1.24
Mg	0.28	0.24
Fe ³⁺	0.4	0.57
Ti	<0.01	0.01
Mn	0	0
∑oct	2.04	2.06
Na	0.01	0.01
Ca	0.1	0.12
K	0.3	0.3







Seabed polygon organization

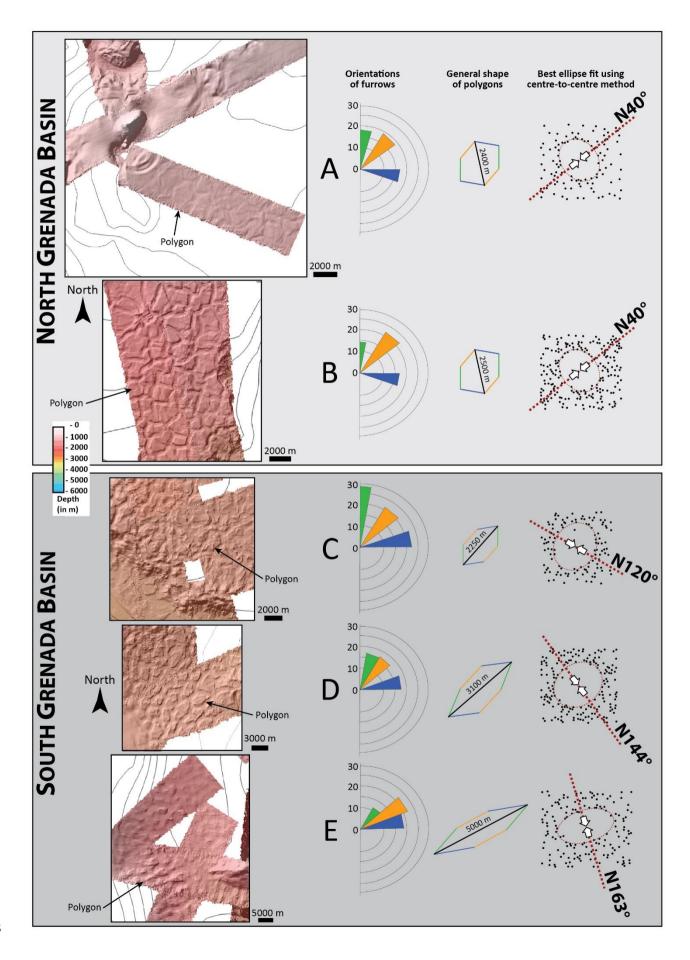
- The polygons in the sub-zones A and B are very similar in size and shape (Fig. 7). However, they are 10-
- 246 15 m deep in sub-zone A and 40 m deep in sub-zone B compared to the regional seafloor. They are
- characterized by 3 mains directions oriented N170-N10°, N30-50° and N90-110°, with lengths of 1260/1274,
- 248 1190/1208 and $1345/1374 \pm 15$ m respectively. The basic shape is a polygon with a major axis of $\sim 2400/2500$
- m in length in sub-zones A and B.

244

266

272

- The sub-zone C is characterized by polygon edges oriented N170-10°, N30-50° and N70-90° with lengths
- of 1070, 1274 and 1047 \pm 15 m respectively. This defines polygons with a major axis of ~2250 m in length on
- average and 40-60 m deep bounding seafloor furrows.
- 253 The sub-zone D is characterized by polygon edges oriented N10-30°, N30-50° and N70-90° with lengths
- of 1245 m \pm 15 m for every direction. They define elongated polygons with a major axis of ~3100 m in length
- on average and 30 m deep bounding seafloor furrows.
- The sub-zone E displays polygon edges oriented N30-50°, N50-70° and N70-90° with lengths of 1653,
- 257 1935 and 1677 ±15 m respectively. They define very elongated polygons with a major axis of ~5000 m in
- length, clearly visible on the bathymetric map. The seafloor furrows are 20-30 m deep.
- In the NGB the polygons are very similar in shape and orientation. The ellipses obtained from the centre-
- 260 to-centre method show a minor axis oriented N40° indicating the main direction of anisotropic contraction of
- polygons. In the SGB the polygons are more elongated and their orientation progressively rotates southward.
- Seafloor furrows are deeper in the north than in the south by a factor of two. The minor axes are oriented
- N120°, N144° and N163° respectively, indicating that they are progressively changing towards the SGB.
- 264 Consequently, two main areas are defined in the Grenada Basin in the north and the south by both the general
- shape of polygons and the direction of the minor axis obtained from the centre-to-centre method.
- Figure 7: Statistical analysis conducted on seafloor polygons bounded by furrows in sub-zones A to E.
- Polygons are very similar in size and shape in sub-zones A and B in the NGB, although they are getting longer
- from sub-zone C to E towards the SGB. This is confirmed by best fit ellipses obtained from the centre-to-
- 270 centre method, giving a minor axis oriented N40° in sub-zones A and B whereas it is turning from N120° in
- sub-zone C to N144° in sub-zone D and N163° in sub-zone E.



Discussion

274

275

276

277 278

279

280

281

282

283

284

285

286

287

288 289

290

291 292

293 294

295

296

297

298299

300 301

302

303

304

305 306

307

308

309

310

Origin of sediments and sequences

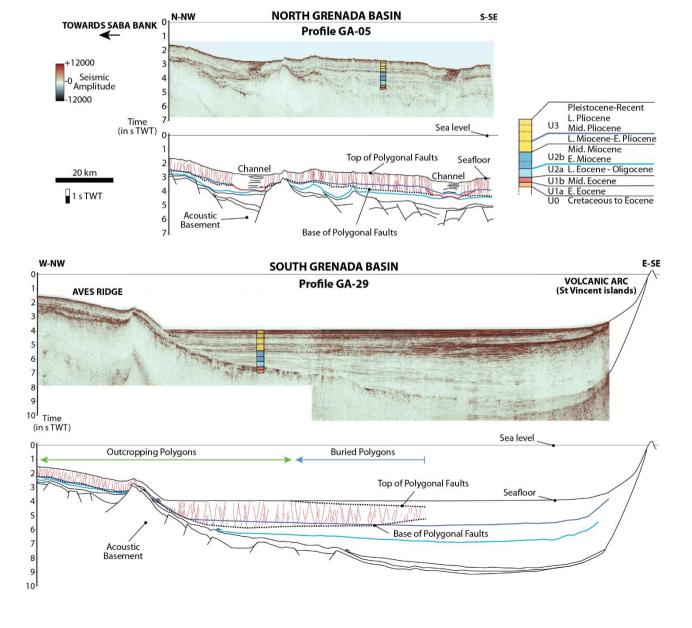
The volcanic arc is volumetrically the most important source for sediments, with abundant volcaniclastics being produced by explosive subaerial and/or subaqueous eruptions and secondary erosion of the arc complex (Carey & Sigurdsson, 1984). Except for direct ash-fall deposits, the recent sediments in the flanks of the Grenada Basin are composed of volcanogenic debris emplaced by turbidity currents and debris-flows coming from both the LAA (Carey & Sigurdsson, 1978; 1980; Sigurdsson et al., 1980; Deplus et al., 2001; Brunet et al., 2016; Le Friant et al., 2020; Seibert et al., 2020) and from the Aves Ridge (Bader et al., 1970; Holcombe et al., 1990). The hemipelagic sedimentation mixing dispersed ash and clastic clays coming from South America is the dominant process in the deeper part of the Grenada Basin (Sen Gupta et al., 1982), entering the Grenada basin by northward flowing Caribbean ocean currents (Corredor et al., 2004).

This mixed sedimentation is active since middle Miocene (Aitken et al., 2011) defining unit U3 (Fig. 8) identified on seismic sections as chaotic and semi-continuous tabular high amplitude reflectors (Garrocq et al., 2021). The LAA is composed of mostly andesitic igneous rocks (MacDonald et al., 2000) whose weathering products carry a distinctive signature. Smectites and kaolinite are the dominant clay minerals produced by the weathering of Lesser Antillean igneous rocks, with over twice as much smectite produced as kaolinite. Another typical weathering characteristic of an igneous island arc terrane is the absence of illite or illite-smectite mixed layers. Hydrothermal illite and illite-smectite mixed-layers may form in the geothermal fields related to the volcanic activity, as documented on the islands of Guadeloupe to Grenada (Parra et al., 1986; Mas et al., 2003; Mas et al. 2006; Murray et al., 2018). However, the spatial extension of the geothermal areas is too limited to exert a significant contribution to the clay material accumulated in marine sediments. Hence, high smectite and low illite contents are typical of sediments with a volcanogenic (Lesser Antillean) source (Pautrizel & Pons, 1981; Parra et al., 1986). Crustal terranes of the South American continent made of granites and gneisses act as the source area for non-volcanic abiogenic sediments deposited in the Caribbean. Tropical weathering of these continental rocks produces four dominant clay minerals: illite, kaolinite, smectites, and chlorite. This fine-grained terrigenous material is carried in suspension to the southeast Caribbean by major rivers, particularly the Amazon and the Orinoco (Bowles & Fleischer, 1985). Thus, a clay mineral assemblage characterized by high abundances of illite, kaolinite, chlorite and minor pyrophyllite is typical of a South American terrigenous source, as is the presence of detrital quartz (Pautrizel & Pons, 1981). Some deep channels across the Aves Ridge permitted the transport of the Venezuela Basin bottom water (commonly labeled Caribbean Bottom Water or CBW) into the Grenada Basin (Kinder et al., 1985).

Unit U2 (Early to Middle Miocene) was fed by the Orinoco whereas its delta front was oriented North-South towards the Grenada basin. During Tertiary times the Orinoco drainage basin and its associated delta has migrated eastward over more than 500 km because of the eastward deformation in north Venezuela due to the Caribbean plate/South America relative movements (Beck et al., 1990; Pindell, 2006, Audemard et al., 2009). Presently, the turbidite system issued from the present-day Orinoco delta develops at the eastern edge of the East Caribbean active margin partly above the large southern part of the Barbados accretionary prism

and downslope at the front of this prism, within the Demerara abyssal plain (Deville et al., 2015). Unit U2 is marked by a shallowing of the facies corresponding to a progressive infilling of the Grenada Basin (Garrocq et al., 2021). Sediments in Unit U1 are deep-water, pelagic and volcanogenic shale and siltstone, with some biogenic limestone in the deeper parts (Ysaccis, 1997), whereas seismic reflections in Unit U0 are very chaotic but they are well organized in some places, possibly related to cretaceous sediments.

Figure 8: Top: Seismic profile GA-05 and its line-drawing displaying the PFI in the NGB. The polygonal faults do not develop where deep turbiditic channels are present. The PFI is getting thicker southward affecting almost all unit U2. Units U0 to U3 were correlated on GARANTI seismic data from previous studies and ODP/DSDP wells (Garrocq et al., 2021); Bottom: Seismic profile GA-29 and its line-drawing displaying the PFI in the SGB. In both the western part of the SGB and the Aves Ridge, the polygonal faults are reaching the seafloor. The base of the PFI varies from west to east generally affecting the top of U2. In the eastern part of the SGB the PFI is thinning eastward (both the top and the base of the PFI are crosscutting stratigraphic horizons) and abruptly ends 40-70 km off the volcanic arc.



In the NGB, the polygonal faults reach the seafloor, except in the vicinity of deep turbiditic channels where they do not develop at all (**Fig. 8**). The PFI is getting progressively thicker southward as its base is getting deeper. However, the PFI abruptly ends at the toe of the Saba Bank (not shown in this study but visible on profile GA-15C in Cornée et al., 2021).

In the western part of the SGB, the PFS are affecting unit U3 (**Fig. 8**) and giant polygons are cropping out at the seabed. The base of PFI is not concordant with the base of unit U3 and, as shown on **Fig. 4**, it is undulating over the Grenada Basin within the top of unit U2, depending on the depth at which the faults have propagated downward. In the centre of the SGB the PFS do not reach the seafloor nor unit U2 where the PFI appears buried (500 ms TWT below seafloor) and thinner (700 ms TWT) defining a lenticular shape. The PFS abruptly end eastward at a distance of ~40-70 km from the LAA. On the Aves ridge, the PFI appears thinner by a factor of 2, which is correlated with thinner sedimentary sequences.

The total area covered by both outcropping and buried polygonal faults is about 75000 km² (55000 + 20000 km² respectively), defining a crescent shape more or less concordant with the shape of the Grenada Basin (**Fig** 1).

Polygonal faults orientations as a marker of basin extension

326 327

328

329

330

331

332

333

334

335336

337

338

339 340

341

342

343

344

345 346

347

348349

350 351

352

353

354

355

356

357358

359

360

361

362

The main hypothesis for polygonal faults formation considers a finite bed length extension and the development of conjugate fault planes with extensional offsets (apparent normal faults) due to a bulk volume loss of pore fluids. This process leads to a thinned sequence, which is partly compacted (Cartwright & Lonergan, 1996; Gay et al., 2004). The consequences are that the complex polygonal fault systems in mudstone dominated sequences formed due to volumetric contraction and concomitant fluid expulsion (Shin et al., 2008; Gay et al., 2004; Gay et al., 2007) that leads to shrinkage in mud-dominated sequences (Cartwright & Lonergan 1996; Dewhurst et al. 1999). Normal faulting related to burial and sediment loading is not a common process that has been already proposed for rocks deformation, probably because soft sediments like clays have a specific rheological behaviour. The dominant orientation of minor axis of fabric ellipses obtained from the centre-to-centre method as well as their bending in the slope direction suggests the interaction of gravity-driven shearing of the compacting interval. For example, sedimentary structures, such as dewatering pipes and sand volcanoes (Waldron, 1988), may display diffuse outlines but nonetheless show anticlustered distributions. A radial stress tension related to the volumetric contraction of clay could allow to reduce the lithostatic mean stress, also increasing the differential stress, and then to reach shear failure along a Coulomb-type conventional envelope. However, this process assumes that 1) the faulted material has a common frictional envelope, 2) the lithostatic stress state prior to faulting due to compaction was sub-critical (i.e. close to shear failure), and/or 3) the stress tension related to the volumetric change is large enough. In such unlithified and uncompacted clay sediments, the coefficient of Earth pressure at rest (Ko) is generally large (0.45-0.8) implying a little differential stress due to the vertical loading (Earl, 1997; James, 2006). This suggests that a high horizontal tension due to internal contraction is needed to get the failure envelope (Cartwright & Lonergan, 1996), coupled to an external regional extension (Laurent et al., 2012; Bureau et al., 2013). This model suggests that

364 365

366

367

368

369

370

371

372373

374

375

376377

378

379380

381 382

383

384

385 386

387

388 389

390

391 392

393

394 395

396397

398 399

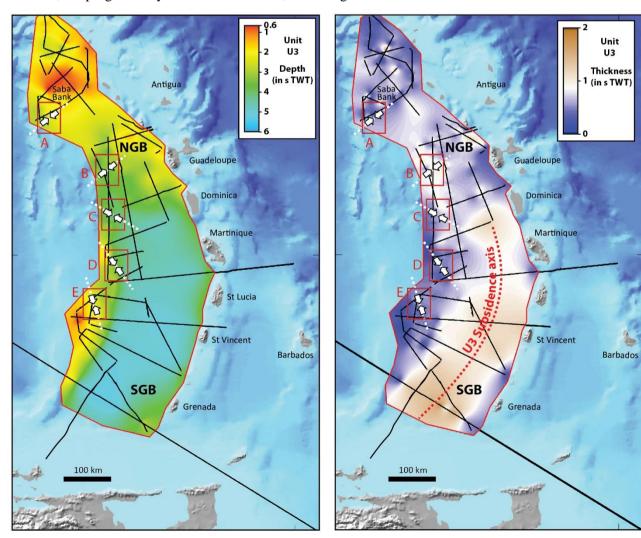
progressive sediment loading acts as a centrepiece in the initiation and propagation of polygonal faults (Gay et al., 2004; Gay et al., 2007; Reiche et al., 2011). It also implies that, at great burial depths, the compaction through the process of volumetric contraction ends and the dissolution-precipitation mechanisms become dominant (Gay et al., 2004). Clausen et al. (1999) have suggested that PF developed within a broadly polygonal array due to gravitational sliding influenced by far-field tectonic stresses, even if Wrona et al. (2017) have recently suggested that such processes played no or an imperceptible role in the growth of this specific North Sea system. However, the hypothesis that layer-parallel displacements of these faults are accommodated by regional extension of the host strata has been confirmed in various basins, such as in the Lower Congo Basin (Gay et al., 2004) or in the Angola basin (Ho et al., 2018), and more recently by field studies showing that a radial extension may account for PFS development (Antonellini & Mollema, 2015; Petracchini et al., 2015). Syn-thrusting non-diagenetic polygonal normal faults were reported in the Cingoli anticline. The PF nucleated into multi-directional stretching processes that are consistent with the fault slip indicators (Petracchini et al., 2015). This study also reported that faults are not systematically parallel to the general trending anticline axis suggesting an evolving pattern of PFS influenced by structural paleo-stresses conditions. So, the development of PFS at the seabed could thus be indicative of the present-day strain state within the sedimentary column (Tuckwell et al., 2003; Ho et al., 2018; Jitmahantakul et al., 2020).

In the NGB, the strain ellipses show a similar minor axis orientation of N40° in both areas A and B, meaning that all polygons are contracting following the same major direction. It is now commonly admitted that such direction of contraction is parallel to the minimum principal stress σ 3 (Petracchini et al., 2015; Ho et al., 2018), which represent a direction of extension within the sedimentary column. So, we assume here that the PFI is currently in extension following one major direction of N40°. The forearc-backarc domain has undergone a regional subsidence and a NE-SW extension since Late Miocene, evidenced in the Northern Lesser Antilles forearc (Boucard et al., 2021) and in the intra-arc Kalinago Basin (Cornée et al., 2021). The N40° extension evidenced from PF orientations thus may indicate that the upper sedimentary cover (unit U3 at least) is submitted to similar processes in the backarc. During this period, uplifts phases were moderate compared to this subsidence, which has submerged islands and previously uplifted areas (Bouysse, 1988; Mann et al., 1995; Feuillet et al., 2010; Philippon et al., 2020a; Legendre et al., 2018; Cornée et al., 2020; Cornée et al., 2021). The extensive deformation has triggered deeply-rooting NW-SE faults in the forearc (Boucard et al., 2021) and in the Kalinago Basin (Cornée et al., 2021). This is possibly explained by thermal relaxation related to the cessation of arc activity in the northeastern LAA (MacPhee et al., 1989; Jany et al., 1990; Philippon et al., 2020b) and/or by distal tectonics influence of subduction dynamics (Boucard et al., 2021). The more recent and continuous subsidence since Late Miocene - Early Pliocene may explain shallower depths of both the present-day seafloor and the base of unit U3, with an average depth of 2 s TWT (Fig. 9). The isopach map of unit U3 shows a constant thickness of about 0.7-0.8 s TWT, even in the area of Saba Bank, indicating a homogeneous subsidence in the entire area (Fig. 9).

In the SGB, the ellipses show a change in direction of the minor axis, indicating varying orientations of the extension of the PFI pointing towards the centre of the SGB where the curved depocenter of unit U3 follows

the curvature of the modern volcanic arc (**Fig. 9**). The major faults identified in the SGB (Speed & Westbrook, 1984; Pindell & Barrett, 1990; Pindell & Kennan, 2009; Aitken et al., 2011; Garrocq et al., 2021) do not seem to control the orientation of PF, indicating that the upper part of the sedimentary column, particularly unit U3, is actually in extension following a general subsidence in the south. In this area, the subsidence has significantly increased from Late Miocene to present, possibly explained by a southeastward regional tilting and/or a greater sediment compaction in response to sediment loading in the basin (Garrocq et al., 2021). The base of unit U3 is characterized by a sharp change in average depth from 2 to 5 s TWT west off Dominica island and a slight deepening to the South where it reaches about 6 s TWT west off Grenada island (**Fig. 9**). However, the isopach map of unit U3 shows a curved NE-SW depocenter with a maximum thickness of 2,3 km in the southwest indicating a higher subsidence rate in the south.

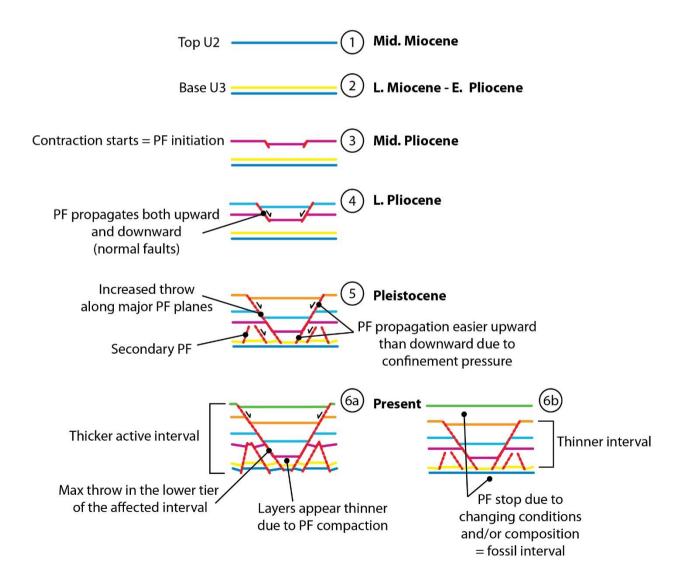
Figure 9: Left: isochron map of the base of U3 displaying a crescent shape following the LAA. There is a sharp change west off Dominica where U3 is strongly deepening of ~3 s TWT. From Dominica to the south of Grenada Island the base of U3 is slightly deepening to reach ~5,5 s TWT. U3 is very shallow on Saba Bank and on top of the Aves Ridge. Right: Isopach map of U3 showing a homogeneous thickness in the NGB. In the SGB, U3 progressively thickens southward, indicating a differential subsidence between north and south.



Factors controlling the initiation and propagation of polygonal faults

Lithological analyses conducted on wells penetrating polygonal fault intervals show that the amount of shrinkage in layers appears to increase as the grain size decreases and smectite content increases (Dewhurst et al., 1999; Gay et al., 2007). This composition forms a fine texture of flocculated particles, 2 µm in size, submitted to shrinkage upon drying leaving voids that are about 5 µm in width (Forsberg & Locat, 2005). This process occurs at a microscale, and could explain 1) the spontaneous contraction of mud-dominated sediments, leading to the formation of normal faults at a wider scale and 2) the development of polygonal faults outcropping at the seabed, meaning that the volumetric contraction can form during early compaction, leading to a rapid bulk volume loss.

Figure 10: Schematic sketch illustrating the initiation and propagation of PF starting at the seabed. The PFS started at the transition between Early and Middle Pliocene. They are then propagating both upward and downward during sedimentation and as long as the sediment composition remains clay- and smectite-rich and the extension is large enough to allow proper contraction of sediments.



434

435

436

437

438

439

440

441 442

443 444

445

446 447

448

449

450 451

452

453

454

455

456 457

458

459 460

461

462

463 464

465

466

467

The PF initiation and propagation in the Grenada Basin can be summarized in an evolutionary model taking into account their morphology both at the seabed and on seismic profiles (Fig. 10). Unit U2 was fed by clastic metamorphic material coming from the Orinoco delta while it was oriented NS, which is not compatible with spontaneous volumetric sediment contraction at seabed (stage 1). During Late Miocene the lateral shift of the Orinoco river on the eastern flank of the LAA has limited the coarser metamorphic material input into the Grenada basin (Diaz de Gamero, 1996; Escalona & Mann, 2010). The base of unit U3 was more and more fed by smectite-rich sediments derived from the volcanic arc and/or coming from the South American continent through the CBW current (stage 2) and the contraction started during the Middle Pliocene (stage 3). The process of contraction has gone on as long as sediments deposited at the seabed had the composition required for PF development (Gay et al., 2007; Jackson et al., 2014). Increased dewatering during burial implied more displacement along faults (Jitmahantakul et al., 2020), which would continue to grow as long as the dewatering cell contracted volumetrically (stage 4). The PF propagated both upward and downward although the progressive reduction in bed length through contraction was balanced by an incremental increase in the amount of displacement distributed along the faults (stage 5). Fault propagation is much easier towards the seabed than at depth due to the confinement pressure, and the throw maximum along major PF planes is always found in the lower tier of the affected interval. At depth, secondary faults are initiated due to sediment loading in order to better drain the centre of polygons (stage 5). They display lower amount of displacement than the major polygonal faults at the same stratigraphic level, confirming that the nucleation of PF occurred where/when the throw is maximum (i.e. Middle Pliocene) (stage 6a). The kinematic model of polygonal fault growth in which the propagation of faults is discontinuous during basin infilling leads to a 4D interpretation of the whole polygonal faut system. In the eastern part of the SGB, the polygonal fault interval appears buried and the PFI is thinning towards the east, cross-cutting stratigraphic horizons. The eastern part of the Grenada Basin can be considered as a fossil interval of PF (stage 6b), whereas polygonal faulting remains active to the west and although the initiation point is at the same stratigraphic level both in east and west. This could reflect 1) a progressive westward migration of the extension domain affecting the upper part of the sedimentary column or 2) the western area remains dominated by clay- and smectite-rich sedimentation, whereas the eastern area has received different lithologies. Flank collapse events have occurred all along the LAA, resulting in debris avalanches, some of them involving large volumes of material (Deplus et al., 2001, Brunet et al., 2016). A striking characteristic of the deposits in the Grenada Basin is the presence of a thick chaotic unit in seismic data, about 250 ms TWT in thickness, west off emerged islands in the deep basin. Some of the debris avalanches have evolved into debris flows and turbidity currents, feeding the eastern deep basin with coarser material (Deplus et al., 2001). At this point, the change in sediment input (and composition) seems the most probable cause for stopping PF propagation in the east Grenada Basin.

Model of polygonal faults in the asymmetric basin of Grenada

Major differences in depths, morphologies and PF between the NGB and the SGB are evidenced along a NS profile (GH) (Fig. 11):

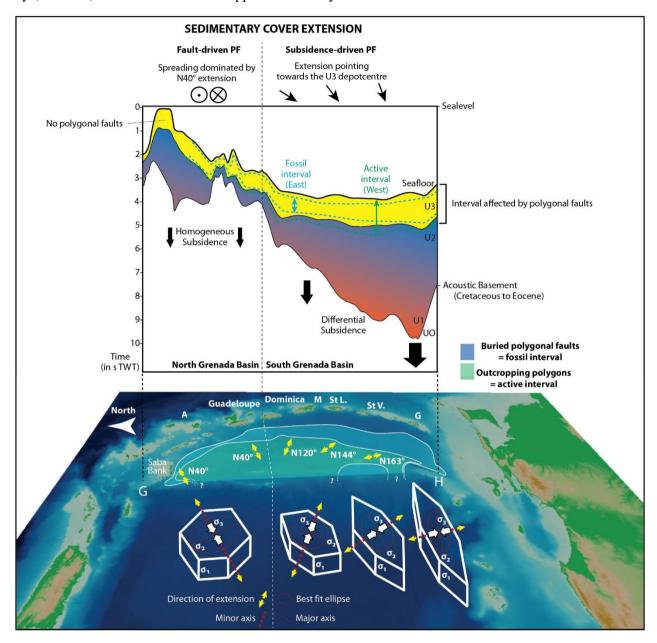
 > The basin infilling is controlled by the available space for sedimentation. Due to repeated episodes of uplift and emersion in the north, the thickness of the sedimentary cover is relatively thin with a maximum of about 3 s TWT south of Saba Bank and west of Antigua. Unit U3 appears isopachous with a seabed slightly deepening to the south, indicating that the present-day subsidence is homogeneous in the area. The continuous subsidence in the south since Eocene has led to a very thick sedimentary cover of about 6 s TWT between the Aves Ridge and the Grenada Island. Unit U3 is thickening southward with a relative flat seabed, indicating an actual differential subsidence which is stronger in the south.

> Classical normal faults usually propagate parallel to the principal stress σ 1, while hydraulic fractures open in parallel to the intermediate horizontal stress σ 2 and against the minimum principal stress σ 3 (Cosgrove, 1995). However, PFS do not follow such behavior due to the anisotropy of unlithified cohesive fine-grained sediments and the anisotropic stress attributed to perturbations of the regional stress field can control the PF orientations (Ho et al., 2018). Volumetric contraction is a spontaneous process forming polygons by joints growing from an initiation point in all directions at the same time, such as in cooling lava flows (Aydin & DeGraff, 1988). In sedimentary basins, σ 1 is generally vertical and corresponds to the lithostatic vertical stress (σ 0) and we assume here that σ 2 and σ 3 are respectively perpendicular and parallel to the minor axis of fabric ellipses obtained from the centre-to-centre method. In the north, the PFI abruptly ends at the toe of Saba Bank, a lithified reefal and red algal platform (Cornée et al., 2021) in which PF cannot develop. PF are controlled by a general N40° extension of the present-day backare basin. In the south, PF are following the deepest point of subsidence actually towards the south. The active interval of PF has continued growing until the present day in the centre and in the west of the Grenada Basin whereas it has stopped or never developed in the east due to coarser and/or less smectite-rich input coming from the active LAA.

> Between the NGB and the SGB, the change in depths, morphologies and polygonal faults orientations is sharp, suggesting that both basins are presently submitted to very different tectonic regimes. The boundary between both PF domains is estimated to be west off Dominica island, which is consistent with a NGB underlain by about 90 Ma subducted lithosphere, whereas the subducted lithosphere is up to 120 Ma old beneath the SGB (Müller et al., 2019). This is confirmed by a basement that remains high in the north, reaching a maximum of about 4 s TWT in depth, although it is strongly deepening in the south, reaching a maximum of 10 s TWT. This limit between two underlying geodynamic domains may actually be recorded by shallow PFI in the backarc domain.

Figure 11: Model of PF occurrence in the Grenada Basin. Between north and south the change in depths, morphologies and polygonal faults orientations is sharp, suggesting that both basins are actually submitted to very different tectonic regimes. The best fit ellipses extracted from the centre-to-centre method allowed the identification of preferential contraction orientations in unit U3. It is assumed that the minor axis of the ellipse represents the main orientation of volumetric contraction of sediments and it can be related to the minimum principal stress σ 3. σ 1 and σ 2 orientations are deduced from the orientation of σ 3. The extension is N40° and remains constant in the NGB, although it is changing (N120° to N144° to N163°) in the SGB, following the

U3 depocenter. Giant seabed polygons in the Grenada Basin and the underlying PFS are markers of the present-day (or recent) strain state within the upper sedimentary column.



Conclusion

A regional acquisition of seismic data and multibeam imagery at a basin scale provided new insights on the recent Grenada Basin history and improved the understanding of post-depositional processes occurring in PFI. We have identified giant seabed polygons covering the widest area ever found on Earth, with a surface of approximately 55000 km², and even up to 75000 km² taking into account those which do not reach the seafloor in the centre and the eastern Grenada Basin. Moreover, the western extent of the PFS area is limited by our investigation area but we suspect that most of the Aves Ridge and even its western flank is concerned.

The horizon depths, seabed and thickness morphologies are very different in the NGB and the SGB, which is consistent with their respective and very different geodynamic histories. The NGB underwent repeated

episodes of uplift (including aerial exposures at some places) and subsidence although the SGB is on a continuous state of subsidence since Eocene. They are both subsiding since middle Pliocene but at different rates.

Surprisingly, different orientations of polygons have been evidenced in both domains. The polygons are very regular in the north, whereas they are more elongated in the south. The centre-to-centre method applied to seabed polygons provided major orientations of extension needed for polygons to initiate. In the NGB minor axes are oriented N40°, indicating a general NE-SW extension of the upper part of the sedimentary cover. This could indicate that the backarc basin is currently submitted to similar processes than the forearc. In the SGB, minor axes are progressively turning towards the south, pointing out the actual maximum subsidence point.

In both cases, these observations imply that the development of PFS at the seabed could thus be indicative of the present-day strain state within the upper sedimentary column. Further investigations, including extensive seismic acquisitions and sampling, must be considered in order to completely map the extent of both active and fossil/buried intervals in the entire Aves Ridge area as PFI could be a marker of both actual or passed strain states within affected intervals, which is of high interest for the characterization of tectonic contexts.

Aknowledments:

517

518519

520

521

522

523

524 525

526527

528

529 530

531

532

533

534

535536

537

538

539

540

This work was supported by the INSU TelluS-SYSTER grant call 2017, the GAARAnti project (ANR-17-CE31-0009), the GARANTI Cruise (2017). We are indebted to Saba Bank Resources N.V. and managing director Clark Gomes-Casseres for the provision of seismic lines of the Saba Bank. We gratefully thank the captain and crew of R/V L'Atalante, as well as the technical staff of Genavir for having successfully completed samples the acquisition of seismic data and dredge during **GARANTI** cruise (https://doi.org/10.17600/17001200). Multichannel seismic processing was performed with Geovation software of CGG and Seismic Unix. All geophysical data and GARANTI cruise data are available on demand at SISMER (www.ifremer.fr/sismer/).

References

- Aitken, T., Mann, P., Escalona, A., & Christeson, G. L. (2011). Evolution of the Grenada and Tobago basins and implications for arc migration. Marine and Petroleum Geology, 28(1), 235–258
- Allen, R. W., Collier, J.S., Stewart, A. G., Henstock, T., Goes, S., & Rietbrock, A., and the VoiLA Team
- 544 (2019). The role of arc migration in the development of the Lesser Antilles: A new tectonic model for the
- 545 Cenozoic evolution of the eastern Caribbean. Geology, 47(9), 891–895. doi:
- 546 https://doi.org/10.1130/G46708.1
- Antonellini, M., & Mollema, P. N. (2015). Polygonal deformation bands. Journal of Structural Geology, 81,
- 548 45-58

- Audemard, F. A., Keith J. H., Lorente, M. A., & Pindell, J. L. (2009). Key issues on the post-Mesozoic southern
- Caribbean Plate boundary. Geological Society Special Publications, 328, 569-586 DOI:
- 551 10.1144/SP328.23
- Aydin, A. & DeGraff, J. M. (1988). Evolution of polygonal fracture patterns in lava flows. Science, 239, 441-
- 553 532
- Bader, R. G., Gerard, R. D., Benson, W.E., Bolli, H.M., Hay, W.W., Rothwell, W.T., et al. (1970). Initial
- Reports of the Deep Sea Drilling Project, Site 30. Ocean Drilling Program, College Station, TX.
- doi:10.2973/dsdp.proc.4.1970
- Beck, C., Ogawa, Y., & Dolan, J. (1990). Eocene paleogeography of the southeastern Caribbean: relations
- between sedimentation on the Atlantic abyssal plain at site 672 and evolution of the South America
- margin. In: Mascle, A., & Moore, J.C. (Eds.), Proc. ODP, Sci. Results, 110. Ocean Drilling Project,
- 560 College Station, TX, 7-15
- Berndt, C., Jacobs, C., Evans, A., Gay, A., Elliott, G., Long, et al. (2012). Kilometre-scale polygonal seabed
- depressions in the Hatton Basin, NE Atlantic Ocean: Constraints on the origin of polygonal faulting.
- 563 Marine Geology 332–334, 126–133
- Boschman, L. M., van Hinsbergen, D. J., Torsvik, T. H., Spakman, W., & Pindell, J. L. (2014). Kinematic
- reconstruction of the Caribbean region since the Early Jurassic. Earth-Science Reviews, 138, 102–136.
- Boucard, M., Marcaillou, B., Lebrun, J-F., Laurencin, M., Klingelhoefer, F., Laigle, M., et al. (2021).
- Paleogene V-shaped basins and Neogene subsidence of the Northern Lesser Antilles Forearc. Tectonics,
- 568 40, e2020TC006524. https://doi.org/10.1029/2020TC006524
- Bouysse, P., Andreieff, P., Richard, M., Baudron, J., Mascle, A., Maury, R., et al. (1985). Aves swell and
- northern Lesser Antilles rodge: Rock-dredging results from ARCANTE 3 cruise. In Mascle, A. (Ed.),
- 571 Caribbean geodynamics. Paris: Editions Technip. 65–76
- Bouysse, P., (1988). Opening of the Grenada backarc basin and evolution of the Caribbean Plate during the
- Mesozoic and early Paleogene: Tectonophysics, 149(1-2), 121-143
- Bouysse, P., & Westercamp, D. (1990). Subduction of Atlantic aseismic ridges and Late Cenozoic evolution
- of the Lesser Antilles island arc. Tectonophysics, 175, 349–380.
- Bowles, F. A. & Fleischer, P. (1985). Orinoco and Amazon river sediment input to the eastern Caribbean Sea.
- 577 Marine Geology, 68, 53-72.
- Brunet, M., Le Friant, A., Boudon, G., Lafuerza, S., Talling, P., Hornbach, M., et al., and the IODP Expedition
- 579 340 Science Party (2016). Composition, geometry, and emplacement dynamics of a large volcanic island
- landslide offshore Martinique: from volcano flank-collapse to seafloor sediment failure? Geochemistry,
- 581 Geophysics, Geosystems, 17(3), 699–724. DOI: 10.1002/2015GC006034
- 582 Bureau, D., Mourgues, R., Cartwright, J., Foschi, M., Abdelmalak, M. M. (2013). Characterization of
- interactions between a pre-existing polygonal fault system and sandstone intrusions and the determination
- of paleo-stresses in the Faroe-Shetland basin. Journal of Structural Geology, 46, 186-199. DOI:
- 585 10.1016/j.jsg.2012.09.003

- 586 Carey, S. & Sigurdsson, H. (1978). Deep-sea evidence for distribution of tephra from the mixed magma
- eruption of the Soufriere of St. Vincent, 1902: ash turbidites and air fall. Geology, 6, 271-74
- Carey, S. & Sigurdsson, H. (1980). The Roseau Ash: deep-sea tephra deposits from a major eruption on
- 589 Dominica, Lesser Antilles Arc. Journal of Volcanology and Geothermal Research, 7, 67–86
- 590 Carey, S. & Sigurdsson, H. (1984). A model of volcanogenic sedimentation in marginal basins. Geological
- Society Special Publication, 16, 37–58
- 592 Cartwright, J. A. (1994). Episodic basin-wide hydrofracturing of overpressured Early Cenozoic mudrock
- sequences in the North Sea Basin. Marine and Petroleum Geology, 11 (5), 587–607
- 594 Cartwright, J. & Lonergan, L. (1996). Volumetric contraction during the compaction of mudrocks: a
- mechanism for the development of regional-scale polygonal fault systems. Basin Research, 8, 183–193
- 596 Cartwright J. (2011). Diagenetically induced shear failure of fine-grained sediments and the development of
- polygonal fault systems. Marine and Petroleum Geology, 28(9), 1593–610
- 598 Christeson, G. L., Mann, P., Escalona, A., & Aitken, T.J. (2008), Crustal structure of the Caribbean-
- northeastern South America arc-continent collision zone. Journal of Geophysical Research, 113, B08104,
- doi:10.1029/2007JB005373
- Clausen, J. A., & Korstgård, J. A. (1993). Small scale faulting as an indicator of deformation mechanism in
- the Tertiary sediments of the northern Danish Central Trough. Journal of Structural Geology, 15, 1343–
- 603 1358
- 604 Clausen, J.A., Gabrielsen, R.H., Reksnes, P.A., Nysaether, E. (1999). Development of intraformational
- 605 (Oligocene–Miocene) faults in the northern North Sea: influence of remote stresses and doming of
- Fennoscandia. Journal of Structural Geology, 21 (10), 1457–1475. doi: 10.1016/S0191-8141(99)00083-
- 607 8
- 608 Cornée, J-J., BouDagher-Fadel, M., Philippon, M., Léticée, J-L., Legendre, L., Maincent, G., et al. (2020).
- Paleogene carbonate systems of Saint Barthélemy, Lesser Antilles: stratigraphy and general organization.
- Newsletters on Stratigraphy, doi:10.1127/nos/2020/0587
- 611 Cornée, J-J., Münch, P., Philippon, M., BouDagher-Fadel, M., Quillévéré, F., Melinte-Dobrinescu, M., et al.,
- and the GARANTI and ANTITHESIS Scientific Parties (2021). Lost islands in the northern Lesser
- Antilles: a possible milestone in the Cenozoic dispersal of terrestrial organisms between South-America
- and the Greater Antilles. Earth Sciences Reviews. Accepted
- 615 Corredor, J., Moreli, J., Lopez, J., Capella, J., Armstrong, R. (2004). Cyclonic eddy entrains Orinoco river
- plume in Eastern Caribbean. EOS Transactions American Geophysical Union 85 (20), 197–201
- 617 Cosgrove, J. (1995). The expression of hydraulic fracturing in rocks and sediments, Geological Society Special
- 618 Publication, 92, 187–196
- Davies, R. J., Ireland, M. T., & Cartwright, J. (2009). Differential compaction due to irregular topology of a
- diagenetic reaction boundary: a new mechanism for the formation of polygonal faults. Basin Research,
- 621 21, 354–359

- DeMets, C., Jansma, P. E., Mattioli, G. S., Dixon, T. H., Farina, F., Bilham, R., et al. (2000). GPS geodetic
- 623 constraints on Caribbean-North America plate motion. Geophysical Research Letters, 27(3), 437–440.
- 624 <u>https://doi.org/10.1029/1999GL005436</u>
- Deplus, C., Le Friant, A., Boudon, G., Komorowski, J-C., Villemant, B., Harford, C. et al. (2001). Submarine
- evidence for large-scale debris avalanches in the Lesser Antilles Arc. Earth and Planetary Science Letters,
- 627 192(2), 145-157. DOI: 10.1016/S0012-821X(01)00444-7
- Desprairies, A. & Bonnot-Courtois, C. (1980). Relation entre la composition des smectites d'altération sous-
- marine et leurs cortèges de terres rares. Earth and Planetary Science Letters, 48(1), 124-130
- 630 Deville, E., Mascle, A., Callec, Y., Huyghe, P., & Lallemant, S. (2015). Tectonics and sedimentation
- interactions in the east Caribbean subduction zone; an overview from the Orinoco Delta and the Barbados
- accretionary prism. Marine and Petroleum Geology, 64, 76-103. DOI: 10.1016/j.marpetgeo.2014.12.015
- Dewhurst, D. N., Cartwright, J., Lonergan, L. (1999). The development of polygonal fault systems by syneresis
- of colloidal sediments. Marine and Petroleum Geology, 16, 793–810
- Diaz de Gamero, M. L. (1996). The changing course of the Orinoco river during the neogene: a review.
- Palaeogeography, Palaeoclimatology, Palaeoecology, 123, 385–402
- Earl, E. (1997). Assessment of the behaviour of field soils during compression. Journal of Agricultural
- Engineering Research, 68, 147–157
- Escalona, A., & Mann, P. (2010). Tectonics, basin subsidence mechanisms, and paleogeography of the
- 640 Caribbean-South American plate boundary zone. Marine and Petroleum Geology, 28, 8–39.
- 641 https://doi.org/10.1016/j.marpetgeo.2010.01.016
- Feuillet, N., Leclerc, F., Tapponnier, P., Beauducel, F., Boudon, G., Le Friant, A., et al. (2010). Active faulting
- induced by slip partitioning in Montserrat and link with volcanic activity: New insights from the 2009
- 644 GWADASEIS marine cruise data. Geophysical Research Letters, 37, L00E15.
- 645 https://doi.org/10.1029/2010GL042556
- Forsberg, C. F., & Locat, J. (2005). Mineralogical and microstructural development of the sediments on the
- Mid-Norwegian margin. Marine and Petroleum Geology, 22 (1–2), 109–122
- Fox, P. J., Schreiber, E., & Heezen, B. C. (1971). The geology of the Caribbean crust: Tertiary sediments,
- granitic and basic rocks from the Aves Ridge. Tectonophysics, 12(2), 89–109
- 650 Garrocq, C., Lallemand, S., Marcaillou, B., Lebrun, J-F., Padron, C., Klingelhoefer, F., et al., and the
- GARANTI cruise team (2020). Genetic relations between the Aves Ridge and the Grenada back-arc basin,
- East Caribbean Sea. Journal of Geophysical Research: Solid Earth, 126, e2020JB020466.
- https://doi.org/10.1029/2020JB020466
- 654 Gay, A., Lopez, M., Cochonat, P., & Sermondadaz, G. (2004). Polygonal faults-furrows system related to
- early stages of compaction Upper Miocene to present sediments of the Lower Congo Basin. Basin
- 656 Research, 16, 101–116
- 657 Gay, A., & Berndt, C. (2007). Cessation/reactivation of polygonal faulting and effects on fluid flow in the
- Vøring Basin, Norwegian Margin. Journal of the Geological Society of London, 164, 129–141

- 659 Ghalayini, R., & Eid, C. (2020). Using polygonal layer-bound faults as tools to delimit clastic reservoirs in the
- Levant Basin offshore Lebanon. AAPG Bulletin, 104(3), 629-656. DOI: 10.1306/07151918155
- 661 Gómez-García, Á. M., Meeßen, C., Scheck-Wenderoth, M., Monsalve, G., Bott, J., Bernhardt, A. et al. (2019).
- 3D Modeling of Vertical Gravity Gradients and the Delimitation of Tectonic Boundaries: The Caribbean
- Oceanic Domain as a Case Study: Geochemistry, Geophysics, Geosystems, 20(11), 5371-5393
- 664 Goulty, N. R. (2002). Mechanics of layer-bound polygonal faulting in fine-grained sediments. Journal of the
- Geological Society of London, 159, 239–246
- Goulty, N. R. (2008). Geomechanics of polygonal fault systems: a review. Petroleum Geoscience, 14, 389–
- 667 397
- Hansen, D. M., Shimeld, J. W., Williamson, M. A., & Lykke-Andersen, H. (2004). Development of a major
- polygonal fault system in Upper Cretaceous chalk and Cenozoic mudrocks of the Sable Subbasin,
- 670 Canadian Atlantic margin. Marine and Petroleum Geology, 21, 1205–1219
- Hansen, J. P. V., Cartwright, J. A., Huuse, M., & Clausen, O. R. (2005). 3D seismic expression of fluid
- 672 migration and mud remobilization on the Gjallar Ridge, offshore mid-Norway. Basin Research, 17, 123-
- 673 139
- He, C., Tang, C., Huang, D., & Shi, S., (2010). Polygonal faults in the Sanzhao sag of the Songliao basin: their
- significance in hydrocarbon accumulation. Mining Science and Technology, 20, 300–305
- 676 Ho, S., Hovland, M., Blouet, J-P., Wetzel, A., Imbert, P., & Carruthers, D. (2018). Formation of linear
- planform chimneys controlled by preferential hydrocarbon leakage and anisotropic stresses in faulted
- fine-grained sediments, offshore Angola. Solid Earth, 9, 1437-1468. https://doi.org/10.5194/se-9-1437-
- 679 2018
- Holcombe, T. L., Ladd, J. W., Westbrook, G., Edgar, N. T., & Bowland, C. L. (1990). Caribbean marine
- geology; ridges and basin of the plate interior. In: Dengo, G., Case, J. E.(Eds.), The Caribbean Region,
- the Geology of North America. Geological Society of America, Boulder, CO, 231-260
- 683 Ireland, M. T., Davies, R. J., Goulty, N. R., & Carruthers, D. (2011). Structure of a silica diagenetic
- transformation zone: the Gjallar Ridge, offshore Norway. Sedimentology, 58, 424–441
- 685 Iturralde-Vinent, M. A. & MacPhee R. D. E. (1999). Paleogeography of the Caribbean region: implications
- for Cenozoic biogeography. Bulletin of the American Museum of Natural History, 95p
- Jackson, C., Carruthers D., Mahlo S., & Briggs O. (2014). Can polygonal faults help locate deep-water
- 688 reservoirs? AAPG Bulletin, 98(9), 1717–1738
- James, D. M. D. (2006). Discussion on development of polygonal fault systems: a test of hypotheses. Journal
- of the Geological Society of London, 162, 587–590
- Jany, I., Scanlon, K. M., & Mauffret, A. (1990). Geological interpretation of combined seabeam, gloria and
- seismic data from Anegada passage (Virgin Islands, north Caribbean). Marine Geophysical Researches,
- 693 12, 173-196

- Jitmahantakul, S., Chenrai P., Kanjanapayont P., & Kanitpanyacharoen W. (2020). Seismic characteristics of
- polygonal faults systems in the Great South Nasin, New Zealand. Open Geosciences, 12, 851-865.
- 696 https://doi.org/10.1515/geo-2020-0177
- Kinder, T. H., Heburn, G. W., & Green, A. W. (1985). Some aspects of the Caribbean circulation. Marine
- 698 Geology, 68, 25-52
- Klitgord, K. D. & Grow, J. A. (1980) Jurassic seismic stratigraphy and basement structure of the western
- Atlantic magnetic quiet zone. AAPG Bulletin, 64, 1658-1680
- 701 Lachenbruch, A. H. (1962). Mechanics of thermal contraction cracks and ice-wedge polygons. GSA Special
- 702 Paper, 70
- Ladd, J. W., & Sheridan, R. E. (1987). Seismic stratigraphy of the Bahamas. AAPG Bulletin, 71(6), 719–736
- Laurent, D., Gay A., Baudon C., Berndt C., Soliva R., Planke S., et al. (2012). High-resolution architecture of
- a polygonal fault interval inferred from geomodel applied to 3D seismic data from the Gjallar Ridge,
- 706 Vøring Basin, Offshore Norway, Marine Geology, 332, 134-151
- 707 Lebrun, J-F., & Lallemand, S. (2017). GARANTI cruise, L'Atalante R/V. https://doi.org/10.17600/17001200
- Le Friant, A., Lebas, E., Brunet, M., Lafuerza, S., Hornbach, M., Coussens, et al., and the IODP 340 Expedition
- Science Party (2020). Submarine landslides around volcanic islands: a review of what can be learned from
- the Lesser Antilles Arc. In Ogata, K., Festa, A., and Pini, G. A. (Eds.), Submarine Landslides: Subaqueous
- 711 Mass Transport Deposits from Outcrops to Seismic Profiles. Geophysical Monograph, 246, 277–297.
- 712 https://doi.org/10.1002/9781119500513.ch17
- Legendre, L., Philippon, M., Münch, P., Leticee, J-L., Noury, M., Maincent, G., et al. (2018). Trench bending
- 714 initiation: Upper plate strain pattern and volcanism. Insights from the Lesser Antilles arc, St. Barthelemy
- 715 Island, French West Indies. Tectonics, 37(9), 2777-2797
- Li, J., Mitra, S., & Qi, J. (2020). Seismic analysis of polygonal fault systems in the Great South Basin, New
- Zealand. Marine and Petroleum Geology, 111, 638-649. https://doi.org/10.1016/j.marpetgeo.2019.08.052
- 718 Lonergan, L., Cartwright, J., & Jolly, R. (1998). The geometry of polygonal fault in Tertiary mudrocks of the
- North Sea. Journal of Structural Geology, 20, 529–548
- Macdonald R., Hawkesworth C.J. & Heath E. (2000). The lesser Antilles chain: a study in arc magmatism.
- 721 Earth Science Reviews, 49 (1), 1-76
- 722 MacPhee, R. D. E., Ford D. C., & McFarlane D. A. (1989). Pre-Wisconsinan mammals from Jamaica and
- models of late Quaternary extinction in the Greater Antilles. Quaternary Research, 31(1), 94-106
- Mann, P., Taylor F.W., Edwards L. R. & Ku, T-L. (1995). Actively evolving microplate formation by oblique
- 725 collision and sideways motion along strike-slip faults: an example from the northeastern Caribbean plate
- margin. Tectonophysics, 246, 1–69
- 727 Mann, P. (1999). Caribbean sedimentary basins: Classification and tectonic setting from Jurassic to present.
- In Mann, P. (Ed), Caribbean Basins: Sedimentary Basins of the World, vol. 4, Chapter 1. Elsevier Science,
- 729 B.V., Amsterdam. DOI: 10.1016/S1874-5997(99)80035-5

- 730 Mas, A., Patrier P., Beaufort D. & Genter A. (2003). Clay-mineral signatures of fossil and active
- hydrothermal circulations in the geothermal system of the Lamentin Plain, Martinique. Journal of
- Volcanology and Geothermal Research, 124, 195-218.
- Mas, A., Guisseau D., Patrier P., Beaufort D. Genter A., Sanjuan, B. et al. (2006). Clay minerals related to
- the hydrothermal activity of the Bouillante geothermal field (Guadeloupe). Journal of Volcanology and
- 735 Geothermal Research, 158, 380-400.
- 736 Morley, C.K. & Binazirnejad, H. (2020). Investigating polygonal fault topological variability: Structural
- 737 causes vs image resolution. Journal of Structural Geology, 130, 103930.
- 738 https://doi.org/10.1016/j.jsg.2019.103930
- Müller, R. D., Zahirovic, S., Williams, S.E., Cannon, J., Seton, M., Bower, D.J. et al. (2019). A Global Plate
- Model Including Lithospheric Deformation Along Major Rifts and Orogens Since the Triassic. Tectonics,
- 741 38, 1884–1907. https://doi.org/10.1029/2018TC005462
- Münch, P., Cornee, J-J., Lebrun, J-F., Ouillevere, F., Verati, C., Melinte-Dobrinescu, M., et al. (2014). Pliocene
- to Pleistocene vertical movements in the forearc of the Lesser Antilles subduction: Insights from
- chronostratigraphy of shallow-water carbonate platforms (Guadeloupe archipelago). Journal of the
- 745 Geological Society, 171(3), 329–341
- Murray, N. A., McManus, J., Palmer, M. R., Haley, B., & Manners, H. (2018). Diagenesis in tephra-rich
- sediments from the Lesser Antilles Volcanic Arc: pore fluid constraints. Geochimica et Cosmochimica
- 748 Acta, 228, 119-35. DOI: 10.1016/j.gca.2018.02.039
- Neagu, R. C., Cartwright, J., & Davies, R. J. (2010). Measurement of diagenetic compaction strain quantitative
- analysis of fault plane dip. Journal of Structural Geology, 32, 641–655
- Neill, I., Kerr, A. C., Hastie, A. R., Stanek, K. P., & Millar, I. L. (2011). Origin of the Aves Ridge and Dutch-
- Venezuelan Antilles: Interaction of the Cretaceous 'Great Arc' and Caribbean-Colombian Oceanic
- 753 Plateau? Journal of the Geological Society, 168(2), 333–348
- 754 Oldham, A. C. & Gibbins, N. M. (1995). Lake Hope 3D: a case study. Exploration Geophysics, 26, 383-394
- Padron, C., Klingelhoefer, F., Marcaillou, B., Lebrun, J-F., Lallemand, S., Garrocq, C., et al. (2021). Deep
- structure of the Grenada Basin from wide-angle seismic, bathymetric and gravity data. Journal of
- 757 Geophysical Research: Solid Earth, 126, e2020JB020472. https://doi.org/10.1029/2020JB020472
- Parra, M., Delmont, P., Ferragne, A., Latouche, C., Pons, J. C. & Puechmaille, C, (1985). Origin and evolution
- of smectites in recent marine sediments of the NE Atlantique. Clay Minerals, 20, 335-346
- Parra, M., Pons, J.C., & Ferragne, A. (1986). Two potential sources for Holocene clay sedimentation in the
- 761 Caribbean Basin: The Lesser Antilles Arc and the South American continent. Marine Geology, 72(287),
- 762 3-14. DOI: 10.1016/0025-3227(86)90124-6
- 763 Pautrizel, F. & Pons, J.-C. (1981). Modalités de la sédimentation au Quaternaire récent dans la Mer des Petites
- Antilles (Fosse de Grenade--Ride des Oiseaux--Bassin du Venezuela). Bulletin Institut Géologie Bassin
- 765 Aquitaine, 30, 239-262

- Petracchini, L., Antonellini, M., Billi, A., & Scrocca, D. (2015). Syn-thrusting polygonal normal faults exposed
- in the hinge of the Cingoli anticline, northern Apennines, Italy. Frontiers in Earth Sciences, 3, 67. doi:
- 768 10.3389/feart.2015.00067
- Philippon, M., Cornée, J-J., Münch, P., van Hinsbergen, D. J. J., BouDagher-Fadel, M., Gailler, L., et al.
- 770 (2020a). Eocene intra-plate shortening responsible for the rise of a faunal pathway in the northeastern
- 771 Caribbean realm. PLoS One, 15(10), e0241000. https://doi.org/10.1371/journal.pone.0241000
- Philippon M., van Hinsbergen, D., Boschman, L.M., Gossink, L., Cornée, J-J., BouDagher-Fadel, M., et al.
- 773 (2020b). Caribbean intra-plate deformation: Paleomagnetic evidence from St. Barthelemy island for Post-
- Oligocene rotation in the Lesser Antilles forearc. Tectonophysics, 777, 228323.
- Picard, M., Schneider, J-L., Boudon, G., & Mulder, T. (2006). Contrasting sedimentary processes along a
- convergent margin; the Lesser Antilles arc system. Geo-Marine Letters, 26(6), 397-410. DOI:
- 777 10.1007/s00367-006-0046-y
- Pindell, J. L. & Barrett, S. F. (1990). Geological evolution of the Caribbean region: a plate tectonic perspective.
- In: Dengo, G., Case, J. E. (Eds.), The Caribbean Region, the Geology of North America. Geological
- 780 Society of America, Boulder, CO, 405–432
- Pindell, J., Kennan, L., Stanek, K.P., Maresch, W.V., & Draper, G. (2006). Foundations of Gulf of Mexico
- and Carribean evolution: eight controversies resolved. Geologica Acta, 4 (1-2), 303-341
- Pindell, J. L., & Kennan, L. (2009). Tectonic evolution of the Gulf of Mexico, Caribbean and northern South
- America in the mantle reference frame: An update. Origin and Evolution of the Caribbean Plate, 328(1),
- 785 1–55. https://doi.org/10.1144/sp328.1
- Pindell, J., Maresch, W. V., Martens, U., & Stanek, K. (2012). The Greater Antillean Arc: Early Cretaceous
- origin and proposed relationship to Central American subduction mélanges: Implications for models of
- 788 Caribbean evolution. International Geology Review, 54(2), 131–143.
- 789 https://doi.org/10.1080/00206814.2010.510008
- Ramsay J. G. (1967). Folding and Fracturing of Rocks, New York, 1967, 568 pp
- 791 Reiche, S., Hjelstuen, B. O., & Haflidason, H. (2011). High-resolution seismic stratigraphy, sedimentary
- processes and the origin of seabed cracks and pockmarks at Nyegga, mid-Norwegian margin. Marine
- 793 Geology, 284(1), 28–39
- 794 Seibert, C., Feuillet, N., Ratzov, G., Beck, C., & Cattaneo, A. (2020). Seafloor morphology and sediment
- 795 transfer in the mixed carbonate siliciclastic environment of the Lesser Antilles forearc along Barbuda to
- 796 St. Lucia. Marine Geology, 428, 106242
- Sen Gupta, B. K., Temples, T.J., & Dallmeyer, M. D. G. (1982). Diagenesis in tephra-rich sediments from the
- 798 Lesser Antilles volcanic arc; pore fluid constraints. Marine Micropaleontology, 7(4), 297-309
- 799 Shin, H., Santamarina, J. C., & Cartwright, J. A. (2008). Contraction-driven shear failure in compacting
- uncemented sediments. Geology, 36(12), 931–934
- 801 Shin, H., Santamarina, J. C., & Cartwright, J. A. (2010). Displacement field in contraction driven faults.
- Journal of Geophysical Research, 115(B7), 13. http://dx.doi.org/10.1029/2009JB006572

- Sigurdsson, H., Sparks, R. S. J., Carey, S.T., & Huang, T. C. (1980). Volcanogenic sedimentation in the Lesser
- Antilles arc. Journal of Geology, 88, 523–540
- Speed, R. C., & Westbrook, G. K. (1984). Lesser Antilles arc and adjacent terranes. In Atlas 10, ocean margin
- drilling program (Marine Science International).MA: Woods Hole.
- 807 Sun, Q., Wu, S., Lü, F., & Yuan, S. (2010). Polygonal faults and their implications for hydrocarbon reservoirs
- in the southern Qiongdongnan Basin, South China Sea. Journal of Asian Earth Sciences, 39, 470–479
- Tuckwell, G. W., Lonergan, L. & Jolly, R. (2003). The control of stress history and flaw distribution on the
- evolution of polygonal fracture networks. Journal of Structural Geology, 25, 1241–1250
- Waldron J. W. F. (1988). Determination of finite strain in bedding surfaces using sedimentary structures and
- trace fossils: a comparison of techniques. Journal of Structural Geology, 10, 273-281
- Watterson, J., Walsh, J., Nicol, A., Neil, P. A. R., & Bretan, P. G. (2000). Geometry and origin of a polygonal
- fault system. Journal of the Geological Society of London, 157, 151–162
- Weinberger, R. (1999). Initiation and growth of cracks during desiccation of stratified muddy sediments.
- Journal of Structural Geology, 21, 379-386.
- Wrona T., Magee C., Jackson C., Huuse M., & Taylor, K. (2017). Kinematics of polygonal fault systems:
- Observations from the Northern North Sea. Frontiers in Earth Sciences, 5, 101
- https://doi.org/10.3389/feart.2017.00101
- Ysaccis, R. (1997). Tertiary evolution of the northeastern Venezuela offshore (Thesis). Rice University,
- Houston, TX. Retrieved from https://scholarship.rice.edu/handle/1911/1933