

Influence of environmental conditions on the distribution of burrows of the mud crab, Scylla serrata, in a fringing mangrove ecosystem

Alexandre Leoville, Raphaël Lagarde, Henri Grondin, Laëtitia Faivre, Elisa Rasoanirina, Nils Teichert

▶ To cite this version:

Alexandre Leoville, Raphaël Lagarde, Henri Grondin, Laëtitia Faivre, Elisa Rasoanirina, et al.. Influence of environmental conditions on the distribution of burrows of the mud crab, Scylla serrata, in a fringing mangrove ecosystem. Regional Studies in Marine Science, 2021, 43, pp.101684. 10.1016/j.rsma.2021.101684. hal-03330395

HAL Id: hal-03330395

https://hal.science/hal-03330395

Submitted on 10 Mar 2023

HAL is a multi-disciplinary open access archive for the deposit and dissemination of scientific research documents, whether they are published or not. The documents may come from teaching and research institutions in France or abroad, or from public or private research centers. L'archive ouverte pluridisciplinaire **HAL**, est destinée au dépôt et à la diffusion de documents scientifiques de niveau recherche, publiés ou non, émanant des établissements d'enseignement et de recherche français ou étrangers, des laboratoires publics ou privés.



- 1 Influence of environmental conditions on the distribution of burrows of the mud crab, Scylla
- 2 serrata, in a fringing mangrove ecosystem
- 3 Alexandre Leoville¹, Raphaël Lagarde^{1,2,3}, Henri Grondin^{1,6}, Laëtitia Faivre^{1,6}, Elisa
- 4 Rasoanirina^{4,5} & Nils Teichert^{7,1}
- ¹ Hydro Réunion, Z.I. Les Sables –B.P.16, 97427 Etang-Salé, Réunion Island, France.
- ² ENTROPIE, Université de La Réunion, IRD, CNRS, Laboratoire d'Excellence CORAIL, 15 Avenue
- 8 René Cassin, CS 92003, 97744 Saint Denis Cedex 09, La Réunion, France.
- 9 ³Université de Perpignan Via Domitiaa CNRS, Centre de Formation et de Recherche sur les
- 10 Environnements Méditerranéens, UMR 5110, F 66860 Perpignan, France.
- ⁴ Blue Ventures, Level 2 Annex, Omnibus Business Centre, 39-41 North Road, London, N7 9DP,
- 12 United Kingdom.
- ⁵ Fishery and Marine Science Institute, Toliara, P.O. Box 41, Avenue de France, Route du Port,
- 14 Toliara, Madagascar.
- 15 ⁶ OCEA Consult', 236B Chemin Concession Condé, 97432 Ravine des Cabris, La Réunion,
- 16 France.

- ⁷ Laboratoire de Biologie des Organismes et Ecosystèmes Aquatiques (BOREA) MNHN, CNRS,
- 18 IRD, SU, UCN, UA, Station Marine de Dinard, Dinard, France.
- 19 Corresponding author: nils.teichert@mnhn.fr

Abstract

20

21

22

23

24

25

26

27

28

29

30

31

32

33

34

35

36

37

38

39

Mud crab, Scylla serrata, is a common mangrove species in the Indian Ocean. Over the last decades, fishing pressure has greatly increased especially in Madagascar. Therefore, improving the knowledge of mud crab biology and ecology is crucial to guide conservation and restoration plans. This study aimed at describing the distribution of burrows of the mud crab in a mangrove in southwestern Madagascar. Burrows fulfill an essential functional role by limiting the exposure of crab to environmental stress, such as desiccation during low tide, and predation. A total of 140 burrows were observed and available conditions were described at 168 random sampling points at low tide in three different mangrove zones, during the dry season (July 2014). Twelve environmental factors were recorded to reflect the position within the mangrove, the substrate composition and the surrounding floristic structure. A multivariate ordination analysis highlighted an overall association between burrows and specific habitat conditions. Boosted regression trees then indicated that the burrows distribution was predominantly explained by the avoidance of hard substrates. The occurrence of burrows was positively related to the upper intertidal zone of the mangrove where the water level was below 100 cm. Although the tree density had a positive effect, the occurrence of burrows was higher for low percentage of shade (<40%). These results provide insight for identifying mangrove areas that have an essential functional role for the conservation of mud crab populations.

- Key words: mangrove crab, crustacean, habitat conditions, substratum composition, floristic
- 40 structure

1. Introduction

42

43

44

45

46

47

48

49

50

51

52

53

54

55

56

57

58

59

60

61

62

63

64

Crabs populations are widespread throughout the mangroves and intertidal zones in tropical and subtropical regions (Brown, 1993). Over the last decades, the growing interest for some species of this resource has led to the development of commercial fisheries (e.g. Bonine et al., 2008; Dumas et al., 2012) and farms (Mirera et al., 2014) throughout the Indo-Pacific region. In addition, crabs play a key role in the food chain (Wolff et al., 2000), the plant cycle (Schories et al., 2003), and in the bioturbation of sediment (Smith et al., 1991; Kristensen, 2008). However, the combined effect of overfishing and expanding degradation of mangrove ecosystem can affect the sustainability of local crab populations (Le Vay et al., 2008; Cheung et al., 2010; Mirera et al., 2013). Recently, the environmental authorities of the West-Indian Ocean have developed conservation programs focused on the restoration of mangrove ecosystems and regulation of crabs' fisheries to ensure the resource sustainability (e.g. Mirera et al. 2017a). In this context, improving knowledge of crabs' ecology is essential to better understand population dynamics and, in turn, to efficiently guide restoration and preservation plans. Burrows play a pivotal role in ecology and population dynamic of many crabs. Burrowing into the mud reduces the risk of predation during critical stages of their life cycle such as resting, molting and mating (e.g. Warren, 1990; Chan et al., 2006; Mirera 2017b). Burrows are also used to store food and water at low tide (Dittmann, 1996). This crucial role suggests that burrows are not randomly distributed in different mangrove habitats. For instance, the crabs need to return periodically to their burrows, which probably limits the distance crabs can move for foraging activity. Therefore, food availability should play an important role in selecting the burrowing location (Hill, 1978). Several studies demonstrated that the

distribution of crab and burrows is influenced by environmental factors, operating at various spatio-temporal scales (Icely and Jones, 1978; Jones and Simons, 1981; Piou et al., 2009). For example, different studies have associated burrow locations to sediment composition (Frusher et al., 1994; Ribeiro et al., 2005; Pandya and Vachhrajani, 2010), soil complexity (Ringold, 1979; Capehart and Hackney, 1989; Wang et al., 2014), and mangrove vegetation structure (Koch et al., 2005; Li et al., 2015).

The mud crab, *Scylla serrata*, is a widespread species in estuarine and mangrove habitats in the Indo-Pacific region (Le Vay, 2001). *Scylla serrata* juveniles and adults are observed in a

wide range of environmental conditions (Hill, 1978; Hyland et al., 1984). Hill et al. (1982) demonstrated that juveniles (2.0-9.9 cm in carapace width) of S. serrata are resident in mangrove forests, whereas sub-adults (10.0-14.9 cm) and adults (>15.0 cm) mostly move with the tide between the intertidal and subtidal mud flats fringing the mangrove forest. However, sub-adults and adults also commonly occupy permanent burrows in intertidal areas of the mangrove forests (Le Reste et al. 1976; Brown 1993; Ewel et al. 2009). While it is still unclear why distinct behaviors (i.e. moving with the tide or burrowing) are reported in mud crab (Alberts-Hubatsch et al., 2016), the use of burrow can contribute to improve survival during vulnerable periods of environmental stress (e.g. low tide period) by providing water reserve and refuge from predators (Warren, 1990; Thongtham and Kristensen, 2003). In Madagascar, S. serrata is an important economic resource for local communities (Lebigre, 1987) who traditionally catch them in their burrows during low tide, consequently they have been under increasing fishing pressure for the last decades (Fondo et al., 2010). While the biology and ecology of mud crabs have already been well studied (Alberts-Hubatsch et al., 2016), little is known about the factors influencing the distribution of populations along environmental gradients (Dumas et al., 2012).

65

66

67

68

69

70

71

72

73

74

75

76

77

78

79

80

81

82

83

84

85

86

87

The present study aimed at describing the environmental factors influencing the burrows distribution of *S. serrata* in a mangrove ecosystem in southwestern Madagascar, on the basis of a set of 12 environmental variables, reflecting the local conditions, floristic structure and sediment composition.

2. Materials and Methods

2.1. Study site

The studied mangrove ecosystem was close to the village of Belo-sur-Mer, southwestern Madagascar (Fig. 1a-b). The fringing mangrove forest extends over 2400 hectares and is predominantly subjected to marine influence (Chartier and Henry, 1997). Crabs, mainly *S. serrata*, are heavily fished in this ecosystem, especially in the closest zone to the village of Belo-Sur-Mer. The study was conducted during the dry season (July 2014) in three different zones of approximately 19 ha each (Fig. 1c). They were selected to cover a wide range of habitat conditions: zones #1 and #2 are small bays protected from the waves and wind with a dominant clay-sand substrate, whereas zone #3 is more expose to wind and waves with a dominant sand substrate.

2.2. Sampling procedure

Habitat conditions were described at low tide along transects across mangrove zones from the 24 of July 2014 to the 31 of July 2014. Transects extended from the main channel to the mangrove forest edge (upper tidal limit), or from the forest edge to the channel. The distance between two successive transects was approximately 100 m (mean = 115 m, SD= 75 m) and was chosen to capture a large range of available habitat conditions. The transect lengths

ranged between 75 and 300 m, depending on the distances separating the channel from the mangrove forest edge.

Two complementary sampling procedures were conducted to compare the available environmental conditions in the mangrove with those used by S. serrata for burrowing (Fig. 2). In this approach, a difference between the two sets of conditions indicates that burrows were not uniformly distributed in mangrove because of species preference for environmental factors. For each sampling procedure, a total of eleven, three, and five transects were prospected in zones #1, #2 and #3 respectively. The first sampling procedure involved a systematic description of the diversity of habitats (available habitat) in the studied zones. The habitat conditions were described at 20 meters intervals along each transect. The distance between two successive points was estimated using a hip chain. The distance of the first point from transect origin was randomly selected from 1 to 20 m based on random number tables. In the second sampling procedure, the habitat conditions in proximity of burrows were described to reflect the habitat used for burrowing. In this procedure, an experienced crab fisherman followed the transects to detect the presence of S. serrata burrows. When he spotted a burrow, habitat conditions around the burrow were described and the distance separating the burrow from the transect was recorded. This measure aimed at evaluating the potential bias in burrow detection by fisherman due to tree cover. When a crab was present in the burrow, the fisherman tried to catch it during 10 minutes maximum to limit the time spent at each burrow. The geographic coordinates (latitude and longitude) of each point of available habitat and each burrow were recorded using a portable GPS (GPSMAP 64s).

2.3. Habitat description

110

111

112

113

114

115

116

117

118

119

120

121

122

123

124

125

126

127

128

129

130

Twelve environmental variables were recorded at each point of available habitat and near each burrow (less than one meter) to provide an accurate description of substratum composition, hydrological conditions and floristic structure.

2.3.1. Substratum composition

132

133

134

135

136

137

138

139

140

141

142

143

144

145

146

147

148

149

150

151

152

153

154

Two synthetic variables were used to describe substratum composition: the dominant substrate class and a maturity index. A minimum 20 cm of substrate was cored less than 1m from each sampling points. Cores were split in layers of homogenous type and consistency. The substrate class of each layer was visually classified by an experienced operator, according to five categories (i.e. clay, silt, organic matter, sand, roots). The dominant substrate class was defined as the one having the greatest thickness in the first 20 cm of substrate. The maturity index was estimated according to the soil classification proposed by Pons and Zonneveld (1965), conventionally used for thiosoils and sulfatosoils. Maturity classes were assigned to the core layers according to the degree of maturation of the soil: 1- not mature (fluid, soft, cannot be contained in the hand), 2- little mature (no consistency, very plastic, passes between fingers), 3- semi-mature (very malleable, plastic, stick to the hand but escapes between fingers), 4- almost mature (malleable, little plastic, stick to the hand, requires force to passes between fingers), 5- mature (very consistent, resists to the pressure of the hand). The maturity index was then estimated by averaging all the maturity classes of the first 20 cm of substrate weighted by their thickness.

2.3.2. Hydrological conditions

The local hydrological conditions were described using two variables reflecting the extent of flooding conditions at the sampling point. The first one was the mean water level at high tide (m), which was estimated based on the maximum height where oysters and barnacles were

present on the closest tree from the sampling point. The second variable was the relative distance from the mangrove forest edge. This parameter was calculated by projecting the geographical coordinates of the sampling points on aerial photography (WGS 84), using GIS (Quantum GIS Brighton 2014). The relative distance from the edge of the mangrove forest (D_{edgeR}) was then estimated following equation (1):

160 (1)
$$D_{edgeR} = \frac{D_{transect}}{D_{tot}}$$

where $D_{transect}$ is the distance (m) between the sampling point and the edge, and D_{tot} the distance (m) between the edge and main channel at low tide. The mangrove forest edge (i.e. tan part usually naked or little vegetated) and channel were detected visually on aerial photography. The main channel was defined as a continuous zone from the bay where the substrate was visible (i.e. absence or low vegetal cover). In large areas without vegetation, or in areas where the channel was not visible from aerial photographs, the limit of the channel was confirmed during field work.

2.3.3. Floristic structure

The floristic variables around the sampling points were described using the Quarter Point Method (Mitchell, 2010). Space was divided into four quadrants centered on the sampling point. The first axis of the quadrants was positioned parallel to the transect and the second axis perpendicularly to the first. In each quadrant, the closest tree from the sampling point was spotted and five parameters were recorded: distance from the sampling point (m), tree species, size class (i.e. <2 m, 2 to 5 m, >5 m), radius of basal area (m) and state (i.e. dead or alive). Distances and radius were measured using a laser meter (Leica DISTO D5). The radius of the basal area was defined as the distance from the trunk to the edge of its leaves. Trees were considered dead when no leave was observed. Finally, four synthetic variables reflecting

the floristic structure of each point were described: the dominants tree species and size class, the presence of dead trees among the four trees and the average density of tree. The dominant species was defined as the most abundant tree species among the four sampled trees. In case of co-dominance, the dominant species retained was the one showing the greatest radius of the basal area. The dominant size class was selected following the same procedure. The mean density of trees (D_{tree} tree.m⁻²) was estimated using the following equation adapted from Mitchell (2010) (2):

185 (2)
$$D_{tree} = \frac{1}{(Dist)^2}$$

where \overline{Dist} is the mean distance between the four closest trees and the sampling point.

Complementary variables reflecting the local ground structure were also collected. These variables were recorded within a quadrat of one square meter centered on the sampling point. The presence of vegetal material (tree and non-woody plant) was recorded. The percentage of roots (%) was visually estimated by an experienced operator. The dominant root class was classified according to four categories, i.e. knee, pneumatophore, stilt, buttress (Tomlinson, 1986). Finally, the shading extent (%) was estimated from photographs taken toward the sky from the sampling point using a camera (Gopro White Edition). Each picture was transformed into a binary image (i.e. black and white), the black percentage was calculated using Image J (Rasband, 2015). This percentage reflects the proportion of space occupied by vegetal materials (trunk, leafs, roots) between the camera and the sky, and was thus considered as a proxy of the shade extent.

2.4. Statistical analyses

In a first step, an ordination analysis using the environmental variables was performed to highlight the overall distribution of burrows within the available habitat conditions. Hill and Smith (1976) ordination method was preferred to a normed Principal Component Analysis because of the possibility to consider simultaneously continuous and categorical variables. The continuous variables were normed and scaled, and then the 12 environmental variables were simultaneously included in the ordination analysis because of their low degree of pairwise correlation (Kendall correlation coefficient ranging from 0.03 and 0.48). The sampling points with missing values were removed from the ordination analysis because the method could not handle missing data. Then, a permutational multivariate analysis of variance (permanova; Anderson, 2001) based on 999 permutations was conducted to test difference in habitat conditions between zones and sampling procedure (available habitat vs. burrow habitat). A significant difference suggests a non-random distribution of burrows across the set of environmental factors. Moreover, the interaction between zones and sampling procedure was also tested to investigate if the habitat conditions used by mud crabs for building burrows differed between zones. Finally, a Boosted Regression Tree (BRT) analysis was performed to investigate the relative importance of variables and their partial effects on the distribution of burrows. BRT provides a flexible approach to model a response variable according to mixed types of predictors: continuous and categorical. This method is suited to identify relevant predictors from a large set of candidate variables, does not require previous data transformation, and handles missing data (Elith et al., 2008). In the present study, a BRT model was fitted with a logit link function to model the presence of burrows (binary response) using the 12 environmental variables as independent predictors. The sampling zone was also added as additional

explanatory variable to investigate whether the habitat conditions used by crabs differed

199

200

201

202

203

204

205

206

207

208

209

210

211

212

213

214

215

216

217

218

219

220

221

between zones. The sampling points describing the available habitat conditions were used to generate pseudo-absence data (Pearce and Boyce, 2006) that are assumed to represent true absence (p = 0) in the model, whereas the data collected in proximity to the burrows represented habitat used by crab for burrowing (p = 1). A first BRT model was fitted following the standard procedure proposed by Elith et al. (2008). The learning rate was fixed at 0.005 and the tree complexity (i.e. number of nodes for each tree) was fixed at three as advised for small size samples (250-500 lines) to combine a minimum of 1 000 trees in the final model. The optimal number of trees was determined on the basis of AUC criteria (i.e. area under the ROC curve) following a 10-fold cross-validation procedure (Elith et al., 2008). The relative importance of environmental variables was evaluated using the measure proposed by Friedman and Meulman (2003), implemented in the gbm package. This measure reflects the relative influence of each predictor on the response variable. Finally, a simplified model was built, keeping the variables with relative contribution above 5% only. For these most influential variables (contribution >5%), partial dependence plots were provided to describe the effects of environmental variables on the burrow occurrences. This procedure provides a visualization of the fitted functions in the BRT, by showing the effect of a variable after accounting for the average effects of all others (Elith et al., 2008). In such plots, a deviation of fitted function values from 0 indicates a positive effect on occurrence probability (positive deviation) or avoidance (negative deviation) for the given environmental variable. Statistical analyses were conducted using the R v. 3.3.1 software (R Core Team, 2016) implemented with the 'ade4' package (Chessel et al., 2004) for ordination analysis and the 'gbm' (Ridgeway and al. 2013) and 'Dismo' packages (Hijmans and van Etten, 2014) for BRT

analyses.

223

224

225

226

227

228

229

230

231

232

233

234

235

236

237

238

239

240

241

242

243

244

3. Results

246

247

248

249

250

251

252

253

254

255

256

257

258

259

260

261

262

263

264

265

266

267

268

A total of 168 sampling points distributed along the 19 transects were described to reflect the available habitat conditions (Table 1). No crab burrow was observed within a few meters of these points. The experienced fisherman observed 140 burrows of S. serrata and the habitat conditions were systematically described in proximity to the burrows (i.e. used habitat). The rate of burrow occupancy was 55.7%, as suggested by the presence of crab prints reported by the professional fisherman. However, only 22 crabs were captured because the fisherman failed to extract several crabs from the burrows. All of them were S. serrata, which confirms that the fisherman correctly identified the burrows and prints of the target species. The carapace widths ranged between 6.5 and 13.3 cm (mean ± sd : 9.5 ± 1.5 cm), indicating that most of individuals were sub-adults. The 140 burrows were spotted at a distance from the transect ranging from 0.1 to 11 m. This detection distance was not significantly correlated with the tree density (Pearson correlation test, cor = -0.05, t = -0.69, n = 140, p-value = 0.48), suggesting that the fisherman's ability to detect burrows was not biased by the density of the surrounding vegetation. Consequently, all the 140 burrows were considered to characterize the environmental conditions associated with crab burrows.

3.1. Multivariate ordination

The multivariate analysis on the set of 12 environmental variables was performed using 287 sampling points (i.e. 152 points of available habitat, and 132 points of burrow habitat) as 21 were removed due to missing data. The two first axes expressed respectively 19.1% and 10.9% of the total inertia (Fig. 3a). The first axis mainly reflected association between floristic structure and hydrologic variables (Fig. 3b-c). The relative distance from mangrove forest edge and the water level at high tide were positively correlated to the first axis, whereas the

shading extend, tree density, and dominant tree size were negatively related to this axis. The second axis largely discriminated a gradient of substratum composition, as suggested by the correlation of this axis with substrate maturity index and dominant substrate class (Fig. 3c). Overall, the zones #1 and #3 were associated to harder substrate consistency because of the presence of sand, whereas the zone #2 was featured by clay substrate (Table 1). The zone #3 was associated to presence of Avicennia sp., Sonneratia sp. and pneumatophores roots, which were less common in other sites (Fig. 3). A gradient in average tree density was observed between zones (from 0.37 to 0.70 tree.m⁻²), but the percentage of shade remained comparable (from 40 to 47% in average, Table 1). The three zones were significantly segregated in the first factorial plan (permanova, n = 287, F = 13.5, R^2 = 0.08, p-value < 0.001), which confirmed that these areas are featured by different environmental conditions. Similarly, the habitat conditions used by crab for digging burrows were significantly segregated from the available conditions (permanova, n = 287, F = 21.7, R^2 = 0.07, p-value < 0.001). In contrast, the interaction between the zones and the sampling procedures (available habitat or burrow habitat) was not significant (permanova, n = 287, F = 1.1, $R^2 = 0.006$, p-value = 0.359), which suggested that the conditions used by crabs for burrowing did not differed between zones. The projections of available habitat conditions were widely dispersed in the plan, whereas burrow-habitat conditions were more concentrated, and often associated with negative values on the first axis and second axis (Fig. 3a). This factorial distribution suggested that burrows were usually detected in shallow areas near to the mangrove forest edge, where the floristic structure is relatively dense and the substrate is malleable. The presence of plant materials and roots, especially knee and buttress roots, within the quadrat was also often associated with burrow-habitat conditions, as well as small size of tree, and *Ceriops tagal* as the dominant tree species.

269

270

271

272

273

274

275

276

277

278

279

280

281

282

283

284

285

286

287

288

289

290

291

3.2. BRT analyses

293

294

295

296

297

298

299

300

301

302

303

304

305

306

307

308

309

310

311

312

313

314

The complete model integrating the 12 environmental variables as predictors was fitted with an optimal number of 1 400 trees and explained 66.4 % of the mean total deviance, as evaluated by cross-validation. The model showed high capacity of discrimination with an AUC value of 0.915 ± 0.016. Five environmental variables showed a relative importance above 5 %. Substrate maturity index was the most influential factor on burrows distribution (Table 2). The shading extent, the relative distance from the edge and the water level also contributed to explain burrows distribution in the mangrove with a relative contribution above 10 %. As previously suggested by the ordination analysis, the burrows distribution was poorly influenced by the sampling zone (relative importance < 0.01%; Table 2), which indicated that the habitat conditions used for burrowing did not differed between zones. The simplified model, including only the most influential variables (contribution above 5 %, see Table 2), remained well adjusted and showed high discrimination capacities (explained deviance = 61.7%; AUC = 0.914 ± 0.018). The partial response for the substrate maturity index indicated a clear avoidance of hard substratum for building burrows (Fig. 4a). The values of fitted function were maximum for a substrate maturity index ranging between 3.0 and 3.7, and dropped when maturity index was higher than 4.4. The partial response of shading extent was higher for the lower percentage of shade (< 40%) and gradually decreased with higher percentage (Fig. 4b). The low water levels (< 100 cm at high tide) positively influenced the occurrence of burrows, whereas deeper areas did not appear suitable for burrowing (Fig. 4c). The partial response for the relative distance from the edge gradually decreased from the

mangrove forest edge to the channel (Fig. 4d). Finally, the maximum values of fitted function

were observed for a density of tree over 0.5 tree.m⁻², which indicated an avoidance of non-treed areas (Fig. 4e).

4. Discussion

315

316

317

318

319

320

321

322

323

324

325

326

327

328

329

330

331

332

333

334

335

336

337

Burrows play a determinant role in mud crab ecology by providing refuges from predators during critical stages such as molting, mating and periods of environmental stress (Warren, 1990; Thongtham and Kristensen, 2003; Mirera 2017b). Habitat conditions around burrows should thus provide advantageous set of environmental parameters to ensure these ecological functions, resulting in a non-random distribution of burrows in the mangrove ecosystem. Our results confirmed this assumption showing that the distribution of S. serrata burrows was significantly influenced by environmental conditions. In this study, the crabs collected in the intertidal mangrove were essentially sub-adults, because the local size-atmaturity is 13.8 cm for females and 11.3 for males (Rasoanirina et al. 2015). For these individuals, the most influential factor was the substratum composition, but hydrologic conditions and floristic structure also appeared to influence the distribution of burrows. For most benthic species, such as crabs, soil sediment proprieties are determinant in habitat choice (e.g. Ewa-Oboho, 1993; Mokhtari et al., 2015; Checon and Costa, 2017). The substratum composition can affect the density of crabs' burrows (Li et al. 2015) because soil consistency impacts the ability of crabs to dig and maintain the structure of burrows (Frusher et al., 1994; Ribeiro et al., 2005; Mokhtari et al., 2015). Our results demonstrated that substrate consistency (i.e. maturity index) was the most influential parameter for explaining the spatial distribution of *S. serrata* burrows. The occurrence of burrows was maximum for intermediate levels of substrate consistency but showed a sharp decrease for higher levels of consistency (i.e. maturity index > 4.4), reflecting a clear avoidance of hard substrate for

burrowing. Similarly, Bertness and Miller (1984) showed that hard substratum can limit the burrowing ability of *Uca pugnax* in salt marshes along the coast of North America. However, the presence of hard structural elements is required to ensure the stability of burrows, when flooded during high tide, and to limit the maintenance costs. In another mangrove ecosystem in Madagascar, Le Reste et al. (1976) only observed *S. serrata* burrows where the mud was sufficiently compact. Our results also support this observation because the occurrence of burrows decreased in areas with low substratum consistency (i.e. maturity index < 3.0). While a soft substratum makes burrowing easier for crabs, an overly fluid consistency is unlikely to protect the burrows from collapsing with tidal currents.

In mangrove forests, the shade produced by the vegetation may limit the evaporation rate and regulate the temperature regime, which in turn can influence the habitat conditions for crabs (Nobbs, 2003). In the upper intertidal areas that are only immerged during limited periods of time, the canopy cover can play an important role in the regulation of soil temperature (Nobbs and Blamires, 2015). Surprisingly, our results revealed positive influence from low to middle shading rates with a threshold occurring at about 40%. This result is in accordance with findings of Trivedi et al. (2012) who reported a more widespread distribution of S. serrata in open mudflat habitats compared to others brachyuran crab species. High levels of canopy cover has also been demonstrated to be associated with lower density of several crab species burrows in Luoyangjiang Estuary (China) and was explained by change in light intensity and availability of shade, which may control the activity pattern of crabs (Nobbs, 2003; Li et al., 2015). Therefore, despite a positive influence of tree density, low levels of canopy cover appeared more suitable for the mud crabs. In contrast, the floristic composition was not identified as a major factor influencing the distribution of burrows. The tree species and their size, as well as the kind of roots, did not affected the occurrence of

burrow in the studied area, underlining the poor selectivity of mud crabs for these parameters. Nevertheless, the tree assemblages can influence the soil structure and consistency (e.g. Krauss et al. 2014), which are keys components for burrowing.

At low tide, intertidal areas are commonly occupied by juveniles and sub-adults that are found under mangrove leaves or in shallow burrows (Mirera 2017b), whereas larger crabs tend to live in sub-tidal and offshore areas (Walton et al. 2006). The burrows depicted in the present study were essentially those of sub-adults (carapace widths between 6.5 and 13.3 cm), which can use the intertidal-flat boundary-zone for molting (Mirera 2017b). Our results demonstrated that the occurrence of burrows was higher in shallow areas located close to the mangrove forest edge. The suitability of the shallow upper intertidal areas may be explained by the reduced hydraulics forces in these areas. Indeed, Kabashi and Mazda (2005) and Mullarney et al. (2017) demonstrated that the water velocities observed in mangrove forests during tides flows decreased when the distance from the main channel increased. As high flow velocities are more likely to damage the burrows structures, their positions in areas with low flow velocities (i.e. closer to the mangrove forest edge) may help limiting the damage caused by tidal flow.

5. Conclusion

In summary, our results indicated that the distribution of *S. serrata* burrows in the mangrove was more related to substratum and shade extend than to the vegetation composition. Such a result confirms the importance of mudflats and other soft substratum areas located in the upper mangrove areas for the mud crab settlement. Conservation plans to mitigate the depletion and fragmentation of mangrove forest due to human activities (e.g. coastline reshaping, dikes and dam construction) or the alteration of environmental quality (e.g.

pollution) should thus primary focus on these critical habitats for mud crabs populations. Nevertheless, physicochemical conditions, such as salinity, were not considered in this study, but may significantly influence the inter-seasonal variability in mud crab burrows' distribution. As our study was conducted during the dry season, further studies investigating how the influence of environmental factors on mud crabs burrows distribution varies among season are needed to complement our findings.

Acknowledgements

This research was supported by the European Regional Development Fund, the Région Réunion (Avenue René Cassin, BP 7190, 97719 Saint Denis, Cedex 9) and COPEFRITO (Avenue de France Mahavatse II, BP 212 Tuléar 601 Madagascar). We gratefully acknowledge the help of the members of Blue Venture, particularly the fishermen Toto and Solo. We are very thankful to Anna Auré for her help during the planning of the field mission and to Dominique Ponton for his constructive comments and suggestions concerning this manuscript. We are also grateful to two anonymous referees for their useful comments on a previous version of this paper.

References

- Alberts-Hubatsch, H., Lee, S.Y., Meynecke, J.-O., Diele, K., Nordhaus, I., Wolff, M., 2016. Life-history, movement, and habitat use of *Scylla serrata* (Decapoda, Portunidae): current knowledge and future challenges. Hydrobiologia 763, 5-21.
- 404 Anderson, M.J., 2001. A new method for non-parametric multivariate analysis of variance.
- 405 Austral Ecol. 26, 32-46.

- 406 Bertness, M.D., Miller, T., 1984. The distribution and dynamics of *Uca pugnax* (Smith) burrows
- in a New England salt marsh. J. Exp. Mar. Biol. Ecol. 83, 211-237.
- 408 Bonine, K.M., Bjorkstedt, E.P., Ewel, K.C., Palik, M., 2008. Population characteristics of the
- 409 mangrove crab *Scylla serrata* (Decapoda: Portunidae) in Kosrae, Federated States of
- 410 Micronesia: effects of harvest and implications for management. Pac. Sci. 62, 1-19.
- 411 Brown, I.W., 1993. Mangrove crabs, Nearshore marine resources of the South Pacific:
- Information for fisheries management and development. Forum Fisheries Agency, Honiara,
- 413 Solomon Islands, pp. 611-642.
- 414 Capehart, A., Hackney, C.T., 1989. The potential role of roots and rhizomes in structuring salt-
- marsh benthic communities. Estuaries 12, 119-122.
- 416 Chan, B.K.K., Chan, K.K.Y., Leung, P.C.M., 2006. Burrow architecture of the ghost crab Ocypode
- ceratophthalma on a sandy shore in Hong Kong. Hydrobiologia 560, 43-49.
- 418 Chartier, C., Henry, P., 1997. La lagune de Belo-sur-mer: espace de vie et ressources. Milieux et
- sociétés dans le Sud-Ouest de Madagascar, 121.
- 420 Checon, H.H., Costa, T.M., 2017. Fiddler crab (Crustacea: Ocypodidae) distribution and the
- relationship between habitat occupancy and mouth appendages. Mar. Biol. Res. 13, 618-
- 422 629.
- 423 Chessel, D., Dufour, A.B., Thioulouse, J., 2004. The ade4 package-I-One-table methods. R News
- 424 4, 5-10.
- 425 Cheung, W.W., Lam, V.W., Sarmiento, J.L., Kearney, K., Watson, R., Zeller, D., Pauly, D., 2010.
- 426 Large-scale redistribution of maximum fisheries catch potential in the global ocean under
- climate change. Glob. Chang. Biol. 16, 24-35.
- 428 Davenport, J., Wong, T., 1987. Responses of adult mud crabs (Scylla serrata)(Forskal) to salinity
- and low oxygen tension. Comp. Biochem. Physiol. Part A: Physiology 86, 43-47.

- 430 Dittmann, S., 1996. Effects of macrobenthic burrows on infaunal communities in tropical tidal
- 431 flats. Mar. Ecol. Prog. Ser. 119-130.
- Dumas, P., Léopold, M., Frotté, L., Peignon, C., 2012. Mud crab ecology encourages site-specific
- approaches to fishery management. J. Sea. Res. 67, 1-9.
- 434 Elith, J., Leathwick, J.R., Hastie, T., 2008. A working guide to boosted regression trees. J. Anim.
- 435 Ecol. 77, 802-813.
- 436 Ewa-Oboho, I.O., 1993. Substratum preference of the tropical estuarine crabs, *Uca tangeri*
- Eydoux (Ocypodidae) and *Ocypode cursor* Linne (Ocypodidae). Hydrobiologia 271, 119-127.
- 438 Ewel, K.C., Rowe, S., McNaughton, B., Bonine, K.M., 2009. Characteristics of Scylla spp.
- (Decapoda: Portunidae) and their mangrove forest habitat in Ngaremeduu Bay, Republic of
- 440 Palau. Pac. Sci. 63(1), 15-26.
- 441 Fondo, E.N., Kimani, E.N., Odongo, D.O., 2010. The status of mangrove mud crab fishery in
- 442 Kenya, East Africa. Int. J. Fish. Aquac. 2, 079-086.
- 443 Friedman, J.H., Meulman, J.J., 2003. Multiple additive regression trees with application in
- 444 epidemiology. Stat. Med. 22, 1365-1381.
- 445 Frusher, S.D., Giddins, R.L., Smith, T.J., 1994. Distribution and abundance of grapsid crabs
- (Grapsidae) in a mangrove estuary: effects of sediment characteristics, salinity tolerances,
- and osmoregulatory ability. Estuar. Coast. 17, 647-654.
- 448 Hannah, A., Shuhaida, S., 2017. Quantifying the relationship between habitat complexity and
- crabs under varying mangrove canopy conditions in tropical mangroves. Zool. Ecol. 27,
- 450 311-319.
- 451 Hijmans, R.J., van Etten, J., 2014. raster: Geographic data analysis and modeling. R package
- 452 version 2, 15.

- 453 Hill, B., 1978. Activity, track and speed of movement of the crab *Scylla serrata* in an estuary.
- 454 Mar. Biol. 47, 135-141.
- 455 Hill, M., Smith, A., 1976. Principal component analysis of taxonomic data with multi-state
- discrete characters. Taxon, 249-255.
- 457 Hill, B. J., Williams, M. J., Dutton, P., 1982. Distribution of juvenile, subadult and adult Scylla
- 458 serrata (Crustacea: Portunidae) on tidal flats in Australia. Mar. Biol. 69(1), 117-120.
- 459 Hyland, S., Hill, B., Lee, C., 1984. Movement within and between different habitats by the
- portunid crab *Scylla serrata*. Mar. Biol. 80, 57-61.
- 461 Icely, J., Jones, D., 1978. Factors affecting the distribution of the genus Uca (Crustacea:
- Ocypodidae) on an East African shore. Estuar. Coast. Shelf. Sci. 6(3), 315-325.
- 463 Jones, M., Simons, M., 1981. Habitat preferences of two estuarine burrowing crabs Helice
- 464 crassa Dana (Grapsidae) and Macrophthalmus hirtipes (Jacquinot)(Ocypodidae). J. Exp.
- 465 Mar. Biol. Ecol. 56, 49-62.
- 466 Katrak, G., Dittmann, S., Seuront, L., 2008. Spatial variation in burrow morphology of the mud
- shore crab *Helograpsus haswellianus* (Brachyura, Grapsidae) in South Australian
- saltmarshes. Mar. Freshw. Res. 59, 902-911.
- 469 Kobashi, D., Mazda, Y., 2005. Tidal flow in riverine-type mangroves. Wetl. Ecol. Manag. 13(6),
- 470 615-619.
- 471 Koch, V., Wolff, M., Diele, K., 2005. Comparative population dynamics of four fiddler crabs
- (Ocypodidae, genus *Uca*) from a North Brazilian mangrove ecosystem. Mar. Ecol. Prog. Ser.
- 473 291, 177-188.
- 474 Krauss, K. W., McKee, K. L., Lovelock, C. E., Cahoon, D. R., Saintilan, N., Reef, R., Chen, L. 2014.
- How mangrove forests adjust to rising sea level. New Phytologist, 202(1), 19-34.

- 476 Kristensen, E., 2008. Mangrove crabs as ecosystem engineers; with emphasis on sediment
- 477 processes. J. Sea Res. 59, 30-43.
- 478 Le Reste, L., Feno, L., Rameloson, A., 1976. État de nos connaissances sur le crabe de vase Scylla
- 479 serrata Forskal à Madagascar.
- 480 Le Vay, L., 2001. Ecology and management of mud crab *Scylla spp*. Asian. Fish. Sci. 14, 101-112.
- 481 Le Vay, L., Lebata, M.J.H., Walton, M., Primavera, J., Quinitio, E., Lavilla-Pitogo, C., Parado-
- Estepa, F., Rodriguez, E., Ut, V.N., Nghia, T.T., 2008. Approaches to stock enhancement in
- mangrove-associated crab fisheries. Rev. Fish. Sci. 16, 72-80.
- 484 Lebigre, J.-M., 1987. Les activités traditionnelles dans un espace littoral tropical: le delta de
- Tsiribihina (Madagascar). Cahiers d'outre-mer 40, 343-372.
- 486 Li, W., Cui, L., Zhang, M., Wang, Y., Zhang, Y., Lei, Y., Zhao, X., 2015. Effect of mangrove
- restoration on crab burrow density in Luoyangjiang Estuary, China. For. Ecosyst. 2, 1-9.
- 488 Lim, S.S., Diong, C., 2003. Burrow-morphological characters of the fiddler crab, *Uca annulipes*
- (H. Milne Edwards, 1837) and ecological correlates in a lagoonal beach on Pulau Hantu,
- 490 Singapore. Crustaceana 76, 1055-1069.
- 491 Mirera, D., O. 2017a. Status of the mud crab fishery in Kenya: A review. Western Indian Ocean
- 492 J. Mar. Sci. 16(1), 35-45.
- 493 Mirera, D. O. 2017b. Intertidal mangrove boundary zones as nursery grounds for the mud crab
- 494 *Scylla serrata*. Afr. J. Aquat. Sci. 39(3), 315-325.
- 495 Mirera, D.O., Ochiewo, J., Munyi, F., 2014. Social and economic implications of small-scale mud
- crab (Scylla serrata) aquaculture: the case of organised community groups. Aquacult. Int.
- 497 22, 1499-1514.

- 498 Mirera, D.O., Ochiewo, J., Munyi, F., Muriuki, T., 2013. Heredity or traditional knowledge:
- 499 Fishing tactics and dynamics of artisanal mangrove crab (Scylla serrata) fishery. Ocean
- 500 Coast. Manage. 84, 119-129.
- 501 Mitchell, K., 2010. Quantitative analysis by the point-centered quarter method. arXiv preprint
- 502 arXiv:1010.3303.
- 503 Mokhtari, M., Ghaffar, M.A., Usup, G., Cob, Z.C., 2015. Determination of key environmental
- factors responsible for distribution patterns of fiddler crabs in a tropical mangrove
- 505 ecosystem. Plos One 10, e0117467.
- 506 Mullarney, J. C., Henderson, S. M., Reyns, J. A., Norris, B. K., Bryan, K. R. 2017. Spatially varying
- drag within a wave-exposed mangrove forest and on the adjacent tidal flat. Cont. Shelf Res.
- 508 147, 102-113.
- Nobbs, M., 2003. Effects of vegetation differ among three species of fiddler crabs (*Uca spp.*). J.
- 510 Exp. Mar. Biol. Ecol. 284, 41-50.
- 511 Nobbs, M., Blamires, S., 2015. Spatiotemporal distribution and abundance of mangrove
- ecosystem engineers: burrowing crabs around canopy gaps. Ecosphere 6, 1-13.
- 513 Pandya, P.J., Vachhrajani, K.D., 2010. Spatial distribution and substratum preference of the
- brachyuran crab, Macrophthalmus depressus (Decapoda, Ocypodidae) along the lower
- estuarine mudflat of Mahi River, Gujarat, India. Crustaceana 83, 1055-1067.
- 516 Pearce, J.L., Boyce, M.S., 2006. Modelling distribution and abundance with presence-only data.
- 517 J. Appl. Ecol. 43, 405-412.
- 518 Piou, C., Berger, U., Feller, I.C., 2009. Spatial structure of a leaf-removing crab population in a
- mangrove of North-Brazil. Wetl. Ecol. Manag. 17, 93-106.
- 520 Pons, L.J., Zonneveld, I.S., 1965. Soil ripening and soil classification: initial soil formation of
- alluvial deposits with a classification of the resulting soils= Pedogenese initiale et

- classification des sols= Initiale Bodenbildung und Bodenklassifikation= Pedogenesis initial y
- 523 clasificación de los suelos. Veenman.
- 524 R Core Team, 2014. R: a language and environment for statistical computing. Vienna, Austria: R
- Foundation for Statistical Computing; 2012. Open access available at: http://cran. r-
- 526 project. org.
- 527 Rasoanirina E., Gough C., Zafinirina S., Teichert N., Rasolofonirina R. & England K. 2015.
- Identifying a biologically appropriate minimum catch size for mud crabs Scylla serrata in
- southwest Madagascar using L50. 9th WIOMSA Scientific Symposium. Wild Coast Sun,
- 530 South Africa.
- 531 Ribeiro, P.D., Iribarne, O.O., Daleo, P., 2005. The relative importance of substratum
- characteristics and recruitment in determining the spatial distribution of the fiddler crab
- 533 *Uca uruguayensis* Nobili. J. Exp. Mar. Biol. Ecol. 314, 99-111.
- 534 Ringold, P., 1979. Burrowing, root mat density, and the distribution of fiddler crabs in the
- eastern United States. J. Exp. Mar. Biol. Ecol. 36, 11-21.
- 536 Schories, D., Bergan, A.B., Barletta, M., Krumme, U., Mehlig, U., Rademaker, V., 2003. The
- keystone role of leaf-removing crabs in mangrove forests of North Brazil. Wetl. Ecol.
- 538 Manag. 11, 243-255.
- 539 Smith, T.J., Boto, K.G., Frusher, S.D., Giddins, R.L., 1991. Keystone species and mangrove forest
- dynamics: the influence of burrowing by crabs on soil nutrient status and forest
- productivity. Estuar. Coast. Shelf S. 33, 419-432.
- 542 Thongtham, N., Kristensen, E., 2003. Physical and chemical characteristics of mangrove crab
- 543 (Neoepisesarma versicolor) burrows in the Bangrong mangrove forest, Phuket, Thailand;
- with emphasis on behavioural response to changing environmental conditions. Vie et
- 545 Milieu 53, 141-151.

- 546 Tomlinson, P., 1986. The botany of mangroves. Cambridge tropical biology series. Cambridge
- 547 University Press, Cambridge.
- 548 Trivedi, J., Gadhavi, M., Vachhrajani, K., 2012. Diversity and habitat preference of brachyuran
- crabs in Gulf of Kutch, Gujarat, India. Arthropods 1, 13.
- 550 Walton, M.E., Le Vay, L., Ut, V.N., 2006. Significance of mangrove-mudflat boundaries as
- nursery grounds for the mud crab, *Scylla paramamosain*. Mar. Biol. 149(5), 1199-1207.
- 552 Wang, M., Gao, X., Wang, W., 2014. Differences in burrow morphology of crabs between
- Spartina alterniflora marsh and mangrove habitats. Ecol. Eng. 69, 213-219.
- Warren, J., 1990. Role of burrows as refuges from subtidal predators of temperate mangrove
- 555 crabs. Mar. Ecol. Prog. Ser., 295-299.
- Wolff, M., Koch, V., Isaac, V., 2000. A trophic flow model of the Caeté mangrove estuary (North
- Brazil) with considerations for the sustainable use of its resources. Estuar. Coast. Shelf S.
- 558 50, 789-803.

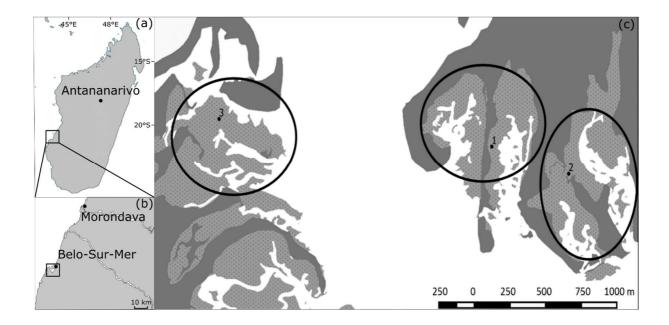


Figure 1: Location of the study area, near the village of Belo-sur-Mer (b), Southwestern Madagascar, Western Indian Ocean (a), and the three mangrove zones prospected for investigating burrow distribution of mud crab, *Scylla serrata* (c). The gray doted shapes represent the mangrove forest areas.

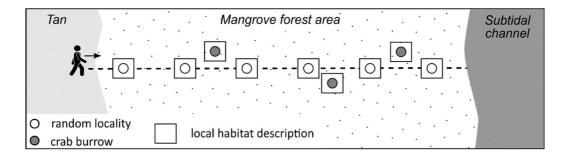


Figure 2: Conceptual view of the sampling design conducted for describing environmental conditions associated with the presence of crab burrows. The habitat conditions were described around burrows (habitat use) and at random locations along the transects to reflect the overall available conditions.

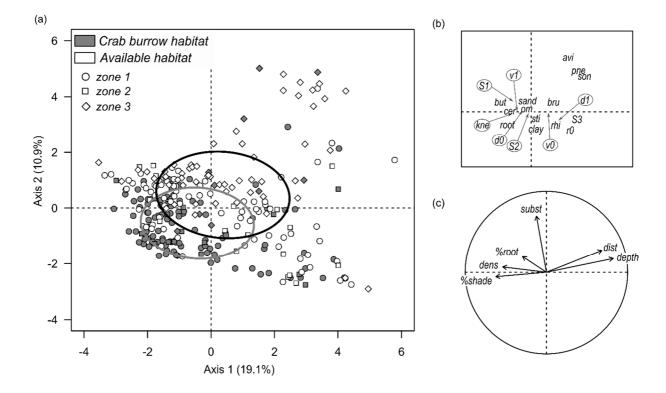


Figure 3: Projections of available (white dots) and burrows (grey dots) habitat conditions on the first factorial plan (a) of the ordination analysis performed on the 12 environmental variables (b-c). v1-v0, presence-absence vegetal material; S1-S2-S3: tree size class; d0-d1: presence-absence dead tree; r0-r1: presence-absence of roots; dominant roots class: kne: knee roots, pne: pneumatophores, sti: stilt roots, but: buttress roots; dominant tree species cer: *Ceriops tagal*, rhi: *Rhizophora* sp., son: *Sonneratia* sp., avi: *Avicennia* sp., bru: *Bruguiera* sp.; dominant substrate class: om: organic matter, clay, sand; %shade: shading extent, dens: tree density, %roots: percentage of roots, subst: substrate maturity index, dist: relative distance to the edge, depth: water height at high tide.

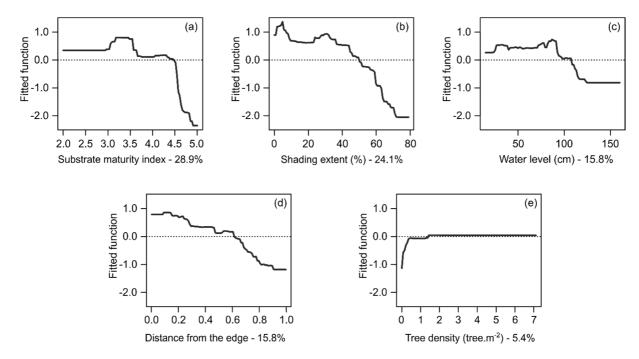


Figure 4: Partial dependence plots of the five most important variables influencing the distribution of *Scylla serrata* burrows, in the Belo-sur-mer mangrove ecosystem: (a) substrate maturity index, (b) shading extent, (c) water level at high tide, (d) distance from the edge and (e) tree density. A positive deviation from zero (dashed lines) of fitted function indicates a positive influence, whereas a negative deviation indicates an avoidance for the value of the environmental variable. Low values of maturity index indicate fluid mud consistency whereas larger values reflect hard substrate.

Table 1: Summary of environmental variables used to describe the influence of environmental conditions on *Scylla serrata*'s burrows occurrences. The mean (or mode for categorical variables, *) are indicated for each environmental variable measured at 20-meters intervals along transect (available conditions) and in proximity to the burrows (burrows conditions). The mean carapace width of mud crabs was indicated for each zone.

Habitat variable	Available conditions			Burrow conditions		
	Zone 1	Zone 2	Zone 3	Zone 1	Zone 2	Zone 3
Dominant substrate class	sand*	clay*	sand*	clay*	clay*	sand*
Substrate maturity index	4.35	3.74	4.85	3.76	3.53	4.43
Water level at high tide (cm)	72.40	73.83	76.42	51.27	49.74	66.14
Relative distance from the edge	0.43	0.76	0.79	0.33	0.54	0.67
Dominant tree species	ceriops*	ceriops*	ceriops*	ceriops*	ceriops*	ceriops*
Dominant tree size class (m)	2 to 5*	2 to 5*	2 to 5*	2 to 5*	2 to 5*	2 to 5*
Presence of dead tree	absence*	absence*	absence*	absence*	absence*	absence*
Tree density (tree.m ⁻²)	0.58	0.37	0.70	0.71	0.47	0.74
Presence of vegetal material	absence*	absence*	presence*	presence*	presence*	absence*
Percentage of roots (%)	17.35	24.21	13.32	15.95	20.68	24.57
Dominant root class	knee*	stilt*	knee*	knee*	knee*	knee*
Shading extent (%)	47.66	44.53	40.75	43.51	39.94	22.86
Mean carapace width (cm)	/	/	/	9.51	8.20	8.50

Table 2: Relative importance of the 12 environmental variables for explaining the occurrences of *Scylla serrata*'s burrows, as inferred from the BRT model. The zone of sampling was added as additional explanatory variable. The bold values identified the threshold level (5 % of relative importance) used to simplify the model.

Habitat variable	Relative importance		
Substrate maturity index	28.9%		
Shading extent	24.1%		
Relative distance from the edge	15.8%		
Water level at high tide	15.8%		
Tree density	5.4%		
Presence of dead tree	2.4%		
Presence of vegetal material	1.8%		
Dominant root class	1.5%		
Percentage of roots	1.4%		
Dominant substrate class	1.4%		
Dominant tree species	0.8%		
Dominant tree size class	0.7%		
Sampling zone	0.1%		