

# Millennial-scale deglaciation across the European Alps at the transition between the Younger Dryas and the Early Holocene - evidence from a new cosmogenic nuclide chronology

Marie Protin, Irene Schimmelpfennig, Jean-louis Mugnier, Jean-françois Buoncristiani, Melaine Le Roy, Benjamin Pohl, Luc Moreau

### ▶ To cite this version:

Marie Protin, Irene Schimmelpfennig, Jean-louis Mugnier, Jean-françois Buoncristiani, Melaine Le Roy, et al.. Millennial-scale deglaciation across the European Alps at the transition between the Younger Dryas and the Early Holocene - evidence from a new cosmogenic nuclide chronology. Boreas, 2021, 50 (3), pp.671-685. 10.1111/bor.12519. hal-03290256v1

## HAL Id: hal-03290256 https://hal.science/hal-03290256v1

Submitted on 22 Nov 2021 (v1), last revised 13 Jan 2022 (v2)

HAL is a multi-disciplinary open access archive for the deposit and dissemination of scientific research documents, whether they are published or not. The documents may come from teaching and research institutions in France or abroad, or from public or private research centers. L'archive ouverte pluridisciplinaire **HAL**, est destinée au dépôt et à la diffusion de documents scientifiques de niveau recherche, publiés ou non, émanant des établissements d'enseignement et de recherche français ou étrangers, des laboratoires publics ou privés.

- 1 Millennial-scale deglaciation across the European Alps at the transition
- 2 between the Younger Dryas and the Early Holocene evidence from a new
- 3 cosmogenic nuclide chronology

- 5 Marie Protin, Irene Schimmelpfennig, Jean-Louis Mugnier, Jean-François Buoncristiani,
- 6 Melaine Le Roy, Benjamin Pohl, Luc Moreau and ASTER Team

7

8

9

10

11

12

13

14

15

16

17

18

19

20

21

22

23

24

The reconstruction of mountain glacier response to rapid climate change in the past allows accessing the effects of current climate change. Yet, the spatial and temporal variability of past glacier fluctuations is not fully understood. In this study, we address the timing of glacier fluctuations in the European Alps during the Younger Dryas/Early Holocene (YD/EH) transition. In an effort to elucidate whether glacier fluctuations were synchronous during this period, we present a new chronology of the Alpine Talèfre glacier, based on 14 new in situproduced cosmogenic 10Be ages of moraines and roches moutonnées. The retreat of Talèfre glacier was initiated during the mid-YD (~12.4 ka), then it experienced a gradual retreat punctuated by at least 3 oscillations until ~11 ka before shrinking substantially within its Little Ice Age limits (13th-19th century). Comparison of our findings with published glacier chronologies in the Alpine region highlights broadly synchronous behavior of glaciers across the Alps between 12 and 10 ka. The coeval glacier fluctuations at a regional scale suggest that common regional climate conditions had a major impact on Alpine glacier variations during the YD/EH transition. The similarity of glacier behavior and independent temperature records in both the Alpine region and the Northern high latitudes suggests a teleconnection between these regions, but differences in the amplitude of the mean annual versus summer temperature

signals point to pronounced changes in seasonality between the YD and the EH.

26

K	QX/XX/	ohra
- 17		m us

- 27 Younger Dryas/Early Holocene transition; European Alps; Cosmogenic nuclide dating; Glacier
- 28 fluctuations.

- 30 Marie Protin [marie.protin@univ-lorraine.fr], Aix-Marseille Univ, CNRS, IRD, INRA, Coll
- 31 France, CEREGE, Aix en Provence, France and Université de Lorraine, CNRS, CRPG, F-
- 32 54000 Nancy, France; Irene Schimmelpfennig [schimmelpfennig@cerege.fr] and ASTER
- 33 Team (Georges Aumaître [aumaitre@cerege.fr], Didier Bourlès, [bourles@cerege.fr], Karim
- 34 Keddadouche [keddadouche@cerege.fr]), Aix-Marseille Univ, CNRS, IRD, INRA, Coll France,
- 35 CEREGE, Aix en Provence, France; Jean-Louis Mugnier [jean-louis.mugnier@univ-smb.fr],
- 36 Université Grenoble Alpes, Université Savoie Mont Blanc, CNRS, ISTerre, 73000 Chambéry,
- 37 France; Jean-François Buoncristiani [jfbuon@u-bourgogne.fr] and Benjamin Pohl
- 38 [benjamin.pohl@u-bourgogne.fr], Biogéosciences, UMR 6282 CNRS, Université Bourgogne
- 39 Franche-Comté, 6 Boulevard Gabriel, 21000 Dijon, France; Melaine Le Roy
- 40 [melaine.leroy@unige.ch], University of Geneva, Institute for Environmental Sciences,
- 41 Climate Change Impacts and Risks in the Anthropocene (C-CIA), CH-1205 Geneva,
- 42 Switzerland and Université Grenoble Alpes, Université Savoie Mont Blanc, CNRS, EDYTEM,
- 43 73000 Chambéry, France; Luc Moreau [moreauluc@chx.fr], Université Grenoble Alpes,
- 44 Université Savoie Mont Blanc, CNRS, EDYTEM, 73000 Chambéry, France.

46 fluctuations mainly depend on variations of both temperature during the melt season and snowy precipitation (Oerlemans, 2005; Roe et al., 2017). In the case of the alpine glaciers, their recent 47 48 evolution shows that it their recent evolution is controlled by large scale climate variations 49 moderated by local specific factors (Rabatel et al., 2013; Vincent et al., 2017). In the light of 50 current climate evolution and rapid retreat of glaciers worldwide, it is important to improve our 51 understanding of the sensitivity of glaciers to rapid climate changes in the past, such as those 52 during the Younger Dryas/Early Holocene (YD/EH) transition (between ~12 to 10 ka). 53 Therefore, the impact of large-scale climate variations versus local climate and site-specific 54 factors has to be better assessed by constraining past glacial chronologies. 55 Moraines and roches moutonnées represent clear geomorphic markers of past glacier extents. 56 Studying and dating them is a valuable approach for constraining former glacier behavior, 57 establishing glacier chronologies and investigating the related climate changes. Due to the lack 58 of direct dating methods, the traditional chronology of glacier advances ("stadials") in the Alps 59 during the period of Late-Glacial and Early Holocene (EH) deglaciation is mainly based on 60 comparative studies of moraine stratigraphies and morphologies and equilibrium line altitude (ELA) determinations (e.g. Maisch, 1981). The temporal correlations of these stadials with 61 62 paleoclimatic periods were broadly confirmed by the pioneering cosmogenic nuclide studies at 63 a few Alpine sites (see reviews in Ivy-Ochs, 2015; Ivy-Ochs et al., 2006). For instance, the 64 Egesen stadial moraines are assigned to the Younger Dryas (YD) (from 12.9 to 11.7 ka; 65 Rasmussen et al., 2006), and are associated with an ELA depression of 250-350m relative to 66 the Little Ice Age (LIA) (Ivy-Ochs, 2015). The Kartell stadial moraines are assigned to the 67 Preboreal cold oscillation (11.4 - 11.3 ka; Kobashi et al., 2008) with an ELA depression of 68 120m (Ivy-Ochs, 2015). However, recent studies showed that correlating moraines from different Alpine valleys solely based on the above-mentioned comparative criteria only is not 69

Mountain glaciers are recognized as sensitive recorders of climate variability, and their

45

Commenté [MLR1]: Si tu parles des Alpes il faut mettre une majuscule à Alpine ici ... sinon ça désigne les glaciers de montagne en général

Commenté [MOU2]: Non, il faut pas rajouter ça, on a déjà « solely » dans la phrase

70 reliable, highlighting the need for direct moraine dating with cosmogenic nuclides when 71 comparing moraines from various sites (e.g. Boxleitner et al., 2019; Reitner et al., 2016). 72 Over the past few years, parameters for the calculations of cosmic ray exposure ages were

73 refined (e.g. Balco, 2017; Balco et al., 2009, 2008; Borchers et al., 2016; Martin et al., 2017;

Young et al., 2013) and an increasing number of cosmogenic nuclide dating studies from the

Alps have been published, providing evidence of multiple glacier fluctuations during the Late-

Glacial and the EH (e.g. Baroni et al., 2017; Moran et al., 2016b, 2016a; Schindelwig et al.,

2012). Attempts of identifying temporal or spatial trends in Alpine glacier behavior during the

Late-Glacial and EH have been made in earlier studies (Braumann et al., 2020; Chenet et al.,

2016; Schimmelpfennig et al., 2014). Although age uncertainties are generally too large to infer

clear trends, an abrupt glacier recession is not documented in the Alps at the very sharp

transition between YD and Holocene that is observed in Greenland ice cores with a ~10°C

82 warming in less than one hundred years-.

74

75

76

77

78

79

80

81

84

86

88

89

90

91

92

93

94

83 Rather, previous studies suggested that EH glacier stillstands or advances in the Alps could be

a response to abrupt cold spells observed in Greenland ice cores (e.g. Ivy-Ochs et al., 2009;

85 Schimmelpfennig et al., 2014, 2012; Schindelwig et al., 2012), such as the Preboreal Oscillation

or a cold event notable at ~10.9 ka (Rasmussen et al., 2006; Vinther et al., 2006).

87 In the Western part of the mountain range Alps, Alpine glacier chronologies from this period

have for a long time been very scarce, but recent robust records and additional data from the

French Alps will now provide the opportunity to use the Alpine data set as a whole for a regional

analysis (Chenet et al., 2016; Cossart et al., 2012; Hofmann, 2018; Protin et al., 2019;

Schimmelpfennig et al., 2019; Le Roy et al., in prep). The chronological investigation of these

moraine chronologies might indeed allow for a better understanding of the large-scale

paleoclimatic conditions during a period for which proxy and model data still show diverging

temperature trends in both mid- and high latitudes: coupled ocean-atmosphere climate models

Commenté [MOU3]: Marie, l'ordre des citations suit normalement des règles strictes, à voir en fonction du journal à vérifier de partout dans le texte (tu les as mis toujours dans l'ordre alphabétque, c'est sûr que c'est bon ?)

Commenté [MOU4]: C'est pas d'abord 2012,

Commenté [MLR5]: Je ne sais pas si tu peux citer ça ;;;

Commenté [MOU6R5]: Sinon, il faut citer notre poster Schimmelpfennig et al., 2019

(e.g. Buizert et al., 2014) failed to reproduce the abrupt warming at the end of the YD found in North Atlantic and Greenland ice cores (e.g. Rasmussen et al., 2006; Shakun et al., 2015), whereas continental temperature reconstructions based on biological proxies either fit with this drastic warming (chironomid records in Heiri et al., 2015) or indicate a much more gradual warming (e.g. pollen records in Marsicek et al., 2018; glacier chronologies in Rainsley et al. 2018, Young et al., 2020). In this study, we provide a new glacier chronology in the French Alps by analyzing the Talèfre glacier patterns during the deglaciation of the "Jardin de Talèfre", one of the highest moraine sites in the Alps (close to 3000 m) where a set of moraines is deposited above roches moutonées. We present new in-situ cosmogenic beryllium-10 (10Be) ages of moraines and roches moutonnées for this zone (Fig. 1Fig. 1) and compare these new data with published <sup>10</sup>Be glacial chronologies from elsewhere in the European Alps, selected for their quality (e.g. number of samples, dispersion of the ages) and re-calculated using uniform methods. Building on this regional compilation, we evaluate (i) the possibility of a regional synchroneity of glacier fluctuations during the multi-millennia period of the end of the YD and the beginning of the Holocene (hereafter YD/EH transition), (ii) the impact of large-scale climate variations on glacier patterns versus site-specific factors, (iii) the underlying climatic drivers in a regional scale and their potential link with the high-latitudes, and (iv) the climatic significance of the small fluctuation range of glacier extent between the YD and EH in the light of the significant and abrupt climate change recorded in independent proxy records.

114115

116

117

118

119

95

96

97

98

99

100

101

102

103

104

105

106

107

108

109

110

111

112

113

Study site

Talèfre glacier (45°54'N, 6°59'E) is a cirque glacier located in the French part of the Mont-

Blanc massif and wasis a major tributary of Mer de Glace glacier, the largest glacier in the

Mont-Blanc massif (Fig. 1Fig. 1). To the north is located the Argentière glacier, the second largest

20	glacier in the Mont-Blanc massif ( <u>Fig. 1</u> <u>Fig. 1</u> ). In 2008, Talèfre glacier covered an area of $\sim$ 8 km <sup>2</sup>
21	with a maximum length of 4.5 km and altitude spanning 2473 m to 3743_m a.s.l. (Gardent,
22	2014). The ELA of Talèfre glacier for the period 1984-2010 was estimated to $\sim$ 3000 m (Rabatel
23	et al., 2013). Next to Argentière glacier, the mean annual temperature and precipitation for the
24	time period 1979-2002 are estimated at 1.8°C and 1783 mm at ~2000 m a.s.l. (Joly et al., 2018
25	and personal communication of D. Joly). The catchment of Talèfre glacier is eonstrained
26	<u>bordered</u> by <u>hillsides-rock faces</u> composed of granite rocks of late Hercynian age (~300 Ma;
27	Bussy et al., 2000).
28	During the YD, Talefre glacier was connected to Mer de glace, which at that time occupied the
29	Arve Valley with a front located westward of the left boundary of Fig. 1 Fig. 1 (Prud'homme et al.,
30	2020). During the last LIA advance in the 19th century, Talèfre glacier was confluent with
31	Leschaux glacier, which then joins Tacul glacier to form Mer de Glace (Fig. 1Fig. 1). Since ~1950
32	the Talèfre and Leschaux glaciers have not been coalescing (Gardent, 2014).
33	A notable feature of Talèfre glacier is the presence of a triangle-shaped rock islet at its center


named "Jardin de Talèfre" (i.e. Talèfre garden). This islet is bounded by moraines (

134

Commenté [MLR7]: La référence à citer pour le front de la MdG pendant le PAG est plutôt Nussbaumer et al 2007

**Commenté [MOU8R7]:** ? Mais ici on parle du YD... donc je pense que tu peux laiisser comme ça

Commenté [MOU9]: Better « further downvalley »?



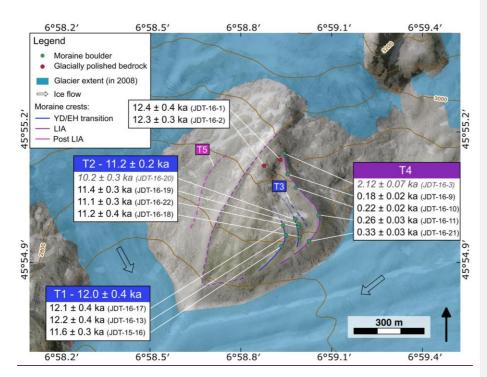
<u>Fig. 2Fig. 2</u>), that span 2640 m to 3040 m a.s.l. (Jordan, 2010). Because of its remoteness, this area has not been disturbed by human activity. According to the French État-Major maps (surveyed in 1820-1866) and first available photographs made by August-Rosalie Bisson in 1862 the "Jardin de Talèfre" was not ice-covered during the last LIA maximum (de Decker Heftler, 2002).

## Methodology

Moraine mapping

Several so-far undated moraine ridges preserved on the islet were studied and represented in

the geomorphologic map of



<u>Fig. 3Fig. 3</u>. The mapping was realized through field work and interpretation of aerial images from the year 2015 (French national institute of geographic and forest information - IGN, 50 cm resolution).

151 Sample collection

Fourteen samples were collected in the "Jardin de Talèfre", two from smoothed bedrock surfaces resulting from glacial erosion and 12 from moraine boulders (

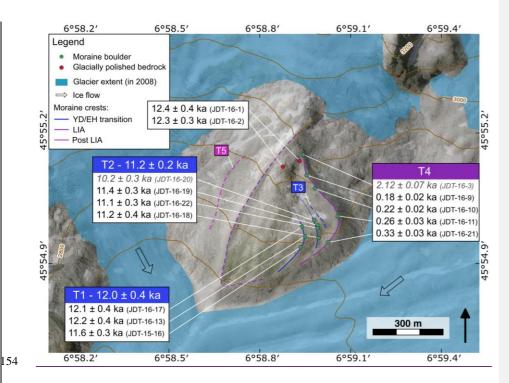


Fig. 3Fig. 3). Bedrock samples were taken from the surface of the rocky islet, and attention was paid to avoid the possibility of cover by snow or vegetation and significant erosion by choosing sloping spots with glacial morphologies (




Fig. 2Fig. 2c). Both surfaces were covered by lichen. Moraine boulder samples were taken from the top of the boulders, which were embedded in the crest or slope of the targeted moraines (




Fig. 2Fig. 2d). If we assume uninterrupted surface exposure, the bedrock exposure ages indicate when the "Jardin de Talèfre" became ice-free for the last time, while the boulder exposure ages represent the timing of the glacier culmination and moraine stabilization (for detailed discussion see section "Oscillation of Talèfre glacier since the Younger Dryas"). Samples were collected using a chisel, a hammer and a cordless angle grinder, and topographic shielding was evaluated in the field using a clinometer.

168169

170

171

172

173

174

175

176

177

178

179

180

181

182

183

184

185

162

163

164

165

166

167

#### Laboratory procedures

All samples were processed at CEREGE (Aix-en-Provence, France). Samples were crushed and sieved to collect the 250-500 µm fraction. Quartz was first concentrated by magnetic separation and then isolated by successive leaching in a H<sub>2</sub>SiF<sub>6</sub>/HCl mixture or by froth flotation when the mineralogy allowed it. The obtained quartz fraction was leached at least two times in a 5% HF - 5% HNO<sub>3</sub> solution, followed by 24h in ultra-sonic baths in a 1% HF - 1% HNO<sub>3</sub> solution in order to remove any remaining feldspars and to clean the grains from atmospheric <sup>10</sup>Be. Purified quartz was completely dissolved in concentrated HF after addition of ~0.1 g of an in-house <sup>9</sup>Be carrier solution (3025 ± 9 ppm; Merchel et al., 2008). Beryllium was extracted by successive alkaline precipitations of Be(OH)2 alternated with separation on anion and cation columns. Samples were then oxidized at 700°C for one hour and the final BeO mixed with Nb powder and loaded into nickel cathodes. Measurements of the <sup>10</sup>Be/<sup>9</sup>Be ratios by accelerator mass spectrometry (AMS) were conducted at the French national AMS facility ASTER (Arnold et al., 2010). Samples were calibrated against in-house standard STD-11 with a 610 Be/9 Be ratio of= (1.191  $\pm$  0.013) x10<sup>-11</sup>; (Braucher et al., 2015) and a <sup>10</sup>Be half-life of (1.387  $\pm$  0.0012) x10<sup>6</sup> years (Chmeleff et al., 2010; Korschinek et al., 2010). Analytical uncertainties combine ASTER counting statistics and stability (~5%; Arnold et al., 2010) and machine blank correction. The number of atoms  $^{10}$ Be in the samples calculated from the corresponding  $^{10}$ Be/ $^9$ Be ratios was then corrected from that of the chemical blanks, which had  $^{10}$ Be/ $^9$ Be ratios of  $3.38 \pm 0.49 \times 10^{-15}$  and  $3.48 \pm 0.50 \times 10^{-15}$  (Table 1 Table 1).

188 189

191

192

193

194

195

196

197

198

199

200

201

202

203

204

205

206

207

208

209

186

187

190 Age calculations

Surface exposure ages of the here presented new data were computed with the CREp online calculator (Martin et al., 2017) using the Lal-Stone time corrected scaling scheme Lm, the ERA40 atmospheric reanalyses and the Atmospheric <sup>10</sup>Be-based VDM for geomagnetic database (see Martin et al., 2017 and references therein). We applied the production rate of 4.10 ± 0.10 atoms <sup>10</sup>Be.g<sup>-1</sup>.a<sup>-1</sup> established by Claude et al. (2014) as it is the only regional <sup>10</sup>Be production rate available for Alpine sites and it is identical to the global <sup>10</sup>Be production rate resulting from the ICE-D database linked to CREp (4.11 ± 0.19 atoms <sup>10</sup>Be.g<sup>-1</sup>.a<sup>-1</sup>). The two other production rates often used for studies in the Alps, i.e. the northeast North America "NENA" production rate (Balco et al., 2009) and the "Arctic" production rate (Young et al., 2013), which is almost identical with the recent Scotland production rate (Putnam et al., 2019), would lead to ages older by less than 2% and 1%, respectively. For easy comparison, we present in Table 1 the ages calculated with both the regional regional production rate and the "Arctic" production rate. We did not apply a correction for snow shielding, as we do not have sufficient quantitative data on snowfall during the Holocene, and all sampled surfaces are in windexposed locations. We did not correct for potential erosion, as we were careful to sample surfaces with least possible erosion. Applying a correction for considerable snow cover assuming 50 cm of snow for six months (Chenet et al., 2016) would lead to ages older by 6% to 8%. Applying a correction for erosion corresponding to an erosion rate of 1 mm.kr<sup>-1</sup> (André, 2002) would result in ages older by less than 1%.

Commenté [MOU10]: Needs to be added in the table

For the regional comparison of glacier records, previously published data from 18 study sites (see references in Fig. 6) were homogenized by re-calculating the individual and mean ages using the same procedures as above (Table S1). Boulders identified as outliers in the original studies were kept as outliers. Applying the  $\chi^2$  test  $(2\sigma)$  by Ward and Wilson (1978) above mentioned  $\chi^2$  test, moraine age populations were tested for outliers, which were also discarded as indicated in Table S1. Exceptions were made for the moraine M7a from the Rougnoux valley, M2 from Falgin cirque and the lower moraine from Steingletscher, where all boulders (not identified as outliers by authors) were kept for the mean age calculation even if they statistically mismatch, as we do not have any argument for discarding a specific sample from the age population. At the Rougnoux valley site, several moraine mean ages do not agree with the stratigraphic order (M8-9, M7b, M4-5 and M6b) but these ages do not statistically differ; therefore, we choose to include them all in the comparison. We eliminated from the comparison the moraine ages that are based on only one sample and that have standard deviations >10% to make the comparison as accurate as possible. Once this selection made, only the sites with at least one moraine of Holocene age (< 11.7 ka) were kept for the comparison in order to exclude sites with moraines that exclusively correspond to earlier Late-Glacial advances. Boxleitner et al. (2019) dated 34 moraine boulders of several glacier systems in Meiental (central Alps), but we deliberately did not consider the study in our test, because each moraine was dated with only one boulder. Applying a realistic snow cover correction to all sites would equally shift all moraine ages to slightly older dates and would not change the discussion.

229230

231

210

211

212

213

214

215

216

217

218

219

220

221

222

223

224

225

226

227

228

#### Results

- 232 Geomorphologic description of the <u>Talèfre</u> site
- 233 Two massive lateral moraines, up to 50m high and 1km long, frame the islet of the "Jardin de
- 234 <u>Talèfre" (purple moraines, including T4, in</u>



236 <u>Fig. 2</u>Fig. 2b and

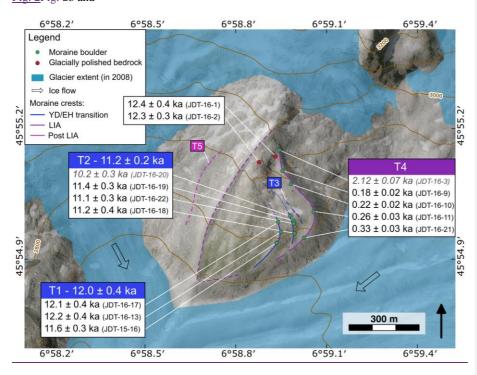


Fig. 3Fig. 3). In the eastern part of the islet, three very smooth lateral moraine ridges (T1, T2 and T3) are visible in stratigraphically older location relative to the massive moraine T4 on the eastern margin. They are less than 2m high and between 100 and 200m long. The two outermost of these three moraine ridges (T1 and T2) bear several large boulders suitable for <sup>10</sup>Be dating, while the ridge T3 does not. These three ridges (T1 to T3) are represented in dark blue in


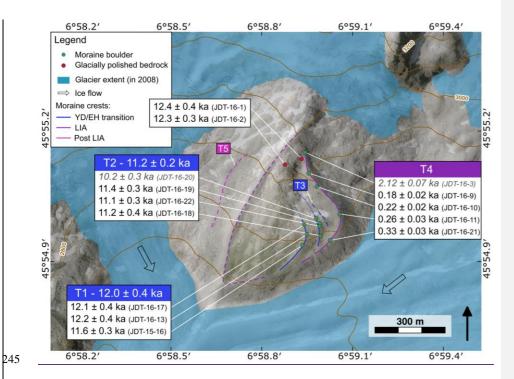


Fig. 2Fig. 2b and



<u>Fig. 3Fig. 3</u>. Moraine mapping shows that they are leaning northward against a 20 m high rock slope at an altitude of  $\sim$ 2850m a.s.l.; to the south, they are crosscutted by the T4 moraine. Between the western massive ridge and the present glacier margin, a small ridge (T5) is visible (pink moraine in

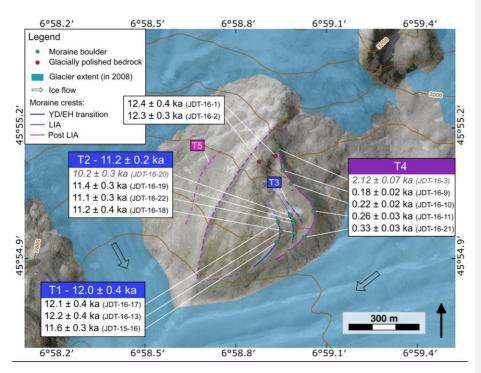
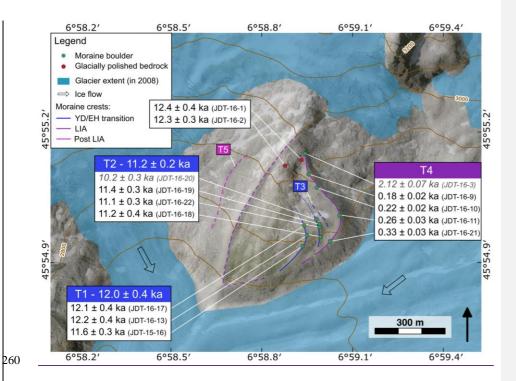


Fig. 3Fig. 3). It has no equivalent on the eastern side and has been probably deposited during one of the short advances/stillstands that occurred at Alpine sites during the general glacier retreat of the 20th century (Braumann et al., 2020; Schimmelpfennig et al., 2014).

Moraine and bedrock exposure ages of Talèfre glacier

The two bedrock surfaces were sampled at the center of the northern part of "Jardin de Talèfre". Moraine boulder samples were taken from three ridges in the eastern part of the islet, i.e. from the two stratigraphically outermost (oldest), smooth moraines T1 and T2, and from the innermost (youngest), massive moraine T4. Surface exposure ages are shown in



<u>Fig. 3Fig. 3</u> and detailed in <u>Table 1 Table 1</u>. Probability plots of moraine boulder ages and arithmetic mean ages are shown in

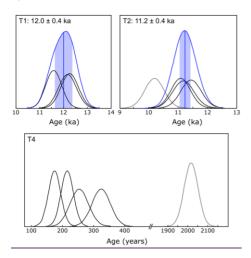



Fig. 4Fig. 4. The consistency of individual ages within one moraine age populations were tested for 264 outliers with the  $\chi^2$  test  $(2\sigma)$  by Ward and Wilson (1978), using the analytical uncertainties of 265 the ages. In the text and in figures, individual ages are given with the analytical uncertainties, 266 267 to allow for internal comparison, and arithmetic mean ages are given with their standard 268 deviations, while Table 1 shows both analytical uncertainties and total uncertainties (including 269 the <sup>10</sup>Be rate uncertainty). See figure and table captions for details. 270 All ages are in agreement with their stratigraphic order. The two bedrock samples, JDT-16-1 271 and JDT-16-2, give indistinguishable exposure ages of 12.4  $\pm$  0.4 ka and 12.3  $\pm$  0.3 ka, 272 respectively. The three boulder ages from the outermost moraine T1 range between  $12.2 \pm 0.4$ ka and  $11.6 \pm 0.3$  ka, with a mean age of  $12.0 \pm 0.4$  ka. Three boulder ages from moraine T2 273 274 are very well clustered between  $11.4 \pm 0.3$  ka and  $11.1 \pm 0.3$  ka and give a mean age of  $11.2 \pm 0.3$  ka and give a mean age of  $11.2 \pm 0.3$  ka and give a mean age of  $11.2 \pm 0.3$  ka and give a mean age of  $11.2 \pm 0.3$  ka and  $11.1 \pm 0.3$  ka a 275 0.2 ka after discarding JDT-16-20 as an outlier (10.2  $\pm$  0.3 ka). This boulder is less than 1m 276 high. It might thus have been exhumed or covered for a while by a layer of sediment, leading 277 to an underestimation of its exposure age. On the innermost moraine, four boulders yield ages 278 of  $0.18 \pm 0.02$  ka,  $0.22 \pm 0.03$  ka,  $0.26 \pm 0.02$  ka and  $0.33 \pm 0.03$  ka and one boulder is dated at 279  $2.12 \pm 0.07$  ka. 280 According to this new set of exposure ages we propose a reconstruction of the past extents of 281 Talèfre glacier, corresponding to moraines T1 and T4 (

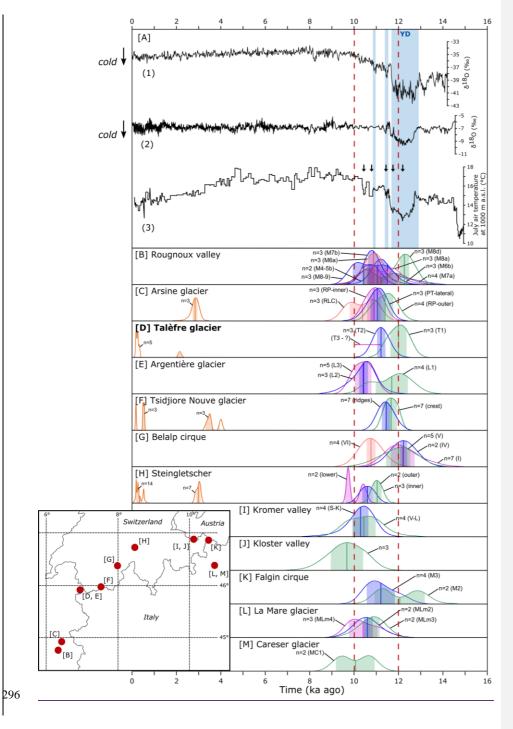


<u>Fig. 5Fig. 5</u>). The mapping of the exterior glacier margins relies solely on remnants of undated moraines, assumed variations in relation to catchment slopes and 19<sup>th</sup> century maps from French État-Major.

Exposure ages of the other Alpine chronologies

The previously published 18 Alpine glacier chronologies that are considered here, are characterized by sets of lateral and/or latero-frontal moraines originally dated between ~13.5 ka and ~9.5 ka. Of these 18 sites, eleven meet the quality criteria presented in the Methodology (see section "Age calculations") and yield recalculated <sup>10</sup>Be exposure ages between 14.5 ka and 9.8 ka-ka. The moraine ages of the other sites are either older (Val Viola, Gesso della Barra

- valley, Romanche valley, Great Aletsch glacier, Ferwall site) or show large standard deviations
- 294 (Clarée valley). Probability curves for all retained moraine mean ages in each site are plotted
- 295 i



297 Fig. 6Fig. 6 in comparison with the Talèfre glacier moraine ages. 298 Discussion 299 300 Oscillations of Talèfre glacier since the Younger Dryas 301 According to the exposure ages of the two bedrock samples, the "Jardin de Talèfre" deglaciation 302 started at ~12.4 ka, i.e. during the YD period, if a continuous exposure scenario is assumed. 303 Alternatively, the duration of ~12.4 ka could be composed of several exposure periods, e.g. a 304 few hundred years of ice-free conditions during the warmer Bølling/Allerød (~14.7 – 12.9 ka; Lotter et al., 2000; Rasmussen et al., 2006) and subsequent burial by the re-advancing glacier 305 at the beginning of the YD. However, the only slightly younger mean age of moraine T1 (12.0 306 307  $\pm$  0.4 ka) implies that Jardin de Talèfre was deglaciated during the YD and the central rock islet has remained ice-free since that time. The mean ages of moraines T1 and T2 are 308 309 stratigraphically consistent (12.0  $\pm$  0.4 ka and 11.2  $\pm$  0.2 ka) and coincide with the YD/EH 310 transition. We propose that the T3 moraine was deposited during the EH, as its morphology is 311 very similar to T1 and T2 moraines. This suggests that the glacier underwent at least three 312 advances or stillstands after the beginning of its retreat ~12.4 ka ago until the EH. Four <u>out</u> of the five ages acquired from moraine T4 are dated between span from  $0.18 \pm 0.02$ 313 314  $ka to and 0.33 \pm 0.03 ka$ , with a mean age of  $0.25 \pm 0.06$  years. These results indicate that the 315 moraine was last overtopped at the end of the LIA, when several closely-spaced advances 316 occurred. One out of the five samples of T4 is dated tosignificantly older, 2.12 ± 0.07 years

(JDT-16-3). This older age can be either explained by isotope inheritance from a previous

exposure duration or by accretion phases of this massive moraine that pre-dated the deposition

of the LIA boulders. Such advances prior to the LIA have been reported for other glaciers in

317

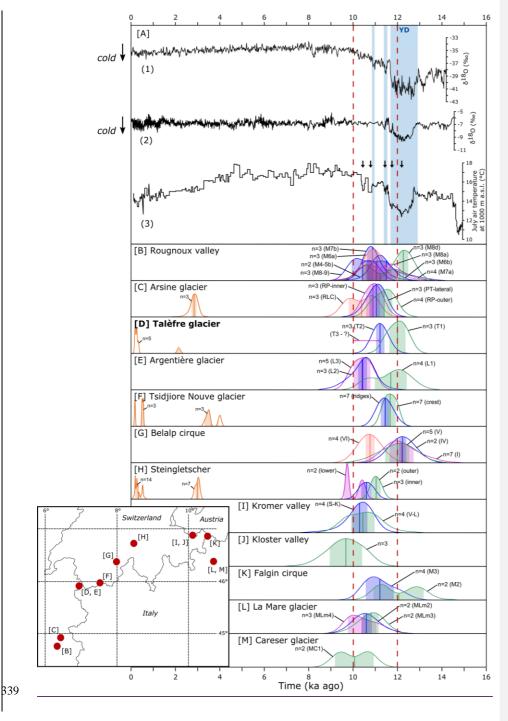
318

319

Commenté [MLR11]: Un 'âge' ne peut pas être 'daté'..

Mis en forme : Barré

320	the French Alps: between $\sim$ 3.5 ka and 0.7 ka at Mer de Glace (Le Roy et al., 2015) and $\sim$ 2.1
321	ka at Argentière glacier (Le Roy, 2012) and in the Ecrins-Pelvoux massif (Le Roy et al., 2017).
322	However, our data do not allow us to decide which of the two hypotheses is more likely.
323	Fig. 5 visualizes shows the large YD/EH and LIA extents of Talèfre glacier in comparison to
324	that of 2008 C.E. During the YD/EH and the LIA, the glacier is still connected with the Mer de
325	Glace, and the LIA extent is only slightly smaller than that of the YD/EH, while in 2008 C.E.
326	the glacier size is significantly reduced.
327	We do not have any evidence of glacier advances between the EH and the Late Holocene, which
328	is consistent with a warmer and dryer climate, and thus unfavorable for glacier growth in the
329	Alps, during this period (Ivy-Ochs et al., 2009). Therefore, we assume that Talèfre glacier was
330	smaller than its LIA extent during this period.
331	
332	Comparison with other Alpine glacier chronologies
333	The YD/Holocene chronology of Talèfre glacier is very similar to the one recently established
334	at the nearby Argentière glacier (Protin et al., 2019). A similar set of bedrock surfaces ( $\sim$ 2450m
335	a.s.l.) and five lateral moraines ( $\sim$ 2400 - 2150m a.s.l.), dated by in situ cosmogenic $^{10}\text{Be}$ to
336	between $\sim$ 11.7 ka and $\sim$ 10.4 ka, provide evidence of deglaciation at the end of the YD and at
337	least five glacier re-advances or stillstands during the YD/EH transition. When comparing these
338	two age sets (



340 Fig. 6Fig. 6 [D] and [E]), it appears that the ages of the two outermost moraines of both glaciers are 341 undistinguishable within uncertainties, and that both glaciers oscillated several times during the 342 YD/EH transition. In this comparison, it must be kept in mind that T3 moraine of Talèfre glacier 343 could not be dated, butdated but seems to be only slightly younger than T1 and T2 moraines (section 344 "Moraine and bedrock exposure ages"), and might therefore be similar to the innermost EH 345 ridge of Argentière glacier dated to  $10.4 \pm 0.2$  ka. These moraines of Talèfre and Argentière 346 glaciers thus probably represent quasi-synchronous, successive glacier stillstands within the 347 dynamic YD/EH retreat from their larger early-YD extents. 348 Moraines at multiple other locations across the Alps have previously been assigned to the YD/EH transition based on <sup>10</sup>Be dating. Eleven of them were selected here, based on their data 349 350 quality (see section "Results"), together with our new Talèfre chronology for this regional 351 compilation. They are geographically distributed across the European Alps (France, 352 Switzerland, Italy and Austria), situated between longitudes ~6.5°E and 10°E and latitudes 353 45.5°N and 47°N (Fig. 6). All of these twelve moraine chronologies indicate deposition of at 354 least one moraine between ~12 and ~10 ka ago, i.e. during the YD/EH transition (Fig. 6). 355 Further, at most sites, there is evidence of deposition of multiple lateral and/or latero-frontal 356 moraines during this period. Successive moraines are located quite close to each other and in 357 proximity to the LIA moraines, suggesting only slightly smaller glacier extents during the LIA 358 than during the YD/EH compared to today's reduced glacier sizes like at Talèfre glacier (Fig. 359 5). The highest spatial spread is found at Arsine glacier displaying YD/EH frontal moraines 360 that are located about 1 km downstream of the LIA moraines (Schimmelpfennig et al., 2019; 361 Le Roy et al., in prep). At several other sites in the Alps, lateral YD/EH moraines exist within 362 < 300m-distance from lateral LIA moraines (Hofmann et al., 2019; Moran et al., 2016;

363

Schimmelpfennig et al., <del>2019, 2014, 2012</del>).

Commenté [MOU12]: And/or Schimmelpfennig et al., 2019 (poster)

Thus, based on the consistency of the <sup>10</sup>Be cosmogenic exposure ages, we show here that millennial-scale synchronous glacier fluctuations occurred in the European Alps, and that glaciers oscillated multiple times at centennial or sub-centennial scale superposed on a general retreat trend during the 12-10 ka period. However, based on the available datasets it is not possible to temporally correlate specific moraines between sites or to give evidence of a decadal or centennial-scale synchroneity of glacier dynamics within the ~12-10 ka period, because of (i) the analytical and geomorphic uncertainties related to the dating method; (ii) the probably incomplete preservation of the moraine records or no deposition of the moraine; (iii) undated ridges within the investigated moraine sequences at several sites. For the sites where ELA depressions between the YD/EH transition and the LIA have been calculated using the Accumulation Area Ratio method with a ratio of 0.67 (Table S1), no significant correlations between moraine ages and ELA depressions are observed (Fig. S1). In fact, the large range of ELA depressions supports the findings by Boxleitner et al. (2019) that indicate ELA depressions should not be used to temporally correlate moraines from different valleys, as previously proposed by Maisch (1981). This reflects the fact that ELA variations of individual glaciers might be significantly influenced by local precipitation amounts and local glacier morphology, as well as the limitations of the AAR method (e.g. Boxleitner et al., 2019; Reitner et al., 2016).

382

383

384

385

386

387

388

364

365

366

367

368

369

370

371

372

373

374

375

376

377

378

379

380

381

Link of the Alpine glacier oscillations with regional climate

Analysis of the geographic characteristics of the 12 selected sites implies that their millennial synchroneity is independent of their altitude range (at present between 1500 and 3400 m a.s.l.), orientation (all directions) and size (0.3 to 14 km<sup>2</sup>) (Fig. S1). In the absence of common topographic characteristics of the glaciers, the only process to explain the millennial-scale synchronous fluctuations of independent ice masses fluctuations across the European Alps is a

regional climatic signal that prevailed over local factors. Therefore, we here compare the moraine chronologies with regional - and high-latitude - independent climate proxy records in an effort to elucidate the spatial reach of the climatic evolution underlying the quasi-simultaneous glacier oscillations across the European Alps within their dynamic retreat. Glaciers are sensitive to a variety of climatic factors, but the main driver for large-scale, long-term glacier fluctuations in the mid- and high latitudes is the impact of summer temperature variations (e.g. Oerlemans, 2005; Solomina et al., 2015) on which we therefore focussed focused. In addition, over the last century, annual mass balance of Alpine glaciers have been shown to be mainly driven by summer melting (Huss et al., 2010). In the Alpine and pre-Alpine region, evidence of a temperature minimum in the middle of the YD and several distinct cold events during a general warming trend within the 12-10 ka period comes from various high-resolution paleorecords that reflect variations either in July air temperatures (based on chironomid-inferred records from lakes in eastern France and the northern and central Swiss Alps; Heiri et al., 2015 -

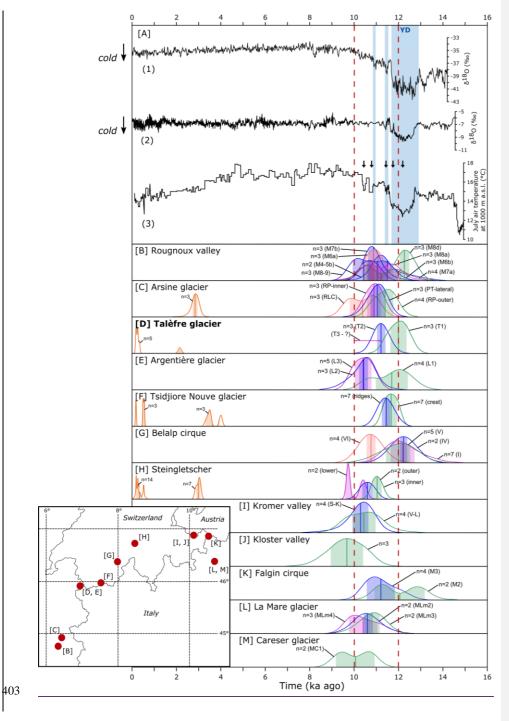


Fig. 6 Fig. 6 [A3]) or in mean annual temperatures, based on stable isotope measurements in

stalagmites (Affolter et al., 2019 -

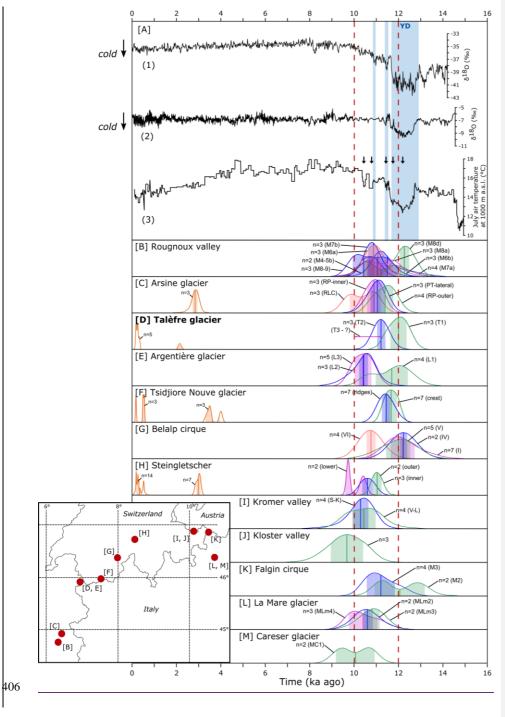


Fig. 6Fig. 6 [A2]; Wurth et al., 2004) and biogenically precipitated carbonates in lake sediments (Schwander et al., 2000). These decadal to centennial cold peaks seem to have amplitudes in the order of ~0.5°C, i.e. similar to the multidecadal fluctuations that drove the succession of LIA moraines in the Alps (Oerlemans, 2005). Regional cold peaks could therefore be sufficient to lead to the YD/EH succession of glacial culminations or still-stands during the general deglaciation observed in the Alps. In this case, it is most likely that decadal to centennial glacier oscillations occurred quasi-simultaneously across the Alps. Link of the Alpine glacier extents with seasonality

407

408

409

410

411

412

413

414

415

416

417

418

419

It is remarkable that several glaciers around 12 ka ago, i.e. at the end of the YD, were only slightly larger than during the EH. This is the case for Rougnoux valley, Arsine, Talèfre, Argentière, Tsidjiore Nouve, Belalp and Falgin Cirque glaciers, where the ages of the outermost moraine fall into the YD or their uncertainties overlap with it (green probability curves in

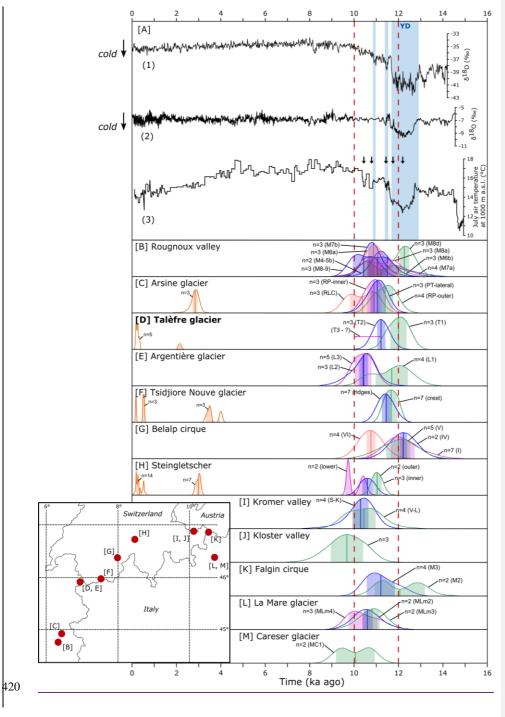


Fig. 6Fig. 6) and the ages of the innermost moraine fall into the EH. This small difference between late YD and EH glacier extents seems inconsistent with the drastic YD temperature cooling and abrupt mean annual temperature increase that characterizes the boundary between these two periods (

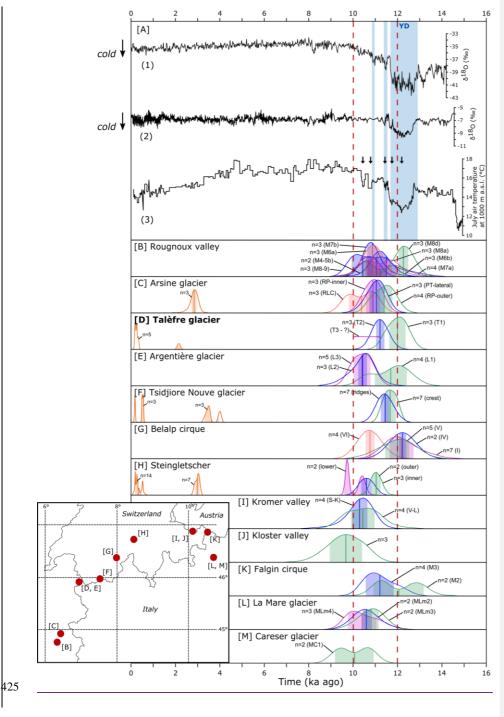


Fig. 6Fig. 6 [A]). A linear relationship between oxygen isotope record and temperature would suggest that the coldest YD temperatures of the Greenland sites were only slightly higher than those of the Last Glacial Maximum (e.g. Rasmussen et al., 2008) when Alpine glaciers reached until the Alpine foreland (Ivy-Ochs et al., 2008). Much larger glacier extents might therefore be expected during and at the end of the ~1 ka lasting YD, especially compared to the EH and LIA. In addition, the 10Be bedrock ages from outboard of the oldest dated moraines of Talèfre and Argentière glaciers suggest that these glaciers have been retreating prior to the deposition of their respective late YD moraine. These results are in line with <sup>10</sup>Be-based glacier chronologies from Greenland, also providing evidence of ice mass downwasting throughout the YD, which lasted until the EH (Rainsley et al., 2018 and references therein). The apparent mismatch between the glacier proxy records and the mean annual temperature climate proxies could be due to a difference in seasonality between the YD and the EH. This concept of seasonality was first proposed by Denton et al. (2005) to explain the discord between the drastic change of the mean annual temperature observed in Greenland ice cores and the slight snowline change of glaciers in Greenland and Europe during the YD and EH. The YD, as well as other abrupt climate changes, has been qualified as a winter phenomenon (Denton et al., 2005), meaning that the considerable annual temperature switches observed in paleoclimate records from Europe and Greenland are mainly due to changes in winter temperature, while summer temperature did only undergo minor changes (Buizert et al., 2014; Renssen and Isarin, 2001; Schenk et al., 2018). In the Alpine region, a decrease of the seasonality between the YD and EH is supported by the difference of mean annual and summer warming estimated from the above-mentioned recent independent proxy studies (

426

427

428

429

430

431

432

433

434

435

436

437

438

439

440

441

442

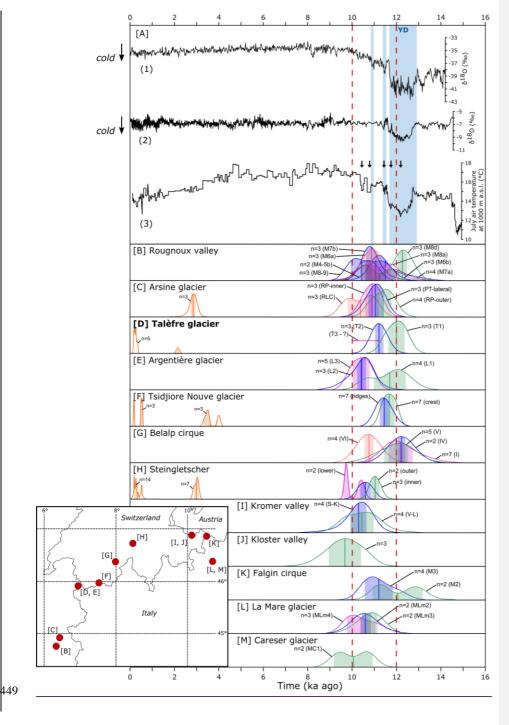
443

444

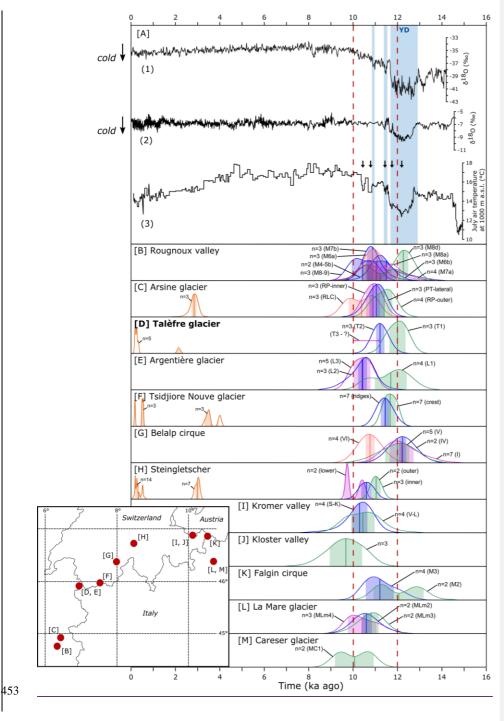
445

446

447



- 450 Fig. 6Fig. 6 [A2, 3]; Affolter et al., 2019; Heiri et al., 2015). The stable isotope measurements in
- speleothems suggest an increase of the mean annual temperature of ~5.4°C at the YD/EH
- 452 transition (



 $\underline{\text{Fig. 6Fig. 6}}$  [A2]; Affolter et al., 2019), while a summer temperature increase of only ~2.7°C is

inferred from the chironomid-based lake records (

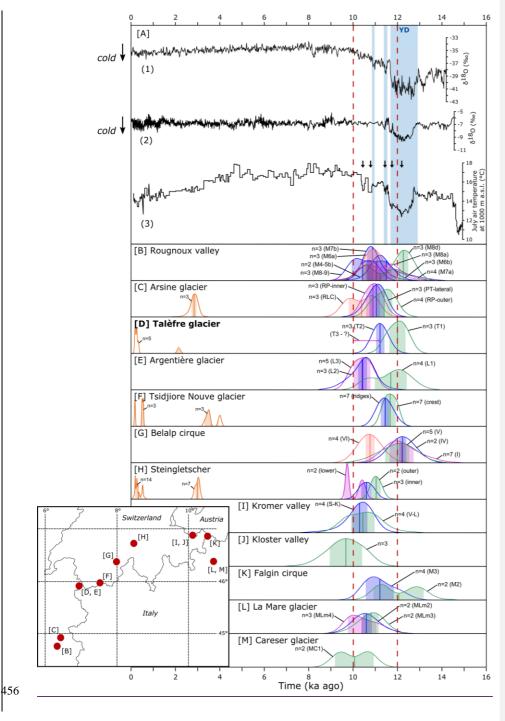
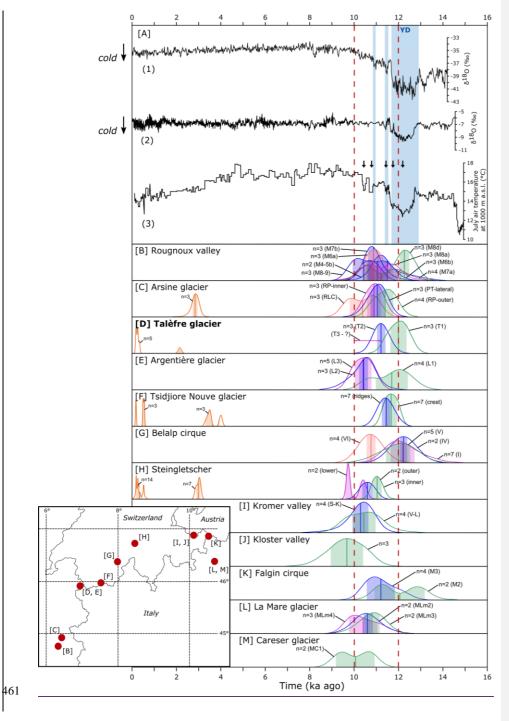


Fig. 6Fig. 6 [A3]; Heiri et al., 2015). This difference between annual and summer temperature could be explained by a greater winter warming of more than 7°C if winter and summer periods are assumed of equal duration. Furthermore, while the mean temperature increase in Greenland

460

occurred in less than one hundred years (

Commenté [MOU13]: Moi, j'aurais laisser increase



462 Fig. 6Fig. 6 [A1]; Rasmussen et al., 2006), the European records indicate a more gradual warming

distributed over several hundred years (

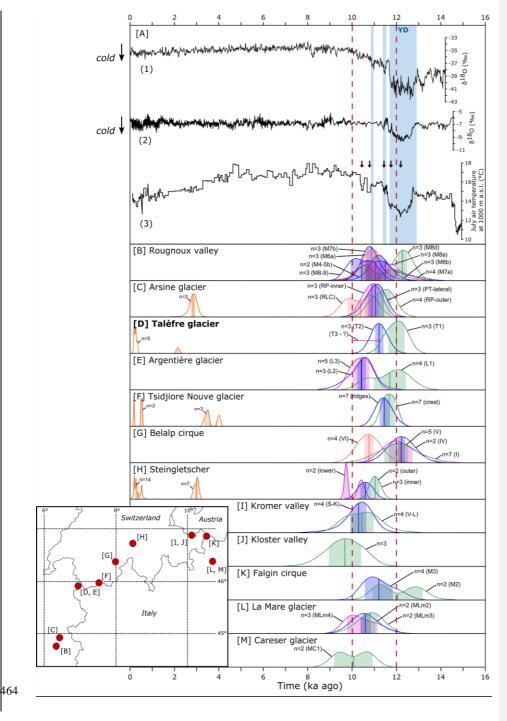


Fig. 6Fig. 6 [A2, 3]). Our results observations support this concept, i.e. relatively mild YD summer temperatures could explain why the glaciers in the Alps did not undergo a much more pronounced retreat at the YD/EH transition, but glaciers retreated gradually from their only slightly larger YD extents.

Link of the Alpine glacier oscillations with high latitude climate

The clear correlation of high-resolution proxy records from the Alps and the Alpine foreland (

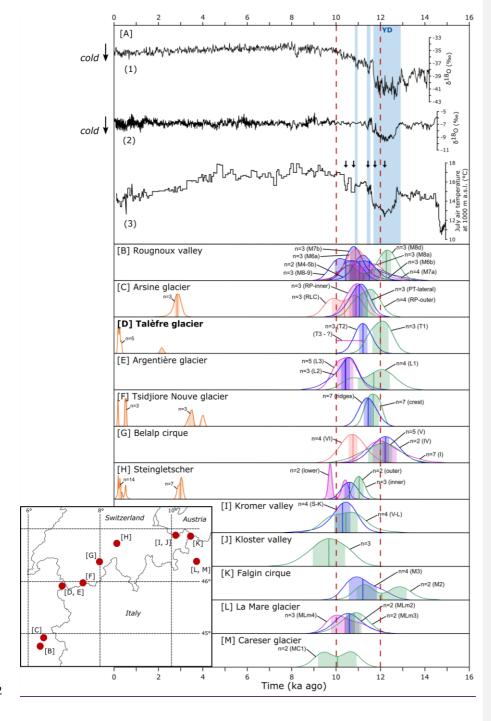


Fig. 6Fig. 6 [A2, 3]; Affolter et al., 2019; Heiri et al., 2015) with the pattern of oxygen isotope

variations in Greenland ice cores (e.g. Rasmussen et al., 2006;

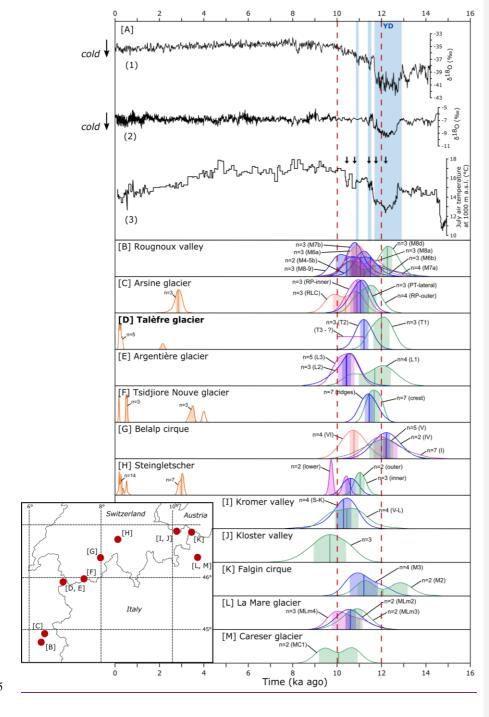


Fig. 6Fig. 6 [A1]) strongly suggests a climatic link of the Alpine region with the northern high latitudes. In this context, a recent study by Young et al. (2020) provides evidence of a succession of re-advances or stillstands of-a mountain glaciers, the Laurentide Ice Sheet and Greenland Ice Sheet in the Baffin Bay region at ~11.8-11.6 ka, ~10.4 ka, ~9.3 ka. The striking similarity of these moraine-based chronologies from and near western Greenland with those from the European Alps provide further evidence of a teleconnection between both regions at that time and that the observed glacier fluctuations were due to a common climate evolution on extra-regional, maybe even hemispheric scale. The question arises which large-scale climate mechanisms led to this teleconnection and the contrasted seasonality imprinted in the above-discussed summer temperature and mean annual temperature records. The abrupt onset of the YD cooling and the cold peaks of the Late YD and EH in the high latitudes are thought to have been triggered by freshwater input from the Laurentide Ice Sheet into the North Atlantic (Jennings et al., 2015) leading to a reduction of the Atlantic Meridional Ocean Circulation (AMOC) (Renssen et al., 2015). The related development of expanded wintertime sea ice in the North Atlantic shifted the westerlies south leading to wind-transported cool temperatures to Europe (Bakke et al., 2009; Brauer et al., 2008), and therefore to the Alps. During the second half of the YD, brief sea-ice breakups were led by incursions of the Atlantic circulation and were associated with a northwards migration of the polar front and westerly storm tracks (Bakke et al., 2009) until the system abruptly switched to the interglacial state at the onset of the Holocene (Rasmussen et al., 2006). The signature of these climatic mechanisms is markedly imprinted in the abrupt variations of the mean annual temperature proxy records, but to a lesser degree in the glacier mass balance fluctuations. Robust evidence of drastic glacier expansion in the Alps and the high latitudes in relation with the strong annual cooling observed in the first part of the YD is rare so far. Early to mid-YD moraines are preserved at a few sites in the Alps and at other sites in the North

476

477

478

479

480

481

482

483

484

485

486 487

488

489

490

491

492

493

494

495

496

497

498

499

Atlantic region (e.g. Belalp and Aletsch Glacier, Kelly et al., 2004; Schindelwig et al., 2012; Julier Pass, Ivy-Ochs, 2015; Alaska, Young et al., 2019; Norway, Wittmeier et al., 2020), but the corresponding glacier extents were relatively modest compared to significant annual temperature decrease. In addition, the deglaciation during the YD/EH transition was rather gradual and punctuated by closely-spaced short-lived re-advances or stillstands. This could be explained by several mechanisms. Sea ice expansion occurs predominantly in winter and might therefore not directly result in a summer temperature decrease. In addition, the drastic YD cooling recorded by the mean annual temperature proxies was enhanced by an increased strength of wind only during autumn, winter and spring, which transported cold air from the ice-covered North Atlantic region and led to cool and dry winters in Europe (Brauer et al., 2008). This phenomenon did not occur during summer due to atmospheric blocking of the cold westerlies over Fennoscandia leading to warm summers during the YD (Schenk et al., 2018). Therefore, and because snowfall was reduced during the dry winters of the cold periods, greater glacier expansion did not occur at many sites. Nevertheless, summers were very short, probably because winter sea ice expansion lasted for a long period of the year, leading to a reduced glacier melt season (Young et al., 2020). This might explain why glaciers responded with successive glacier advances or stillstands to these dynamic changes in seasonality both in high latitudes and Europe.

519

520

521

522

523

524

525

501

502

503

504

505

506

507

508

509

510

511

512

513

514

515

516

517

518

## Conclusion

Our new chronology based on 14 <sup>10</sup>Be cosmogenic exposure ages on moraine and bedrock from the "Jardin de Talèfre" suggests that Talèfre glacier retreated from its YD position starting ~12.4 ka ago. This retreat was interrupted by several episodes of stillstands before a major retreat during the EH. No evidence of re-advances before the Late Holocene is preserved, with the most remarkable advance during the LIA, which was only slightly less extensive than the

late YD and EH glacier extents at our high-elevation site. This behavior is very similar to that of the nearby Argentière glacier. The comparison of the YD/EH transition moraine chronology of Talèfre glacier with those of eleven other Alpine glaciers scattered throughout the Alps suggests a period of roughly synchronous glacial behavior across the Alps between 12 and 10 ka ago. Several glaciers deposited multiple moraines, which attest to regional-scale stillstands or re-advances during the deglaciation. Similarities with paleotemperature records from the Alpine region as well as with glacial culminations and temperature records from Greenland strongly suggest not only a regional-wide common climate driver, but also a teleconnection with the high latitudes, thus reinforcing the hypothesis postulated in earlier studies of a link between YD and EH Alpine glacier fluctuations and Greenland climate change. However, the relatively small amplitude of the YD glacier extents compared to the Holocene glacier extents is inconsistent with the large and abrupt temperature shifts imprinted in mean annual proxy records in both regions. We suggest that this inconsistency is due to a pronounced change in seasonality, with YD winters cold and dry and YD summers only slightly cooler than those of the EH. This seasonality difference controlled YD glacier extents and led to YD glaciers only slightly larger than during the EH.

542

543

544

545

546

547

548

549

550

526

527

528

529

530

531

532

533

534

535

536

537

538

539

540

541

## Acknowledgements

This study is part of ANR 14-CE03-0006 *VIP Mont-Blanc*. We thank Laëtitia Léanni (CEREGE) for support during chemistry and Jean Hanley and Roseanne Schwartz (LDEO, Columbia University) for advices on sample chemistry and Joerg Schaefer (LDEO, Columbia University) for discussion. The ASTER AMS national facility (CEREGE) is supported by the INSU/CNRS, the ANR through the "projet thématiques d'excellence" program for the "Equipements d'excellence" ASTER-CEREGE action and IRD. An earlier version of this manuscript greatly benefitted from constructive comments by Benjamin Chandler. We thank

551 Marie Chenet and an anonymous reviewer whose relevant comments have helped to improve 552 this manuscript. 553 Author contributions 554 555 JLM, IS, JFB and BP acquired the funding for the project leading to this publication. MP, JLM, 556 JFB, BP and LM conducted the fieldwork. MP carried out the laboratory work. ASTER Team 557 realized the AMS measurements. MP, IS, and JLM and MLR did the data analysis and prepared 558 the original draft of the manuscript and all co-authors contributed the final draft of the 559 manuscript. 560 561 Data availability 562 The data that support the findings of this study are available from the corresponding author 563 upon reasonable request. 564 References 565 566 Affolter, S., Häuselmann, A., Fleitmann, D., Edwards, R.L., Cheng, H., Leuenberger, M., 2019: 567 Central Europe temperature constrained by speleothem fluid inclusion water isotopes over the 568 past 14,000 years. Science Advances 5, eaav3809. 569 André, M., 2002: Rates of postglacial rock weathering on glacially scoured outcrops (abisko-570 riksgränsen area, 68°n): Geografiska Annaler: Series A, Physical Geography 84, 139–150. 571 Arnold, M., Merchel, S., Bourlès, D.L., Braucher, R., Benedetti, L., Finkel, R.C., Aumaître, G., 572 Gottdang, A., Klein, M., 2010: The French accelerator mass spectrometry facility ASTER: 573 Improved performance and developments. Nuclear Instruments and Methods in Physics 574 Research Section B: Beam Interactions with Materials and Atoms 268, 1954–1959. 575 Bakke, J., Lie, Ø., Heegaard, E., Dokken, T., Haug, G.H., Birks, H.H., Dulski, P., Nilsen, T.,

Commenté [MLR14]: Comme il faut faire apparaitre la tache de tous les co-auteurs à cet endroit je suggère que tu me mettes là...

- 576 2009: Rapid oceanic and atmospheric changes during the Younger Dryas cold period. Nature
- 577 Geoscience 2, 202–205.
- 578 Balco, G., 2017: Production rate calculations for cosmic-ray-muon-produced 10 Be and 26 Al
- benchmarked against geological calibration data. Quaternary Geochronology 39, 150-173.
- 580 Balco, G., Briner, J., Finkel, R.C., Rayburn, J.A., Ridge, J.C., Schaefer, J.M., 2009: Regional
- 581 beryllium-10 production rate calibration for late-glacial northeastern North America.
- 582 Quaternary Geochronology 4, 93–107.
- 583 Balco, G., Stone, J.O., Lifton, N.A., Dunai, T.J., 2008: A complete and easily accessible means
- 584 of calculating surface exposure ages or erosion rates from 10Be and 26Al measurements.
- 585 Quaternary Geochronology 3, 174–195.
- 586 Baroni, C., Casale, S., Salvatore, M.C., Ivy-Ochs, S., Christl, M., Carturan, L., Seppi, R.,
- 587 Carton, A., 2017: Double response of glaciers in the Upper Peio Valley (Rhaetian Alps, Italy)
- 588 to the Younger Dryas climatic deterioration. *Boreas* 46, 783–798.
- Borchers, B., Marrero, S., Balco, G., Caffee, M., Goehring, B., Lifton, N., Nishiizumi, K.,
- 590 Phillips, F., Schaefer, J., Stone, J., 2016: Geological calibration of spallation production rates
- 591 in the CRONUS-Earth project. Quaternary Geochronology 31, 188–198.
- 592 Boxleitner, M., Ivy-Ochs, S., Egli, M., Brandova, D., Christl, M., Maisch, M., 2019: Lateglacial
- 593 and Early Holocene glacier stages New dating evidence from the Meiental in central
- 594 Switzerland. Geomorphology 340, 15-31.
- 595 Braucher, R., Guillou, V., Bourlès, D.L., Arnold, M., Aumaître, G., Keddadouche, K., Nottoli,
- 596 E., 2015: Preparation of ASTER in-house 10Be/9Be standard solutions. *Nuclear Instruments*
- 597 and Methods in Physics Research Section B: Beam Interactions with Materials and Atoms 361,
- 598 335-340.
- 599 Brauer, A., Haug, G.H., Dulski, P., Sigman, D.M., Negendank, J.F.W., 2008: An abrupt wind
- shift in western Europe at the onset of the Younger Dryas cold period. Nature Geoscience 1,

- 601 520-523.
- 602 Braumann, S.M., Schaefer, J.M., Neuhuber, S.M., Reitner, J.M., Lüthgens, C., Fiebig, M.,
- 603 2020: Holocene glacier change in the Silvretta Massif (Austrian Alps) constrained by a new
- 604 10Be chronology, historical records and modern observations. Quaternary Science Reviews
- 605 245, 106493.
- 606 Buizert, C., Gkinis, V., Severinghaus, J.P., He, F., Lecavalier, B.S., Kindler, P., Leuenberger,
- 607 M., Carlson, A.E., Vinther, B., Masson-Delmotte, V., White, J.W.C., Liu, Z., Otto-Bliesner, B.,
- 608 Brook, E.J., 2014: Greenland temperature response to climate forcing during the last
- 609 deglaciation. Science 345, 1177–1180.
- 610 Bussy, F., Hernandez, J., Raumer, J.V., 2000. Bimodal magmatism as a consequence of the
- 611 post-collisional readjustment of the thickened Variscan continental lithosphere (Aiguilles
- 612 Rouges-Mont Blanc Massifs, Western Alps). Earth and Environmental Science Transactions
- 613 of The Royal Society of Edinburgh 91, 221–233.
- Chenet, M., Brunstein, D., Jomelli, V., Roussel, E., Rinterknecht, V., Mokadem, F., Biette, M.,
- 615 Robert, V., Léanni, L., 2016: 10Be cosmic-ray exposure dating of moraines and rock
- 616 avalanches in the Upper Romanche valley (French Alps): Evidence of two glacial advances
- during the Late Glacial/Holocene transition. *Quaternary Science Reviews* 148, 209–221.
- 618 Chmeleff, J., von Blanckenburg, F., Kossert, K., Jakob, D., 2010: Determination of the 10Be
- 619 half-life by multicollector ICP-MS and liquid scintillation counting. Nuclear Instruments and
- 620 Methods in Physics Research Section B: Beam Interactions with Materials and Atoms 268,
- 621 192-199.
- 622 Claude, A., Ivy-Ochs, S., Kober, F., Antognini, M., Salcher, B., Kubik, P.W., 2014: The
- 623 Chironico landslide (Valle Leventina, southern Swiss Alps): age and evolution. Swiss Journal
- 624 of Geosciences 107, 273-291.
- 625 Cossart, E., Fort, M., Bourlès, D., Braucher, R., Perrier, R., Siame, L., 2012: Deglaciation

- 626 pattern during the Lateglacial/Holocene transition in the southern French Alps. Chronological
- 627 data and geographical reconstruction from the Clarée Valley (upper Durance catchment,
- 628 southeastern France). Palaeogeography, Palaeoclimatology, Palaeoecology 315-316, 109-
- 629 123.
- de Decker Heftler, S., 2002: Photographier le Mont Blanc, Guerin. ed.
- 631 Denton, G., Alley, R., Comer, G., Broecker, W., 2005: The role of seasonality in abrupt climate
- 632 change. Quaternary Science Reviews 24, 1159–1182.
- 633 Fischer, M., Huss, M., Barboux, C., Hoelzle, M., 2014: The New Swiss Glacier Inventory
- 634 SGI2010: Relevance of Using High-Resolution Source Data in Areas Dominated by Very Small
- 635 Glaciers. Arctic, Antarctic, and Alpine Research 46, 933–945.
- 636 Gardent, M., 2014: Inventaire et retrait des glaciers dans les alpes françaises depuis la fin du
- 637 Petit Age Glaciaire. (PhD thesis) Université de Grenoble.
- 638 Gardent, M., Rabatel, A., Dedieu, J.-P., Deline, P., 2014: Multitemporal glacier inventory of
- 639 the French Alps from the late 1960s to the late 2000s. Global and Planetary Change Glob.
- 640 Planet. Change 120, 24-37
- 641 Heiri, O., Ilyashuk, B., Millet, L., Samartin, S., Lotter, A.F., 2015: Stacking of discontinuous
- 642 regional palaeoclimate records: Chironomid-based summer temperatures from the Alpine
- 643 region. *The Holocene* 25, 137–149.
- 644 Hofmann, F.M., 2018: Glacial history of the upper Drac Blanc catchment (Écrins massif,
- 645 French Alps). E&G Quaternary Science Journal 67, 37–40.
- 646 Hofmann, F.M., Alexanderson, H., Schoeneich, P., Mertes, J.R., Léanni, L., Aster Team
- 647 (Georges Aumaître, Didier L. Bourlès, Karim Keddadouche), 2019: Post-Last Glacial
- 648 Maximum glacier fluctuations in the southern Écrins massif (westernmost Alps): insights from
- 10Be cosmic ray exposure dating. Boreas 48, 1019-1041.
- 650 Huss, M., Hock, R., Bauder, A., Funk, M., 2010: 100-year mass changes in the Swiss Alps

- 651 linked to the Atlantic Multidecadal Oscillation. Geophysical Research Letters 37,
- 652 https://doi.org/10.1029/2010GL042616.
- 653 Ivy-Ochs, S., 2015: Glacier variations in the European Alps at the end of the last glaciation.
- 654 Cuadernos de Investigación Geográfica 41, 295-315.
- 655 Ivy-Ochs, S., Kerschner, H., Maisch, M., Christl, M., Kubik, P.W., Schlüchter, C., 2009: Latest
- 656 Pleistocene and Holocene glacier variations in the European Alps. Quaternary Science Reviews
- 657 28, 2137–2149.
- 658 Ivy-Ochs, S., Kerschner, H., Reuther, A., Maisch, M., Sailer, R., Schaefer, J., Kubik, P.W.,
- 659 Synal, H.-A., Schluechter, C., 2006: The timing of glacier advances in the northern European
- 660 Alps based on surface exposure dating with cosmogenic 10Be, 26Al, 36Cl, and 21Ne. In Situ-
- 661 Produced Cosmogenic Nuclides and Quantification of Geological Processes, Ana María
- 662 Alonso-Zarza, Lawrence H. Tanner.
- 663 Ivy-Ochs, S., Kerschner, H., Reuther, A., Preusser, F., Heine, K., Maisch, M., Kubik, P.W.,
- 664 Schlüchter, C., 2008: Chronology of the last glacial cycle in the European Alps. Journal of
- 665 *Quaternary Science* 23, 559–573.
- 666 Jennings, A., Andrews, J., Pearce, C., Wilson, L., Ólfasdótttir, S., 2015: Detrital carbonate
- 667 peaks on the Labrador shelf, a 13–7ka template for freshwater forcing from the Hudson Strait
- outlet of the Laurentide Ice Sheet into the subpolar gyre. Quaternary Science Reviews 107, 62-
- 669 80.
- Joly, D., Berger, A., Buoncristiani, J.-F., Champagne, O., Pergaud, J., Richard, Y., Soare, P.,
- 671 Pohl, B., 2018: Geomatic downscaling of temperatures in the Mont Blanc massif: A NEW
- 672 STATISTICAL DOWNSCALING APPROACH. International Journal of Climatology 38,
- 673 1846–1863.
- 674 Jordan, D., 2010: Le Jardin de Talèfre dans le massif du Mont-Blanc à Chamonix -
- Réévaluation et contribution à sa connaissance botanique. Monde Plantes 501.

- 676 Kelly, M.A., Kubik, P.W., Von Blanckenburg, F., SchlÜchter, C., 2004: Surface exposure
- 677 dating of the Great Aletsch Glacier Egesen moraine system, western Swiss Alps, using the
- 678 cosmogenic nuclide 10Be. Journal of Quaternary Science 19, 431–441.
- 679 Kerschner, H., Hertl, A., Gross, G., Ivy-Ochs, S., Kubik, P.W., 2006: Surface exposure dating
- of moraines in the Kromer valley (Silvretta Mountains, Austria)-evidence for glacial response
- to the 8.2 ka event in the Eastern Alps? *The Holocene* 16, 7–15.
- 682 Kobashi, T., Severinghaus, J.P., Barnola, J.-M., 2008: 4±1.5 °C abrupt warming 11,270 yr ago
- 683 identified from trapped air in Greenland ice. Earth and Planetary Science Letters 268, 397-
- 684 407.
- 685 Korschinek, G., Bergmaier, A., Faestermann, T., Gerstmann, U.C., Knie, K., Rugel, G.,
- 686 Wallner, A., Dillmann, I., Dollinger, G., von Gostomski, Ch.L., Kossert, K., Maiti, M.,
- 687 Poutivtsev, M., Remmert, A., 2010: A new value for the half-life of 10Be by Heavy-Ion Elastic
- 688 Recoil Detection and liquid scintillation counting. Nuclear Instruments and Methods in Physics
- 689 Research Section B: Beam Interactions with Materials and Atoms 268, 187–191.
- 690 Le Roy, M., 2012: Reconstitution des fluctuations glaciaires Holocènes dans les Alpes
- 691 occidentales : apports de la dendrochronologie et de la datation par isotopes cosmogéniques
- 692 produits in situ (PhD thesis). Université Grenoble Alpes.
- 693 Le Roy, M., Deline, P., Carcaillet, J., Schimmelpfennig, I., Ermini, M., 2017: 10Be exposure
- 694 dating of the timing of Neoglacial glacier advances in the Ecrins-Pelvoux massif, southern
- 695 French Alps. Quaternary Science Reviews 178, 118–138.
- 696 Le Roy, M., Nicolussi, K., Deline, P., Astrade, L., Edouard, J.-L., Miramont, C., Arnaud, F.,
- 697 2015: Calendar-dated glacier variations in the western European Alps during the Neoglacial:
- 698 the Mer de Glace record, Mont Blanc massif. Quaternary Science Reviews 108, 1–22.
- 699 Lotter, A.F., Birks, H.J.B., Eicher, U., Hofmann, W., Schwander, J., Wick, L., 2000: Younger
- 700 Dryas and Allerød summer temperatures at Gerzensee (Switzerland) inferred from fossil pollen

- 701 and cladoceran assemblages. Palaeogeography, Palaeoclimatology, Palaeoecology 159, 349-
- 702 361.
- 703 Maisch, M., 1981: Glazialmorphologische und gletschergeschichtliche Untersuchungen im
- 704 Gebiet zwischen Landwasser- und Albulatal (Kt. Graubünden, Schweiz).
- 705 Marsicek, J., Shuman, B.N., Bartlein, P.J., Shafer, S.L., Brewer, S., 2018: Reconciling
- 706 divergent trends and millennial variations in Holocene temperatures. *Nature* 554, 92–96.
- 707 Martin, L.C.P., Blard, P.-H., Balco, G., Lavé, J., Delunel, R., Lifton, N., Laurent, V., 2017: The
- 708 CREp program and the ICE-D production rate calibration database: A fully parameterizable
- 709 and updated online tool to compute cosmic-ray exposure ages. Quaternary Geochronology 38,
- 710 25-49.
- 711 Merchel, S., Arnold, M., Aumaître, G., Benedetti, L., Bourlès, D.L., Braucher, R., Alfimov, V.,
- 712 Freeman, S.P.H.T., Steier, P., Wallner, A., 2008: Towards more precise 10Be and 36Cl data
- 713 from measurements at the 10–14 level: Influence of sample preparation. *Nuclear Instruments*
- and Methods in Physics Research Section B: Beam Interactions with Materials and Atoms 266,
- 715 4921-4926.
- 716 Moran, A.P., Ivy-Ochs, S., Schuh, M., Christl, M., Kerschner, H., 2016a: Evidence of central
- 717 Alpine glacier advances during the Younger Dryas-early Holocene transition period. Boreas
- 718 45, 398–410.
- 719 Moran, A.P., Kerschner, H., Ochs, S.I., 2016b: Redating the moraines in the Kromer Valley
- 720 (Silvretta Mountains)-New evidence for an early Holocene glacier advance. The Holocene 26,
- 721 655–664.
- Oerlemans, J., 2005: Extracting a Climate Signal from 169 Glacier Records. Science 308, 675-
- 723 677.
- Protin, M., Schimmelpfennig, I., Mugnier, J.-L., Ravanel, L., Le Roy, M., Deline, P., Favier,
- 725 V., Buoncristiani, J.-F., Aumaître, G., Bourlès, D.L., Keddadouche, K., 2019: Climatic

- 726 reconstruction for the Younger Dryas/Early Holocene transition and the Little Ice Age based
- 727 on paleo-extents of Argentière glacier (French Alps). Quaternary Science Reviews 221,
- 728 105863.
- 729 Prud'homme, C., Vassallo, R., Crouzet, C., Carcaillet, J., Mugnier, J.-L., Cortés-Aranda, J.,
- 730 2020: Paired 10Be sampling of polished bedrock and erratic boulders to improve dating of
- 731 glacial landforms: an example from the Western Alps. Earth Surface Processes and Landforms
- 732 45, 1168–1180.
- 733 Putnam, A.E., Bromley, G.R.M., Rademaker, K., Schaefer, J.M., 2019: In situ 10Be
- 734 production-rate calibration from a 14C-dated late-glacial moraine belt in Rannoch Moor,
- 735 central Scottish Highlands. *Quaternary Geochronology* 50, 109–125.
- Rabatel, A., Letréguilly, A., Dedieu, J.-P., Eckert, N., 2013: Changes in glacier equilibrium-
- 737 line altitude in the western Alps from 1984 to 2010: evaluation by remote sensing and modeling
- of the morpho-topographic and climate controls. *The Cryosphere* 7, 1455–1471.
- Rainsley, E., Menviel, L., Fogwill, C.J., Turney, C.S.M., Hughes, A.L.C., Rood, D.H., 2018:
- 740 Greenland ice mass loss during the Younger Dryas driven by Atlantic Meridional Overturning
- 741 Circulation feedbacks. Scientific Reports 8, 11307.
- 742 Rasmussen, S.O., Andersen, K.K., Svensson, A.M., Steffensen, J.P., Vinther, B.M., Clausen,
- 743 H.B., Siggaard-Andersen, M.L., Johnsen, S.J., Larsen, L.B., Dahl-Jensen, D., Bigler, M.,
- Rothlisberger, R., Fischer, H., Goto-Azuma, K., Hansson, M.E., Ruth, U., 2006: A new
- 745 Greenland ice core chronology for the last glacial termination. Journal of Geophysical Research
- 746 Atmospheres 111, D06102.
- 747 Rasmussen, S.O., Seierstad, I.K., Andersen, K.K., Bigler, M., Dahl-Jensen, D., Johnsen, S.J.,
- 748 2008: Synchronization of the NGRIP, GRIP, and GISP2 ice cores across MIS 2 and
- 749 palaeoclimatic implications. *Quaternary Science Reviews* 27, 18–28.
- 750 Reitner, J.M., Ivy Ochs, S., Dreschner-Schneider, R., Hajdas, I., Linner, M., 2016:

- 751 Reconsidering the current stratigraphy of the Alpine Lateglacial: Implications of the
- 752 sedimentary and morphological record of the Lienz area (Tyrol/Austria). E&G Quaternary
- 753 Science Journal 65, 113-144.
- Renssen, H., Isarin, R.F.B., 2001: The two major warming phases of the last deglaciation at
- 755 ~14.7 and ~11.5 ka cal BP in Europe: climate reconstructions and AGCM experiments. *Global*
- 756 and Planetary Change 30, 117–153.
- 757 Renssen, H., Mairesse, A., Goosse, H., Mathiot, P., Heiri, O., Roche, D.M., Nisancioglu, K.H.,
- 758 Valdes, P.J., 2015: Multiple causes of the Younger Dryas cold period. Nature Geoscience 8,
- 759 946–949.
- Roe, G.H., Baker, M.B., Herla, F., 2017: Centennial glacier retreat as categorical evidence of
- 761 regional climate change. *Nature Geoscience* 10, 95–99.
- 762 Schenk, F., Väliranta, M., Muschitiello, F., Tarasov, L., Heikkilä, M., Björck, S., Brandefelt,
- 763 J., Johansson, A.V., Näslund, J.-O., Wohlfarth, B., 2018: Warm summers during the Younger
- 764 Dryas cold reversal. *Nature Communications* 9, 1634.
- 765 Schimmelpfennig, I., Le Rroy, M., Deline, P., Schoeneich, P., Carcaillet, J., Bodin, X., Team,
- 766 A., 2019: Holocene dynamics of Arsine glacier (Ecrins massif, French Alps) inferred from <sup>10</sup>Be
- 767 dating. INQUA, Dublin. <u>DOI: 10.13140/RG.2.2.10849.86884</u>
- 768 Schimmelpfennig, I., Schaefer, J.M., Akçar, N., Koffman, T., Ivy-Ochs, S., Schwartz, R.,
- 769 Finkel, R.C., Zimmerman, S., Schlüchter, C., 2014: A chronology of Holocene and Little Ice
- 770 Age glacier culminations of the Steingletscher, Central Alps, Switzerland, based on high-
- 771 sensitivity beryllium-10 moraine dating. Earth and Planetary Science Letters 393, 220–230.
- 772 Schimmelpfennig, I., Schaefer, J.M., Goehring, B.M., Lifton, N., Putnam, A.E., Barrell, D.J.A.,
- 773 2012: Calibration of the in situ cosmogenic 14C production rate in New Zealand's Southern
- 774 Alps. Journal of Quaternary Science 27, 671–674.
- 775 Schindelwig, I., Akçar, N., Kubik, P.W., Schlüchter, C., 2012: Lateglacial and early Holocene

Mis en forme : Français (France)

- 776 dynamics of adjacent valley glaciers in the Western Swiss Alps. Journal of Quaternary Science
- 777 27, 114–124.
- 778 Schwander, J., Eicher, U., Ammann, B., 2000: Oxygen isotopes of lake marl at Gerzensee and
- 779 Leysin (Switzerland), covering the Younger Dryas and two minor oscillations, and their
- 780 correlation to the GRIP ice core. Palaeogeography, Palaeoclimatology, Palaeoecology 159,
- 781 203-214.
- 782 Shakun, J.D., Clark, P.U., He, F., Lifton, N.A., Liu, Z., Otto-Bliesner, B.L., 2015: Regional and
- 783 global forcing of glacier retreat during the last deglaciation. *Nature Communucations* 6, 8059.
- 784 Smiraglia, C., Azzoni, R.S., D'Agata, C., Maragno, D., Fugazza, D., Diolaiuti, G.A., 2015: The
- 785 evolution of the Italian glaciers from the previous data base to the New Italian Inventory.
- Preliminary considerations and results. *Geografia Fisica e Dinamica Quaternaria* 38, 79–87.
- 787 Solomina, O.N., Bradley, R.S., Hodgson, D.A., Ivy-Ochs, S., Jomelli, V., Mackintosh, A.N.,
- 788 Nesje, A., Owen, L.A., Wanner, H., Wiles, G.C., Young, N.E., 2015: Holocene glacier
- 789 fluctuations. Quaternary Science Reviews 111, 9–34.
- 790 Vincent, C., Fischer, A., Mayer, C., Bauder, A., Galos, S.P., Funk, M., Thibert, E., Six, D.,
- 791 Braun, L., Huss, M., 2017: Common climatic signal from glaciers in the European Alps over
- the last 50 years. Geophysical Research Letters 44, 1376-1383.
- 793 Vinther, B.M., Clausen, H.B., Johnsen, S.J., Rasmussen, S.O., Andersen, K.K., Buchardt, S.L.,
- 794 Dahl-Jensen, D., Seierstad, I.K., Siggaard-Andersen, M.-L., Steffensen, J.P., Svensson, A.,
- 795 Olsen, J., Heinemeier, J., 2006: A synchronized dating of three Greenland ice cores throughout
- 796 the Holocene. Journal of Geophysical Research Atmospheres 111, D13102.
- 797 Ward, G.K., Wilson, S.R., 1978: Procedures for comparing and combining radiocarbon age
- 798 determinations: a critique. Archaeometry 20, 19–31.
- 799 Wittmeier, H.E., Schaefer, J.M., Bakke, J., Rupper, S., Paasche, Ø., Schwartz, R., Finkel, R.C.,
- 800 2020: Late Glacial mountain glacier culmination in Arctic Norway prior to the Younger Dryas.

- 802 Wurth, G., Niggemann, S., Richter, D.K., Mangini, A., 2004: The Younger Dryas and Holocene 803 climate record of a stalagmite from Hölloch Cave(Bavarian Alps, Germany. Journal of 804 Quaternary Science 19, 291–298. 805 Young, N.E., Briner, J.P., Miller, G.H., Lesnek, A.J., Crump, S.E., Thomas, E.K., Pendleton, 806 S.L., Cuzzone, J., Lamp, J., Zimmerman, S., Caffee, M., Schaefer, J.M., 2020: Deglaciation of 807 the Greenland and Laurentide ice sheets interrupted by glacier advance during abrupt coolings. 808 Quaternary Science Reviews 229, 106091. 809 Young, N.E., Briner, J.P., Schaefer, J., Zimmerman, S., Finkel, R.C., 2019: Early Younger 810 Dryas glacier culmination in southern Alaska: Implications for North Atlantic climate change
- during the last deglaciation. *Geology* 47, 550–554.
  Young, N.E., Schaefer, J.M., Briner, J.P., Goehring, B.M., 2013. A 10Be production-rate
- calibration for the Arctic. *Journal of Quaternary Science* 28, 515–526.

Quaternary Science Reviews 245, 106461.

## 815 Figures

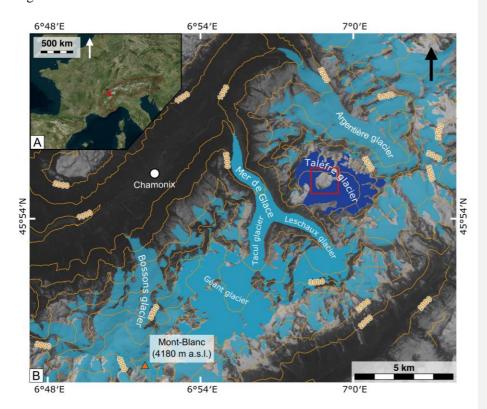


Fig. 1: Location of Talèfre glacier and study area: the "Jardin de Talèfre". (A) Location of the Mont Blanc massif (red dot) in the Alps (red dotted line). (B) The Mont Blanc massif and present-day glacier extents on a Landsat 8 image (April 2015); French glaciers: <u>Gardent et al.</u> (2014); Swiss glaciers: <u>Fischer et al.</u> (2014); Italian glaciers: <u>Smiraglia et al.</u> (2015). Talèfre glacier is highlighted in dark blue, the "Jardin de Talèfre" is located in the red square.




Fig. 2: (A) Photography of the « Jardin de Talèfre » in 1890 C.E. (source: "Les Amis du Vieux Chamonix"); (B) oblique aerial photography imagery of the "Jardin de Talèfre" in September 2016; Talèfre glacier is highlighted in light blue, sampled moraines T1 and T2 (dark blue) and Holocene moraines, including T4 (purple); bedrock sample locations are shown as red dots and some of the sampled boulders as green dots (photography by J.F. Buoncristiani); (C) example of sampled bedrock surface; (D) example of sampled boulder on T2 moraine.

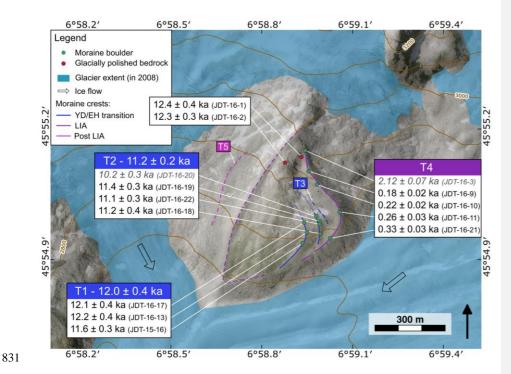


Fig. 3: Moraines and sample locations in the "Jardin de Talèfre", mapped on the 5 m IGN DEM RGE ALTI and aerial images. Present-day glacier extent (in blue) is from <u>Gardent et al. (2014)</u>. Dashed lines represent undated moraines, the age of which is assumed according to their relative position and <u>morphologyappearance</u>. Individual surface exposure ages are listed in the white boxes with their analytical uncertainties and mean ages of the landforms in the colored bands (arithmetic means and standard deviations). <u>OutlierOutliers</u> are in italic grey font.

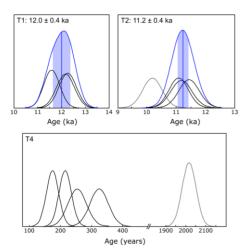


Fig. 4: Probability plots of the individual moraine sample ages (black curves, analytical uncertainty only) from Talèfre glacier. Colored curves, vertical lines and bands represent the summed probability plots, arithmetic means and standard deviations, respectively, corresponding to the age labeled in each box, only calculated for T1 and T2.

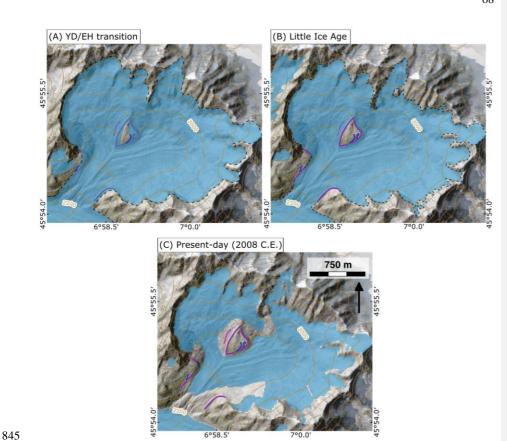


Fig. 5: Estimation Reconstruction of past extents of Talèfre glacier, based on mapping of the preserved moraines and interpretation of <sup>10</sup>Be dating, for the (A) during the Younger Dryas/Early Holocene transition (12 ka, stage T1 moraine), (C) LIA maximum and (C) 2008 C.E. (Gardent et al., 2014). Dashed glacier limits correspond to hypothetic extents.



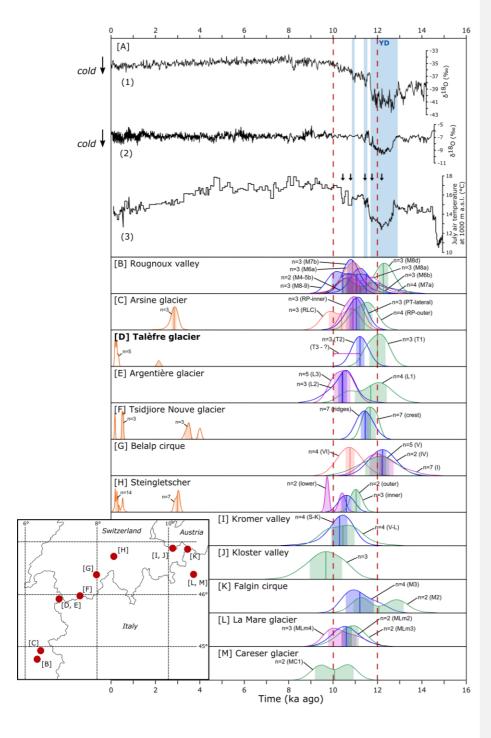


Fig. 6: Chronology of culminations of Talèfre glacier based on the <sup>10</sup>Be mean ages of the glacial landforms in this study [panel D] compared to independent paleoclimate records [panel A] and to other glacier chronology studies in the Alps also using <sup>10</sup>Be moraine dating [panels B to M]. Each moraine is represented by a summed probability curve along with the number of dated boulders (n=x), vertical lines and colored band represent the arithmetic means and standard deviations (1 $\sigma$ ), colors represent the stratigraphic order of the moraines (from outer to inner: green, blue, purple, pink). Panel [A]: (1) Oxygen isotope record in Greenland ice core NGRIP (Rasmussen et al., 2006; Vinther et al., 2006), blue bands represent the Younger Dryas and cold peaks during the Early Holocene as identified in the Greenland ice core record, (2) Oxygen isotope record from speleotem fluid inclusion from Milandre cave, Switzerland (Affolter et al., 2019) (3) Stacked chironomid-inferred July air temperature from the Alps (Heiri et al., 2015), black arrows point to peaks mentioned in the main text. Alpine glacier sites in panels [B], [C] and [E] to [M] are presented from east to west with their locations shown by red dots on the map. [B] Rougnoux valley (Hofmann, 2018), [C] Arsine glacier (Schimmelpfennig et al., 2019; Le Roy et al., in prep), [E] Argentière glacier (Protin et al., 2019), [F] Tsidjiore Nouve glacier (Schimmelpfennig et al., 2012), [G] Belalp cirque (Schindelwig et al., 2012), [H] Steingletscher (Schimmelpfennig et al., 2014), [I] Kromer valley (Kerschner et al., 2006; Moran et al., 2016b), [J] Kloster valley (Moran et al., 2016b), [K] Falgin glacier (Moran et al., 2016a), [L] La Mare glacier (Baroni et al., 2017) and [M] Careser glacier (Baroni et al., 2017). Vertical dashed lines delimit the YD/EH transition period between 12 and 10 ka ago.

872

874

875

852

853

854

855

856

857

858

859

860

861

862

863

864

865

866

867

868

869

870

871

873 Tables

Table 1: Characteristics and <sup>10</sup>Be measurement details of samples [A] and blanks [B] carried out for this study. Outliers are highlighted by (O). Mean landform ages of T1 and T2 are

877 uncertainty) in parentheses.

Commenté [MOU15]: Marie, add the Artic PR ages

Sample name	Latitude (dd)	Longitude (dd)	Altitude (m a.s.l.)	Thickness (mm)	Shielding factor	Quartz weight (g)	Carrier (mg <sup>9</sup> Be)	Associated blank	<sup>10</sup> Be/ <sup>9</sup> Be x10 <sup>-14</sup>	[10Be] (x10 <sup>4</sup> at.g <sup>-1</sup> )	<sup>10</sup> Be age (ka)	1σ analytical uncertaint y (ka)	1σ total uncertainty (ka)
MORAINE SAMPLES  T1 $11.97 \pm 0.36 (0.4)$													
JDT-16-17	45.91642	6.98233	2825	45	0.9063	24.67	0.3053	15Jan18	44.9 ± 1.4	$36.8 \pm 1.2$	12.14	0.37	0.47
JDT-16-13	45.91604	6.98249	2817	27	0.9635	15.35	0.3072	15Jan18	$30.13 \pm 0.93$		12.21	0.36	0.46
JDT-16-16	45.91564	6.98224	2798	22	0.9635	28.65	0.3078	15Jan18	52.3 ± 1.6	$37.3 \pm 1.2$	11.56	0.34	0.42
T2 $11.21 \pm 0.17 (0.2)$										$1 \pm 0.17 (0.28)$			
JDT-16-20 (O)	45.91667	6.98301	2835	42	0.9638	26.58	0.3071	15Jan18	42.7 ± 1.4	$32.7 \pm 1.1$	10.15	0.32	0.4
JDT-16-19	45.91647	6.98318	2827	25	0.9638	21.49	0.3070	15Jan18	$39.5\pm1.3$	$37.4 \pm 1.2$	11.40	0.34	0.43
JDT-16-22	45.91636	6.98320	2824	24	0.9638	32.44	0.3069	15Jan18	$57.6 \pm 1.8$	$36.2\pm1.1$	11.07	0.33	0.41
JDT-16-18	45.91599	6.98324	2805	35	0.9527	20.18	0.3083	15Jan18	$34.9\pm1.2$	$35.3\pm1.2$	11.15	0.35	0.44
T4													
JDT-16-3 (O)	45.91918	6.98241	2951	20	0.9677	37.83	0.3048	08Dec17	$13.43 \pm 0.42$	$7.05 \pm 0.23$	2.12	0.07	0.09
JDT-16-9	45.91840	6.98260	2923	38	0.9625	31.65	0.3033	08Dec17	$1.33 \pm 0.11$	$0.64 \pm 0.08$	0.18	0.02	0.02
JDT-16-10	45.91788	6.98305	2903	28	0.9625	31.26	0.3017	08Dec17	$1.56\pm0.11$	$0.78 \pm 0.08$	0.22	0.02	0.02
JDT-16-11	45.91683	6.98430	2842	26	0.9434	36.61	0.3063	08Dec17	$1.88\pm1.2$	$0.86 \pm 0.07$	0.26	0.03	0.03

JDT-16-21	45.91583	6.98377	2796	22	0.9623	33.60	0.3010	08Dec17	$2.16 \pm 0.12$	$1.09 \pm 0.08$	0.33	0.03	0.03
BEDROCK SA	MPLES												
JDT-16-1	45.91873	6.98128	2950	32	0.9667	20.09	0.3015	08Dec17	$44.2\pm1.4$	$44.0 \pm 1.4$	12.43	0.38	0.48
JDT-16-2	45.91894	6.98219	2943	26	0.9677	17.83	0.3048	08Dec17	$38.6\pm1.1$	$43.7 \pm 1.2$	12.31	0.33	0.44

## Blanks

Blank name	Carrier (mg <sup>9</sup> Be)	<sup>10</sup> Be/ <sup>9</sup> Be x10 <sup>-14</sup>	Number of <sup>10</sup> Be atoms (x10 <sup>4</sup> at)
8Dec17	0.3040	$0.338 \pm 0.049$	$6.9 \pm 1.0$
15Jan18	0.3075	$0.348 \pm 0.050$	$7.2\pm1.0$