

# Sediment textural variability and mud storage on a large accreting sand flat in a macrotidal, storm-wave setting: the North Sea coast of France

Aline Aubry, Sandric Lesourd, Antoine Gardel, P Dubuisson, M Jeanson

#### ▶ To cite this version:

Aline Aubry, Sandric Lesourd, Antoine Gardel, P Dubuisson, M Jeanson. Sediment textural variability and mud storage on a large accreting sand flat in a macrotidal, storm-wave setting: the North Sea coast of France. Journal of Coastal Research, 2009, Proceedings of the 10th International Coastal Symposium ICS 2009, Vol. I, 1 (56), pp.163-167. hal-03156341

HAL Id: hal-03156341

https://hal.science/hal-03156341

Submitted on 9 Dec 2022

**HAL** is a multi-disciplinary open access archive for the deposit and dissemination of scientific research documents, whether they are published or not. The documents may come from teaching and research institutions in France or abroad, or from public or private research centers. L'archive ouverte pluridisciplinaire **HAL**, est destinée au dépôt et à la diffusion de documents scientifiques de niveau recherche, publiés ou non, émanant des établissements d'enseignement et de recherche français ou étrangers, des laboratoires publics ou privés.

- 1 Sediment textural variability and mud storage on a large accreting
- 2 sand flat in a macrotidal, storm-wave setting: the North Sea coast of
- **France.**
- 4 A. Aubry<sup>1</sup>, S. Lesourd<sup>1</sup>, A. Gardel<sup>1</sup>, P. Dubuisson<sup>2</sup>, M. Jeanson<sup>1</sup>
- 5 <sup>1</sup>Laboratoire d'Océanologie et Géosciences
- 6 CNRS, UMR 8187, 32 avenue Foch,
- 7 62930 Wimereux France
- 8 {aubry, lesourd, gardel, jeanson}@univ-littoral

- 10 <sup>2</sup> Laboratoire d'Optique atmosphérique, UMR 8518 LOA
- 11 Université des Sciences et Technologie de Lille 1
- 12 59655 Villeneuve d'Ascq Cedex France
- 13 <u>philippe.dubuisson@loa.univ-lille1.fr</u>

14

15

16

17

18

19

20

21

22

23

24

25

26

27

28

29

30

31

#### **ABSTRACT**

The North Sea coast of France is a macrotidal, storm-wave coast globally characterized by an erosional trend, except for the area of Calais which exhibits a large (approximately 12 km²), actively accreting sand flat formed following the onshore migration, over the twentieth century, of a shoreface sand bank. The sand flat and contiguous beach exhibit large variability in sedimentation, ranging from pure sand to significant fractions of mud, depending on the morphology (multiple intertidal bars and troughs, upper beach platform and foredune). In order to highlight the variability in sedimentation, in situ wave and current measurements, and sedimentary (samples and short cores) and topographic surveys were carried out along a cross-shore profile during three field experiments involving variable wave and tidal conditions and spanning different seasons. The results show an onshore decrease in current speeds and in wave heights compatible with a fining trend, from sand in the lower sand flat, to sand and interbedded mud layers towards the upper flat. Analysis of the sediment textural and spatial patterns over a one-year period show an increase in the mud fraction in the lower sand flat and the onshore migration of these fine sediments onto the upper sand flat, resulting in significant muddy sedimentation in this latter zone. This pattern shows that an accretionary context on sand-rich, storm-wave dominated macrotidal coasts offers conditions for the

significant trapping of mud, with implications for both contemporary management issues and the rock record.

34

35

32

33

**ADITIONAL INDEX WORDS:** beach profile, sand flat, muddy beach, macrotidal

36

37

38

39

40

41

42

43

44

45

46

47

48

49

50

51

52

53

### **INTRODUCTION**

Sandy tidal flats with heterogeneous sediments, an extremely flat morphology, and subject to variably strong tidal flows as the main hydrodynamic forcing agent are poorly documented in the literature on beaches (MALVAREZ et al., 2004). Sand flats are commonly dominated by wave-induced sediment entrainment and combined wave-current interactions that are expressed as spatial distributions of complex sedimentary assemblages. The most studied in the literature are tidal flats displaying sediment heterogeneity (HOLLAND and ELMORE, 2008), such as those of the Wadden Sea (VAN STRAATEN and KUENEN, 1958; REINECK, 1967 and EISMA, 1998), the Yellow Sea coasts of South Korea (Wells et al., 1990; Yang et al., 2005) and the Bay of Fundy (KLEIN and SANDERS, 1964; AMOS, 1987; DASHTGARD et al., 2006). Sometimes associated with such sand flats are beaches with intertidal bar-trough systems, the morphodynamic specificities of which have been highlighted in several recent studies (e.g., LEVOY et al., 1998; MASSELINK and ANTHONY, 2001; KROON and MASSELINK, 2002; ANTHONY et al., 2004, 2005; REICHMÜTH and ANTHONY, 2007, 2008a, 2008b; SEDRATI and ANTHONY, 2007). However, the association between sand flats and such intertidal bar-trough beaches has hardly been considered in the literature, excepting in two studies of the aeolian dynamics of sand flats associated with a large accreting beach in northern France (ANTHONY et al., 2006, 2007).

54

55

56

57

58

59

60

61

62

#### Study area

The study area, a beach east of Calais on the North Sea coast of France (Fig. 1), is exposed to fetch-limited (T=4-6 s), relatively low-energy waves (modal Hs < 0.6 m) punctuated by storm activity (Hs up to 3 m). This environment is affected by semi-diurnal tides with a mean spring tide range of about 6.4 m in Calais, with flooddominated residual flow towards the NE. The combination of storm winds and waves and large tidal ranges also generates strong longshore currents that affect both the shoreface and the beaches of the southern North Sea (ANTHONY and ORFORD, 2002; SEDRATI and ANTHONY, 2007; OBLINGER and ANTHONY, 2008). This site is one

of the rare actively accreting sectors of coast in the southern North Sea, most probably due to sand supply generated by the onshore migration and coastal welding of a nearshore sand bank, in the twentieth century, leading to the accumulation of a shore-attached sand reservoir of 400,000 m³ in nearly 80 years (GARLAN, 1990), and to the formation of the large upper beach sand flat fronting the dunes. The sand flat and contiguous beach exhibit large variability in sediment composition, ranging from pure sand to significant fractions of mud, depending on the morphology, which is a combination of multiple intertidal bars and troughs (IBT), an upper beach platform with lower, middle and upper sand flat segments (respectively LSF, MSF, USF in Figure 1), and a foredune. The IBT and LSF are characterised by unimodal fine to medium sand (mean grain size, Xm=0.19-0.33 mm), the MSF by silt to fine sand (Xm =0.01-0.24 mm) with most of the sediment being bimodal, and the USF by silt and clay (Xm= 0.01 mm).

## **MATERIELS AND METHODS**

A representative 1850 m-long cross-shore transect, covering the full range of surface textures from mud to sand, was set up on the sand flat and three field experiments (in March, September 2007, and in April 2008), involving variable wave and tidal conditions and spanning different seasons, were conducted. The transect was surveyed using a total station with errors within ±3 mm for distance and ±0.0015° for direction. An uncertainty band (5 cm) was determined as a margin of error of measurements of net change in profile morphology. All the surveys were referenced to a benchmark of the French National Geodesic Service (I.G.N. 69). Simultaneously, subsurface sediment samples (2 cm depth) were collected along this central transect from survey points spaced 10- 20 m apart. The grain-size distribution (sand-to-clay fraction) was analysed using a Laser Beckman-Coulter LS 230. Hydrodynamic data were collected during each experiment at three locations (Fig.1) along the transect (on IBT, LSF and USF). Directional wave and current data were obtained using an InterOcean S4 electromagnetic current meter and two ADVs (*Acoustic Doppler Velocimeter*). Hourly wind data (speed and direction) were obtained from Meteo-France meteorological stations located a few kilometres inland of the experimental site.

## **RESULTS**

#### **Energy conditions**

The experiments were conducted over twenty tides covering spring-to-spring cycles. The data presented concern only the first three days of each experiment, as the hydrodynamic conditions were sufficiently energetic as to influence the cross-shore morphology and the sediment distribution. The experiments were realised under similar tidal range conditions (between 6 and 6.37 m). The incident wave heights and the associated weather conditions during the considered periods of each experiment are displayed in Figure 2. The high-energy conditions in March 2007 were characterised by several strong wind events comprising NE to E winds (speeds of up to 13 m.s-1) that then slightly weakened on veering to W, then NW, regaining strength once again with speeds of more than 11 m.s-1. These wind events reinforced the mean current velocities on the sand flat (with peak current speeds exceeding 1.9 m. s-1) and were responsible for waves with significant heights of about 2.58 m (Fig.2). Waves under low-energy conditions rarely exceed 1 m on average, and the mean current velocities never exceed 1 m.s-1. Such conditions are associated with wind speeds that do not exceed 5-6 m.s-1 (Fig. 2).

#### Wave and current attenuation during typical rough weather

Wave height attenuation (see locations of current meters in Figure 1) between the IBT and the LSF is very important (approximately 90 %), and still remains significant at 23 % between LSF and USF (Fig 3b). During the storm event in march 2007 strong winds exceeding 14 m.s-1, were associated with significant wave heights that exceeded 2.5 m on the beach, but that did not exceed 0.5 m at the same time on the LSF or USF (Fig. 3b). Over the bare sandy surface of the sand flat, the incoming waves were reduced in height due to breaking processes and bottom friction over the flat gradient, and the significant wave height over USF remained less than 0.3 m in spite of the storm event. The mean overall current velocities (U, sum of longshore and cross-shore currents) exhibited similar behaviour (Fig 3d). The largest velocities were, as expected, recorded on the beach, with currents becoming particularly strong (0.8–1 m. s-1) when flows were forced during the storm. Velocities decreased slightly towards the LSF (0.42–0.49 m.s-1), except during slack water just before 01:00 (Fig.3d), when the currents were reinforced (0.55 m.s-1) by the wind notably under the very shallow water depths. Currents became very weak on the USF (0.4–0.2 m.s-1). During high tide, longshore-dominant currents did not exceed 0.6 m.s-1 on the IBT, and decreased towards the LSF (0.2 m.s-1) and the USF (0.06 m.s-1). At the same time, cross-shore currents (0.4 m.s-1 on the IBT, 0.3 m.s-1 on the LSF and 0.2 m.s-1 on the USF), were dominantly offshore. This large upper beach platform results

in quasi-complete attenuation of waves and currents even during storm conditions. This dissipation of energy over the intertidal sand flat encourages sediment deposition.

#### **Cross-shore morphological change**

The topographic changes recorded on the central profile aredepicted in Figure 4. Much of the beach profile under mean highwater neaps was affected by significant change (>0.2 m) between two survey profiles, with accretion and an onshore migration of IBT. Alternating zones of erosion and deposition occurred across the seaward slope of the bar, and there is some evidence for a landward movement of these zones, which could be analogous to the onshore migrating bed oscillations described by GREENWOOD et al., (2004). The largest relative variations of topography on the beach were associated with IBT (0.39 to 0.45 m) and highlight a regular onshore supply of sand between the beginning of the survey in March 2007 and the end in April 2008. The net topographic differential over the survey period shows that much of the change is above the 5 cm uncertainty band (Fig. 4). The LSF was relatively stable. The topographic variations of the MSF over these experimental periods are moderate (<0.1 m) and globally correspond to a progressive filling of the depression at the landward end of the MSF. The USF variations are not depicted here, but this zone showed relative morphological stability.

#### Analysis of surface sediment change and temporal variation

Surface sediments along the transect are composed of three grainsize fractions representative of the local sediment stock: fine sand (250–125  $\mu$ m), very fine sand (125–63  $\mu$ m), and silt and clay (Figure 5). Medium and coarse sand fractions are not included in this study because they represented a weak but constant proportion (<10 %) of the total sediment during the three experiments. Mud (grain sizes below 63  $\mu$ m) is further subdivided into silt (63–2  $\mu$ m) and clay (< 2  $\mu$ m). With the exception of the USF (exhibiting 15 to 90 % of silt and clay), the sediments of the beach and sand flat are dominated by fine sand which forms more than 70 % of the stock. Muddy areas are relatively sheltered from wave action and fine material is generally found trapped in a topographic depression (landward end of the MSF). On the USF, in March 2007, the mud content in the superficial sediments increased, attaining up to 50%, at a distance of 1100 m landward of the IBT. This implies that mud is supplied to the sand flat when the small topographic depressions are flooded, because the area is protected from waves by the uppermost intertidal bar, a swash bar. Mud was found in two locations in September 2007 and April 2008. The mud fraction attained up to 90% at the landward limits of the MSF in

autumn, and in the middle of the USF in spring 2008, thus highlighting an onshore migration (450 m) of these fine sediments onto the USF. The other location of mud concentration was the LSF in September 2007 and only below the MSL mark in April 2008. Mud temporarily deposited on the beach (important supply during calm conditions in September 2007) seems to be easily resuspended during winter storms, and migrates onshore onto the USF.

Analysis of the sediment textural and spatial patterns over a oneyear period show an increase in the mud fraction in the LSF, and the onshore migration of these fine sediments onto the USF (crossshore spatial fluctuations in the mud content), resulting in significant muddy sedimentation in this latter zone. The analysis of long-term satellite data (results not presented here) shows that the presence of mud on this uppermost part of the beach is rather unusual. This pattern shows, however, that in an accretionary context of a sand-rich, stormwave dominated macrotidal coast with available mud, the morphodynamic conditions may favour the significant trapping of mud.

# **DISCUSSION AND CONCLUSION**

As is common throughout the English Channel (LARSONNEUR et al., 1982; ANTHONY, 2002; LESOURD et al., 2003a), fine sediments are found in sheltered bays and estuaries where this grain-size fraction can easily be trapped. Two specificities of this study area are that it is one of the rare actively accreting sectors of coast in the southern North Sea, and it exhibits a significant fraction of mud for an open coast. The morphological system is composed of a beach with IBT succeeded by a large upper beach platform that ensures considerable wave and current attenuation (90 % by the IBT and 23 % by the sand flat) during typical rough weather affecting the southern North Sea. Energy attenuation by this system and local sediment availability explain the possibility for muddy sedimentation behind the uppermost swash bar. The system found associated with these flats thus differs from that of other mudrich sandy beaches such as those of South America where active decadal-scale beach rotation is induced by Amazon-derived mud banks migrating alongshore (ANTHONY et al., 2002; ANTHONY and DOLIQUE, 2004). Fine material is generally trapped in the topographic depressions (middle of MSF). The initial topography in March, 2007 influenced the future sediment distribution. During mean high water spring, the sand flat is flooded. At low tide, the very weak slope behind the swash bar and especially the topographic depression prevent water from being drained. As a consequence, fine particles can accumulate. A demarcation zone (fig. 5) highlights the depositional boundary between the outer sand flats and the USF or mixed flats. The progressive filling of this depression (end of MSF) between March, 2007 and April, 2008, recorded in Figure 4, confirms the increase in proportion of settled fine particles depicted in Figure 5. The response of sediments to size-sorting processes has been discussed by several authors (e.g. McLaren and Bowles 1985; Gao and Collins 1992; Le Roux 1994; Anthony and HÉQUETTE, 2007). In many tidal systems, surficial sediment distribution shows distinct sizesorting patterns controlled by local energy gradients. The observed seasonal pattern demonstrates that mud is easily resuspended by currents and wave action in winter (CHANG et al., 2006). As a consequence, the sand fraction becomes predominant on the upper beach and on the sand flat in the course of the winter season. Aeolian transport of sand is also facilitated as sand dries out (ANTHONY et al., 2007). In response to the higher energy input by storm waves, sand is redistributed over the sand flat, resulting in the LSF and MSF, characterised by mixed sediment in September 2007, evolving into mud-depleted sand flats in April 2008, and thereby contributing to the bimodal grain-size distribution of the sediments. Mud deposition is controlled by very high tide levels and by the hydrodynamic regime, two parameters evincing a seasonal pattern. This study shows an increase in the mud fraction on the beach in one year. Several factors can explain this phenomenon: the specific morphology and its effect on wave attenuation, the availability of muddy sediment from the shoreface, a decrease in wave energy during summer, 2007, and notably surface drying with the formation of mud crusts with desiccation cracks that can be dispersed by wind. In this case, the in situ percentage of mud decreases on the surface. Fine sediments, as indicated earlier, had never been noticed (satellite observations) on the beach until September, 2007 demonstrating the recent appearance of the phenomenon. Analyses of short cores with interbedded mud and sand (layer <1 cm) and observation of muddy sedimentation on the USF (up to 5 cm thick) confirm, however, these sedimentological patterns. Facies analyses of short cores show a recurrent process of sedimentation and not an isolated event. The proximity of the port of Calais, the numerous shoreface sand ridges and the mud-rich sediments found in troughs between these ridges, increasing suspended particulate matter concentration in the Channel, or a cyclic modification of local or large-scale sediment transport may explain this input of mud. Mud has been observed on the shoreface and on parts of the intertidal beach in areas near the study site (ANTHONY et al., 2004; OBLINGER and ANTHONY, 2008), as well as off the

189

190

191

192

193

194

195

196

197

198

199

200

201

202

203

204

205

206

207

208

209

210

211

212

213

214

215

216

217

218

219

221 Belgian coast (FETTWEIS and VAN DEN HEYDE, 2003; FETTWEIS et al., 2006). In parallel, after this 222 consequent supply of mud to the lower beach under low-energy conditions (September, 2007), an onshore migration of fine sediments occurred in the central part of the MSF in 6 223 224 months. During winter, characterized by high-energy events, cross-shore processes due to 225 waves have certainly played an important role in spite of the significant contribution of longshore processes. The sediments also undergo progressive size sorting in the course of 226 227 landward transport and onshore migration towards the sand flat. In summary, the results of this study show the possibility of muddy sedimentation on an open macrotidal storm-wave 228 229 setting due to the influence of the beach morphology. Mud deposition is controlled by a 230 seasonal hydrodynamic regime, and begins by an increase in the mud fraction on the beach, 231 followed by onshore transfer and incorporation into the upper beach sand flat.

232

233

#### LITERATURE CITED

- 234 AMOS, C.L., 1987. Fine-grained sediment transport in Chignecto Bay, Bay of Fundy, Canada.
- 235 Continental Shelf Research 7, 1295–1300.
- 236 ANTHONY, E.J., 2002. Long-term marine bedload segregation, and sandy versus gravelly
- Holocene shorelines in the eastern English Channel. Marine Geology 187, 221-234.
- 238 ANTHONY, E.J., DOLIQUE, F., 2004. The influence of Amazonderived mud banks on the
- 239 morphology of sandy, headlandbound beaches in Cayenne, French Guiana: A short- to
- longterm perspective. Marine Geology 208, 249-264.
- ANTHONY, E. J., GARDEL, A., DOLIQUE, F., GUIRAL, D., 2002. Shortterm changes in the plan shape
- of a sandy beach in response to sheltering by a nearshore mud bank, Cayenne, French Guiana.
- 243 Earth Surface Processes and Landforms 27, 857–866.
- 244 ANTHONY, E.J., HÉQUETTE, A., 2007. The grain size characterisation of coastal sand from the
- Somme estuary to BUTLER, K.E., 2006. Sedimentology and stratigraphy of a transgressive,
- 246 muddy gravel beach: Waterside Beach, Bay of Fundy, Canada. Sedimentology 53, 279–296.
- 247 EISMA, D., 1998. Intertidal Deposits: River Mouths, Tidal Flats and Coastal Lagoons. CRC Press,
- 248 Boca Raton, FL.
- 249 FETTWEIS, M., FRANCKEN, F., PISON, V., VAN DEN EYNDE, D., 2006. Suspended particulate matter
- dynamics and aggregate sizes in a high turbidity area. Marine Geology 235, 63-74.
- 251 FETTWEIS, M., VAN DEN EYNDE, D., 2003. The mud deposits and the high turbidity in the Belgian-
- 252 Dutch coastal zone, Southern bight of the North Sea. Continental Shelf Research 23, 669-691.

- GAO, S., COLLINS, M., 1992. Net sediment transport patterns inferred from grain-size trends,
- based upon definition of "transport vectors". Sedimentary Geology 80, 47-60.
- 255 GARLAN, T., 1990. L'apport des levés bathymétriques pour la connaissance de la dynamique
- 256 sédimentaire. L'exemple des « Ridens de la rade » aux abords de calais. Symposium Eurocoast
- 257 « Littoral 90 », Marseille, p. 71-75.
- 258 MALVAREZ, G.C., NAVAS, F., ALCANTARA, J., JACKSON, D.W.T., 2004. Sandy Tidal Flat
- 259 Morphodynamics? Examples from Strangford Lough in Northern Ireland. Journal of Coastal
- 260 Research Special Issue 41, 160-167.
- 261 GREENWOOD, B., AAGAARD, T., AND NIELSEN, J., 2004. Swash bar morphodynamics in the Danish
- 262 Wadden Sea: sand bed oscillations and suspended sediment flux during an accretionary phase
- of the foreshore cycle. Danish Journal of Geography 104, 15–30.
- 264 HOLLAND K.T., ELMORE P.A., 2008. A review of heterogeneous sediments in coastal
- 265 environments. Earth Science Reviews 89, 116-134
- KLEIN, G.D., SANDERS, J., 1964. Comparison of sediments from Bay of Fundy and Dutch Wadden
- Sea tidal flats. Journal of Sedimentary Petrology 34, 18–24.
- KROON, A., MASSELINK, G., 2002. Morphodynamics of intertidal bar morphology on a macrotidal
- beach under low-energy wave conditions, North Lincolnshire, England. Marine Geology 190,
- 270 591-608.
- LARSONNEUR, C., BOUYSSE, P., AUFFRET, J.-P., 1982. The Holocene shorelines in the superficial
- sediments of the English Channel and its Western Approaches. Sedimentology 29, 851–864.
- 273 LE ROUX J.P., 1994. An alternative approach to the identification of net sediment transport
- paths based on grain-size trends. Sedimentary Geology 94, 97-107.
- LESOURD, S., LESUEUR, P., BRUN-COTTAN, J.-C., GARNAUD, S., POUPINET, N., 2003a. Seasonal
- variations in the characteristics of the superficial sediments characteristics in a macrotidal
- estuary (the Seine inlet, France). Estuarine, Coastal and Shelf Science 58, 3–16.
- LEVOY, F., ANTHONY, E., BARUSSEAU, J.P., HOWA, H., TESSIER, B., 1998. Morphodynamics of a
- 279 macrotidal ridge-and-runnel beach. Compte-Rendus de l'Académie des Sciences de la Terre et
- 280 des Planètes 327, 811-818.
- MCLAREN P., BOWLES D., 1985. The effects of sediment transport on grain-size distributions.
- Journal of Sedimentary Petrology 55, 457-470.
- 283 MASSELINK, G., ANTHONY, E.J., 2001. Location and height of intertidal bars on macrotidal ridge
- and runnel beaches. Earth Surface Processes and Landforms 26, 759–774.

- OBLINGER, A., ANTHONY, E.J., 2008. Wave attenuation and intertidal morphology of a macrotidal
- 286 barred (ridge-and-runnel) beach behind a breakwater: Dunkerque, northern France.
- Zeitschrift für Geomorphologie 52, 167-177
- 288 REICHMÜTH, B., ANTHONY, E.J., 2007. Tidal influence on the intertidal bar morphology of two
- contrasting macrotidal beaches. Geomorphology 90, 101-114.
- 290 REICHMÜTH, B., ANTHONY, E.J. 2008a. Seasonal-scale morphological and dynamic characteristics
- of multiple intertidal bars. Zeitschrift für Geomorphologie 52, 79-90.
- 292 REICHMÜTH, B., ANTHONY, E.J., 2008b. Dynamics of intertidal drainage channels on a multi-
- barred macrotidal beach. Earth Surface Processes and Landforms 33, 142-151.
- 294 REINECK, H., 1967, Layered sediments of tidal flats, beaches and shelf bottoms of the North
- Sea. In: Lauff, G. (Ed.), Estuaries. American Association for the Advancement of Science,
- 296 Washington, DC, pp. 191–206.
- 297 SEDRATI, M., ANTHONY, E.J., 2007. Storm-generated morphological change and longshore sand
- transport in the intertidal zone of a multi-barred macrotidal beach. Marine Geology 244, 209-
- 299 229.
- 300 VAN STRAATEN, L., KUENEN, P., 1958. Tidal action as a cause of clay accumulation. Journal of
- 301 Sedimentary Petrology 28, 406–413.
- Wells, J.T., Adams, C.E., Park, Y.A., Frankenberg, E.W., 1990. Morphology, sedimentology and
- tidal channel processes on a high-tide-range mudflat, West-Coast of South- Korea. Marine
- 304 Geology 95, 111–130.
- YANG, B.C., DALRYMPLE, R.W., CHUN, S.S., 2005. Sedimentation on a wave-dominated, open-
- coast tidal flat, south-western Korea: summer tidal flat-winter shoreface. Sedimentology 52,
- 307 235-252.

# 309 **ACKNOWLEDGEMENTS**

- 310 This work benefited from the financial support of the Research Council of the Université du
- Littoral Côte d'Opale and of the French national programme INSU Reliefs de la Terre: PLAMAR.
- 312 Aline AUBRY holds a PhD grant from the French Ministry of Education. The authors would like
- to thank the urban community of Calais for logistic support and technical assistance during
- the field experiments. We wish to thank Vincent Sipka for technical assistance, and Edward
- 315 Anthony for his constructive suggestions.

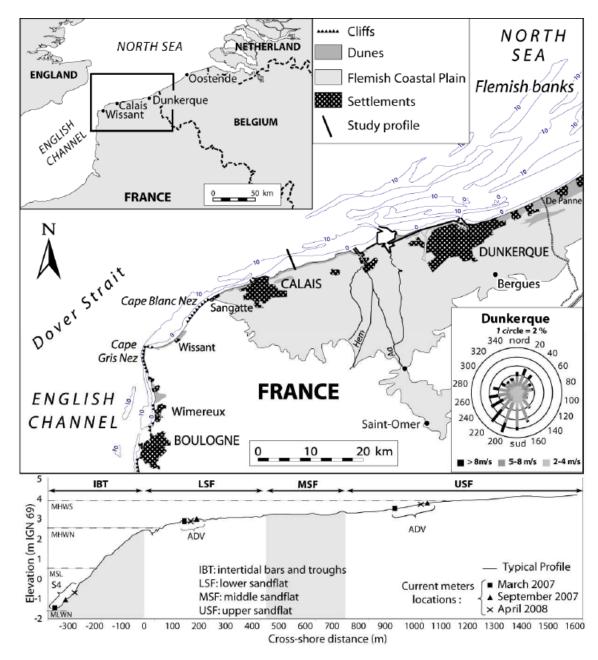


Figure 1: Location map of the study area with representative wind conditions from the nearby weather station of Dunkerque, and typical intertidal profile of Calais east beach with location of current meters. MHWS = mean high water springs; MHWN = mean high water neaps; MSL = mean sea level; MLWN = mean low water neaps.

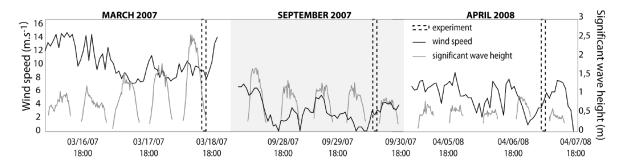


Figure 2: Three-day incident wave height and wind speed records during the March, September 2007 and April 2008 experiments. The broken vertical bands indicate the time interval corresponding to sediment sampling.

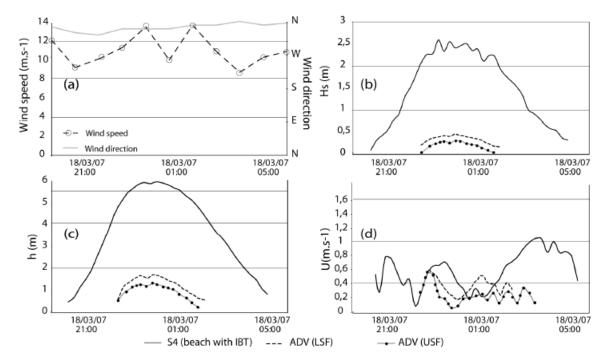


Figure 3: Wind conditions (a) from a nearby station, and significant wave height Hs (b), local water depth h (c), and mean overall current U (d) recorded on the beach, sand flat and upper sand flat (see Fig. 1) during storm conditions in March 2007.

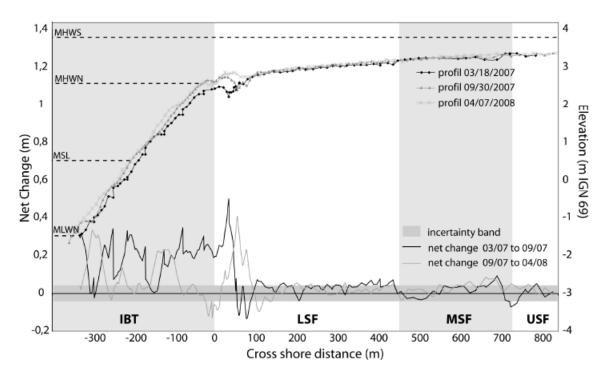


Figure 4: Changes in profile morphology between the 3 experiments. Note that USF is not shown in full.

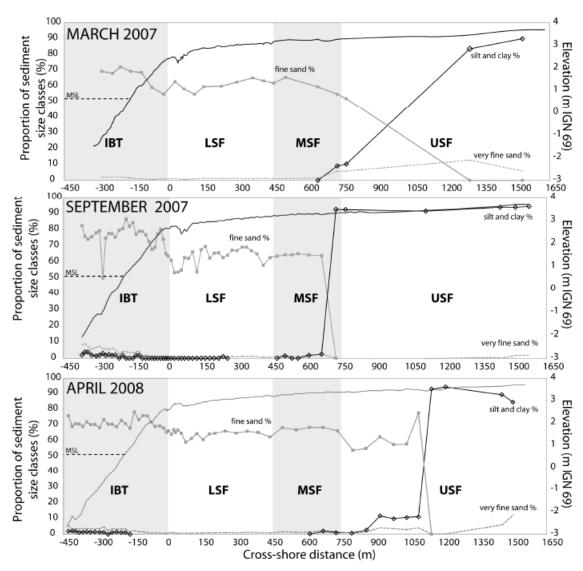


Figure 5: Changes in proportion of sediment size classes and in spatial distribution of sediment on the surveyed beach transect.