

Oligocene-Early Miocene Topographic Relief Generation of Southeastern Tibet Triggered by Thrusting

Cao Kai, Guocan C Wang, Philippe Leloup, Gweltaz Mahéo, Yadong Xu,

Pieter A van Der Beek, Anne Replumaz, Kexin Zhang

▶ To cite this version:

Cao Kai, Guocan C Wang, Philippe Leloup, Gweltaz Mahéo, Yadong Xu, et al.. Oligocene-Early Miocene Topographic Relief Generation of Southeastern Tibet Triggered by Thrusting. Tectonics, 2019, 38 (1), pp.374 - 391. 10.1029/2017tc004832 . hal-03080776

HAL Id: hal-03080776 https://hal.science/hal-03080776

Submitted on 19 Dec 2020

HAL is a multi-disciplinary open access archive for the deposit and dissemination of scientific research documents, whether they are published or not. The documents may come from teaching and research institutions in France or abroad, or from public or private research centers. L'archive ouverte pluridisciplinaire **HAL**, est destinée au dépôt et à la diffusion de documents scientifiques de niveau recherche, publiés ou non, émanant des établissements d'enseignement et de recherche français ou étrangers, des laboratoires publics ou privés.

1	Oligocene-Early Miocene topographic relief generation of
2	southeastern Tibet triggered by thrusting
3	Kai Cao ^{1,2*} , Wang G. C. ^{1,2} , Leloup P.H. ³ , Mahéo G. ³ ,
4	Xu Y. D. ^{4, 5} , van der Beek P.A. ⁶ , Replumaz A. ⁶ , Zhang K. X. ⁴
5	¹ School of Earth Sciences, Center for Global Tectonics, China University of
6	Geosciences, Wuhan 430074, China
7	² State Key Laboratory of Geological Processes and Mineral Resources, China
8	University of Geosciences, Wuhan 430074, China
9	³ Laboratoire de Géologie de Lyon: Terre, Planètes et Environnement, Université
10	Claude Bernard, 2 rue Daphaël Dubois, Villeurbanne 69622, France
11	⁴ School of Earth Sciences, State Key Laboratory of Biogeology and Environmental
12	Geology, China University of Geosciences, Wuhan 430074, China
13	⁵ Key Laboratory of Sedimentary Basin and Oil and Gas Resources, Ministry of
14	Natural Resources, Chengdu 610081, China
15	⁶ Institut des Sciences de la Terre (ISTerre), Université Grenoble Alpes, CNRS, CS
16	40700, Grenoble 38058, France
17	
18	*Corresponding author: Kai Cao (kai.cao@cug.edu.cn)
19	Key Points:
20	• The Jianchuan basin experienced 2.3-3.2 km of exhumation at a rate of 0.57-
21	0.80 km/Myr at ~28-20 Ma.
22	• Exhumation of the Jianchuan basin was accomplished prior to <i>ca</i> . 20 Ma.
23	• Topographic relief in southeastern Tibet is partly produced by thrusting along
24	the Yulong thrust belt during the Oligocene-Early Miocene.
25	

26 Abstract

27 The timing and mechanisms of uplift in southeastern Tibet remain disputed. To address 28 this debate, we conducted structural and morphological analyses of the Yulong thrust-29 belt; we also reconstruct the cooling and exhumation history of the Jianchuan basin in 30 the hanging wall of the thrust system using inverse thermal modeling of apatite fission-31 track and (U-Th)/He thermochronology data. Our results provide evidence for 2.3-3.2 32 km of rapid exhumation in the Jianchuan basin between ~28 and ~20 Ma, followed by 33 limited exhumation of less than 0.2 km since then. The magnitude of basin exhumation 34 is consistent with the present-day topographic step of 1.8-2.4 km across the Yulong and 35 Chenghai thrust belts, as shown by morphometric analysis. We thus infer that the 36 present-day morphology of the southeastern margin of Tibet results partly from 37 thrusting along the Yulong thrust belt during the Late Oligocene-Early Miocene. This 38 structure may be the southwest continuation of the Longmen Shan thrust belt, offset by 39 the Xianshuihe fault in the Late Miocene. On a regional scale, the approximate 40 synchronicity of exhumation in the hanging walls of the Yalong-Yulong and Longmen 41 Shan thrust systems indicates that widespread crustal shortening and thickening took 42 place in southeastern Tibet during the Late Oligocene-Early Miocene.

43 **1 Introduction**

44	Southeastern Tibet is characterized by widespread high-elevation (\geq 4000 m a.s.l.), low-
45	relief surfaces (Clark et al., 2005a; Liu-Zeng et al., 2008) and a transition towards lower
46	elevations in the southeast (Figure.1A). Understanding the origin of this landscape is
47	critical to decipher between two end-member models for the tectonic evolution of this
48	area: block extrusion (e.g., Tapponnier et al., 1982, 2001) and lower crustal flow (e.g.,
49	Royden et al., 1997; Clark and Royden, 2000). The former model predicts large-scale
50	lateral block escape along major strike-slip faults together with crustal shortening on
51	the margins of the plateau, while the latter foresees distributed crustal thickening in the
52	plateau interior followed by propagation of the high altitudes toward the southeast,
53	resulting in a continuous gentle topographic slope. In addition, other models emphasize
54	that a significant part of the topography may be inherited from crustal deformation prior
55	to the India-Asian collision (e.g., Kapp et al., 2007; Rohrmann et al., 2012). The
56	temporal and spatial links between crustal deformation (i.e., shortening) and building
57	of topography are thus key to distinguish between these competing models.

58

The timing of topographic growth of southeastern Tibet remains controversial. Incision of the Jinsha-Yangtze River and its major tributaries, dated at ~13-9 Ma by lowtemperature thermochronology, has been interpreted as a proxy for the onset of uplift driven by lower crustal flow (Clark et al., 2005a; Ouimet et al., 2010). However, much older incision ages of ~22-15 Ma and ~18-9 Ma recorded by low-temperature

64	thermochronology (Tian et al., 2014) and cosmogenic nuclides (Mcphillips et al., 2015)
65	have been proposed for the paleo-Jinsha River, suggesting that the pattern of uplift may
66	be more complex. Moreover, it has recently been proposed that Mid-Miocene river
67	incision in southeastern Tibet may respond to a climatic rather than a tectonic-uplift
68	trigger (Nie et al., 2018). Stable-isotope paleoaltimetry results indicate that western
69	Yunnan probably attained its present-day elevation of \sim 3.3 km in the Late Eocene
70	(Hoke et al., 2014). Paleoaltimetry data from the Shuanghe Formation (Fm.) in the
71	Jianchuan basin were initially interpreted to indicate that the basin had reached an
72	elevation of ~2.6 km in the Early Miocene (Li et al., 2015). However, Gourbet et al.
73	(2017) have subsequently demonstrated that the Shuanghe Fm. is in fact Late Eocene
74	in age, and re-evaluated the same data to indicate a lower elevation of $\sim 1.2 \pm 1.2$ km at
75	that time.

77 Since the Eocene, southeastern Tibet has been affected by the Oligocene-Miocene 78 Ailao Shan-Red River (ASRR) left-lateral shear zone, the kinematics of which is well 79 documented (Leloup et al., 1995, 2001; Replumaz et al., 2001; Figure 1): 700±200 km 80 of initial left-lateral offset were followed by reversal to right lateral strike-slip as the 81 Red River fault system. Although local uplift/exhumation along the ASRR may be 82 linked to these kinematics (Leloup et al., 2001), they do not provide a viable mechanism 83 for regional uplift of southeastern Tibet as the fault strikes perpendicular to the 84 topographic margin. Thus, regional uplift is attributed either to lower-crustal channel

85	flow (Schoenbohm et al., 2006), or to crustal thickening along several thrust systems,
86	such as the Yulong thrust belt (YTB), Muli thrust, Jinghe-Qinhe thrust belt (JQTB) and
87	Chenghai thrust (CHT) (Liu-Zeng et al., 2008; Perrineau, 2010; Figure 1). However,
88	the kinematics of these thrust belts and their relationships with exhumation and relief
89	production are still poorly constrained.
90	
91	In this paper, we reconstruct the cooling and exhumation history of the Jianchuan basin,
92	located in the hanging wall of the YTB, using inverse thermal modeling of apatite
93	fission-track (AFT) and (U-Th)/He (AHe) thermochronology data. These results enable

94 us to link significant relief generation of southeastern Tibet during the Oligocene-Early

95 Miocene to regional thrusting in the context of crustal compression.

96

97 **2** Geological setting

98 Southeastern Tibet is divided into several tectonic blocks (e.g., the Chuandian and 99 Indochina blocks) by large-scale strike-slip faults (Figure 1A). Its high-elevation 100 plateau topography is dissected by a distinctive parallel, southeast-flowing river 101 network. Along the eastern plateau margin, the Longmen Shan represents a steep 102 topographic barrier adjacent to the Sichuan Basin and records two major phases of 103 exhumation, from ~30 to 25 Ma and ~15 to 10 Ma, respectively (E. Wang et al., 2012). 104 The earlier episode of exhumation is interpreted to be related to thrusting along the 105 Longmen Shan thrust belt (E. Wang et al., 2012). In contrast, Miocene exhumation of the Longmen Shan has been linked to similar cooling phases in southeastern Tibet
(Figure 1A) and has been interpreted to be related either to lower-crustal flow (Clark et
al., 2005a; Ouimet et al., 2010) or to continued thrusting.

109

110 To the southwest of the Longmen Shan, across the Xianshuihe left-lateral strike-slip 111 fault, the margin of the plateau corresponds to the Yalong-Yulong thrust belt 112 comprising the Muli, Yulong, Chenghai and Jinhe-Qinghe thrust belts (Figure 1). This 113 fault system coincides with a series of topographic steps along which elevation 114 decreases from ~4.2 km to ~1.8 km over a distance of 200-250-km (Liu-Zeng et al., 115 2008). The Muli thrust and JQTB were interpreted to represent the southward 116 continuation of the Longmen Shan thrust belt (Wang et al., 1998) and thus to have 117 possibly accumulated a few tens of kilometers of shortening during Oligocene-Miocene 118 times (Burchfiel et al., 1995), which may have induced ~ 2 km of surface uplift (Clark 119 et al., 2004). Based on geological cross sections, Perineau (2010) estimated ~12 km of 120 Cenozoic shortening across the JQTB and ~3.5 km of uplift in its hanging wall. For the 121 Muli thrust, Cenozoic shortening is estimated at \geq 22.5 km and the magnitude of uplift 122 at ~3.5 km (Perrineau, 2010). AFT data interpreted to come from the hanging wall of 123 the JQTB revealed an increase of the apparent exhumation rate at 17 ± 2 Ma, which was 124 interpreted to be related to initial thrusting while the fault presumably acted as a 125 transpressive termination of the Xianshuihe fault (S. Wang et al., 2012). Others have 126 proposed that the Xianshuihe fault in this area initiated at ~9 Ma, and displaced former

127	thrusts by ~60 km (Zhang et al., 2017). The N-S-striking Yulong and Chenghai thrusts
128	crosscut Eocene deposits (BGMRY, 1990), and thus postdate the Eocene. About 20 km
129	west of the YTB, the Yulong anticline lies in the hanging wall of the fault, with a fold
130	axis parallel to the fault (Figure 2). A ⁴⁰ Ar/ ³⁹ Ar K-feldspar plateau age from a mica-
131	schist sample suggests that folding took place at \sim 17±3.5 Ma (Lacassin et al., 1996).
132	
133	These folds and thrusts are affected by N-S striking active normal faults that bound
134	Pliocene-Quaternary basins (Figure 2). These faults constitute the Lijiang pull-apart
135	system between the active Zhongdian and Red River faults (Leloup et al., 1995). The
136	YTB and CHT are not found across the Red River fault, which roughly follows the
137	trace of the Oligocene-Miocene ASRR (Figure 1A). The onset timing for sinistral
138	shearing of the ASRR remains debated, ranging from ~34 to 28 Ma (Cao et al., 2011;
139	Leloup et al., 1995, 2001; Palin et al., 2013). Left-lateral shear probably ceased at ~ 17
140	Ma (Leloup et al., 2001). Reactivation of the Red River fault in a dextral sense occurred
141	at ~10-5 Ma and ~25 km offset has accumulated since then (Leloup et al., 1993;
142	Replumaz et al., 2001).
143	

144 The Late Eocene Jianchuan basin is bounded by the Qiaohou thrust belt to the west and 145 the Jianchuan fault to the east (Figures 2 and 3). Thrusting along the Qiaohou thrust 146 belt induced folding of the basin interior in the Late Eocene or later (Gourbet et al., 147 2017). In contrast, the Jianchuan fault, part of the Red River fault system, probably

148	initiated in a normal sense synchronous with dextral strike-slip of the main fault in the
149	Late Miocene (Leloup et al., 1995; Replumaz et al., 2001), which likely controls the
150	Pliocene-Quaternary Dianwei pull-apart basin (Leloup et al., 1995; Wang et al., 1998).
151	The Jianchuan basin contains >5.5 km of Paleogene fluvial-lacustrine and volcanic
152	deposits (Figures 2 and 3) and records intensive magmatism at \sim 35-36 Ma (Gourbet et
153	al., 2017; Lu et al., 2012). Robust zircon U-Pb geochronologic dating on igneous rocks
154	crosscutting the lower part of the Paleogene fluvial-lacustrine sediments (i.e., E1m, E2b,
155	E2jz) and interstratified within the upper part of the Paleogene volcanic sediments (i.e.,
156	E2s, E2jc) indicates that the Cenozoic formations within the basin are mostly Eocene in
157	age, and particularly that Oligocene-Miocene sediments are absent (Gourbet et al.,
158	2017; Figures 2 and 3).

160 **3 Structural and morphometric analysis**

161 3.1 The Yulong thrust belt (YTB)

The YTB consists of several branches and runs for over ~160 km from south of Heqing to the east of the Yulong Xue Shan range (Figure 2A). The fault trend changes from NNE-SSW in the south to N-S in the north (BGMRY, 1990; Figure 2A). The southern portion of the main fault extends along the eastern margin of the Heqing basin and has been locally obscured by later normal faulting. Structural investigation at five sites (JC46, CD101, CD305, CD306 and CD357; Figure 2) allowed us to characterize the kinematics of these brittle faults. At sites CD101, CD305 and CD357, the fault-damage

169	zone is characterized by intense brittle deformation, with unsolidified to semi-solidified
170	fault breccias and cataclasite (Figures 4A and 4B). The thrust faults strike NNE-SSW
171	and dip between 35 and 80° to the west (Figures 2B and 2C). The lense-shaped breccias,
172	fractures and slickensides in the fault zones indicate reverse motion with a minor strike-
173	slip component (Figures 2B, 2C, 4C, 4D and 4E). At a larger scale, the principal fault
174	of the YTB is a thrust that locally places Triassic sediments over Eocene conglomerates
175	equivalent to the basal rocks of the Baoxiangsi Fm. (E2b) in the Jianchuan basin
176	(Figures 4C and 4E). Another possible splay of the YTB brings Permian basalts and
177	Paleozoic metamorphic rocks on top of Triassic sediments between the Heqing and
178	Jianchuan basins (Figures 2A and 2E).

180 In the north, the Yulong anticline is located in the hanging wall of the YTB, ~20 km 181 west of the main thrust. Its fold axis trends N 175° (Lacassin et al., 1996), parallel to 182 the thrust, suggesting that these two structures are genetically related. The timing of 183 folding is estimated to be 17±3.5 Ma (Lacassin et al., 1996). Within the Jianchuan basin, 184 Gourbet et al. (2017) have shown that Late Eocene sediments of the Shuanghe (E₂jc) 185 and Jiuziyan Fms. (E₂jz) are folded with an axis trending N 7°, parallel to the YTB 186 (Figure 2A). To the east of the Pliocene-Quaternary Heqing basin, Eocene 187 conglomerates are crosscut by the NNW-trending thrust faults of the YTB (Figures 3C, 188 3D and 4). Geological mapping shows a Triassic sliver lying on top of the Eocene in 189 that area (BGMRY, 1990; Figure 2). These observations imply that the YTB initiated

190	after the Late Eocene (~35 Ma). The YTB thrusts are cut by steep N-S-striking normal
191	faults bounding the Pliocene-Quaternary Heqing basin to the east (Figures 2A, 2D, 2E
192	and 3). Assuming that these normal faults initiated at \sim 5 Ma, as suggested by the timing
193	of onset of the Dali normal fault located 90 km south of Heqing (Leloup et al., 1993),
194	the YBT could have been active after \sim 35 Ma and prior to \sim 5 Ma ago.
105	

196 3.2 Topography of the southeastern Tibet margin

197 A topographic swath across the Jianchuan basin, the YTB and the CHT shows a marked 198 decrease in elevation from west to east, with two steps broadly coinciding with the 199 Yulong (from \sim 3.5 km to \sim 2.7 km a.s.l.) and Chenghai (from \sim 2.7 km to \sim 1.6 km a.s.l.) 200 thrust belts (Figure 1B). West of the first topographic step, in the hanging wall of the 201 YTB, an area with a mean elevation of ~3.5 km encompasses most of the Jianchuan 202 basin. The present-day landscape is characterized by relict low-relief surfaces as 203 defined by Clark et al. (2006) and Liu-Zeng et al. (2018), but is locally controlled by a 204 set of normal faults bounding the Pliocene-Quaternary Dianwei and Heqing basins 205 (Figures 2, 3, 4G, 4H and 4I). Between the YTB and the CHT-JQTB, the mean 206 elevation is ~2.7 km and the landscape is shaped by incision of the Jinsha River and 207 normal faults bounding the Chenghai Lake. The mean elevation increases gradually to 208 the east close to the CHT-JQTB, which defines a prominent topographic step from ~ 2.7 209 km to ~1.6 km, suggesting significant control of thrusting on relief production. In the 210 footwall of the CHT-JQTB, the topography decreases gradually to ~ 1.6 km (Figure 1B).

212 4 Methodology and sampling

213 Apatite fission track (AFT) and apatite (U-Th)/He (AHe) are the two main low-214 temperature thermochronometres that allow placing constraints on thermal histories of 215 upper crustal rocks related to faulting and/or erosion (Ehlers, 2005; Reiners and 216 Brandon, 2006). They are sensitive to cooling at crustal levels of between 1 to 5 km 217 depth, corresponding to their closure temperatures ranging from 40 to ~120 °C, 218 depending on holding time and composition (Reiners and Brandon, 2006). To constrain 219 the timing and rate of Jianchuan basin exhumation, we collected thirteen samples from 220 Late Eocene syenitic plutons, two from Proterozoic gneiss and one from Eocene 221 sandstone along two elevation transects (i.e., Laonjun Shan and Shamao Shan; Figures 222 2 and 5; Table 1) for AFT analysis. AHe dating for the Laojun Shan has been reported 223 by Shen et al. (2016); we included these data in our inverse modeling. Two samples 224 from the Shamao Shan were analyzed for AHe (Table 1). Apatite crystals were 225 concentrated using standard mineral separation procedures, including crushing, sieving, 226 magnetic and heavy-liquid separation.

227

228 4.1 AFT

AFT analyses were accomplished at Apatite to Zircon, Inc., Viola, Idaho, USA. All samples were analyzed using the LA-ICP-MS approach to determine U-content. The procedures and methods for sample preparation are outlined in Donelick et al. (2005). Apatite aliquots were mounted in epoxy and polished, and then etched in a 5.5 M HNO_3 solution at 21 °C for 20 s. U contents were acquired using a New Wave Neodymium-YAG 213 nm laser ablation system coupled to a Finigan Element II Magnetic Sector ICP-MS at a 12 µm spot and a 5 Hz repetition rate with the laser set in constant energy mode. Analyses were corrected by ⁴³Ca as an internal standard for variations in ablation volume.

238

239 4.2 AHe

240 AHe analyses were performed at the University of Arizona, USA. Typically, 3-5 clear, 241 intact and euhedral apatite crystals were selected. The dimension of each grain was 242 measured and photographed. Only grains larger than 60 µm in both length and width 243 were accepted for (U-Th)/He analysis. The apatite grains were wrapped into Nb foil 244 tubes and degassed by laser heating, and then analyzed for He using ³He isotope 245 dilution, cryogenic purification and quadrupole mass spectrometry. The U, Th and Sm 246 concentrations of each dissolved aliquot were subsequently measured on a sector 247 inductively coupled plasma-mass spectrometer. (U-Th)/He ages were corrected for α -248 ejection using the equations from Farley (2002). Standard Fish Canyon Tuff zircon and 249 Durango apatite fragments were analyzed together with unknowns to validate age 250 determinations, age reproducibility and measurement accuracy.

251

252 4.3 Thermal modeling

253	The thermal histories of the Laojun Shan and Shamao Shan samples were modeled
254	using the QTQt inverse modeling code (Gallagher, 2012), which allows inferring
255	thermal histories from multiple samples including different thermochronologic systems
256	collected along age-elevation profiles. We built two sets of models for comparison
257	between different input data sets. The first set only includes AFT ages, track length
258	distributions and kinetic parameters. The second set considers not only the AFT data
259	but also acceptable single-grain AHe ages, apatite crystal dimensions and U, Th and
260	Sm concentrations (Table 3). Fission-track annealing and He diffusion algorithms used
261	for the inverse modeling are from Ketcham et al. (2007) and Gautheron et al. (2009),
262	respectively.

264 For the first set of models, we imposed two time-temperature constraints. An initial 265 constraint at a temperature of 750±50 °C was set up at 35±2 Ma, based on the emplacement ages of the plutons ranging from 33 to 37 Ma (Gourbet et al., 2017; Lu et 266 267 al., 2012). A second constraint at a temperature of 90±30 °C was set up at 30±3 Ma 268 based on two considerations: first, the rapid thermal equilibration of igneous rocks 269 emplaced at shallow crustal level (<200 °C) (Annen, 2011); second, the existence of an 270 AFT PAZ as inferred from the age-elevation relationship in the Laojun Shan profile 271 (see below). For the second set of models, we also fixed two time-temperature 272 constraints. The first constraint is similar to that of the first set of models, while the 273 second constraint was extended to 30±5 Ma and 90±50 °C in order to cover the closure

temperatures of both the AFT (120-60°C) and AHe (80-40°C) systems, resulting in a
wider range of possible cooling histories.

276

277 **5. Results and interpretation**

278 5.1 AFT

All samples yielded grains that could be satisfactorily analyzed (Table 2). AFT ages range from 18 ± 5 to 37 ± 4 Ma in the Laojun Shan, and from 21 ± 3 to 35 ± 5 Ma in the Shamao Shan. All ages pass the \times^2 test with very low dispersion values, suggesting

single age populations (Galbraith and Green, 1990). Mean track lengths range from

283 -13.8 to $15.1~\mu m,$ and show little variation (Figures 5A and 5B; Table 2).

284

285 The Laojun Shan transect includes two groups of samples (Figure 3). One group (JC22 286 to JC29) was collected along a ~10-km-distance elevation profile downward the Laojun 287 Shan. The other group (JC30 to JC33) was collected near the village of Shuhe, ~15 km 288 to the north. The sampled intrusive rocks have a similar age and facies (Lu et al., 2012), 289 suggesting a similar origin and emplacement depth. The plutons intrude 290 unmetamorphosed sediments and show a narrow zone with hypovolcanic textures at 291 their margin, indicative of shallow emplacement. There is little evidence for faulting 292 between the Laojun Shan and the Shuhe area (Figures 2b and 3). Eocene sediments of 293 the Jianchuan basin are folded at the contact with magma intrusions and are affected by 294 N-S folds (Gourbet et al., 2017). However, the Late Eocene Jianchuan Fm. (E2jc),

295	which comprises the youngest strata in the basin and was deposited synchronous to the
296	emplacement of the plutonic rocks, dips monotonically by 15 to 20° to the east (Gourbet
297	et al., 2017). This implies that there was negligible N-S tilting after \sim 35 Ma between
298	the Laojun Shan and Shuhe transects. This is corroborated by samples JC31 (Shuhe)
299	and JC29 (Laojun Shan), which are located at similar elevations but \sim 20 km apart, and
300	have similar AFT cooling ages (Figures 3 and 5A). This similarity suggests little
301	variation in exhumation depth and geothermal gradient between the two locations. We
302	therefore integrated the two groups of samples in a single age-elevation transect (Figure
303	5A).

305 This integrated transect has ten samples spanning ~1800 m of elevation (Figures 3 and 306 5A). The four highest samples (JC22, JC23, JC24 and JC26, between 3500 and 4100 m 307 elevation) yield pooled AFT ages between 37.4±4.1 Ma and 31.4±3.1 Ma, overlapping 308 within error the magma intrusive ages of 35.4 ± 0.2 Ma and 35.3 ± 0.4 Ma, as dated by 309 zircon U-Pb geochronology (Gourbet et al., 2017; Lu et al., 2012; Figure 2). These are 310 interpreted to record rapid cooling following pluton emplacement at shallow depth. At 311 elevations between 3500 and 2850 m, AFT ages between 33.1±3.4 and 20.3±2.4 Ma 312 show a positive correlation between age and elevation with a slope of $\sim 0.05\pm0.02$ 313 km/Myr (Figure 5A; Tables 1 and 2). Mean track lengths (13.8-14.6 µm) are relatively 314 long, with standard deviations of 1.1-1.3 µm (Figure 5A; Table 2)., A distinct break in 315 the slope of the age-elevation relationship, anchored by sample JC29, occurs at an

316	elevation of 2850 m. Below that elevation, AFT ages of 21.3 \pm 4.4 to 18.0 \pm 5.3 Ma define
317	a steep age-elevation trend, but fail to yield a well-constrained apparent exhumation
318	rate due to large errors (Figure 5A; Table 2). These samples should be fully reset based
319	on their long AFT track lengths, and narrow, unimodal distribution pattern, which are
320	consistent with rapid cooling rates (Fitzgerald et al., 1995; Gleadow et al., 1983). The
321	prominent break in age-elevation slope at $\sim 20\pm 5$ Ma in the Laojun Shan AFT data thus
322	suggests the onset of exhumation of a fossil AFT PAZ at that age.
323	
324	The Shamao Shan transect has six samples (CD114 to CD118 & CD193) spanning a
325	limited elevation range between 2276 and 2610 m (Figures 2, 3 and 5B; Table 2).
326	Crystallization of the Shamao Shan pluton is dated between 35.0±0.1 Ma (Schärer et
327	al., 1994) and 35.6±0.3 Ma (Lu et al., 2012). Initial cooling was probably rapid, as a
328	nearby dyke yields an ${}^{40}\text{Ar}/{}^{39}\text{Ar}$ phlogopite age of 35.5±1 Ma, corresponding to a
329	closure temperature of ~450±50°C (Gourbet et al., 2017). Similar to the Laojun Shan
330	pluton, the Shamao Shan pluton was emplaced at shallow depth, but these two plutons
331	are separated by a series of normal faults (Figures 2 and 3; Gourbet et al., 2017).

Sample CD115, from an elevation of 2460 m, has an AFT age of 34.9 ± 4.6 Ma. This age overlaps the pluton emplacement age and probably records rapid cooling following emplacement at shallow depth. The other AFT ages range between 32.5 and 21.0 Ma, and exhibit a gentle age-elevation trend with a slope of $\sim0.03\pm0.02$ km/Myr (Figure

337	5B; Table 2). These samples have similar track-length distributions to those in the upper
338	part of the Laojun Shan transect, and thus are interpreted identically. The lowest sample
339	(CD118, 2276 m) has an age of 21.0±3.2 Ma, close to that of the Laojun Shan profile
340	at a comparable height (sample JC30). The lack of samples below 2276 m does not
341	allow detecting if a break in slope exists in the Shamao Shan transect, but a comparison
342	of the elevation of the interpreted PAZ between the two transects suggests $\geq 600 \text{ m of}$
343	differential uplift between them after ~20 Ma. This could be caused by a component of
344	down-to-the-east movement along normal faults that are parallel to the Jianchuan fault
345	in between these two profiles (Figures 2 and 3).

347 5.2 AHe

348 Single-grain AHe ages were obtained from samples CD114 and CD116 in the Shamao 349 Shan profile (Table 3). Sample CD114 yielded three discordant single-grain ages 350 between 34.0±0.4 Ma and 43.4±0.6 Ma. These ages were rejected because they are 351 much older than the corresponding AFT age of 28.8±4.6 Ma, and two of them are older 352 than the intrusive age of the Laojun Shan pluton (35.6±0.3 Ma; Lu et al., 2012). The 353 lower-elevation sample CD116 yielded three single-grain ages between 26.2±0.3 Ma 354 and 33.5±0.4 Ma (Figure 5B) as well as an outlier at 91.0±0.9 Ma. The 33.5±0.4 Ma 355 age overlaps the crystallization age of the Shamao Shan pluton and may represent rapid 356 cooling during shallow emplacement of the pluton. The other ages overlap nearby AFT 357 ages of samples CD114 and CD117, and record post-intrusion exhumation of the pluton.

359 5.3 Thermal modeling

360 Based on (U-Th)/He data sampled along the same elevation transect from the Laojun 361 Shan (Figure 2), Shen et al. (2016) inferred an exhumation episode between 30 and 20 362 Ma with rates of $\sim 0.10-0.18$ km/Myr. However, most of these data yield scattered ages, 363 with several grain ages older than the timing of magma intrusion (Figure 5A). 364 Excluding these ages >35 Ma, the other single-grain ages of Shen et al. (2016) are 365 somewhat younger than our AFT ages at a comparable elevation for high-elevation 366 samples (>3500 m) and overlap with them at lower elevations (Figure 5A). This 367 relationship suggests rapid cooling around 20-30 Ma (e.g., Murray et al., 2016), while 368 the scatter in single-grain AHe ages could be due to variable eU content and/or zoning 369 of the grains (Shen et al., 2016).

370

371 Modeling results using QTQt (Gallagher, 2012) are presented in Figure 6A-E for AFT 372 data only, and Figure 6E-H for combined AFT and AHe data, allowing assessment of 373 the impact of including the AHe data in the thermal history models. The first set of 374 models, which do not take the AHe data into account, predict best-fit cooling curves for 375 the Laojun Shan profile that show a four-stage cooling history (Figure 6A-B). Initial 376 rapid cooling between 35-30 Ma (~100 °C/Myr) reflects thermal equilibration for a 377 pluton emplaced at shallow crustal levels (<200 °C). Simple conductive cooling 378 calculations suggest that a pluton emplaced at depths between 5 and 10 km should

379	thermally equilibrate within <1 to ~4 Myr (Braun et al., 2006). This is supported by the
380	fact that AFT ages of high-elevation samples overlap with pluton-emplacement ages of
381	~35 Ma (Figure 5A). Subsequently, the rocks stayed at temperatures ~100 °C for ~5
382	Myr. We interpret the following rapid cooling between \sim 24 and \sim 20 Ma at a rate of \sim 20
383	°C/Myr to record rapid exhumation of the rocks, followed by a protracted period of
384	extremely slow cooling at a rate of <1 °C/Myr (Figure 6A). The predicted AFT ages
385	and mean track lengths (MTL) fit the observed data (Figure 6B). The predicted ages
386	show a positive correlation with elevation, but do not clearly show the break-in-slope
387	inferred from the AFT data (Figure 6B).

389 In contrast, modeling results for the Shamao Shan present a three-stage cooling history 390 (Figure 6C). A first stage of cooling between 35 and 28 Ma is interpreted to result from 391 thermal equilibration after pluton emplacement, as for the Laojun Shan. The rocks 392 subsequently experienced cooling between ~28 and ~24 Ma at a rate of ~20 °C/Myr. 393 The last episode shows extremely slow cooling at a rate of <1 °C/Myr since \sim 25 Ma, 394 similar to the Laojun Shan results. The predicted ages and MTL calculated for these 395 cooling histories reproduce the AFT data reasonably well, even though the predicted 396 age-elevation gradient is steeper than the observed one (Figure 6D).

398 The models taking into account selected AHe data predict best-fit cooling paths for the399 Laojun Shan that suggest a three-phase thermal history (Figure 6E). A first stage of

400	cooling between 35-27 Ma (~90 °C/Myr) reflects the same process of thermal
401	equilibration of the Laojun Shan pluton as in the first set of models (Figure 6A). The
402	second cooling stage, during ~27-22 Ma at a rate of ~24 °C/Myr, is interpreted to result
403	from rapid exhumation of the rocks, which were brought to near-surface temperatures
404	at ~22 Ma. At that time, the cooling rate decreased dramatically to <0.5 °C/Myr.
405	Modeling results for the Shamao Shan pluton (Figure 6G) present similar cooling
406	histories to the first set of models, but rapid cooling related to rock exhumation is
407	restricted to a very short time span from ~29 to ~26 Ma, at a rate of ~20 °C/Myr. The
408	best-fit models including AHe data reproduce the AFT data equally well as those
409	without, and predict single-grain AHe that lie within the wide range of observed ages
410	(Figures 6F and 6H).

412 In summary, both sets of inverse models show a first-stage of very rapid cooling (>90 413 °C/Myr) during 35-30 Ma and 35-28 Ma, which we interpret as recording thermal 414 equilibration of the Laojun Shan and Shamao Shan plutons, respectively, followed by 415 rapid exhumational cooling between ~28-20 Ma and residence at surface temperatures 416 since then. The main difference between the AFT-only models and the models 417 including AHe data is the timing of the rapid exhumation phase, which takes place 418 somewhat later (~24-20 Ma and ~28-24 Ma in the Laojun Shan and Shamao Shan, 419 respectively) for the AFT-only models than in the models including AHe data (~27-22 420 and ~29-26 Ma in the Laojun Shan and Shamao Shan, respectively). However, all

421	models consistently predict ~4 Myr of rapid Late Oligocene-Early Miocene cooling for
422	both the Laojun Shan and Shamao Shan, at rates of ~20 °C/Myr. Considering
423	reasonable geothermal values (30 \pm 5 °C/km), this corresponds to exhumation rates of
424	\sim 0.57-0.80 km/Myr or \sim 2.3-3.2 km of total exhumation during this time. Both profiles
425	show exhumation rates lower than \sim 0.01 km/Myr since \sim 20 Ma, suggesting less than
426	0.2 km of exhumation of the Jianchuan basin since the Early Miocene. Rapid Late
427	Oligocene-Early Miocene basin exhumation is consistent with the absence of coeval
428	sedimentation within the basin, as recently evidenced by Gourbet et al. (2017).

430 6 Discussion

431 6.1 Mechanisms for rapid exhumation of the Jianchuan basin

432 It has been hypothesized that the remnant landscapes of southeastern Tibet correspond 433 to an erosion surface formed close to sea level that has been passively uplifted by lower-434 crustal flow originating from the over-thickened crust of central Tibet (e.g., Clark et al., 435 2005b; Royden et al., 1997). The timing of uplift is assumed to correspond to a phase 436 of accelerated incision of the main rivers that are entrenched in the plateau. It was 437 inferred that exhumation related to incision started between ~13 and 9 Ma based on 438 low-temperature thermochronology data (Clark et al., 2005a; Ouimet et al., 2010). 439 However, other studies suggest that Miocene exhumation related to river incision 440 started earlier at ~18-9 Ma (McPhillips et al., 2015) or ~22-15 Ma (Tian et al., 2014). 441 In addition, more local Late-Miocene exhumation events are associated with faulting,

as for instance the initiation of the left-lateral transtensive Litang fault system at ~6 Ma
(Zhang et al., 2015), and that of the Xianshuihe fault at ~9 Ma in the Gongga Shan
(Zhang et al., 2017).

445

446 Our thermochronological data and modeling results suggest ~2.3 to 3.2 km of 447 exhumation of the Eocene Jianchuan basin in the Late Oligocene-Early Miocene 448 (between ~ 28 and ~ 20 Ma). A key question is to decipher the mechanism(s) that drove 449 basin exhumation. The Jianchuan basin is bounded to the west by the Oiaohou thrust 450 belt (Figure 2A). These thrusts dip to the west and the Jianchuan basin is located in 451 their footwall; movement along these thrusts would thus have induced subsidence and 452 burial of the basin rather than exhumation. Bounding the basin to the east, the Jianchuan 453 fault shows normal motion with a possible left-lateral component, that could have 454 induced exhumation of the basin. However, this normal fault is linked to the Lijiang 455 pull-apart zone that initiated probably at \sim 5 Ma (Leloup et al., 1993), and in any case 456 after the end of left-lateral shear along the ASRR at ~ 17 Ma (Leloup et al., 2001), 457 incompatible with the \sim 28-20 Ma cooling/exhumation episode. Within the basin, 458 several faults trends parallel to the Jianchuan fault (Figure 3) and show both strike-slip 459 and normal sense of shear (Figure 4G). Mapping of the faults shows that most of them 460 dip steeply to the ESE and cause downward motion of the eastern compartments 461 (Figures 2D, 2E, 3 and 4G; Gourbet et al., 2017). Taking the limestone of the Jiuziyan 462 Fm. (E_{2}) as a reference bed, we estimated the amount of vertical throw at 400 to 840

463	m (3120/2680 m-2280 m). These values are broadly consistent with the \geq 600 m
464	vertical throw estimated from the offset of the fossil PAZ between the Laojun Shan and
465	Shamao Shan. We interpret this as an evidence for a normal component of motion along
466	NNE-SSW-striking and east-dipping faults in the eastern Jianchuan basin after 20 Ma,
467	in good accordance with the hypothesis that the Jianchuan fault could be younger than
468	17 Ma and likely \sim 5 Ma. The offset of the Jianchuan bounding fault is not known, but
469	appears too small (≤ 3 km) to have brought to the surface in its footwall the post-20
470	Ma AFT PAZ. The Qiaohou and Jianchuan faults now bounding the basin thus do not
471	appear responsible for Late Oligocene-Early Miocene exhumation of the Jianchuan
472	basin.

474 Alternatively, Shen et al. (2016) proposed that Late Oligocene-Early Miocene basin 475 exhumation, at a relatively slow rate of ~0.10-0.18 km/Myr as inferred from their AHe 476 data, was linked to river incision related either to early lower-crustal flow or to 477 transpressional deformation in southeastern Tibet. However, these authors did not 478 elucidate how the river incision was genetically linked with evolution of local rivers 479 (e.g., Jinsha River) and which transpressional structure(s) could account for the 480 exhumation. Whether the ancient Jinsha River flowed through the Jianchuan basin is 481 largely disputed (e.g., Clark et al., 2004; Wei et al., 2016; Wissink et al., 2016). Eocene 482 fluvial sediments of the Baoxiangsi Fm. (E2b; Figure 2) indicate that a large braided 483 river flowed through the Jianchuan basin before ~36 Ma (Gourbet et al., 2017) but this

484	predates basin exhumation by more than 10 Ma. Recent cosmogenic nuclide studies on
485	cave sediments near the first bend of the modern Jinsha River (Figure 2) suggest ~ 1 km
486	river incision during 18-9 Ma (McPhillips et al., 2015), thus postdating Jianchuan basin
487	exhumation. Our new data show that major exhumation of the Jianchuan basin took
488	place during the Late Oligocene-Early Miocene, with extremely low exhumation of
489	<0.2 km since then ruling out southward flow of a large river across the basin in the
490	Neogene. Therefore, neither the paleo (\geq 35 Ma) nor modern (\leq 20 Ma) Jinsha river
491	may have been responsible for the Late Oligocene-Early Miocene (~28-20 Ma)
492	exhumation of the Jianchuan basin. In contrast, the timing of river diversion is broadly
493	compatible with exhumation of the basin and could be genetically related to it.

495 Another possibility is that thrusting of the N-trending, W-dipping YTB may have 496 triggered exhumation of the Jianchuan basin. Crosscutting relationships indicate that thrusting took place between \sim 35 Ma and \sim 5 Ma. The timing of folding of the Yulong 497 498 anticline, estimated at 17±3.5 Ma (Lacassin et al., 1996), is roughly compatible with 499 the age of the YTB. This age encompasses within uncertainties that of rapid exhumation 500 of the Jianchuan basin. Therefore, we argue that exhumation of the Jianchuan basin was 501 probably related to thrusting along the YTB. Associated folding and uplift in the YTB 502 and Yulong anticline could have been responsible for diversion of the Jinsha River to 503 its modern course, consistent with a major change in composition of Red River-derived 504 sediments in the Hanoi basin \geq 24 Ma (Clift et al., 2006).

506	Based on their morphologic analysis, Liu-Zeng et al. (2008) proposed that the steep
507	topographic step of ~1.8-2.4 km between the Yunnan highlands and southeastern Tibet
508	(Figure 1) was possibly linked to Cenozoic thrusting. AFT ages of \sim 27-100 Ma with
509	relatively short track lengths (Wilson and Fowler, 2011; Figure 1) suggest that rocks in
510	the hanging wall of these thrusts (i.e., YTB and CHT) have been less exhumed than
511	those in the footwall, as for example in the Jianchuan basin. Our estimate of \sim 2.3-3.2
512	km of Late Oligocene-Early Miocene rapid rock exhumation in the hanging wall of the
513	YTB would broadly correspond to the present-day \sim 1.8-2.4 km of topographic step
514	across the YTB and CHT-JQTB, notwithstanding that the topography has later been
515	disturbed by normal faulting that locally created Pliocene-Quaternary basins (Figures
516	1B and 3). Such an amount of basin exhumation is roughly compatible with the
517	magnitude of Oligocene-Miocene shortening and rock uplift across the YTB and CHT-
518	JQTB (Clark et al., 2004; Perrineau, 2010).

However, our evidence for Late Oligocene-Early Miocene rapid exhumation of the Jianchuan basin does not exclude the possibility that substantial crustal thickening and corresponding elevation gain in southeastern Tibet occurred prior to the Oligocene or even the India-Asian collision. For example, Lacassin et al. (1996) documented an early phase of deformation in the Yulong anticline at ~36 Ma, which they interpreted as a phase of crustal thickening predating initiation of left-lateral shear along the ASRR.

526	Tapponnier et al. (2001) interpreted significant Eocene thickening of southeastern Tibet
527	as a first stage of building of the Tibetan plateau. Recently, a multiple-
528	thermochronometer study revealed two periods of rapid rock exhumation during the
529	Middle to Late Cretaceous and Early Cenozoic for the low-relief areas in southeastern
530	Tibet (Liu-Zeng et al., 2018). These two exhumation events are broadly consistent with
531	rapid exhumation in central Tibet between 85-45 Ma (Rohrmann et al., 2012) and
532	probably resulted from significant crustal shortening during the collision between the
533	Lhasa and Qiangtang terranes (e.g., Kapp et al., 2005, 2007). Such early thickening
534	could have triggered moderate surface uplift recorded by paleoaltimetry analyses (Hoke
535	et al., 2014; Li et al., 2015; Tang et al., 2017) and erosion of parts of the eastern and
536	southern Tibetan plateau, clasts from which were deposited in Eocene basins such as
537	the Jianchuan basin. Our data only document exhumation of the Jianchuan basin after
538	basin infilling, and thus neither confirm nor preclude the existence of Cretaceous to
539	Eocene crustal shortening that could have partly shaped the landscape of the margins
540	of southeastern Tibet.

542 6.2 Regional tectonic implications

543 Exhumation of the Jianchuan basin at ~28-20 Ma is broadly coeval with other 544 exhumation events around the southeastern Tibet (Figure 1A), suggesting a regional 545 cause for exhumation. The Longmen Shan thrust belt could have extended southward, 546 merging with the YTB prior to offset by the Xianshuihe fault (Burchfiel et al., 1995;

547	Wang et al., 1998; Yan and Lin, 2015). In this case, upper crustal shortening and
548	thickening probably affected a large area from the Longmen Shan to the Laojun Shan
549	in the Oligocene-Early Miocene (Figure 1A), and would be responsible for the
550	generation of similar topographic relief above ma jor thrust faults along the margins of
551	southeastern Tibet. However, Oligocene-Miocene sediments are pervasively absent in
552	the footwalls of the Yalong-Yulong and Longmen Shan thrust belts (BGMRY, 1990;
553	Deng et al., 2017). This is also the case for some large basins in southeastern Tibet, as
554	for instance the Sichuan, Xichang and Chuxiong basins (Deng et al., 2017; Figure 1A).
555	One possible explanation is that southeastern Tibet was not a closed system for water
556	and sediments (Richardson et al., 2008); large amounts of eroded sediments may have
557	been transferred by large rivers and eventually deposited into the peripheral seas. Rapid
558	exhumation in the hanging walls of the thrusts led to accelerating surface erosion and
559	ultimately may have contributed significantly to the peak in sediment fluxes observed
560	in southeast Asia seas during Oligocene-Miocene times (Clift, 2006).

At a regional scale, Late Oligocene-Early Miocene crustal shortening and thickening coincides with strong left-lateral shearing along the ASRR (Leloup et al., 2001), as well as with activity of the Jiali (Lee et al., 2003; Lin et al., 2009) and Chongshan (Zhang et al., 2012) shear zones. These kinematics indicate SE-NW regional compression related to convergence between the northwest corner of the India plate and the Asian plate at this time. The end of this episode of crustal shortening generally predated the onset of

568	the left-lateral Kunlun strike-slip fault (Duvall et al., 2013; Jolivet et al., 2003), Ganzi-
569	Xianshuihe-Xiaojiang fault (Wang et al., 2009; Zhang et al., 2017), Litang fault (Zhang
570	et al., 2015) and dextral strike slip of the Gaoligong fault (Lin et al., 2009; Zhang et al.,
571	2010). Overall, the synchronicity of major crustal deformations favours a Late
572	Oligocene-Early Miocene tectonic configuration in which a southward extruded block
573	was bounded by the Jiali fault-ASRR to the southeast (e.g., Lin et al., 2009; Zhang et
574	al., 2010), with the YTB, Chenghai, Muli, Jinghe-Qinghe and Longmen Shan thrust
575	belts further north that created topographic relief on the margins of southeastern Tibet
576	(Figure 7).

578 **7 Conclusions**

579 In order to unravel the timing and mechanisms of uplift of southeastern Tibet, this study 580 presents structural and morphological analyses of the YTB, and reconstructs the cooling 581 and exhumation history of the Jianchuan basin through thermal modeling of AFT and 582 AHe thermochronology data. Structural analysis along the YTB provides evidence for 583 post-Eocene thrusting, coincident with a present-day topographic step of 1.8-2.4 km 584 detected by morphometric analysis. AFT and AHe thermochronology assisted by 585 thermal modeling reveals 2.3-3.2 km of rapid exhumation in the Jianchuan basin in the 586 hanging wall of the YTB in the Late Oligocene-Early Miocene (~28-20 Ma) at a rate 587 of ~0.57-0.80 km/Myr. Exhumation of the Jianchuan basin since ~20 Ma is limited to 588 <0.2 km. These results suggest that activity of the YTB occurred during the Late

589 Oligocene-Early Miocene, synchronous with and related to thrusting in the Longmen 590 Shan, and that drainage rearrangement and topographic relief development on the 591 margins of southeastern Tibet could have been mostly generated by thrusting at that 592 time.

593 Acknowledgements

594 We thank Ganqing Xu, Yuntao Tian, Marie-Luce Chevalier, Paul O'Sullivan and Paul 595 Kapp for enlightening discussions, and Kerry Gallagher for offering us updated QTQt 596 software and constructive suggestions on modeling issues. We are grateful to Peter 597 Reiners and Uttam Chowdhury for access to the (U-Th)/He lab at the University of 598 Arizona. We also thank three anonymous reviewers for helpful comments that 599 improved the manuscript and editor Nathan Niemi for editorial handling. This study 600 was funded the National Science Foundation of China (Nos. 41672195, 91755213, 601 41202144, 41302279), the Geological Survey of China (No. 1212011121261), the 602 Fundamental Research Funds for the Central Universities, China University of 603 Geosciences (No. G1323511641), China Scholarship Council (No. 201606415003) and 604 Ministry of Natural Resources (No. cdcgs2018001). This project was supported by the 605 Cai Yuanpei program (27968UC) of the China Scholarship Council/French Ministry of 606 Education, and the SYSTER (Institut National des Sciences de l'Univers du CNRS) 607 program. All the data used are listed in the references or archived in Figshare repository 608 (https://figshare.com/s/69ecce70ba9a99443b22).

Sample	Lithology	Era	Longitude (°E)	Latitude (°N)	Elevation (m)	Dating method
JC22	Syenite	$35.4\pm0.3~Ma^a$	99.7043	26.6302	4045	AFT
JC23	Syenite	$35.4\pm0.3~Ma^a$	99.7128	26.6320	3953	AFT
JC24	Syenite	$35.4\pm0.3\ Ma^a$	99.7302	26.6433	3832	AFT
JC26	Sandstone	Eocene	99.7683	26.6451	3491	AFT
JC27	Porphyry	$35.4\pm0.3~Ma^a$	99.7807	26.6607	3317	AFT
JC28	Porphyry	$35.4\pm0.3~Ma^a$	99.8009	26.6595	3058	AFT
JC29	Porphyry	$35.4\pm0.3~Ma^a$	99.8150	26.6561	2848	AFT
JC30	Porphyry	$35.7\pm0.2\ Ma^a$	99.7718	26.7779	2130	AFT
JC31	Gneiss	Proterozoic	99.8125	26.8224	2724	AFT
JC33	Gneiss	Proterozoic	99.8153	26.7891	2019	AFT
CD114	Porphyry	$35.6\pm0.3~Ma^a$	99.9087	26.5874	2531	AFT, AHe
CD115	Porphyry	$35.6\pm0.3\ Ma^a$	99.9100	26.5877	2460	AFT
CD116	Porphyry	$35.6\pm0.3\ Ma^a$	99.9111	26.5883	2394	AHe
CD117	Porphyry	$35.6\pm0.3\ Ma^a$	99.9115	26.5887	2342	AFT
CD118	Porphyry	$35.6\pm0.3\ Ma^a$	99.9132	26.5891	2276	AFT
CD193	Porphyry	$35.6\pm0.3\ Ma^a$	99.9069	26.5844	2610	AFT

Table 1. Sample information in the Jianchuan basin, western Yunnan.

^a SHRIMP zircon U-Pb age for magma intrusion from Lu et al. (2012).

	1	Santa					,	T av at	L D .	d h.		
		Sponta	neous tracks					Length, D_{par} and D_{per}				
Sample	$N_{\rm g}{}^{\rm a}$	No.	Density (10 ⁵ cm ⁻²)	U ^b (ppm)	P(χ ²) ^c (%)	Disper sion (%)	Pooled age ^d ± 1σ (Ma)	$Length^e \\ \pm 1\sigma (\mu m)$	$N_{ m l}^{ m f}$	D _{par} (µm)	D _{per} (µm)	
Laojun Sh	an trans	sect										
JC22	38	359	7.93	21.31	55	0.03	37.4 ± 4.1	14.14 ± 1.17	56	2.22	0.43	
JC23	40	464	12.21	8.51	100	0.00	31.4 ± 3.1	14.56 ± 1.23	143	2.28	0.44	
JC24	40	439	11.22	7.35	42	0.36	32.3 ± 3.3	$14.11\pm\!\!1.37$	164	2.16	0.40	
JC26	37	450	11.22	11.12	62	0.00	33.1 ± 3.4	14.14 ± 1.33	150	1.99	0.40	
JC27	39	214	6.19	4.72	90	0.00	28.5 ± 4.1	14.23 ± 1.33	131	2.09	0.39	
JC28	35	127	4.65	3.99	58	0.01	27.0 ± 5.2	14.19 ± 1.13	151	1.93	0.37	
JC29	32	313	12.74	9.45	95	0.00	20.3 ± 2.4	14.17 ± 1.13	162	2.05	0.36	
JC30	40	97	3.76	2.66	44	0.25	21.3 ± 4.4	13.97 ± 1.19	101	1.80	0.34	
JC31	29	81	3.43	3.11	26	0.56	19.5 ± 4.4	13.83 ± 1.15	153	1.99	0.35	
JC33	22	51	2.35	5.91	68	0.00	18.0 ± 5.3	14.00 ± 0.68	19	1.94	0.36	
Shamao S	han tran	isect										
CD114	24	165	4.75	6.68	41	0.01	28.8 ± 4.6	14.41 ± 1.07	151	2.04	0.37	
CD115	25	258	6.09	6.87	39	0.03	34.9 ± 4.6	14.71 ± 0.94	156	1.95	0.36	
CD117	30	226	7.11	10.67	25	0.66	26.2 ± 3.6	14.57 ± 1.63	161	1.98	0.38	
CD118	30	187	7.36	10.67	47	0.02	21.0 ± 3.2	14.13 ± 1.27	156	1.96	0.36	
CD193	40	411	10.44	6.60	64	0.01	32.5 ± 3.4	15.06 ± 1.04	172	2.28	0.43	

Table 2. Apatite fission-track results in the Jianchuan basin, western Yunnan.

^a Number of grains dated.

^b Mean uranium content of all crystals measured using LA-ICP-MS.

^c Probability obtaining Chi-square value for *v* degrees of freedom (*v*=*N*-1).

^d Pooled ages of all grains.

^e Track length measured after ²⁵²Cf irradiation, original mean track length.

 $^{\rm f}\,\rm Number$ of track length measured.

			Grain	Ejection	Ejection	Ejection	Grain	Grain	Rs	4He	U	Th	Sm	eU	Uncorr.	F _T -Corr.	1σ
Sample	Aliq.	Th/U	mass	corr.	corr.	corr.	length	width							He age	He age	16 (Ma)
			(µg)	(F _T 238)	(F _T 235)	(F _T 232)	(µm)	(µm)	(µm)	(ncc)	(ppm)	(ppm)	(ppm)	(ppm)	(Ma)	(Ma)	(ivia)
CD114	*a1	18.27	11.02	0.82	0.799	0.799	289.8	159.0	83.4	0.06	4.25	75.73	194.37	22.05	34.99	43.43-	0.55
	*a2	10.32	12.55	0.84	0.813	0.813	277.1	176.0	89.6	0.07	6.59	66.32	244.61	22.18	32.22	39.24	0.45-
	*a3	6.50	9.40	0.82	0.792	0.792	251.1	156.7	80.1	0.06	12.69	80.47	242.75	31.60	27.34	34.04	0.37
CD116	a1	7.67	15.43	0.84	0.821	0.821	88.6	349.3	94.3	0.12	12.59	94.14	247.85	34.71	27.79	33.46	0.37
	a2	7.21	43.30	0.89	0.873	0.873	349.3	177.2	134.5	0.26	11.69	82.16	379.33	31.00	25.92	29.45	0.31
	a3	7.23	15.68	0.85	0.833	0.833	408.0	265.4	101.3	0.09	11.79	83.08	178.31	31.32	22.02	26.16	0.28
	*a4	5.94	34.16	0.87	0.856	0.856	306.2	200.1	118.2	0.56	12.85	74.43	311.91	30.34	78.68	90.95-	0.94

Table 3. Apatite (U-Th)/He results from the Shamao Shan in the Jianchuan basin, western Yunnan.

* Ages were deemed outliers and not used for weighted mean age calculation and inverse modeling because they are older than zircon U-Pb ages of sampled igneous rocks.

609 FIGURE CAPTIONS

610	Figure 1. (A) simplified geology and topography of southeastern Tibet, with major
611	Cenozoic faults, modified from Leloup et al. (1995) and E. Wang et al. (2012). The
612	inset shows location within Asia. Abbreviations: AFT PAZ-Apatite fission-track
613	partial annealing zone, ASRR-Ailao Shan-Red River shear zone, CD-Chuandian
614	block, CHT-Chenghai thrust, CSSZ-Chongshan shear zone, JQTB-Jinhe-Qinghe
615	thrust belt, RRF-Red River fault, YTB-Yulong thrust belt. White stars denote
616	accelerated exhumation phases constrained by thermochronology in southeastern Tibet,
617	with black numbers indicating the duration: 0-This study, 1-E. Wang et al. (2012), 2-
618	Tian et al. (2015), 3-Clark et al.(2005a) and Ouimet et al. (2010), 4-Godard et al.
619	(2009), 5-Xu and Kamp (2000), 6-Zhang et al. (2017), 7-S. Wang et al. (2012), 8-
620	Tian et al. (2014), 9-Zhang et al. (2016), 10-Lacassin et al. (1996), 11-Yang et al.
621	(2017), and 12-Wilson and Fowler (2011). Blue numbers indicate paleoaltimetry
622	estimates: 13-Hoke et al. (2014), 14-Li et al. (2015), 15-Gourbet et al. (2017), 16-
623	Tang et al. (2017). Ages for the onset of major active faults appear in red: 0-YTB (this
624	study), a-western and eastern portions of the Kunlun fault (Duvall et al., 2013; Jolivet
625	et al., 2003), b-Longmen Shan thrust belt, c-Xianshuihe-Xiaojiang (Zhang et al.,
626	2017), d-Ganzi fault (Wang et al., 2009), e-Litang fault (Zhang et al., 2015), f-JQTB
627	(S. Wang et al., 2012). Ages for the duration of major faults appear in red: g-sinistral
628	shear of the RRF during ~34-17 Ma (Leloup et al., 2001) and kinematic reversal at
629	~10/5-0 Ma (Leloup et al., 1995; Replumaz et al., 2001), h–Jiali fault (Lin et al., 2009),

630	i-Parlung fault (Lee et al., 2003), j-Gaoligong fault (Lin et al., 2009; Zhang et al.,
631	2012), k–Chongshan shear zone (Zhang et al., 2010). (B) morphotectonic cross section
632	superimposed on topographic swath (black dotted box in Figure 1A) generated from
633	30-m resolution ASTER GDEM across the YTB and CHT-JQTB in western Yunnan.
634	Vertical exaggeration: 10x. Main faults have the same legend as Figure 1A.
635	
636	Figure 2. (A) Simplified geological map of the Lijiang-Jianchuan area based on
637	BGMRY (1990), Gourbet et al. (2017) and our new observations. (B) and (C) stereo
638	plots (lower hemisphere projection) of brittle faults in the YTB at site CD357, and sites
639	JC46, CD101, CD305 and CD306, respectively. (D) and (E) Geological cross sections
640	through the YTB and the Jianchuan basin, showing contact relationships between

641 different structural and lithological units and sampling strategies for AFT and AHe.

642 Vertical exaggeration 2.5x.

643

644 Figure 3. Geological map of the Jianchuan basin, showing locations of 645 geochronological and thermochronological samples and ages. For lithological and 646 structural legends, see Figure 2.

647

648 Figure 4. Representative field photos of brittle deformation in the YTB to the east of 649 the Jianchuan basin. (A) thrust fault cutting across Eocene conglomerates at site 650 CD101, with slickensides and striations on fault planes showing right-lateral/reverse

651	motion (see trend and kinematics in Figure 2B). (B) semi-solidified fault breccias and
652	cataclasites within the fault zone at site CD305, within which slickensides and striations
653	indicate thrusting (see trend and kinematics in Figure 2B). (C) a series of minor faults
654	within the Yulong thrust displacing Eocene conglomerates and juxtaposing Triassic
655	siltstone and Eocene sediments at site CD357. (D) at the same locality CD357,
656	slickensides and striations on the fault planes indicate early thrusting and normal
657	faulting at a later stage. (E) Detail of lense-shaped breccias within the fault zone
658	showing reverse motion at site CD357 (see location in Figure 4D). (F) Detail of
659	striations and slickensides on the fault plane indicative of normal motion (see location
660	in Figure 4D). (G) Fault in the Baoxiangsi Fm. to the northwest of the Shamao Shan
661	pluton, showing slightly oblique striations with a normal apparent motion trending
662	N150°.

663

664 Figure 5. AFT and AHe age-elevation relationships in the Jianchuan basin, western 665 Yunnan. AFT and AHe ages are plotted against elevation for the Laojun Shan (A) and 666 Shamao Shan (B) profiles, respectively. Black symbols represent samples with AFT 667 ages that correspond to post-emplacement pluton cooling, while blue symbols are 668 samples record later exhumation. Age-elevation relationship for this sample is given 669 with corresponding correlation coefficient (R²). A clear break-in-slope occurs at $\sim 20 \pm$ 670 5 Ma in the Laojun Shan profile; red symbols correspond to samples from below the 671 break in slope that suggest very rapid exhumation. Confined track-length distributions

for each sample are shown in the insets. Grey dots correspond to single-grain AHe ages
from the Laojun Shan transect reported by Shen et al. (2016); light grey data have not
been used in QTQt inversions. Black dots represent AHe data from the Shamao Shan
transect from this study used in the QTQt models, while white dots denote AHe data
excluded from the models.

677

678 Figure 6. Thermal histories of the Jianchuan basin, western Yunnan. Cooling histories 679 of the Laojun Shan and Shamao Shan are derived from QTQt inverse modeling based 680 on AFT data (A, C) and AFT in combination with AHe data (E, G). (B), (D), (F) and 681 (H) show the fits of the predicted and observed data. The thermal history of the 682 uppermost sample is shown in blue, with the 95% confidence interval in cyan, while 683 the thermal history of the lowermost sample is shown in red, with the 95% confidence 684 interval in magenta. Thermal histories for samples at intermediate elevations are in 685 grey. These reflect the combined uncertainty in the inferred thermal history and the 686 offset parameters.

687

Figure 7. Late Oligocene-Early Miocene tectonic scenario for southeastern Tibet in the framework of India-Asian convergence, highlighting SE-NW-directed compression leading to a large-scale southeastward-extruded crust block accommodated by the ASRR along the southwest and thrust faults that are responsible for relief generation in the southeastern front (see details in discussion). Abbreviations: ASRR–Ailao Shan-Red River shear zone, CSSZ–Chongshan shear zone, JQTB–Jinhe-Qinghe thrust belt, RRF–Red River fault, YTB–Yulong thrust belt.

34

Figure 1.

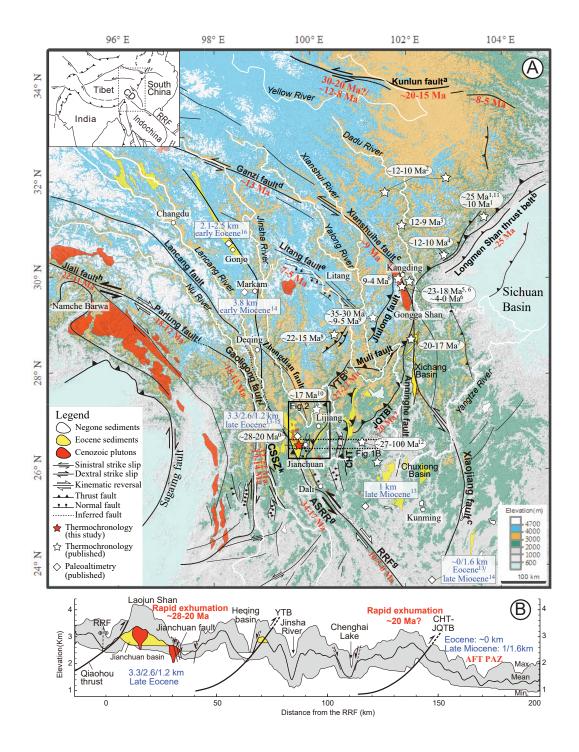


Figure 2.

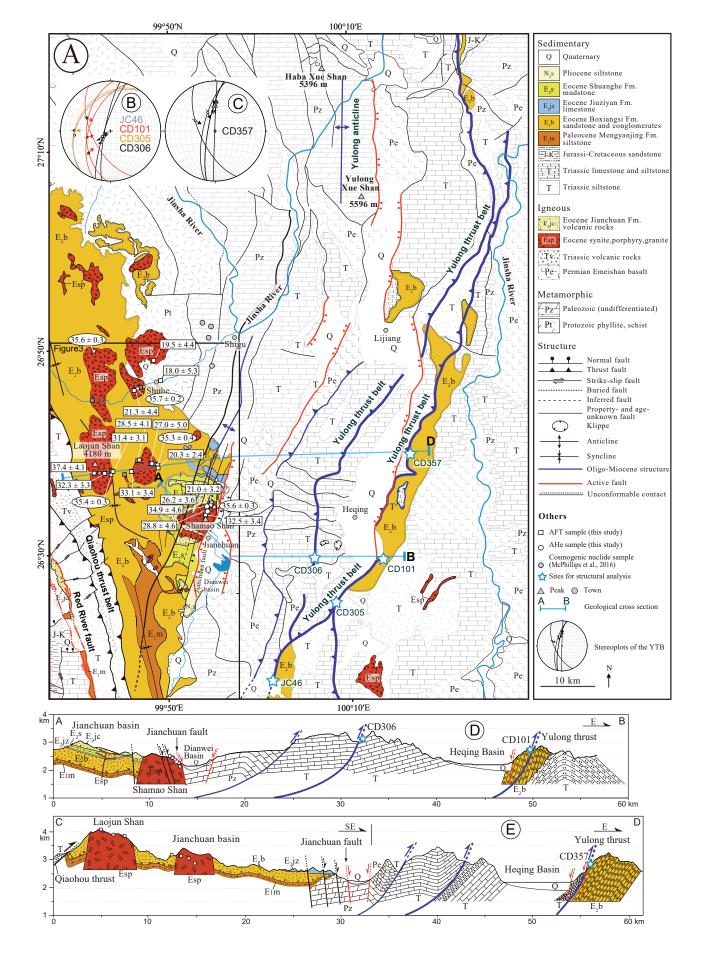


Figure 3.

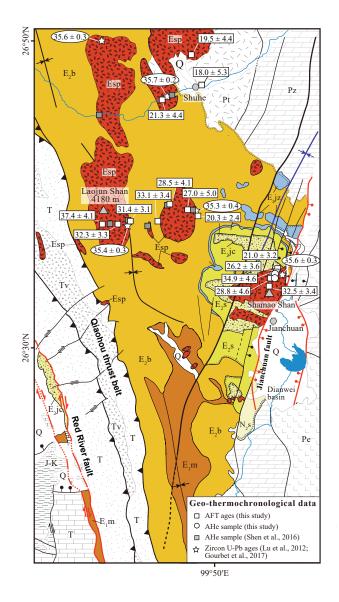


Figure 4.




Figure 5.

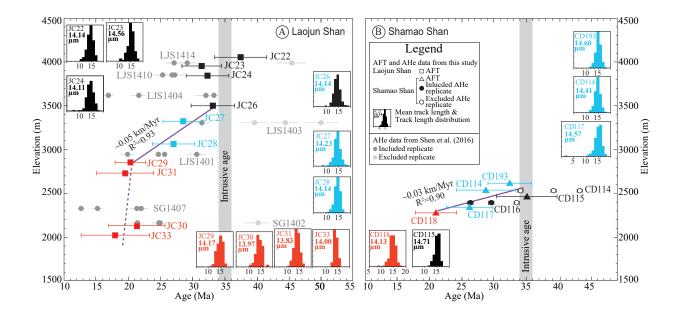


Figure 6.

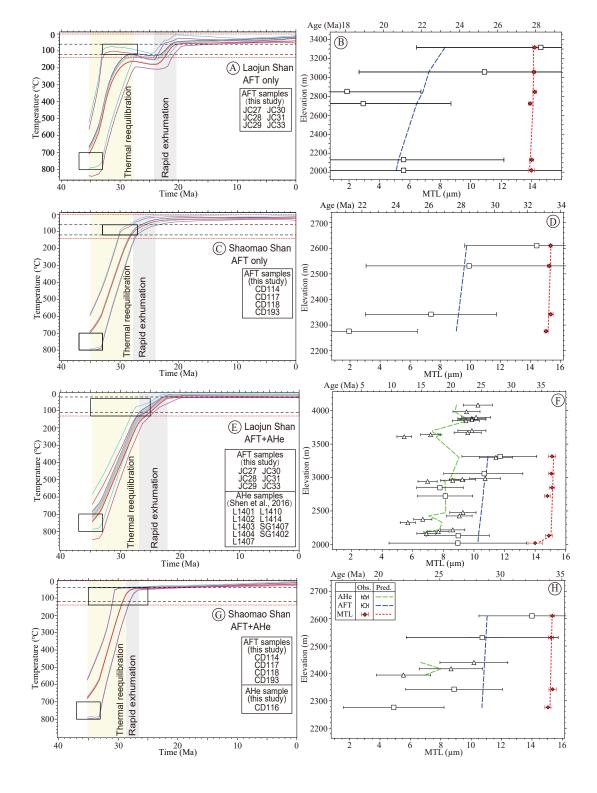
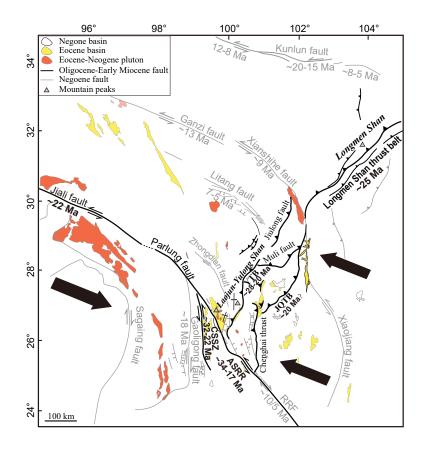


Figure 7.



695 **Reference**

696	Annen, C. (2011), Implications of incremental emplacement of magma bodies for magma differentiation, thermal
697	aureole dimensions and plutonism-volcanism relationships, Tectonophysics, 500(1), 3-10.
698	Braun, J., P. van der Beek, and G. Batt (2006), Quantitative Thermochronology: Numerical methods for the
699	interpretation of thermochronological data, Cambridge University Press, Cambridge, 217 pp.
700	Burchfiel, B. C., Z.L. Chen, Y.P. Liu, and L. H. Royden (1995), Tectonics of the Longmen Shan and adjacent
701	regions, Central China, International Geology Review, 37(8), 661-735.
702	Bureau of Geology and Mineral Resources of Yunnan Province (BGMRY) (1990), Regional Geology of Yunnan
703	Province, Bureau of Geology and Mineral Resources of Yunnan Province, Beijing, 178 pp.
704	Cao, S., J. Liu, B. Leiss, A. Vollbrecht, J. Genser, F. Neubauer, and C. Zhao (2011), Initiation of left-lateral
705	deformation along the Ailao Shan-Red River shear zone: new microstructural, textural, and geochronological
706	constraints from the Diancang Shan metamorphic massif, SW Yunnan, China, International Geology Review,
707	54(3), 348-367.
708	Clark, M. K., M. A. House, L. H. Royden, K. X. Whipple, B. C. Burchfiel, X. Zhang, and W. Tang (2005a), Late
709	Cenozoic uplift of southeastern Tibet, Geology, 33(6), 525-528.
710	Clark, M. K., J. W. M. Bush, and L. H. Royden (2005b), Dynamic topography produced by lower crustal flow
711	against rheological strength heterogeneities bordering the Tibetan Plateau, Geophysical Journal International,
712	162(2), 575-590.
713	Clark, M. K., L. H. Royden, K. X. Whipple, B. C. Burchfiel, X. Zhang, and W. Tang (2006), Use of a regional, relict
714	landscape to measure vertical deformation of the eastern Tibetan Plateau, J. Geophys. Res., 111(F3), F3002.
715	Clark, M. K., and L. H. Royden (2000), Topographic ooze: Building the eastern margin of Tibet by lower crustal
716	flow, Geology, 28(8), 703-706.
717	Clark, M. K., L. M. Schoenbohm, L. H. Royden, K. X. Whipple, B. C. Burchfiel, X. Zhang, W. Tang, E. Wang, and
718	L. Chen (2004), Surface uplift, tectonics, and erosion of eastern Tibet from large-scale drainage patterns,
719	Tectonics, 23(1), TC1006, doi: 10.1029/2002tc001402.
720	Clift, P. D., J. Blusztajn, and A. D. Nguyen (2006), Large-scale drainage capture and surface uplift in eastern Tibet-
721	SW China before 24 Ma inferred from sediments of the Hanoi Basin, Vietnam, Geophysical Research Letters,
722	33(19), L19403.
723	Clift, P. D. (2006), Controls on the erosion of Cenozoic Asia and the flux of clastic sediment to the ocean, Earth and
724	Planetary Science Letters, 241(3), 571-580.
725	Deng, B., S. Liu, L. Jiang, G. Zhao, R. Huang, Z. Li, J. Li, and L. Jansa (2017), Tectonic uplift of the Xichang Basin
726	(SE Tibetan Plateau) revealed by structural geology and thermochronology data, Basin Research, 30(1), 75-96.
727	Donelick, R. A., P. B. O'Sullivan, and R. A. Ketcham (2005), Apatite fission-track analysis, Reviews in Mineralogy
728	and Geochemistry, 58(1), 49-94.
729	Duvall, A. R., M. K. Clark, E. Kirby, K. A. Farley, W. H. Craddock, C. Li, and DY. Yuan (2013), Low-temperature
730	thermochronometry along the Kunlun and Haiyuan Faults, NE Tibetan Plateau: Evidence for kinematic change
731	during late-stage orogenesis, <i>Tectonics</i> , 32(5), 1190-1211, doi:10.1002/tect.20072.
732	Ehlers, T. A. (2005), Crustal thermal processes and the interpretation of thermochronometer data, Reviews in
733	Mineralogy and Geochemistry, 58(1), 315-350.
734	Farley, K. A. (2002), (U-Th)/He dating: Techniques, calibrations, and applications, Reviews in Mineralogy and
735	Geochemistry, 47(1), 819-844.
736	Fitzgerald, P. G., and A. J. W. Gleadow (1990), New approaches in fission track geochronology as a tectonic tool:

737 Examples from the transantarctic mountains, International Journal of Radiation Applications and

- Fitzgerald, P. G., R. B. Sorkhabi, T. F. Redfield, and E. Stump (1995), Uplift and denudation of the central Alaska
 Range: A case study in the use of apatite fission track thermochronology to determine absolute uplift
 parameters, *Journal of Geophysical Research*, 100(B10), 20175-20191, doi: 10.1029/95JB02150.
- Galbraith, R. F., and P. F. Green (1990), Estimating the component ages in a finite mixture, *International Journal of Radiation Applications and Instrumentation. Part D. Nuclear Tracks and Radiation Measurements*, 17(3), 197-206.
- Gallagher, K. (2012), Transdimensional inverse thermal history modeling for quantitative thermochronology,
 Journal of Geophysical Research, 117(B2), doi: 10.1029/2011JB008825.
- Gautheron, C., L. Tassan-Got, J. Barbarand, and M. Pagel (2009), Effect of alpha-damage annealing on apatite (U Th)/He thermochronology, *Chemical Geology*, 266(3), 157-170.
- Gleadow, A. J. W., I. R. Duddy, and J. F. Lovering (1983), Fission track analysis: A new tool for the evaluation of
 thermal histories and hydrocarbon potential, *The APPEA Journal*, 23(1), 93-102.
- Godard, V., R. Pik, J. Lavé, R. Cattin, B. Tibari, J. de Sigoyer, M. Pubellier, and J. Zhu (2009), Late Cenozoic
 evolution of the central Longmen Shan, eastern Tibet: Insight from (U-Th)/He thermochronometry, *Tectonics*,
 28(5), doi:10.1029/2008TC002407.
- Gourbet, L., P. H. Leloup, J.-L. Paquette, P. Sorrel, G. Maheo, G. Wang, Y. Xu, K. Cao, P.-O. Antoine, I. Eymard,
 W. Liu, H. Lu, A. Replumaz, M.-L. Chevalier, K. Zhang, J. Wu, and T. Shen (2017), Reappraisal of the
 Jianchuan Cenozoic basin stratigraphy and its implications on the SE Tibetan plateau evolution, *Tectonophysics*, 700-701, 162-179.
- Hoke, G. D., J. Liu-Zeng, M. T. Hren, G. K. Wissink, and C. N. Garzione (2014), Stable isotopes reveal high
 southeast Tibetan Plateau margin since the Paleogene, *Earth and Planetary Science Letters*, 394, 270-278.
- Jolivet, M., M. Brunel, D. Seward, Z. Xu, J. Yang, J. Malavieille, F. Roger, A. Leyreloup, N. Arnaud, and C. Wu
 (2003), Neogene extension and volcanism in the Kunlun Fault Zone, northern Tibet: New constraints on the
 age of the Kunlun Fault, *Tectonics*, 22(5), 1052, doi: 10.1029/2002tc001428 %/agu.
- Ketcham, R. A., A. Carter, R. A. Donelick, J. Barbarand, and A. J. Hurford (2007), Improved modeling of fission track annealing in apatite, *American Mineralogist*, 92(5-6), 799-810.
- Lacassin, R., U. Scharer, P. H. Leloup, N. Arnaud, P. Tapponnier, X. Liu, and L. Zhang (1996), Tertiary deformation
 and metamorphism SE of Tibet: The folded Tiger-leap decollement of NW Yunnan, China, *Tectonics*, 15(3),
 605-622, doi: 10.1029/95tc03749.
- Lee, H. Y., S. L. Chung, J. R. Wang, D. J. Wen, C. H. Lo, T. F. Yang, Y. Zhang, Y. Xie, T. Y. Lee, G. Wu, and J. Ji (2003), Miocene Jiali faulting and its implications for Tibetan tectonic evolution, *Earth and Planetary Science Letters*, 205(3-4), 185-194.
- Leloup, P. H., N. Arnaud, R. Lacassin, J. R. Kienast, T. M. Harrison, T. T. P. Trong, A. Replumaz, and P. Tapponnier
 (2001), New constraints on the structure, thermochronology, and timing of the Ailao Shan-Red River shear
 zone, SE Asia, *Journal of Geophysical Research*, 106(B4), 6683-6732.
- Leloup, P. H., T. M. Harrison, F. J. Ryerson, W. Chen, Q. Li, P. Tapponnier, and R. Lacassin (1993), Structural,
 Petrological and Thermal Evolution of a Tertiary Ductile Strike-Slip Shear Zone, Diancang Shan, Yunnan,
 Journal of Geophysical Research, 98(B4), 6715-6743.
- Leloup, P. H., R. Lacassin, P. Tapponnier, U. Scharer, D. Zhong, X. Liu, L. Zhang, S. Ji, and P. T. Trinh (1995),
 The Ailao Shan-Red River shear zone (Yunnan, China), Tertiary transform boundary of Indochina, *Tectonophysics*, 251(1-4), 3-84.
- 780 Li, S., B. S. Currie, D. B. Rowley, and M. Ingalls (2015), Cenozoic paleoaltimetry of the SE margin of the Tibetan

⁷³⁸ Instrumentation. Part D. Nuclear Tracks and Radiation Measurements, 17(3), 351-357.

781 Plateau: Constraints on the tectonic evolution of the region, Earth and Planetary Science Letters, 432, 415-424. 782 Lin, T. H., C. H. Lo, S. L. Chung, F. J. Hsu, M. W. Yeh, T. Y. Lee, J. Q. Ji, Y. Z. Wang, and D. Liu (2009), ⁴⁰Ar/³⁹Ar 783 dating of the Jiali and Gaoligong shear zones: Implications for crustal deformation around the Eastern 784 Himalayan Syntaxis, Journal of Asian Earth Sciences, 34(5), 674-685. 785 Liu-Zeng, J., P. Tapponnier, Y. Gaudemer, and L. Ding (2008), Quantifying landscape differences across the Tibetan 786 plateau: Implications for topographic relief evolution, Journal of Geophysical Research, 113(F04018), 787 doi:10.1029/2007JF000897. 788 Liu-Zeng, J., J. Zhang, D. McPhillips, P. Reiners, W. Wang, R. Pik, L. Zeng, G. Hoke, K. Xie, P. Xiao, D. Zheng, 789 and Y. Ge (2018), Multiple episodes of fast exhumation since Cretaceous in southeast Tibet, revealed by low-790 temperature thermochronology, Earth and Planetary Science Letters, 490, 62-76. 791 Lu, Y.J., R. Kerrich, P. A. Cawood, T. C. McCuaig, C. J. R. Hart, Z. X. Li, Z.Q. Hou, and L. Bagas (2012), Zircon 792 SHRIMP U-Pb geochronology of potassic felsic intrusions in western Yunnan, SW China: Constraints on the 793 relationship of magmatism to the Jinsha suture, Gondwana Research, 22(2), 737-747. 794 McPhillips, D., G. D. Hoke, J. Liu-Zeng, P. R. Bierman, D. H. Rood, and S. Niedermann (2016), Dating the incision 795 of the Yangtze River gorge at the First Bend using three-nuclide burial ages, Geophysical Research Letters, 796 43(1), 101-110. 797 Murray, K. E., P. W. Reiners, and S. N. Thomson (2016), Rapid Pliocene-Pleistocene erosion of the central Colorado 798 Plateau documented by apatite thermochronology from the Henry Mountains, Geology, 44(6), 483-486. 799 Nie, J. et al. (2018), Rapid incision of the Mekong River in the middle Miocene linked to monsoonal precipitation, 800 Nature Geoscience, 102, doi:10.1038/s41561-018-0244-z. 801 Ouimet, W., K. Whipple, L. Royden, P. Reiners, K. Hodges, and M. Pringle (2010), Regional incision of the eastern 802 margin of the Tibetan Plateau, Lithosphere, 2(1), 50-63. 803 Palin, R. M., M. P. Searle, D. J. Waters, R. R. Parrish, N. M. W. Roberts, M. S. A. Horstwood, M. W. Yeh, S. L. 804 Chung, and T. T. Anh (2013), A geochronological and petrological study of anatectic paragnesis and associated 805 granite dykes from the Day Nui Con Voi metamorphic core complex, North Vietnam: constraints on the timing 806 of metamorphism within the Red River shear zone, Journal of Metamorphic Geology, 31(4), 359-387. 807 Perrineau, A. (2010), Evolution morphologique et tectonique récente des marges NE et SE du plateau tibétain: lien 808 avec la dynamique des grands fleuves, 421 pp, Institut de Physique du Globe de Paris. 809 Reiners, P. W., and M. T. Brandon (2006), Using thermochronology to understand orogenic erosion, Annual Review 810 of Earth and Planetary Sciences, 34(1), 419-466. 811 Replumaz, A., R. Lacassin, P. Tapponnier, and P. H. Leloup (2001), Large river offsets and Plio-Quaternary dextral 812 slip rate on the Red River fault (Yunnan, China), Journal of Geophysical Research, 106(B1), 819-836, 813 doi:10.1029/2000JB900135. 814 Richardson, N. J., A. L. Densmore, D. Seward, A. Fowler, M. Wipf, M. A. Ellis, L. Yong, and Y. Zhang (2008), 815 Extraordinary denudation in the Sichuan Basin: Insights from low-temperature thermochronology adjacent to 816 the eastern margin of the Tibetan Plateau, Journal of Geophysical Research, 113(B4), 817 doi:10.1029/2006JB004739. 818 Royden, L. H., B. C. Burchfiel, R. W. King, E. Wang, C. Zhiliang, S. Feng, and L. Yuping (1997), Surface 819 deformation and lower crustal flow in eastern Tibet, Science, 276(5313), 788-790. 820 Schärer, U., Zhang, L. S., and Tapponnier, P. (1994). Duration of strike-slip movements in large shear zones: the 821 Red River belt, China. Earth and Planetary Science Letters, 126(4), 379-397. 822 Schoenbohm, L. M., B. C. Burchfiel, and C. Liangzhong (2006), Propagation of surface uplift, lower crustal flow, 823 and Cenozoic tectonics of the southeast margin of the Tibetan Plateau, Geology, 34(10), 813-816.

- Shen, X., Y. Tian, D. Li, S. Qin, P. Vermeesch, and J. Schwanethal (2016), Oligocene-Early Miocene river incision
 near the first bend of the Yangze River: Insights from apatite (U-Th-Sm)/He thermochronology,
 Tectonophysics, 687, 223-231.
- Tang, M., J. Liu-Zeng, G. D. Hoke, Q. Xu, W. Wang, Z. Li, J. Zhang, and W. Wang (2017), Paleoelevation
 reconstruction of the Paleocene-Eocene Gonjo basin, SE-central Tibet, *Tectonophysics*, 712-713, 170-181.
- Tapponnier, P., G. Peltzer, A. Y. Le Dain, R. Armijo, and P. Cobbold (1982), Propagating extrusion tectonics in
 Asia: New insights from simple experiments with plasticine, *Geology*, 10(12), 611-616.
- Tapponnier, P., Z. Q. Xu, F. Roger, B. Meyer, N. Arnaud, G. Wittlinger, and Y. Jingsui (2001), Oblique stepwise
 rise and growth of the Tibet Plateau, *Science*, 294(5547), 1671.
- Tian, Y., B. P. Kohn, A. J. W. Gleadow, and S. Hu (2014), A thermochronological perspective on the morphotectonic
 evolution of the southeastern Tibetan Plateau, *Journal of Geophysical Research*, 119(1), 2013JB010429,
 doi:10.1002/2013jb010429.
- Tian, Y., B. P. Kohn, S. Hu, and A. J. W. Gleadow (2015), Synchronous fluvial response to surface uplift in the
 eastern Tibetan Plateau: Implications for crustal dynamics, *Geophysical Research Letters*, 42(1), doi:
 2014GL062383.
- Wang, J, and S. Huang (1988). Compilation of heat flow data in the continental area of China. *Scientia Geologica Sinica*, 2, 196-204.
- Wang, E., B. C. Burchfiel, L. H. Royden, L. Chen, J. Chen, W. Li, and Z. Chen (1998), Late Cenozoic Xianshuihe Xiaojiang, Red River, and Dali Fault Systems of Southwestern Sichuan and Central Yunnan, China, *Geological* Society of America Special Papers, 327, 1-108.
- Wang, E., E. Kirby, K. P. Furlong, M. van Soest, G. Xu, X. Shi, P. J. J. Kamp, and K. V. Hodges (2012a), Twophase growth of high topography in eastern Tibet during the Cenozoic, *Nature Geoscience*, 5(9), 640-645.
- Wang, S., X. Fang, D. Zheng, and E. Wang (2009), Initiation of slip along the Xianshuihe fault zone, eastern Tibet,
 constrained by K/Ar and fission-track ages, *International Geology Review*, 51(12), 1121-1131.
- Wang, S., G. Jiang, T. Xu, Y. Tian, D. Zheng, and X. Fang (2012b), The Jinhe-Qinghe fault-An inactive branch of
 the Xianshuihe-Xiaojiang fault zone, Eastern Tibet, *Tectonophysics*, 544-545, 93-102.
- Wilson, C. J. L., and A. P. Fowler (2011), Denudational response to surface uplift in east Tibet: Evidence from
 apatite fission-track thermochronology, *Geological Society of America Bulletin*, 123(9-10), 1966 -1987.
- Wissink, G. K., G. D. Hoke, C. N. Garzione, and J. Liu-Zeng (2016), Temporal and spatial patterns of sediment
 routing across the southeast margin of the Tibetan Plateau: Insights from detrital zircon, *Tectonics*, 35(11),
 2538-2563.
- Xu, G., and P. J. J. Kamp (2000), Tectonics and denudation adjacent to the Xianshuihe Fault, eastern Tibetan Plateau:
 Constraints from fission track thermochronology, *Journal of Geophysical Research*, 105(B8), 19231-19251.
- Yan, B., A. Lin, 2015. Systematic deflection and offset of the Yangtze River drainage system alongthe strike-slip
 Ganzi–Yushu–Xianshuihe Fault Zone, Tibetan Plateau. *Journal of Geodynamics*. 87, 13–25.
- Yang, Z., C. Shen, L. Ratschbacher, E. Enkelmann, R. Jonckheere, B. Wauschkuhn, and Y. Dong (2017), Sichuan
 Basin and beyond: Eastward foreland growth of the Tibetan Plateau from an integration of Late Cretaceous-
- Cenozoic fission track and (U-Th)/He ages of the eastern Tibetan Plateau, Qinling, and Daba Shan, *Journal of Geophysical Research*, 122(6), 4712-4740, doi:10.1002/2016JB013751.
- Zhang, B., J. Zhang, and D. Zhong (2010), Structure, kinematics and ages of transpression during strain-partitioning
 in the Chongshan shear zone, western Yunnan, China, *Journal of Structural Geology*, 32(4), 445-463.
- Zhang, B., J. Zhang, Z. Chang, X. Wang, F. Cai, and Q. Lai (2012), The Biluoxueshan transpressive deformation
 zone monitored by synkinematic plutons, around the Eastern Himalayan Syntaxis, *Tectonophysics*, 574-575,

867 158-180.

- Zhang, H., M. E. Oskin, J. Liu-Zeng, P. Zhang, P. W. Reiners, and P. Xiao (2016), Pulsed exhumation of interior
 eastern Tibet: Implications for relief generation mechanisms and the origin of high-elevation planation surfaces,
 Earth and Planetary Science Letters, 449, 176-185.
- Zhang, Y. Z., A. Replumaz, P. H. Leloup, G. C. Wang, M. Bernet, P. van der Beek, J. L. Paquette, and M. L.
 Chevalier (2017), Cooling history of the Gongga batholith: Implications for the Xianshuihe Fault and Miocene
 kinematics of SE Tibet, *Earth and Planetary Science Letters*, 465, 1-15.
- 874 Zhang, Y. Z., A. Replumaz, G. C. Wang, P. H. Leloup, C. c. Gautheron, M. Bernet, P. van der Beek, J. L. Paquette,
- A. Wang, K. X. Zhang, M. L. Chevalier, and H. B. Li (2015), Timing and rate of exhumation along the Litang
- fault system, implication for fault reorganization in Southeast Tibet, *Tectonics*, 34(6), 2014TC003671,
 doi:10.1002/2014tc003671.