

More than just refuelling: lengthy stopover and selection of departure weather by sandpipers prior to transoceanic and transcontinental flights

Sébastien Roques, David B. Lank, Emmanuelle Cam, Roger Pradel

▶ To cite this version:

Sébastien Roques, David B. Lank, Emmanuelle Cam, Roger Pradel. More than just refuelling: lengthy stopover and selection of departure weather by sandpipers prior to transoceanic and transcontinental flights. Ibis, inPress, 10.1111/ibi.12891 . hal-03010385

HAL Id: hal-03010385 https://hal.science/hal-03010385

Submitted on 24 Nov 2020

HAL is a multi-disciplinary open access archive for the deposit and dissemination of scientific research documents, whether they are published or not. The documents may come from teaching and research institutions in France or abroad, or from public or private research centers. L'archive ouverte pluridisciplinaire **HAL**, est destinée au dépôt et à la diffusion de documents scientifiques de niveau recherche, publiés ou non, émanant des établissements d'enseignement et de recherche français ou étrangers, des laboratoires publics ou privés.

2	
3	More Than Just Refuelling: Lengthy Stopover and Selection of
4	Departure Weather by Sandpipers Prior to Transoceanic and
5	Transcontinental Flights
6	
7	SÉBASTIEN ROQUES ^{1,2*} , DAVID B LANK ³ , EMMANUELLE CAM ^{2,4} , ROGER
8	$PRADEL^1$
9	
10	¹ CEFE, Univ Montpellier, CNRS, EPHE, IRD, Univ Paul-Valéry Montpellier 3, Montpellier,
11	France
12	² Laboratoire Évolution et Diversité Biologique, UMR 5174 (Université Paul Sabatier, CNRS,
13	IRD) Toulouse, France
14	³ Centre for Wildlife Ecology, Department of Biological Sciences, Simon Fraser University,
15	Burnaby, British Columbia, V5A 1S6, Canada
16	⁴ Univ Brest, CNRS, IRD, Ifremer, LEMAR, F-29280 Plouzané, France
17	
18	*Corresponding author
19	Email: se.roques@gmail.com
20	
21	Author contributions: SR helped to conceive the idea, did the analyses and drafted the
22	manuscript DBL conceived and designed the study, carried out the field work and critically
23	revised the manuscript. RP and EC helped to conceive the idea and revised the manuscript.
24	All authors gave final approval for publication.
25 26	
27	

Running title: Migratory sandpiper behaviour at stopover sites

28 The evolutionary and behavioural ecology of migratory birds has received much theoretical and 29 empirical attention. We contribute to this field by contrasting the weather at departure and 30 stopover durations of a long-distance migratory sandpiper prior to initiating lengthy 31 transoceanic versus transcontinental flights of potentially variable duration. Transoceanic flights provide few if any stopover options. We predicted that transoceanic migrants should 32 33 therefore be more selective of energetically favourable weather at departure and have longer 34 stopover durations prior to departing, using time as a surrogate for cumulative fuel acquisition, 35 than transcontinental migrants. We used recent advances in capture-recapture modelling to quantify how weather conditions, length of stay, including estimated residence time prior to 36 37 capture, and age class correlated with daily departure probabilities of Semipalmated Sandpipers (Calidris pusilla) at a coastal and an inland stopover site at comparable latitude. As expected, 38 departure probabilities from both sites were higher with increasing strength of tailwinds, and 39 40 the strength of this effect was larger for birds facing transoceanic versus transcontinental flights. 41 Cloud cover and temperature conditions at departure converged between sites at intermediate 42 values from different background distributions. Stopover durations at both sites were 43 substantially longer than needed if the birds were pursuing a simple tactic of arrive-fatten-leave 44 at the stopover site. We infer that both sites provided high levels of both food and safety relative to other stages in the birds' annual cycle, which favoured lengthy stopovers and subsequent use 45 46 of lengthy flights from both sites. Our study shows that recent advances of capture-recapture 47 models can provide additional resolution to studies of the migration strategies of birds and 48 refine our perspective on global patterns of migration routes and stopover decisions.

49

50 Keywords: stopover decisions, migration, capture-recapture, Bayesian analysis, barrier effect

52 Migratory birds make their biannual movements between breeding and non-breeding areas in a 53 series of flights. Selection will favour flight strategies that include 'hops skips or jumps', and variable stopover durations between flights (Schaub et al. 2008, Warnock 2010, Anderson et 54 55 al. 2019) that optimize fitness (Alerstam & Lindström 1990). Thus, birds' internal conditions and external situations when initiating flights should provide information about the nature of 56 selection during the subsequent migratory flight. As an extreme example, Bar-tailed Godwits 57 58 (Limosa lapponica baueri) departing on spectacular 6-9 day non-stop trans-Pacific Ocean 59 flights from Alaska to New Zealand carry fuel stores approximately equal to their airframe body mass and do so when stronger tailwinds are available (Gill et al. 2009). Ecologically, 60 61 sufficiently food-rich and safe staging sites must be available to permit selection favouring the 62 evolution of such flights (Lank et al. 2003, Ydenberg et al. 2007). But generally, theory shows 63 that the costs of transporting excess fuel trades off against flight distance (Alerstam & 64 Lindström 1990). Thus, most migration routes consist of multiple stopover sites where migrants 65 prepare for successive stages of their journeys. Different migration strategies occur among 66 species, among populations traversing different routes, between age classes and sexes, at 67 different sites in a sequential journey, and even among individuals within these groups (McKinnon et al. 2014, Deppe et al. 2015, Hua et al. 2017, Vansteelant et al. 2017). 68

69 The decision whether to depart from a stopover site at a particular time is understood to 70 be an evolved strategic decision rule conditioned proximately on internal state variables, 71 principally potential food acquisition rate and current fuel stores, and environmental factors, especially weather conditions. Fuel stores can limit maximum flight ranges, and departure 72 73 decisions are therefore often related to them (e.g. Schaub et al. 2008, Arizaga et al. 2011, 74 Schmaljohann & Eikenaar 2017). Assessing an individual's fuel and refuelling status usually 75 requires its physical capture and recapture, but changes in state following a captured bird's release are in most cases unmeasured (but see e.g. Schmaljohann et al. 2013). Fuelling rates 76

will vary largely as function of food abundance, predation danger, and seasonal time constraints
of the individual (e.g., Ydenberg & Hope 2019). A potentially useful alternative behavioural
metric that might index a bird's fuel status is the time the individual has spent at a stopover site,
hereafter "Time Since Arrival" (TSA) (Pledger *et al.* 2008, Roques *et al.* 2020). For migrants
following a classic model of stopover behaviour of 'arrive-fatten-depart', TSA could provide a
useful index of an individual's cumulative fuel acquisition and storage, and therefore be
predictive of its likelihood of departing from a site.

84 With respect to weather, wind strength and direction are strong general predictors of migratory flight initiation (Richardson 1978, 1990, Ma et al. 2011, Gill et al. 2014). Stronger 85 86 tailwinds enable birds to fly further and/or arrive at subsequent sites with larger energy stores, 87 while stronger headwinds have the opposite effect and thus are expected to delay departures from stopover sites (Butler et al. 1997, Åkesson & Hedenström 2000, Weber & Hedenström 88 89 2000, Grönroos et al. 2012). In addition, departure decisions have evolved with respect to 90 probable consequences further along the migration route and their potential carryover effects 91 on fitness consequences later in the birds' annual cycle (Alerstam & Lindström 1990, 92 Bednekoff & Houston 1994, Weber et al. 1998, Lank et al. 2003). For many northward migrants, intraspecific competition for nesting sites and/or mates means that fitness declines 93 94 with arrival dates; southward migrants are generally thought to be under less time pressure (e.g. 95 Yohannes et al. 2009), but may still face deadlines in subsequent parts of their annual cycle, 96 including the timing of post-migratory flight feather moult, when birds are more vulnerable to 97 depredation (Lank et al. 2003, Ydenberg & Hope 2019). These broader strategic considerations 98 may be invoked to account for otherwise enigmatic observations of shorter or longer times spent at migration stopovers. 99

In this study, we compared and contrasted the stopover departure decisions of southward
 migrating Semipalmated Sandpipers (*Calidris pusilla*) prior to initiating flights to non-breeding

102 sites in South America via either a transoceanic flight from a coastal stopover site or an overland 103 flight from an inland site (Fig. 1, Lank 1979, 1983, Gratto-Trevor et al. 2012, Brown et al. 104 2017). Since using a successful transoceanic route requires a lengthy flight, we expected a105 *priori* that migrants facing a transoceanic flight should (1) have stopover durations long enough 106 to obtain large fuel stores and (2) be highly selective about leaving in wind conditions that 107 would aid flight in the migratory direction. But what would inland birds do? Since birds leaving 108 the inland site have shorter flight range stopover options, they might leave after shorter stopover 109 durations with lower fuel stores and be somewhat less selective about the weather. Alerstam 110 (2001) proposed that "barrier effects" such as oceans should increase overall energetic cost and 111 danger relative to routes with stopover availabilities. In this case, all else being equal, inland 112 birds should adopt a lower energy and safer strategy, departing after shorter stopovers and 113 possibly being less selective about departure weather.

114 Alternatively, despite the potential availability of additional stopover sites en route, 115 making a lengthy flight might be the selected strategy from the perspective of the full annual 116 cycle, contingent on the relative refuelling rates and safety of alternative sites. In the context of 117 classical optimal migration theory (Alerstam & Lindström 1990), we ask whether birds 118 following the transcontinental route behave more like energy or time minimizers, compared 119 with coastal birds. Energy minimizers avoid the energetic cost of carrying excess fuel by 120 departing with lighter fuel loads after shorter stopover durations. Time minimizers achieve 121 faster overall migration speeds by carrying heavier fuel loads, despite higher energy 122 requirements overall. Our interpretation of the patterns seen also considers tradeoffs with 123 predation danger at stopover sites, a third dimention that interacts with and can alter predictions 124 from simplier time-versus-energy tradeoffs (e.g. Ydenberg & Hope 2019 and references 125 therein).

126 Adults and juvenile sandpipers were captured, marked, and resignted at a coastal and an 127 inland migratory stopover location. The age classes differ in that adults migrate about a month 128 ahead of juveniles and will undergo a post migratory wing moult, while juveniles will not. 129 Previous analyses of these data using simpler recapture models showed that birds remained at 130 both stopover sites for lengthy periods of time, declining at the end of the season (Lank 1983, 131 Hope 2011). Here, we estimated individual's Time Since Arrival using a capture-recapture analytical approach that incorporates probabilities of entry prior to first capture and marking 132 133 (Pledger et al. 2008, Lyons et al. 2016, Roques et al. 2020). TSA was used as a potential index 134 of cumulative fuel storage, under the classic assumption that stopover activity consists of 135 arrival, fuel storage at a given rate, and departure (Schmaljohann & Eikenaar 2017, Roques et 136 al. 2020. Daily probabilities of leaving were then modelled with respect to TSA and daily 137 weather conditions. We interpret the stopover and departure patterns found in the context of the 138 flight options available and apparently utilized at each site, and in the context of the migrants' 139 annual cycle.

140

141 **METHODS**

142 Study system

The study system consisted of one coastal and one inland migratory stopover area for 143 144 Semipalmated Sandpipers at comparable latitudes during southward migration (Fig. 1, Lank 145 1983). The coastal site was Kent Island, New Brunswick, Canada (44°35'N, 60°27'W), in the mouth of the strongly tidal Bay of Fundy. The inland site was the area around Sibley Lake, 146 147 North Dakota, United States of America (46°57'N, 99°43'W), which includes a mosaic of 148 shallow seasonal saline lakes. Both sites are intermediate stopovers situated between Arctic 149 breeding areas and South American wintering areas. Based on morphometrics, banding returns, 150 and subsequent tracking studies, birds at Kent Island likely originated at breeding grounds in

151 the central and eastern Canadian Arctic, may have previously staged along the shoreline of 152 James Bay, and were preparing for a transoceanic flight to northeastern South America (Lank 153 1979, 1983, Richardson 1979, Harrington & Morrison 1979, Morrison 1984, Gratto-Trevor et 154 al. 2012, Brown et al. 2017). Those at Sibley Lake were likely arriving from breeding grounds 155 in Alaska or the western Canadian Arctic, and departed heading towards the Caribbean and 156 northcentral or northwestern South America (Richardson & Gunn 1971, Lank 1979, 1983, 157 Gratto-Trevor et al. 2012). Adults pass through both areas in July and early August, and moult 158 flight feathers shortly after arrival on non-breeding grounds, while juveniles arrive through 159 August and into early September (Lank 1983, Lank et al. 2003). At both sites, birds acquire 160 substantial fuel for their next flight. A lean Semipalmated Sandpiper weighs ca. 20-22 g, but 161 many individuals at both sites nearly double this mass prior to departing on the next leg of their 162 journey (Lank 1983, Dunn et al. 1988).

163 Kent Island was monitored from 11 July-23 September 1977, and Sibley Lake from 13 164 July-27 September 1978. At each site, Semipalmated Sandpipers were captured almost daily 165 using mist-nets, and/or walk-in traps at Sibley Lake, individually marked with conspicuous 166 individually-coded wing-tags (Lank 1979) and released. Marked birds were subsequently 167 recaptured or resighted during daily surveys of the local areas. Kent Island resightings were 168 made exclusively on the intertidal mudflats surrounding the island; Sibley Lake resightings 169 occurred along the shore of saline Sibley Lake and adjacent wetlands. Further details on 170 capture, marking, and resighting effort are given in Lank (1979, 1983).

Birds initially landing at a site may not remain present to rest and refuel (i.e. actual 'stopover'; Warnock, 2010). Inclusion of 'transients' will usually bias low estimates of 'migratory' emigration rates (Bächler & Schaub 2007, Schaub *et al.* 2008). At Kent Island, 26% of birds marked were never reencountered, nor were 36% of those marked at Sibley Lake (Lank 1983). A initial analyses of this dataset in a methodological paper, showed that daily 176 survivorship estimates distinguishing first versus later captures of individuals provided better 177 model fits than ignoring a possible capture/transient effect (Brownie & Robson 1983). Local 178 population size may also have affected transience probability (Lank 1983). Since our interest 179 was on the effects of meteorology and length of stay on departure decisions, we analysed only 180 capture histories of individuals that were subsequently reencountered. The numbers of capture 181 histories included were: 928 at Kent Island, with 759 adults and 169 juveniles, resignted 4.5 182 times, on average; and 1073 at Sibley Lake, with 520 adults and 553 juveniles, resighted 5.3 183 times on average.

184

185 Weather variables

To describe how meteorological conditions relate to the departure decisions of sandpipers, we 186 187 chose four weather covariates, measured daily at sunset, when most migratory departures 188 occurred (Richardson & Gunn 1971, Richardson 1977, Lank 1989). Based on earlier analyses 189 of this data set and other information on the timing of migratory departures (Lank 1983, 1989), 190 our metric for wind was the 24-hour-trend in the strength of the tailwind-headwind component 191 of wind direction (hereafter 'wind'), which was the wind metric most predictive of departure 192 decision. Radar studies and direct observations show that at that season shorebird migration in 193 both regions occurs in along a northwest towards southeast axis (Fig. 1, Richardson & Gunn 194 1971, Lank 1979, Richardson 1979, Lank 1983), which we therefore defined as the expected 195 migratory direction. The wind effect value at sunset was calculated as follows:

196

$$Wind = V * \cos(\alpha - 45)$$

197 where V is wind speed (in m/s) and α the direction where the wind comes from, in °. 198 Subracting 45° from the wind direction creates a vector with positive values for tailwinds 199 blowing from the northwest towards the southeast, the migratory direction. The 24-hour-trend 200 in wind was calculated as the vector's value each day minus that of the previous day. Thus positive values indicated that tailwinds were getting stronger, and negative values that they
were becoming weaker. Additional meteorological variables modeled were: temperature (°C),
percent cloud cover and relative humidity, measured at sunset.

204 Collinearity between weather covariates can lead to erroneous conclusions about the 205 effect of particular focal weather covariates. We tested for collinearity between the weather 206 covariates and found some significantly correlated, but not with high correlation coefficients 207 (Lank 1983). Nonetheless, to characterize the weather patterns with respect to synoptically 208 covarying meteorological conditions, we ran a Principal Component Analysis on the 4 209 meteorological variables pooled across both sites, which clearly distinguished two axes 210 explaining 80% of the variation (Fig. 2, see Table S3 for details). We modelled departure 211 probability with respect to both individual variables and the first two PCs.

212

213 Statistical analyses of mark-recapture data

214 We used a Bayesian, state-space formulation of an open population capture-recapture model

that incorporates entry probabilities to a sampling area (Pledger *et al.* 2009, Lyons *et al.*

216 2016). This formulation allows modelling both birds' arrival at and departure from the

217 stopover site. The parameters of the model are:

218 ϕ_t Probability of departure from sampling area between the sampling occasions t and t+1

219 η_t Probability of arriving at the stopover area at sampling occasion *t* given that the individual 220 was not there before

221 p_t Probability of physical capture at the sampling occasion *t* given the individual has arrived 222 but not yet departed

223 $psight_t$ Probability of visual recapture (encounter) at the sampling occasion t given the 224 individual has been captured and marked (wing-tagged) but has not yet departed

This formulation contains one submodel for the state process (states are "not yet arrived", 225 226 "present in the stopover site", "departed"), and one submodel for the observations encoded in 227 the individual capture histories. The observation process is conditional on the current state. For 228 each individual capture history h_i , there is a true state history accounted for by the vector z_i . This vector of binary state variables describes if an individual *i* is present, $z_{i,t} = 1$, or not, $z_{i,t} =$ 229 0, in the stopover area on day t. In our study, individuals can be physically captured or simply 230 231 visually resignted, thus we separated the physical capture probability from the resignting probability, noted respectively as p and psight. Birds can also be captured and resighted during 232 233 the same sampling occasion. To deal with this, we used a multi-state formulation of the observation process. Consequently, in an individual capture history, we distinguished four 234 235 potential events (Pradel 2005) denoted as 0: not seen, 1: physically captured, 2: resighted, 3: 236 physically captured and resignted during the same occasion. This resulted in the following observation matrix $\theta_{i,t}$ that applies to an individual present: 237

238
$$\begin{bmatrix} 1 - p_t - psight_t + (p_t * psight_t) \\ p_t * (1 - psight_t) \\ psight_t * (1 - p_t) \\ p_t * psight_t \end{bmatrix}$$

239

For an individual *i* that has not yet entered the stopover area or has left it $(z_{i,t} = 0)$, $h_{i,t} =$ 0 with probability equal to 1. This formulation allows us to estimate the time since arrival (TSA) for each individual. This covariate is a non-observable variable that can be computed with the sum of the true states $z_{i,t}$ up to time *t*, and represents the time of presence of the individual *i* at time *t* in the stopover area:

245
$$TSA_{i,t} = \sum_{s=1}^{t-1} z_{i,s}$$
(1)

The state vector z_i . also allows us to use a new formulation of the stopover duration described in Lyons et al. (2016). We computed the mean stopover duration (in days) as follows:

$$SOD = \frac{\sum_i \sum_t z_{i,t}}{n}$$
(2)

where *n* is the number of individuals and $z_{i,t}$ the true state variable (which defines if an individual *i* was present or not at the stopover area on day *t*). Juvenile individuals arrive later in the season at the stopover area. Thus, the entry probability (η_t) was modelled as age and time-dependent.

The probability of departure from the site between two days was written as a function of all previously defined weather covariates and TSA, with a slope to be estimated for each covariate. When the slope for an effect had a 95% confidence interval that did not include 0, the effect was considered statistically significant (Kéry & Schaub 2011).

Using the logit link, the probability of departure from the stopover area between t and t + 1was formulated as:

260
$$Logit(\phi_t) = a + \beta_{age} * TSA_t + \beta * Cov_t$$
(3)

261 Where *a* is the intercept, β_{age} the age specific TSA effect to estimate, Cov_t is the weather 262 covariate and β the associated slope to estimate.

263 To incorporate potential effects of meteorological variables, we first ran one model for each264 site with the two PC axes as covariates as follows:

265
$$Logit(\phi_t) = a + \beta_{age} * TSA_t + \beta_1 * PC1_t + \beta_2 * PC2_t$$
(4)

Then, to test effects of each weather covariate, we ran one model for each weather covariate for each site according to formula (3) to avoid collinearity problem (Harrison *et al.* 2018). This resulted into 8 different slope values for each weather covariate for each site (Table 2).

Analyses were performed with JAGS (Hornik *et al.* 2003) using R version 3.6.1 (R Development Core Team 3.0.1. 2013). Models were run with 120,000 iterations with noninformative priors, and we checked chain mixing and the convergence (Kéry & Schaub 2011). The JAGS code is available in Appendix S2.

273

274 **RESULTS**

275 Stopover duration, time since arrival, and recapture probability

276 The mean stopover duration estimates were 9–10 days longer at Kent Island than at Sibley

277 Lake, being 42.0 versus 33.7 days, respectively, but the CIs are wide for both estimates (Table

278 1 and Fig. 3). At Kent Island, the stopover durations of adults appear shorter than that of

juveniles, being 40.0 versus 51.2 respectively, again with large CIs, but quite similar at Sibley

Lake, averaging 32.8 versus 34.5 days (Table 1 and Fig. 3).

281 The probability of departure increased for all classes of individuals as their residency times

increased. The coefficients of the TSA effects were significant and estimated with a high

precision at both sites (see the 95% CI Table 2). The strongest TSA estimated effect was for

adults at Kent Island, with a 0.13 estimated slope on the logit scale. Kent Island juveniles had

estimates, of 0.09, close to values at Sibley Lake of 0.08 for adults and 0.09 for juveniles,

with overlapping 95% CIs (Table 2). Controlling for weather covariates, departure

probabilities remained below ca. 0.1 for over 30 days since initial arrival (Figures 4C and

288 4D).

289 The physical recapture probability p was similar between the two sites (Kent Island: 290 0.03, Sibley Lake: 0.04), but the resignting probability *psight* was lower at Kent Island than at 291 Sibley Lake (0.14 and 0.22, respectively, Table 1).

292

311

293 **Weather Covariate Effects**

294 The first two principle component dimensions accounted for 52% and 29%, respectively, of the 295 total variances of the four meteorological variables (Table S3). PC1 captured covariation in temperature, humidity and cloud cover (Fig. 2A, Table S3), patterns of which clearly differed 296 297 between sites (Fig. 2B, Table S1). Mean values of PC1 were -0.8 ± 1.3 at Kent Island and 0.8 298 \pm 1.1 at Sibley Lake (Table S3). Kent Island had the cooler, more humid and cloudier conditions 299 expected from a marine site, contrasting with warmer and drier inland conditions at Sibley Lake 300 (Fig. 2B). PC2 largely captured the independent variation in 24-hour wind trend (Fig. 2A), 301 which ranged similarly between favourable and unfavourable conditions at both sites (Fig. 2B). 302 Mean values of PC2 were -0.2 ± 1.2 and 0.2 ± 0.9 at Kent Island, and Sibley Lake, respectively. 303 In univariate models of each weather covariate at each site, the coefficient for 24-hour 304 trend in headwind effect was positive at both sites (Table 2). Strengthening winds from the 305 northwest, defined as tailwinds, increased the probability of leaving the stopover area between 306 t and t+1. The magnitude of the effect was 0.77 at Kent Island, larger than 0.39 at Sibley Lake, 307 with marginally overlapping 95% CIs. Each of the other weather covariates tested also had 308 significant univariate relationships with the probability of departing from the stopover site. At 309 both sites, lower humidity, was associated with higher departure probabilities. However, the 310 relationships with temperature and cloud cover differed in direction between sites. At Kent Island, where the weather was generally cooler and cloudier (Fig 2B), birds were more likely

312 to leave under warmer and clearer skies. In contrast, at Sibley Lake, where warmer and clearer 313 conditions prevailed, birds were more likely to leave in colder and cloudier local weather. These opposite trends produce some convergence of temperature and cloud cover conditions atintermediate values from both sites.

PC1, primarily capturing variation in temperature, humidity and cloud cover (Fig. 1A), 316 317 had a significant negative effect on departure probability at Kent Island, but not at Sibley Lake 318 (Table 2, Fig. 4A). Negative values on PC1 represent strengthening tailwinds, since the correlation between PC1 and wind is 0.-20 (Table S3). The effect of PC1 appears larger at Kent 319 320 Island than at Sibley Lake; the CIs overlap, but that at Kent Island does not overlap zero. PC2, 321 associated strongly with the independent variation in 24 hour wind (Fig. 2, Fig 4B, Table S3), 322 had no significant effect at either site, thus most of the variation responsible for the univariate 323 relationship with wind must have been represented through covariation in PC1. The 324 environmental conditions correlating with departure are the ones that maximize the component 325 β 1*PC1 + β 2*PC2, corresponding to the direction (β 1, β 2) on plane 1,2 of the PCA. The 326 intensity of their effects are reflected by the length of the site-specific vectors shown in Fig. 2A 327 for each site.

328

329 **DISCUSSION**

330 We estimated the stopover durations, effects of Time Since Arrival and meteorological 331 conditions on the daily departure probabilities of Semipalmated Sandpipers from stopover sites 332 during southeastward migratory journeys. Birds at Kent Island, New Brunswick were preparing 333 for a lengthy transoceanic flight, while those at Sibley Lake, North Dakota, were preparing for 334 overland flights of unknown lengths. We proposed that contrasting the stopover durations and 335 departure behaviour of migrants from the sites would provide information about the migratory 336 strategies of comparable sandpiper populations when the migratory routes did or did not provide 337 access to intermediate downstream stopover sites. At both sites, birds departed with favourable winds, and had lengthy stopover durations for most of the season, suggesting preparation for 338

339 lengthy migratory flights even when intermediate sites were available. However, birds at both 340 sites stayed substantially longer than necessary to simply refuel and continue migratory 341 journeys, suggesting that in the context of the birds' annual cycles, being at each of these 342 locations at those seasons had high fitness value. There were, however, quantitative differences 343 between migrants' behaviour at the two sites. Birds at Kent Island had somewhat greater 344 selectivity with respect to wind conditions at departure, and adults at that site had longer stays 345 than juveniles or birds at Sibley Island. Below, we interpret the patterns found as adjustment of 346 migratory strategy related to the differences in the downstream stopover options of each 347 migratory route, within the context of the birds' annual cycles.

348

Weather effects

350 At both sites, birds had higher probabilities of initiating migratory flight after tailwinds had 351 been strengthening for the past 24 hours. Departure with stronger tailwinds is expected on first 352 principles and from previous studies (Table 1, Richardson & Gunn 1971, Richardson 1978, 353 1979, 1990, Alerstam 1990, Weber et al. 1998, Åkesson & Hedenström 2000, Loonstra et al. 354 2019). Surface winds assisting southeastwardly flight were blowing when migratory departures were directly observed (Fig 1B). From a synoptic weather point of view, as expected, 355 356 sandpipers from both sites thus do depart on days with tailwinds, reducing cost of flight per 357 kilometre travelled (Tsvey et al. 2007, Arizaga et al. 2011, Ma et al. 2011, Grönroos et al. 2012, 358 Dossman et al. 2016).

We predicted that birds facing transoceanic flight would show greater selectivity in departure conditions than those facing transcontinental flight, and indeed, the effect size of change in headwind component was stronger at Kent Island than at Sibley Lake. Kent Island birds also showed stronger relationships with the integrated measures of meteorological covariation than the birds at Sibley Lake. Although the background weather regimes differed

364 with respect to temperature, cloud cover and humidity, they were similarly variable in terms of 365 the general distributions of favourable winds (Fig. 2). In the current study, favourable weather 366 for migration occurred at fairly regular 4–5 day intervals at both sites throughout the migration 367 season, with regular passage of cyclonic and anticyclonic weather systems, and the patterns in 368 the specific years studied were typical of longer term weather regimes (Lank 1983). Thus, 369 systematic differences in meteorological migration opportunities do not account for differences 370 in selectivity between sites. Greater selectivity for wind assistance can trade-off against speed 371 of migration; McCabe et al. (2018), argued that in general, time minimizers might be less 372 selective because of fitness decreases associated with waiting for favourable weather 373 conditions. In our cases, however the lengthy stopover durations shown by both of our 374 migratory populations indicate that neither were time minimizers during much of the season 375 (see below), and both populations selected tailwinds for departure.

Despite lower values of humidity in general at Sibley Lake (Fig. 2), the relationship between relative humidity and departure probability was negative at both sites. This is sensible in a synoptic sense, since northwesterly winds at both sites would likely bring in drier air. This effect may reflect a direct effect of rain, but also the fact that more humid air increases the cost of flight and decreases visibility (Åkesson *et al.* 2001). Similar effects have been found in other situations (Åkesson *et al.* 2001, Deppe *et al.* 2015, Roques *et al.* 2020), such as passerines selecting nights with lower humidity to cross the Gulf of Mexico (Deppe *et al.* 2015).

The direction of temperature and cloud cover effects were opposite at the two sites. Sandpipers were more likely to leave Kent Island with higher than average temperatures and less cloud cover for that site, while those at Sibley Lake left with lower than average temperatures and greater cloud cover for the site. Since Kent was generally cooler and cloudier than Sibley Lake (Fig. 2), this pattern produces a convergence of departure conditions between sites under intermediate conditions of both variables. Greater cloud cover decreases the visibility of the sky, and since migratory birds use the stars for the orientation (Wiltschko &
Wiltschko 1988), including Semipalmated Sandpipers (Lank 1973), dense cloud cover could
present initial navigational difficulties. Low cloud cover in particular may have a strong
negative impact on the probability of departing from a stopover area, while high altitude clouds
will have little effect (Martin 1990, Koistinen 2000).

PC1, which was strongly and approximately evenly weighted by humidity, cloud cover, and temperature, captured most of the covariation in departure probability from both stopover sites. Despite being heavily weighted by tailwind trend, PC2 was not strongly related to departure probability, although it may have been more so at Kent Island than at Sibley Lake. This means that most of the univariate relationship between departure probability and wind trend had been captured by PC1 through covariation between wind and the other variables (Table S2).

401

402 Modelling Considerations

The stopover durations estimated in this study incorporate estimates of entry probabilities to a sampling area prior to first capture. They are thus longer than the minimum lengths of stay (marking to last sighting) presented by Lank (1983), the conditional residence times estimated from Lank's data by Hope *et al.* (2011), and the minimum lengths of stay found in a separate study on the coast of Maine (Dunn et al. 1988). Including time prior to capture should make the values estimated in the current study more realistic.

Lank (1983, unpublished analyses) tested for relationships between daily emigration rates and prevailing daily weather conditions, using emigration rates estimated using a simpler capture-recapture model (Brownie & Robson 1983). The emigration rate-meteorology relationships in that study were weaker than those shown here (Table 2), suggesting that the approach taken in the current study provided more useful estimates. Lank (1983) speculated

that permanent local dispersal may have partially obscured relationships between the 414 415 emigration rates and actual migratory departure probability, which also applies to our current 416 analysis (Bächler & Schaub 2007, Schmaljohann & Eikenaar 2017). Our study provided some 417 perspective on the local dispersal issue by distinguishing between physical and visual recapture 418 events in the modelling process. The sites had similar physical recapture rates, but visual 419 reencounter rate was lower at Kent Island than at Sibley Lake (Table 2). Regular surveys at 420 Kent Island were restricted to birds visible from the island itself; small numbers of ad hoc 421 sightings of wing tagged birds by local bird watchers at nearby sites were not included in the 422 capture history. In contrast, regular surveys were made at additional waterbodies near Sibley 423 Lake when these sites were used by birds as a function of changing rainfall conditions. The 424 higher visual reencounter rate at Sibley Lake likely reflects the observers' greater ability to 425 track local movements of birds at that stopover site. Separate parameterization of physical and 426 visual reencounters thus added precision and highlighted sampling patterns between sites and 427 data sources. We conclude from this that the potential effects of local dispersal would have 428 weakened relationships with meteorological variables more at Kent Island than at Sibley Lake. 429 If so, our conclusion of greater selectivity in departure weather at Kent Island is conservative.

430

431 Lengthy Stopover Durations

As argued in the introduction, preparing for a non-stop transoceanic flight rather than an overland flight should favour the acquisition of larger fuel stores, since the latter provides opportunities for shorter flights from the stopover sites. Consistent with our prediction, estimated stopover durations were ca. 10–15 days longer prior to transoceanic relative to transcontinental flights for adults and juveniles, respectively (Table 1, Fig.3). Further, the samples of birds captured and tagged at Kent Island averaged 3.4 g. heavier than those caught at Sibley Lake (33.0 versus 29.6 g, Lank (1983)). We motivated this study in part by suggesting that stopover duration might be a useful index of cumulative refuelling that could be estimated without recapturing marked individuals, assuming a classical model of stopover behaviour as 'arrive-fatten-depart'. As expected under this model, the effects of estimated Time Since Arrival were positive and predictive of departure probabilities. Rapid refuelling often has been found at stopover sites, and the TSA approach used here should work best in analyses of such situations, namely for time-minimizing migrants whose stopover behaviour fits (Alerstam & Lindström 1990).

446 Despite the utility of TSA as a predictor of departures in our study, the stopover 447 durations of most sandpipers at both sites are substantially longer than those expected if the 448 stopover behaviour of these migrants was a good fit with the classical model. The model 449 coefficients for TSA were small and quite similar at both sites (Table 2). Also, the departure 450 probability curves as a function of TSA are low and nearly flat for the first 30 days (Fig. 4C 451 and 4D). Lank (1983) provided information on the arrival mass, fattening rate, and departure 452 masses at each site, inferred by comparing the masses of the daily samples of sandpipers caught 453 throughout the season, and on successive days when weather was or was not favourable for 454 southeastward migration. Lank estimated that departure masses from Sibley Lake were only about 2 g less than those from Kent Island (e.g. 16 vs. 18 g on birds with lean masses of 20-22 455 g). Thus, despite the availability of stopover opportunities en route, the transcontinental 456 457 migrants were also preparing for lengthy flights.

At Kent Island, Lank (1983) estimated that adults arrived with an average of 5–6 g of fuel. Some, identified by colour-dyed breasts, had previously staged further north along the east coast of James Bay. Juveniles arrived at Kent Island lighter than adults. At Sibley Lake, many birds of both ages arrived with little or no fuel stores, potentially having flown directly from western Nearctic breeding grounds. Lank estimated fattening rates of up to 2.5 g/day at Kent Island and 1.5 g/day at Sibley Lake. The rate for Kent Island is high relative to those estimated

for shorebirds at other sites (Alerstam & Lindström 1990, Anderson et al. 2019). But even at a 464 465 lower rate, birds arriving completely lean at both sites could have added the 20–24 g of fuel 466 needed to support maximal transoceanic or trans-continental flights in ca. 15 days, far fewer 467 than their estimated mean stopover durations of 40.0 and 51.2 d for adults and juveniles at Kent 468 Island, respectively, and 33.7 and 32.8 d at Sibley Lake (Table 1). If birds fit the classic model, 469 we would expect clear inverse relationships between mass at capture and subsequent length of 470 stay, as has indeed been found in many other situations (e.g. Schaub et al. 2008). No such 471 relationship occurred at either Kent Island or Sibley Lake (Lank 1983), or at Dunn et al.'s 472 (1988) coastal site. Since favourable departure weather occurs at regular 4-5 day intervals 473 (Lank 1983, see above), waiting for favourable departure conditions (e.g. McCabe et al. 2018) 474 would not add more than a few days to stopover durations. None of the sandpipers captured at 475 these sites in our study was moulting, which can explain lengthy stays at stopover sites (Jehl 476 1990). We conclude that for most of the season the sandpipers at both sites were not in a hurry 477 to undertake their next, lengthy, migratory flight. At James Bay, a major stopover site for central and eastern migrants further north, the relationship between length of stay and fuel loads at 478 479 capture for Semipalmated Sandpipers and other shorebirds was actually positive early in the 480 season, but did become negative towards the end (Anderson et al. 2019). This finding also 481 points towards a relatively leisurely southward migration schedule.

482

483 Life History Perspectives

Why were stopover durations so long at both sites, despite the apparent availability of food
resources and favourable weather for departures at regular intervals? Answering this question
requires taking a life history perspective, including migrants' age and prospects at subsequent
stages of their annual cycles (Bednekoff & Houston 1994, Weber *et al.* 1998, Houston 1998,
Weber *et al.* 1999).

489 Adults had shorter stopover durations than juveniles (Fig. 3). If we assume that at both 490 age classes were preparing for similar migratory flights, the shorter duration for adults could 491 indicate that their refuelling rate was higher, and/or reflect their arrival at Kent Island with 492 higher fat stores, which did occur. Lank (1983) concluded that adults and juveniles present 493 concurrently at Kent Island had similar daily mass increases. In addition, at Kent Island, adults 494 may have been more likely than juveniles to be preparing for a direct transoceanic flight. In 495 both Lank's (1983) and Dunn et al. (1988)'s studies, fewer juveniles than would be expected 496 demographically utilized the coastal stopover sites. There is evidence that juvenile 497 Semipalmated Sandpipers generally make shorter transoceanic flights by leaving from sites 498 further south, possibly after first moving southwesterly down the Atlantic coast (Harrington & 499 Morrison 1979, Anderson et al. 2019: their supplementary Fig. 3). Thus, adults had shorter 500 lengths of stay despite being more likely to be preparing for a longer journey. In conclusion, as 501 argued above, since none of these birds were fattening as rapidly as possible, stopover duration 502 and fuel levels were to a considerable extent decoupled for these birds. Thus, we will look for 503 alternative explanations for lengthy stopovers.

504 Lank et al. (2003) argued that the evolution of migratory routes involving lengthy 505 migratory flights depends not only on the existence of staging sites with sufficient food to fuel 506 flights, but also, critically, low predation danger at such sites, since birds become quite 507 vulnerable when carrying stores needed to fuel such flights. Schedules of migrating falcons 508 may thus influence both the timing and routes of migration, including Semipalmated Sandpipers 509 in particular (Lank et al. 2003, Ydenberg et al. 2007). Models of migration's role within annual 510 cycles stress the importance of date in the season, usually with fitness penalties for late arrivals 511 (e.g. Weber et al. 1998). For southward migrating Semipalmated Sandpipers, Lank et al. (2003) 512 argued that adults face stronger seasonal deadlines than juveniles to arrive at their non-breeding 513 grounds by a given date, in order to mitigate the increased vulnerability they experience during 514 post-migratory wing moult to later-migrating avian predators. Since juveniles do not replace 515 their feathers immediately on arrival, adults should put a higher priority on earlier arrivals on 516 moulting sites further south, and thus have shorter stopover durations particularly later in the 517 season. Hope et al. (2011) showed that conditional residency times calculated from this dataset 518 were truncated at the end of the season, coinciding with the approach of migrant Peregrine 519 Falcons (*Falco peregrinus*) towards the stopover sites.

520 When the observations reported here were made in the late 1970s, falcon populations 521 were in fact relatively low, due to residual effects from the extensive use of DDT, and during 522 the migratory seasons both sites were quite safe with respect to avian predators (Ydenberg et 523 al. 2017). No attacks from falcons were observed at Kent Island. At Sibley Lake, only a few 524 observations of Prairie Falcons (Falco mexicanus) and resident Short-eared Owls (Asio 525 flammeus) attacking sandpipers were made (Lank 1979). Although proximate disturbance and 526 danger was lacking, from an evolutionary sense, the predictable seasonal pattern of increasing 527 danger may indeed have influenced birds' departure decisions towards the end of the season 528 (Lank et al. 2003, Hope et al. 2011, Ydenberg & Hope 2019), but for much of the time there 529 was little direct threat.

We infer that during most of the season, both these sites provided quite favourable habitat for Semipalmated Sandpipers, making these ideal places to stage on migration (Pomeroy *et al.* 2008), or indeed to allocate time to, broadly considered in the context of the full annual cycle.

534

535 Conclusions

536 Migratory populations of the same species of sandpipers traversing different migration routes 537 had different relationships between departure probabilities with respect to time present at the 538 site and meteorological variables. The open population capture-recapture model we used 539 incorporates entry probabilities to a sampling area and provided novel estimates of stopover 540 durations and departure probabilities. As expected, strong tailwinds favoured migratory 541 departures, somewhat more strongly along a route where birds were initiating a non-stop 542 transoceanic flight compared with a transcontinental flight that allowed for stopovers at shorter 543 distances. However, stopover durations were lengthy at both sites studied, suggesting that birds 544 were not simply arriving, refuelling, and leaving as quickly as possible. Time since arrival was nonetheless predictive of departure, despite likely violations in this case of seasonal 545 546 homogeneity in departure probability, an underlying assumption of the modelling approach. 547 We recommend the further application of this approach, particularly for time minimizing 548 migrants, combined with counts if available (Lyons et al. 2016, Lok et al. 2019) towards the 549 analysis of migratory stopover and departure probabilities.

550

Data collection by DBL was supported by NSF grants BNS-7518905 and 7813016 to Stephen T Emlen and
William T Keeton. DBL thanks Stephen Emlen for his input and patience with respect to publication of this work.
Emmanuelle Cam was supported by the French Laboratory of Excellence project "TULIP" (ANR-10-LABX-41;
ANR-11-IDEX-0002-02). We thank three anonymous reviewers, Associate Editor and Editor for their helpful
comments.

556

557 DATA AVAILABILITY STATEMENT

558 All data used here are available on the personal correspondence author github account.

559

560 **REFERENCES**

- 561 Åkesson, S. & Hedenström, A. 2000. Wind selectivity of migratory flight departures in
 562 birds. *Behav. Ecol. Sociobiol.* 47: 140–144.
- 563 Åkesson, S., Walinder, G., Karlsson, L., & Ehnbom, S. 2001. Reed warbler orientation:

- 564 initiation of nocturnal migratory flights in relation to visibility of celestial cues at dusk.
- 565 *Anim. Behav.* **61**: 181-189.
- 566 Alerstam, T. 1990. *Bird migration*. Cambridge: Cambridge University Press.
- 567 Alerstam, T. & Lindström, Å. 1990. Optimal bird migration: The relative importance of
- time, energy, and safety. In: Gwinner, E. (ed) *Bird Migration:* 331–351. Berlin: Springer
 Verlag.
- 570 Alerstam, T. 2001. Detours in bird migration. J. Theor. Biol. 209(3), 319-331.
- 571 Anderson, A.M., Duijns, S., Smith, P.A., Friis, C. & Nol, E. 2019. Migration distance and
- 572 body condition influence shorebird migration strategies and stopover decisions during
- southbound migration. *Front. Ecol. Evol.* **7**: 251.
- Arizaga, J., Belda, E.J. & Barba, E. 2011. Effect of fuel load, date, rain and wind on
 departure decisions of a migratory passerine. *J. Ornithol.* 152: 991–999.
- 576 Bächler, E. & Schaub, M. 2007. The effects of permanent local emigration and encounter
- 577 technique on stopover duration estimates as revealed by telemetry and mark-recapture.
- 578 *Condor* **109**: 142–154.
- **Baschelet, E.** 1981. Circular Statistics in Biology. London: Academic Press.
- 580 Bednekoff, P.A. & Houston, A.I. 1994. Dynamic models of mass-dependent predation, risk-
- sensitive foraging, and premigratory fattening in birds. *Ecology* **75**: 1131–1140.
- 582 Brown, S., Gratto-Trevor, C., Porter, R., Weiser, E.L., Mizrahi, D., Bentzen, R.,
- 583 Boldenow, M., Clay, R., Freeman, S., Giroux, M.-A., Kwon, E., Lank, D.B.,
- 584 Lecomte, N., Liebezeit, J., Loverti, V., Rausch, J., Sandercock, B.K., Schulte, S.,
- 585 Smith, P., Taylor, A., Winn, B., Yezerinac, S. & Lanctot, R.B. 2017. Migratory
- 586 connectivity of Semipalmated Sandpipers and implications for conservation. *Condor*
- **587 119**: 207–224.
- 588 Brownie, C. & Robson, D.S. 1983. Estimation of time-specific survival rates from tag-

589	resighting samples: A generalization of the Jolly-Seber Model. <i>Biometrics</i> 39 : 437.
590	Butler, R.W., Williams, T.D., Warnock, N. & Bishop, M.A. 1997. Wind assistance: A
591	requirement for migration of shorebirds? Auk 114: 456–466.
592	Deppe, J.L., Ward, M.P., Bolus, R.T., Diehl, R.H., Celis-Murillo, A., Zenzal, T.J.,
593	Moore, F.R., Benson, T.J., Smolinsky, J.A., Schofield, L.N., Enstrom, D.A., Paxton,
594	E.H., Bohrer, G., Beveroth, T.A., Raim, A., Obringer, R.L., Delaney, D. & Cochran,
595	W.W. 2015. Fat, weather, and date affect migratory songbirds' departure decisions,
596	routes, and time it takes to cross the Gulf of Mexico. Proc. Natl. Acad. Sci. 112: E6331-
597	E6338.
598	Dossman, B.C., Mitchell, G.W., Norris, D.R., Taylor, P.D., Guglielmo, C.G., Matthews,
599	S.N. & Rodewald, P.G. 2016. The effects of wind and fuel stores on stopover departure
600	behavior across a migratory barrier. Behav. Ecol. 27: 567–574.
601	Dunn, P.O., May, T.A., McCollough, M.A. & Howe, M.A. 1988. Length of stay and fat
602	content of migrant Semipalmated Sandpipers in eastern Maine. Condor 90: 824-835.
603	Gill, R.E., Douglas, D.C., Handel, C.M., Tibbitts, T.L., Hufford, G. & Piersma, T. 2014.
604	Hemispheric-scale wind selection facilitates bar-tailed godwit circum-migration of the
605	Pacific. Anim. Behav. 90: 117–130.
606	Gill, R.E., Tibbitts, T.L., Douglas, D.C., Handel, C.M., Mulcahy, D.M., Gottschalck,
607	J.C., Warnock, N., McCaffery, B.J., Battley, P.F. & Piersma, T. 2009. Extreme
608	endurance flights by landbirds crossing the Pacific Ocean: Ecological corridor rather
609	than barrier? Proc. R. Soc. Lond. B. 276: 447-457.
610	Gratto-Trevor, C., Morrison, R.I.G., Mizrahi, D., Lank, D.B., Hicklin, P. & Spaans,
611	A.L. 2012. Migratory connectivity of Semipalmated Sandpipers: Winter distribution and
612	migration routes of breeding populations. Waterbirds 35: 83–95.
613	Grönroos, J., Green, M. & Alerstam, T. 2012. To fly or not to fly depending on winds:

- 614 shorebird migration in different seasonal wind regimes. *Anim. Behav.* 83: 1449–1457.
- Harrington, B.A. & Morrison, R.I.G. 1979. Semiplamated Sandpiper migration in North
 America. *Stud. Avian Biol.* 2: 83–100.
- 617 Harrison, X.A., Donaldson, L., Correa-Cano, M.E., Evans, J., Fisher, D.N., Goodwin,
- 618 C.E.D., Robinson, B.S., Hodgson, D.J. & Inger, R. 2018. A brief introduction to
- 619 mixed effects modelling and multi-model inference in ecology. *PeerJ* 2018.
- 620 Hope, D.D., Lank, D.B., Smith, B.D. & Ydenberg, R.C. 2011. Migration of two calidrid
- 621 sandpiper species on the predator landscape: How stopover time and hence migration
- speed vary with geographical proximity to danger. J. Avian Biol. 42: 522–529.
- 623 Hornik, K., Leisch, F., Zeileis, A. & Plummer, M. 2003. JAGS: A program for analysis of
- 624 Bayesian graphical models using Gibbs sampling. Available at:
- 625 http://www.ci.tuwien.ac.at/Conferences/DSC-2003/.
- Houston, A.I. 1998. Models of optimal avian migration: state, time and predation. *J. Avian Biol.* 29: 395–404..
- 628 Hua, N., Åkesson, S., Zhou, Q., Ma, Z. 2017. Springtime migratory restlessness and
- 629 departure orientation of Great Knots (*Calidris tenuirostris*) in the south compared to the
- 630 north Yellow Sea. Avian Res. 8, 20 (2017). https://doi.org/10.1186/s40657-017-0078-1
- **Jehl, J.R.** 1990. Aspects of the molt migration. In: Gwinner, E. (ed) *Bird Migration*: 102–
- 632 113. Berlin: Springer Verlag.
- Kéry, M. & Schaub, M. 2011. Bayesian population analysis using WinBUGS: A hierarchical
 perspective. 1–554.
- Koistinen, J. 2000. Bird migration patterns on weather radars. *Phys. Chem. Earth, Part B Hydrol. Ocean. Atmos.* 25: 1185–1193.
- 637 Lank, D. 1989. Why fly by night? Inferences from tidally-induced migratory departures of
- 638 sandpipers. J. Field Ornithol. 60: 154–161.

- 639 Lank, D.B. 1973. *Celestial Orientation by Migrating Sandpipers*. B.Sc. thesis, Marlboro
 640 College, Marlboro, Vermont, USA. (71 pp).
- 641 Lank, D.B. 1979. Dispersal and predation rates of wing-tagged Semipalmated Sandpipers
- 642 Calidris pusilla and an evaluation of the technique. *Wader Study Group Bull.* 27: 41–46.
- 643 Lank, D.B. 1983. Migratory behavior of Semipalmated Sandpipers at Inland and Coastal
- 644 *Staging Areas.* PhD. Thesis, Cornell University, Ithaca, USA. (285 pp).
- Lank, D.B., Butler, R.W., Ireland, J. & Ydenberg, R.C. 2003. Effects of predation danger
 on migration strategies of sandpipers. *Oikos* 103: 303–319.
- 647 Lok, T., Hassell, C.J., Piersma, T., Pradel, R. & Gimenez, O. 2019. Accounting for
- 648 heterogeneity when estimating stopover duration, timing and population size of red knots
- along the Luannan Coast of Bohai Bay, China. *Ecol. Evol.* **9**: 6176–6188.
- 650 Loonstra, A.H.J., Verhoeven, M.A., Senner, N.R., Both, C. & Piersma, T. 2019. Adverse
- 651 wind conditions during northward Sahara crossings increase the in-flight mortality of
- 652 Black-tailed Godwits. *Ecol. Lett.* **22**: 2060–2066.
- 653 Lyons, J.E., Kendall, W.L., Royle, J.A., Converse, S.J., Andres, B.A. & Buchanan, J.B.
- 654 2016. Population size and stopover duration estimation using mark-resight data and
- Bayesian analysis of a superpopulation model. *Biometrics* **72**: 262–271.
- 656 Ma, Z., Hua, N., Zhang, X., Guo, H., Zhao, B., Ma, Q., Xue, W. & Tang, C. 2011. Wind
- conditions affect stopover decisions and fuel stores of shorebirds migrating through the
 south Yellow Sea. *Ibis* 153: 755–767.
- Martin, G.R. 1990. The Visual Problems of Nocturnal Migration. In: Gwinner, E. (ed) *Bird Migration:* 185–197. Berlin Springer Verlag.
- McCabe, J.D., Olsen, B.J., Osti, B. & Koons, P.O. 2018. The influence of wind selectivity
 on migratory behavioral strategies. *Behav. Ecol.* 29: 160–168.
- 663 McKinnon, E.A., Fraser, K.C., Stanley, C.Q. & Stutchbury, B.J.M. 2014. Tracking from

- the tropics reveals behaviour of juvenile songbirds on their first spring migration. *PLoS One* 9: e105605.
- 666 Morrison, R.I.G. 1984. Migration systems of some New World shorebirds. In Burger, J. &
- 667 Olla, B.L. (eds.) *Shorebirds: Migration and Foraging Behavior*: 125–202. New York:
 668 Plenum Press.
- 669 Pledger, S., Efford, M., Pollock, K., Collazo, J. & Lyons, J. 2008. Stopover duration
- analysis with departure probability dependent on unknown time since arrival. In
- 671 Thomson D.L., Cooch E.G., Conroy M.J. (eds) *Modeling Demographic Processes In*
- 672 *Marked Populations. Environmental and Ecological Statistics, vol 3*: 349-363. Boston,
- 673 MA: Springer.
- 674 Pomeroy, A.C., Acevedo Seaman, D.A., Butler, R.W., Elner, R.W., Williams, T.D. &
- 675 Ydenberg, R.C. 2008. Feeding-danger trade-offs underlie stopover site selection by
 676 migrants. *Avian Conserv. Ecol.* 3: 7.
- 677 Pradel, R. 2005. Multievent: An extension of multistate capture-recapture models to
 678 uncertain states. *Biometrics* 61: 442–447.
- 679 **R Development Core Team 3.0.1.** 2013. A language and environment for statistical
 680 computing. *R Found. Stat. Comput.* 2: https://www.R-project.org.
- **Richardson, W.J.** 1978. Timing and amount of bird migration in relation to weather: A
 review. *Oikos* 30: 224–272.
- 683 Richardson, W.J. 1979. Southeastward shorebird migration over Nova Scotia and New
- Brunswick in autumn: a radar study. *Can. J. Zool.* **57**: 107–124.
- 685 **Richardson, W.J.** 1990. Timing of bird migration in relation to weather: Updated review. In
- 686 Gwinner, E. (ed) *Bird Migration*: 78–101. Berlin: Springer Verlag.
- 687 Richardson, W.J. & Gunn, W.W.H. 1971. Radar observations of bird movements in east-
- 688 central Alberta. *Stud. Bird Hazards to Aircraft* 35–68.

689 R	aues. S.	, Henry, P	PY.	Guvot.	G. .	Bargain .	B. .	Cam.	E. &	& Prad	el. R.	2020.	When to
--------------	----------	------------	------------	--------	-------------	------------------	-------------	------	------	--------	--------	-------	---------

- depart from a stopover site? Time-since-arrival matters more than weather conditions.*bioRxiv* 2020.02.05.933788.
- 692 Schaub, M., Jenni, L. & Bairlein, F. 2008. Fuel stores, fuel accumulation, and the decision
 693 to depart from a migration stopover site. *Behav. Ecol.* 19: 657–666.
- 694 Schmaljohann, H., Korner-Nievergelt, F., Naef-Daenzer, B., Nagel, R., Maggini, I.,
- 695 Bulte, M., & Bairlein, F. 2013. Stopover optimization in a long-distance migrant: the
- role of fuel load and nocturnal take-off time in Alaskan northern wheatears (*Oenanthe*

697 *oenanthe*). Front. Zool. 10: 26. https://doi.org/10.1186/1742-9994-10-26

- 698 Schmaljohann, H. & Eikenaar, C. 2017. How do energy stores and changes in these affect
- 699 departure decisions by migratory birds? A critical view on stopover ecology studies and

some future perspectives. J. Comp. Physiol. A. 203: 411–429.

- 701 Tsvey, A., Bulyuk, V.N. & Kosarev, V. 2007. Influence of body condition and weather on
- departures of first-year European Robins, *Erithacus rubecula*, from an autumn migratory
 stopover site. *Behav. Ecol. Sociobiol.* 61: 1665–1674.
- 704 Vansteelant, W.M.G., Kekkonen, J. & Byholm, P. 2017. Wind conditions and geography
- shape the first outbound migration of juvenile honey buzzards and their distribution

across sub-Saharan Africa. Proc. R. Soc. Lond. B. 284: 20170387.

- Warnock, N. 2010. Stopping vs. staging: The difference between a hop and a jump. *J. Avian Biol.* 41: 621–626.
- Weber, T.P., Ens, B.J. & Houston, A.I. 1998. Optimal avian migration: A dynamic model
 of fuel stores and site use. *Evol. Ecol.* 12: 377–401.
- 711 Weber, T.P., Fransson, T. & Houston, A.I. 1999. Should I stay or should I go? Testing
- 712 optimality models of stopover decisions in migrating birds. *Behav. Ecol. Sociobiol.* **46**:
- 713 280–286.

- Weber, T.P. & Hedenström, A. 2000. Optimal stopover decisions under wind influence: The
 effects of correlated winds. *J. Theor. Biol.* 205: 95–104.
- 716 Wiltschko, W. & Wiltschko, R. 1988. Magnetic versus celestial orientation in migrating
 717 birds.
- Ydenberg, R.C., Butler, R.W. & Lank, D.B. 2007. Effects of predator landscapes on the
 evolutionary ecology of routing, timing and molt by long-distance migrants. *J. Avian*

720 *Biol.* **38**: 523–529.

- 721 Ydenberg, R.C, Barrett, J., Lank, D.B., ·Xu, C. & Faber M. 2017. The redistribution of
- non-breeding dunlins in response to the post-DDT recovery of falcons. *Oecologia* **183**:
- 723 1101–1110. DOI 10.1007/s00442-017-3835-2
- Ydenberg, R.C. & Hope, D.D. 2019. Danger management and the seasonal adjustment of
 migratory speed by sandpipers. *J. Avian Biol.* 50: jav.02202.
- 726 Yohannes, E., Biebach, H., Nikolaus, G. & Pearson, D.J. 2009. Migration speeds among
- eleven species of long-distance migrating passerines across Europe, the desert and
- 728 eastern Africa. J. Avian Biol. 40: 126-134. doi:<u>10.1111/j.1600-048X.2008.04403.x</u>
- 729
- 730 Tables

Table 1. Mean and credible intervals (CI) of the resighting probability (*psight*), the capture
probability (*p*) and stopover duration by age of southward migrating Semipalmated Sandpipers
estimated from the models following equation 4. Estimates from Kent Island derived from 4178
encounters in capture histories from 759 adults and 169 juveniles; those from Sibley Lake
derived from 5613 encounters in capture histories from 520 adults and 553 juveniles.

Kent Island

Sibley Lake

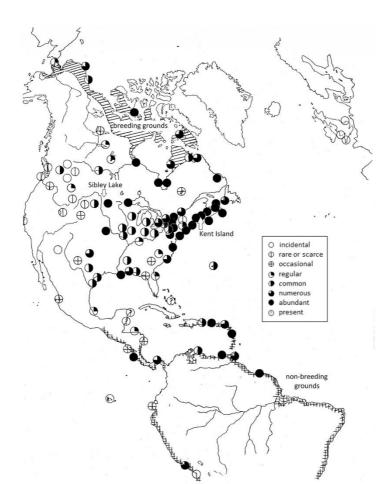
	Mean	CI	Mean	CI
Resighting probability (psight)	0.14	0.02, 0.30	0.22	0.11, 0.39
Capture probability (<i>p</i>)	0.03	0.01, 0.08	0.04	0.01, 0.10
Mean stopover duration (days)	42.07	21.65, 60.21	33.67	12.21, 55.52
Adult stopover duration (days)	40.04	19.30, 53.60	32.76	11.03, 59.32
Juvenile stopover duration (days)	51.19	37.46, 63,54	34.52	12.13, 50.44

738	Table 2. Mean, standard deviation (Sd) and credible intervals (CI) of the estimated effects of
739	covariates on departure probability. The first part of the table shows the results from the
740	equation 4 with TSA (β_{1age}) and PCA axes covariates. The second part of the table shows the
741	results from the equation 3, which included TSA (β_{1age}) and coefficients for weather covariates
742	effects (β_2 , β_3 , β_4 , β_5). Estimated values of intercept and TSA effects for each univariate
743	models are not shown in this table as they are mostly similar to the ones of equation 4.

		Kent I	sland	Sibley Lake				
	Mean	Sd	CI	Mean	Sd	CI		
Intercept	-8.85	0.55	-9.17, -7.94	-9.44	0.68	-10.87, -8.20		
(β_{1adult}) TSA	0.13	0.01	0.11, 0.14	0.08	0.01	0.07, 0.10		
$(\beta_{1juvenile})$ TSA	0.09	0.01	0.06, 0.10	0.09	0.01	0.07, 0.10		
PCA Axis 1	-0.48	0.15	-0.80, -0.20	-0.08	0.12	-0.30, 0.15		
PCA Axis 2	0.22	0.19	-0.16, 0.58	0.06	0.11	-0.18, 0.26		
(β_2) Wind	0.77	0.13	0.52, 1.01	0.39	0.08	0.23, 0.54		
(β_3) Temperature	0.84	0.16	0.52, 1.15	-0.19	0.05	-0.30, -0.09		
(β_4) Humidity	-0.58	0.18	-0.95, -0.23	-1.06	0.17	-1.43, -0.73		
(β_5) Cloudcover	-0.33	0.16	-0.66, -0.02	0.42	0.11	0.20, 0.65		

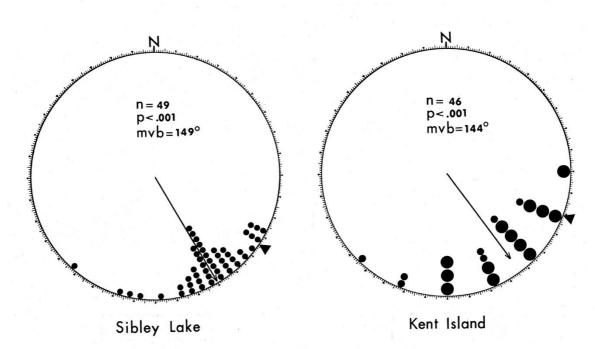
746 **Figure legends**

747 Figure 1: A. Breeding (diagonal hatching) and nonbreeding grounds (crosshatching) of 748 Semipalmated Sandpipers, study site locations, and relative abundances of migrant 749 Semipalmated Sandpipers reported during southward migration. Abundance classes at 750 migration sites were compiled from regional accounts in literature prior to 1980. B. The 751 directional distribution of presumed migratory departures of Semipalmated Sandpipers from 752 Sibley Lake and Kent Island. Flocks leaving each study site were followed optically until they 753 disappeared from view (details in Lank 1983, 1989). Vanishing bearings were assigned to one 754 of 16 compass points at Kent Island, or to the nearest compass degree at Sibley Lake. Mean vector bearings (mvb) and statistical significance (p) were calculated using Baschelet (1981). 755 756 The black triangle on the outside of each circle shows the mean direction towards which surface 757 winds were blowing at the time of the departures. Both figures adapted from Lank (1983), 758 which provides references to the migration site accounts used in A.

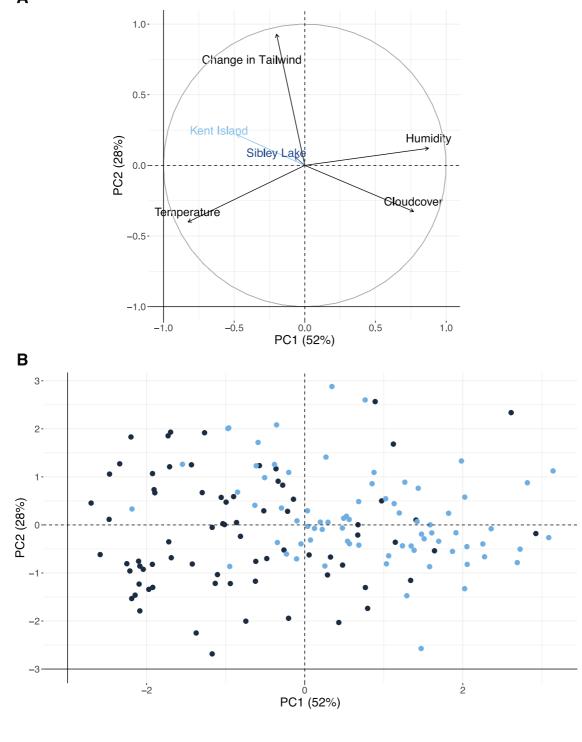




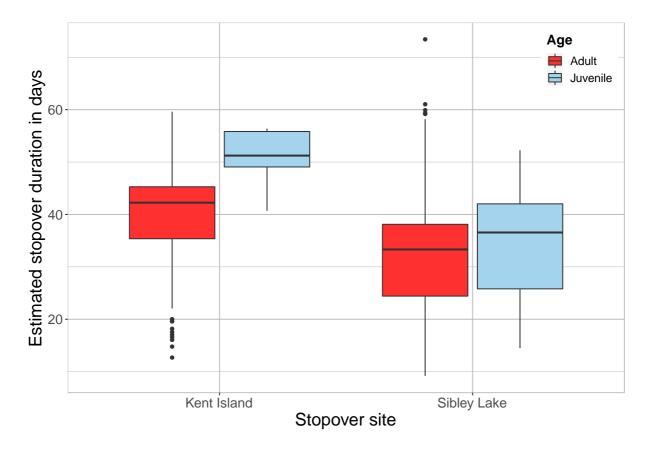
A



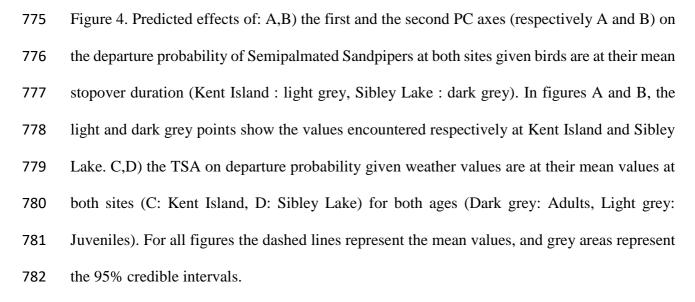
761 Figure 2. Principal component analysis of the four weather variables. A) Length and direction 762 of vectors shows the relative weightings of the 4 weather variables along the two first axes of 763 the PC (black arrows). PC1 largely captures covariation in temperature, humidity and cloud 764 cover, while PC2 primarily captures the independent variation in wind direction. Vectors 765 representing the conditions favouring departure of Semipalmated Sandpipers are plotted for 766 Kent Island and Sibley Lake with light and dark blue arrows, respectively (Table 2). B) 767 Scatterplot of daily local weather observations with respect to PC1 and PC2 scores (light blue: 768 Kent Island, dark blue: Sibley Lake).

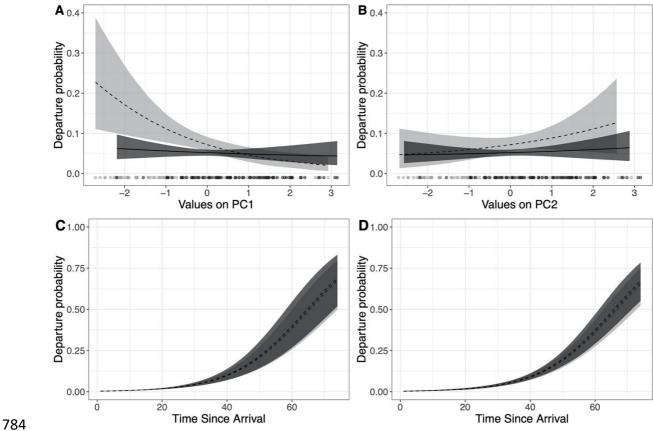


- Figure 3. Estimated stopover duration by age classes at Kent Island and Sibley Lake. Adults:
- red, Juveniles: blue. Box plots show: median (thick line), first and third quartiles boundaries,
- 173 lines extend to 1.5 times the box boundaries, and black dots show outliers.



774





785 SUPPORTING INFORMATION

- 787 Additional supporting information may be found online in the Supporting Information section
- 788 at the end of the article.
- 789 Appendix S1. Details about environmental covariates and Principal Component Analysis
- 790 Appendix S2. JAGS code of the statistical model used in our study
- 791 **Table S1**. Mean and standard deviation of the weather variables at both sites
- 792 Table S2. Pearson correlation coefficients of weather variables at Kent Island (Upper part of
- the table) and Sibley Lake (lower part of the table).
- 794 **Table S3**. Correlations between weather covariates and dimensions. Eigenvalues and % of
- variance of dimensions are also displayed.