

# Ice-Ocean Exchange Processes in the Jovian and Saturnian Satellites

Krista Soderlund, Klára Kalousová, Jacob Buffo, Christopher Glein, Jason Goodman, Giuseppe Mitri, G. Wesley Patterson, Frank Postberg, Marc Rovira-Navarro, Tina Rückriemen, et al.

## ▶ To cite this version:

Krista Soderlund, Klára Kalousová, Jacob Buffo, Christopher Glein, Jason Goodman, et al.. Ice-Ocean Exchange Processes in the Jovian and Saturnian Satellites. Space Science Reviews, 2020, 216 (5), 10.1007/s11214-020-00706-6. hal-03006542

HAL Id: hal-03006542

https://hal.science/hal-03006542

Submitted on 7 Feb 2024

**HAL** is a multi-disciplinary open access archive for the deposit and dissemination of scientific research documents, whether they are published or not. The documents may come from teaching and research institutions in France or abroad, or from public or private research centers.

L'archive ouverte pluridisciplinaire **HAL**, est destinée au dépôt et à la diffusion de documents scientifiques de niveau recherche, publiés ou non, émanant des établissements d'enseignement et de recherche français ou étrangers, des laboratoires publics ou privés.

## Space Science Reviews manuscript No.

(will be inserted by the editor)

## <sup>1</sup> Ice-ocean exchange processes in outer solar system

## <sub>2</sub> satellites

- Krista M. Soderlund · Klára Kalousová ·
- <sup>4</sup> Jacob J. Buffo · Christopher R. Glein ·
- 5 Jason C. Goodman · Giuseppe Mitri ·
- 6 G. Wesley Patterson · Frank Postberg ·
- <sup>7</sup> Marc Rovira-Navarro · Tina Rückriemen ·
- 8 Joachim Saur · Britney E. Schmidt ·
- $_{9}$  Christophe Sotin  $\cdot$  Tilman Spohn  $\cdot$
- Gabriel Tobie · Tim Van Hoolst · Steven
- 11 D. Vance · L.L.A. (Bert) Vermeersen
- 12 Received: date / Accepted: date

K.M. Soderlund Institute for Geophysics Jackson School of Geosciences The University of Texas at Austin J.J. Pickle Research Campus, Bldg. 196 10100 Burnet Road (R2200) Austin, TX 78758-4445

Tel.: +1 218-349-3006 Fax: +1 512-471-8844 E-mail: krista@ig.utexas.edu

#### K. Kalousová

Charles University, Faculty of Mathematics and Physics, Department of Geophysics, Prague, Czech Republic

## J. J. Buffo

Georgia Institute of Technology, Atlanta, GA, USA

#### C.R. Glein

SouthWest Research Institute, San Antonio, MA, USA

## J.C. Goodman

Wheaton College, Norton, MA, USA

#### G. Mitri

International Research School of Planetary Sciences, Universita' d'Annunzio, Pescara, Italy Dipartimento di Ingegneria e Geologia, Universita' d'Annunzio, Pescara, Italy

#### G.W. Patterson

Johns Hopkins University Applied Physics Laboratory, Laurel, MD, USA

## F. Postberg

Freie Universität Berlin, Germany

M. Rovira-Navarro

Technische Universiteit Delft, Delft, The Netherlands NIOZ Royal Netherlands Institute for Sea Research, Yerseke, The Netherlands

#### T. Rückriemen

TU Berlin, Berlin, Germany

DLR Institute of Planetary Research, Berlin, Germany

#### J. Saur

University of Cologne, Cologne, Germany

## B.E. Schmidt

Georgia Institute of Technology, Atlanta, GA, USA

#### C. Sotin

Jet Propulsion Laboratory-California Institute of Technology, Pasadena, USA

#### T. Spohn

International Space Science Institute, Bern, Switzerland DLR Institute of Planetary Research, Berlin, Germany

#### G. Tobie

Laboratoire de Planétologie et Géodynamique, UMR-CNRS 6112, Université de Nantes, Nantes, France

## T. Van Hoolst

Royal Observatory of Belgium, Brussels, Belgium Institute of Astronomy, KU Leuven, Leuven, Belgium

## S.D. Vance

Jet Propulsion Laboratory-California Institute of Technology, Pasadena, USA

## L.L.A. Vermeersen

Technische Universiteit Delft, Deflt, The Netherlands NIOZ Royal Netherlands Institute for Sea Research, Yerseke, The Netherlands

16

17

18

19

20

21

22

23

24

25

27

29

30

31

32

33

34

35

Abstract A growing number of satellites in the outer solar system likely have global oceans beneath their outer icy shells. While the presence of liquid water makes these ocean worlds compelling astrobiological targets, the exchange of heat and materials from the deep interior to the surface also plays a critical role in promoting habitable environments. In this chapter, we combine geophysical, geochemical, and geological observations of the Jovian satellites Europa, Ganymede, and Callisto as well as the Saturnian satellites Enceladus and Titan to summarize our current state of understanding of their interiors and surface exchange processes. Potential mechanisms for driving exchange processes upward from the ocean floor and downward from the satellite surface are then reviewed, which are primarily based on numerical models of ice shell and ocean dynamics and complemented by terrestrial analog studies. Future missions to explore these exo-oceans will further revolutionize our understanding of ice-ocean exchange processes and their implications for the habitability of these worlds.

**Keywords** Ice-Ocean Exchange  $\cdot$  Europa  $\cdot$  Ganymede  $\cdot$  Callisto  $\cdot$  Enceladus  $\cdot$  Titan

In this chapter, we review ice-ocean exchange processes in outer solar system satellites that are the best candidates to host subsurface oceans: the icy Galilean satellites Europa, Ganymede, and Callisto and the Saturnian satellites Enceladus and Titan. Section 1 summarizes our current state of knowledge of the interiors of these moons, Section 2 describes surface exchange processes, Section 3 describes ice shell dynamics and exchange processes, Section 4 describes ocean dynamics and exchange processes, Section 5 describes terrestrial analogs, and Section 6 concludes with implications for habitability and future exploration.

## 37 1 Interiors of Icy Ocean Worlds

Most of what we know about the interiors of known icy ocean worlds comes from 38 the Galileo (1989-2003) and Cassini-Huygens (1997-2017) missions. As reviewed 39 by Hussmann et al (2015) among others, the interiors of icy satellites are ex-40 plored through the following data: radius and mass, gravity field, magnetic field, 41 rotational state and shape/topography, surface temperatures and heat flow, com-42 position of surface and atmosphere, activity at the surface, and knowledge of its 43 formation and evolution including surface geology and tectonics, orbital dynamics, 44 and chemical environment during accretion. Complementary to these observational 45 data are laboratory and numerical data on the material properties of water/ice, rock, and metal, as well as their equations of state (e.g., Choukroun and Grasset, 2010; Vance and Brown, 2013; McDougall and Barker, 2011; Lemmon et al, 2007; Connolly, 2009; Balog et al, 2003). In this section, we first review the differentiation states and ocean existence, followed by more detailed descriptions of interior 50 structures of the most prominent ocean worlds among the outer solar system satel-51 lites. 52

## 53 1.1 Differentiation and Ocean Existence

Mass and radius allow calculation of the mean density and an assessment of whether a satellite is rich in rock/iron or in ice. The gravity data, in particu-

lar the  $J_2$  and  $C_{22}$  components (e.g., Anderson et al, 1996, 1998b,a, 2001), can be used to derive the moment of inertia factor (MoI) if the satellite can be assumed to be in hydrostatic equilibrium. Only for Titan have both gravitational coefficients been determined and this ratio of nearly 10/3 is compatible with hydrostatic equilibrium at  $2\sigma$  (Durante et al., 2019). Together with mass and radius, 60 the MoI allows construction of simple, albeit non-unique, interior structure mod-61 els that indicate whether or not a satellite has differentiated. The MoI factor of 62 a homogeneous density sphere is 0.4, and a smaller value indicates an increase 63 of density with depth, hence possible differentiation. Ice on the surface together 64 with a low enough value of the moment of inertia factor allows speculation about 65 a water/ice layer on top of a rock layer. Table 1 collects data on the mass, radii, and MoI of major icy satellites of the solar system.

**Table 1** Mass, radii, and moment of inertia of major icy satellites of the solar system. Data: Hussmann et al (2015) for Europa, Ganymede, and Callisto; Iess et al (2014), Roatsch et al (2009), and Jacobson et al (2006) for Enceladus; and Durante et al (2019) for Titan.

|                             | Europa | Ganymede | Callisto | Enceladus | Titan |
|-----------------------------|--------|----------|----------|-----------|-------|
| Mass $(10^{22} \text{ kg})$ | 4.8    | 14.8     | 10.8     | 0.01      | 13.5  |
| Radius (km)                 | 1565   | 2631     | 2410     | 252       | 2575  |
| Mean density (kg)           | 2989   | 1942     | 1835     | 1609      | 1881  |
| MoI                         | 0.346  | 0.312    | 0.355    | 0.335     | 0.341 |

69

70

71

72

73

74

75

76

77

78

79

82

83

84

85

86

87

88

91

The bulk densities of Ganymede, Callisto, Enceladus, and Titan suggest that their interiors contain 40 to 60% of ice/water, while Europa is a predominantly rocky body with a bulk ice/water mass fraction of only 6-9% (Hussmann et al, 2015). The level of differentiation of the interiors, however, likely differs between the satellites. Europa and Ganymede are thought to be fully differentiated into a central metallic core, a silicate mantle, and outer water ice-liquid shell (e.g., Anderson et al, 1996, 1998b). Enceladus is differentiated with a water ice-liquid outer shell and central rocky core that may be porous given the satellite's low mass and mean density, which prohibits a substantial metallic contribution (e.g., Iess et al, 2014; Roberts, 2015; Čadek et al, 2016; Beuthe et al, 2016). In contrast, Callisto and Titan are only partially differentiated with an H<sub>2</sub>O layer overlying a core of ice mixed with rocks and metal up to significant depth, maybe up to the center (e.g., Anderson et al, 1998b; Sohl et al, 2003; Iess et al, 2010; Castillo-Rogez and Lunine, 2010; Tobie et al, 2005; Gao and Stevenson, 2013; Baland et al, 2014). A model of slow and incomplete differentiation of Callisto has been discussed by Nagel et al (2004), while Barr and Canup (2010) suggest partial differentiation of Titan due to undifferentiated accretion and core formation due to impacts that allowed only some of Titan's rock to form a core.

It is widely agreed that these icy satellites have an outer ice I layer that is, in most cases, underlain by an ocean. The strongest observational evidence for the icy Galilean satellites was the detection of magnetic induction signals counteracting the time-variable magnetic field of Jupiter in the satellites' rest frames (Khurana et al, 1998; Neubauer, 1998; Zimmer et al, 2000; Kivelson et al, 2002). These signals are best explained by the presence of a electrically conducting fluid (i.e. a salty ocean) beneath the surface of the satellite. Strong geologic evidence for a global ocean also exists for Europa (e.g., Pappalardo et al, 1999), and observations

of oscillations in auroral ovals by the *Hubble Space Telescope* have confirmed that Ganymede has a global subsurface ocean (Saur et al, 2015). In contrast, the case for Callisto is less clear since induction within the satellite's ionosphere may also explain the observed magnetic fields (Hartkorn and Saur, 2017).

For satellites of Saturn, the same approach is not feasible since Saturn's magnetic field is not inclined with respect to the rotation axis, in contrast to Jupiter (dipole tilt of 9 degrees), and therefore the satellites do not sense a systematic time-periodic field in their rest frame. Instead, the existence of subsurface oceans and characterisation of their properties have relied on a variety of other methods. Cassini measurements of water vapour (e.g., Porco et al, 2006; Dougherty et al, 2006) and salty grains from geysers on Enceladus (e.g., Postberg et al, 2009) indicated the existence of water reservoirs beneath the surface, and the global character of the distribution of water as a subsurface ocean was demonstrated by gravity data (McKinnon, 2015) and libration measurements (Thomas et al, 2016). Evidence for a subsurface ocean on Titan is based on the tidal Love number estimation from time-varying gravity field (Iess et al, 2012), detection of an electric perturbation by Huygens during its descent through Titan's atmosphere that was interpreted as a Schumann resonance (Béghin et al, 2012), and precise measurements of the spin pole orientation (e.g., Baland et al, 2014).

The bottom of the water layer may border to a rocky layer as in the case of Europa and Enceladus or to a high pressure ice layer as is likely the case for Ganymede, Callisto, and Titan. It is also possible that the underlying ice layer is mixed with rock as may be the case for Callisto and Titan if these are incompletely differentiated. High-pressure ice layers are not feasible on Europa and Enceladus due to their small size. More detailed discussions on the the high-pressure ice layer can be found in Journaux et al (2019) (this issue).

The feasibility of subsurface oceans from energy balances of the satellites has been concluded by, for example, Spohn and Schubert (2003), Hussmann et al (2006), and others (compare section 3 below). Maintaining an ocean until the present day requires energy sources and/or the depression of the ice melting point due to the inclusion of other components such as salts or ammonia. Possible energy sources are internal heating coming from radioactive decay in the rocky part of the satellite (e.g., Spohn and Schubert, 2003); dissipation of tidal energy in the rocky interior (e.g., Choblet et al, 2017a), the ocean (e.g., Tyler, 2009; Wilson and Kerswell, 2018), and/or the outer ice shell (e.g., Hussmann et al, 2006); and ohmic dissipation in the ocean (Gissinger and Petitdemange, 2019). Tidal heating is likely important for Europa and Enceladus, but less so for Titan, Ganymede, and Callisto. This is because of Europa's proximity to Jupiter and the Laplace resonance and because Enceladus likely has a porous core that maintains strong tidal friction; both satellites also have the smallest pressure gradient shifting the water ice triple point to greater depth. Ohmic dissipation is expected to be relatively weak, but can be enhanced locally (Gissinger and Petitdemange, 2019, see Section 4.3). Another crucial factor in sustaining an ocean is heat transport in the ice I layer. Spohn and Schubert (2003) (see also references cited in section 3 below) investigated various scenarios assuming a purely conductive and a convective ice I layer. They find that for pure water ice, convection might lead to complete freezing of the oceans, although the results depend on uncertain parameter values for the viscosity of the ice I layer and the scaling of convective vigor. A present-day global ocean for Enceladus has proven hard to explain based on thermal evolution mod-

els, which predict heat production rates given by present orbital conditions below the expected global heat flow (Roberts and Nimmo, 2008; Tobie et al, 2008). The discrepancies between estimates of surface heat flow and tidal heating rates could potentially be explained if Enceladus formed relatively recently, if tidal heating and cooling were highly time variable rate (episodic or periodic), or if the effective rate of dissipation within Saturn is larger than the conventional value (Nimmo et al, 2018).

#### 150 1.2 Internal Structure

146

147

148

149

151

152

153

With this general picture in mind, we will now review more detailed structures for each of the satellites. Interior models that represent possible internal structures of Jovian and Saturnian icy ocean worlds are shown in Figure 1.

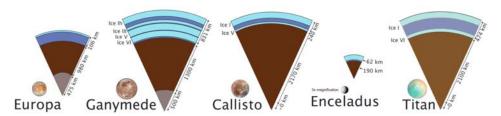


Fig. 1 Spherically symmetric internal structure models that are consistent with geophysical constraints and use state-of-the-art equations of state and thermodynamic properties from Vance et al (2018a). Cassini radio science and imaging measurements provide further details for the structures of Enceladus (Čadek et al, 2019; Hemingway and Mittal, 2019) and Titan (Corlies et al, 2017; Durante et al, 2019), revealing that their ice shells are not uniform in thickness, likely owing to thermal or compositional heterogeneities.

## 1.2.1 Europa

155

156

157

158

159

160

161

162

163

164

165

168

169

170

Gravity data in combination with the mass and radius constraints permit construction of density profiles with radius. These profiles typically take the form of three-layer interior models an outer ice-liquid water layer, a rocky mantle, and a central metallic core for Europa. Hydrostatic equilibrium is also assumed because independent measurements of  $C_{22}$  and  $J_2$  are lacking (e.g., Schubert et al, 2004). For a three-layer model, the core and mantle radii can be determined if the density of each layer is assumed, leading to uncertainties in their values. In addition, solid ice and liquid water layers cannot be distinguished due to the small density contrast between them. These models suggest that Europa has a outer  $\mathrm{H}_2\mathrm{O}$  layer that ranges from 80 km to 170 km (Anderson et al, 1998b; Sohl et al, 2002). Geologic and geodynamic arguments predict ice shell thicknesses that range from  $\sim 3$  km to >30 km based on mechanical, thermal, cratering, and other methods (Billings and Kattenhorn, 2005, see their Table 1 for a summary). The core radius depends on its assumed composition as well as the water layer thickness, ranging from 700 km for a Fe-FeS eutectic core composition and 100 km thick water layer to 200 km for a pure Fe core composition and 170 km thick water layer (Sohl et al, 2002).

172

173

174

175

176

177

178

179

180

181

182

183

184

185

186

187

188

189

190

191

192

193

194

195

196

197

198

199

200

201

202

203

204

205

206

207

208

209

210

211

214

215

216

Mantle densities are consistent with an olivine-dominated mineralogy, becoming increasingly forsterite rich with decreasing water layer thickness (Sohl et al, 2002).

Magnetic field measurements add additional constraints on the interior structure and composition because their observational characterisation can, in principle, constrain the electrical conductivity, depth beneath the surface, and thickness of the ocean (e.g., Zimmer et al, 2000; Khurana et al, 2002; Seufert et al, 2011). Since the *Galileo* mission only observed induction from the main signal caused by Jupiter's synodic period seen in the satellite's rest frame, it was not possible to estimate these parameters individually. Schilling et al (2007) found magnetic field data are best explained by electrical conductivity values of  $\gtrsim 0.5~\mathrm{S/m}$  with ocean thicknesses of  $\lesssim 100~\mathrm{km}$ .

The composition—dissolved organic and inorganic speciation, salinity, and pH—of Europa's ocean is poorly constrained. Most models and aqueous leaching experiments suggest that magnesium sulfate (MgSO<sub>4</sub>) is the dominant salt, in contrast to sodium chloride (NaCl) as in Earth's ocean (Fanale et al, 2001; Kargel et al, 2000; Zolotov and Shock, 2001; McKinnon and Zolensky, 2003), although the concentration varies strongly between models and spans nearly five orders of magnitude across the literature. Recent spectroscopic observations from Earth (Fischer et al, 2015; Trumbo et al, 2019), which trade the higher spatial resolution of Galileo near-infrared imaging for better spectral resolution—reveal chlorides associated with active features. Recent interpretations of Galileo Near Infrared Mapping Spectrometer (NIMS) data in the light of new laboratory spectra find that perchlorates—oxidized Cl ostensibly from the internal ocean—can also match absorption features of surface materials (Hanley et al, 2014). The reddish tint of Europa's non-icy materials surface materials has been attributed to radiation-induced flaws in crystalline sodium (e.g., Hand and Carlson, 2015). These many lines of evidence for endogenous chlorine do not rule out a sulfate dominated ocean. As noted by Zolotov and Kargel (2009), a highly oxidized ocean dominated by Mg<sup>2+</sup> and SO<sub>4</sub><sup>2-</sup> also has substantial Na<sup>+</sup> and Cl<sup>-</sup>. Equilibrium freezing of such an ocean yields a fractionated eutectic composition of mainly NaCl that is nearly identical to the result of applying the same method to seawater (Vance et al, 2019). Further complicating the interpretation of Europa's ocean composition based on the composition of its surface, the speciation of surface salts is influenced by radiation and by the speed at which freezing (or refreezing) occurs (Vu et al, 2016). Thus, it is best to remain agnostic about Europa's ocean composition until firmer constraints on interior structure, ice thickness, surface composition, and potentially plume composition, can be obtained with NASA's Europa Clipper mission.

## 1.2.2 Ganymede

Models for Ganymede's internal structure, again constrained by mass and gravity data under the assumption of hydrostatic equilibrium, suggest an outer ice-liquid water layer between 600 to 900 km thick, with significant high-pressure ice phases; an intermediate mantle with thicknesses up to 1000 km and density consistent with an olivine-dominated, mostly dehydrated composition; and a central metallic core whose radius may extend from about 500 km to more than 1000 km depending on core composition (Anderson et al, 1996; Deschamps and Sotin, 2001; Kuskov

and Kronrod, 2001; Sohl et al, 2002; Vance et al, 2014, 2018a). Multiple pressure-induced phase transitions are expected within Ganymede's outer water layer, and the outermost ice I shell is expected to be less than  $\sim 150$  km thick (Vance et al, 2014, 2018a).

Measurements of the induced magnetic field by Galileo and auroral oval oscillations observed by the Hubble Space Telescope indicate that the ocean electrical conductivity is at least 0.09 S/m, which corresponds to a minimum salt concentration of 0.9 gram MgSO<sub>4</sub> per kilogram of ocean water, for an ocean between 150 to 250 km depths (Saur et al, 2015). As for Europa, a bias toward a magnesium sulfate ocean composition for Ganymede is based firstly on models for the aqueous alteration of CI chondrites (Kargel, 1991)—subsequently shown to be erroneous (McKinnon and Zolensky, 2003)—that provided a good match to Galileo NIMS spectra that fit well to MgSO<sub>4</sub>. The ocean's oxidation state, and thus the dominant ionic composition, remain to be confirmed by further measurements, notably by the European Space Agency's JUpiter ICy moon Explorer (JUICE) mission Grasset et al (2013). The intrinsic magnetic field of Ganymede further implies the formation of an iron-rich core that may itself be layered with a solid inner and fluid outer core (e.g., Rückriemen et al, 2018).

#### 1.2.3 Callisto

The interior structure of Callisto is the least constrained of the Galilean satellites. Here, the interpretations are less clear because the satellite may not be in hydrostatic equilibrium (Gao and Stevenson, 2013) and the induced magnetic field signal may be due to the ionosphere rather than a subsurface ocean (Hartkorn and Saur, 2017). The MoI-factor assuming hydrostatic equilibrium (Anderson et al, 2001) prohibits a metallic core, requires low mantle densities that are consistent with a saturated pyrolite composition, and corresponds to water layers that are  $\lesssim 250$ km thick (Vance et al, 2018a). Conversely, a significantly lower MoI estimate that does not assume hydrostatic equilibrium (Gao and Stevenson, 2013) requires a central iron core and mantle densities that are consistent with an anhydrous pyrolite composition (Vance et al, 2018a). If an ocean is present, Zimmer et al (2000) found that the magnetic field data are best explained by electrical conductivity values of  $\gtrsim 0.02$  S/m with ocean thicknesses of  $\lesssim 300$  km. Because Callisto formed farthest from Jupiter of the Galilean satellites, any ocean that is present may be nearly frozen, making it an appealing target for studying the end stage dynamics of a large ocean world.

## 1.2.4 Enceladus

Recent observational data from the *Cassini-Huygens* mission has shed new light on the interiors of Saturnian satellites. At Enceladus, measurements of the gravity field, the shape and rotational state, and direct sampling of plume material all provide constraints on internal structure and composition. Early shape and gravity measurements, in combination with geyser activity near the south pole, indicated the presence of a subsurface water reservoir (e.g., Porco et al, 2006; Dougherty et al, 2006; Thomas et al, 2007; Collins and Goodman, 2007; Iess et al, 2014). A global ocean was determined decisively by detection of a significant physical libration (Thomas et al, 2016). The libration amplitude is about four times larger than

264

265

266

267

268

269

270

271

272

273

274

275

277

278

279

280

281

282

283

284

285

286

287

288

289

290

291

292

293

294

295

297

298

299

300

301

302

303

304

305

expected for a solid Enceladus due to the decoupling of the rotational behaviour of the shell with respect to the deeper solid interior and indicates that the ocean is about 20 km beneath the surface on average and that the mean ocean thickness is between 21 and 67 km (Thomas et al, 2016; Van Hoolst et al, 2016). Independent confirmation of these results was obtained by gravity (Iess et al, 2014) and topography (Nimmo et al, 2011; Tajeddine et al, 2017) data that predict, assuming isostasy at the long wavelengths observed in the gravity field, a core radius of  $\sim$ 190 km, an ocean thickness of  $\sim$ 40 km, and a shell thickness of  $\sim$ 20 km, on average (Beuthe et al, 2016; Čadek et al, 2016). Large variations in ice shell thickness exist, with mean equatorial, north polar, and south polar thicknesses of approximately 30 km, 15 km, and 5 km, respectively. (McKinnon, 2015; Thomas et al, 2016; Beuthe et al, 2016; Čadek et al, 2016, 2019; Hemingway and Mittal, 2019). A thinner ice shell at the south pole of Enceladus favors the exchange between the rocky interior, where hydrothermal processes are likely present (Hsu et al, 2015), and the surface (see Section 2.4).

Out of all the water oceans that inevitably exist in the universe, Enceladus' is the one that we know about second best (Glein et al. 2018; Postberg et al. 2018a). Measurements of the composition of grains and gases erupted out of Enceladus in the form of a plume show that the satellite's ocean contains four classes of materials. The first class is salts (Postberg et al, 2009, 2011) that are dominated by sodium chloride (NaCl), and sodium bicarbonate (NaHCO<sub>3</sub>) or carbonate (Na<sub>2</sub>CO<sub>3</sub>). Potassium salts also appear to be present, but are  $\sim 10^2$  times less abundant than their sodium counterparts (Postberg et al, 2009). Second, in situ observations of dust in the inner Saturn system (Hsu et al, 2015) indicate that some plume grains from Enceladus contain embedded nanometer-sized particles of nearly pure silica (SiO<sub>2</sub>). Third, the major plume volatiles are H<sub>2</sub>O, H<sub>2</sub>, NH<sub>3</sub>, CO<sub>2</sub>, and CH<sub>4</sub> (Waite et al, 2017). The presence of minor and trace species, including volatile organic compounds (VOCs), is also implied by the mass spectrometry data from Cassini, although identifying and quantifying individual minor and trace species is challenging because the insufficiently resolved mass spectra allow multiple degenerate solutions to the composition (Magee and Waite, 2017). Two effects that may lead to more uncertainty in the volatile composition are chemical reactions induced by grain impacts onto instrument surfaces (Waite et al, 2009), and adsorption of VOCs onto ice grains in the plume (Bouquet et al, 2019). These effects can be partially mitigated by focusing on the most weakly adsorbing volatiles (e.g., hydrocarbons) during the slowest flybys. The fourth class of materials in the plume are macromolecular organic compounds (Postberg et al, 2018b). The data from Cassini suggest that these materials have high molecular masses (>200 u), and are carbon-rich (low H/C ratios) owing to an abundance of unsaturated carbon atoms in unfused benzene rings. These features result in hydrophobic phase separation from water. The data also suggest the presence of further chemical complexity in the form of oxygen- and nitrogen-bearing functional groups in the observed organic matter.

#### 1.2.5 Titan

Multiple lines of evidence from the *Cassini-Huygens* mission also constrain Titan's interior. The observation of a Schumann-like resonance by the *Huygens* probe is

not compatible with an entirely solid satellite and can be explained by a conducting ocean 55 to 80 km below the surface, which acts as a reflecting boundary for Extremely Low Frequency (ELF) waves (Béghin et al, 2012). Gravity and topography also indicate an ocean that is, on average, about 100 km beneath the surface (Nimmo and Bills, 2010). Measurements of the time-varying gravity field of Titan determining the tidal Love number ( $k_2 = 0.616 \pm 0.067$ ) (Durante et al, 2019) also imply an ice shell thickness between 50-100 km (e.g., Mitri et al, 2014), which is consistent with thermal modeling results (Tobie et al, 2006; Mitri et al, 2010).

309

310

311

312

313

314

315

316

318

319

320

321

322

323

324

325

326

327

328

329

331

332

333

334

335

336

337

338

339

340

341

342

343

344

345

346

347 348

351

352

353

The gravitational constraints provide not only unambiguous evidence of a subsurface ocean close to the surface, but also indicate that Titan's subsurface ocean is likely much denser than pure water. The ocean appears to have a high bulk density, exceeding 1100 kg/m<sup>3</sup>, based on the large value of the measured tidal Love number (Iess et al, 2012; Baland et al, 2014; Lefevre et al, 2014; Mitri et al, 2014; Vance et al, 2018a; Durante et al, 2019). Magnesium and ammonium sulfates have been proposed on the basis of chemical and physical models (Fortes et al, 2007) and in the context of experiments investigating the chemistry of these compounds (Hogenboom, 1995; Hogenboom et al, 1997; Vance and Goodman, 2013). The high density constraint could be met with 10 wt% MgSO<sub>4</sub> (Vance et al, 2018a). A reducing ocean dominated instead by chlorides can obtain similar large densities, but equation of state data in the relevant pressure range are not yet available to demonstrate this. A saline ocean is not expressly required by the current uncertainty in the Love number, though, which permits densities as low as 1100 kg/m<sup>3</sup> consistent with the pure water or even 3 wt% ammonia (NH<sub>3</sub>) cases as described by Vance et al (2018a). The high Love number could alternatively be explained by a significant viscous behavior of the interior below the ocean (Durante et al, 2019) or by a resonantly excited internal gravity mode, which would require the ocean to be stably stratified (Luan, 2019).

A dense, salty ocean and thin ice require a high heat flux, exceeding 800 GW (10 mW/m<sup>2</sup>) (Vance et al, 2018a). Such a high heat flux would be consistent with recent geological activation of Titan, perhaps concurrent with the formation of Saturn's rings (Ćuk et al, 2016). A dense ocean and thin ice only worsen the problem of accounting for the low density (2600 kg/m<sup>3</sup>) of Titan's rocky interior. It thus seems likely that Titan is weakly differentiated, highly porous, or both. Alternatively, a differentiated Titan with a small metallic core (R < 400 km)would be permitted by the gravitational constraints if the low density layer under the ocean can be explained (Vance et al., 2018a). The presence of some dissolved electrolytes in Titan's ocean solutes is consistent with the model used for the ELF waves, and with a potential low temperature at the top ocean compatible with a likely rigid ice shell (Vance et al, 2018a). An intriguing possibility is that the low density of Titan's interior can be explained by the presence of organic materials. Geochemical modeling can reproduce the ratios of  $^{36}\mathrm{Ar/N_2}$  and  $^{15}\mathrm{N/^{14}N}$  as measured by Huygens in Titan's atmosphere, if the building blocks of Titan contained abundant organic materials that were subsequently heated and outgassed from the deep interior (Miller et al, 2019). This idea is challenging to model because it requires thermodynamic descriptions of organic-rich mineral assemblages that are rare or non-existent in Earth's geology.

## 2 Surface Exchange Processes

Potential surface expressions of ice-ocean material exchange occur vary widely in morphology and age across the satellites. The mechanisms of exchange can be broadly categorized into those caused by impact processes, tectonic processes, cry-ovolcanic/outgassing processes, and plume processes; a unique morphology characterized by in situ surface disruption suggestive of lithospheric thinning, termed chaos, is observed on Europa and will be discussed separately. Europa exhibits global resurfacing with a surface age between 30 and 90 million years (Bierhaus et al, 2009), while Enceladus' surface exhibits both ancient terrains and ongoing geologic activity (e.g., Patterson et al, 2018). Titan's surface is also geologically active, with its thick atmosphere and hydrocarbons seas playing a significant role that will not be discussed in detail here (see Jaumann et al (2009) for a review). Conversely, Ganymede and Callisto show older and more limited signs of surface exchange (Schenk et al, 2004).

## 2.1 Impact Processes

Multi-ringed structures observed on the icy worlds Callisto, Ganymede, and Europa range in size from the  $\sim 2000$  km diameter Valhalla basin ring system on Callisto (Kinnon and Melosh, 1980; Moore et al, 2004; Schenk et al, 2004) to the ~300 km diameter Tyre multi-ringed structure on Europa (Schenk et al, 2004; Schenk and Turtle, 2009). They all share morphological characteristics that suggest impact into a relatively thin brittle lithosphere underlain by a ductile or liquid subsurface (Kinnon and Melosh, 1980; Melosh, 1989). The scale of multi-ring basins on Callisto and Ganymede suggests the possibility of direct exchange between the ice shell and ocean of the satellites. However, the depth to the ice-ocean interface at the time of formation for these basins is not known, leaving open the possibility that their ice shells were not breached during the formation of these features. An abrupt transition from complex crater morphologies to multi-ring morphologies observed on Europa indicates a similarly abrupt transition from ice to water may occur at depths of 10 to a few 10s of km (Schenk et al, 2004) and suggests impacts that formed multi-ring structures could have sampled the satellite's subsurface ocean. However, a lack of radial faulting associated with the formation of multi-ring structures on Europa argues that they may not have breached its ice shell (Turtle, 1998; Kadel et al, 2000). While clear evidence for direct ice-ocean material exchange is not present in association with this process, the potential for convection within the ice shells of Callisto, Ganymede, and Europa (Shoemaker et al, 1982; Schubert et al, 2004; Barr and Showman, 2009) indicates that indirect ice-ocean exchange could still occur.

Palimpsests are impact features that appear to be unique to Callisto and Ganymede. They are generally circular to slightly elliptical albedo features that leave a barely discernable topographic imprint and are characterized by faint concentric lineations and, often, a central smooth region (Schenk et al, 2004; Patterson et al, 2010). Their diameters are measured in 100s of km and, similar to the older multi-ring basins, their formation has been attributed to impact into a relatively thin brittle lithosphere (Shoemaker et al, 1982). As with multi-ring basins, it is possible that direct ice-ocean exchange could have occurred when these features

formed, but not clearly so. However, as with the multi-ring basins and structures, indirect exchange of material is also a possibility.

Several numerical studies using hydrocodes have been performed to investigate under which conditions melt may be generated upon impact and impact cratering may excavate oceanic water to the surface (e.g., Artemieva and Lunine, 2003; Kraus et al, 2011; Senft and Stewart, 2011). For thin ice shells ( $\leq 10 \text{km}$ ), a projectile of a few kilometers in diameter is sufficient to break the entire shell and expose water to the surface (e.g., Turtle and Pierazzo, 2001; Lunine et al, 2010). For thicker ice shells, exposure of oceanic water is still possible if the projectile size is about half the ice shell thickness (e.g., Artemieva and Lunine, 2005; Lunine et al, 2010). Large impacts such as the one that formed the Menrya crater on Titan, for example, should have brought large volume of water to the surface and temporarily changed the climate of Titan by potentially rising the surface temperature by 80 K (Zahnle et al, 2014). Monteux et al (2016) also showed that an impactor of 25 km in radius at moderate velocity (~2 km s<sup>-1</sup>) was able to totally disrupt the ice shell and excavate huge volume of oceanic water to the surface. Even if such large impact events remain rare during the moon history, they have the potential to induce resurfacing from regional to global scale, for sufficiently large impacts.

#### 2.2 Tectonic Processes

400

401

402

403

404

405

406

407

408

409

410

411

412

413

414

415

416

417

419

420

421

422

423

424

425

426

427

430

431

432

433

434

435

436

437

438

439

442

443

444

Ridges on Europa come in a variety of morphological forms, are observed on length scales of up to 1000s of kilometers, and can range from linear to cycloidal to anastomosing in planform (Prockter and Patterson, 2009). Double ridges are by far the most common ridge type on Europa and are observed over most of the satellite's visible surface history (Figueredo and Greeley, 2000, 2004). Numerous models have been suggested for the formation of ridges on Europa, all of which appeal to the exploitation of a pre-existing fracture in Europa's ice shell. The most widely accepted model of ridge formation suggests that cyclical strike-slip motion on a pre-existing fracture will dissipate heat and cause the warmer, now more buoyant, ice flanking the fracture to uplift and form a double ridge (Nimmo and Gaidos, 2002; Han and Showman, 2008; Kalousová et al, 2016). This process could also create melt that would migrate down the fracture and, provided the fracture penetrates the brittle lithosphere, could provide a direct or indirect path of bringing surface material to Europa's subsurface ocean. The path taken would depend on the thickness and rheology of the shell. Other models of ridge formation suggest they could be pathways for fissure eruptions (Kadel et al, 1998), dike intrusions (Turtle et al, 1998), linear diapirism (Head et al, 1999), or melt squeezed to the surface via cyclical tidal (Greenberg et al, 1998). More recently, subsurface sills feeding cryoclastic eruptions has been proposed (Dombard et al, 2013; Craft et al, 2016). In contrast with the shear heating model, these models imply that ocean material would be brought to the surface or near surface.

Some double ridges and ridge complexes (another morphological feature class) on Europa are flanked by deposits that are relatively low albedo and extend for up to 10 km on either side of the feature they are associated with (Lucchitta and Soderblom, 1982; Belton et al, 1996). The dark material is likely a relatively thin surficial deposit that drapes over the preexisting terrain (Geissler et al, 1998;




Fig. 2 Impact and tectonic features of icy ocean worlds. (a) The prominent impact basin Valhalla on Callisto. The circular region is 300 km in diameter and basin rings extend 1500 km from the basin center. (b) The 340 km diameter palimpsest Memphis Facula on Ganymede. (c) An archetype double ridge on Europa, Androgeous Linea. (d) A dilational band, Astypalaea Linea, on Europa.

Fagents et al, 2000). These deposits may be continuous along the flanks of a ridge, or spaced in discrete subcircular regions along the margins of a ridge (Prockter and Patterson, 2009). Observations by the *Galileo* NIMS instrument suggest that low albedo deposits associated with tectonic features on Europa are composed of sulfates (McCord et al, 2002) or MgCl<sub>2</sub> (Brown and Hand, 2013; Ligier et al, 2016) that are converted into magnesium sulfates through radiolytic processes. The proposed compositions of low albedo deposits suggest that they were initially emplaced by an endogenic process and have subsequently been affected by exposure to the local radiation environment.

Ridges on Enceladus also come in a variety of forms (Patterson et al, 2018) but the most relevant of them for discussing ice-ocean exchange are the 'tiger stripes' of the South Polar Terrain (SPT). The SPT is a pervasively fractured, geologically young, and low-lying region bound by a quasi-polygonal circumpolar system of scarps that are intermittently broken by Y-shaped structures (Porco et al, 2006; Helfenstein, 2014). Within this terrain are the ridges Damascus Sulcus, Baghdad Sulcus, Cairo Sulcus, and Alexandria Sulcus, collectively referred to as

tiger stripes. These features are associated with anomalously high heat flows and are geologically active, as evidenced by eruptive jets (see Section 2.4) of water and other constituents (e.g., Porco et al, 2006; Hansen et al, 2008) that are likely sourced directly from Enceladus' subsurface ocean (Spencer et al, 2018).

461

462

464

465

466

467

468

469

470

471

472

475

476

477

478

479

480

481

482

483

484

485

488

489

490

491

492

493

494

495

497

500 501

504


505

506

Bands on Europa are another class of tectonic feature whose formation could facilitate ice-ocean material exchange. This feature can be subdivided into three morphological classes: dilational bands, bright bands, subsumption bands. Dilational bands, also referred to as pull-apart bands, are the more commonly observed feature type (Figueredo and Greeley, 2000, 2004). These bands have margins that can be easily reconstructed (Schenk and McKinnon, 1989; Pappalardo and Sullivan, 1996; Sullivan et al, 1998), indicating that their interiors consist of subsurface material that has been emplaced at the surface of Europa (e.g., Howell and Pappalardo, 2018). Dilational band formation represents a significant process by which Europa's crust has been resurfaced (Schenk and McKinnon, 1989; Pappalardo and Sullivan, 1996; Prockter et al, 2002). Two endmember models have been proposed for the formation of pull-apart bands. One is the tidal pumping model proposed by (Tufts et al, 2000). That model suggests that bands are part of a continuum process that begins with the formation of a fracture, progresses to a ridge, and ultimately ends in the formation of a dilational band. This mechanism proposes direct exchange of ocean material with the surface of Europa. The second model, by Procker et al (2002), proposes that band formation is distinct from that of ridges and involves solid-state material rising to fill the separating margins of a preexisting fracture in a manner analogous to terrestrial mid-ocean ridges. This mechanism would imply indirect exchange of ocean material with the surface. Analog wax experiments have indicated that oblique opening and shearing commonly associated with the formation of dilational bands is best explained with the latter model of formation (Manga and Sinton, 2004). Bright bands are linear features that disrupt preexisting terrain and have internal textures reminiscent of dilational bands. However, unlike that feature type, bright bands are far less common and have margins that do not appear as if they can be reconstructed. Formation mechanisms relying on dilational, contractional, and/or lateral deformation have all been proposed to explain the unique characteristics of this type of band (Prockter and Patterson, 2009). Depending on the formation mechanism used (or combination thereof), ice-ocean exchange is possible, but without additional data to test the proposed formation models, the potential importance of this feature type for material exchange is not as clear as it is with dilational bands. Recent work has introduced a new band feature class: subsumption bands (Kattenhorn and Prockter, 2014). This feature type has been observed within Falga Regio on Europa and is associated with the loss of surface material. It is not clear if material subducted in this manner would reach the ice-ocean interface, though.

## 2.3 Cryovolcanic and Outgassing Processes

The potential for cryovolcanic activity on Ganymede has changed significantly between analyses conducted using *Voyager* versus *Galileo* data. Based on *Voyager* images, dark material on Ganymede was interpreted to have been modified by cryovolcanic activity (Murchie and Head, 1989; Croft et al, 1994). This in-



508

509

510

511

512

513

514

515

518

519

520

521

522

523

524

525

527

529

530

531

532

533

534

537

538

Fig. 3 Oblique view of a depression found within Sippar Sulcus, Ganymede, and acquired during the G8 encounter at 179 m/pixel, where south is up. This feature has a surface texture that may be indicative of flow toward its open end, consistent with it being a source region for icy volcanic material. From (Patterson et al, 2010).

terpretation was supported by an apparent absence of small craters, embayment relationships observed in association with large craters, and smooth areas associated with tectonic and impact features (Casacchia and Strom, 1984; Murchie et al, 1990; Schenk and Moore, 1995). Groove lanes that pervasively disrupt dark material on Ganymede were interpreted to represent regions of resurfacing by cryovolcanic flows, which were subsequently tectonized in some areas to form grooves (Golombek and Allison, 1981; Golombek, 1982; Shoemaker et al, 1982; Allison and Clifford, 1987). However, higher-resolution Galileo image data imaging of Ganymede revealed no unequivocal observation of lobate materials with an identifiable source vent or any other identifiable morphology related to cryovolcanism associated with dark material (Prockter et al, 2000). Candidate cryovolcanic units identified from Voyager data at lower resolution on the basis of embayment and texture instead appeared to be the result of fluidized impact ejecta (Pappalardo et al, 2004) and dark smooth materials in topographic lows appeared to have accumulated by downslope movement of loose material, instead of by some cryovolcanic mechanism (Prockter et al, 1998). Higher-resolution Galileo image data of groove lanes on Ganymede have also lacked clear morphological evidence for flow fronts, source vents, embayment relationships, or any other evidence suggestive of cryovolcanic emplacement. However, indirect evidence for volcanic resurfacing has been identified in the form of small isolated caldera-like features (Lucchita, 1980; Schenk and Moore, 1995; Spaun et al, 2001) and smooth, topographically low bright lanes (Schenk et al, 2001).

For Titan, the only ocean world with a dense atmosphere, evidence of outgassing comes from the presence of  $^{40}$ Ar in Titan's atmosphere (Niemann et al, 2005; Waite et al, 2005; Atreya et al, 2006) because  $^{40}$ Ar is produced by the decay of  $^{40}$ K that is initially contained in the silicate fraction. The amount of  $^{40}$ Ar in Titan's atmosphere was measured by the Gas Chromatograph Mass Spectrometer (GCMS) onboard the *Huygens* probe in 2005 (Niemann et al, 2005) and by the *Cassini* Ion and Neutral Mass Spectrometer (INMS) (Waite et al, 2005). The value was revised to 3.39 ( $\pm 0.12$ )  $\times 10^{-5}$  mole fraction by Niemann et al (2010). Depending on the elementary composition of the silicate fraction, the outgassing corresponds to 5 to 20% of the total amount of  $^{40}$ Ar produced by the decay of  $^{40}$ K. Another clue for the existence of exchange process comes from the presence

of methane in Titan's atmosphere because methane is destroyed by photolysis. Current models (Wilson and Atreya, 2000; Bézard et al, 2014) suggest that the present amount of methane would disappear in less than 30 Myr, which is a short time relative to geological timescales. Therefore, methane has to be resupplied into the atmosphere, and endogenic (e.g., cyrovolcanic) processes have been proposed as a possible process (Tobie et al, 2006). Potential cryovolcanic features on Titan are relatively young, not widely distributed across the surface, and include flow fields near Hotei Arcus, Tui Regio, and Ganesa Macula (see Jaumann et al (2009) for a review).

## 2.4 Plume Processes

As described in Section 2.2, there are tectonic processes on Enceladus and Europa that can provide potential (in the case of Europa) or actual (in the case of Enceladus) conduits for ice-ocean exchange relating to plume activity.

For Enceladus, approximately 100 supersonic jets of gas and ice grains have been observed to erupt from the four SPT tiger stripes to form a large plume towering above the south pole (Spahn et al, 2006; Porco et al, 2006; Hansen et al, 2008; Porco et al, 2014; Spitale et al, 2015). Observed plume intensities vary between 100 kg/s and 1000 kg/s of water vapour, with an average of about 200 kg/s, escaping into the plume (Hansen et al, 2011, 2017). The vapour redeposits onto the vent's ice walls or condenses to tiny ice grains (e.g., Ingersoll and Pankine, 2010; Schmidt et al, 2008; Yeoh et al, 2015), and a substantial part of the ice grains appear to be frozen ocean spray entrained in the flow that might directly sample the composition of the ocean (Postberg et al, 2009, 2011). Estimates for the gas to ice ratio in the plume vary greatly, although recent estimates suggest an average value of  $\sim 10$  (Kempf et al, 2018; Postberg et al, 2018a). While the ejection speeds for plume vapour are generally above Enceladus' escape speed (Goldstein et al, 2018), only a fraction of the ice grains escape the moon's gravity to form Saturn's E ring (Kempf et al, 2018) and a greater part falls back to form surface deposits (Scipioni et al, 2017; Southworth et al, 2019).

The jets and plume are temporally and spatially variable. Jets appear to turn on and off on typical time scales of years, indicating occasional opening / sealing of certain ice vents (Nimmo et al, 2014), and systematic variations observed across the fissures suggest trends in the composition of the plume material and/or variations in the plumbing connecting these reservoirs to the surface (Hedman et al, 2018). In contrast, plume activity is coupled most prominently to the moon's orbital period, with brightness variations on the order of years as well (Hedman et al, 2013; Nimmo et al, 2014; Ingersoll and Ewald, 2017); variations in the integrated emitted gas flux over time seem to be milder (Hansen et al, 2017; Teolis et al, 2017).

The detection of silica nano particles (Hsu et al, 2015), salts, and large organic molecules in the erupted ice grains (Postberg et al, 2009, 2011, 2018b) in combination with  $\rm MH_4$  and  $\rm H_2$  measured in the plume (Waite et al, 2017) suggests that material originating from the moon's rocky core enters the plume. This indicates that the tiger stripe fractures penetrate the entire thickness of the ice shell, tapping into the global ocean underneath (Porco et al, 2006; Kite and Rubin, 2016; Spencer et al, 2018). From buoyancy arguments, water should fill large parts

of these fractures and the level of neutral buoyancy should be situated at  $\sim 90\%$  of the distance from the ocean to the moon's surface, above which the fractures would be vapor-filled. With an apparent ice shell thickness of not more than 5 km (e.g., Čadek et al, 2019), it seems plausible that liquid water could be situated at only a few hundred meters depth within the fractures with some variability ( $\sim 10$ s of meters) due to flushing from tidal flexing of the crust (Kite and Rubin, 2016). Cassini measurements constrain the outlet diameters to be < 10 m (Goguen et al, 2013), and models suggest that the average width of cracks narrows to less than a few 10s of centimeters above the water surface (Schmidt et al, 2008; Postberg et al, 2011; Nakajima and Ingersoll, 2016) and is on the order of 1 m for the water filled portion (Kite and Rubin, 2016; Spencer et al, 2018).

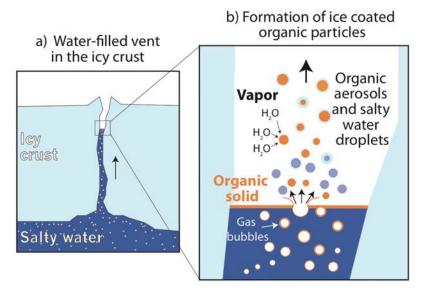


Fig. 4 Schematic of the formation of ice grains from heterogeneous nucleation (not to scale). (a) Ascending gas bubbles in the ocean efficiently transport organic material into water-filled cracks in the south polar ice crust. (b) Organics ultimately concentrate in a thin organic layer on top of the water table inside the icy vents. When gas bubbles burst, they form aerosols made of insoluble organic material that later serve as efficient condensation cores for the production of an icy crust from water vapor, thereby forming organic-rich particles. Another effect of the bubble bursting is that larger, pure saltwater droplets form, which freeze and are later detected as salt-rich ice particles in the plume and the E ring. The figure implies the parallel formation of both organic and saltwater spray, but their formation could actually be separated in space (e.g., at different tiger stripe cracks) or time (e.g., dependent on the varying tidal stresses). From Postberg et al (2018b).

The mechanical and thermodynamic driver of the plume is evaporation of ocean water from the water surface inside back-pressured ice vents (Spencer et al, 2018). There, temperatures and pressures are close to the triple point of water, which allows water to evaporate efficiently. Together with volatile gases emerging from depth or exsolving from the ocean water, vapor is quickly accelerated to supersonic speeds (Hansen et al, 2008) by the pressure gradient to nearby open space (Goldstein et al, 2018). During this ascend, the gases cool substantially and, depending

on their composition, will partially condense onto walls and into ice grains (Waite et al, 2017; Bouquet et al, 2019; Khawaja et al, 2019). Almost pure water ice grains and most of the likewise salt poor, but organic-bearing grains are thought to form in this way from supersaturated vapor inside (Schmidt et al, 2008; Postberg et al, 2009) and at the outlets (Yeoh et al, 2015) of ice vents. The majority of ice grains in the plume are in a crystalline state (Dhingra et al, 2017), indicative of formation temperatures above 135 K.

The apparent heterogeneity of ice grain compositions strongly argues for different grain formation mechanisms (Fig. 4). Salty ice grains are thought to be frozen ocean spray generated when bubbles burst at the water surface inside the vertical cracks (Postberg et al, 2009, 2011). These bubbles might be formed from either mildly boiling water close to its triple point or upwelling volatile gases (e.g., CO<sub>2</sub>, CH<sub>4</sub>, or H<sub>2</sub>). Consequently, these grains seem to be samples of oceanic near-surface waters (Postberg et al, 2009). A similar mechanism has been proposed to form ice grains containing complex organic substances in high concentrations. In analogy to similar processes on Earth's oceans (e.g., Wilson et al, 2015), this solid organic material might have accumulated as part of an organic film near the oceanic surface. Upon bubble bursting, these organics become aerosolized and then serve as condensation cores to form a water ice crust that is entrained in the vapor flow rising through Enceladus' ice vents (Postberg et al, 2018b).

For Europa, the first tentative telescopic detection of a plume occurred during a Hubble Space Telescope observation in December 2012. Localized ultraviolet line emission of hydrogen and oxygen were attributed as dissociative products of H<sub>2</sub>O vapor (Roth et al, 2014). Using off-limb observations while absorbing background light during Europa transits in front of Jupiter, Sparks et al (2016, 2017) twice found indications for a plume at identical positions by. However, both authors also report non-detections on several occasions, indicating either sporadic or at least highly variable activity. In a reanalysis of Galileo magnetometer data recorded below 400 km altitude during the space crafts closest Europa flyby, Jia et al (2018) reported anomalies consistent with plume activity close to the position of the Sparks et al (2016, 2017) observations. Each of the individual observations does not provide unequivocal proof of a plume. However, the sum of all observations with three different techniques, argue strongly for some level of at least intermittent venting activity. The origin of these putative plumes, however, remains an open question. Although a similar interpretation has been invoked for Europa as Enceladus (Southworth et al, 2015), the absence of correlation with true anomaly (Sparks et al, 2017) and the much larger gravity on Europa challenge this interpretation.

## 2.5 Chaos Terrain

605

607

608

609

610

611

612

613

614

618

619

620

621

622

623

624

625

626

627

630

631

632

633

634

635

636

637

638

644

647

648

A terrain unique to Europa, and covering approximately a quarter of its surface, is termed Chaos. Chaotic terrain is formed by disruption of the preexisting surface into isolated plates, coupled with the development of lumpy matrix material between the plates. Models for the formation of chaotic terrain that have been proposed in the literature fall into 1 of 5 categories – melt-through, diapirism, brine mobilization, sill injection, or impact – and are reviewed in Collins and Nimmo (2009). The melt-through model for chaos formation was born from the visible sim-

653

654

655

656

657

658

659

661

662

666

667

668

671

672

673

674

676

677

678

679

681

684

685

ilarity of plates in chaotic terrain to terrestrial pack ice (Carr et al, 1998; Greeley et al, 1998). In this model, a heat source at the base of the icy shell facilitates melting of the overlying ice, exposing the ocean below, and leading to the formation of plates equivalent to icebergs that float in a matrix of refrozen ocean material (Greenberg et al, 1999; Thomson and Delaney, 2001). The diapirism model for chaos formation proposes that the morphology of chaotic terrain and pits, spots, and domes (collectively termed lenticulae) represents the surface expression of rising diapirs (Pappalardo et al, 1998; Rathbun et al, 1998; Figueredo et al, 2002; Mével and Mercier, 2007). Such diapirs would develop due to either thermal or compositional buoyancy within the ice shell (Barr and Showman, 2009). In another model of chaos formation, Head and Pappalardo (1999) and Collins et al (2000) suggest that the formation of matrix material arises from partial melting of non-water-ice, low-melting-point materials and the mobilization of resulting briny liquids within the ice shell. Another way to deliver liquid into the icy shell of Europa is to inject it directly from the ocean. In this formation model, sills of melt form within Europa's icy shell from pressurized water injected from fractures that penetrate its base (Crawford and Stevenson, 1988; Collins et al, 2000; Manga and Wang, 2007). Here, ice-water interactions and freeze out of the liquid sill describe the unique morphological and topographic characteristics of chaos on Europa (Schmidt et al, 2011). Finally, morphological similarities between chaotic 669 terrain on Europa and terrestrial explosion craters (Billings and Kattenhorn, 2003) 670 have led to the suggestion of an impact origin for the formation of chaos (Cox et al, 2008; Cox and Bauer, 2015). In this model, floating plates of the original ice surface are preserved in a slushy matrix, filling an irregular hole in the ice left by the explosion crater.

#### 3 Ice Shell Dynamics and Exchange Processes 675

Exchange processes between the deep ocean and the surface can provide key information about the chemistry and organic content of the ocean, including the chemical processes at work at the rocky core/ocean interface, as has been demonstrated for Enceladus. Similarly important is assessing the downward transfer from the surface to the ocean since surface material may provide compounds, such as oxidants, required to maintain the chemical disequilibrium between the ocean and possible hydrothermal fluids in the rocky core, a process that seems required for life (Hand et al, 2007). Exchange between the ocean and the surface involves transport through the icy shell.

## 3.1 Thermal State of the Ice Shell

The thickness of the outer ice shell is the principal characteristic that influences potential exchanges between the interior and the surface (Chyba and Phillips, 2002). 687 It is controlled by thermal equilibrium between the shell and the subsurface ocean, which depends on how the energy from internal heating (radiogenic and/or tidal) is transported through the ice shell – both conduction and subsolidus convection 690 are suitable heat transport mechanisms (e.g., Spohn and Schubert, 2003; Mitri 691 and Showman, 2005; Tobie et al., 2006). The temperature profile is quite different 692

between a conductive (colder) and a convective (warmer) shell. Moreover, various studies have shown that the convective processes can be separated into different regimes (e.g., Moresi and Solomatov, 1995). In the stagnant lid regime, a thick conductive lid is present on top of the convective layer which effectively slows down the heat transfer and possibly limits the exchange between the ocean and the surface, while in the mobile lid regime, which represents plate tectonics, the lid is thinner and more heat and/or material can be transferred (Fig. 5a).

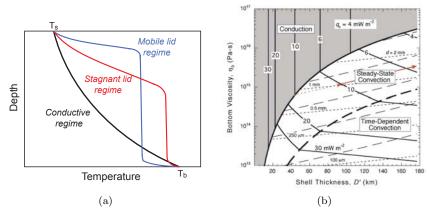


Fig. 5 (a) Conductive (black) and convective thermal profiles in the stagnant (red) or mobile (blue) regime in the ice shell and (b) occurrence of convection (stationary or time-dependent) as a function of ice shell thickness and bottom viscosity in the stagnant lid regime (McKinnon, 2006).

Subsolidus convection is an efficient way to transport material between the deep interior and the surface. On Earth, this process is coupled with plate tectonics that leads to the major tectonic features such as mid-ocean ridges, subduction zones, and transform faults. It also produces most of the volcanism. Terrestrial convection is also characterized by the presence of hot plumes that form at a hot thermal boundary layer or are triggered by the presence of partial melt (Ogawa, 2014). Although it is controlled by the same physical processes, thermal convection in icy shells differs significantly from terrestrial mantle convection for several reasons. First, silicate mantles are heated from within by radiogenic decay while icy mantles are mostly heated from below and, in some cases, from within by tidal heating. Second, internal melting creates a negative buoyancy due to the high density of liquid water relative to ice, while in silicate mantles, it favors the rise of hot thermal upwellings. Third, in the case of an icy crust above an internal ocean, the bottom interface is not fixed as for silicate mantles but evolves depending on crystallization/melting processes.

Thermal evolution models have provided some constraints on the ice shell thickness of ocean worlds in our solar system although more information is needed to obtain accurate present-day estimates. According to models, the outer ice shells can undergo large thickness variations during their evolution (Hussmann et al, 2002; Sotin et al, 2009; Mitri et al, 2010) and potentially produce multiple transitions between conductive and convective states (Mitri and Showman, 2005). The cou-

722

723

724

725

726

727

728

729

730

731

732

733

735

736

737

738

739

740

741

742

743

745

746

747

748

749

750

751

752

753

754

755

756

757

758

759

760

761

762

763

764

765

767

768

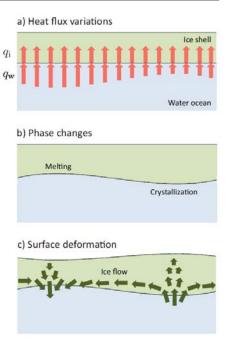
769

pling between the thermal and orbital evolution of Europa and Ganymede together with Io in the Laplace resonance could have produced multiple heat pulse events, potentially producing tectonic activity such as grooved terrains on Ganymede and internal melting in the crusts (Showman and Malhotra, 1997; Bland et al, 2009). For most satellites, except probably Enceladus (Choblet et al, 2017a), tidal heating mainly occurs in the ice shell, where the visco-elastic timescale can be of the order of the orbital period of the tidal forcing (Tobie et al, 2003; Sotin et al, 2009; Beuthe, 2013). Tidal heating in thin ice shells is larger at the poles than at equatorial regions by a factor of about four (Tobie et al, 2003; Beuthe, 2013) and also strongly depends on regional shell structure (e.g., the presence of faults) and thickness variations, since the tidal stress is approximately inversely proportional to the local shell thickness (Souček et al, 2016; Běhounková et al, 2017; Beuthe, 2018; Souček et al, 2019).

Although the question of thickness and thermal state of the ice shells is not satisfactorily resolved, various models of solid state convection have been developed. Consolmagno and Lewis (1978) initiated these studies, and more realistic models have subsequently been developed (e.g., Deschamps and Sotin, 2000; Tobie et al. 2003; Barr and Pappalardo, 2005; Mitri and Showman, 2005; Barr and McKinnon, 2007; Han and Showman, 2010; Běhounková et al. 2015; Weller et al. 2019) once it was discovered that taking into account the variability of viscosity was key to a good description of heat transfer by convection (Davaille and Jaupart, 1993; Moresi and Solomatov, 1995). The vigor of convection is measured through the non-dimensional Rayleigh number with the two main parameters being the ice shell thickness and the ice viscosity. Heat transfer by convection can become more efficient than by conduction as the layer thickens because the conductive heat flux is inversely proportional to the thickness of the layer. The critical value of the thickness at which convection starts has been investigated by a number of studies that included different complexities in the viscosity laws applicable to ice (e.g., Deschamps and Sotin, 2000; Mitri and Showman, 2005; Barr and McKinnon, 2007) and showed that the likelihood of subsolidus convection in the icy shells of ocean worlds depends strongly on the deformation properties of ice.

The creep behavior of ice I has been studied in laboratory (e.g., Durham and Stern, 2001; Goldsby and Kohlstedt, 2001; De La Chapelle et al, 1999) and observed on terrestrial glaciers (e.g., Hudleston, 2015). Several mechanisms can occur to accommodate the deformation rate of ice: propagation of dislocations, diffusion, grain boundary sliding, and basal slip, each of them dominating in certain conditions. The deformation rate can be expressed as a combination of these different processes (Goldsby and Kohlstedt, 2001) and depends on pressure (P), temperature (T), shear stress  $(\tau)$ , and grain size (d), which also depends on the P-T- $\tau$ conditions. Although each process has been well characterized, the grain size is poorly constrained for icy moons (Barr and McKinnon, 2007). Yet its knowledge is crucial to determine the icy shells' thermal state since the smaller the grain size, the lower the value of viscosity and thus the thinner the layer at the onset of convection. Barr and McKinnon (2007) suggest that the minimum thickness for convection to initiate in large ocean worlds such as Ganymede would be between 35 and 66 km for grain sizes of 3 to 8 mm, respectively. In a study applied to Callisto, McKinnon (2006) proposes maps showing the conditions for convection to exist as a function of the viscosity at the ice/ocean interface and the thickness of the ice layer (Fig. 5b). Although the domain for convection seems large and suggests

Fig. 6 Sketch of the processes occurring at the ice/water interface and their consequences for the ice shell evolution (Kvorka et al, 2018). (a) The normal component of heat flux is not generally continuous at a phase interface. Melting occurs in regions where heat flux from the ocean is larger than heat flux in the ice shell. The opposite situation leads to crystallization. (b) In regions of melting, the ice shell loses mass and its thickness decreases. Crystallization is accompanied by ice mass gain and ice shell thickening. Both processes tend to restore the heat flux balance at the boundary. (c) Undulations of the ice/water interface generate pressure gradients that induce flows in the ice shell. These flows deform the upper boundary of the shell. Depressions develop above the regions of melting, while the surface tends to rise above the regions of crystallizations.



that convection would be dominant for thicknesses larger than 20 km, note that the value of the corresponding grain size is less than 1 mm, which is more than on order of magnitude smaller than the values predicted in Barr and McKinnon (2007). Note also that the grain size evolution model predicts an increase in grain size after convection starts, leading to increased viscosity and less vigorous convection. Finally, the presence of impurities would affect the grain size of ice as it has been observed and modeled in cold ice sheets on the Earth (Durand et al, 2006). Convection processes in the icy crust may have been intermittent on Ganymede, Titan (Tobie et al, 2005, 2006), Europa (Hussmann et al, 2002), and Enceladus (Barr, 2008), and a definite answer has to await measurements by future missions.

## 3.2 Global Dynamics of the Ice Shell

771

772

773

774

775

776

777

778

779

780

781

782

783

784

785

786

787

788

790

791

792

Long-wavelength topography and gravity can be used to constrain the lateral variations in shell thickness. Its amplitude and pattern provide insights on the thermal state and global dynamics of the ice shell as well as on the coupling with the underlying ocean (e.g., Nimmo et al, 2011). In combination with heat production within the ice shell, strong heat flux anomalies coming from the seafloor and heat flux patterns due to oceanic circulation can lead to a modulation of the ice/ocean interface. The 3D structure of the ice shell and its global dynamics thus result from a balance between the heat transfer through the ice shell, melting/crystallization processes at the base and within the ice shell, and lateral ice flow (Čadek et al, 2017; Kvorka et al, 2018)(Fig. 6).

From the inversion of the topography and gravity data collected by *Cassini*, maps of ice shell thickness have been inferred by several studies on Titan (Lefevre

797

798

799

800

801

802

803

804

805

808

809

810

811

812

813

814

815

816

817

818

819

820

823

824

825

et al, 2014; Mitri et al, 2014; Kvorka et al, 2018) and Enceladus (Čadek et al, 2016, 2019; Beuthe et al, 2016; Hemingway and Mittal, 2019). On Titan, the longwavelength topography is associated with small gravity anomalies indicating a high degree of compensation (e.g., Durante et al, 2019). The observed topography, characterized by relatively small amplitudes (about 1 km peak to peak) and an anomalous equatorial bulge (the poles are about 300 m lower than the equator) can be explained either by a deflection of the ocean/ice interface (Nimmo and Bills, 2010; Hemingway et al, 2013; Lefevre et al, 2014) or by density variations in the upper crust, likely due to heavy hydrocarbon clathrates (Choukroun and Sotin, 2012). Assuming that surface topography is due to ice/ocean interface deflection, the inferred deflection amplitude (±5 km) indicates a very slow ice flow at the base of the ice shell. It also implies a conductive and highly viscous ice shell above a relatively cold ocean (T < 250 K) (Lefevre et al, 2014; Kvorka et al, 2018). By modeling the shape evolution of Titan's ice shell including diffusive heat transfer through the ice shell, heterogeneous tidal heating in the ice shell, heat flux anomalies from the ocean and basal ice flow, Kvorka et al (2018) show that the observed topography is not consistent with tidal heating pattern in the ice shell and rather indicates heat flux anomalies in the ocean (Fig. 7a). The anomalous topographic bulge would be consistent with lateral variations of ocean heat flux on the order of 0.1-1 mW/m<sup>2</sup>, characterized by upwelling of warm water in polar regions and downwelling of cold water at low latitudes (Kyorka et al, 2018). The origin of this oceanic flow is unclear. It may be a natural flow for the present-day ocean configuration or it may result from heat flux forcing from the base of the ocean (Soderlund, 2019).

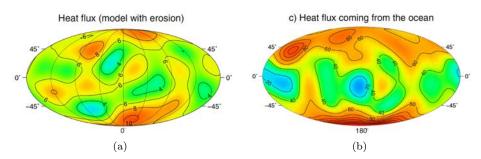


Fig. 7 Heat flux anomalies from the ocean derived from the ice shell thickness variations, assuming a conductive ice shell, on (a) Titan for a model including surface mass redistribution by erosion (Kvorka et al, 2018) and (b) Enceladus (Čadek et al, 2019).

Using a similar approach, Čadek et al (2019) estimated the heat flux anomalies at the bottom of Enceladus' ice shell in order to explain the observed topography (Tajeddine et al, 2017) and gravity (Iess et al, 2014). Compared to Titan, the ice shell thickness variations are much larger, ranging from 5 km at the south pole to 35 km at the equator that are associated with heat flux anomalies about ten times larger than on Titan (Fig. 7b). By modelling the ice flow driven by variations in hydrostatic pressure on the ice/water interface, Čadek et al (2019) demonstrated that Enceladus' ice shell is in a steady state, with melting located in polar regions and crystallization occurring in the equatorial region. The observed pattern is

consistent with the heat flux pattern predicted by tidally-heated water flow in the porous core of Enceladus (Choblet et al, 2017a), likely modulated by oceanic flow (Soderlund, 2019).

The global shape data of Europa retrieved from Galileo limb profiles indicate that, if variations exist, they should be relatively small, thus implying an efficient ice flow at the base of the shell (Nimmo et al, 2007) or redistribution of topography through pressure-induced melting and freezing (Soderlund et al, 2014). The absence of significant ice shell thickness variations does not imply that there is no significant heat flow anomaly at the base of the ice shell. As shown by Čadek et al (2017), any ice/ocean deflection relaxes much faster in Europa's conditions than in Enceladus' case because of its larger size. For the same ice shell thickness and viscosity structure, the relaxation rate is 100 times faster on Europa than on Enceladus, requiring a large heat flux anomaly to build up significant long-wavelength topography. Ashkenazy et al (2018) modeled the global meridional ice flow in Europa's ice shell due to pressure gradients associated to equator-to-pole ice thickness variations. They show that the thickness variations barely exceed a few kilometers and are limited by ice flow and oceanic heat transport.

## 3.3 Melt Transport

While the observations of plumes at Enceladus and Europa support the possibility of liquids present within their ice shells, the physical processes leading to near-surface melting and liquids accumulation within the crust or their emplacement on the surface are still subject to discussion. Generation of liquids within the icy crust requires a heat source, such as tidal heating, and/or the presence of a secondary phase depressing the melting point. Two geodynamical contexts have been proposed for generation of melts by enhanced tidal heating inside the ice shell: either in hot upwelling plumes as a result of thermally-reduced viscosity (e.g., Sotin et al, 2002; Tobie et al, 2003; Běhounková et al, 2010) or along the faults due to tidally-activated strike-slip motions (e.g., Gaidos and Nimmo, 2000; Nimmo and Gaidos, 2002). Alternative sources of liquids would be a direct connection from the subsurface ocean through water-filled cracks (Fig. 8a, Section 2.4) and impact cratering (Fig. 8b, Section 2.1).

Contrary to the analogous setting on the Earth (silicate solids being denser than their melts), the negative buoyancy of water with respect to ice I is often seen as an obstacle to maintaining englacial water (Tobie et al, 2003; Kalousová et al, 2016). However, several possibilities have been proposed to overcome the negative buoyancy of water (e.g., Fagents, 2003; Hammond et al, 2018): (i) volatiles such as  $\rm CO_2$ ,  $\rm CO$ , or  $\rm SO_2$  may be exsolved in water thus significantly increasing the fluid buoyancy, (ii) non-ice substances may be present in water or ice which will modify the density contrast between the two phases - either by decreasing the fluid density (e.g.,  $\rm NH_3$ ,  $\rm CH_4$ ,  $\rm N_2$ ) or by increasing the ice density (silicate particles, clathrates), (iii) compaction and associated low permeability of ice that allows an accumulation of melts within the shell, and (iv) partial freezing of a discrete liquid reservoir will lead to its overpressurization, which may further promote cracking and lead to water ascent.

Over long timescales, oceanic materials – either in the form of melt pockets or solid phase (salts, clathrate) – can be advected from the ice/ocean interface to the

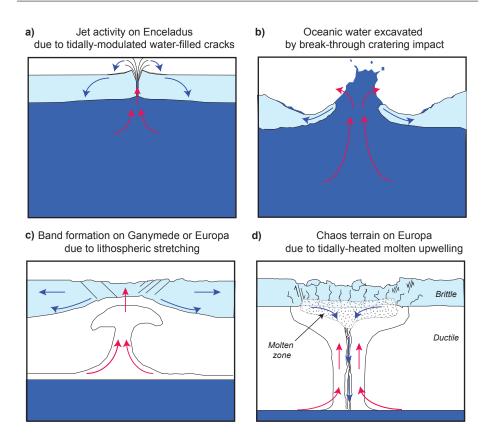


Fig. 8 Four possible mechanisms leading to exchange between the subsurface ocean and the surface, which are mostly controlled by the ice shell thickness and the force acting on it: a) oceanic water injection and associated jet activity requiring relatively thin shells ( $\lesssim 5$  km) and strong tidal forces (after Postberg et al, 2018b); b) oceanic water excavation due to breakthrough cratering impact requiring ice shell thickness and impactor radius to be of comparable size (after Lunine et al, 2010); c) indirect transport of oceanic materials by upwelling ices from the ocean/ice interface to shallow depths, associated with band formation and lithospheric stretching, occurring in 10-20 km thick shells under the action of significant tectonic stress (after Howell and Pappalardo, 2018); d) ice melting at shallow depths by tidally-heated thermal plumes and potential percolation of meltwater to the ocean, occurring for relatively thick ice shells ( $\gtrsim 25$  km) subjected to significant tidal forcing (after Sotin et al, 2002).

surface by thermal convection. The conductive lid separating the convective part from the surface (Fig. 5a) acts as a barrier for chemical exchanges. Rupture of the conductive lid, either by large-scale tectonic stresses and melt-induced collapse (Fig. 8c-d), is required to allow the exposure of materials brought by convective upwellings. Rupture of the lid provides also a mean to recycle surface materials to the subsurface and potentially to advect them to the ocean (Kattenhorn and Prockter, 2014; Johnson et al, 2017; Klaser et al, 2019). In numerical simulations of thermal convection in icy shells, melting of water and its transport is often completely neglected (e.g., Han and Showman, 2005, 2010) or highly simplified

(Běhounková et al, 2012). Some authors, however, have included water generation and considered its dynamic effect on the ice flow (Tobie et al, 2003; Kalousová et al, 2016). In these studies, the water content (porosity) is computed but the ice is considered to be effectively impermeable to the interstitial water transport (percolation) and water is thus simply advected by the flowing ice. These authors found that the occurrence of a few percents of water leads to fast (with respect to convection time scales) destabilization of the partially molten region, thus not supporting the long term stability of liquid water bodies. Let us note however, that only pure ice was considered and that the addition of salts may promote the melting process while the addition of volatiles may improve the buoyancy of the liquid. Alternatively, the water transport by interstitial percolation has been modeled by using a two-phase mixture formalism by Kalousová et al (2014) for Europa and Hammond et al (2018) for Triton. The drawback of these studies is that they only consider a one-dimensional geometry and thus neglect water advection by flowing ice (cf. above). The only simulations that took into account both water transport mechanisms, i.e. advection by ice and interstitial percolation, have been performed for the high-pressure ice layers of Ganymede (Kalousová et al, 2018; Kalousová and Sotin, 2018) and Titan (Kalousová and Sotin, 2019). More details can be found in Journaux et al (2019) (this issue). On the basis of the effect of melt on the dynamics and structure of the high-pressure ice layer, one can predict that a temperate layer (i.e. with temperature following the melting curve) would be present at the icy crust/ocean interface but details on its characteristics must await dedicated work.

Models have also been constructed to assess the possibility of cryolava ascent on the surface of icy satellites. Manga and Wang (2007) found that overpressure generated by freezing a few kilometers of ice is not sufficient for liquid water to erupt on the surface of Europa, while it may be sufficient on smaller satellites such as Enceladus. However, Quick and Marsh (2016) and Quick et al (2017) found that cryolava may reach Europa's surface at temperatures as high as 250 K and undergo rapid cooling to form cryovolcanic domes. Even if the liquids do not reach the surface, they may be placed in the shallow subsurface where processes such as impact cratering can transport the deposited material on the surface.

The presence of near-surface liquid reservoirs was proposed to explain some ocean world surface morphologies in comparison with Earth-like processes. Michaut and Manga (2014) and Manga and Michaut (2017) investigated thermo-mechanical constraints on the emplacement and evolution of liquid water sills and proposed that Europa's pits, domes, and small chaos morphology could result from the evolution of these sills located at depths of 1 to 5 kilometers. Moreover, they suggest that the pits should be located above bodies of liquid water, which is in agreement with Schmidt et al (2011) who proposed that Europa's chaos terrains form above liquid water lenses  $\sim 3$  kilometers below the surface. Walker and Schmidt (2015) investigated the effects of a subsurface liquid water body on the flexural response of an ice shell and the resulting topography. Their results reproduce the observed geology of Europa's chaos terrains as well as Enceladus' SPT, suggesting that they both formed by the ice collapse above a liquid water body. Similarly, sills and dikes have also been implicated for the formation of ridges on Europa (Dombard et al, 2013; Johnston and Montési, 2014; Craft et al, 2016).

## 4 Ocean Dynamics and Exchange Processes

Oceans are an essential component of the ice-ocean exchange process as the intermediary layer between the outer ice shell and the underlying mantle/high pressure ice layer. Moreover, because the oceans are nearly inviscid and strong currents are expected, heat and materials are transported relatively quickly across them. Fluid motions within icy satellite oceans are driven by convection due to thermocompositional density gradients, mechanical forcings (e.g., tides, libration, and orbital precession), and magnetic forcing due to electromagnetic pumping. The resulting flows will promote mixing within the bulk ocean, which will influence the distribution of thermo-compositional gradients, especially along the seafloor and ice-ocean interface, and potentially have important implications for the ice shell and habitability.

#### 940 4.1 Convection

## 4.1.1 Hydrothermal Plumes

The earliest efforts to understand ocean dynamics within icy worlds focused on local circulation driven by hydrothermal plumes upwelling from the rocky interior (Thomson and Delaney, 2001; Goodman et al, 2004). The goal of these efforts was to explore connections between localized seafloor heating and geological features on the surface of Europa's ice crust. Initial work in this area (Thomson and Delaney, 2001) argued that Coriolis forces would constrain the outward spread of the turbulent buoyant plume, creating a narrow "chimney" of warm fluid which could potentially deliver hydrothermal heat to a narrow patch of ice despite the depth of the ocean, and speculated that they could form the 5-20 km diameter lenticulae (Greenberg et al, 1999) or pits, domes, and spots (Pappalardo et al, 1998) commonly seen on Europa's surface. They further noted that these forces would create anticyclonic (counter-clockwise in the northern hemisphere) currents at the ice-water interface, which were consistent with the apparent motion of ice rafts in the large Conamara Chaos (Spaun et al, 1998).

Later work based on theoretical scaling laws for point-source plumes (Fernando et al, 1998), supplemented with laboratory tank experiments (Goodman et al, 2004) and numerical simulations (Goodman and Lenferink, 2012), demonstrated that while the plumes would have a narrow aspect ratio, they would still be at least 20-50 km in diameter, far wider than the common sizes of pits, domes, and spots, suggesting that these features were more likely created by internal ice dynamics. However, the plume size was found to be compatible with the largest chaos regions on Europa. Temperature anomalies were found to be very small (mK) and flow velocities very weak (mm/s), making it unlikely that hydrothermal plumes would have any direct mechanical effect on the overlying ice layer. Mantle heat transport calculations by Lowell and DuBose (2005) also support the lack of melt-through events by hydrothermal plumes.

More recent work by Farber and Goodman (2014) included a better treatment of planetary rotation in these plumes and studied their implications for astrobiology. In Earth's oceans, the horizontal component of the planetary rotation axis (perpendicular to gravity) can be ignored, but this approximation is not valid for

convection in deep icy world oceans. As a result, hydrothermal plumes should rise parallel to the planetary rotation axis (i.e. diagonally), rather than vertically. This would cause a plume's projection onto the ice surface to be an ellipse with the long axis oriented toward the pole. Hydrothermal plumes are also astrobiologically significant, both in providing a route for metabolically significant molecules to move from seafloor to surface, and for delivering potential biosignatures to the ice. Farber and Goodman (2014) also showed that tracer particles require thousands of years to move from top to bottom of Europa's ocean.

One important caveat remains, however. Local convective plumes will rise through a background ocean whose properties are determined by the ocean composition and global circulation. Compositional modification of these results is discussed below, and global convective flows are discussed in Section 4.1.2.

The extent to which hydrothermal plumes will buoyantly rise depends on the ocean composition. In a freshwater ocean, buoyancy of the plumes depends on its temperature relative to the surrounding ocean water; since the warmer plumes are less dense, they are expected to reach the ice-ocean interface. However, the thermal expansion coefficient of water is negative between 0 and 3.98 °C (at 1 bar) such that the maximum fluid density is reached below at a temperature above the freezing point. As a result, the ocean would have a stable "stratosphere" beneath the iceocean interface that would prohibit further rising of the plume (Melosh et al, 2004). Increased pressure and ocean salinity move the temperature of maximum density towards the freezing temperature, reducing this effect. These temperatures coincide at pressures exceeding 27 MPa and salinities exceeding ~3 wt% for both seawater and magnesium sulfate compositions (Feistel and Hagen, 1995; Melosh et al, 2004; Vance and Brown, 2005). Further, considering a saline ocean, if the salt content is larger near the seafloor due to interactions with the underlying mantle or precipitates, its entrainment into the plumes would increase their density and cause them to reach the point of neutral density before reaching the ice-ocean interface (Vance and Brown, 2005). However, Travis et al (2012) argue that this initial salinity gradient would eventually become homogenized such that thermal buoyancy would regain dominance.

## 4.1.2 Global Circulations

Heat flow from the seafloor combined with heat loss through the overlying ice shell is expected to drive thermal convection globally in the oceans, modulated by compositional buoyancy associated with salinity gradients that may enhance the vigor of convection (positive gradient) or have a stabilizing effect (negative gradient). The resulting fluid flows are governed by the Navier-Stokes equations where the most prominent forces are inertia, Coriolis, pressure gradient, and buoyancy, in combination with the ocean geometry and boundary conditions (see Taubner et al (2019), this issue). The hydrothermal plume studies above generally assume the ocean to be geostrophic, meaning a balance between the Coriolis and pressure gradient forces that effectively organizes the convective flows into quasi-two-dimensional structures that are aligned with the rotation axis, frequently called Taylor columns (Fig. 9a). On a global scale, non-linear stresses associated with these columns will drive an eastward jet at low latitudes with multiple, alternating jets towards the poles, reminiscent of the jets in Jupiter's atmosphere (Fig. 9b;

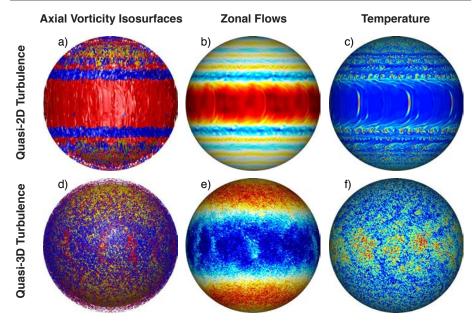


Fig. 9 Flow structures, zonal flows, and temperature fields in convection models at a snapshot in time. Top row: Simulation with quasi-2D turbulence. Bottom row: Simulation with quasi-3D turbulence. Left column: axial vorticity isosurfaces,  $\omega_z = (\nabla \times \mathbf{u}) \cdot \hat{\mathbf{Z}}$ . Red (blue) indicates cyclonic (anticyclonic) circulations aligned with the vertical  $\hat{\mathbf{Z}}$  direction; the yellow sphere represents the seafloor. Middle column: zonal flows along the outer boundary; red (blue) indicates eastward (westward) flow. Right column: superadiabatic temperature fields below the outer boundary; red (blue) indicates warm (cool) fluid. Adapted from Soderlund et al (2014).

e.g., Heimpel et al, 2015; Soderlund et al, 2014). The ocean is warmest at high latitudes due to the efficiency of vertical convection columns there (Fig. 9c; Aurnou et al. 2008).

As convection becomes more vigorous, however, the Taylor columns break down and fluid flows become three-dimensionalized. Here, mixing of absolute angular momentum will instead drive a westward equatorial jet and eastward jets at high latitudes (Fig. 9d; e.g., Aurnou et al, 2007; Gastine et al, 2013). A large-scale meridional overturning circulation also develops with upwelling flow near the equator and downwelling flow at higher latitudes in each hemisphere (Fig. 9e; Soderlund et al, 2013). This circulation brings warm ocean water preferentially toward the ice-ocean interface at low latitudes ((Fig. 9f; Soderlund et al, 2014).

The transition between these convective regimes is an active area of research subject to considerable debate (e.g., Gastine et al, 2016; Cheng et al, 2018). Although the oceans are traditionally assumed to be strongly organized by rotation, Soderlund et al (2014) postulated that Europa's ocean is characterized by quasi-3D turbulence by estimating the convective regime following several potential scaling laws. These arguments are updated and extended to the oceans of Enceladus, Titan, and Ganymede in Soderlund (2019), who predicts thermal convection in the oceans of Europa, Ganymede, and Titan to all behave similarly (Fig. 9, bottom row). Rotation is predicted to play a more significant role for Enceladus. Considering the satellites collectively, peak zonal flow speeds are predicted to reach at

least 10s of cm/s (up to meters per second) and mean (i.e. averaged over both time and all longitudes) radial flows span the mm/s to cm/s range (Soderlund, 2019).

Complementary to the formation of individual chaos features through hydrothermal plumes, global convection models have focused the distribution of chaos terrains across Europa. Soderlund et al (2014) hypothesized that the low latitude enhancement of ocean heating promotes the formation of these terrains through increased melting of the ice shell and subsequent accretion of relatively pure marine ice. Considering the other satellites, heat flux anomalies from the ocean derived recently for Enceladus (Čadek et al, 2019) and Titan (Kvorka et al, 2018) provide useful constraints for models of these oceans (see Fig. 7). The models of Soderlund (2019) are consistent with these heat flow patterns only if salinity effects are taken into account. However, the distribution of heating from the underlying mantle/high pressure ice layer may be spatially heterogeneous (Travis et al, 2012; Choblet et al, 2017a,b; Kalousová et al, 2018) and these effects have not yet been taken into account.

Ocean composition and its thermodynamic properties may have a significant impact on global circulations due to the presence of a stable stratosphere if the thermal expansion coefficient is negative (Melosh et al, 2004) or if salinity gradients are maintained across the ocean. If salinity increases towards the seafloor, the thermal and compositional gradients oppose each other and double-diffusive convection may be expected (Vance and Brown, 2005; Bouffard et al, 2017) with layering that can evolve into a 'staircase' configuration with well-mixed layers that are characterized by steps in salinity and temperature (e.g., Schmitt, 1994). Conversely, if salinity increases toward the ice-ocean interface, both thermal and compositional gradients are unstable, leading to more vigorous convection. Melting and freezing along the ice-ocean interface will also lead to regions that are locally enhanced with fresher (i.e. stably stratified) and saltier (i.e. unstably stratified) water, respectively, that may drive additional circulations (Jansen, 2016; Ashkenazy et al, 2018; Zhu et al, 2017). Moreover, if heterogeneous melting/freezing leads to large-scale topographic variations along the ice-ocean interface, they may also impact the characteristics of convection and promote mechanically driven flows (see Section 4.2).

## 4.2 Mechanical Forcings

The icy satellites are tidally locked, meaning that their rotational periods equal their orbital periods. This results in the moons having triaxial ellipsoid shapes with their longer axes pointing towards the planet. If the moons' orbits were perfectly circular and their rotational axis aligned with their orbital axis, there would not be any mechanical forcing. However, their orbits are eccentric and their rotational axes are tilted with respect to their orbital axes, resulting in time-changing tidal bulges, librations, and precessions (Fig. 10) that can drive ocean currents.

A common approach for studying ocean tides is to use the Laplace Tidal Equations (LTE) that control the barotropic ocean response (Hendershott, 1981). The LTE assume a shallow ocean of constant density, and radial (vertical) ocean currents are considered to be negligible with respect to horizontal currents such that the problem becomes 2D. The resulting equations, which allow for surface gravity

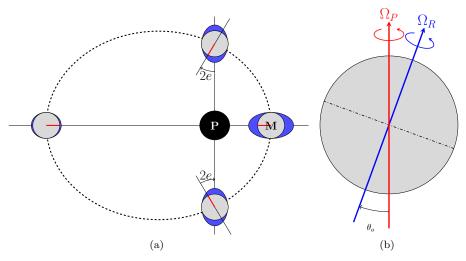


Fig. 10 (a) A moon's eccentric orbit, where the equilibrium tidal bulge is indicated in blue and the 0° meridian is marked with a red line. Note the change of the tidal bulge amplitude and the longitudinal libration of the subplanet point. (b) A moon's rotation axes, where the moon rotates around its rotational axis with angular velocity  $\Omega_{\mathbf{P}}$ , separated by the moon's obliquity  $\theta_o$ .

waves and planetary Rossby waves (e.g., Longuet-Higgins, 1968), have been used to study the response of an ice-free ocean of constant thickness (e.g., Tyler, 2008, 2009; Chen et al, 2014; Hay and Matsuyama, 2017). The ocean response highly depends on the surface gravity wave speed. For thick oceans, the surface gravity wave speed is high, the ocean quickly adjusts to the perturbing tidal potential, and its response is mainly given by the equilibrium tide; this is the case of tides raised by a satellite's eccentricity (Fig. 11a. However, a high surface gravity wave speed does not hamper the propagation of tangentially non-divergent Rossby waves as they do not involve up and down motions (Fig. 11b).

Obliquity of the satellite can excite planetary Rossby waves of sufficient amplitude to maintain a liquid ocean in Europa (Tyler, 2014), but is insufficient to prevent Enceladus' ocean from freezing (e.g., Chen and Nimmo, 2011; Matsuyama, 2014). For thin oceans, gravity wave resonances can also occur. Nevertheless, characteristic ocean thicknesses for which these resonances occur are far from those inferred from observations; as an example, the thickest ocean for which a resonance occurs in Enceladus is around 350 m. If an ocean eventually begins to freeze out, it will necessarily go through resonant states where enhanced heat production prevents further freezing. Recently, Beuthe (2016); Matsuyama et al (2018); Hay and Matsuyama (2019) considered the effect of the overlying ice layer and showed that obliquity-forced dissipation is enhanced but the eccentricity tide is significantly dampened in satellites with high effective rigidity (Enceladus) and enhanced in satellites with low effective rigidity (Ganymede, Europa, Titan).

The LTE hold as long as the ratio of the characteristic vertical and horizontal length scales is small (Miles, 1974). However, this may not be sufficiently accurate for icy satellite oceans. Using the ocean thickness and body's radius as a measure of vertical and horizontal length scales, higher ratios are obtained for Europa and

Enceladus than for Earth ( $\sim$ 0.06 and  $\sim$ 0.15 versus  $\sim$ 0.001), suggesting that 3D effects are relevant in the icy moons. Without the shallow water approximation, internal inertial waves can be excited. These waves have properties markedly different from shallow water waves. Upon reflection, an internal wave packet can change its wavelength. Depending on the ocean geometry, this can lead to the focusing of energy along internal shear layers (e.g., Rieutord et al, 2011; Maas, 2005).

Recently, Rovira-Navarro et al (2019) used the linearized Navier-Stokes equations to study the three dimensional response of an unstratified ocean of constant thickness to tidal forcing. They observed patterns of periodic inertial waves that take energy from the global tidal forcing and focus it along internal viscous shear layers that propagate in the ocean (see Fig. 11c). These shear layers fluid flows can have an amplitude of a few cm/s, but the dissipation due to inertial waves in an ocean of constant thickness is not sufficient to prevent an Europan or Enceladan ocean from freezing. Rekier et al (2019) extended this work to study the excitation of inertial waves by Enceladus' libration and concluded that this mechanism generates more dissipation than tidal forcing.

Rovira-Navarro et al (2019): Rekier et al (2019) ignored the advection terms in the Navier-Stokes equations which otherwise can result in flow instabilities and the development of turbulence. Flow instabilities in spherical and ellipsoidal containers have been widely studied (e.g., Malkus, 1994; Kerswell and Malkus, 1998; Rieutord, 2004). In a librating sphere, the viscous boundary layer at the solid-liquid interface can become unstable and break down to small scale turbulence. Wilson and Kerswell (2018) estimated the amount of tidal dissipation due to boundary layer instabilities and suggested that it should be potent enough to explain Enceladus' heat flux. If the container is ellipsoidal, the interaction of inertial waves with the mean-flow excited by libration, precession, or tides can lead to the wellknown elliptical instability, which also results in a turbulent flow regime similar to that shown in Fig. 11d (e.g., Kerswell, 2002; Le Bars et al, 2015). Experimental and numerical work shows that Enceladus and Europa are likely unstable to libration-driven elliptic instability, while Titan, Ganymede and Callisto are probably not (Grannan et al, 2014, 2017; Lemasquerier et al, 2017). So far, ocean currents excited by mechanical forcing and convection (Section 4.1.2) have been studied separately. The interaction of mechanically driven and convective currents requires further attention.

The previous discussion assumes the ocean to be unstratified and contained within ellipsoidal or spherical shells devoid of topographical features. On Earth, stratification and ocean topography play a crucial role in shaping the ocean's response to tides by controlling the barotropic ocean response and the conversion of the barotropic tide to the (internal) baroclinic tide (Munk, 1997; Egbert and Ray, 2000). In icy ocean worlds, we expect the ocean floor and the basal ice shell topography to deviate from the idealized shapes explored so far in mechanically driven flow studies. For instance, Enceladus' ice shell thickness varies from  $\sim 5$  km at the south pole to  $\sim 30$  km at the equator (Section 1.2). Additionally, under certain circumstances a subsurface ocean might be stratified (Section 4.1.2). The study of mechanically-excited flows for complex ocean geometries and stratified subsurface oceans is an exciting topic for future research.

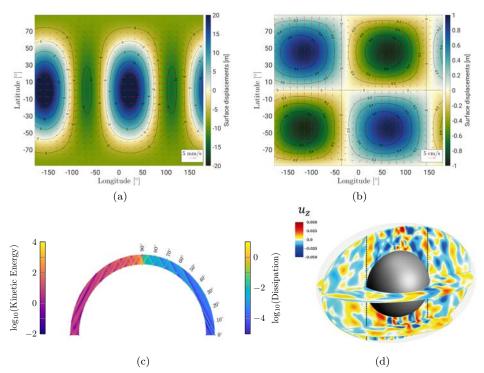


Fig. 11 Characteristic flow fields for mechanical forcings. Flow field and surface displacements excited in Europa by the (a) eccentricity and (b) obliquity tide. The ocean is assumed to be 80 km and covered by a 20 km thick ice shell. Overlaid are contours corresponding to the equilibrium tide. The flow pattern propagates towards the east and west for the eccentricity and obliquity tides, respectively. Credit: M. Rovira-Navarro. (c) Internal waves excited by the eccentricity tide in an ice-free 30 (185) km thick Enceladan (Europan) ocean; the left and right quadrants respectively show the amplitude of kinetic energy and viscous dissipation. A logarithmic non-dimensional scale is used for both quantities with the maximum kinetic and viscous energy corresponding to 4.7 (0.65)  $J/m^3$  and 0.50 (0.026)  $\mu W/m^3$  for Enceladus (Europa), respectively (Rovira-Navarro et al, 2019). (d) Turbulent flow regime attained due to the libration-driven elliptical instability, where the vertical component of the non-dimensional velocity ( $u_z$ ) is shown. For more details, see Lemasquerier et al (2017).

## 4.3 Magnetic Forcing

Jupiter's magnetic field is offset by  $\sim\!10^o$  with respect to the orbital plane of the Galilean satellites. As a result, the satellites experience a time-varying magnetic field that induces electrical currents in the ocean. If the phases of the Jovian magnetic field and the oceanic induced magnetic field are not aligned, their offset could generate a Lorentz force that drives a retrograde jet and weaker upwelling/downwelling motions at low latitudes (Gissinger and Petitdemange, 2019). Mean flow speeds of the equatorial jet are expected to reach a few cm/s in Europa's ocean, reducing to a few mm/s for Ganymede and < 1 mm/s for Callisto where the Jovian magnetic field is weaker. This process is not expected to be significant for the Saturnian satellites due to the planet's nearly axisymmetric magnetic field. Magnetic pumping leads to Ohmic dissipation within the oceans of  $\lesssim 10^8$  W (at

Europa), which is several orders of magnitude weaker than both radiogenic and tidal heating. However, the dissipation may still be significant if it is spatially concentrated at high latitudes in a thin layer below the ice-ocean interface due to the skin effect (Gissinger and Petitdemange, 2019). Moreover, because the zonal jet is characterized only by retrograde flow, it may contribute to the reorientation of Europa's ice shell (i.e. non-synchronous rotation) and the associated formation of lineaments (e.g., Helfenstein and Parmentier, 1985).

## 1176 5 Terrestrial Analogs

While a great amount of the work on ocean worlds has focused on geologic processes analogous to those seen within the solid Earth, studies of ice and ocean processes on Earth are equally important for understanding physical and biological processes on these moons. Here, we will show how analogs for the freezing and geochemical properties of planetary ice shells can draw from knowledge of sea ice and marine ice on Earth (e.g., Buffo, 2019) as well as models of Snowball Earth (e.g., Ashkenazy et al, 2018).

#### 5.1 Terrestrial Ice-Ocean Interfaces

The outer shells of icy satellites likely formed through top-down freeze-out of their oceans. On Earth, the majority of thick ice (ice sheets/shelves) is meteoric, forming via the compaction of snow. However, sea ice and marine ice on Earth form directly from the ocean and thus are analogous to what is expected on ocean bearing satellites. While forming under different environmental pressures, the thermal gradient is the main controller of ice chemistry in both sea ice and marine ice (e.g., Buffo et al, 2018; Buffo, 2019). Analogously, it is likely that the ice-ocean interfaces of ice shells will be in either a high or low thermal gradient state, depending on shell thickness and age, where the high thermal gradient regime is similar to that observed in sea ice and the low thermal gradient by marine ice formed at the base of ice shelves.

Representative of the high thermal gradient regime, sea ice is easy to observe, both in the field and with remote sensing, and thus much is known about its structure and formation. The majority of sea ice is composed of granular and columnar ice (Dempsey and Langhorne, 2012; Dempsey et al, 2010) driven by turbulent and quiescent ice-ocean interface conditions, respectively. However, in ice-shelfadjacent sea ice in Antarctica, another process occurs that may be relevant to icy satellites: platelet ice accretion. Through a process known as the ice pump (e.g., Lewis and Perkin, 1986), deep ice is melted at high pressures, creating a plume of fresher water that rises buoyantly along the shelf and out below the sea ice. As the plume rises, depressurization causes the water to become supercooled (having temperatures below its in situ freezing point) and ice crystals called platelets form in the water column, rise up to the ice surface, and form a layer of poorly organized and highly porous ice. Under ice shelves, this layer can grow to immense thicknesses (>100 m) and becomes marine ice (Fricker et al, 2001; Craven et al, 2005, 2009; Galton-Fenzi et al, 2012). Under sea ice, this platelet layer can be incorporated into the growing sea ice or remain unconsolidated. At the base of actively

forming first year sea ice with low current velocities, transient brine drainage into supercooled water can additionally form brinicles (icicles that form around brine drainage channels), but these become inactive once the sea ice growth slows or platelet accretion takes over.

Two lessons can be gained from sea ice and applied to icy satellites. First, thermal gradients are critical to the structure and composition of the ice. The thermal gradient within forming columnar sea ice is ~10 K/m, for which the salinity is  $\sim 4-5$  ppt (freezing from 34 ppt ocean), and it exhibits a critical porosity of 4-5% beyond which no brine drainage is observed (e.g., Dempsey et al, 2010; Golden et al, 2007). High thermal gradient conditions are only relevant for very shallow ice (<1 km) on icy satellites, or if ocean water is injected rapidly from depth into the upper regions of their ice shells (Buffo, 2019). In areas where rapid ice growth does occur, there could be important gradients in rheological properties that might make these regions more probable to fracture or re-melt (Buffo, 2019). Second, ice accretion forced by melting of deep draft ice affects the thickness and properties of distant ice, which is key to consider as an interface process for other ice-ocean worlds. The thickness of the platelet ice layer is determined not by ice formation rate through surface cooling, but by the conditions of the ocean - very thick in large supercooling plumes to non-existent where the ocean is not supercooled. This layer can be efficiently modeled as an upward sedimented layer of platelets whose crystal size is controlled by the degree of supercooling and the layer thickness by the lifetime of the plume (Buffo et al, 2018).

Representative of the low thermal gradient regime, marine ice is found in areas where supercooled water drives ice accretion onto the base of ice shelves (10s of meters to kilometers thick meteoric ice). This regime is characterized by very low thermal gradients,  $\ll 1$  K/m. The thickest marine ice observed on Earth is  $\sim 500$  m thick, comprising about half the thickness of the Amery ice shelf at its midpoint (Fricker et al, 2001). Borehole observations showed a many tens of meters thick unconsolidated platelet layer forming at the bottom of the marine ice (Craven et al, 2005). The marine ice in Amery demonstrates nearly complete brine rejection with salinities of 0.03-0.56 ppt (Craven et al, 2009), suggesting compaction driven desalination. Observations of accreting columnar marine ice at the bottom of the Ross Ice Shelf can be reproduced using sea ice models and lower thermal gradients: 5% critical porosity at 0.08 K/m yields a theoretical salinity of 1.7 ppt, while 1.95 ppt is estimated using constitutive equation based model results (Buffo, 2019), which agrees well with field observations of 2.32 ppt (Zotikov et al, 1980).

The thermal gradient expected for most ice shells is squarely within the low-thermal gradient regime (e.g., 0.02 K/m for Europa (McKinnon, 1999)). Once an ice shell reaches its diffusive limit (<1 km thick ice), the bulk salinity is unlikely to appreciably change, meaning that while the ice still contains some salt through accretion, the properties at the ice ocean interface do not change significantly with regards to the rate or properties of ice accreted (Buffo et al, 2019), in the absence of platelet ice accretion. This diffusive limit marks how much ocean material the ice could deliver to the upper shell through convection or diapirism. These values are robust if the critical porosity is the physical limit past which brines are trapped within the ice, which is the observed limit in sea ice (Golden et al, 1998, 2007) and brine layers in ice shelves (Kovacs and Gow, 1975) and matches observations of sub-ice shelf columnar ice (Buffo, 2019).



Fig. 12 Platelet ice accreting under the McMurdo Ice shelf, imaged from Icefin (Credit: B. E. Schmidt/Icefin/RISEUP). These ice crystals form in supercooled water below the shelf and accrete onto the ice shelf base. In some places, these compact to become marine ice, which may also be a process relevant to planetary ice-ocean interface processes.

Preliminary work by Buffo (2019) suggests that multiphase, hydraulically connected layers at the base of planetary ice shells are likely a stable, and thus common, phenomenon. Furthermore, the environmental pressures these layers are subject to (i.e., gravity, thermal gradient, ocean composition) likely dictate their thicknesses and structural properties. As the exchange boundary for energy and mass between the underlying ocean and ice shell, the structure and dynamics of these regions will substantially impact the thermochemical evolution of planetary cryospheres. Additionally, in the analogous terrestrial environments (sea ice and marine ice), the porous nature of the ice-ocean interface provides a gradient rich substrate that supports a diverse biome.

## 5.2 Snowball Earth

At least two extreme glaciations occured on Earth during the late Neoproterozoic era (750-580 Ma) (Hoffman and Schrag, 2002). The Snowball Earth hypothesis proposes that the oceans froze over entirely during these episodes, so that the Earth was an icy ocean world. While debate continues over whether ice cover was total or partial (Liu and Peltier, 2010), this episode may provide our best terrestrial proxy for ice covered oceans on a global scale. As with icy worlds in the outer solar system, a Snowball Earth ocean would be geothermally heated but isolated from direct solar heating or wind forcing. However, differential solar heating would still create variations in thickness which would drive global ice flow from pole to equator (Goodman and Pierrehumbert, 2003). This flow would be balanced by melting and freezing into the ocean, leading to variations in salinity which would drive ocean circulation, would close the glaciological cycle through the ocean, creating an ocean

haline-driven circulation (Ashkenazy et al, 2013). All of these dynamics are similar to predictions for the ice-covered oceans of the outer solar system, particularly the coupled interaction of global ice flow and haline-driven ocean circulation (Collins and Goodman, 2007; Ashkenazy et al, 2018; Zhu et al, 2017). Interestingly, the unsolved question "Was the liquid ocean ever exposed at the surface?" is of key importance to both fields.

However, there are three key differences. First and most obviously, Earth's oceans are relatively shallow and are interrupted by continents. Their depth lessens the importance of planetary rotation (especially its horizontal component; Farber and Goodman, 2014). The continents block global east-west flows of the type explored by Soderlund et al (2014). On the other hand, coastlines allow fluid parcels to change their vorticity, enabling strong north-south currents that would otherwise be limited by angular momentum constraints (Pedlosky, 1987).

A second difference between Snowball Earth and the icy worlds of the outer solar system is that Snowball Earth's surface temperatures would have been far warmer, leading to a totally different pattern of ice flow dynamics. On Earth, modern-day and Snowball ice sheets flow via uniform strain, gradually spreading and thinning while maintaining constant flow velocity with depth (Weertman, 1957; Goodman and Pierrehumbert, 2003). However, this model does not work in the outer solar system: ice near the surface is too cold to flow at all. Instead, ice moves by vertical shear flow: warm ice near the base of the ice shell flows horizontally beneath a rigid upper shell (e.g., Collins and Goodman, 2007; Ashkenazy et al, 2018).

Third, Snowball Earth would have had much thinner ice than the icy ocean worlds. Models of the Snowball Earth ice thickness typically predict ice 200 - 1000 m thick (Goodman and Pierrehumbert, 2003), though local regions where clear ice allows solar penetration could be as thin as a few meters (Warren et al, 2002). In contrast, ice shell thicknesses in the outer solar system range from  $\sim$ 5 km at Enceladus' SPT to hundreds of kilometers for large satellites (e.g., Vance et al, 2018a). Many of these moons are then likely to be experiencing solid-state convection, while heat flow through Snowball Earth's ice shell probably occurred by conduction only. The thickness and weak thermal gradients within ice shells of ocean worlds also promotes the horizontal movement of ice via vertical shear rather than uniform strain, as discussed above.

Other important differences also abound, including greater uncertainties about solutes and seafloor heating distribution in the oceans of the outer solar system, but the similarities provide ample ground for collaboration between investigators in both fields.

### 6 Discussion and Perspectives

### 6.1 Habitability of Icy Ocean Worlds

The potential habitability of ocean worlds is an exciting prospect that has been commonly discussed for the past three decades, with increasing sophistication (e.g., Reynolds et al, 1983, 1987; Chyba, 2000; Chyba and Phillips, 2001; Hand et al, 2009; Barge and White, 2017; Russell et al, 2017; Schmidt, 2019), mirroring progress in astrobiology towards understanding the requirements to maintain

a habitable planet. During this time, the direction of progress has been towards systems science, which is important for ocean worlds given that while they share many similarities with the Earth, conditions may be quite different. In particular, capturing coupled interactions between the geophysical and geochemical evolution of planets is needed given that the Earth and its biosphere coevolved (e.g., Des Marais et al, 2008; Hays et al, 2015).

Understanding the energy to support life in a given planetary system is the central organizing principle of the study of habitability. For the ocean worlds, this is a chance to understand not just what inventory of material they may have, but which processes continually supply energy for life. Here, the state of the interior, implied thermal and chemical evolution, and modern exogenic processes all couple together. Since light transmission even through pure glacial ice ceases at < 10 m (Christner et al, 2014), photosynthesis is not a viable energetic pathway for the ocean worlds. Thus, understanding potential pathways for chemosynthesis (Zolotov and Shock, 2003, 2004; Russell et al, 2017; Barge and White, 2017) is critical for understanding the habitability of icy ocean worlds.

Europa's global ocean, coupled with a potentially reducing interior (e.g., Zolotov and Shock, 2001; Lowell and DuBose, 2005; Vance et al. 2007, 2016) and oxidized surface (e.g., McCord et al, 2002; Paranicas et al, 2009) may provide a source of redox energy for a subsurface biosphere. Life on Earth may have begun in relatively anoxic conditions potentially similar to conditions on Europa (Barge and White, 2017; Russell et al., 2017). The surface of Europa is littered with spectrally detected salts that include MgSO<sub>4</sub>, NaCl, and SO compounds as well as sulfur implanted from the Io torus (see Carlson et al (2009) for review), and CO and CO<sub>2</sub> have been observed on the other moons but are likely unstable on Europa's surface (Hibbitts et al, 2000, 2003). Whether the ocean is highly reduced through interactions between the ocean and the seafloor (e.g., Zolotov and Shock, 2001; Vance and Goodman, 2009; Vance et al, 2014) or acidic due to downward transmission of oxidants from the surface (Pasek and Greenberg, 2012) depends heavily on surface geology and the exchange rate with the ocean. However, it is unclear how much of the surface is actually drawn down into the interior and how efficient surface-subsurface mixing could be. Determining what fraction of the surface is recycled or reprocessed in place, and how, will be important to constrain with Europa Clipper, alongside the elemental composition of surface materials. Overall, conditions of Europa's formation and later bombardment, as well as its past and potentially present activity, suggest the ingredients for life and present day energy to support it may exist.

For Enceladus, direct measurements of its ocean composition have been made by the *Cassini* mission. The ocean likely contains compounds that suggest ongoing interaction between the seafloor and ocean, as well as potential fuel for chemosynthetic life. Ocean-derived material erupting from Enceladus' south pole contains both simple and complex organics, ice crystals, and salts (Waite et al, 2006, 2009, 2017; Postberg et al, 2011, 2018b), while Hsu et al (2015) demonstrated the presence of silica nanoparticles that are interpreted as evidence for extensive hydrothermalism and a well-mixed ocean. Waite et al (2017) demonstrated the presence of molecular hydrogen that would be available energy for metabolism; however, it bears questions as to whether hydrogen would be detected if the ocean were inhabited since this material could be consumed by life. Nonetheless, Enceladus' ocean geochemistry is the only measured to date and contains products

known to support life on Earth, and therefore is habitable by current standards. A mission that would return to Enceladus and search for higher chained organics and organic complexity *in situ* within the plume could reveal strong indications as to whether life is present on Enceladus (e.g., Lunine et al, 2018).

For Ganymede and Titan, where high pressure ice phases become important, the most pertinent question is whether any interaction can be maintained between the silicate layer and the oceans. Though Ganymede's outer shell is presently inactive at the surface, its deeper ice layers may overturn under basal heating from the deeper interior (e.g., Kalousová et al, 2018). Vance et al (2014) showed that the phase behavior of water- $MgSO_4$  salt mixtures under Ganymede conditions can form multiple ocean layers separated by high pressure ice layers, potentially with a deep reservoir of saline liquid above the silicate core that may argue for the possibility of serpentinization. Similar conditions could be possible at Titan, where clathrates may also play a role (Castillo-Rogez and Lunine, 2010) and the ice shell may not be convecting (e.g., Nimmo and Bills, 2010). It is unclear whether sources of oxidants could exist within ocean planets with outer ice shells in the stagnant lid regime, like Ganymede and Titan. However, if mixing between these reservoirs is possible, or if the decomposition of clathrates can deliver new sources of energy, these moons could be habitable. Titan's surface habitability is a different question all together; with liquid ethane and methane across the surface, Titan could support exotic kinds of habitability, fueled by different chemical compounds, including benzene (see Lunine et al (2019) for a review).

# 6.2 In Situ Exploration of Terrestrial Habitats

Ice on Earth is rich with life both within the ice and along its interfaces (e.g., Priscu and Christner, 2004; Deming and Eicken, 2007). Analog habitats in Antarctica include perennially ice-covered lakes (e.g., Priscu et al, 1998; Murray et al, 2012) and subglacial lakes such as Vostok and Whillians (Christner et al, 2014; Mikucki et al, 2016). Although communities are supported primarily by the silicate materials at the bed, most of the communities are chemosynthetic, or rely on the oxidation and reduction of species such as iron, sulfur, nitrogen and methane as metabolisms. In the Arctic, subglacial volcanos in Iceland (e.g., Gaidos et al, 2004) and sulfur-rich subglacial springs expressed at the surface of Borup Fjord (Gleeson et al, 2011, 2012) power similar communities.

A growing amount of research is conducted via field studies with analog mission technologies, from *in situ* and remote sensing instrumentation to full vehicle platforms. Drilling vehicles are being developed for future missions as well as deep glacial access. In addition to ocean gliders (e.g., Lee and Rudnick, 2018) and open ocean AUVs (e.g., Jenkins, 2010; Dutrieux et al, 2014) that have been developed for oceanographic operations on Earth, vehicles developed with ocean world exploration beyond Earth in mind include BRUIE (Berisford et al, 2013), ENDURANCE (Gulati et al, 2010), ARTEMIS (Kimball et al, 2018), Nereid Under Ice (German and Boetius, 2019), and Icefin (Meister et al, 2018) and have operated under either lake ice, sea ice and/or ice shelves. These vehicles are returning data about physical and oceanographic processes as well as communities under the ice, including ice-ocean exchange.

### 6.3 Future Exploration

Future missions can investigate ice-ocean exchange in the outer solar system. NASA's planned Europa Clipper mission concept would conduct multiple science investigations (Buffington et al, 2017). In situ sampling of Europa's atmosphere would look for compositional and isotopic signatures of ocean pH and water-rock interactions. Remote sensing from the ultraviolet to mid-infrared would provide global mapping of 95% of the surface to better than 50 m/pixel. Ice-penetrating radar would sound through kilometers of ice to characterize ice shell structure and search for the ice-ocean interface. Gravity science, magnetometer/plasma, and altimetry investigations to constrain the thickness of the ocean and underlying silicate layer, as well as the vigor of tidal heating, are also important for understanding the workings of the ice relative to the underlying materials (Pauer et al, 2010; Verma and Margot, 2018; Steinbrügge et al, 2018). A complementary suite of instrument investigations are planned to fly on ESA's JUICE spacecraft Grasset et al (2013), which is set to orbit Ganymede in the early 2030's.

Landed geophysical investigations on Europa (Pappalardo et al, 2013; Hand et al, 2017) could more precisely evaluate the satellite's radial density structure, rheological state and thermal state of its mantle, and extent of seafloor hydration (Vance et al, 2018a,b). At the time of this writing, the *InSight* mission is conducting a geophysical investigation of Mars, using seismometers and heat probes to further characterize the radial structure, composition, and temperature of the interior (Smrekar et al, 2018). The *DragonFly* concept, selected as NASA's next New Frontiers class mission, would include seismic and mass spectrometer investigations that could reveal the hydration state of silicates in Titan's interior and the degree of ice-ocean exchange (Turtle et al, 2017).

Acknowledgements K.M.S. was supported by NASA Grant NNX14AR28G. K.K. was supported by the Czech Science Foundation through project No. 19-10809S and by Charles University Research Program No. UNCE/SCI/023. G.M. acknowledges support from the Italian Space Agency (2018-25-HH.0). M.R.N. has been financially supported by the Space Research User Support program of the Netherlands Organization for Scientific Research (NWO) under contract number ALW-GO/16-19. T.R. was supported by the Helmholtz Association (project VH-NG-1017). Work by JPL co-authors was partially supported by strategic research and technology funds from the Jet Propulsion Laboratory, Caltech, and by the Icy Worlds and Titan nodes of NASA's Astrobiology Institute (13-13NAI7.2-0024 and 17-NAI8-2-017). The authors thank the European Space Agency (ESA) and the Belgian Federal Science Policy Office (BELSPO) for their support in the framework of the PRODEX programme.

### 1458 References

Allison ML, Clifford SM (1987) Ice-covered water volcanism on Ganymede. J Geophys Res Solid Earth 92(B8):7865–7876, DOI 10.1029/JB092iB08p07865

Anderson JD, Lau EL, Sjogren WL, Schubert G, Moore WB (1996) Gravitational constraints on the internal structure of Ganymede. Nature 384(6609):541

Anderson JD, Schubert G, Jacobson RA, Lau EL, Moore WB, Sjogren WL (1998a) Distribution of rock, metals, and ices in Callisto. Science 280(5369):1573 – 1576, URL http://dx.doi.org/10.1126/Science.280.5369.1573

- Anderson JD, Schubert G, Jacobson RA, Lau EL, Moore WB, Sjogren WL (1998b)
  Europa's differentiated internal structure: Inferences from four galileo encounters. Science 281:2019–2022
- Anderson JD, Jacobson RA, McElrath TP, Moore WB, Schubert G, Thomas PC (2001) Shape, mean radius, gravity field, and interior structure of Callisto. Icarus 153(1):157–161
- Artemieva N, Lunine J (2003) Cratering on Titan: impact melt, ejecta, and the fate of surface organics. Icarus 164:471–480, DOI 10.1016/S0019-1035(03)00148-9
- Artemieva N, Lunine JI (2005) Impact cratering on Titan II. Global melt, escaping ejecta, and aqueous alteration of surface organics. Icarus 175:522–533, DOI 10.1016/j.icarus.2004.12.005
- Ashkenazy Y, Gildor H, Losch M, Macdonald FA, Schrag DP, Tziperman E (2013) Dynamics of a Snowball Earth ocean. Nature 495:90–93, URL https://doi.org/10.1038/nature11894
  - Ashkenazy Y, Sayag R, Tziperman E (2018) Dynamics of the global meridional ice flow of Europa's icy shell. Nature Astron 2(1):43–49, DOI 10.1038/s41550-017-0326-7, URL https://doi.org/10.1038/s41550-017-0326-7
- Atreya SK, Adams EY, Niemann HB, Demick-Montelara JE, Owen TC, Fulchignoni M, Ferri F, Wilson EH (2006) Titan's methane cycle. Planet Space Sci 54(12):1177 – 1187, DOI 10.1016/j.pss.2006.05.028
- Aurnou JM, Heimpel MH, Wicht J (2007) The effects of vigorous mixing in a convective model of zonal flow on the Ice Giants. Icarus 190:110–126
- Aurnou JM, Heimpel MH, Allen L, King EM, Wicht J (2008) Convective heat transfer and the pattern of thermal emission on the gas giants. Geophys J Int 173:793–801
- Baland RM, Tobie G, Lefevre A, Van Hoolst T (2014) Titan's internal structure inferred from its gravity field, shape, and rotation state. Icarus 237:29–41
- Balog PS, Secco RA, Rubie DC, Frost DJ (2003) Equation of state of liquid Fe-10
   wt% S: Implications for the metallic cores of planetary bodies. J Geophys Res
   Solid Earth 108(B2)
- Barge LM, White LM (2017) Experimentally testing hydrothermal vent origin of life on Enceladus and other icy/ocean worlds. Astrobiology 17(9):820–833
- Barr AC (2008) Mobile lid convection beneath Enceladus' south polar terrain. J Geophys Res Planets 113(E7)
- Barr AC, Canup RM (2010) Origin of the Ganymede–Callisto dichotomy by impacts during the late heavy bombardment. Nature Geosci 3(3):164
- Barr AC, McKinnon WB (2007) Convection in ice I shells and mantles with self-consistent grain size. J Geophys Res Planets 112(E2), DOI 10.1029/2006JE002781
- Barr AC, Pappalardo RT (2005) Onset of convection in the icy Galilean satellites: Influence of rheology. J Geophys Res Planets 110(E12), DOI 10.1029/2004JE002371
- Barr AC, Showman AP (2009) Heat Transfer in Europa's Icy Shell. In: Pappalardo RT, McKinnon WB, Khurana KK (eds) Europa, University of Arizona Press, Tucson, pp 405–430
- Béghin C, Randriamboarison O, Hamelin M, Karkoschka E, Sotin C, Whitten RC,
  Berthelier JJ, Grard R, Simões F (2012) Analytic theory of Titan's Schumann
  resonance: Constraints on ionospheric conductivity and buried water ocean.
- 1514 Icarus 218(2):1028–1042

Běhounková M, Tobie G, Choblet G, Čadek O (2010) Coupling mantle convection and tidal dissipation: Applications to Enceladus and Earth-like planets. J Geophys Res Planets 115(E14):E09011, DOI 10.1029/2009JE003564

1515

1516

1517

1548

1549

1550

1554

1555

- Běhounková M, Tobie G, Choblet G, Čadek O (2012) Tidally-induced melting events as the origin of south-pole activity on Enceladus. Icarus 219:655–664, DOI 10.1016/j.icarus.2012.03.024
- Běhounková M, Tobie G, Čadek O, Choblet G, Porco C, Nimmo F (2015) Timing of water plume eruptions on Enceladus explained by interior viscosity structure. Nature Geosci 8:601–604, DOI 10.1038/ngeo2475
- Běhounková M, Souček O, Hron J, Čadek O (2017) Plume Activity and Tidal Deformation on Enceladus Influenced by Faults and Variable Ice Shell Thickness. Astrobiology 17(9):941–954, DOI 10.1089/ast.2016.1629
- Belton MJS, Head JW, Ingersoll AP, Greeley R, McEwen AS, Klaasen KP, Senske
  D, Pappalardo R, Collins G, Vasavada AR, Sullivan R, Simonelli D, Geissler P,
  Carr MH, Davies ME, Veverka J, Gierasch PJ, Banfield D, Bell M, Chapman
  CR, Anger C, Greenberg R, Neukum G, Pilcher CB, Beebe RF, Burns JA,
  Fanale F, Ip W, Johnson TV, Morrison D, Moore J, Orton GS, Thomas P, West
  RA (1996) Galileo's First Images of Jupiter and the Galilean Satellites. Science
  274(5286):377–385, DOI 10.1126/science.274.5286.377
- Berisford DF, Leichty J, Klesh A, Hand KP (2013) Remote under-ice roving in
  Alaska with the buoyant rover for under-ice exploration. In: AGU Fall Meeting
  Abstracts
- Beuthe M (2013) Spatial patterns of tidal heating. Icarus 223:308–329
- Beuthe M (2016) Crustal control of dissipative ocean tides in Enceladus and other icy moons. Icarus 280:278–299
- Beuthe M (2018) Enceladus's crust as a non-uniform thin shell: I tidal deformations. Icarus 302:145 174, DOI 10.1016/j.icarus.2017.11.009
- Beuthe M, Rivoldini A, Trinh A (2016) Enceladus's and Dione's floating ice shells supported by minimum stress isostasy. Geophys Res Lett 43(19)
- Bézard B, Yelle RV, Nixon CA (2014) The composition of Titan's atmosphere.

  In: Müller-Wodarg I, Griffith CA, Lellouch E, Cravens TE (eds) Titan: Interior,
  Surface, Atmosphere, and Space Environment, Cambridge University Press, p
  1547
  158
  - Bierhaus EB, Zahnle K, Chapman CR, Pappalardo RT, McKinnon WB, Khurana KK (2009) Europa's crater distributions and surface ages. In: Europa, University of Arizona Press Tucson, p 161
- Billings SE, Kattenhorn SA (2003) Comparison between terrestrial explosion crater morphology in floating ice and Europan chaos. In: Lunar and Planetary Institute Science Conference Abstracts, vol 34, p 1955
  - Billings SE, Kattenhorn SA (2005) The great thickness debate: Ice shell thickness models for Europa and comparisons with estimates based on flexure at ridges. Icarus 177(2):397–412
- Bland MT, Showman AP, Tobie G (2009) The orbital—thermal evolution and global expansion of Ganymede. Icarus 200(1):207–221
- Bouffard M, Labrosse S, Choblet G, Fournier A, Aubert J, Tackley PJ (2017)

  A particle-in-cell method for studying double-diffusive convection in the liquid layers of planetary interiors. J Comput Phys 346:552–571
- Bouquet A, Glein CR, Waite Jr JH (2019) How adsorption affects the gas-ice partitioning of organics erupted from Enceladus. Astrophys J 873(1):28

- Brown ME, Hand KP (2013) Salts and radiation products on the surface of Europa.

  Astrophys J 145:110
- Buffington B, Lam T, Campagnola S, Ludwinski J, Ferguson E, Bradley B, Scott
  C, Ozimek M, Haapala Chalk A, Siddique F (2017) Evolution of Trajectory
  Design Requirements on NASA's Planned Europa Clipper Mission. In: 68th
  International Astronautical Congress (IAC), IAC-17-C1.7.8
- Buffo JJ (2019) Multiphase reactive transport in planetary ices. PhD thesis, Geor gia Institute of Technology
- Buffo JJ, Schmidt BE, Huber C (2018) Multiphase reactive transport and platelet ice accretion in the sea ice of McMurdo sound, Antarctica. J Geophys Res Oceans 123(1):324–345
- Buffo JJ, Schmidt BE, Huber C, Walker CC (2019) Entrainment and Dynamics of Ocean Derived Impurities Within Europa's Ice Shell. Science Advances In review
- Čadek O, Tobie G, Van Hoolst T, Massé M, Choblet G, Lefèvre A, Mitri G, Baland RM, Běhounková M, Bourgeois O, et al (2016) Enceladus's internal ocean and ice shell constrained from Cassini gravity, shape, and libration data. Geophys Res Lett 43(11):5653–5660
- <sup>1582</sup> Čadek O, Běhounková M, Tobie G, Choblet G (2017) Viscoelastic relaxation of Enceladus's ice shell. Icarus 291:31 35, DOI 10.1016/j.icarus.2017.03.011
- <sup>1584</sup> Čadek O, Souček O, Běhounková M, Choblet G, Tobie G, Hron J (2019) Long-term stability of Enceladus' uneven ice shell. Icarus 319:476–484
- Carlson RW, Calvin WM, Dalton JB, Hansen GB, Hudson RL, Johnson RE, Mc-Cord TB, Moore MH (2009) Europa's surface composition. Europa pp 283–327

1589

1591

1592

1595

1596

1597

1598

- Carr MH, Belton MJS, Chapman CR, Davies ME, Geissler P, Greenberg R, McEwen AS, Tufts BR, Greeley R, Sullivan R, Head JW, Pappalardo RT, Klaasen KP, Johnson TV, Kaufman J, Senske D, Moore J, Neukum G, Schubert G, Burns JA, Thomas P, Veverka J (1998) Evidence for a subsurface ocean on Europa. Nature 391:363–365
- Casacchia R, Strom RG (1984) Geologic evolution of Galileo Regio, Ganymede. J Geophys Res Solid Earth 89(S02):B419–B428
  - Castillo-Rogez JC, Lunine JI (2010) Evolution of Titan's rocky core constrained by Cassini observations. Geophys Res Lett 37(20), DOI 10.1029/2010GL044398
  - Chen EMA, Nimmo F (2011) Obliquity tides do not significantly heat Enceladus. Icarus 214(2):779–781
- Chen EMA, Nimmo F, Glatzmaier GA (2014) Tidal heating in icy satellite oceans.
   Icarus 229:11–30
  - Cheng JS, Aurnou JM, Julien K, Kunnen RPJ (2018) A heuristic framework for next-generation models of geostrophic convective turbulence. Geophys Astrophys Fluid Dyn 112(4):277–300
- Choblet G, Tobie G, Sotin C, Běhounková M, Čadek O, Postberg F, Souček O (2017a) Powering prolonged hydrothermal activity inside Enceladus. Nature Astron 1(12):841
- Choblet G, Tobie G, Sotin C, Kalousová K, Grasset O (2017b) Heat transport in the high-pressure ice mantle of large icy moons. Icarus 285:252–262, DOI 10.1016/j.icarus.2016.12.002
- Choukroun M, Grasset O (2010) Thermodynamic data and modeling of the water and ammonia-water phase diagrams up to 2.2 GPa for planetary geophysics. J Chem Phys 133:144502

Choukroun M, Sotin C (2012) Is Titan's shape caused by its meteorology and carbon cycle? Geophys Res Lett 39(4)

- Christner BC, Priscu JC, Achberger AM, Barbante C, Carter SP, Christianson K,
  Michaud AB, Mikucki JA, Mitchell AC, Skidmore ML, et al (2014) A microbial
  ecosystem beneath the West Antarctic ice sheet. Nature 512(7514):310
- Chyba CF (2000) Energy for microbial life on Europa. Nature 403(6768):381
- Chyba CF, Phillips CB (2001) Possible ecosystems and the search for life on Europa. Proc Natl Acad Sci 98(3):801–804
- Chyba CF, Phillips CB (2002) Europa as an abode of life. Origins of life and evolution of the biosphere 32(1):47–67, DOI 10.1023/A:1013958519734
- Collins G, Nimmo F (2009) Chaotic terrain on Europa. In: Pappalardo RT, McKinnon WB, Khurana KK (eds) Europa, Tucson: University of Arizona Press, pp 259–281
- Collins GC, Goodman JC (2007) Enceladus' south polar sea. Icarus 189(1):72–82
   Collins GC, Head JW, Pappalardo RT, Spaun NA (2000) Evaluation of models
   for the formation of chaotic terrain on Europa. J Geophys Res 105:1709–1716
  - Connolly JAD (2009) The geodynamic equation of state: what and how. Geochem Geophys Geosys 10(10)

1629

1630

1633

1634

1635

1641

1642

1643

1644

1645

1646

1647

- Consolmagno GJ, Lewis JS (1978) The evolution of icy satellite interiors and surfaces. Icarus 34(2):280 293, DOI 10.1016/0019-1035(78)90168-9
  - Corlies P, Hayes AG, Birch SPD, Lorenz R, Stiles BW, Kirk R, Poggiali V, Zebker H, Iess L (2017) Titan's Topography and Shape at the End of the Cassini Mission. Geophys Res Lett 44(23):11–754
- Cox R, Bauer AW (2015) Impact breaching of Europa's ice: Constraints from numerical modeling. Journal of Geophysical Research: Planets 120(10):1708–1719, DOI 10.1002/2015JE004877
  - Cox R, Ong LCF, Arakawa M, Scheider KC (2008) Impact penetration of Europa's ice crust as a mechanism for formation of chaos terrain. Meteoritics & Planetary Science 43(12):2027–2048, DOI 10.1111/j.1945-5100.2008.tb00659.x
  - Craft KL, Patterson GW, Lowell RP, Germanovich L (2016) Fracturing and flow: Investigations on the formation of shallow water sills on Europa. Icarus 274:297 – 313, DOI 10.1016/j.icarus.2016.01.023
  - Craven M, Carsey F, Behar A, Matthews J, Brand R, Elcheikh A, Hall S, Treverrow A (2005) Borehole imagery of meteoric and marine ice layers in the Amery Ice Shelf, East Antarctica. J Glaciol 51(172):75–84
- Craven M, Allison I, Fricker HA, Warner RC (2009) Properties of a marine ice layer under the amery ice shelf, east antarctica. J Glaciol 55(192):717–728
  - Crawford GD, Stevenson DJ (1988) Gas-driven water volcanism and the resurfacing of Europa. Icarus 73(1):66 79, DOI 10.1016/0019-1035(88)90085-1
- Croft SK, Casacchia R, Strom RG, (US) GS (1994) Geologic map of the tiamat sulcus quadrangle (jg-9) of ganymede. U S Geol Surv Map I-1548
- <sup>1654</sup> Ćuk M, Dones L, Nesvornỳ D (2016) Dynamical evidence for a late formation of Saturn's moons. Astrophys J 820(2):97
- Davaille A, Jaupart C (1993) Transient high-Rayleigh-number thermal convection with large viscosity variations. J Fluid Mech 253:141–166, DOI 10.1017/S0022112093001740
- De La Chapelle S, Milsch H, Castelnau O, Duval P (1999) Compressive creep of ice containing a liquid intergranular phase: Rate-controlling processes in the dislocation creep regime. Geophys Res Lett 26(2):251–254, DOI 10.1029/1998GL900289

1678

- Deming JW, Eicken H (2007) Life in ice. Planets and life: The emerging science of astrobiology pp 292–312
- Dempsey DE, Langhorne PJ (2012) Geometric properties of platelet ice crystals.

  Cold Regions Science and Technology 78:1–13
- Dempsey DE, Langhorne PJ, Robinson NJ, Williams MJM, Haskell TG, Frew RD (2010) Observation and modeling of platelet ice fabric in McMurdo Sound, Antarctica. J Geophys Res Oceans 115(C1)
- Des Marais DJ, Nuth III JA, Allamandola LJ, Boss AP, Farmer JD, Hoehler TM, Jakosky BM, Meadows VS, Pohorille A, Runnegar B, et al (2008) The NASA astrobiology roadmap. Astrobiology 8(4):715–730
- Deschamps F, Sotin C (2000) Inversion of two-dimensional numerical convection experiments for a fluid with a strongly temperature-dependent viscosity. Geophys J Int 143(1):204–218, DOI 10.1046/j.1365-246x.2000.00228.x
- Deschamps F, Sotin C (2001) Thermal convection in the outer shell of large icy satellites. J Geophys Res Planets 106(E3):5107–5121
  - Dhingra D, Hedman MM, Clark RN, Nicholson PD (2017) Spatially resolved near infrared observations of enceladus tiger stripe eruptions from cassini vims. Icarus 292:1 12, DOI https://doi.org/10.1016/j.icarus.2017.03.002
- Dombard AJ, Patterson GW, Lederer AP, Prockter LM (2013) Flanking fractures and the formation of double ridges on Europa. Icarus 223(1):74 – 81, DOI 10.1016/j.icarus.2012.11.021
- Dougherty MK, Khurana KK, Neubauer FM, Russell CT, Saur J, Leisner J, Burton ME (2006) Identification of a dynamic atmosphere at Enceladus with the Cassini magnetometer. Science 311(5766):1406–1409
- Durand G, Weiss J, Lipenkov V, Barnola JM, Krinner G, Parrenin F, Delmonte B, Ritz C, Duval P, Röthlisberger R, Bigler M (2006) Effect of impurities on grain growth in cold ice sheets. J Geophys Res Earth Surface 111(F1), DOI 10.1029/2005JF000320
- Durante D, Hemingway DJ, Racioppa P, Iess L, Stevenson DJ (2019) Titan's gravity field and interior structure after Cassini. Icarus 326:123–132
- Durham WB, Stern LA (2001) Rheological Properties of Water Ice-Applications to Satellites of the Outer Planets. Annu Rev Earth Planet Sci 29(1):295–330, DOI 10.1146/annurev.earth.29.1.295
- Dutrieux P, De Rydt J, Jenkins A, Holland PR, Ha HK, Lee SH, Steig EJ, Ding Q,
  Abrahamsen EP, Schröder M (2014) Strong sensitivity of Pine Island ice-shelf
  melting to climatic variability. Science 343(6167):174–178
- Egbert GD, Ray RD (2000) Significant dissipation of tidal energy in the deep ocean inferred from satellite altimeter data. Nature 405:775, DOI 10.1038/35015531
- Fagents SA (2003) Considerations for effusive cryovolcanism on Europa:
  The post-Galileo perspective. J Geophys Res Planets 108(E12), DOI
  10.1029/2003JE002128
- Fagents SA, Greeley R, Sullivan RJ, Pappalardo RT, Prockter LM, Galileo SSI Team T (2000) Cryomagmatic mechanisms for the formation of Rhadamanthys Linea, triple band margins, and other low-albedo features on Europa. Icarus 144(1):54 88, DOI 10.1006/icar.1999.6254
- Fanale FP, Li YH, De Carlo E, Farley C, Sharma SK, Horton K, Granahan JC (2001) An experimental estimate of Europa's "ocean" composition independent of Galileo orbital remote sensing. Journal of Geophysical Research: Planets 106(E7):14595–14600

Farber R, Goodman JC (2014) How quickly does drifting material traverse through Europa's ocean? LPI Contributions 1774:4059

Feistel R, Hagen E (1995) On the GIBBS thermodynamic potential of seawater. 1713 Prog Oceanogr 36(4):249–327 1714

1711

1712

1717

1718

1722

1723

1726

1728

1731

1732

1733

1734

1735

1739

1741

1742

1750

1751

- Fernando HJS, Chen R, Ayotte BA (1998) Development of a point plume in the 1715 presence of background rotation. Phys Fluids 10(9):2369–2383 1716
- Figueredo PH, Greeley R (2000) Geologic mapping of the northern leading hemisphere of Europa from Galileo solid-state imaging data. J Geophys Res 105:22629-22646 1719
- Figueredo PH, Greeley R (2004) Resurfacing history of Europa from pole-to-pole 1720 geological mapping. Icarus 167:287–312 1721
  - Figueredo PH, Chuang FC, Rathbun JA, Kirk RL, Greeley R (2002) Geology and origin of Europa's mitten feature (murias chaos). J Geophys Res 107:5026
  - Fischer PD, Brown ME, Hand KP (2015) Spatially resolved spectroscopy of Europa: The distinct spectrum of large-scale chaos. Astron J 150(5):164
  - Fortes A, Grindrod P, Trickett S, Vočadlo L (2007) Ammonium sulfate on Titan: Possible origin and role in cryovolcanism. Icarus 188(1):139–153, DOI 10.1016/j.icarus.2006.11.002
- Fricker HA, Popov S, Allison I, Young N (2001) Distribution of marine ice beneath 1729 the Amery Ice Shelf. Geophys Res Lett 28:2241-2244 1730
  - Gaidos E, Lanoil B, Thorsteinsson T, Graham A, Skidmore ML, Han SK, Rust T, Popp B (2004) A viable microbial community in a subglacial volcanic crater lake, Iceland, Astrobiology 4(3):327–344
  - Gaidos EJ, Nimmo F (2000) Tectonics and water on Europa. Nature 405:637, DOI 10.1038/35015170
- Galton-Fenzi B, Hunter JR, Coleman R, Marsland SJ, Warner RC (2012) Modeling 1736 the basal melting and marine ice accretion of the Amery Ice Shelf. J Geophys 1737 Res 117:C09031, doi:10.1029/2012JC008214
- Gao P, Stevenson DJ (2013) Nonhydrostatic effects and the determination of icy satellites' moment of inertia. Icarus 226(2):1185–1191 1740
  - Gastine T, Wicht J, Aurnou JM (2013) Zonal flow regimes in rotating anelastic spherical shells: An application to giant planets. Icarus 225:156–172
- Gastine T, Wicht J, Aubert J (2016) Scaling regimes in spherical shell rotating 1743 convection. J Fluid Mech 808:690-732 1744
- Geissler P, Greenberg R, Hoppa G, McEwen A, Tufts R, Phillips C, Clark B, 1745 Ockert-Bell M, Helfenstein P, Burns J, Veverka J, Sullivan R, Greeley R, Pap-1746 palardo R, Head J, Belton M, Denk T (1998) Evolution of Lineaments on Eu-1747 ropa: Clues from Galileo Multispectral Imaging Observations. Icarus 135(1):107 1748 - 126, DOI https://doi.org/10.1006/icar.1998.5980 1749
  - German CR, Boetius A (2019) Robotics-based scientific investigations at an iceoean interface: First results from nereid under ice in the Arctic. LPI Contributions 2168
- Gissinger C, Petitdemange L (2019) A magnetically driven equatorial jet in Eu-1753 ropa's ocean. Nature Astron 1 1754
- Gleeson DF, Williamson C, Grasby SE, Pappalardo RT, Spear JR, Templeton AS 1755 (2011) Low temperature S0 biomineralization at a supraglacial spring system in 1756 the Canadian High Arctic. Geobiology 9(4):360–375 1757
- Gleeson DF, Pappalardo RT, Anderson MS, Grasby SE, Mielke RE, Wright KE. 1758 Templeton AS (2012) Biosignature detection at an Arctic analog to Europa. 1759

Astrobiology 12(2):135–150

1760

1764

1765

1766

1767

1768

1771

1772

1773

1775

1776

1777

1778

1781

1782

1788

1789

1790

1791

- Glein CR, Postberg F, Vance SD (2018) The geochemistry of Enceladus: Composition and controls. In: Enceladus and the Icy Moons of Saturn, University of Arizona Press, pp 39–56
  - Goguen JD, Buratti BJ, Brown RH, Clark RN, Nicholson PD, Hedman MM, Howell RR, Sotin C, Cruikshank DP, Baines KH, Lawrence KJ, Spencer JR, Blackburn DG (2013) The temperature and width of an active fissure on enceladus measured with cassini vims during the 14 april 2012 south pole flyover. Icarus 226(1):1128 1137, DOI https://doi.org/10.1016/j.icarus.2013.07.012
- Golden KM, Ackley SF, Lytle VI (1998) The percolation phase transition in sea ice. Science 282(5397):2238–2241
  - Golden KM, Eicken H, Heaton AL, Miner J, Pringle DJ, Zhu J (2007) Thermal evolution of permeability and microstructure in sea ice. Geophys Res Lett 34(16)
  - Goldsby DL, Kohlstedt DL (2001) Superplastic deformation of ice: Experimental observations. J Geophys Res Solid Earth 106(B6):11017–11030, DOI 10.1029/2000JB900336
  - Goldstein DB, Hedman M, Manga M, Perry M, Spitale J, Teolis B (2018) Eceladus plume dynamics: From surface to space. In: Enceladus and the Icy Moons of Saturn, University of Arizona Press, pp 175–194
- Golombek MP (1982) Constraints on the expansion of Ganymede and the thickness of the lithosphere. J Geophys Res Solid Earth 87(S01):A77–A83
  - Golombek MP, Allison ML (1981) Sequential development of grooved terrain and polygons on Ganymede. Geophys Res Lett 8(11):1139–1142
- Goodman JC, Lenferink E (2012) Numerical simulations of marine hydrothermal plumes for Europa and other icy worlds. Icarus 221:970–983
- Goodman JC, Pierrehumbert RT (2003) Glacial flow of floating marine ice in "Snowball Earth". J Geophys Res Oceans 108(C10):3308
  - Goodman JC, Collins GC, Marshall J, Pierrehumbert RT (2004) Hydrothermal plume dynamics on Europa: Implications for chaos formation. J Geophys Res 109:E03008
  - Grannan AM, Le Bars M, Cebron D, Aurnou JM (2014) Experimental study of global-scale turbulence in a librating ellipsoid. Phys Fluids 26(12):126601, DOI 10.1063/1.4903003
- Grannan AM, Favier B, Le Bars M, Aurnou JM (2017) Tidally forced turbulence in planetary interiors. Geophys J Int 208:1690–1703
- Grasset O, Dougherty MK, Coustenis A, Bunce EJ, Erd C, Titov D, Blanc M,
  Coates A, Drossart P, Fletcher LN, et al (2013) JUpiter ICy moons Explorer
  (JUICE): An ESA mission to orbit Ganymede and to characterise the Jupiter
  system. Planet Space Sci 78:1–21
- Greeley R, Sullivan R, Coon MD, Geissler PE, Tufts B, Head JW, Pappalardo RT,
  Moore JM (1998) Terrestrial Sea Ice Morphology: Considerations for Europa.
  Icarus 135(1):25 40, DOI https://doi.org/10.1006/icar.1998.5977
- Greenberg R, Geissler P, Hoppa GV, Tufts BR, Durda DD, Pappalardo RT, Head JW, Greeley R, Sullivan R, Carr MH (1998) Tectonic processes on europa: Tidal stresses, mechanical response, and visible features. Icarus 135:64–78
- Greenberg R, Hoppa GV, Tufts BR, Geissler P, Riley J (1999) Chaos on Europa.
  Icarus 141:263–286
- Gulati S, Richmond K, Flesher C, Hogan BP, Murarka A, Kuhlmann G, Sridharan M, Stone WC, Doran PT (2010) Toward autonomous scientific exploration

of ice-covered lakes—Field experiments with the ENDURANCE AUV in an Antarctic Dry Valley. In: 2010 IEEE International Conference on Robotics and Automation, IEEE, pp 308–315

- Hammond NP, Parmenteir EM, Barr AC (2018) Compaction and melt transport in ammonia-rich ice shells: Implications for the evolution of Triton. J Geophys Res Planets 123(12):3105–3118
- Han L, Showman AP (2005) Thermo-compositional convection in Europa's icy shell with salinity. Geophys Res Lett 32:L20201, DOI 10.1029/2005GL023979
- Han L, Showman AP (2008) Implications of shear heating and fracture zones for ridge formation on europa. Geophysical Research Letters 35(3), DOI 10.1029/2007GL031957
- Han L, Showman AP (2010) Coupled convection and tidal dissipation in Europa's ice shell. Icarus 207:834–844
- Hand KP, Carlson RW (2015) Europa's surface color suggests an ocean rich with sodium chloride. Geophys Res Lett 42(9):3174–3178
- Hand KP, Carlson RW, Chyba CF (2007) Energy, chemical disequilibrium, and geological constraints on Europa. Astrobiology 7(6):1006–1022, DOI 10.1089/ast.2007.0156
- Hand KP, Chyba CF, Priscu JC, Carlson RW, Nealson KH (2009) Astrobiology and the potential for life on Europa. In: Europa, University of Arizona Press Tucson, pp 589–629
- Hand KP, Murray AE, Garvin JB, Brinckerhoff WB, Christner BC, Edgett KS, Ehlmann BL, German C, Hayes AG, Hoehler TM, Horst SM, Lunine JI, Nealson KH, Paranicas C, Schmidt BE, Smith DE, Rhoden AR, Russell MJ, Templeton AS, Willis PA, Yingst RA, Phillips CB, Cable ML, Craft KL, Hofmann AE, Nordheim TA, Pappalardo RT, the Project Engineering Team (2017) Report of the Europa Lander Science Definition Team. Tech. rep., Jet Propulsion Laboratory, California Institute of Technology
- Hanley J, Dalton III JB, Chevrier VF, Jamieson CS, Barrows RS (2014) Reflectance spectra of hydrated chlorine salts: The effect of temperature with implications for Europa. J Geophys Res Planets 119(11):2370–2377
- Hansen CJ, Esposito LW, Stewart AIF, Meinke B, Wallis B, Colwell JE, Hendrix AR, Larsen K, Pryor W, Tian F (2008) Water vapour jets inside the plume of gas leaving Enceladus. Nature 456:477–479, DOI 10.1038/nature07542
- Hansen CJ, Shemansky DE, Esposito LW, Stewart AIF, Lewis BR, Colwell JE,
  Hendrix AR, West RA, Waite Jr JH, Teolis B, Magee BA (2011) The composition and structure of the Enceladus plume. Geophysical Research Letters
  38(11), DOI 10.1029/2011GL047415
  - Hansen CJ, Esposito LW, Aye KM, Colwell JE, Hendrix AR, Portyankina G, Shemansky D (2017) Investigation of diurnal variability of water vapor in enceladus' plume by the cassini ultraviolet imaging spectrograph. Geophysical Research Letters 44(2):672–677, DOI 10.1002/2016GL071853
  - Hartkorn O, Saur J (2017) Induction signals from Callisto's ionosphere and their implications on a possible subsurface ocean. J Geophys Res 122(11)
- Hay HCFC, Matsuyama I (2017) Numerically modelling tidal dissipation with bottom drag in the oceans of Titan and Enceladus. Icarus 281:342–356
- Hay HCFC, Matsuyama I (2019) Nonlinear tidal dissipation in the subsurface oceans of Enceladus and other icy satellites. Icarus 319:68–85

1865

1866

1879

1880

1881

1886

1887

1888

1895

- Hays L, Archenbach L, Bailey J, Barnes R, Barros J, Bertka C, Boston P, Boyd
   E, Cable M, Chen I, et al (2015) NASA Astrobiology strategy. National Aeronautics and Space Administration Washington, DC: NASA
- Head JW, Pappalardo RT (1999) Brine mobilization during lithospheric heating on Europa: Implications for formation of chaos terrain, lenticula texture, and color variations. Journal of Geophysical Research: Planets 104(E11):27143–27155, DOI 10.1029/1999JE001062
  - Head JW, Pappalardo RT, Sullivan R (1999) Europa: Morphological characteristics of ridges and triple bands from Galileo data (E4 and E6) and assessment of a linear diapirism model. Journal of Geophysical Research: Planets 104(E10):24223–24236, DOI 10.1029/1998JE001011
- Hedman M, Dhingra D, Nicholson P, Hansen C, Portyankina G, Ye S, Dong Y (2018) Spatial variations in the dust-to-gas ratio of enceladus plume. Icarus 305:123 138, DOI https://doi.org/10.1016/j.icarus.2018.01.006
- Hedman MM, Gosmeyer CM, Nicholson PD, Sotin C, Brown RH, Clark RN,
  Baines KH, Buratti BJ, Showalter MR (2013) An observed correlation between plume activity and tidal stresses on Enceladus. Nature 500:182–184, DOI
  10.1038/nature12371
- Heimpel MH, Gastine T, Wicht J (2015) Simulation of deep-seated zonal jets and shallow vortices in gas giant atmospheres. Nature Geosci 9(1):19
- Helfenstein P (2014) Y-Shaped Discontinuity, Springer New York, New York, NY, pp 1-5
  - Helfenstein P, Parmentier EM (1985) Patterns of fracture and tidal stresses due to nonsynchronous rotation: Implications for fracturing on Europa. Icarus 61(2):175–184
- Hemingway D, Nimmo F, Zebker H, Iess L (2013) A rigid and weathered ice shell
   on Titan. Nature 500:550–552, DOI 10.1038/nature12400
- Hemingway DJ, Mittal T (2019) Enceladus's ice shell structure as a window on internal heat production. Icarus https://doi.org/10.1016/j.icarus.2019.03.011
  - Hendershott MC (1981) Long waves and ocean tides. In: Warren BA, Wunsch C (eds) Evolution of Physical Oceanography, MIT Press, Cambridge, Mass., pp 292–341
- Hibbitts CA, McCord TB, Hansen GB (2000) Distributions of CO2 and SO2 on the surface of Callisto. J Geophys Res Planets 105(E9):22541–22557
- Hibbitts CA, Pappalardo RT, Hansen GB, McCord TB (2003) Carbon dioxide on
   Ganymede. J Geophys Res Planets 108(E5)
- Hoffman PF, Schrag DP (2002) The snowball Earth hypothesis: testing the limits of global change. Terra Nova 14(3):129–155
  - Hogenboom DL (1995) Magnesium sulfate-water to 400 MPa using a novel piezometer: Densities, phase equilibria, and planetological implications. Icarus 115(2):258–277, DOI 10.1006/icar.1995.1096
- Hogenboom DL, Kargel JS, Consolmagno GJ, Holden TC, Lee L, Buyyounouski
   M (1997) The ammonia-water system and the chemical differentiation of icy
   satellites. Icarus 128(1):171–180
- Howell SM, Pappalardo RT (2018) Band formation and ocean-surface interaction on Europa and Ganymede. Geophys Res Lett 45(10):4701–4709, DOI 10.1029/2018GL077594
- Hsu HW, Postberg F, Sekine Y, Shibuya T, Kempf SD, Horányi M, Juhász A,
   Altobelli N, Suzuki K, Masaki Y, et al (2015) Ongoing hydrothermal activities

within Enceladus. Nature 519(7542):207

1906

1907

1908

1920

1939

1940

1941

1944

1945

- Hudleston PJ (2015) Structures and fabrics in glacial ice: A review. J Struc Geol 81:1–27, DOI 10.1016/j.jsg.2015.09.003
- Hussmann H, Spohn T, Wieczerkowski K (2002) Thermal equilibrium states of 1909 Europa's ice shell: Implications for internal ocean thickness and surface heat 1910 flow. Icarus 156:143-151 1911
- Hussmann H, Sohl F, Spohn T (2006) Subsurface oceans and deep interiors of 1912 medium-sized outer planet satellites and large trans-neptunian objects. Icarus 1913 185:258-273 1914
- Hussmann H, Sotin C, Lunine JI (2015) Interiors and evolution of icy satellites. 1915 In: Schubert G (ed) Treatise on Geophysics: Second Edition, vol 10, Elsevier, 1916 pp 605-635 1917
- Iess L, Rappaport NJ, Jacobson RA, Racioppa P, Stevenson DJ, Tortora P, Arm-1918 strong JW, Asmar SW (2010) Gravity field, shape, and moment of inertia of Titan. Science 327:1367-1369
- Iess L, Jacobson RA, Ducci M, Stevenson DJ, Lunine JI, Armstrong JW, Asmar 1921 SW, Racioppa P, Rappaport NJ, Tortora P (2012) The tides of Titan. Science 1922 337:457-459 1923
- Iess L, Stevenson DJ, Parisi M, Hemingway D, Jacobson RA, Lunine JI, Nimmo F, 1924 Armstrong JW, Asmar SW, Ducci M, et al (2014) The gravity field and interior 1925 structure of Enceladus. Science 344(6179):78-80 1926
- Ingersoll AP, Ewald SP (2017) Decadal timescale variability of the ence-1927 ladus plumes inferred from cassini images. Icarus 282:260 - 275, DOI 1928 https://doi.org/10.1016/j.icarus.2016.09.018 1929
- Ingersoll AP, Pankine AA (2010) Subsurface heat transfer on enceladus: 1930 Conditions under which melting occurs. Icarus 206(2):594 1931 https://doi.org/10.1016/j.icarus.2009.09.015, cassini at Saturn 1932
- Jacobson RA, Antreasian PG, Bordi JJ, Criddle KE, Ionasescu R, Jones JB, Mackenzie RA, Meek MC, Parcher D, Pelletier FJ, et al (2006) The gravity 1934 field of the Saturnian system from satellite observations and spacecraft tracking 1935 data. Astron J 132(6):2520 1936
- Jansen MF (2016) The turbulent circulation of a Snowball Earth ocean. J Phys 1937 Oceanogr 46(6):1917–1933 1938
  - Jaumann R, Kirk RL, Lorenz RD, Lopes RMC, Stofan E, Turtle EP, Keller HW, Wood CA, Sotin C, Soderblom LA, et al (2009) Geology and surface processes on Titan. In: Titan from Cassini-Huygens, Springer, pp 75–140
- Jenkins A (2010) The role of meltwater advection in the formulation of conservative boundary conditions at an ice-ccean interface. J Phys Ocean 31:285-296
  - Jia X, Kivelson MG, Khurana KK, Kurth WS (2018) Evidence of a plume on Europa from Galileo magnetic and plasma wave signatures. Nature Astron 2:459-464, DOI 10.1038/s41550-018-0450-z
- Johnson BC, Sheppard RY, Pascuzzo AC, Fisher EA, Wiggins SE (2017) Porosity 1947 and salt content determine if subduction can occur in Europa's ice shell. J 1948 Geophys Res Planets 122(12):2765-2778 1949
- Johnston SA, Montési LGJ (2014) Formation of ridges on Europa above crys-1950 tallizing water bodies inside the ice shell. Icarus 237:190 - 201, DOI 1951 10.1016/j.icarus.2014.04.026 1952
- Journaux B, et al (2019) High-pressure ices in large ocean worlds. Space Sci Rev 1953

- Kadel S, Fagents SA, Greeley R, Team GS (1998) Trough-bounding ridge pairs on Europa: Considerations for an endogenic model of formation. In: Lunar and Planetary Institute Science Conference Abstracts, vol 29, p 1078
- Kadel SD, Chuang FC, Greeley R, Moore JM (2000) Geological history of the Tyre region of Europa: A regional perspective on Europan surface features and ice thickness. Journal of Geophysical Research: Planets 105(E9):22657–22669, DOI 10.1029/1999JE001203
- Kalousová K, Sotin C (2018) Melting in high-pressure ice layers of large ocean worlds implications for volatiles transport. Geophys Res Lett 45(16):8096–8103, DOI 10.1029/2018GL078889
- Kalousová K, Sotin C (2019) Dynamics of Titan's high-pressure ice layer. Earth
   Planet Sci Lett submitted
- Kalousová K, Souček O, Tobie G, Choblet G, Čadek O (2014) Ice melting and
   downward transport of meltwater by two-phase flow in Europa's ice shell. J
   Geophys Res Planets 119:532–549, DOI 10.1002/2013JE004563
- Kalousová K, Souček O, Tobie G, Choblet G, Čadek O (2016) Water generation and transport below Europa's strike-slip faults. J Geophys Res Planets 121:2444–2462, DOI 10.1002/2016JE005188
- Kalousová K, Sotin C, Choblet G, Tobie G, Grasset O (2018) Two-phase convection in Ganymede's high-pressure ice layer implications for its geological evolution. Icarus 299:133–147, DOI 10.1016/j.icarus.2017.07.018
- Kargel JS (1991) Brine volcanism and the interior structures of asteroids and icy satellites. Icarus 94(2):368–390
- Kargel JS, Kaye JZ, Head III JW, Marion GM, Sassen R, Crowley JK, Prieto-Ballesteros O, Grant SA, Hogenboom DL (2000) Europa's crust and ocean: origin, composition, and the prospects for life. Icarus 148(1):226–265
- Kattenhorn SA, Prockter LM (2014) Evidence for subduction in the ice shell of Europa. Nature Geosci 7(10):762
- Kempf S, Horányi M, Hsu HW, Hill TW, Juhász A, Smith HT (2018) Saturn's diffuse E ring and its connection with Enceladus. In: Enceladus and the Icy Moons of Saturn, University of Arizona Press, pp 195–210
- 1985 Kerswell RR (2002) Elliptical Instability. Annu Rev Fluid Mech 34(1):83–113, DOI 10.1146/annurev.fluid.34.081701.171829
- Kerswell RR, Malkus WVR (1998) Tidal instability as the source for Io's magnetic signature. Geophys Res Lett 25(5):603–606
- Khawaja N, Postberg F, Hillier J, Klenner F, Kempf S, Nölle L, Reviol R, Srama R (2019) Low mass organic compounds in Enceladean ice grains. Monthly Notices of the Royal Astronomical Society in review
- Khurana KK, Kivelson MG, Stevenson DJ, Schubert G, Russell CT, Walker RJ, Polanskey C (1998) Induced magnetic fields as evidence for subsurface oceans in Europa and callisto. Nature 395:777–780
- Khurana KK, Kivelson MG, Russell CT (2002) Searching for liquid water in Europa by using surface observatories. Astrobiology 2(1):93–103
- Kimball PW, Clark EB, Scully M, Richmond K, Flesher C, Lindzey LE, Harman J, Huffstutler K, Lawrence J, Lelievre S, et al (2018) The ARTEMIS under-ice AUV docking system. J Field Robotics 35(2):299–308
- Kinnon WBM, Melosh H (1980) Evolution of planetary lithospheres: Evidence from multiringed structures on Ganymede and Callisto. Icarus 44(2):454–471, DOI 10.1016/0019-1035(80)90037-8

2003 Kite ES, Rubin AM (2016) Sustained eruptions on enceladus explained by turbulent dissipation in tiger stripes. Proceedings of the National Academy of Sciences 2005 113(15):3972–3975, DOI 10.1073/pnas.1520507113

Kivelson MG, Khurana KK, Volwerk M (2002) The permanent and inductive magnetic moments of Ganymede. Icarus 157:507–522

2006

2007

2008

2009

2010

2018

2019

2020

2025

2026

2027

2028

2036

2037

2038

2039

- Klaser MW, Gross J, Tindall S, Schlische RW, Potter CJ (2019) Europa's ice tectonics: New insights from physical wax experiments with implications for subduction initiation and global resurfacing processes. Icarus 321:593–607
- Kovacs A, Gow AJ (1975) Brine infiltration in the McMurdo Ice Shelf, McMurdo Sound, Antarctica. J Geophys Res 80(15):1957–1661
- Kraus RG, Senft LE, Stewart ST (2011) Impacts onto H <sub>2</sub>O ice: Scaling laws for melting, vaporization, excavation, and final crater size. Icarus 214:724–738, DOI 10.1016/j.icarus.2011.05.016
  - Kuskov OL, Kronrod VA (2001) Core sizes and internal structure of Earth's and Jupiter's satellites. Icarus 151(2):204–227
  - Kvorka J, Cadek C, Tobie G, Choblet G (2018) Does Titan's long-wavelength topography contain information about subsurface ocean dynamics? Icarus 310:149–164
- Le Bars M, Cebron D, Le Gal P (2015) Flows driven by libration, precession, and tides. Annu Rev Fluid Mech 47:163–193
- Lee CM, Rudnick DL (2018) Underwater gliders. In: Observing the Oceans in Real
  Time, Springer, pp 123–139
  - Lefevre A, Tobie G, Choblet G, Čadek O (2014) Structure and dynamics of Titan's outer icy shell constrained from Cassini data. Icarus 237:16 28, DOI 10.1016/j.icarus.2014.04.006
  - Lemasquerier D, Grannan AM, Vidal J, Cébron D, Favier B, Le Bars M, Aurnou JM (2017) Libration-driven flows in ellipsoidal shells. J Geophys Res Planets 122(9):1926–1950
- Lemmon EW, Huber ML, McLinden MO (2007) NIST Standard Reference
  Database 23: Reference Fluid Thermodynamic and Transport PropertiesREFPROP, Version 8.0. National Institute of Standards and Technology, Standard Reference Data Program. Standard Reference Data Program, Gaithersburg
  Lewis EL, Perkin RG (1986) Ice pumps and their rates. J Geophys Res 91:11756—
  - Ligier N, Poulet F, Carter J, Brunetto R, Gourgeot F (2016) VLT/SINFONI observations of Europa: new insights into the surface composition. Astron J 151(6):163, DOI 10.3847/0004-6256/151/6/163
  - Liu Y, Peltier WR (2010) A carbon cycle coupled climate model of Neoproterozoic glaciation: Influence of continental configuration on the formation of a "soft snowball". J Geophys Res Atmospheres 115(D17), DOI 10.1029/2009JD013082
  - Longuet-Higgins MS (1968) The Eigenfunctions of Laplace's Tidal Equations over a Sphere. Phil Trans R Soc A 262(1132):511–607, DOI 10.1098/rsta.1968.0003
- Lowell RP, DuBose M (2005) Hydrothermal systems on Europa. Geophys Res Lett 32:L05202
- Luan J (2019) Titan's dynamic love number implies stably-stratified ocean. arXiv preprint arXiv:190503802
- Lucchita BK (1980) Grooved terrain on Ganymede. Icarus 44(2):481–501
- Lucchitta BK, Soderblom LA (1982) The geology of Europa. In: Morrison D (ed)
   Satellites of Jupiter, University of Arizona Press, Tucson, pp 521–555

- Lunine JI, Artemieva N, Tobie G (2010) Impact Cratering on Titan: Hydrocarbons Versus Water. In: Lunar and Planetary Science Conference, Lunar and Planetary Science Conference, vol 41, p 1537
- Lunine JI, Coustenis A, Mitri G, Tobie G, Tosi F (2018) Future exploration of enceladus and other saturnian moons. In: Enceladus and the Icy Moons of Saturn, University of Arizona Press Tucson, pp 453–468
- Lunine JI, Cable ML, Hörst SM, Rahm M (2019) The Astrobiology of Titan. In:
   Meadows VS, Arney G, DesMarais D, Schmidt BE (eds) Planetary Astrobiology,
   University of Arizona Press Tucson (in production)
- Maas LRM (2005) Wave attractors: linear yet nonlinear. Int J Bifurc Chaos 15(09):2757–2782
- Magee BA, Waite JH (2017) Neutral gas composition of Enceladus' plume Model parameter insights from Cassini-INMS. In: Lunar and Planetary Institute Science Conference Abstracts, vol 48, p 2974
  - Malkus WVR (1994) Energy sources for planetary dynamos. In: Proctor, M R E and Gilbert, AD (ed) Lectures on Solar and Planetary Dynamos, Cambridge: Cambridge University Press
- Manga M, Michaut C (2017) Formation of lenticulae on Europa by saucer-shaped sills. Icarus 286:261 269, DOI 10.1016/j.icarus.2016.10.009
- Manga M, Sinton A (2004) Formation of bands and ridges on europa by cyclic deformation: Insights from analogue wax experiments. Journal of Geophysical Research: Planets 109(E9), DOI 10.1029/2004JE002249
- Manga M, Wang CY (2007) Pressurized oceans and the eruption of liquid water on Europa and Enceladus. Geophys Res Lett 34(7), DOI 10.1029/2007GL029297
- Matsuyama I (2014) Tidal dissipation in the oceans of icy satellites. Icarus 242:11-
- Matsuyama I, Beuthe M, Hay HCFC, Nimmo F, Kamata S (2018) Ocean tidal heating in icy satellites with solid shells. Icarus 312:208–230
- McCord TB, Teeter G, Hansen GB, Sieger MT, Orlando TM (2002) Brines exposed to Europa surface conditions. J Geophys Res Planets 107(E1), DOI 10.1029/2000JE001453
- McDougall TJ, Barker PM (2011) Getting started with TEOS-10 and the Gibbs Seawater (GSW) oceanographic toolbox. SCOR/IAPSO WG 127:1–28
- McKinnon WB (1999) Convective instability in Europa's floating ice shell. Geophys Res Lett 26:951–954
- McKinnon WB (2006) On convection in ice I shells of outer solar system bodies, with detailed application to Callisto. Icarus 183(2):435 450, DOI 10.1016/j.icarus.2006.03.004
- McKinnon WB (2015) Effect of Enceladus's rapid synchronous spin on interpretation of Cassini gravity. Geophys Res Lett 42(7):2137–2143

- McKinnon WB, Zolensky ME (2003) Sulfate content of Europa's ocean and shell: Evolutionary considerations and some geological and astrobiological implications. Astrobiology 3(4):879–897
- Meister M, Dichek D, Spears A, Hurwitz B, Ramey C, Lawrence J, Philleo K, Lutz J, Lawrence J, Schmidt BE (2018) Icefin: Redesign and 2017 Antarctic Field Deployment. In: OCEANS 2018 MTS/IEEE Charleston, IEEE, pp 1–5
- Melosh HJ (1989) Impact cratering: a geologic process. New York: Oxford University Press; Oxford: Clarendon Press

Melosh HJ, Ekholm AG, Showman AP, Lorenz RD (2004) The temperature of Europa's subsurface water ocean. Icarus 168:498–502

2100

2101

2105

2106

2113

2115

2116

2117

2118

2119

2120

2121

2127

2128

2129

2130

2131

2132

2134

2135

2138

2139

- Mével L, Mercier E (2007) Large-scale doming on Europa: A model of forma-2102 tion of thera macula. Planetary and Space Science 55(7):915 - 927, DOI 2103 https://doi.org/10.1016/j.pss.2006.12.001 2104
  - Michaut C, Manga M (2014) Domes, pits, and small chaos on Europa produced by water sills. J Geophys Res Planets 119(3):550-573, DOI 10.1002/2013JE004558
- Mikucki JA, Lee PA, Ghosh D, Purcell AM, Mitchell AC, Mankoff KD, Fisher 2107 AT, Tulaczyk S, Carter SP, Siegfried MR, et al (2016) Subglacial Lake Whillans 2108 microbial biogeochemistry: a synthesis of current knowledge. Phil Trans R Soc 2109 A 374(2059):20140290 2110
- Miles JW (1974) On Laplace's tidal equations. J Fluid Mech 66(2):241–260, DOI 2111 10.1017/S00221120740001762112
  - Miller KE, Glein CR, Waite JH, Bolton SJ (2019) Using D/H ratio of water and volatile organics to constrain thermogenic processes inside ice-rock bodies. Lunar and Planetary Science Conference 50
  - Mitri G, Showman AP (2005) Convective-conductive transitions and sensitivity of a convecting ice shell to perturbations in heat flux and tidal-heating rate: Implications for Europa. Icarus 177(2):447 – 460, DOI 10.1016/j.icarus.2005.03.019
  - Mitri G, Bland MT, Showman AP, Radebaugh J, Stiles B, Lopes R, Lunine JI, Pappalardo RT (2010) Mountains on Titan: Modeling and observations. J Geophys Res Planets 115(E10)
- Mitri G, Meriggiola R, Hayes A, Lefevre A, Tobie G, Genova A, Lunine JI, Zebker 2122 H (2014) Shape, topography, gravity anomalies and tidal deformation of Titan. 2123 Icarus 236:169-177 2124
- Monteux J, Collins GS, Tobie G, Choblet G (2016) Consequences of large impacts 2125 on Enceladus' core shape. Icarus 264:300–310, DOI 10.1016/j.icarus.2015.09.034 2126
  - Moore JM, Schenk PM, Bruesch LS, Asphaug E, McKinnon WB (2004) Large impact features on middle-sized icy satellites. Icarus 171(2):421 – 443, DOI https://doi.org/10.1016/j.icarus.2004.05.009
  - Moresi LN, Solomatov VS (1995) Numerical investigation of 2D convection with extremely large viscosity variations. Phys Fluids 7(9):2154–2162, DOI 10.1063/1.868465
- Munk WH (1997) Once again: once again tidal friction. Prog Oceanogr 40(1):7 2133 35, DOI 10.1016/S0079-6611(97)00021-9, tidal Science In Honour of David E. Cartwright
- Murchie SL, Head JW (1989) Geologic map of the Philus Sulcus (Jg-4) quadrangle 2136 of Ganymede. U S Geol Surv Map I-1966 2137
  - Murchie SL, Head JW, Plescia JB (1990) Tectonic and volcanic evolution of dark terrain and its implications for the internal structure and evolution of Ganymede. J Geophys Res Solid Earth 95(B7):10743–10768
- Murray AE, Kenig F, Fritsen CH, McKay CP, Cawley KM, Edwards R, Kuhn E, 2141 McKnight DM, Ostrom NE, Peng V, et al (2012) Microbial life at- 13 C in the 2142 brine of an ice-sealed Antarctic lake. Proc Natl Acad Sci 109(50):20626-20631 2143
- Nagel K, Breuer D, Spohn T (2004) A model for the interior structure, evolution, 2144 and differentiation of Callisto. Icarus 169(2):402–412 2145
- Nakajima M, Ingersoll AP (2016)Controlled boiling on Enceladus: 2146 1. Model of the vapor-driven jets. Icarus 272:309 - 318, 2147 https://doi.org/10.1016/j.icarus.2016.02.027 2148

2176

2177

2178

2179

2180

2181

2182

2183

- Neubauer FM (1998) The sub-Alfvenic interaction of the Galilean satellites with the Jovian magnetosphere. J Geophys Res 103(E9):19843–19866
- Niemann HB, Atreya SK, Bauer SJ, Carignan GR, Demick JE, Frost RL, Gautier D, Haberman JA, Harpold DN, Hunten DM, Israel G, Lunine JI, Kasprzak WT, Owen TC, Paulkovich M, Raulin F, Raaen E, Way SH (2005) The abundances of constituents of Titan's atmosphere from the GCMS instrument on the Huygens probe. Nature 438:779–784, DOI 10.1038/nature04122
- Niemann HB, Atreya SK, Demick JE, Gautier D, Haberman JA, Harpold DN, Kasprzak WT, Lunine JI, Owen TC, Raulin F (2010) Composition of Titan's lower atmosphere and simple surface volatiles as measured by the Cassini-Huygens probe gas chromatograph mass spectrometer experiment. J Geophys Res Planets 115(E12), DOI 10.1029/2010JE003659
- Nimmo F, Bills BG (2010) Shell thickness variations and the long-wavelength topography of Titan. Icarus 208(2):896–904
  - Nimmo F, Gaidos E (2002) Strike-slip motion and double ridge formation on Europa. J Geophys Res Planets 107(E4)
  - Nimmo F, Thomas PC, Pappalardo RT, Moore WB (2007) The global shape of Europa: Constraints on lateral shell thickness variations. Icarus 191:183–192
- Nimmo F, Bills BG, Thomas PC (2011) Geophysical implications of the longwavelength topography of the saturnian satellites. J Geophys Res Planets 116(E11)
- Nimmo F, Porco C, Mitchell C (2014) Tidally modulated eruptions on enceladus:
  Cassini iss observations and models. The Astronomical Journal 148(3):46
- Nimmo F, Barr AC, Běhounková M, McKinnon WB (2018) The thermal and orbital evolution of Enceladus: observational constraints and models. In: et al PMS (ed) Enceladus and the Icy Moons of Saturn, University of Arizona Press, pp 79–94
  - Ogawa M (2014) Two-stage evolution of the Earth's mantle inferred from numerical simulation of coupled magmatism-mantle convection system with tectonic plates. J Geophys Res Solid Earth 119(3):2462–2486, DOI 10.1002/2013JB010315
  - Pappalardo RT, Sullivan RJ (1996) Evidence for Separation across a Gray Band on Europa. Icarus 123(2):557 567, DOI https://doi.org/10.1006/icar.1996.0178
  - Pappalardo RT, Head JW, Greeley R, Sullivan RJ, Pilcher C, Schubert G, Moore WB, Carr MH, Moore JM, Belton MJS, Goldsby DL (1998) Geological evidence for solid-state convection in Europa's ice shell. Nature 391:365–368
- Pappalardo RT, Belton MJS, Breneman HH, Carr MH, Chapman CR, Collins GC, Denk T, Fagents S, Geissler PE, Giese B, et al (1999) Does europa have a subsurface ocean? evaluation of the geological evidence. J Geophys Res 104(E10):24015–24055
- Pappalardo RT, Collins GC, Head JW, Helfenstein P, McCord TB, Moore JM,
   Prockter LM, Schenk PM, Spencer JR (2004) Geology of Ganymede. In: Bagenal
   FD, Dowling TE, McKinnon WB (eds) Jupiter, Cambridge University Press.,
   pp 363–396
- Pappalardo RT, Vance SD, Bagenal F, Bills BG, Blaney DL, Blankenship DD, Brinckerhoff WB, Connerney JEP, Hand KP, Hoehler TM, et al (2013) Science potential from a Europa lander. Astrobiology 13(8):740–773
- Paranicas C, Cooper JF, Garrett HB, Johnson RE, Sturner SJ (2009) Europa's radiation environment and its effects on the surface. In: Europa, University of

Arizona Press Tucson, pp 529–544

2198

2199

2200

2204

2205

2206

2207

2208

2210

2213

2215

2216

2217

2218

2219

2220

2221

2222

2223

2224

2225

2226

2227

2228

2229

2231

2235

- Pasek MA, Greenberg R (2012) Acidification of Europa's subsurface ocean as a consequence of oxidant delivery. Astrobiology 12(2):151–159
- Patterson GW, Collins GC, Head JW, Pappalardo RT, Prockter LM, Lucchitta 2201 BK, Kay JP (2010) Global geological mapping of Ganymede. Icarus 207(2):845– 2202 2203
  - Patterson GW, Kattenhorn SA, Helfenstein P, Collins GC, Pappalardo RT (2018) The geology of Enceladus. In: Enceladus and the Icy Moons of Saturn, University of Arizona Press, pp 95–126
  - Pauer M, Musiol S, Breuer D (2010) Gravity signals on Europa from silicate shell density variations. J Geophys Res Planets 115(E12)
- Pedlosky J (1987) Geophysical Fluid Dynamics. Springer-Verlag, New York 2209
  - Porco C, DiNino D, Nimmo F (2014) How the geyeers, tidal stresses, and thermal emission across the south polar terrain of Enceladus are related. Astronomical journal 148, DOI 10.1088/0004-6256/148/3/45
  - Porco CC, Helfenstein P, Thomas PC, Ingersoll AP, Wisdom J, West RA, Neukum G, Denk T, Wagner R, Roatsch T, et al (2006) Cassini observes the active south pole of Enceladus. Science 311(5766):1393-1401
  - Postberg F, Kempf S, Schmidt J, Brilliantov N, Beinsen A, Abel B, Buck U, Srama R (2009) Sodium salts in E-ring ice grains from an ocean below the surface of Enceladus. Nature 459:1098-1101, DOI 10.1038/nature08046
  - Postberg F, Schmidt J, Hillier J, Kempf SD, Srama R (2011) A salt-water reservoir as the source of a compositionally stratified plume on Enceladus. Nature 474(7353):620
  - Postberg F, Clark RN, Hansen CJ, Coates AJ, Ore CMD, Scipioni F, Hedman MM, Waite JH (2018a) Plume and surface composition of Enceladus. In: Enceladus and the Icy Moons of Saturn, University of Arizona Press, pp 129–162
  - Postberg F, Khawaja N, Abel B, Choblet G, Glein CR, Gudipati MS, Henderson BL, Hsu HW, Kempf S, Klenner F, Moragas-Klostermeyer G, Magee B, Nölle L, Perry M, Reviol R, Schmidt J, Srama R, Stolz F, Tobie G, Trieloff M, Waite JH (2018b) Macromolecular organic compounds from the depths of Enceladus. Nature 558:564–568, DOI 10.1038/s41586-018-0246-4
- Priscu JC, Christner BC (2004) Earth's icy biosphere. In: Microbial diversity and 2230 bioprospecting, American Society of Microbiology, pp 130–145
- Priscu JC, Fritsen CH, Adams EE, Giovannoni SJ, Paerl HW, McKay CP, Doran 2232 PT, Gordon DA, Lanoil BD, Pinckney JL (1998) Perennial Antarctic lake ice: 2233 an oasis for life in a polar desert. Science 280(5372):2095-20982234
  - Prockter LM, Patterson GW (2009) Morphology and evolution of Europa's ridges and bands. In: Pappalardo RT, McKinnon WB, Khurana KK (eds) Europa, Univ. Ariz. Press, pp 237–258
- Prockter LM, Head JW, Pappalardo RT, Senske DA, Neukum G, Wagner R, Wolf 2238 U, Oberst J, Giese B, Moore JM, et al (1998) Dark terrain on Ganymede: 2239 Geological mapping and interpretation of Galileo Regio at high resolution. Icarus 2240 135(1):317-344 2241
- Prockter LM, Figueredo PH, Pappalardo RT, Head JW, Collins GC (2000) Ge-2242 ology and mapping of dark terrain on Ganymede and implications for grooved 2243 terrain formation. J Geophys Res Planets 105(E9):22519–22540 2244
- Prockter LM, Head III JW, Pappalardo RT, Sullivan RJ, Clifton AE, Giese B, 2245 Wagner R, Neukum G (2002) Morphology of Europan bands at high resolu-2246

2248

2251

2252

2253

2254

2255

2256

2257

2264

2265

2266

2267

2268

2269

2270

2271

2272

2273

2274

2275

2276

2277

2278

2279

2280

2281

2282

2283

2287

2291

2292

- tion: A mid-ocean ridge-type rift mechanism. Journal of Geophysical Research: Planets 107(E5):4–1–4–26, DOI 10.1029/2000JE001458
- Quick LC, Marsh BD (2016) Heat transfer of ascending cryomagma on Europa. J
   Volcanol Geoth Res 319:66 77, DOI 10.1016/j.jvolgeores.2016.03.018
  - Quick LC, Glaze L, Baloga SM (2017) Cryovolcanic emplacement of domes on Europa. Icarus 284:477 – 488, DOI 10.1016/j.icarus.2016.06.029
  - Rathbun JA, Musser GSJ, Squyres SW (1998) Ice diapirs on Europa: Implications for liquid water. Geophys Res Lett 25:4157–4160
  - Rekier J, Trinh A, Triana SA, Dehant V (2019) Internal energy dissipation in Enceladus's ocean from tides and libration and the role of inertial waves. arXiv e-prints arXiv:1904.02487, 1904.02487
- Reynolds RT, Squyres SW, Colburn DS, McKay CP (1983) On the habitability of Europa. Icarus 56(2):246–254
  - Reynolds RT, McKay CP, Kasting JF (1987) Europa, tidally heated oceans, and habitable zones around giant planets. Adv Space Res 7(5):125–132
  - Rieutord M (2004) Evolution of rotation in binaries: physical processes. In: Symposium-International Astronomical Union, Cambridge University Press, vol 215, pp 394–403
  - Rieutord M, Georgeot B, Valdettaro L (2011) Inertial waves in a rotating spherical shell: attractors and asymptotic spectrum. J Fluid Mech 435:103–144
  - Roatsch T, Jaumann R, Stephan K, Thomas PC (2009) Cartographic mapping of the icy satellites using ISS and VIMS data. In: Saturn from Cassini-Huygens, Springer, pp 763–781
  - Roberts JH (2015) The fluffy core of Enceladus. Icarus 258:54–66
  - Roberts JH, Nimmo F (2008) Tidal heating and the long-term stability of a subsurface ocean on Enceladus. Icarus 194(2):675–689
  - Roth L, Saur J, Retherford KD, Strobel DF, Feldman PD, McGrath MA, Nimmo F (2014) Transient water vapor at Europa's south pole. Science 343(6167):171–174, DOI 10.1126/science.1247051
  - Rovira-Navarro M, Rieutord M, Gerkema T, Maas LR, van der Wal W, Vermeersen B (2019) Do tidally-generated inertial waves heat the subsurface oceans of Europa and Enceladus? Icarus 321:126–140
  - Rückriemen T, Breuer D, Spohn T (2018) Top-down freezing in a Fe–FeS core and Ganymede's present-day magnetic field'. Icarus 307:172–196
  - Russell MJ, Murray AE, Hand KP (2017) The possible emergence of life and differentiation of a shallow biosphere on irradiated icy worlds: the example of Europa. Astrobiology 17(12):1265–1273
  - Saur J, Duling S, Roth L, Jia X, Strobel DF, Feldman PD, Christensen UR, Retherford KD, McGrath MA, Musacchio F, et al (2015) The search for a subsurface ocean in Ganymede with Hubble Space Telescope observations of its auroral ovals. J Geophys Res 120(3):1715–1737
- Schenk PM, McKinnon WB (1989) Fault offsets and lateral crustal movement on europa: Evidence for a mobile ice shell. Icarus 79(1):75 100, DOI https://doi.org/10.1016/0019-1035(89)90109-7
  - Schenk PM, Moore JM (1995) Volcanic constructs on Ganymede and Enceladus: Topographic evidence from stereo images and photoclinometry. J Geophys Res Planets 100(E9):19009–19022
- Schenk PM, Turtle EP (2009) Europa's Impact Craters: Probes of the Icy Shell. In: Pappalardo RT, McKinnon WB, Khurana KK (eds) Europa, University of

Arizona Press, Tucson, pp 181–198

2296

2297

2298

2299

2300

2301

2302

2303

2304

2305

2306

2307

2312

2313

2314

2315

2316

2317

2318

2319

2320

2321

2322

2323

2324

2325

2326

2327

2328

2329

2330

2336

2337

- Schenk PM, McKinnon WB, Gwynn D, Moore JM (2001) Flooding of Ganymede's bright terrains by low-viscosity water-ice lavas. Nature 410(6824):57
- Schenk PM, Chapman CR, Zahnle K, Moore JM (2004) Ages and interiors: The cratering record of the Galilean satellites. In: Jupiter: The planet, satellites and magnetosphere, vol 2, Cambridge University Press Cambridge, UK, p 427
- Schilling N, Neubauer FM, Saur J (2007) Time-varying interaction of Europa with the Jovian magnetosphere: Constraints on the conductivity of Europa's subsurface ocean. Icarus 192:41–55
- Schmidt BE (2019) The Astrobiology of Europa and the Jovian Moons. In: Meadows VS, Arney G, DesMarais D, Schmidt BE (eds) Planetary Astrobiology, University of Arizona Press Tucson (in production)
- Schmidt BE, Blankenship DD, Patterson GW, Schenk PM (2011) Active formation of chaos terrain over shallow subsurface water on Europa. Nature 479:502–505
  - Schmidt J, Brilliantov N, Spahn F, Kempf S (2008) Slow dust in enceladus' plume from condensation and wall collisions in tiger stripe fractures. Nature 451:685–688, DOI 10.1038/nature06491
  - Schmitt RW (1994) Double diffusion in oceanography. Annu Rev Fluid Mech 26(1):255–285
  - Schubert G, Anderson JD, Spohn T, McKinnon WB (2004) Interior composition, structure and dynamics of the Galilean satellites. Jupiter: The Planet, Satellites and Magnetosphere pp 281–306
  - Scipioni F, Schenk P, Tosi F, D'Aversa E, Clark R, Combe JP, Ore CD (2017) Deciphering sub-micron ice particles on Enceladus surface. Icarus 290:183 – 200, DOI https://doi.org/10.1016/j.icarus.2017.02.012
  - Senft LE, Stewart ST (2011) Modeling the morphological diversity of impact craters on icy satellites. Icarus 214:67–81, DOI 10.1016/j.icarus.2011.04.015
  - Seufert M, Saur J, Neubauer FM (2011) Multi-frequency electromagnetic sounding of the Galilean moons. Icarus 214(2):477–494
  - Shoemaker EM, Lucchitta BK, Wilhelms DE, Plescia JB, Squyres SW (1982) The geology of Ganymede. In: Morrison D (ed) Satellites of Jupiter, University of Arizona Press Tucson, pp 435–520
  - Showman AP, Malhotra R (1997) Tidal Evolution into the Laplace Resonance and the Resurfacing of Ganymede. Icarus 127(1):93 111, DOI https://doi.org/10.1006/icar.1996.5669
- Smrekar SE, Lognonné P, Spohn T, Banerdt WB, Breuer D, Christensen U, Dehant
   V, Drilleau M, Folkner W, Fuji N, et al (2018) Pre-mission InSights on the
   interior of Mars. Space Sci Rev 215(1), DOI 10.1007/s11214-018-0563-9
- Soderlund KM (2019) Ocean dynamics of outer solar system satellites. arXiv p http://arxiv.org/abs/1901.04093
  - Soderlund KM, Heimpel MH, King EM, Aurnou JM (2013) Turbulent models of ice giant internal dynamics: Dynamos, heat transfer, and zonal flows. Icarus 224:97–113
- Soderlund KM, Schmidt BE, Wicht J, Blankenship DD (2014) Ocean-driven heating of Europa's icy shell at low latitudes. Nature Geosci 7:16–19
- Sohl F, Spohn T, Breuer D, Nagel K (2002) Implications from galileo observations on the interior structure and chemistry of the galilean satellites. Icarus 157:104– 119

- Sohl F, Hussmann H, Schwentker B, Spohn T, Lorenz RD (2003) Interior structure models and tidal Love numbers of Titan. J Geophys Res Planets 108(E12)
- Sotin C, Head JW, Tobie G (2002) Tidal heating of upwelling thermal plumes and the origin of lenticulae and chaos melting. Geophys Res Lett 29(8):1233, doi:10.1029/2001GL013884
- Sotin C, Tobie G, Wahr J, McKinnon WB (2009) Tides and tidal heating on Europa. In: Pappalardo RT, McKinnon WB, Khurana KK (eds) Europa, Tucson: University of Arizona Press
- Souček O, Hron J, Běhounková M, Čadek O (2016) Effect of the tiger stripes on the deformation of Saturn's moon Enceladus. Geophysical Research Letters 43(14):7417–7423, DOI 10.1002/2016GL069415
- Souček O, Běhounková M, Čadek O, Hron J, Tobie G, Choblet G (2019) Tidal dissipation in Enceladus' uneven, fractured ice shell. Icarus 328:218 – 231, DOI https://doi.org/10.1016/j.icarus.2019.02.012
  - Southworth BS, Kempf S, Schmidt J (2015) Modeling Europa's dust plumes. Geophys Res Lett 42(24):10,541–10,548, DOI 10.1002/2015GL066502
- Southworth BS, Kempf S, Spitale J (2019) Surface deposition of the Enceladus plume and the zenith angle of emissions. Icarus 319:33 – 42, DOI https://doi.org/10.1016/j.icarus.2018.08.024
- Spahn F, Schmidt J, Albers N, Hörning M, Makuch M, Seiß M, Kempf S, Srama R, Dikarev V, Helfert S, Moragas-Klostermeyer G, Krivov AV, Sremčević M, Tuzzolino AJ, Economou T, Grün E (2006) Cassini Dust Measurements at Enceladus and Implications for the Origin of the E Ring. Science 311(5766):1416–1418, DOI 10.1126/science.1121375

2369

2370

2377

2378

2379

2383

2384

- Sparks WB, Hand KP, McGrath MA, Bergeron E, Cracraft M, Deustua SE (2016) Probing for evidence of plumes on Europa with HST/STIS. Astrophys J 829(2):121
- Sparks WB, Schmidt BE, McGrath MA, Hand KP, Spencer JR, Cracraft
   M, Deustua SE (2017) Active cryovolcanism on Europa? Astrophys J Lett
   839(2):L18
- Spaun NA, Head JW, Collins GC, Prockter LM, Pappalardo RT (1998) Conamara
  Chaos Region, Europa: Reconstruction of mobile polygonal ice blocks. Geophys
  Res Lett 25(23):4277–4280
  - Spaun NA, Head JW, Pappalardo RT, Team GS, et al (2001) Scalloped depressions on Ganymede from Galileo (G28) very high resolution imaging. In: Lunar and Planetary Science Conference, vol 32
- Spencer JR, Nimmo F, Ingersoll AP, Hurford TA, Kite ES, Rhoden AR, Schmidt
   J, Howett CJA (2018) Plume origins and plumbing: From ocean to surface. In:
   Enceladus and the Icy Moons of Saturn, University of Arizona Press, pp 163–174
  - Spitale JN, Hurford TA, Rhoden AR, Berkson EE, Platts SS (2015) Curtain eruptions from Enceladus south-polar terrain. Nature 521:57–60, DOI 10.1038/nature14368
- Spohn T, Schubert G (2003) Oceans in the icy Galilean satellites of Jupiter? Icarus 161(2):456–467
- Steinbrügge G, Schroeder DM, Haynes MS, Hussmann H, Grima C, Blankenship
  DD (2018) Assessing the potential for measuring Europa's tidal Love number
  h2 using radar sounder and topographic imager data. Earth Planet Sci Lett
  482:334–341

Sullivan R, Greeley R, Homan K, Klemaszewski J, Belton MJS, Carr MH, Chapman CR, Tufts R, Head JW, Pappalardo R, Moore J, Thomas P, the Galileo Imaging Team (1998) Episodic plate separation and fracture infill on the surface of Europa. Nature 391:371–373, DOI 10.1038/34874

- Tajeddine R, Soderlund KM, Thomas PC, Helfenstein P, Hedman MM, Burns JA, Schenk PM (2017) True polar wander of Enceladus from topographic data.

  Icarus 295:46–60
- Taubner RS, et al (2019) Experimental and simulation efforts in the astrobiological exploration of exooceans. Space Sci Rev
- Teolis BD, Perry ME, Hansen CJ, Waite JH, Porco CC, Spencer JR, Howett CJA (2017) Enceladus plume structure and time variability: Comparison of cassini observations. Astrobiology 17(9):926–940, DOI 10.1089/ast.2017.1647
  - Thomas PC, Burns JA, Helfenstein P, Squyres S, Veverka J, Porco C, Turtle EP, McEwen A, Denk T, Giese B, et al (2007) Shapes of the saturnian icy satellites and their significance. Icarus 190(2):573–584
- Thomas PC, Tajeddine R, Tiscareno MS, Burns JA, Joseph J, Loredo TJ, Helfenstein P, Porco CC (2016) Enceladus's measured physical libration requires a global subsurface ocean. Icarus 264:37–47
- Thomson RE, Delaney JR (2001) Evidence for a weakly stratified Europan ocean sustained by seafloor heat flux. J Geophys Res 106:12355–12365

2412

2413

2414

2415

2416

2417

2420

2421

2422

2423 2424

2427

- Tobie G, Choblet G, Sotin C (2003) Tidally heated convection: Constraints on Europa's ice shell thickness. J Geophys Res 108(E11):5124, doi:10.1029/2003JE002099
- Tobie G, Grasset O, Lunine JI, Mocquet A, Sotin C (2005) Titan's internal structure inferred from a coupled thermal-orbital model. Icarus 175(2):496–502, DOI 10.1016/j.icarus.2004.12.007
- Tobie G, Lunine JI, Sotin C (2006) Episodic outgassing as the origin of atmospheric methane on Titan. Nature 440(7080):61
  - Tobie G, Čadek O, Sotin C (2008) Solid tidal friction above a liquid water reservoir as the origin of the south pole hotspot on Enceladus. Icarus 196(2):642–652
  - Travis BJ, Palguta J, Schubert G (2012) A whole-moon thermal history model of Europa: Impact of hydrothermal circulation and salt transport. Icarus 218:1006–1019
- Trumbo SK, Brown M, Hand KP (2019) Sodium chloride on the surface of Europa.
   Science Advances 5(6):eaaw7123
  - Tufts B, Greenberg R, Hoppa G, Geissler P (2000) Lithospheric Dilation on Europa. Icarus 146(1):75 97, DOI https://doi.org/10.1006/icar.2000.6369
  - Turtle EP (1998) Finite-element modeling of large impact craters: Implications for the size of the Vredefort structure and the formation of multiple ring craters. Ph.D. dissertation. Univ. of Arizona, Tucson
- Turtle EP, Pierazzo E (2001) Thickness of a Europan ice shell from impact crater simulations. Science 294:1326–1328, DOI 10.1126/science.1062492
- Turtle EP, Melosh HJ, Phillips CB (1998) Tectonic modeling of the formation of Europan ridges. In: EOS Trans. AGU, vol 79, p F541
- Turtle EP, Barnes JW, Trainer MG, Lorenz RD, MacKenzie SM, Hibbard KE (2017) Exploring Titan's prebiotic organic chemistry and habitability. LPI Contributions p 1958
- Tyler RH (2008) Strong ocean tidal flow and heating on moons of the outer planets.
   Nature 456:770–773

- Tyler RH (2009) Ocean tides heat Enceladus. Geophys Res Lett 36(15), DOI 10.1029/2009GL038300, L15205
- Tyler RH (2014) Comparative estimates of the heat generated by ocean tides on icy satellites in the outer Solar System. Icarus 243(Supplement C):358 385, DOI 10.1016/j.icarus.2014.08.037
- Van Hoolst T, Baland RM, Trinh A (2016) The diurnal libration and interior structure of Enceladus. Icarus 277:311–318
- Vance S, Brown JM (2005) Layering and double-diffusion style convection in Europa's ocean. Icarus 177:506–514
- Vance S, Brown JM (2013) Thermodynamic properties of aqueous MgSO4 to 800

  MPa at temperatures from- 20 to 100 ° C and concentrations to 2.5 mol kg- 1

  from sound speeds, with applications to icy world oceans. Geochem Cosmochim

  Acta 110:176–189
  - Vance S, Goodman JC (2009) Oceanography of an ice-covered moon. In: Pappalardo RT, McKinnon WB, Khurana KK (eds) Europa, Tucson: University of Arizona Press, pp 459–482
- Vance S, Bouffard M, Choukroun M, Sotin C (2014) Ganymede's internal structure including thermodynamics of magnesium sulfate oceans in contact with ice. Planet Space Sci 96:72–70
- Vance S, Panning MP, Stahler S, Cammarano F, Bills BG, Tobie G, Kamata S,
   Kedar S, Sotin C, Pike WT, Lorenz RD, Huang HH, Jackson JM, Banerdt B
   (2018a) Geophysical investigations of habitability in ice-covered ocean worlds.
   J Geophys Res 123:180–205
- Vance SD, Goodman JC (2013) The structure and evolution of Europa's ocean and ice shell in the presence of aqueous MgSO-4. LPI Contributions 1719:1877

- Vance SD, Harnmeijer J, Kimura J, Hussmann H, DeMartin B, Brown JM (2007) Hydrothermal systems in small ocean planets. Astrobiology 7(6):987–1005
- Vance SD, Hand KP, Pappalardo RT (2016) Geophysical controls of chemical
   disequilibria in Europa. Geophys Res Lett 43(10):4871–4879
- Vance SD, Kedar S, Panning MP, Stähler SC, Bills BG, Lorenz RD, Huang HH,
   Pike WT, Castillo JC, Lognonné P, et al (2018b) Vital signs: Seismology of icy
   ocean worlds. Astrobiology 18(1):37–53, DOI 10.1089/ast.2016.1612
- Vance SD, Barge LM, Cardoso SSS, Cartwright JHE (2019) Self-assembling ice membranes on Europa: Brinicle properties, field examples, and possible energetic systems in icy ocean worlds. Astrobiology 19(5):685–695
- Verma AK, Margot JL (2018) Expected precision of Europa Clipper gravity measurements. Icarus 314:35–49
- Vu TH, Hodyss R, Choukroun M, Johnson PV (2016) Chemistry of frozen sodium—magnesium—sulfate—chloride brines: implications for surface expression of Europa's ocean composition. Astrophys J Lett 816(2):L26
- Waite JH, Niemann H, Yelle RV, Kasprzak WT, Cravens TE, Luhmann JG, Mc Nutt RL, Ip WH, Gell D, De La Haye V, Müller-Wodarg I, Magee B, Borggren
   N, Ledvina S, Fletcher G, Walter E, Miller R, Scherer S, Thorpe R, Xu J, Block
   B, Arnett K (2005) Ion neutral mass spectrometer results from the first flyby
   of Titan. Science 308(5724):982–986, DOI 10.1126/science.1110652
- Waite JH, Combi MR, Ip WH, Cravens TE, McNutt RL, Kasprzak WT, Yelle
   RV, Luhmann JG, Niemann HB, Gell D, Magee BA (2006) Cassini ion and
   neutral mass spectrometer: Enceladus plume composition and structure. Science
   311(5766):1419–1422

Waite JH, Lewis WS, Magee BA, Lunine JI, McKinnon WB, Glein CR, Mousis O, et al (2009) Liquid water on enceladus from observations of ammonia and 40 ar in the plume. Nature 460(7254):487

- Waite JH, Glein CR, Perryman RS, Teolis BD, Magee BA, Miller G, Grimes J,
  Perry ME, Miller KE, Bouquet A, Lunine JI, Brockwell T, Bolton SJ (2017)
  Cassini finds molecular hydrogen in the Enceladus plume: Evidence for hydrothermal processes. Science 356(6334):155–159, DOI 10.1126/science.aai8703
- Walker CC, Schmidt BE (2015) Ice collapse over trapped water bodies on Enceladus and Europa. Geophys Res Lett 42(3):712-719, DOI 10.1002/2014GL062405
- Warren SG, Brandt RE, Grenfell TC, McKay CP (2002) Snowball Earth: Ice thickness on the tropical ocean. J Geophys Res 107(C10):3167
  - Weertman J (1957) On the sliding of glaciers. J Glaciol 3(21):33–38

2490

2491

2492

2493

2494

2495

2496

2508

2509

2510

2511

2512

2513

2514

2515

2516

2517

2518

2519

2520

2521

2522

2523

2524

2530

- Weller MB, Fuchs L, Becker TW, Soderlund KM (2019) Convection in thin shells of icy satellites: Effects of latitudinal surface temperature variations. J Geophys Res Planets doi: 10.1029/2018JE005799
- Wilson A, Kerswell RR (2018) Can libration maintain Enceladus's ocean? Earth Planet Sci Lett 500:41 – 46, DOI 10.1016/j.epsl.2018.08.012
  - Wilson EH, Atreya SK (2000) Sensitivity studies of methane photolysis and its impact on hydrocarbon chemistry in the atmosphere of Titan. J Geophys Res Planets 105(E8):20263–20273, DOI 10.1029/1999JE001221
  - Wilson TW, Ladino LA, Alpert PA, Breckels MN, Brooks IM, Browse J, Burrows SM, Carslaw KS, Huffman JA, Judd C, Kilthau WP, Mason RH, McFiggans G, Miller LA, Njera JJ, Polishchuk E, Rae S, Schiller CL, Si M, Temprado JV, Whale TF, Wong JPS, Wurl O, Yakobi-Hancock JD, Abbatt JPD, Aller JY, Bertram AK, Knopf DA, Murray BJ (2015) A marine biogenic source of atmospheric ice-nucleating particles. Nature 525:234–238, DOI 10.1038/nature14986
  - Yeoh SK, Chapman TA, Goldstein DB, Varghese PL, Trafton LM (2015) On understanding the physics of the enceladus south polar plume via numerical simulation. Icarus 253:205 222, DOI https://doi.org/10.1016/j.icarus.2015.02.020
  - Zahnle KJ, Korycansky DG, Nixon CA (2014) Transient climate effects of large impacts on Titan. Icarus 229:378–391, DOI 10.1016/j.icarus.2013.11.006
  - Zhu P, Manucharyan GE, Thompson AF, Goodman JC, Vance SD (2017) The influence of meridional ice transport on Europa's ocean stratification and heat content. Geophys Res Lett 44:doi:10.1002/2017GL072996
- Zimmer C, Khurana KK, Kivelson MG (2000) Subsurface oceans on Europa and Callisto: Constraints from Galileo magnetometer observations. Icarus 147:329–347
  - Zolotov M, Shock E (2001) Composition and stability of salts on the surface of europa and their oceanic origin. J Geophys Res 106(E12):32815–32827
  - Zolotov MY, Kargel JS (2009) On the chemical composition of Europa's icy shell, ocean, and underlying rocks. In: Europa, vol 431, University of Arizona Press Tucson, AZ
- Zolotov MY, Shock EL (2003) Energy for biologic sulfate reduction in a hydrothermally formed ocean on Europa. J Geophys Res Planets 108(E4)
- Zolotov MY, Shock EL (2004) A model for low-temperature biogeochemistry of sulfur, carbon, and iron on Europa. J Geophys Res Planets 109(E6)
- Zotikov IA, Zagorodnov VS, Raikovsky JV (1980) Core drilling through the Ross
   Ice Shelf (Antarctica) confirmed basal freezing. Science 207(4438):1463–1465