

δ 18O and δ 13C of diagenetic land snail shells from the Pliocene (Zanclean) of Lanzarote, Canary Archipelago: Do they still record some climatic parameters?

Christophe Lécuyer, Antonio Sanchez Marco, Alejandro Lomoschitz, Juan-Francisco Betancort, François Fourel, Romain Amiot, Thibault Clauzel, Jean-Pierre Flandrois, Joaquín Meco

▶ To cite this version:

Christophe Lécuyer, Antonio Sanchez Marco, Alejandro Lomoschitz, Juan-Francisco Betancort, François Fourel, et al.. $\delta 180$ and $\delta 13C$ of diagenetic land snail shells from the Pliocene (Zanclean) of Lanzarote, Canary Archipelago: Do they still record some climatic parameters?. Journal of African Earth Sciences, 2020, 162, pp.103702. 10.1016/j.jafrearsci.2019.103702. hal-02991811

HAL Id: hal-02991811 https://hal.science/hal-02991811

Submitted on 17 Nov 2020

HAL is a multi-disciplinary open access archive for the deposit and dissemination of scientific research documents, whether they are published or not. The documents may come from teaching and research institutions in France or abroad, or from public or private research centers. L'archive ouverte pluridisciplinaire **HAL**, est destinée au dépôt et à la diffusion de documents scientifiques de niveau recherche, publiés ou non, émanant des établissements d'enseignement et de recherche français ou étrangers, des laboratoires publics ou privés.



Contents lists available at ScienceDirect

Journal of African Earth Sciences



journal homepage: http://ees.elsevier.com

δ^{18} O and δ^{13} C of diagenetic land snail shells from the Pliocene (Zanclean) of Lanzarote, Canary Archipelago: Do they still record some climatic parameters?

Christophe Lécuyer^{a,*}, Antonio Sanchez Marco^b, Alejandro Lomoschitz^c, Juan-Francisco Betancort^d, François Fourel^e, Romain Amiot^a, Thibault Clauzel^a, Jean-Pierre Flandrois^f, Joaquín Meco^d

^a Laboratoire de Géologie de Lyon, CNRS UMR 5276, Université Claude Bernard Lyon 1, France

^b Institut Català de Paleontologia Miquel Crusafont, Barcelona, Spain

^c Instituto de Oceanografía y Cambio Global, IOCAG – Unidad Asociada de I+D+i al CSIC, Universidad de Las Palmas de Gran Canaria, ULPGC, 35017 Las Palmas de Gran Canaria, Canary Islands, Spain

^d Departamento de Biología, Universidad de Las Palmas de Gran Canaria (ULPGC), 35017 Las Palmas de Gran Canaria, Canary Islands, Spain

^e Laboratoire d'Ecologie des Hydrosystèmes Naturels et Anthropisés, CNRS UMR 5023, Université Claude Bernard Lyon 1, France

^f Laboratoire de Biométrie et Biologie Évolutive, CNRS UMR 5558, Université Claude Bernard Lyon 1, France

ARTICLE INFO

Keywords Pliocene Climate Canary Archipelago Stable isotope Gastropod Giant bird

ABSTRACT

Fossiliferous bioclastic calcarenites of fluvial-aeolian origin were deposited between 4.3 ± 0.7 Ma and 3.78 ± 0.71 Ma in Lanzarote, Canary Archipelago. Climate was characterized by warm and steppic conditions. The fossil assemblage contains land snail shells that recrystallized into calcite as revealed by Raman spectroscopy. Carbon and oxygen isotope measurements were performed to understand whether or not these isotopic compositions may still reflect some climatic conditions contemporaneous with shell fossilisation and burial. Interpretations have been performed assuming two working hypotheses 1) isotopic compositions still record climatic conditions at the time of snails were living despite diagenesis and 2) isotopic compositions reflect both $\delta^{18}O$ and δ^{13} C of soil water as well as soil temperature. Positive correlations are observed between δ^{18} O and δ^{13} C of fossil land snail shells, which are not observed within populations of modern aragonitic land snail shells. This pattern could reflect shell CaCO3 recrystallisation from a CO2-rich aqueous solution that suffered varying rates of evaporation. For the present investigated case, we propose that stable isotope compositions of these diagenetic land snail shells mimic those expected for unaltered snail shells that would still record original climatic conditions. Indeed, $\delta^{13}C$ values could result from soil plant decay, which were not significantly different from the $\delta^{13}C$ of snail diet mainly based on fresh leaves, even though a bias may result from diet preferences while soil organic matter averages the composition of the vegetation. Oxygen isotope ratios of shells result from a combination of evaporated soil water inherited from meteoric waters and soil temperatures that are closely related to mean air temperatures.

1. Introduction

Lanzarote, the most northeastern island of the Canary Archipelago, is located in the Eastern Central Atlantic Ocean characterized by a semi-arid subtropical climate. The oldest volcanic rocks dated so far erupted 15 My ago (Coello et al., 1992). Valle Grande, Valle Chico and Fuente de Gusa are the three main paleontological sites of Early Pliocene (Zanclean) age. The fossiliferous bioclastic calcarenites of fluvial-aeolian origin were deposited between 4.3 ± 0.7 Ma and 3.78 ± 0.71 Ma on the basis of K/Ar dating of underlying and overlying basaltic lava flows (Lomoschitz et al., 2016). Those sediments were deposited on a flat plain, extended over at least 16 km², where aeolian sands moved freely under prevailing NNE-WSW winds. Climatic conditions have been estimated as mainly dry with some rainy episodes (Lomoschitz et al., 2016). All the sedimentary beds of Zanclean age contain the same fossil assemblage consisting of insect egg pods, land snails, tortoises and avian eggshells. These avian eggshells have been assigned to a flightless giant bird that could have been related to the group of ratites (Rothe, 1964; Sauer and Rothe, 1972; Sanchez Marco, 2010). Lazzerini et al. (2016) analyzed the stable carbon and oxygen isotope compositions of eggshell fragments and concluded that they were laid by a bird whose diet was mainly based on C3 plants and freshwater with a δ^{18} O of $\approx -3 \pm 2\%$ (VSMOW) typical of a tropical dry climatic environment (Craig, 1961). Land snail shell $\delta^{18}O$ and $\delta^{13}C$ values are also known to record climatic parameters and vegetation (Yapp,

https://doi.org/10.1016/j.jafrearsci.2019.103702 Received 18 May 2019; Received in revised form 18 October 2019; Accepted 5 November 2019 Available online xxx 1464-343/© 2019.

^{*} Corresponding author. 2 rue Dubois, Campus de la Doua, Institut Universitaire de France, University of Lyon, 69622, Villeurbanne, France. *E-mail address:* Christophe.Lecuyer@univ-lyon1.fr (C. Lécuyer)

1979; Magaritz et al., 1981; Abell and Williams, 1989; Goodfriend et al., 1989; Balakrishnan and Yapp, 2004; Yanes et al., 2008, 2009; Yanes, 2015). Indeed, several authors have shown that the oxygen isotope composition of the shell of land snails is related to the composition of rainfall even though the relationship is complicated by other factors such as the relative humidity and the ambient water vapour (Yapp, 1979; Magaritz et al., 1981; Goodfriend et al., 1989; Balakrishnan and Yapp, 2004; Balakrishnan et al., 2005; Yanes et al., 2008, 2009). In the case of carbon isotopes, several studies performed in a natural or laboratory-controlled context led their authors to conclude that the δ^{13} C of land snail shells mainly reflect their diet, sometimes scrambled by the minor consumption of pedogenic carbonates that constitutes a source of calcium for their shells (e.g. Goodfriend, 1987; Stott, 2002; Metref et al., 2003; McConnaughey and Gillikin, 2008; Yanes et al., 2008; Yanes et al., 2013).

In this study, we investigated the stable carbon and oxygen isotope compositions of the land snail shells collected from the Zanclean terrestrial deposits that crop out in northern Lanzarote, Canary Islands. The isotopic analyses have been performed to understand whether or not these isotopic compositions may still reflect some climatic conditions contemporaneous of shell fossilisation and burial.

2. Geological, paleontological and paleoclimatic context

2.1. Geological setting



The Canary Islands volcanism is th result of Neogene and Quaternary magmatic activity. Their origin has been the subject of several interpretations. Anguita and Herná, n (2000) proposed a unifying model considering a wide sub-lithosphere thermal anomaly, as a general layer beneath the Canary Islands, the Atlas mountain range and their surrounding areas. This thermal anomaly corresponds to an old residual mantle plume that has been active during the opening of the Atlantic Ocean starting in the Triassic and could be in its terminal stage now. Carracedo et al. (2002) considered the oldest dated rocks for each island and showed that the oldest islands are also those closest to the African coast: Fuerteventura (20.6 Ma), Lanzarote (15.5 Ma), Gran Canaria (14.5 Ma) and Tenerife (11.6 Ma). However, a significant erosional gap and period of volcanic quiescence are apparent in each of these islands, lasting millions of years, though the gaps did not occur simultaneously. Erosional gaps appeared first in Fuerteventura and Lanzarote and later in Gran Canaria and then in Tenerife, while La Gomera Island is still in this stage (Carracedo et al., 2002). These erosional gaps were followed by late stage or rejuvenated volcanism during the Mio-Pliocene in Lanzarote, Pliocene in Fuerteventura, Mio-Pliocene in Gran Canaria and Pleistocene in Tenerife. The westernmost Canary Islands underwent Pleistocene (La Palma and El Hierro) or Mio-Pliocene (La Gomera) volcanism, but do not exhibit an intermediate erosional gap. It is significant that the Quaternary and historic volcanism of the Canary Islands bears no relation to the interrelated geographical position of the youngest volcanic eruptions.

Van Den Bogaard (2013) considered the Canary Island Seamount Province (CISP) as a whole, comprising more than 100 islands and seamounts that formed parallel to the NW African continental margin. His 40 Ar/ 39 Ar dating of these isolated volcanic structures on the seafloor ranges from 142 to 0.2Ma, suggesting as an alternative interpretation, a broad, shallow mantle upwelling beneath the Atlantic Ocean basin and off the edge of the NW African continental lithosphere, which produced recurrent melting and seamounts from the Late Jurassic to recent. Van Den Bogaard (2013) considered the CISP to be the oldest hotspot in the Atlantic Ocean and the most long-lived mantle anomaly on Earth.

2.2. Pliocene deposits of the Canary Islands

Pliocene sedimentary deposits of the Canaries consist of marine conglomerates, sandstones and aeolian calcarenites (Meco et al., 2007, 2015; Lomoschitz et al., 2016). Pioneering studies devoted to the Pliocene marine deposits of Gran Canaria and Fuerteventura date as far back as the 19th century (Buch, 1825; Hartung, 1857; Lyell, 1865; Rothpletz and Simonelli, 1890). These deposits have been subsequently related to the volcanic history of both islands (Bourcart and Jérémine, 1937; Bravo, 1960; Vuagnat, 1960; Navarro et al., 1969; Schneider et al., 2004), radiometrically dated (Lietz and Schmincke, 1975; Guillou et al., 2004) and then correlated to the other Canary Islands (Meco and Stearns, 1981; Meco et al., 2007).

The island of Lanzarote is one of the seven main volcanic islands that constitute the Canary Archipelago (Fig. 1A). This NE-SW oriented island is located on the 29th parallel north at about 300 km off the Moroccan Sahara Desert, Africa. Lanzarote was generated by volcanism that produced both the Famara and Los Ajaches edifices whose ages range from ca. 15.5 to 12.3 Ma and from ca. 10.2 to 3.8 Ma, respectively.

The presence of Pliocene marine deposits in Lanzarote, however, could only be demonstrated by fossils recovered from the southeast of the island, which also occur in the Early Pliocene of Fuerteventura and Gran Canaria (Meco et al., 2007). All other sedimentary deposits in Lanzarote are of Tortonian age. On the western coast (Salinas de Janubio) of Lanzarote, marine deposits containing *Nerita emiliana* occur be neath lava flows dated using the K/Ar method at 6.6 Ma (Coello et al., 1992) and ~8.9 Ma (Meco et al., 2007).

For the purpose of this study, the most interesting Pliocene deposits are those of terrestrial origin located in the north of the island, named the Famara edifice. Its fauna was first studied in the second half of the twentieth century (Rothe, 1964; Sauer and Rothe, 1972; Gittenberger and Ripken, 1985), and revisited in the current century (Meco et al., 2005; Sánchez Marco, 2010; Lomoschitz et al., 2016; Lazzerini et al., 2016).

2.3. Paleontological sites

The Pliocene terrestrial sedimentary deposits of Lanzarote crop out in Valle Grande, Valle Chico and Fuente de Gusa (Fig. 1B) in the form of sedimentary beds. The land snail shells analyzed in this work were collected from these sedimentary beds mainly composed of bioclastic calcarenites of aeolian origin (sand sheet deposits) and coarse bioclastic calcarenite with volcanic fragments of fluvial-aeolian origin (mainly stream deposits). Remarkably, all the beds contain the same fossils (insect egg pods, land snails, avian eggshells and tortoise eggshells). The paleontological sites are close to each other (1–1.5 km) and their calcarenite beds have been geologically correlated and dated between ca. 4.3 and 3.78 Ma (Lomoschitz et al., 2016).

2.3.1. Valle Grande

The representative section of the Valle Grande site is composed of three sedimentary beds with a total thickness of 4.2 m, which are intercalated between two piles of basaltic and pyroclastic lava flows. The most common fossils are insect egg pods, land snails, avian and tortoise eggshells.

2.3.2. Valle Chico

The representative section of the Valle Chico site is composed of three sedimentary beds with a total thickness of 6.2 m, which are intercalated between two piles of basaltic and pyroclastic lava flows.

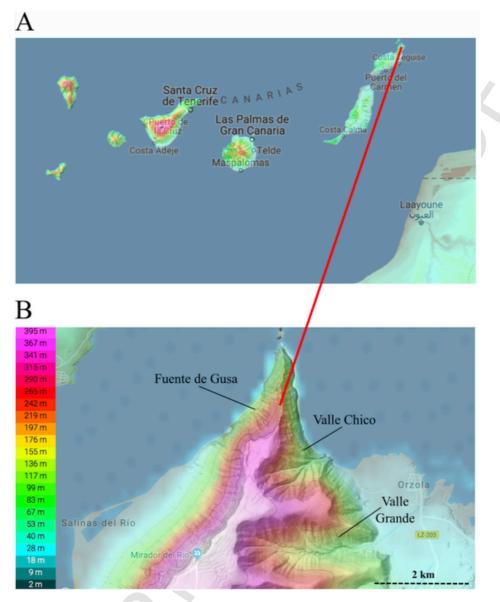


Fig. 1. A) Canary Archipelago in the eastern Central Atlantic Ocean with the location of Lanzarote, the northeasternmost island of the Archipelago and the closest one to the African coast. B) Geographic locations of the three Zanclean sedimentary deposits where the land snail shells were sampled near Orzola, northern Lanzarote.

Documented fossils include land snails, insect egg pods, and avian and tortoise eggshells. The insect egg pods are highly abundant and are presumably similar to those studied by Meco et al. (2011).

2.3.3. Fuente de Gusa

The reference sedimentary sequence for the Fuente de Gusa site corresponds to the area characterized by the highest fossil abundance and which crops out on the coastal cliff at a height of about 22 m. It is composed of two sedimentary beds with a total thickness of 1.1 m, which are intercalated between basaltic lava flows. The observed fossils include insect egg pods, land snails, and avian and tortoise eggshells.

2.4. Early Pliocene Canary paleoclimate

The Canary climate was influenced by two main processes in the Pliocene: the growth of the ice sheet in the Arctic Ocean and the spatial expansion of deserts in Africa. Consequently, two groups of effects took place: (a) the cold Canary Current origin, followed by a falling of the sea level; and (b) desert dust arrivals as well as Acrididae infestations favored by humid periods and the eventual initiation of differentiated climatic seasons. As a result, geological changes took place including the sedimentation of large amounts of bioclastic aeolian sands and of some interbedded paleosol horizons according to these processes.

Huge amounts of bioclastic sands, later transformed into calcarenite, originated from extensive marine deposits occurring along many low Canary coasts in the Early Pliocene. In addition, dated lava flows from Gran Canaria and Fuerteventura indicate that the biocalcarenite beds, intercalated between the lava-flows, were formed after ca. 4.2 Ma and before ca. 2.9 Ma (Meco et al., 2015). Moreover, in a global context, the original sand deposits would be exposed to the air due to a general sea-level fall produced when the North Hemisphere Ice-sheet and the West Antarctic Ice-sheet were formed between 4.6 and 3.1 Ma (Zachos et al., 2001). Nevertheless, 4.2 Ma ago, the Canary marine deposits still had warm tropical fauna (Meco et al., 2015). At this time, the cold Canary Current had not yet fully developed, but would have gradually formed soon after. Its appearance may have coincided with a progressive sea level fall that has been documented by a rapid increase in the δ^{18} O values of benthic foraminifera from 3% at the beginning of the Early Pliocene to 3.6% at its end according to Zachos et al. (2001).

The first arrival of Acrididae plagues to the Canary Islands from Africa took place near the end of the Early Pliocene before 3 Ma ago as recorded in palaeosols containing African dust and innumerable relicts of egg pods built by temperate-region locusts (Meco et al., 2011). These egg pods had a protection function for the Acrididae individuals against adverse climate conditions (Meco et al., 2015) and we consider their presence as evidence of differentiated climate seasons. Indeed, Lanzarote may have been already suffering arid conditions at least at the seasonal scale. This hypothesis is compatible with the climate and vegetation reconstructions inferred from the use of a hybrid method combining data and output calculations from model BIOME4 (Dowsett et al., 2009) as well as the synthesis of geochemical proxies of sea surface temperature (SST) performed in the eastern Central Atlantic Ocean, close to the Canary Archipelago (Fedorov et al., 2013). Indeed, Dowsett et al. (2009) proposed SST and mean annual temperature (MAT) higher by about 3 °C and 2 °C than today (MAT = 19.2 °C-22.3 °C (mean = 20.8 °C) from 1959 to 2013 in Lanzarote; National Center for Atmospheric Research), respectively, and a moisture balance equivalent to present-days or even slightly positive. Fedorov et al. (2013) estimated that SST were 4°C-5°C higher than today, a conclusion inferred from geochemical data obtained from samples recovered from ODP site 958A located along the North African margin. As the mean minimal and maximal temperatures recorded in Lanzarote during the last ten years have been 17 ± 1 °C in January and 26 ± 1 °C in August (National Center for Atmospheric Research), we can estimate that Zanclean MAT were comprised between 21-22 °C and 30-31 °C assuming a comparable seasonality.

2.5. Terrestrial gastropods and giant birds

2.5.1. Terrestrial giant birds

The identity of the birds that laid the eggs unearthed from the Neogene outcrops of northern Lanzarote has been a controversial issue. The first studies devoted to this subject (Rothe, 1964; Sauer, 1972; Sauer and Rothe, 1972), which were based on the egg shape and thickness as well as the arrangement of the pores for gas exchange located on the outer surface allowed Sauer (1972) to propose they belong to two ratite species. Indeed, the pore pattern is very similar to that of the extinct elephant bird Aepyornis from Madagascar and another one is similar, although with some differences, to the most widespread subspecies of the extant African ostrich Struthio camelus camelus. Sauer and Sauer (1978) identified both morphotypes, Struthious and Aepyornithoid, from the Neogene deposits of Ouarzazate, Morocco. The Struthious eggshells from Lanzarote and Ouarzazate received the denomination of Struthilithus saueri (Mikhailov, 1997). Casañas (1990) reexamined this issue with the study of new eggshells and the finding of a bone fragment, and tentatively attributed all the remains to an odontopterygiform (= Pelagornithidae), which is an extinct group of marine birds. Their work has the crucial flaw of ignoring the eggshells traits and relied exclusively on the alleged avian affinities of one bone fragment, which could supposedly belong to a pelagornitid. Even doubts have been expressed about whether the referred bone fragment should be assigned to a bird (Sánchez Marco, 2010).

2.5.2. Land snails and study material

Fifty land snail shells (Table 1) have been collected from the sedimentary layers cropping out at Valle Grande, Valle Chico and Fuente de Gusa (Fig. 1B). To be representative of the three main

Table 1

Stable carbon and oxygen isotope compositions of early Pliocene (Zanclean) land snail shells from northern Lanzarote, Canary Archipelago (Fig. 1).

Sample	Taxon	δ ¹³ C	$\delta^{18}O$
Id. code		% VPDB	% VPDB
Fuente de Gusa			
FG1	Leptaxis orzolae	-5.78	-4.8
FG2	Zootecus insularis	-5.75	-4.0
FG3	Theba orzolae	-5.69	-2.3
FG4	Leptaxis orzolae	-5.24	-3.9
FG5	Zootecus insularis	-6.56	-4.0
FG6	Zootecus insularis	-5.78	-4.8
FG7	Leptaxis orzolae	-5.21	-1.5
FG8	Theba orzolae	-6.03	-2.1
FG9	Zootecus insularis	-6.73	-5.0
FG10	Leptaxis orzolae	-5.73	-3.8
FG15	Leptaxis orzolae	-4.24	-2.8
FG16	Leptaxis orzolae	-3.98	-3.0
FG18A	Leptaxis orzolae	-4.69	-1.5
FG18B	Zootecus insularis	-4.17	-3.8
FG19	Zootecus insularis	-5.79	-4.4
Valle Grande E			
VGE2A	Leptaxis orzolae	-5.77	-1.1
VGE2B	Leptaxis orzolae	-7.58	-3.5
VGE4B	Leptaxis orzolae	-6.39	-3.2
VGE5A	Leptaxis orzolae	-7.57	-4.2
VGE5B	Leptaxis orzolae	-7.29	-4.3
VGE6	Theba orzolae	-4.55	-0.4
VGE7	Theba orzolae	-5.72	-1.2
VGE8	Theba orzolae	-5.24	-2.4
VGE9	Theba orzolae	-5.27	-2.5
VGE10	Theba orzolae Zootowa inveloria	-5.96	-2.3
VGE11	Zootecus insularis	-7.77	-3.8
VGE12	Zootecus insularis	-7.84	-3.2
VGE13	Zootecus insularis	-7.43	-3.3
VGE14	Zootecus insularis	-6.37	-4.3
Valle Chico VCS2	non identified	-5.92	-1.5
VCS2-5	non identified	-4.89	-2.9
VC32-3 VCS2-7	non identified	-3.30	-2.9
VCS2-7 VCS2-8	non identified	-6.10	-0.9
VCS2-0 VCS2-10	non identified	-4.93	-2.5
VC32-10 VCS4-1	Theba orzolae	-6.85	-2.3
VCS4-1 VCS4-3	Leptaxis orzolae	-6.58	-4.4
VCS4-3 VCS4-4	Leptaxis orzolae	-5.93	-4.4
VCS4-4 VCS4-5	Leptaxis orzolae	-7.97	-4.3
VCS4-6	Leptaxis orzolae	-6.03	-3.2
VCS4-8	Leptaxis orzolae	-5.26	-2.4
VCS4-8 VCS4-9	Leptaxis orzolae	-6.31	-2.3
VCS4-10	Theba orzolae	-5.68	-2.2
VCG1	non identified	-5.50	-1.6
VCG2	non identified	-4.95	-3.4
VCG3	non identified	-5.29	-2.1
VCG4	non identified	-5.51	-3.0
VCG5	non identified	-5.91	-1.4
VCG6	non identified	-4.70	-1.0
VCG7	non identified	-6.20	-2.2
. 567	non identified	-5.07	-1.5

stratigraphic sections, they have been sampled all along with the calcarenite beds. Three main species (Fig. 2) have been assigned to *Theba orzolae* (Gittenberger and Ripken, 1985), *Leptaxis orzolae* (Gittenberger and Ripken, 1985) and *Zootecus insularis* (Ehrenberg, 1831). Raman spectroscopy revealed that these fossil shells consist of calcite (Fig. 3).



Theba orzolae



Leptaxis orzolae



Zootecus insularis

Fig. 2. Photomicrographs of the three most common land snail species recovered from the early Pliocene of northern Lanzarote: Theba orzolae, Leptaxis orzolae and Zootecus insularis.

Theba orzolae and *Leptaxis orzolae* are extinct endemic species from Lanzarote, Canary Islands (Gittenberger and Ripken, 1985). *Z. insularis* currently lives from the Atlantic Sahara to Egypt, and in Arabia and India. However, nowadays, *Z. insularis* is notoriously absent from the Canary Islands and from the rest of Atlantic archipelagos. It could indicate better dispersion conditions in the past between Lanzarote Island and the African coasts.

3. Physiology and ecology of modern land snails

Land snails are active when the relative air humidity (Rh) is comprised between 75% and 95% (Sacchi, 1955, 1958). Their shell growth is optimal between 7°C and 27°C according to Sacchi (1958) and their activity is mostly nocturnal, a life trait being potentially responsible for a bias in the record of daily temperatures. Life expectancy of land snails is comprised between 2 and 7 years in average (Heller, 1990), however, the duration of shell growth is about a few months, which means a seasonal scale record in terms of paleoclimatic reconstructions (Benbellil-Tafoughalt and Koene, 2015). According to Benbellil-Tafoughalt and Koene (2015), if we consider a seasonal growing temperature (SGT) close to 20°C, which is close to the present-day mean annual air temperature in Lanzarote, land snails born in autumn need 15 weeks (≈4 months) to

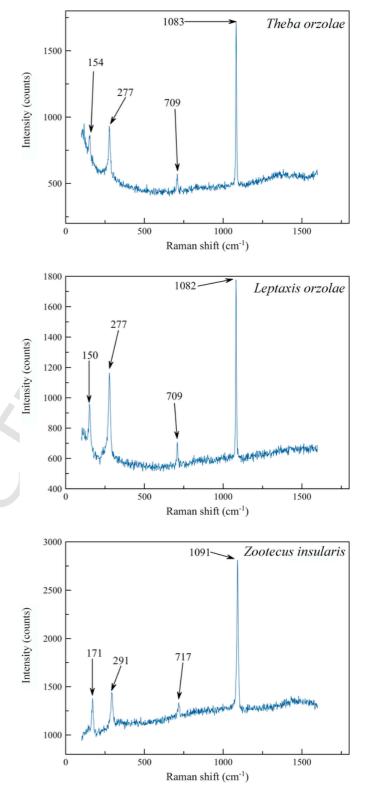


Fig. 3. Raman spectra of land snail shells *Theba orzolae, Leptaxis orzolae* and *Zootecus insularis* from Fig. 2. All these shells are made of calcite that is characterized by the presence of relative intense peaks in the 150–290 cm⁻¹ range for lattice modes, and 709-717 cm⁻¹ for the bending mode of the carbonate group. The peak located close to 1080–1090 cm⁻¹ is characteristic of the carbonate group stretching mode.

reach about 90% of their final body weights while for those born in spring only 12 weeks (\approx 3 months) are necessary.

4. Analytical techniques

4.1. Raman spectroscopy

We used Raman spectroscopy in order to characterize the mineralogy of all the studied skeletal carbonates. The two polymorphs of $CaCO_3$ are readily identified from the low frequency part of the spectra, and especially from the position and splitting of the symmetric bending mode which occurs as a single peak at 712 cm⁻¹ in calcite and as a doublet at 701-704 cm⁻¹ in aragonite (Unvros et al., 1991; Gillet et al., 1993). The Raman Spectrometer X'plora, hosted by the Laboratoire de Géologie de Lyon at the University Claude Bernard Lyon 1, has been operated by using an objective x 1000, an optical network of 1800 lines per mm, a monochromatic laser (wavelength of 532 nm) filtered by 10% with two acquisitions (60 s per acquisition) performed between 100 and 1600 cm⁻¹.

4.2. Carbon and oxygen isotope analysis of land snail shells

Only complete land snail shells have been selected for the stable isotope analysis. Shells were cleaned within an ultrasonic bath to remove sediment matrix. After washing with deionized water, samples (i.e. one complete shell) were dried at ambient temperature and crushed in an agate mortar until a fine powder was obtained. Stable isotope ratios were determined by using an auto sampler MultiPrep[™] system coupled to a dual-inlet GV Isoprime™ isotope ratio mass spectrometer (IRMS). Aliquot size was about 300 µg of calcium carbonate. All aliquots were reacted with anhydrous oversaturated phosphoric acid at 90°C during 20 min. Oxygen isotope ratios of calcium carbonate are computed assuming an acid fractionation factor $1000 \ln\alpha(CO_2-CaCO_3)$ of 8.1 between carbon dioxide and calcite (Swart et al., 1991). All sample measurements were duplicated and adjusted to the international references NIST NBS18 ($\delta^{18}O_{VPDB}=-23.2\%$; $\delta^{13}C_{VPDB}=-5.01\%$) and NBS19 ($\delta^{18}O_{VPDB}=-2.20\%;\ \delta^{13}C_{VPDB}=\ +1.95\%)$. External reproducibility is close to $\pm 0.1\%$ for $\delta^{18}O$ and ± 0.05 for $\delta^{13}C$ (2 σ).

In the case of oxygen isotope ratios, a correction of -0.27% was applied to convert the assumed δ^{18} O of water from the VSMOW to VPDB scales according to Hut (1987). This correction is necessary to compare measured δ^{18} O of CO₂ produced by the reaction of the carbonate with H₃PO₄ and the CO₂ equilibrated with H₂O. It applied to the empirically-determined oxygen isotope fractionation equations established between aragonite and water or calcite and water (e.g. Anderson and Arthur, 1983; Grossman and Ku, 1986; Brand et al., 2013), not to those that have been experimentally-determined in the laboratory (e.g. O'Neil et al., 1969; Kim and O'Neil, 1997; Kim et al., 2007).

5. Results

Zanclean land snail shells collected from three sites in northern Lanzarote display large ranges in both $\delta^{18}O$ and $\delta^{13}C$ values (Table 1; Fig. 4). As a whole, $\delta^{13}C$ are comprised between -7.97 and -3.30 (% VPDB) while $\delta^{18}O$ vary from -5.02 to -0.42 (% VPDB). Calculated mean isotopic compositions of land snail shells from Fuente de Gusa ($\delta^{13}C = -5.42 \pm 0.83$ and $\delta^{18}O = -3.44 \pm 1.17$; n = 15), Valle Grande Este ($\delta^{13}C = -6.48 \pm 1.10$ and $\delta^{18}O = -2.85 \pm 1.26$; n = 14) and Valle Chico ($\delta^{13}C = -5.66 \pm 0.94$ and $\delta^{18}O = -2.45 \pm 0.98$; n = 21) have a probability to be equal (Welch two sample t-test) that ranges from 0.0075 to 0.43 depending on either the sampling site or isotopic system is considered (Table 2). These land snail shells are characterized by significant $\delta^{18}O - \delta^{13}C$ positive Pearson linear correlations; the highest correlation (r = 0.78) is observed at the site of

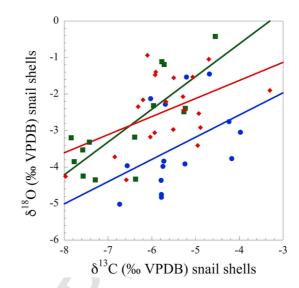


Fig. 4. Bivariate plot and linear correlations between $\delta^{13}C$ and $\delta^{18}O$ values (%,VPDB) of early Pliocene land snail shells sampled from the three sampling sites in northern Lanzarote: Valle Grande ($\delta^{18}O = 0.896\delta^{13}C + 2.958$; $R^2 = 0.61$; green squares), Valle Chico (($\delta^{18}O = 0.495\delta^{13}C + 0.353$; $R^2 = 0.22$; red diamonds) and Fuente de Gusa (($\delta^{18}O = 0.609\delta^{13}C - 0.137$; $R^2 = 0.19$; blue circles). (For interpretation of the references to colour in this figure legend, the reader is referred to the Web version of this article.)

Table 2

Welch two sample t-test calculating the probability *p* of the null hypothesis: means are equal between the paired $\delta^{13}C-\delta^{18}O$ values (Table 1) of land snail shells from the three sampling sites in northern Lanzarote: Valle Grande, Valle Chico and Fuente de Gusa (Fig. 1B).

Welch two s	ample t-test:	
Valle Grande	e & Valle Chico snail samples:	
	probability p of equal means	
δ ¹³ C	0.030	
$\delta^{18}O$	0.327	
Valle Grande	e & Fuente de Gusa snail samples:	
$\delta^{13}C$	probability <i>p</i> of equal means 0.008	
δ ¹⁸ O	0.204	
Valle Chico	& Fuente de Gusa snail samples:	
	probability p of equal means	
δ ¹³ C	0.430	
$\delta{}^{18}O$	0.013	

Valle Grande while weaker correlations are obtained for samples coming from Fuente de Gusa and Valle Chico with r = 0.43 and r = 0.47; respectively (Fig. 4). A Fisher test revealed that those coefficients of correlation have a very low (p = 0.080) to significant probability (0.446) to have no significant difference between them; depending on paired sampling sites (Table 3).

6. Basic principles

6.1. The record of air temperatures in land snail shell $\delta^{18}{\rm O}$

6.1.1. The case of unaltered aragonitic land snail shells

Several authors proposed that the oxygen isotope compositions of land snail shells ($\delta^{18}O_{sh}$) record climatic parameters of their living environment such as air temperature, amount of precipitation and air humidity (e.g. Yapp, 1979; Magaritz et al., 1981; Abell and Williams, 1989; Goodfriend et al., 1989; Balakrishnan and Yapp, 2004; Yanes et al., 2008, 2009; 2015, 2018). On the contrary to aquatic skeletal carbonate-secreting invertebrates, their ter-

Table 3

.....

Fisher test calculating the probability p of the null hypothesis: correlation coefficients 'r' are equal between the paired δ^{13} C– δ^{18} O values (Table 1) of land snail shells from the three sampling sites in northern Lanzarote: Valle Grande, Valle Chico and Fuente de Gusa (Fig. 1B).

Fisher test:		
Valle Grande &	Valle Chico snail samples:	
z	probability p of equal correlations	
1.399	0.081	
Valle Grande &	Fuente de Gusa snail samples:	
Z	probability p of equal correlations	
1.403	0.080	
Valle Chico & Fi	uente de Gusa snail samples:	
Z	probability p of equal correlations	
0.135	0.446	

restrial ecology makes more complex the interpretation of their shell oxygen isotope ratio ($\delta^{18}O_{sh}$) as their body water composition ($\delta^{18}O_{bw}$) may differ from that of the water they ingest through their diet mainly based on fresh plant leaves of which water derives from rainfall $(\delta^{18}O_{mw})$. On the basis of flux balance models and empirical observations (Yapp, 1979; Magaritz et al., 1981; Goodfriend et al., 1989; Balakrishnan and Yapp, 2004), the magnitude of the body water ¹⁸O-enrichment appears to strongly depend on ambient temperature, relative humidity, isotopic composition of atmospheric vapour water and metabolic activity of the snail. This ¹⁸O-enrichment of land snail body water relative to meteoric water may reach up to 6% (Balakrishnan and Yapp, 2004; Zaarur et al., 2011) because of evaporation that prevailed in arid and hot environments while it is commonly comprised between 1% and 4% in subtropical and relative dry environments such as the eastern islands (Lanzarote, Tenerife) of the Canary Archipelago (Yanes et al., 2008, 2009). Theoretically, ambient air temperature of the growing season of land snails can be estimated by solving the isotopic fractionation between biogenic aragonite and water that was either empirically determined by Grossman and Ku (1986) or experimentally by Kim et al. (2007). Both oxygen isotope fractionation equations provide comparable outputs with differences in calculated water δ^{18} O values lower than 0.5‰ and differences in air temperature ranging from 0.5 °C to 2 °C in the temperature range 20 °C-30 °C. The use of those equations implies to be able to estimate $\delta^{18}O_{bw}$ being related to $\delta^{18}O_{mw}$ by adding an offset value that requires to be determined. It is worthy to note that this issue can be potentially solved by using the clumped-isotope thermometer as already addressed by Zaarur et al. (2011) and Wang et al. (2016) for example.

Under middle to high latitudes, mean air temperatures are generally well linearly correlated to the oxygen isotope composition of meteoric waters (Dansgaard, 1964; Craig and Gordon, 1965; Yurtsever and Gat, 1981; Rozanski et al., 1993; Gat, 1996; Fricke and O'Neil, 1999). In this case, we have two available equations that relate MAT to $\delta^{18}O_{sh}$, $\delta^{18}O_{bw}$ and $\delta^{18}O_{mw}$:

MAT = 20.6–4.34(
$$\delta^{18}O_{sh} - \delta^{18}O_{bw}$$
) (adapted from Grossman and (1)
Ku, 1986)

$$MAT = A\delta^{18}O_{mw} + B$$
(2)

Let also consider that $\delta^{18}O_{bw}$ is related to $\delta^{18}O_{mw}$ as follows:

$$\delta^{18}O_{bw} = \delta^{18}O_{mw} + C \text{ with } C \text{ being a constant} \ge 0$$
(3)

Hence, we set equations (1) and (2) equal to each other, which implies the assumption that snail body temperature is equivalent to the seasonal growing temperature (SGT), and $\delta^{18}O_{mw}$ can be solved as follows:

$$\delta^{18}O_{mw} = (4.34\delta^{18}O_{sh} + B - 4.34C - 20.6)/(4.34-A)$$
(4)

with SGT finally obtained by substituting equation (4) into equation (2):

$$SGT = A^*[(4.34\delta^{18}O_{sh} + B - 4.34C - 20.6)/(4.34-A)] + B$$
(5)

6.1.2. The case of land snail shells made of diagenetic calcite

Here, we assume that diagenesis takes place in soils where water $\delta^{18}O$ is comparable to that of meteoric waters and soil temperature in °C is related to that of mean air temperature as follows:

 $T_{soil} = [20.6-4.34(\delta^{18}O_{sh} - \delta^{18}O_{mw})] \text{ (adapted from Grossman and Ku, 1986)}$

Combined to:

$$T_{air} = A\delta^{18}O_{mw} + B \tag{7}$$

with
$$T_{soil} = T_{air} + C' = A\delta^{18}O_{mw} + B + C'$$
 (8)

Setting equations (6) and (8) equal to each other, $\delta^{18}O_{mw}$ can be solved as follows;

 $\delta^{18}O_{\rm mw} = (4.34\delta^{18}O_{\rm sh} - 20.6 + B + C')/(4.34 - A)$ (9)

 T_{air} (°C) is finally obtained from equation (7). As the aragonite of land snail shell has been converted into calcite, the isotopic fractionation between anagonite and calcite needs to be taken into account. This isotopic fractionation has been experimentally determined at 25 °C $(\Delta_{aragonite-calcite} = +0.6\%)$ by Tarutani et al. (1969) and further documented ($\Delta_{aragonite-calcite} = +0.6 \pm 0.3\%$) by Grossman and Ku (1986) who compared its biogenic aragonite dataset to the experimental calcite curve determined by O'Neil et al. (1969). Here, we emphasize that the slopes of these equations are near identical; which means that the Δ value is not temperature-sensitive. Consequently, temperatures inferred from Grossman and Ku (1986) equation need to be corrected by an offset of $\approx +3$ °C that corresponds to the slope value of 4.34 multiplied by the $\Delta_{aragonite-calcite}$ value of 0.6%. Here we emphasize that the use of calcite-water isotopic fractionation equations determined either by O'Neil et al. (1969) or Kim and O'Neil (1997) provide comparable estimates in water δ^{18} O values of temperatures in the same order of magnitude as analytical uncertainties.

6.2. The record of vegetation in land snail shell $\delta^{13}C$

6.2.1. The case of unaltered aragonitic land snail shells

The δ^{13} C of shell carbonate from land snails is primarily composed of respiratory CO₂ derived from the consumption of plants as it operates for all terrestrial molluscs (McConnaughey et al., 1997; Mc-Connaughey and Gillikin, 2008), therefore recording the proportions of C3–C4–CAM plants in their diet. Even though some researchers (Goodfriend, 1987, 1999; Ortiz et al., 2006) have shown that additional factors may influence δ^{13} C shell values such as the ingestion of soil carbonates, plant diet seems to be the main source of carbon for the precipitation of shell carbonate. The magnitude of ¹³C-enrichment that takes place between the calcium carbonate and diet is also sensitive to two other main environmental factors. Indeed, an increasing rate of insolation tends to decrease the δ^{13} C of plants while an increasing water stress causes an increase of their ¹³C/¹²C ratios (Farquhar et al., 1989). In the latter case, it becomes possible that the δ^{13} C of some C3 plants mimics those of CAM plants.

 $\delta^{13}C$ shell values are much higher than the carbon derived from the diet ($\Delta^{13}C_{\text{shell-diet}}$) because of isotope exchange between respiratory CO₂ and HCO₃⁻ from which the shell aragonite is precipitated

(McConnaughey and Gillikin, 2008). This $\Delta^{13}C_{shell-diet}$ most commonly lies between 12 and 14% (Stott, 2002; Metref et al., 2003; Liu et al., 2007). Plant δ^{13} C values may also directly depend on other chemical factors such as the carbon isotope ratio of carbon dioxide and its atmospheric partial pressure (e.g. Schubert and Jahren, 2012). However, those chemical effects most likely had a restricted impact on the early Pliocene vegetation because both atmospheric $\delta^{13}C$ values of carbon dioxide $(-7 < \delta^{13}C(CO_2) < -6.5\%$ VPDB; Tipple et al., 2010) and its partial pressure ($300 \text{ ppm} < \text{pCO}_2 < 500 \text{ ppm}$; Zhang et al., 2013) were close to those analyzed during these last decades $(350 \text{ ppm} < \text{pCO}_2 < 400 \text{ ppm} \text{ and } \delta^{13}\text{C(CO}_2) \approx -7.5\%$; Francey et al., 1999). Moreover, those differences, which never exceed a few tenths of %, remain negligible regarding the large isotopic differences that distinguish the two plant groups represented by C3 and C4-CAM plants. While C4 plants developed an adaptative ecology to warm and monsoonal climates, CAM plants generally occur in water-stressed habitats as summarized by (Ehleringer and Monson, 1993).

6.2.2. The case of land snail shells made of diagenetic calcite

If we consider recrystallisation of shell aragonite into calcite in open-system conditions, the source of carbonate may directly derive from soil CO_2 which results from organic matter decay as follows:

$$CH_2O + O_2 \rightarrow H_2O + CO_2 \tag{10}$$

In presence of water CO₂ reacts to form carbonic acid:

$$CO_2 + H_2O \rightarrow H_2CO_3 \tag{11}$$

At pH of soils close to 7 or 8, carbonic acid dissociates to form bicarbonate ions HCO_3^- that may combine with Ca^{2+} to precipitate calcite. As measured by Cerling and Quade (1993), the carbon isotope fractionation that takes place between soil carbonate and soil CO_2 ($\Delta^{13}C_{carbonate-carbon dioxide$) ranges from 13.5 to 16.5. A linear regression was performed between $\Delta^{13}C_{carbonate-organic matter}$ and MAT on the basis of data compiled into Table 1 provided by Cerling and Quade (1993). The carbon isotope fractionation between soil carbonate and organic matter tends to decrease with increasing mean air temperatures according to the following equation:

$$\Delta_{\text{carbonate-organic matter}} = 16.04(\pm 0.33) - 0.076(\pm 0.027)\text{MAT}$$
(12)
(R = 0.45)

As demonstrated by Cerling and Quade (1993), the δ^{13} C of soil carbonate is ultimately controlled by the δ^{13} C of vegetation and the diffusional mass transport of soil gases. According to their model, the carbon isotope composition of soil carbonate should become steady below 25 cm in depth. Therefore, Cerling and Quade (1993) concluded that "if significant variation in the isotopic composition of pedogenic carbonate is apparent from a single soil, then a complex vegetation history is implied".

In addition, in dry environments or at least in geographic areas that suffer one dry season in the year, variations in evaporation rates of soil CO_2 -rich aqueous solutions are able to produce isotopic enrichments in both heavy isotopes ¹⁸O and ¹³C that are recorded in precipitated soil carbonates (e.g. Bojar et al., 2010; Quade et al., 2007; Horton et al., 2016). Indeed, it can be observed that soil carbonates that developed in arid or hyper-arid environments are both ¹⁸O and ¹³C-enriched relative to those documented in humid to semi-arid environments (Horton et al., 2016).

7. Discussion

7.1. Hypothesis 1: calcitic land snail shells preserved climatic parameters of their living environment

7.1.1. Oxygen isotope ratios and air temperatures

SGT values are calculated by combining equations (1) and (2). In this case, temperatures inferred from Grossman and Ku (1986) equation need to be corrected by an offset of about +3 °C (see section 6.1.2) as the studied land snail shells have a calcitic composition instead of the expected original aragonite. Concerning the parameters A and B in equation (2), we can consider for example, the European continent (IAEA stations around the Mediterranean Basin excluded) for which A and B are equal to 1.41 and 22.02, respectively, according to the equation computed by Lécuyer et al. (2018). We underline that this equation was computed using the IAEA stations of the European continent excluding those located around the Mediterranean Sea. Indeed, The Mediterranean basin is characterized by a specific $\delta^{18}O-T$ relationship compared to the rest of Europe as shown, for example, by Gat and Carmi (1970) and Lécuyer et al. (2018). This area is characterized by specific patterns of atmospheric circulation with dry and cold continental air masses that interact with a marine basin characterized by high evaporation rates and relative high sea surface temperatures (≈ 20 °C). Such air-sea interactions generate important sites of cyclogenesis, especially in the eastern part of the Mediterranean Sea. Thus, applying equation (5) to our set of oxygen isotope data obtained for Lanzarote Pliocene land snail shells, the range of inferred air temperatures is unrealistic (9 °C < T < 25 °C) for a range of Δ_{bw-mw} (= $\delta^{18}O_{bw}-\delta^{18}O_{mw}$) comprised between 0 and + 3%. Indeed, such relationships cannot be used worldwide (Fricke and O'Neil, 1999). At low latitudes, where mean annual temperatures ≥20 °C prevail along with low seasonality variations, changes in $\delta^{18}O_{mw}$ present a negative linear correlation (Dansgaard, 1964; Yapp, 1982; Cole et al., 1999) with the amount P (mm) of precipitation. In dry and warm environments, common climatic modes are BWh (arid-desert-hot) and BSh (arid-steppe-hot) according to the Koppen-Geiger classification updated by Kottek et al. (2006), such as those prevailing today in the Canary Archipelago. The range of $\delta^{18}O_{mw}$ is restricted and negatively correlated to the monthly precipitations (Fig. 5A) while no significant correlation is observed with monthly temperatures (IAEA/WMO data, Santa Cruz de Tenerife; Fig. 5B).

In present-day Lanzarote, monthly $\delta^{18}O_{mw}$ values range from -2.6 to +4.3% with a mean value of -0.4 ± 2.5 (Yanes et al., 2008) where modern shells have $\delta^{18}O_{sh}$ comprised between -0.3 and 2.5% with a mean value of $0.97 \pm 0.79\%$ (Yanes et al., 2008). These present-day $\delta^{18}O_{sh}$ ranges are significantly higher than those measured in our Lanzarote fossil land snail shells (from -5.03 to -0.94% with a mean value of $-2.86\pm1.18\%$), suggesting that the mean $\delta^{18}O_{mw}$ was most likely lower in Lanzarote during the early Pliocene. Indeed, a $\delta^{18}O_{mw}$ value of $\approx -3 \pm 2\%$ has been estimated for the early Pliocene meteoric waters in Lanzarote on the basis of oxygen isotope compositions of calcite eggshell remains (Lazzerini et al., 2016) assigned to a giant terrestrial bird most likely belonging to the family of ratites (Rothe, 1964; Sauer and Rothe, 1972; Sanchez Marco, 2010). This isotopic value could correspond to the "humid season" that preceded a dry and warm period favourable to the reproduction of ratites as observed nowadays for wild ostriches (Sebei et al., 2009).

Considering the estimated $\delta^{18}O$ value of $-3\pm 2\%$ for early Pliocene meteoric waters in Lanzarote, we can assume a Pliocene monthly $\delta^{18}O_{mw}$ range most likely comprised between -5 and -1% (SMOW), which is a common amplitude of meteoric water $\delta^{18}O$ values in subtropical oceanic island environments (Jouzel et al.,

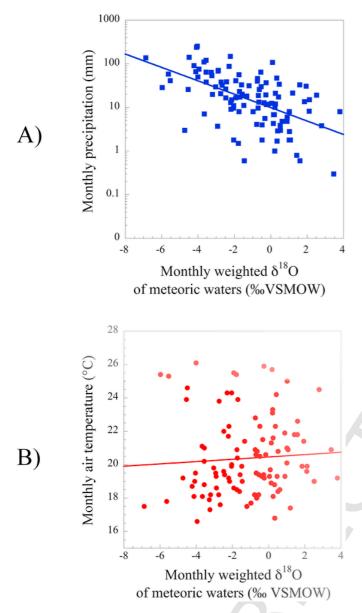


Fig. 5. Bivariate plot and correlations between A) monthly precipitation 'P' (mm) and $\delta^{18}O$ values (%vSMOW) monthly weighted of meteoric waters $(P = exp^{(-0.3537\delta 180)} + 9.89; R^2 = 0.25)$ and B) monthly air temperature 'MAT' (°C) and weighted $\delta^{18}O$ values VSMOW) of monthly (% meteoric waters $(MAT = exp^{(0.0034\delta 180)} + 20.46; R^2 = 2.10^{-3}).$

1987). Using equation (1), it can be deduced from Fig. 6 that the δ^{18} O range of measured Pliocene land snail shells (Table 1) is compatible with Δ_{bw-mw} values higher than 0 and lower than +3 along with SGT comprised between 21 °C and 31 °C. We emphasize that these calculated temperatures should only indicate temperatures of shell growth which are roughly compatible with those favourable to snail activity and reproduction.

7.1.2. Carbon isotope ratios and the vegetation cover

At Tenerife, modern shells have δ^{13} C ranging from -13.8 to -0.6%while at Lanzarote and Fuerteventura, δ^{13} C range from -9.4 to +1.7%(Yanes et al., 2008). High δ^{13} C values of those shells, especially recorded in the warm and dry easternmost islands of the Archipelago, were interpreted as reflecting the contribution from CAM, C4 or water-stressed C3 plants (Yanes et al., 2008). These results are in line with the documentation of abundant CAM/C4 plants

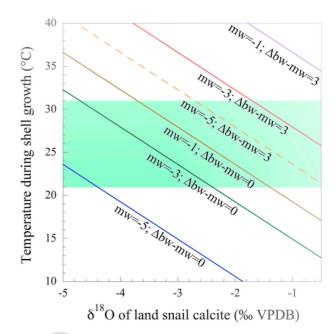


Fig. 6. 2D-space defined by the ambient temperature (°C) during land snail shell growth reported as a function of δ^{18} O values of land snail shell calcite (%vVPDB). Calculated abacuses define a temperature range in which snails most likely built their shells in a range of meteoric water δ^{18} O values (mw) comprised between -5 and -1%e and a range of body water ¹⁸O-enrichment (Δ bw-mw) comprised between 0 and + 3 (%vVSMOW). The green area covers the estimated seasonal range of Zanclean air temperatures (Cf § 2.4). Calculations were performed using equation (1), Cf § 7.1.1. (For interpretation of the references to colour in this figure legend, the reader is referred to the Web version of this article.)

occurring in the Canary Archipelago according to the database established by Méndez (2001). Contrasting with these patterns, early Pliocene Lanzarote fossil snail shells display a more restricted δ^{13} C range from -7.97 to -3.30%, reflecting either a more homogeneous snail diet or vegetation cover. The highest δ^{13} C value of -3.30% is much lower than the highest ones recorded in present-day Tenerife, Lanzarote and Fuerteventura. Consequently, Pliocene δ^{13} C values could reflect less abundant CAM-C4 plants or water-stressed C3 plants resulting from more humid climatic conditions.

The C4-CAM vs C3 plant proportions into the snail diet may be estimated by using a simple mass balance calculation even though the varying impact of water stress on the δ^{13} C of plants cannot be taken into account in this first-order approach. We can therefore compare these plant proportions between present-day and early Pliocene snail shells assuming comparable carbon isotope ratios for the two plant δ^{13} C end-members. At Tenerife, the δ^{13} C plant values range from -32.2 to -11.6%(V-PDB) (Yanes et al., 2009). The majority of the plant species were classified as C3 plant types with $\delta^{13}\text{C}$ values ranging from –32.2 to -23.1% and averaging -27.1% . CAM plants have $\delta^{13}C$ from -22.2 to –11.6% and one C4 plant has a $\delta^{13}C$ of –13.5%; the average $\delta^{13}C$ value is -17.3% (Yanes et al., 2009). At La Graciosa Islet, northern Lanzarote, plant $\delta^{13}C$ values range from -29 to -13% (Yanes et al., 2008); their high variability being also interpreted as reflecting extensive water stress. The mean $\delta^{13}\text{C}$ values of C3 and CAM-C4 plants in Lanzarote are -25.3% and -16.9%; respectively (Yanes et al., 2008). Consequently, we consider that the two mean present-day plant $\delta^{13}C$ end-members are $-25\pm2\%$ and $-17\pm2\%$ (V-PDB) according to data obtained from Lanzarote plants. The mean $\delta^{13} C$ value of snail shells is -5.8% and, using for example the $\Delta^{13}C_{shell-diet}$ of +13.7determined by Metref et al. (2003), the calculated mean plant $\delta^{13}C$ value is -19.5% (V-PDB). According to the mass balance equation (13):

$$M = X\delta^{13}C_{(C4)} + Y\delta^{13}C_{(C3)}$$
(13)

with X + Y = 1 to respect mass conservation; M being the δ^{13} C of the snail diet; X and Y being the mass fractions of C4 and C3 plants in the snail diet, respectively. The fraction of C4 plants in the diet of snails is expressed as follows according to equation (14):

$$X = \{M - \delta^{13}C_{(C3)}\} / \{\delta^{13}C_{(C4)} - \delta^{13}C_{(C3)}\}$$
(14)

Thus, we obtain 69 ± 25% of CAM-C4 plants in the diet of Pliocene land snails. This rough estimate proportion of CAM-C4 plants, most likely ≥50%, does not really reflect the structure of the vegetation cover as C4-CAM plants could have been preferentially consumed by the land snails. Indeed, Yanes et al. (2008) underlined that "dense populations of land snails occur in direct associations with xerophitic plants". Therefore, according to this hypothesis, we could consider that the δ^{13} C values of Zanclean land snail shells only reveal the sizable presence of C4-CAM plants, confirming that their climatic environment was already characterized by steppic (subtropical or Mediterranean-like climate) landscapes.

7.2. Hypothesis 2: calcitic land snail shells record parameters of their burial environment

7.2.1. Soil and air temperatures

Following this hypothesis, the calculation of air temperature above the soil is obtained by substituting equation (9) into equation (7). According to Rodriguez et al. (2010), the mean soil temperature at 50 cm depth and at low altitudes in Tenerife Island is about 5 °C higher than air temperature (C' = 5 in equation (8)), which is a typical feature of hyperthermic regimes. We assume a similar relationship for Lanzarote Island. We consider again the European continent to solve equation (7). Thus, applying equation (9) to our set of oxygen isotope data obtained for Lanzarote Pliocene land snail shells, the range of inferred air temperatures ($17 \degree C < T < 27 \degree C$) is comparable to present-days and seems too low considering our current knowledge of the early Pliocene climate. Keeping in mind that Zanclean MAT were most likely comprised between 21-22 °C and 30-31 °C. Using equation (6), it can be deduced from Fig. 7 that the $\delta^{18}O$ range of measured Pliocene land snail shells is compatible with $\delta^{18}O_{mw}$ values comprised between -4% and +2%. The snail shells that have the highest δ^{18} O values correspond to the most evaporated soil waters. Therefore, soil waters that react with aragonitic shells to produce calcite suffered significant rates of evaporation that most likely took place during the warm and dry season. It is worthy to note that the calculated δ^{18} O value ($-3 \pm 2\%$ V-SMOW) of water drunk by the contemporaneous terrestrial giant bird of Lanzarote (Lazzerini et al., 2016) is compatible with our calculated range of soil water $\delta^{18}O$ values (from -4 to +2%).

7.2.2. Carbon isotope ratios of soil organic matter

According to equation (12), in the range 25 °C–35 °C that roughly corresponds to the mean soil temperatures during the Zanclean, the $\Delta_{carbonate-organic\ matter}$ value equals 13.8 ± 0.4. It means that the δ^{13} C of organic matter ranges from –21.8 to –17.1 according to the range of land snail shell δ^{13} C values (Table 1). Here we emphasize that the $\Delta_{carbonate-organic\ matter}$ value inferred from the data published by Cerling and Quade (1993) is not distinguishable from the $\Delta^{13}C_{shell-diet}$ of +13.7 determined by Metref et al. (2003). In conclusion, a similar proportion of CAM-C4 plants (69 ± 25%) is calculated for the composition of the vegetation cover that produced the soil organic matter. Carbon isotope ratios of well-preserved eggshell calcite fragments from the contemporaneous giant terrestrial bird (Lazzerini et al., 2016) reflect a diet closer to a C3 plant end-mem-

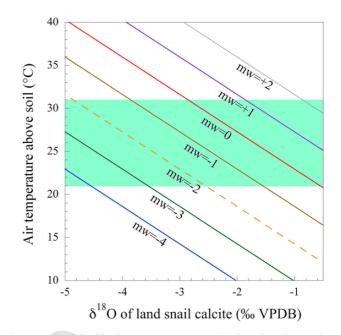


Fig. 7. 2D-space defined by the mean air temperature (°C) above the soil reported as a function of δ^{18} O values of land snail shell calcite (%vVPDB). Calculated abacuses define a temperature range in which snail shells recrystallized in the soil from aragonite to calcite for a range of meteoric water δ^{18} O values (mw) ranging from –4 to +2 (%vVSMOW). The green area covers the estimated seasonal range of Zanclean air temperatures (Cf § 2.4). Calculations were performed using equations (7) and (9), Cf § 7.2.1. (For interpretation of the references to colour in this figure legend, the reader is referred to the Web version of this article.)

ber ($\approx -23\%$ V-PDB) in comparison to the lower δ^{13} C of the organic matter consumed by the land snail shells, most likely indicating a difference in dietary preferences between the gastropods and the birds.

7.3. $\delta^{13}C - \delta^{18}O$ patterns in modern and fossil land snail shells

In this study, we emphasize that the stable isotope compositions of the diagenetic land snail shells from the early Pliocene of Lanzarote mimic those expected for unaltered snail shells that would still record original climatic conditions. Indeed, $\delta^{13}C$ values could result from soil organic matter decay, which were not really different from the $\delta^{13}C$ of snail diet, even though a bias may result from diet preferences between C3 and C4 plants while soil organic matter averages the composition of the vegetation cover.

Oxygen isotope ratios of shells result from a combination of more or less evaporated soil water that are inherited from meteoric waters and soil temperatures that are themselves closely related to mean air temperatures under tropical latitudes. This mechanism was responsible for the range of shell $\delta^{18}O$ values that have been measured and that could be also explained by variable ^{18}O -enriched snail body water in response to water stress in the case where snails would have preserved their pristine aragonitic shells.

Beyond the mineralogical transformation into calcite of investigated land snail shells that revealed a diagenetic alteration of the pristine aragonite, a geochemical diagnosis is the observation of positive correlations between δ^{18} O and δ^{13} C, which are not observed within populations of modern unaltered aragonitic land snail shells. Indeed, a selection of data compiled from the literature shows that $\delta^{13}C$ and δ^{18} O values of modern aragonitic shells from Canary Islands (Yanes et al., 2008, 2009), Alaska (Yanes, 2015) and from the early-middle Holocene of Italy (Colonese et al., 2010) are poorly correlated (Fig. 8) while Late Pleistocene-Holocene shells from Lanzarote (Yanes 2013) positive et al., show а strong correla-

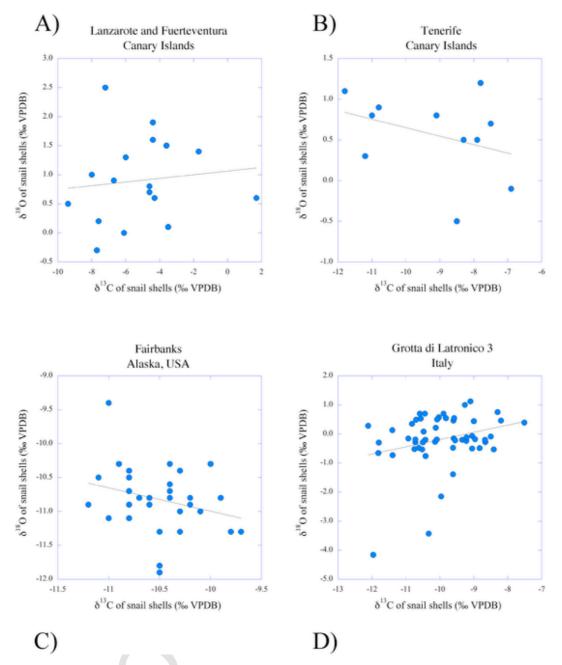


Fig. 8. Bivariate plots between δ^{18} O and δ^{13} C values (% VPDB) of a selection of present-days and archaeological land snail shell aragonite. A) Lanzarote and Fuerteventura, Canary Islands (Yanes et al., 2008); $R^2 = 0.03$, n = 17. B) Tenerife, Canary Islands (Yanes et al., 2009), $R^2 = 0.12$, n = 11. C) Fairbanks, Alaska, USA (Yanes, 2015); $R^2 = 0.08$, n = 35. D) Early-middle Holocene archaeological deposits of Grotta di Latronico 3, southern Italy (Colonese et al., 2010); $R^2 = 0.08$; n = 49. Note that the coefficients of determination are weak in all cases while slopes of regression lines are either slightly positive or negative.

tion (Fig. 9) as observed in our study (Fig. 4). Such isotopic correlations could reflect shell $CaCO_3$ recrystallisation from a CO_2 -rich aqueous solution that suffered varying rates of evaporation throughout seasons (Quade et al., 2007; Horton et al., 2016).

8. Conclusions

We have collected land snail shells from the early Pliocene paleosol deposits of northern Lanzarote, Canary Archipelago, which suffered physico-chemical processes of early diagenesis as evidenced by their recrystallisation into calcite. The analysis of the $^{13}C/^{12}C$ and $^{18}O/^{16}O$ ratios of their shells allowed us to propose several lines of evidence concerning their usefulness to reconstruct some aspects of their paleoenvironments:

- δ^{13} C values could result from soil organic matter decay, which were not really different from the δ^{13} C of snail diet, even though a bias may result from diet preferences between C3 and C4 plants while soil organic matter averages the composition of the vegetation cover.
- the δ^{18} O range of measured Pliocene land snail shells is compatible with δ^{18} O_{mw} values comprised between -4% and +1%. Soil waters that reacted with aragonitic shells to produce calcite suffered significant rates of evaporation during the warm and dry periods of the year. Therefore, the snail shells that have the highest δ^{18} O values correspond to the most evaporated soil waters. This isotopic enrichment mimics the *in vivo* process of 18 O-enrichment

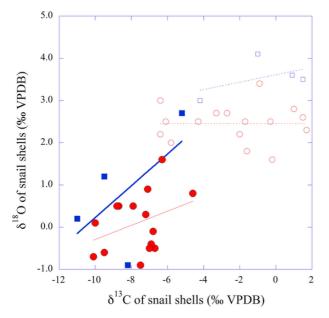


Fig. 9. Bivariate plot between $\delta^{18}O$ and $\delta^{13}C$ values (% VPDB) of Late Pleistocene (23.3–24.0 ka BP) and Holocene (2.1–5.5 ka BP) land snail shells (made either of aragonite or calcite) from Lanzarote, Canary Islands (Yanes et al., 2013, Table 2). Filled blue squares: Holocene calcite (n = 4; R² = 0.37); open blue squares: Late Pleistocene calcite (n = 4; R² = 0.25); filled red circles: Holocene aragonite (n = 15; R² = 0.13); open red circles: Late Pleistocene aragonite (n = 16; R² = 1.2 × 10⁻⁶). Note that both $\delta^{18}O$ and $\delta^{13}C$ variables are significantly correlated for land snail shell calcite. (For interpretation of the references to colour in this figure legend, the reader is referred to the Web version of this article.)

of snail body water in response to water stress that has been documented for snails living in subtropical environments.

- Positive linear correlations between δ^{13} C and δ^{18} O values of Lanzarote land snail shells, which are not observed in the case of unaltered aragonitic specimens, could reflect shell CaCO₃ recrystallisation from a CO₂-rich aqueous solution that suffered varying rates of evaporation throughout seasons.
- Both carbon and oxygen isotope compositions of early Pliocene land snail shells from Lanzarote reflect a pedogenesis that took place under warm and dry conditions with a vegetation cover already dominated by C4–CAM Plants.

Therefore, we show that the stable isotope compositions of diagenetic land snail shells from the Zanclean of Lanzarote mimic those expected for unaltered snail shells that would still record original climatic conditions. Applying the appropriate equations to those isotopic data, warm and dry conditions are inferred from theses diagenetic land snail shells that recrystallized into calcite within the paleosols.

Declaration of competing interest

The authors declare that they have no known competing financial interests or personal relationships that could have appeared to influence the work reported in this paper.

Acknowledgements

This work was granted by CNRS and IUF (CL).

Appendix A. Supplementary data

Supplementary data to this article can be found online at https://doi. org/10.1016/j.jafrearsci.2019.103702.

Journal of African Earth Sciences xxx (xxxx) xxx-xxx

References

- Abell, P.I., Williams, M.A.J., 1989. Oxygen and carbon isotope ratios in gastropod shells as indicators of paleoenvironments in the Afar region of Ethiopia. Palaeogeogr. Palaeoclimatol. Palaeoecol. 74, 265–278.
- Anderson, T.F., Arthur, M.A., 1983. Stable isotopes of oxygen and carbon and their application to sedimentologic and paleonvironmental problems. In: Arthur, M.A., Anderson, T.F., Kaplan, I.R., Veizer, J., Land, L.S. (Eds.), Stable Isotopes in Sedimentary Geology, 10. SEPM Short Course, pp. 1–151.
- Anguita, F., Hernán, F., 2000. The Canary Islands origin: a unifying model. J. Volcanol. Geotherm. Res. 103, 1–26.
- Balakrishnan, M., Yapp, C.J., 2004. Flux balance models for the oxygen and carbon isotope compositions of land snail shells. Geochem. Cosmochim. Acta 68, 2007–2024.
- Balakrishnan, M., Yapp, C.J., Theler, J.L., Carter, B.J., Wyckoff, D.G., 2005. Environmental significance of ¹³C/¹²C and ¹⁸O/¹⁶O ratios of modern land-snail shells from the southern great plains of North America. Quat. Res. 63, 15–30.
- Benbellil-Tafoughalt, S., Koene, J.M., 2015. Influence of season, temperature, and photoperiod on growth of the land snail *Helix aperta*. Invertebr. Reprod. Dev. 59, 37–43.
- Bojar, A.V., Grigorescu, D., Ottner, F., Csiki, Z., 2010. Palaeoenvironmental interpretation of dinosaur-and mammal-bearing continental Maastrichtian deposits, Hateg basin, Romania. Geol. Q. 49, 205–222.
- Bourcart, J., Jérémine, E., 1937. La Grande Canarie. Étude géologique et lithologique. Bull. Volcanol. 2, 4–77.
- Brand, U., Azmy, K., Bitner, M.A., Logan, A., Zuschin, M., Came, R., Ruggiero, E.T., 2013. Oxygen isotopes and Mg/CO₃ in brachiopod calcite and a new paleotemperature equation. Chem. Geol. 359, 23–31.
- Bravo, T., 1960. Las formaciones pos-miocenas de Gran Canaria. El Mus. Canar. 75–76, 405–411.
- Buch, L. von, 1825. Physikalische Beschreibung der Canarischen Inseln. Hofdruckerei der Königlichen Akademie, Berlin.
- Carracedo, J.C., Pérez Torrado, F.J., Ancochea, E., Meco, J., Hernán, F., Cubas, C.R., Casillas, R., Rodríguez Badiola, E., Ahijado, A., 2002. Cenozoic volcanism II: the canary islands. In: Gibbons, W., Moreno, T. (Eds.), The Geology of Spain. The Geological Society, London, pp. 439–472.
- Casañas, F.G.T., 1990. Aves gigantes en el Mioceno de Famara (Lanzarote). Revista de la Academia Canaria de Ciencias. Folia Canariensis Academiae Scientiarum 2, 71–79.
- Cerling, T.E., Quade, J., 1993. Stable carbon and oxygen isotopes in soil carbonates. In: Swart, P.K., Lohmann, K.C., McKenzie, J., Savin, S. (Eds.), Climate Change in Continental Isotopic Records, 78. Geophysical Monograph, pp. 217–231.
- Coello, J., Cantagrel, J.M., Hernán, F., Fúster, J.M., Ibarrola, E., Ancochea, E., Casquet, C., Jamond, C., Díaz, J.R., Cendrero, A., 1992. Evolution of the eastern volcanic ridge on the Canary Islands based on K-Ar data. J. Volcanol. Geotherm. Res. 53, 251–274.
- Cole, J.E., Rind, D., Webb, R.S., Jouzel, J., Healy, R., 1999. Climatic controls on interannual variability of precipitation δ¹⁸O: simulated influence of temperature, precipitation, amount, and vapor source region. J. Geophys. Res. 104, 14223–14235.
- Colonese, A.C., Zanchetta, G., Dotsika, E., Drysdale, R.N., Fallick, A.E., Grifoni Cremonesi, R., Manganelli, G., 2010. Early-middle Holocene land snail shell stable isotope record from Grotta di Latronico 3 (southern Italy). J. Quat. Sci. 25, 1347–1359.
- Craig, H., 1961. Isotopic variations in meteoric waters. Science 133, 1702-1703.
- Craig, H., Gordon, L.I., 1965. Deuterium and oxygen-18 variations in the ocean and the marine atmosphere. In: Tongiorgi, E. (Ed.), Proceedings of a Conference on Stable Isotopes in Oceanographic Studies and Paleotemperatures. Consiglio Nazionale della Richerche, Pisa, pp. 9–130.

Dansgaard, W., 1964. Stable isotopes in precipitation. Tellus 16, 436-468.

- Dowsett, H.J., Chandler, M.A., Robinson, M.M., 2009. Surface temperatures of the mid-pliocene north Atlantic Ocean: implications for future climate. Phil. Trans. R. Soc. Lond. A 367, 69–84.
- Ehleringer, J.R., Monson, R.K., 1993. Evolutionary and ecological aspects of photosynthetic pathway variation. Annu. Rev. Ecol. Systemat. 24, 411–439.
- Ehrenberg, C.G., 1831. Symbolae Physicae. Animalia Evertebrata Exclusis Insectis. Series Prima Cum Tabularum Decade Prima. Berolini, pp. 1–135. (Mittler).
- Farquhar, G.D., Ehleringer, J.R., Hubick, K.T., 1989. Carbon isotope discrimination and photosynthesis. Annu. Rev. Plant Biol. 40, 503–537.
- Fedorov, A.V., Brierley, C.M., Lawrence, K.T., Liu, Z., Dekens, P.S., Ravelo, A.C., 2013. Patterns and mechanisms of early Pliocene warmth. Nature 496, 43.
- Francey, R.J., Allison, C.E., Etheridge, D.M., Trudinger, C.M., Enting, I.G., Leuenberger, M., Langenfelds, R.L., Michel, E., Steele, L.P., 1999. A 1000-year high precision record of 8¹³C in atmospheric CO₂. Tellus B 51, 170–193.
- Fricke, H.C., O'Neil, J.R., 1999. The correlation between ¹⁸O/¹⁶O ratios of meteoric water and surface temperature: its use in investigating terrestrial climate change over geologic time. Earth Planet. Sci. Lett. 170, 181–196.
- Gat, J.R., 1996. Oxygen and hydrogen isotopes in the hydrologic cycle. Annu. Rev. Earth Planet Sci. 24, 225–262.
- Gat, J.R., Carmi, I., 1970. Evolution of the isotopic composition of atmospheric waters in the Mediterranean Sea area. J. Geophys. Res. 75, 3039–3048.
- Gillet, P., Biellmann, C., Reynard, B., McMillan, P., 1993. Raman spectroscopic studies of carbonates Part I: high-pressure and high-temperature behaviour of calcite, magnesite, dolomite and aragonite. Phys. Chem. Miner. 20, 1–18.
- Gittenberger, E., Ripken, T.E., 1985. Seven late Miocene species of terrestrial gastropods (Mollusca: Gastropoda: Pulmonata) from the island of Lanzarote, Canary islands. Proc. Koninklijke Nederl. Akademie Wetenschappen - Ser. B Palaeontol. Geol. Phys. Chem. Anthropol. 88, 397–406.

- Goodfriend, G.A., 1987. Radiocarbon age anomalies in shell carbonate of land snails from semi-arid areas. Radiocarbon 29, 159–167.
- Goodfriend, G.A., 1999. Terrestrial stable isotope records of Late Quaternary paleoclimates in the eastern Mediterranean region. Quat. Sci. Rev. 18, 501–513.
- Goodfriend, G.A., Magaritz, M., Gat, J.R., 1989. Stable isotope composition of land snail body water and its relation to environmental waters and shell carbonate. Geochem. Cosmochim. Acta 53, 3215–3221.
- Grossman, E.L., Ku, T.L., 1986. Oxygen and carbon isotope fractionation in biogenic aragonite: temperature effects. Chem. Geol. 59, 59–74.
- Guillou, H., Perez Torrado, F.J., Hansen Machin, A.R., Carracedo, J.C., Gimeno, D., 2004. The Plio-Quaternary evolution of Gran Canaria based on new K-Ar ages and magnetostratigraphy. J. Volcanol. Geotherm. Res. 135, 221–246.
- Hartung, G., 1857. Die geologischen Verhältnisse der Inseln Lanzarote und Fuerteventura. Neue Denkschriften der Allgemeinen Schweizerischen Gesellschaft für die gesammten Naturwissenschaften 15. 1–163.

Heller, J., 1990. Longevity in molluscs. Malacologia 31, 259-295.

- Horton, T.W., Defliese, W.F., Tripati, A.K., Oze, C., 2016. Evaporation induced ¹⁸O and ¹³C enrichment in lake systems: a global perspective on hydrologic balance effects. Quat. Sci. Rev. 131, 365–379.
- Hut, G., 1987. Consultants group meeting on stable isotope reference samples for geochemical and hydrological investigations. Rep. To Dir. Gen., Int. At. Energy Agency, Vienna 42.
- Jouzel, J., Russell, G.L., Suozzo, R.J., Koster, R.D., White, J.W.C., Broecker, W.S., 1987. Simulations of the HDO and H₂¹⁸O atmospheric cycles using the NASA GISS General Circulation Model: the seasonal cycle for present-day conditions. J. Geophys. Res. 92, 14739–14760.
- Kim, S.T., O'Neil, J.R., 1997. Equilibrium and nonequilibrium oxygen isotope effects in synthetic carbonates. Geochem. Cosmochim. Acta 61, 3461–3475.
- Kim, S.T., O'Neil, J.R., Hillaire-Marcel, C., Mucci, A., 2007. Oxygen isotope fractionation between synthetic aragonite and water: influence of temperature and Mg²⁺ concentration. Geochem. Cosmochim. Acta 71, 4704–4715.
- Kottek, M., Grieser, J., Beck, C., Rudolf, B., Rubel, F., 2006. World map of the Köppen-Geiger climate classification updated. Meteorol. Z. 15, 259–263.
- Lazzerini, N., Lécuyer, C., Amiot, R., Angst, D., Buffetaut, E., Fourel, F., Daux, V., Betancort, J.F., Flandrois, J.-P., Sanchez Marco, A., Lomoschitz, A., 2016. Oxygen isotope fractionation between bird eggshell calcite and body water: application to fossil eggs from Lanzarote (Canary Islands). Sci. Nat. 103, 81. doi:10.1007/s00114-016-1404-x.
- Lécuyer, C., Atrops, F., Amiot, R., Angst, D., Daux, V., Flandrois, J.P., Fourel, F., Rey, K., Royer, A., Seris, M., Touzeau, A., Rousseau, D.-D., 2018. Tsunami sedimentary deposits of crete records climate during the 'minoan warming period' (≈3350 yr BP). Holocene 28, 914–929.
- Lietz, J., Schmincke, H.U., 1975. Miocene-Pliocene sea-level changes and volcanic phases on Gran Canaria (Canary Islands) in the light of new K-Ar ages. Palaeogeogr. Palaeoclimatol. Palaeoecol. 18, 213–239.
- Liu, Z., Gu, Z., Wu, N., Xu, B., 2007. Diet control on carbon isotopic composition of land snail shell carbonate. Chin. Sci. Bull. 52, 388–394.
- Lomoschitz, A., Marco, A.S., Huertas, M.J., Betancort, J.F., Isern, A., Sanz, E., Meco, J., 2016. A reappraisal of the stratigraphy and chronology of Early Pliocene palaeontological sites from Lanzarote Island containing fossil terrestrial animals. J. Afr. Earth Sci. 123, 338–349.
- Lyell, C., 1865. Elements of Geology; or, the Ancient Changes of the Earth and its Inhabitants as Illustrated by Geological Monuments. sixth ed. J. Murray.
- Magaritz, M., Heller, J., Volokita, M., 1981. Land-air boundary environment as recorded by the ¹⁸O/¹⁶O and ¹³C/¹²C isotope ratios in the shells of land snails. Earth Planet. Sci. Lett. 52, 101–106.
- McConnaughey, T.A., Burdett, J., Whelan, J.F., Paull, C.K., 1997. Carbon isotopes in biological carbonates: respiration and photosynthesis. Geochem. Cosmochim. Acta 61, 611–622.
- McConnaughey, T.A., Gillikin, D.P., 2008. Carbon isotopes in mollusk shell carbonates. Geo Mar. Lett. 28, 287–299.
- Meco, J., Ballester, J., Betancort, J.F., Scaillet, S., Guillou, H., Lomoschitz, A., Carracedo, J.C., Pettit-Maire, N., Cilleros, A., Medina, P., Soler-Onis, E., 2005. Paleoclimatología del Neógeno en las Islas Canarias. Mioceno y Plioceno. Ministerio de Medio Ambiente, Universidad de Las Palmas de Gran Canaria, Las Palmas.
- Meco, J., Koppers, A.A., Miggins, D.P., Lomoschitz, A., Betancort, J.F., 2015. The Canary record of the evolution of the North Atlantic Pliocene: new ⁴⁰Ar/³⁹Ar

- ages and some notable palaeontological evidence. Palaeogeogr. Palaeoclimatol. Palaeoecol. 435, 53–69.
- Meco, J., Muhs, D., Fontugne, M., Ramos, A.J.G., Lomoschitz, A., Patterson, D., 2011. Late pliocene and quaternary Eurasian locust infestations in the canary Archipelago. Lethaia 44, 440–454.
- Meco, J., Scaillet, S., Guillou, H., Lomoschitz, A., Carracedo, J.C., Ballester, J., Betancort, J.F., Cilleros, A., 2007. Evidence for long-term uplift on the Canary Islands from emergent mio-pliocene littoral deposits. Glob. Planet. Chang. 57, 222–234.
- Meco, J., Stearns, C.E., 1981. Emergent littoral deposits in the eastern canary islands. Ouat. Res. (Orlando) 15, 199–208.
- Méndez, M.P., 2001. Estudio ecofisiológico de las plantas C4 en el Archipiélago Canario Unpublished Ph. D. thesis. La Laguna Univ. Espana. (in Spanish).
- Metref, S., Rousseau, D.D., Bentaleb, I., Labonne, M., Vianey-Liaud, M., 2003. Study of the diet effect on δ¹³C of shell carbonate of the land snail *Helix aspersa* in experimental conditions. Earth Planet. Sci. Lett. 211, 381–393.
- Mikhailov, K.E., 1997. Fossil and recent eggshell in amniotic vertebrates: fine structure, comparative morphology and classification. Spec. Pap. Palaeontol. 56, 1–80.
- National Center for Atmospheric Research Staff. The Climate Data Guide: Global surface temperatures. BEST: Berkeley Earth Surface Temperatures. Retrieved from https://climatedataguide.ucar.edu/climate-data/global-surface-temperatures-best-berkeley-earth-surface-temperatures.
- Navarro, J.M., Aparicio, A., García Cacho, L., 1969. Estudio de los depósitos sedimentarios de Tafira a Las Palmas. Estud. Geol. 25, 235–248.
- O'Neil, J.R., Clayton, R.N., Mayeda, T.K., 1969. Oxygen isotope fractionation in divalent metal carbonates. J. Chem. Phys. 51, 5547–5558.
- Ortiz, J.E., Torres, T., Yanes, Y., Castillo, C., Nuez, J.D.L., Ibáñez, M., Alonso, M.R., 2006. Climatic cycles inferred from the aminostratigraphy and aminochronology of Quaternary dunes and palaeosols from the eastern islands of the Canary Archipelago. J. Quat. Sci. 21, 287–306.
- Quade, J., Rech, J.A., Latorre, C., Betancourt, J.L., Gleeson, E., Kalin, M.T.K., 2007. Soils at the hyperarid margin: the isotopic composition of soil carbonate from the Atacama Desert, Northern Chile. Geochem. Cosmochim. Acta 71, 3772–3795.
- Rodriguez, M., Neris, J., Tejedor, M., Jimenez, C., 2010. Soil temperature regimes from different latitudes on a subtropical island (Tenerife, Spain). Soil Sci. Soc. Am. 74, 1662–1669.
- Rothe, P., 1964. Fossile Strausseneier auf Lanzarote. Nat. Mus. 94, 175-187.
- Rothpletz, A., Simonelli, V., 1890. Die marinen Ablagerungen auf Gran Canaria. Z. Dtsch. Geol. Ges. 42, 677–736.
- Rozanski, K., Araguás-Araguás, L., Gonfiantini, R., 1993. Isotopic patterns in modern global precipitation. In: Swart, P.K., Lohmann, K.C., McKenzie, J., Savin, S. (Eds.), Climate Change in Continental Climate Records, Am. Geophys. Union, Geo-Phys. Monogr., 78. pp. 1–36.
- Sacchi, C.F., 1955. Il contributo dei molluschi terrestri alle ipotesi del "Ponte Siciliano". Elementi tirrenici ed orientali nella malacofauna del Maghreb. Arch. Zool. Ital. 40, 49–181.
- Sacchi, C.F., 1958. Les mollusques terrestres dans le cadre des relations biogéographiques entre l'Afrique du Nord et l'Italie. Vie Milieu 9, 11–52.
- Sanchez Marco, A., 2010. New data and an overview of the past avifaunas from the Canary Islands. ARDEOLA 57, 13–40.
- Sauer, E.G.F., 1972. Ratite eggshells and phylogenetic questions. Bonn. Zool. Beitr. 23, 3–48.
- Sauer, E.G.F., Rothe, P., 1972. Ratite eggshells from Lanzarote, canary islands. Science 176, 43–45.
- Sauer, E.G.F., Sauer, E.M., 1978. Ratite eggshell fragments from Mio-Pleistocene continental sediments in the district of Ouarzazate, Morocco. Palaeontographica 161, 1–54.
- Schneider, J.L., Pérez Torrado, F.J., Gimeno Torrente, D., Wassmer, P., Cabrera Santana, M.C., Carracedo, J.C., 2004. Sedimentary signatures of the entrance of coarse-grained volcaniclastic flows into the sea: the example of the breccia units of the Las Palmas Detritic formation (Mio-Pliocene, gran Canaria, eastern Atlantic, Spain). J. Volcanol. Geotherm. Res. 138, 295–323.
- Sebei, S.K., Bergaoui, R., Hamouda, M.B., Cooper, R.G., 2009. Wild ostrich (*Struthio camelus australis*) reproduction in Orbata, a nature reserve in Tunisia. Trop. Anim. Health Prod. 41, 1427–1438.
- Stott, L.D., 2002. The influence of diet on the δ¹³C of shell carbon in the pulmonate snail *Helix aspersa*. Earth Planet. Sci. Lett. 195, 249–259.

- Swart, P.K., Burns, S.J., Leder, J.J., 1991. Fractionation of the stable isotopes of oxygen and carbon in carbon dioxide during the reaction of calcite with phosphoric acid as a function of temperature and technique. Chem. Geol. 86, 89–96.
- Tarutani, T., Clayton, R.N., Mayeda, T.K., 1969. The effect of polymorphism and magnesium substitution on oxygen isotope fractionation between calcium carbonate and water. Geochem. Cosmochim. Acta 33, 987–996.
- Tipple, B.J., Meyers, S.R., Pagani, M., 2010. Carbon isotope ratio of Cenozoic CO₂: a comparative evaluation of available geochemical proxies. Paleoceanography Paleoclimatology 25, 3.
- Unvros, J., Sharma, S., Mackenzie, F., 1991. Characterization of some biogenic carbonates with Raman spectroscopy. Am. Mineral. 76, 641–646.
- Van Den Bogaard, P., 2013. The origin of the Canary Island Seamount Province-New ages of old seamounts. Sci. Rep. 3, 2107.
- Vuagnat, M., 1960. Sur les laves en coussin des environs de Las Palmas, Grande Canarie. (Note préliminaire). Arch. Sci. 13, 153–157.
- Wang, X., Cui, L., Zhai, J., Ding, Z., 2016. Stable and clumped isotopes in shell carbonates of land snails *Cathaica* sp. and *Bradybaena* sp. in north China and implications for ecophysiological characteristics and paleoclimate studies. Geochem. Geophys. Geosyst. 17, 219–231.
- Yanes, Y., 2015. Stable isotope ecology of land snails from a high-latitude site near Fairbanks, interior Alaska, USA. Quat. Res. 83, 588–595.
- Yanes, Y., Delgado, A., Castillo, C., Alonso, M.R., Ibáñez, M., De la Nuez, J., Kowalewski, M., 2008. Stable isotope ($\delta^{18}O$, $\delta^{13}C$, and δD) signatures of recent terrestrial communities from a low-latitude, oceanic setting: endemic land snails, plants, rain, and carbonate sediments from the eastern Canary Islands. Chem. Geol. 249, 377–392.

- Yanes, Y., García-Alix, A., Asta, M.P., Ibáñez, M., Alonso, M.R., Delgado, A., 2013. Late Pleistocene–Holocene environmental conditions in Lanzarote (Canary Islands) inferred from calcitic and aragonitic land snail shells and bird bones. Palaeogeogr. Palaeoclimatol. Palaeoecol. 378, 91–102.
- Yanes, Y., Romanek, C.S., Delgado, A., Brant, H.A., Noakes, J.E., Alonso, M.R., Ibáñez, M., 2009. Oxygen and carbon stable isotopes of modern land snail shells as environmental indicators from a low-latitude oceanic island. Geochem. Cosmochim. Acta 73, 4077–4099.
- Yanes, Y., Al-Qattan, N.M., Rech, J.A., Pigati, J.S., Dodd, J.P., Nekola, J.C., 2018. Overview of the oxygen isotope systematics of land snails from North America. Quat. Res. 91, 329–344.
- Yapp, C.J., 1979. Oxygen and carbon isotope measurements of land snail shell carbonate. Geochem. Cosmochim. Acta 43, 629–635.
- Yapp, C.J., 1982. A model for the relationship between precipitation D/H ratios and precipitation intensity. J. Geophys. Res. 87, 9614–9620.
- Yurtsever, Y., Gat, J.R., 1981. Atmospheric waters. In: Gat, J.R., Gonfiantini, R. (Eds.), Stable Isotope Hydrology — Deuterium and Oxygen-18 in the Water Cycle, IAEA, Int. Atomic Energy. Agency Tech. Rept. Ser., pp. 103–142.
- Zaarur, S., Olack, G., Affek, H.P., 2011. Paleo-environmental implication of clumped isotopes in land snail shells. Geochem. Cosmochim. Acta 75, 6859–6869.
- Zachos, J., Pagani, M., Sloan, L., Thomas, E., Billups, K., 2001. Trends, rhythms, and Aberrations in global climate 65 Ma to present. Science 292, 686–693.
- Zhang, Y.G., Pagani, M., Liu, Z., Bohaty, S.M., DeConto, R., 2013. A 40-million-year history of atmospheric CO₂. Phil. Trans. Royal Soc. A 371, 20130096.