

The influence of bottom currents on the Zambezi Valley morphology (Mozambique Channel, SW Indian Ocean): In situ current observations and hydrodynamic modelling

Elda Miramontes, Pierrick Penven, Ruth Fierens, Laurence Droz, Samuel S. Toucanne, Stephan J. Jorry, Gwenael Jouet, Lucie Pastor, Ricardo Silva Jacinto, Arnaud Gaillot, et al.

▶ To cite this version:

Elda Miramontes, Pierrick Penven, Ruth Fierens, Laurence Droz, Samuel S. Toucanne, et al.. The influence of bottom currents on the Zambezi Valley morphology (Mozambique Channel, SW Indian Ocean): In situ current observations and hydrodynamic modelling. Marine Geology, 2019, 410, pp.42-55. 10.1016/j.margeo.2019.01.002 . hal-02991649

HAL Id: hal-02991649 https://hal.science/hal-02991649

Submitted on 6 Nov 2020

HAL is a multi-disciplinary open access archive for the deposit and dissemination of scientific research documents, whether they are published or not. The documents may come from teaching and research institutions in France or abroad, or from public or private research centers.

L'archive ouverte pluridisciplinaire **HAL**, est destinée au dépôt et à la diffusion de documents scientifiques de niveau recherche, publiés ou non, émanant des établissements d'enseignement et de recherche français ou étrangers, des laboratoires publics ou privés. See discussions, stats, and author profiles for this publication at: https://www.researchgate.net/publication/330390073

The influence of bottom currents on the Zambezi Valley morphology (Mozambique Channel, SW Indian Ocean): In situ current observations and hydrodynamic modelling

	n Marine Geology · January 2019 5/j.margeo.2019.01.002		
CITATIONS	· · · · · · · · · · · · · · · · · · ·	READS	
13		690	
12 auth	ors, including:		
	Elda Miramontes	Set	Pierrick Penven
	Universität Bremen	75	Institute of Research for Development
	27 PUBLICATIONS 147 CITATIONS		101 PUBLICATIONS 4,244 CITATIONS
	SEE PROFILE		SEE PROFILE
	Ruth Fierens	Q	L. Droz
	Université de Bretagne Occidentale		French National Centre for Scientific Research
	8 PUBLICATIONS 20 CITATIONS		147 PUBLICATIONS 2,506 CITATIONS
	SEE PROFILE		SEE PROFILE

Some of the authors of this publication are also working on these related projects:

Project PAMELA project View project
Project CONGOLOBE View project

All content following this page was uploaded by Elda Miramontes on 16 January 2019.

1	The influence of bottom currents on the Zambezi Valley morphology (Mozambique
2	Channel, SW Indian Ocean): in situ current observations and hydrodynamic modelling
3	Elda Miramontes ^a , Pierrick Penven ^b , Ruth Fierens ^a , Laurence Droz ^a , Samuel Toucanne ^c , Stephan J.
4	Jorry ^c , Gwenael Jouet ^c , Lucie Pastor ^d , Ricardo Silva Jacinto ^c , Arnaud Gaillot ^c , Jacques Giraudeau ^e ,
5	François Raisson ^f
6	^a UMR 6538 CNRS-UBO, IUEM, Laboratoire Géosciences Océan, 29280 Plouzané, France.
7	^b UMR 6523 CNRS, IFREMER, IRD, UBO, Laboratoire d'Océanographie Physique et Spatiale, Plouzané
8	29280, France.
9	^c IFREMER, Géosciences Marines, Centre de Brest, 29280 Plouzané, France.
10	^d IFREMER, Laboratoire Environnement Profond, Centre de Brest, 29280 Plouzané, France.
11	^e EPOC, UMR 5805, Université de Bordeaux, CNRS, 33615, Pessac CEDEX, France.
12	^f TOTAL, R&D Frontier Exploration program, 64000 Pau, France.
13	Corresponding author: Elda Miramontes (Elda.Miramontesgarcia@univ-brest.fr)
14	
15	Abstract
16	Mixed turbidite-contourite systems can be found in oceans where bottom currents and turbidity
17	currents interact. The Zambezi turbidite system, located in the Mozambique Channel (SW Indian
18	Ocean), is one of the largest sedimentary systems in the world in length and area of the related
19	catchments. The oceanic circulation in the Mozambique Channel is intense and complex, dominated

Mixed turbidite-contourite systems can be found in oceans where bottom currents and turbidity currents interact. The Zambezi turbidite system, located in the Mozambique Channel (SW Indian Ocean), is one of the largest sedimentary systems in the world in length and area of the related catchments. The oceanic circulation in the Mozambique Channel is intense and complex, dominated by eddies flowing southwards and deep currents flowing northwards along the Mozambican margin. Current measurements obtained from moorings at 3400-4050 m water depth in the Zambezi and Tsiribihina valleys show periods of intense currents at the seafloor with peaks of 40-50 cm s⁻¹ that last up to one month and are not related to turbidity currents. These strong bottom-current events are correlated with a change in current direction and an increase in temperature. The periods of current intensification may be related to eddies, since they present similar frequencies (around 7 per year). Moreover, modelling results show that during periods of intense deep circulation an anticyclonic 27 eddy is present between the Mozambican slope and the centre of the Mozambique Channel, which 28 may block the northward transport of the deep water mass and thus enhance the southward 29 transport along the western slope of Madagascar. According to our hydrodynamic modelling of the 30 circulation near the seafloor, intense currents are often present along the Zambezi Valley, especially 31 along the valley flanks. Multi-channel seismic reflection data show that the Zambezi turbidite system 32 does not show the typical characteristics of turbidite systems, being dominated by erosional 33 processes, which mainly affect the valley flanks. Levees associated with the valley are absent in the 34 main axis of the system. The effect of bottom currents on sedimentation in the basin is evidenced by 35 the low sedimentation rates that witness winnowing in the basin, the presence of contouritic sand in 36 the Zambezi Valley flanks and the abundance of current-related bedforms observed in multibeam bathymetry and seismic data. The intense oceanic processes observed in the Mozambique Channel 37 38 may transport a large part of the fine sediment out of the basin and erode the seafloor even at great 39 depths. Therefore, the Zambezi turbidite system could at present be considered as a mixed turbidite-40 contourite system, with important implications for source-to-sink studies.

41

42 Keywords

43 Contourite; Turbidity current; Mixed system; Oceanic circulation; Mooring; ADCP; ROMS model;
44 Bedform

45

46 **1. Introduction**

The effect of oceanic currents on sediment transfer from the continent to the deep sea has been widely recognised on the continental shelves (e.g., Sømme et al., 2009; Covault et al., 2011). However, in source-to-sink studies, the effect of bottom currents in deep-sea settings has not often been taken into consideration (Calvès et al., 2013). The source-to-sink system is commonly divided into different segments: catchment, continental shelf, slope and basin floor (Sømme et al., 2009; Helland-Hansen et al., 2016; Romans et al., 2016). This vision of the continent-basin transition as a

continuum does not take into account the complexity and intensity of the oceanic circulation. Bottom currents can generate, for instance, erosion on the slope with the formation of contouritic terraces dominated by erosional processes and coarse-grained sediment (Hernández-Molina et al., 2016; 2017), or alongslope redistribution of the sediment carried by turbidity currents (Mulder et al., 2008). Therefore, in order to take the effect of oceanic circulation on basin sedimentation into account, it is necessary to perform 3D studies of the sedimentary processes acting across- and alongslope.

All turbidite systems can potentially be affected by geostrophic currents because these occur along continental margins worldwide. However, when the energy of sediment gravity flows is high, the influence of bottom currents may become insignificant. Mixed contourite-turbidite systems are developed where bottom currents and gravity-driven processes occur in the same area and have similar energy, resulting in modifications of the sediment body morphology or in alternations of contourites and turbidites (Mulder et al., 2008).

66 Bottom currents are often considered as permanent steady flows, in contrast to the more episodic 67 nature of gravity-flows (Rebesco et al., 2014). Nevertheless, both short-term and seasonal variations 68 may also be involved in controlling the formation of sediment drifts (Zhang et al., 2016; Thran et al., 69 2018). More studies based on *in situ* current measurements and hydrodynamic modelling are needed 70 to better understand the intensity and variability of bottom currents and their effect on deep-sea 71 sedimentation. In order to provide new insights on this topic, we aim to: (i) analyse intensity and 72 temporal variability of the bottom circulation in the Mozambique Channel; and (ii) decipher the 73 impact of such circulation on the development of the Zambezi turbidite system, by comparing the 74 observed and modeled current patterns with the resulting morphology. We used a multidisciplinary 75 approach that integrates multibeam bathymetry, seismic reflection data, sediment cores, mooring 76 data (current velocity, temperature and sediment trap) and hydrodynamic modelling.

77

79 **2. Regional setting**

80 2.1. Geological setting

The Mozambique Channel is an elongate, north-south oriented basin, located in the Southwest 81 Indian Ocean between the African continent and Madagascar. Its depth ranges between 2700 m in 82 83 the north at the narrowest part of the channel and 5000 m in the southern part of the channel (Fig. 84 1A). The Mozambique Channel developed during the breakup of Gondwana in the Early Jurassic-Early 85 Cretaceous (Mahanjane, 2014; and references therein). A group of modern isolated carbonate 86 platforms is located in the middle of the channel, which includes Bassas da India and Europa (Jorry et 87 al., 2016; Fig. 1B). The study of seamounts at the vicinity of the modern reef has shown that 88 carbonates started to settle on volcanic edifices during Oligocene-Miocene times (Courgeon et al., 89 2016).

90 The sedimentary deposits in the Mozambique Channel are bounded in the north and west by the 91 Mozambican margin, and in the east by the Madagascar margin and the Davie Ridge (Castelino et al., 92 2017). The Zambezi is the main river delivering sediment to the basin, which, with a catchment area 93 of 1.4·10⁶ km² (Walford et al., 2005), is one of the largest fluvial systems in SE Africa. However, some 94 sediment is also supplied from Madagascar, for instance from the Tsiribihina river (Fig. 1B). The 95 modern Zambezi turbidite system started to develop at the beginning of the Oligocene (Droz and Mougenot, 1987). It is composed of two main valleys, the Zambezi Valley originating from the 96 97 Mozambican margin and the Tsiribihina Valley, which is a tributary originating from the Madagascar 98 margin (Figs. 1B and 2). At present the Zambezi submarine system is not directly connected to the 99 river system (Schulz et al., 2011). The sediment is mainly dispersed by alongshore currents on the 100 continental shelf during sea level high-stands (Schulz et al., 2011; Wiles et al., 2017a).

101

102 2.2. Oceanographic setting

103 The oceanic circulation in the Mozambique Channel is very complex and intense. It forms part of the 104 greater Agulhas Current system that extends from north of Madagascar to South Africa (Fig. 1A; 105 Lutjeharms, 2006). The Agulhas Current is the strongest western-boundary current in the southern 106 hemisphere, and it is an important link in the heat and salt exchange between the Indian and the 107 Atlantic Oceans (Gordon, 1986; Weijer et al., 1999). Currents in the Mozambique Channel comprise a 108 southward-bound, western boundary current (Mozambique Current, MC) (DiMarco et al., 2002; 109 Quartly et al., 2013; Flemming and Kudrass, 2018) and anticyclonic eddies with diameters of ≥300 110 km, that flow southwards and can affect the whole water column (Fig. 1A; de Ruijter et al., 2002; 111 Halo et al., 2014). The frequency of the eddy passage is about four to seven per year (Schouten et al., 112 2003). Eddies trap anomalous water masses with higher nutrient and lower oxygen concentrations 113 (Swart et al., 2010), advect coastal waters with high phytoplankton biomass into the offshore oceanic 114 environment (Tew-Kai and Marsac, 2009), and may also transport sediment in suspension as 115 observed in the South China Sea (Zhang et al., 2014). The formation of eddies in the Mozambique 116 Channel is related to the South Equatorial Current (SEC) (Fig. 1A; Schott et al., 2009). The SEC splits 117 near 17°S into two branches, the Northeast and Southeast Madagascar Currents (NEMC and SEMC) 118 (Fig. 1A; Schott et al., 2009).

119 The upper layers of the Mozambique Channel are composed of the Tropical Surface Water (TSW) at 120 the surface and the Subtropical Surface Water (STSW) in the subsurface. The permanent thermocline 121 is mainly composed of South Indian Central Water (SICW) (Figs. 1C, D). Intermediate waters in the 122 Mozambique Channel are composed of Red Sea Water (RSW), that enters into the Mozambique 123 Channel from the north, and Antarctic Intermediate Water (AAIW), that enters from the south as 124 part of the Mozambique Undercurrent (MUC) (Fig. 1; Ullgren et al., 2012). The deep waters in the 125 Mozambique Channel contain North Atlantic Deep Water (NADW) and Antarctic Bottom Water 126 (AABW) (Figs. 1C, D; van Aken et al., 2004; Ullgren et al., 2012). The NADW is found between about 127 2000 and 3500 m water depth (wd) and the AABW at more than 3500 m wd (Figs. 1C, D). The NADW 128 is characterised by a relative maximum in salinity and oxygen at about 2500 m wd (Fig. 1D; Mantyla 129 and Reid, 1995). The upper portions of the NADW and the AAIW flow, as the Mozambique 130 Undercurrent (MUC), northwards along the western margin of the basin through the sill of the

Mozambique Channel (Fig. 1A; van Aken et al., 2004; Ullgren et al., 2012). The deep portion of the NADW and the AABW (characterised by an absolute minimum of temperature and a relative minimum of salinity; Fig. 1D) are constrained by the bathymetry, flowing northwards along the Mozambican margin and back southwards along the eastern part (along Madagascar) (Fig. 1A; van Aken et al., 2004).

136

137 3. Material and methods

The bathymetry used for this study (Figs. 1A, B and 2) is a compilation of GEBCO bathymetry (GEBCO_08, version 2010-09-27, http://www.gebco.net), with a 30 arc-second resolution, and the multibeam bathymetry of the PAMELA project surveys PTOLEMEE (2014, R/V L'Atalante; Jorry, 2014), PAMELA-MOZ01 (2014, R/V L'Atalante; Olu, 2014), PAMELA-MOZ02 (2015, R/V L'Atalante, Robin and Droz, 2014) and PAMELA-MOZ04 (2015, R/V Pourquoi pas?; Jouet and Deville, 2015), with a horizontal resolution of 30-40 m.

144 In this study we used 24-channel mini GI-gun seismic reflection data acquired during the PTOLEMEE, 145 PAMELA-MOZ02 and PAMELA-MOZ04 surveys. We used two sediment piston cores (MOZ02-KS06 146 and MOZ02-KS07) to show the sedimentary facies of the current-controlled deposits, collected 147 during the PAMELA-MOZ02 survey. The age of core MOZ02-KS06 has been estimated using 148 biohorizons as defined by first and last occurrences of calcareous nannofossil species (Thierstein et 149 al., 1977; Sato et al., 1991; Reale and Monechi, 2005), as well as by dominance intervals within this group of single species/taxonomical categories according to Pujos (1988), Weaver (1993), and 150 151 Giraudeau et al. (1998). The top of cores MOZ02-KS06 and MOZ02-KS07 were dated using 152 radiocarbon analyses on bulk planktonic foraminifera performed at Beta Analytic laboratories. 153 Radiocarbon ages were calibrated using the Marine13 calibration curve (Reimer et al., 2013). Average 154 sedimentation rates for the last 248-718 kyr were obtained from age models based on radiocarbon 155 dating and δ^{18} O isotope correlation (Fierens et al., 2017) of seven cores collected during cruises 156 PAMELA-MOZ01, PAMELA-MOZ02 and PAMELA-MOZ04. Further analysis of the split cores consisted

on the acquisition of real colour photographs, grain size measurements (every 5 cm) using a Malvern
136 Mastersizer 3000 laser diffraction particle size analyser, and analysis of the bulk sediment semiquantitative geochemical composition using an Avaatech X-ray fluorescence (XRF) core scanner.

Hydrographic data (Conductivity, Temperature and Depth, CTD profiles) were obtained from the World Ocean Database 2013 (WOD13; https://www.nodc.noaa.gov/OC5/WOD13/) and the Coriolis Database (http://www.coriolis.eu.org/), and used to identify the water masses present near the Zambezi Valley.

164 During the PAMELA-MOZ01 survey, three moorings (MLP2, MLP3 and MLP5; Fig. 2) were deployed in 165 November 2014 in the Zambezi and Tsiribihina Valleys and were recovered in December 2015 during 166 the PAMELA-MOZ04 survey. At the same time, two more moorings (MLP8 and MLP10; Fig. 2) were 167 deployed in the Zambezi Valley and recovered in January 2017 during the PAMELA-MOZ08 survey 168 (R/V Antea; Khripounoff, 2017). The moorings were located at water depths that range between 169 3415 and 4054 m (Fig. 2). They were thus under the influence of the upper part of the AABW and of 170 the mixing zone with the NADW (Figs. 1C, D). With the exception of mooring MLP5, they all consisted 171 of a sediment trap located at 40 m above the seafloor, a HOBO temperature sensor and a downward looking 307 kHz ADCP located 30 m above the seafloor. MLP5 consisted of a 614 kHz ADCP mounted 172 173 22 m above the seafloor.

174 The Regional Ocean Modelling System (ROMS, here the version CROCO: https://www.croco-175 ocean.org/) was used to simulate the bottom circulation at a regional scale with a resolution of 1/36° 176 (~3 km). The simulations extended from 1993 to 2014. ROMS is a primitive equation model that can 177 realistically resolve basin-scale, regional and coastal oceanic processes at high resolution 178 (Shchepetkin and McWilliams, 2005). High resolution is here attained by three levels of nested grids, 179 communicating between each other (Debreu et al., 2012). ROMS has a free surface and uses a σ topography following vertical grid. The model successfully resolves mesoscale eddies in the 180 181 Mozambique Channel (Halo et al., 2014). The bathymetry used in the model is GEBCO 2014 182 (Weatherall et al., 2015) smoothed for numerical constraints.

We used maps of Sea Level Anomalies (SLA) in order to link the observed changes in current velocity with mesoscale features in the Mozambique Channel. The Ssalto/Duacs SLA heights (MSLA-H) were produced and distributed by the Copernicus Marine and Environment Monitoring Service (CMEMS) (http://www.marine.copernicus.eu).

- 187
- 188 **4. Results**
- 189 *4.1.* Bottom currents in the Mozambique Channel

190 4.1.1. In situ current observations in the Zambezi and Tsiribihina Valleys

191 Five moorings were deployed in the Zambezi system during two years: (i) from October 2014 to 192 December 2015 in the Zambezi Valley 80 km upstream and 210 km downstream of the confluence 193 with the Tsiribihina Valley (MLP2 and MLP5, respectively), and in the Tsiribihina valley 95 km 194 upstream of the confluence (MLP3); (ii) from December 2015 to January 2017 close to the valley 195 confluence (MLP8) and 210 km downstream of the confluence (MLP10) (Figs. 2 and 3). Currents near 196 the seafloor show different directions depending on their location, but they often follow a direction 197 similar to the valley axis (Fig. 4). South of the confluence, moorings MLP5 and MLP10 mainly recorded northward currents (Fig. 4). The other three sites, by contrast, show mainly southward 198 199 currents, with large inversions towards the N-NE, which are particularly remarkable at sites MLP2 200 and MLP8 (Fig. 4). The periods of S-SSW direction correspond to periods of higher current speed (Fig. 201 4). Rose diagrams of sites MLP5 and MLP10 show a wider range of current direction than sites MLP3, 202 MLP2 and MLP8 (Fig. 4). Currents at sites MLP5 and MLP10 are less constrained by the valley 203 morphology. In this area, the Zambezi U-shaped thalweg is lower, resulting in a less confined valley 204 and hence a lower impact on the bottom circulation (Fig. 3).

Current speed near the seafloor is very intense at all the studied sites (Fig. 5), reaching up to 53 cm s⁻¹. Upstream and close to the confluence, sites MLP2 and MLP8 registered mean speeds of the available data set of 13 and 15 cm s⁻¹, and maximum speeds of 51 cm s⁻¹; while at site MLP3 in the Tsiribihina Valley a mean speed of 9 cm s⁻¹ and a maximum speed of 38 cm s⁻¹ were registered.

209 Downstream of the confluence, moorings MLP5 and MLP10 registered mean speeds of 7 and 11 cm s⁻ ¹, and maximum speeds of 37 and 53 cm s⁻¹, respectively (Fig. 5). The currents show periods of 210 211 intensified circulation, especially at sites MLP2 and MLP8, that can last up to one month (Fig. 5). 212 These periods of intense bottom currents are coincident with a change in current direction and an 213 increase in temperature (Fig. 6). The high frequency variability observed in the current data (Figs. 5 214 and 6) is related to tides. At site MLP8, the current direction is generally NNE when the currents are 215 weaker, while during the periods of intense circulation the direction reverses to SSW (Figs. 5 and 6). 216 These events of intense circulation are not related to turbidity currents because there is no 217 correlation between the current speed and the sediment flux obtained from a sediment trap (Fig. 6). 218 The measured sediment flux is usually low during the periods of strong currents, for instance during 219 December 2015-January 2016, April-May 2016 or August 2016. Miramontes et al. (accepted) also 220 observed reduced sedimentation from turbidity measurements during periods of intense currents on 221 the Hall seamount located in the centre of the Mozambique Channel (Fig. 1B).

222

223 4.1.2. Simulated bottom currents

The circulation near the seafloor obtained from the ROMS hydrodynamic model successfully 224 225 simulates the main currents that are known in the Mozambique Channel: surface currents flowing 226 southwards along the African continental margin at the surface and intermediate depths 227 (Mozambique Current), and deep currents flowing northwards along the same margin (Mozambique 228 Undercurrent) and back southwards along the western Madagascar margin (Fig. 7). The group of 229 seamounts and islands present in the centre of the Mozambique Channel generate multiple 230 topographic changes that result in a complex bottom circulation, forming gyres within small basins 231 and around topographic highs (Fig. 7).

Hydrodynamic modelling results show strong currents flowing southwards along the western part of the Davie Ridge with mean speeds of 10-15 cm s⁻¹ and maximum speeds of 30-55 cm s⁻¹ (Fig. 7). The model also simulates intense currents along the Zambezi Valley, especially along the eastern flank,

with maximum velocities of 40-60 cm s⁻¹, and mean velocities of 8-18 cm s⁻¹ (Fig. 8), in agreement 235 with the in situ measurements (Fig. 5). On the basin seafloor outside the valleys, simulated bottom 236 237 currents are more intense to the west of the Zambezi Valley than to the east (towards the Madagascar margin). West of the Zambezi Valley mean velocities oscillate between 5 and 14 cm s⁻¹ 238 and maximum velocities between 15 and 50 cm s⁻¹, while east of the Zambezi Valley, mean velocities 239 are often around 3-5 cm s⁻¹ (reaching locally 13 cm s⁻¹) and maximum velocities of about 15 cm s⁻¹ 240 241 (reaching locally 40 cm s⁻¹) (Fig. 8). Modelling results also show intense bottom circulation around 242 Europa Island, especially on the western and southern sides of the island, with mean velocities that 243 can reach up to 18 cm s⁻¹ and maximum velocities up to 70 cm s⁻¹ (Fig. 8).

244 In order to better understand the observed changes in current direction and intensity at mooring 245 sites, we calculated a composite of the Sea Level Anomaly (SLA), the bottom currents and the 246 barotropic currents from the ROMS model for the periods of time during which currents at the mooring site MLP2 were above 25 cm s⁻¹ (Fig. 9). The results show that during the periods of intense 247 248 southward flow along the Zambezi Valley, the Mozambique Undercurrent is less intense, and there is 249 an intensification of bottom currents flowing eastwards north and south of the group of islands and 250 seamounts, and southwards along the Zambezi Valley (Fig. 9B). The composite of the SLA shows the 251 presence of a large anticyclonic eddy (positive SLA) located between 21-24°S and 36-41°E. The 252 composite of barotropic currents (i.e. average of the currents in the whole water column) follows the 253 eddy field, thus demonstrating that eddies are affecting the whole water column (Fig. 9C). The 254 bottom current direction and zone of high intensity are generally coincident with the barotropic 255 currents. However, the model results show a focusing of bottom currents along topographic reliefs 256 such as the islands and seamounts, and the Zambezi Valley (Fig. 9).

257

258 4.2. Evidence of contouritic sedimentation in the Zambezi turbidite system

The Zambezi turbidite system is mainly composed of two valleys: the Zambezi Valley (U-shaped
thalweg and V-shaped valley; Fierens et al., accepted) originating from the Mozambican continental

261 slope, and the Tsiribihina Valley originating from the western Madagascar slope (Figs. 1 and 2). Both 262 valleys converge at about 22°S, and the combined valley extends with a N-S orientation until about 263 26°S, where the depositional fan system starts to develop. Levees are absent along the main axis of 264 the recent valleys and the flanks are often eroded (Fig. 3). The Zambezi Valley flanks are asymmetric, 265 with more sediment accumulation east of the valley. The Tsiribihina Valley is more sinuous and 266 narrower than the Zambezi Valley (Figs. 2 and 3). The flanks of the Zambezi Valley are covered by 267 bedforms (Fig. 3). Sediment architectures similar to the Zambezi Valley flanks are observed in a 268 purely contourite depositional system associated with a seamount near the Madagascar Ridge (Fig. 269 10). Elongated separated mounded drifts covered with large bedforms are separated from the 270 seamounts by moats characterised by a flat homogeneous bottom (Fig. 10). The Serpa Pinto Valley 271 used to act as the main conduit for terrigenous sediments in the Mozambique Channel until the Early 272 Miocene (Droz and Mougenot, 1987). Despite being inactive, its relief can still be recognised on the 273 present seafloor, and its sedimentary geometry shows similarities with the Zambezi Valley (Fig. 11). 274 West of this valley the seafloor is dominated by an erosional surface and by large bedforms (Fig. 11). 275 Further evidence of bottom-current related features was obtained from two sediment piston cores 276 (MOZ02-KS06 and MOZ02-KS07) collected on the Zambezi Valley flanks about 60 km south of the 277 confluence with the Tsiribihina Valley (Fig. 12), in areas with strong bottom currents according to the 278 hydrodynamic modelling results (Fig. 8). The upper 0.80 (MOZ02-KS07) and 1.75 metres (MOZ02-279 KS06) of the sediment records are composed of foraminiferal sand (planktonic and benthic 280 foraminifers), without clear lamination (Fig. 13). This area adjacent to the valley is characterised by 281 high backscatter (Fig. 12C), in agreement with the sand sampled in cores (Fig. 13). The first 282 centimetres of core MOZ02-KS06 have been dated at 25,350 ± 240 cal yr BP, and of core MOZ02-283 KS07 at 11,648 ± 284 cal yr BP. According to the analysis of nannofossil assemblages of core MOZ02-KS06, the foraminiferal sand began to be deposited 600-830 kyr ago (zone NN19-CN14a, absence of 284 285 R. asanoi, at 1.69-1.70 m) (Fig. 13A). This allows the sedimentation rate to be estimated at about 0.2-286 0.3 cm kyr⁻¹. Low sedimentation rates have also been observed in hemipelagic sediment in the

287 vicinity of the Zambezi turbidite system. Sedimentation rates obtained by Fierens et al. (2017) at seven different sites for the last 248-718 kyr range between 0.5 and 2.4 cm kyr⁻¹ (Fig. 1B). The mud-288 289 sand transition in core MOZ02-KS06 is characterised by a hiatus. The age of the top of the mud unit 290 (1.80-1.81 m) was estimated at 2.5-5 Ma (zones NN16-NN14). The foraminiferal sand layers display 291 coarsening-up sequences, which are more marked in core MOZ02-KS06. The volume of sand in these 292 layers ranges between 54 and 89% in core MOZ02-KS06 and between 45 and 70% in core MOZ02-293 KS07 (Fig. 12). The increasing amount of carbonate sand in these layers is consistent with an increase 294 in the XRF Ca/Fe ratio (due to a higher concentration of foraminifers) and in the XRF In(Zr/Rb) ratio 295 (due to the more energetic conditions and coarser grain size). Heavy minerals such as zircon can be 296 accumulated due to winnowing under intense bottom currents (Bahr et al., 2014). The upper part of 297 the muddy sequence in core MOZ02-KS07 is characterised by burrows infilled with foraminifera sand 298 from the upper sandy layer (Fig. 13B). This observation suggests that the sand could be contouritic. 299 Contourites exhibit continuous and homogeneous bioturbation, while turbidites are mainly 300 bioturbated from the top (Rodríguez-Tovar and Hernández-Molina, 2018). This interpretation is also 301 supported by the observed inverse grading sequence (Fig. 13), which is typical of contourites 302 (Rebesco et al., 2014, and references therein).

303

304 5. Discussion

305 5.1. Modelled, observed and inferred circulation near the seafloor of the Mozambique Channel

The ROMS hydrodynamic model successfully simulated bottom circulation in the Mozambique Channel in terms of speed and direction. The modelling results are in agreement with *in situ* measurements and directions inferred from morpho-sedimentary features recorded in previous studies.

The Agulhas Undercurrent (AUC) carries AAIW and NADW northwards below 700 m water depth along the southeast African continental slope, with speeds between 30 and 40 cm s⁻¹ (Donohue et al., 2000). The Mozambique Undercurrent (MUC) is the continuation of the AUC (Fig. 1A; Beal and Bryden, 1997). Ullgren et al. (2012) measured the MUC flowing northwards at 1500-2500 m water depth in a section at 37°S, with mean speed below 4 cm s⁻¹ and maximum values of 35 cm s⁻¹. De Ruijter et al. (2002) reported that the MUC attains speeds ranging from 10 to 20 cm s⁻¹. In the area studied by Ullgren et al. (2012) (~ 17°S) our model results show mean bottom currents of about 10 cm s⁻¹ and maximum speeds of 33-40 cm s⁻¹ (Fig. 7), which is in agreement with *in situ* measurements. The modelling results show a southwards flow west of the Davie Ridge (Fig. 7) that has also been observed in the *in situ* measurements published by Ullgren et al. (2012).

320 Morpho-sedimentary features related to bottom currents also support the modelling results in the 321 central and southern part of the Mozambique Channel in the depth range of the NADW (2000-3500 322 m water depth) and the AABW (below 3500 m) (Fig. 1). An erosional surface and large bedforms 323 were observed in the area of strong currents flowing southwards near the Davie Ridge (Figs. 7 and 324 11). This southward setting bottom current continues along the Zambezi Valley (Fig. 7), inducing the 325 erosion of the V-shaped valley flank described by Fierens et al. (accepted) (Figs. 3 and 12) and the 326 deposition of contouritic sand (Fig. 13). Kolla et al. (1980) inferred current directions towards the 327 south in the northern part of the Zambezi Valley and towards the north in the southern part of the 328 valley, as observed in the in situ measurements described in the present study (Fig. 4). Kolla et al. 329 (1980), Breitzke et al. (2017) and Wiles et al. (2017b) showed that bedforms are more abundant on 330 the basin floor west of the Zambezi Valley than east of the valley. This asymmetric distribution of the 331 bedforms is in agreement with the modelling results, which show stronger bottom currents on the 332 basin floor west of the Zambezi Valley (Figs. 7 and 8). Moreover, the strong currents NW of Europa 333 Island (Fig. 8) may explain the observed asymmetry of a carbonate levee system originating from the 334 island, as documented by Counts et al. (2018).

The central part of the Mozambique Channel is characterised by the presence of multiple topographic highs and small basins (Fig. 1B). This bathymetric heterogeneity induces local changes in the bottom circulation, with the formation of gyres within the basins (e.g. in the basin southwest of the main group of seamounts and islands) and currents flowing around the topographic highs (e.g.

northeast of the group of islands and seamounts) (Fig. 7). This bottom circulation pattern could be
the cause of the arcuate and sub-circular bedforms observed by Breitzke et al. (2017) in this area.

In the southernmost part of the Mozambique Channel, the AABW flows northwards east of the Mozambique Ridge. It is then constrained to the north by the decreasing water depth, being forced to return southwards along the Madagascar Ridge (Figs. 1 and 7). The modelled current direction is once again in agreement with the inferred directions from morpho-sedimentary features and bottom photography described by Kolla et al. (1980) and Breitzke et al. (2017).

346

347 5.2. Origin of intense bottom currents in the Zambezi Valley

348 Anticyclonic rings in the Mozambique Channel have a large barotropic component, affecting the 349 whole water column and reaching the bottom of the channel, as identified by velocity measurements 350 and water properties (de Ruijter et al., 2002; Swart et al., 2010). Halo et al. (2014) showed that these 351 large anticyclonic structures mainly propagate along the western edge of the Mozambique Channel. 352 Hence, they would not directly affect the deep part of the Zambezi Valley. However, the presence of 353 eddies may induce changes in the deep circulation pattern. Ullgren et al. (2012) correlated 354 hydrographic properties at intermediate and greater depths with changes in current direction. 355 Anticyclonic eddies passing through the narrowest part of the Mozambique Channel carry salty and 356 warm RSW southwards, and thereby reduce or even revert the northward transport related to the 357 Mozambique Undercurrent (Ullgren et al., 2012). They recognised that the meridional or vertical 358 displacement of the water-mass interfaces induces rapid changes in temperature and salinity at fixed 359 stations and that the end of the hydrographic changes (temperature and salinity) related to the 360 velocity of the Mozambique Undercurrent is more abrupt than its onset. Similar variations have been 361 observed in the mooring sites of the Zambezi Valley. The periods of intense currents are correlated 362 with a change in current direction (southwards) and an increase in temperature (Fig. 6). The end of 363 the warm water intrusion period is more abrupt than its onset. In some cases, such as in May 2016, 364 the end of the event lasts only a few hours (Fig. 6). Modelling results show that during periods of

365 intense southward currents at mooring site MLP2, a large anticyclonic ring is present at 21-24 °S between the African continental slope and the group of islands and seamounts in the centre of the 366 367 Mozambique Channel (Fig. 9). Anticyclones can block the northward transport of the Mozambique 368 Undercurrent along the Mozambican slope (Fig. 9; Ullgren et al., 2012). When the northward 369 transport along the western part of the Mozambique Channel is limited, the southward NADW 370 transport may increase along the Zambezi Valley (Fig. 9). This may induce a deepening of the 371 interface between the NADW and the AABW at the Zambezi Valley (Fig. 14). The NADW-AABW 372 interface would thus move southwards, and the mooring sites would detect an increase in 373 temperature related to the warmer NADW compared to the AABW (Figs. 6 and 14). Intense 374 southward setting currents are related to these changes in the water-mass properties (Fig. 7). 375 Although the mooring duration is too short for a precise assessment, the occurrence of 7 events in a 376 year is consistent with the eddy variability obtained from satellite altimetry by Schouten et al. (2003) 377 and from the LOCO mooring by Harlander et al. (2009) and Ridderinkhof et al. (2010). This is also 378 consistent with the frequency of occurrence of Mozambique Channel Rings obtained by Halo et al. 379 (2014) from altimetry and two ocean models.

380 The effect of eddies on the seafloor may be direct: as in the Gulf of Cadiz, by generating sub-circular 381 depressions (García et al., 2016), and in the NW Atlantic Ocean, by generating benthic nepheloid 382 layers (Gardner et al., 2017); or indirect, as shown in the present study. Eddies can influence the 383 deep circulation and induce periods of strong bottom currents that may erode the seafloor, winnow 384 fine-grained sediment or generate furrows and large bedforms. Gardner et al. (2017) observed 385 benthic storms (i.e. events of strong currents capable of eroding the seafloor and generating benthic 386 nepheloid layers) in areas with high sea-surface eddy kinetic energy, related to the Gulf Stream or its 387 associated rings. The importance of eddies in controlling deep-sea sedimentation is also supported 388 by a global comparison of contourite distribution and hydrodynamic modelling, which showed that 389 contourites are located in areas with high simulated bottom eddy kinetic energy (Thran et al., 2018).

390 Shanmugam (2016) criticizes the use of the generic term contourite because of its broad sense that 391 covers all the sediment affected by any bottom current, and suggests the use of a classification 392 according to the different processes that generate the deposits: contourite for geostrophic currents, 393 bottom-current reworked sands for wind-driven bottom currents, tidalite for tide-driven bottom 394 currents, and baroclinite for internal waves or tide-driven baroclinic currents. But in the ocean, 395 different processes are superimposed with different daily, seasonal and interannual frequencies. For 396 instance, geostrophic currents in the Zambezi Valley are modulated in the frequency band of tides 397 and anticyclones. It is very hard or almost impossible to relate a pure oceanographic process to a 398 pure depositional facies. Therefore, we consider that the generic term contourite is appropriate for any sediment affected by bottom currents, although in contrast to the common definition of Rebesco 399 400 et al. (2014) and references therein, bottom currents do not need to be persistent, their velocity may 401 strongly vary, as shown in this study.

402

403 5.3. Implications for source-to-sink studies

404 Mixed contourite-turbidite systems are often characterised by an alternation of contouritic and 405 turbiditic deposits, that result from variations in the dominant sedimentary process (Mulder et al., 406 2008). The Zambezi system is a particular mixed system dominated by erosive processes related to 407 the oceanic circulation. The Zambezi Valley flanks are eroded (V-shaped), and levees are absent in 408 most part of the system. Another particularity of the Zambezi mixed system is the absence of 409 contourite drift-turbidite alternation, as observed in mixed systems of the southeastern Brazilian 410 margin (Viana et al., 1999) or of the South China Sea (Zhu et al., 2010; He et al., 2013). In addition, no 411 typical sediment drifts have been identified associated with the turbidite system, as described for 412 example in Antarctica (Rebesco et al., 2002). At present, the circulation in the Mozambique Channel 413 is probably too intense to allow the formation of large sediment drifts. The seafloor is characterised by erosive features such as furrows and irregular large-scale bedforms, especially west of the 414 415 Zambezi Valley (Breitzke et al., 2017). Lower sediment accumulations west of the Zambezi Valley may

also be related to stronger bottom currents that could prevent or reduce sediment deposition in this area, compared to the area east of the valley where weaker bottom currents would favour sediment accumulation (Figs. 3 and 8). Most of the sediments carried by turbidity currents are probably retransported by bottom currents at all depths, thus little fine-grained sediments would arrive as a gravity flow to the deep part of the basin.

421 Van Sebille et al. (2015) demonstrated that planktonic foraminifera shells could be transported off 422 South Africa hundreds of kilometres before being deposited on the seafloor. They considered for the 423 foraminifera shells a settling velocity of 0.23 cm s⁻¹, that is much higher than the settling velocity of 424 coarse silt (0.1 cm s⁻¹) or fine silt (0.01 cm s⁻¹) (Gibbs et al., 1971). Therefore, the fine-grained 425 sediments could be transported in suspension by the eddies travelling southwards and be finally 426 deposited outside the Mozambique Channel. Zhang et al. (2014) showed that surface-generated 427 mesoscale eddies of the South China Sea can trap and transport sediment in suspension, influencing 428 deep-water sedimentary processes.

429 The Zambezi Valley presents a low sinuosity (Wiles et al., 2017b), in contrast to most of the low-430 latitude submarine channels that are characterised by high sinuosity due to a regular and stable 431 sediment supply, usually composed of fine-grained material (Mulder, 2011; Peakall et al., 2012). This 432 particularity of the Zambezi Valley may be caused by sediment sorting due to bottom currents before 433 the formation of the turbidity current or during its movement. The NAMOC (Northwest Atlantic Mid-434 Ocean Channel) in the Labrador Sea and the Tanzania channel in the Southwest Indian Ocean show 435 similar characteristics to the Zambezi Valley: absence of well-developed aggradational levees, low 436 sinuosity and flat erosive thalwegs (Hesse et al., 1987; Klaucke et al., 1998; Bourget et al., 2008; 437 Wiles et al., 2017b). All these areas are under the influence of strong western boundary currents. For 438 instance, the Eirik and Gloria Drifts are located in close vicinity to the NAMOC turbidite system 439 (Klaucke et al., 1998), evidencing the effect of bottom currents in the area. The slope of North 440 Mozambique-Tanzania is also well known for the interaction of contouritic and turbiditic processes. 441 Palermo et al. (2014) interpreted the presence of channel and lobe complexes flanked by unilateral

drift mounds in the Lower Eocene depositional sequence of the Rovuma Basin as the effect of bottom currents that would deviate the fine-grained suspension cloud of the turbidity currents. This process would remove part of the fine-grained sediments from the turbidity current, increasing the grain size composition of the turbidity current, and thus generating low sinuosity channels even at low latitudes.

447

448 **6. Conclusion**

In situ current measurements, obtained from 5 mooring stations in the Zambezi and Tsiribihina
Valleys, and regional hydrodynamic modelling show that the circulation near the seafloor in the
Mozambique Channel is very intense and may have an important impact on deep-sea sedimentation.
The main conclusions of this study are:

453 (1) Measured mean bottom currents in the Zambezi and Tsiribihina Valleys at 3400-4050 m water 454 depth are about 9-15 cm s⁻¹, but bottom currents show a high variability, with periods of intense 455 circulation characterised by current speeds up to 53 cm s⁻¹. The results of the ROMS hydrodynamic 456 model show that bottom currents are accelerated along the V-shaped valley flanks, with velocities 457 similar to the mooring data, and in agreement with the flank erosion observed in seismic profiles. 458 The periods of intense current speed are correlated with a reversal of the current direction and with 459 an increase in temperature. These events seem to be related to the eddy activity, since they present 460 a similar frequency as the anticyclonic eddies (about 7 per year). Moreover, modelling results show 461 that during the identified periods of intense bottom currents, an anticyclonic ring was present between the Mozambican slope and the centre of the Mozambique Channel. The anticyclone may 462 463 induce a reduction of the northward transport of the Mozambique Undercurrent along the 464 Mozambican margin. Therefore, the southward transport of North Atlantic Deep Water along the 465 eastern part of the Mozambique Channel could be enhanced, deepening the interface between the North Atlantic Deep Water and the Antarctic Bottom Water, and generating increased bottom 466 467 currents and temperature at the mooring sites.

468 (2) Multibeam bathymetry and seismic reflection data show that the Zambezi turbidite system is 469 mainly dominated by erosive processes: the Zambezi Valley flanks are eroded and covered in some 470 areas by contouritic sand. Moreover, levees are absent in most of the system, and large zones with furrows and large bedforms are found in the vicinity of the turbidite system. The morphological 471 472 characteristics of the Zambezi Valley (low sinuosity, absence of levees and a flat erosive U-shaped 473 thalweg) are not typical of low latitude systems, which are usually mud-rich systems. The strong 474 bottom currents present in the Mozambique Channel may transport away most of the fine-grained 475 sediment carried in suspension by the turbidity currents, generating coarser and probably better 476 sorted turbidity currents.

477

478 Acknowledgments

479 We thank the Captains, crews and onboard scientific teams of the PTOLEMEE, PAMELA-MOZ01 and 480 PAMELA-MOZ02 surveys onboard the R/V L'Atalante, as well as the PAMELA-MOZ04 survey onboard 481 the R/V Pourquoi pas? and the PAMELA-MOZ08 survey onboard the R/V Antea. The oceanographic 482 surveys PTOLEMEE, PAMELA-MOZ01, PAMELA-MOZ02, PAMELA-MOZ04 and PAMELA-MOZ08, as 483 well as Elda Miramontes' Post-Doctoral fellowship and Ruth Fierens' PhD are co-funded by TOTAL 484 and IFREMER as part of the PAMELA (PAssive Margin Exploration Laboratories) scientific project. The 485 PAMELA project is a scientific project led by Ifremer and TOTAL in collaboration with Université de 486 Bretagne Occidentale, Université Rennes 1, Université Pierre and Marie Curie, CNRS and IFPEN. We 487 also thank Venkatarathnam Kolla, three anonymous reviewers and the Editor-in-Chief Michele 488 Rebesco for their constructive comments, which significantly improved the manuscript.

489

490 References

Bahr, A., Jiménez-Espejo, F.J., Kolasinac, N., Grunert, P., Hernández-Molina, F.J., Röhl, U., Voelker,
A.H.L., Escutia, C., Stow, D.A.V., Hodell, D., Alvarez-Zarikian, C.A., 2014. Deciphering bottom
current velocity and paleoclimate signals from contourite deposits in the Gulf of Cádiz during the

- 494 last 140 kyr: An inorganic geochemical approach. Geochemistry, Geophysics, Geosystems 15(8),
 495 3145-3160.
- Beal, L.M., and H.L. Bryden, 1997. Observations of an Agulhas undercurrent, Deep Sea Research, 44,
 1715–1724.
- 498 Bourget, J., Zaragosi, S., Garlan, T., Gabelotaud, I., Guyomard, P., Dennielou, B., Ellouz-Zimmermann,
- N., Schneider, J.L., the FanIndien 2006 survey crew, 2008. Discovery of a giant deep-sea valley in
 the Indian Ocean, off eastern Africa: The Tanzania channel. Marine Geology 255(3), 179-185.
- 501 Breitzke, M., Wiles, E., Krocker, R., Watkeys, M.K., Jokat, W., 2017. Seafloor morphology in the 502 Mozambique Channel: evidence for long-term persistent bottom-current flow and deep-reaching 503 eddy activity. Marine Geophysical Research 38(3), 241-269.
- 504 Calvès, G., Toucanne, S., Jouet, G., Charrier, S., Thereau, E., Etoubleau, J., Marsset, T., Droz, L., Bez,
- 505 M., Abreu, V., Jorry, S., Mulder, T., Lericolais, G., 2013. Inferring denudation variations from the 506 sediment record; an example of the last glacial cycle record of the Golo Basin and watershed, East 507 Corsica, western Mediterranean sea. Basin Research, 25(2), 197-218.
- Castelino, J.A., Reichert, C., Jokat, W., 2017. Response of Cenozoic turbidite system to tectonic
 activity and sea-level change off the Zambezi Delta. Mar Geophys Res. doi:10.1007/s11001-0179305-8.
- Counts, J. W., Jorry, S. J., Leroux, E., Miramontes, E., Jouet, G., 2018. Sedimentation adjacent to 523
 atolls and volcano-cored carbonate platforms in the Mozambique Channel (SW Indian Ocean). 524
 Marine Geology 404, 41–59.
- Courgeon, S., Jorry, S.J., Camoin, G.F., BouDagher-Fadel, M.K., Jouet, G., Révillon, S., Bachèlery, P.,
 Pelleter, E., Borgomano, J., Poli, E., Droxler, A.W., 2016. Growth and demise of Cenozoic isolated
 carbonate platforms: New insights from the Mozambique Channel seamounts (SW Indian Ocean).
 Marine Geology 380, 90-105.

- Covault, J.A., Romans, B.W., Graham, S.A., Fildani, A., Hilley, G.E., 2011. Terrestrial source to deepsea sink sediment budgets at high and low sea levels: insights from tectonically active southern
 California. Geology 39, 619–622.
- 521 de Ruijter, W.P.M., Ridderinkhof, H., Lutjeharms, J.R.E., Schouten, M.W., Veth, C., 2002. Observations
- of the flow in the Mozambique Channel. Geophysical Research Letters 29(10),
 http://dx.doi.org/10.1029/2001GL013714.
- Debreu, L., Marchesiello, P., Penven, P., Cambon, G., 2012. Two-way nesting in split-explicit ocean
 models: algorithms, implementation and validation, Ocean Model. 49-50, 1-21.
- 526 DiMarco, S.F., Chapman, P., Nowlin, W.D. Jr, Hacker, P., Donohue, K., Luther, M., Johnson and G.C.,
- 527 Toole, J., 2002. Volume transport and property distributions of the Mozambique Channel. Deep-
- 528 Sea Res II (Topical Studies in Oceanography), 49, 1481–1511.
- Donohue, K.A., Firing, E., Beal, L., 2000. Comparison of three velocity sections of the Agulhas Current
 and Agulhas Undercurrent. Journal of Geophysical Research: Oceans, 105(C12), 28585-28593.
- 531 Droz, L., Mougenot, D., 1987. Mozambique Upper Fan: Origin of depositional units. AAPG Bulletin 71,
 532 1355–1365.
- Fierens, R., Droz, L., Toucanne, S., Jorry, S., Raisson, F., 2017. Plio-Quaternary sedimentation in the
 Mozambique Channel and in the Zambezi Fan. In EGU General Assembly Conference Abstracts,
 19, 7520.
- 536 Fierens, R., Droz, L., Toucanne, S., Raisson, F., Jouet, G., Babonneau, N., Landurain, S., Jorry, S.J.,
- 537 accepted. Subsurface geomorphology of the Zambezi turbidite system from new bathymetric and
- 538 sub-bottom profiler data. Geomorphology.
- Flemming, B.W. and Kudrass, H., 2018. Large dunes on the outer shelf off the Zambezi Delta,
 Mozambique: evidence for the existence of a Mozambique Current. Geo-Marine Letters, 38, 95–
 105.

- 542 García, M., Hernández-Molina, F.J., Alonso, B., Vázquez, J.T., Ercilla, G., Llave, E., Casas, D., 2016.
 543 Erosive sub-circular depressions on the Guadalquivir Bank (Gulf of Cadiz): Interaction between
 544 bottom current, mass-wasting and tectonic processes. Marine Geology 378, 5-19.
- 545 Gardner, W.D., Tucholke, B.E., Richardson, M.J., Biscaye, P.E., 2017. Benthic storms, nepheloid layers,
- and linkage with upper ocean dynamics in the western North Atlantic. Marine Geology 385, 304-327.
- 548 Gibbs, R.J., Matthews, M.D., Link, D.A., 1971. The relationship between sphere size and settling 549 velocity. Journal of sedimentary research 41(7), 7-18.
- 550 Giraudeau, J., Christensen, B.A., Hermelin, O., Lange, C.B., Motoyama, I., Shipboard Scientific Party,
- 551 1998. Biostratigraphic age models and sedimentation rates along the southwest African margin.
- In: Proceedings of the Ocean Drilling Program Initial Reports, (Eds. G. Wefer, W.H. Berger, C.
 Richter), 175, pp. 543-546.
- 554 Gordon, A.L., 1986. Inter-ocean exchange of thermocline water. Geophysical Research Letters 91, 555 5037–5046.
- Halo, I., Backeberg, B., Penven, P., Ansorge, I., Reason, C., Ullgren, J.E., 2014. Eddy properties in the
 Mozambique Channel: A comparison between observations and two numerical ocean circulation
- 558 models. Deep Sea Research Part II: Topical Studies in Oceanography 100, 38-53.
- Harlander, U., Ridderinkhof, H., Schouten, M. W., De Ruijter, W. P. M., 2009. Long-term observations
 of transport, eddies, and Rossby waves in the Mozambique Channel. Journal of Geophysical
 Research: Oceans 114(C2).
- He, Y., Xie, X., Kneller, B. C., Wang, Z., Li, X., 2013. Architecture and controlling factors of canyon fills
 on the shelf margin in the Qiongdongnan Basin, northern South China Sea. Marine and Petroleum
 Geology 41, 264-276.
- Helland-Hansen, W., Sømme, T.O., Martinsen, O.J., Lunt, I., Thurmond, J., 2016. Deciphering earth's
 natural hourglasses: perspectives on source-to-sink analysis. Journal of Sedimentary Research
 86(9), 1008-1033.

- Hernández-Molina, F. J., Soto, M., Piola, A. R., Tomasini, J., Preu, B., Thompson, P., Badalini, G.,
 Creaser, A., Violante, R.A., Morales, E., Paterlini, M., De Santa Ana, H., 2016. A contourite
 depositional system along the Uruguayan continental margin: Sedimentary, oceanographic and
 paleoceanographic implications. Marine Geology 378, 333-349.
- 572 Hernández-Molina, F. J., Campbell, S., Badalini, G., Thompson, P., Walker, R., Soto, M., Conti, B., Preu,
- 573 B., Thieblemont, A., Hyslop, L., Miramontes, E., Morales, E., 2017. Large bedforms on contourite 574 terraces: Sedimentary and conceptual implications. Geology 46, 27-30.
- Hesse, R., Chough, S.K., Rakofsky, A., 1987. The Northwest Atlantic Mid-Ocean Channel of the
 Labrador Sea. V. sedimentology of a giant deep-sea channel. Canadian Journal of Earth
 Sciences 24(8), 1595-1624.
- 578 Jorry, S., 2014. PTOLEMEE cruise, RV L'Atalante, http://dx.doi.org/10.17600/14000900.

V., Boulle, J., Caline, B., Borgomano, J., 2016. Modern sediments and Pleistocene reefs from
isolated carbonate platforms (Iles Eparses, SW Indian Ocean): A preliminary study. Acta
oecologica, 72, 129–143.

Jorry, S. J., Camoin, G. F., Jouet, G., Le Roy, P., Vella, C., Courgeon, S., Prat, S., Fontanier, C., Paumard,

- 583 Jouet, G., Deville, E., 2015. PAMELA-MOZ04 cruise, RV Pourquoi pas?,
 584 http://dx.doi.org/10.17600/15000700.
- 585 Khripounoff, A., 2017. PAMELA-MOZ08 cruise, RV Antea, http://dx.doi.org/10.17600/17003900.
- Klaucke, I., Hesse, R., Ryan, W.B.F., 1998. Seismic stratigraphy of the Northwest Atlantic Mid-Ocean
 Channel: growth pattern of a mid-ocean channel-levee complex. Marine and Petroleum
 Geology 15(6), 575-585.
- Kolla, V., Eittreim, S., Sullivan, L., Kostecki, J.A., Burckle, L.H., 1980. Current-controlled, abyssal
 microtopography and sedimentation in Mozambique Basin, Southwest Indian Ocean. Marine
 Geology 34, 171–206.
- 592 Lutjeharms, J.R.E., 2006. The Agulhas Current, Vol. 1. Springer-Verlag, Berlin.

- Mahanjane, E.S., 2014. The Davie Fracture Zone and adjacent basins in the offshore Mozambique
 Margin–A new insights for the hydrocarbon potential. Marine and Petroleum Geology 57, 561571.
- 596 Mantyla, A.W., and Reid, J.L., 1995. On the origins of deep and bottom waters of the Indian Ocean.
 597 Journal of Geophysical Research: Oceans 100(C2), 2417-2439.
- 598 Miramontes, E., Jorry, S.J., Jouet, G., Counts, J.W., Courgeon, S., Le Roy, P., Guerin, C., Hernández-
- Molina, F.J., accepted. Deep marine dunes on drowned isolated carbonate terraces (Mozambique
 Channel, SW Indian Ocean). Sedimentology, https://doi.org/10.1111/sed.12572.
- 601 Mulder, T., 2011. Gravity processes and deposits on continental slope, rise and abyssal plains. In:
- Hüneke, H., Mulder, T. (Eds.), Deep-sea Sediments, Developments in Sedimentology, 63. Elsevier,
 Amsterdam, pp. 25–148.
- Mulder, T., Faugères, J.C., Gonthier, E., 2008. Mixed turbidite–contourite systems. In: Rebesco, M.,
 Camerlenghi, A. (Eds.), Contourites. Developments in Sedimentology, 60. Elsevier, Amsterdam, pp.
 435-456.
- 607 Olu, K., 2014. PAMELA-MOZ01 cruise, RV L'Atalante, http://dx.doi.org/10.17600/14001000.
- Palermo, D., Galbiati, M., Famiglietti, M., Marchesini, M., Mezzapesa, D., Fonnesu, F., 2014. Insights
- 609 into a New Super-Giant Gas Field Sedimentology and Reservoir Modeling of the Coral Complex,
- 610 Offshore Northern Mozambique. Offshore Technology Conference Asia, Malaysia: OTC-24907-MS,
- 611 1-8.
- Peakall, J., Kane, I.A., Masson, D.G., Keevil, G., McCaffrey, W.D., Corney, R., 2012. Global (latitudinal)
 variation in submarine channel sinuosity. Geology 40, 11–14.
- Pujos, A. (1988). Spatio-temporal distribution of some Quaternary coccoliths. Oceanologica Acta, 11,
 615 65-77.
- Quartly, G.D., de Cuevas, B.A. and Coward, A.C., 2013. Mozambique Channel eddies in GCMs: a
 question of resolution and slippage. Ocean Modelling, 63, 56–67.

Reale, V., and Monechi, S., 2005. Distribution of the calcareous nannofossil Reticulofenestra asanoi
within the Early-Middle Pleistocene transition in the Mediterranean Sea and Atlantic Ocean:
correlation with magneto-and oxygen isotope stratigraphy. Geological Society, London, Special
Publications, 247, 117-130.

622 Rebesco, M., Pudsey, C., Canals, M., Camerlenghi, A., Barker, P., Estrada, F., Giorgetti, A., 2002.

623 Sediment drift and deep-sea channel systems, Antarctic Peninsula Pacific Margin. In: Stow, D.A.V.,

624 Pudsey, C.J., Howe, J.A., Faugères, J.C., Viana, A.R. (Eds.), Deepwater Contourite Systems: Modern

Drifts and Ancient Series, Seismic and Sedimentary Characteristics. Geological Society, London,
Memoirs, 22, pp. 353–371.

Rebesco, M., Hernández-Molina, F.J., Van Rooij, D.,Wåhlin, A., 2014. Contourites and associated
 sediments controlled by deep-water circulation processes: State-of-the-art and future
 considerations. Marine Geology 352, 111-154.

630 Reimer, P.J., Bard, E., Bayliss, A., Beck, J.W., Blackwell, P.G., Ramsey, C.B., Buck, C.E., Cheng, H.,

631 Edwards, R.L., Friedrich, M., Grootes, P.M., Guilderson, T.P., Haflidason, H., Hajdas, I., Hatte, C.,

Heaton, T.J., Hoffmann, D.L., Hogg, A.G., Hughen, K.A., Kaiser, K.F., Kromer, B., Manning, S.W.,

633 Niu, M., Reimer, R.W., Richards, D.A., Scott, E.M., Southon, J.R., Staff, R.A., Turney, C.S.M., van der

Plicht, J., 2013. IntCal13 and Marine13 radiocarbon age calibration curves 0–50,000 years cal BP.
Radiocarbon 55, 1869–1887.

Ridderinkhof, H., van der Werf, P.M., Ullgren, J.E., van Aken, H.M., van Leeuwen, P.J., de Ruijter,
W.P.M., 2010. Seasonal and interannual variability in the Mozambique Channel from moored
current observations. Journal of Geophysical Research: Oceans 115(C6),
http://dx.doi.org/10.1029/2009JC005619.

640 Robin, C., Droz, L., 2014. PAMELA-MOZO2 cruise, RV L'Atalante,
641 http://dx.doi.org/10.17600/14001100.

Rodríguez-Tovar, F.J., Hernández-Molina, F.J., 2018. Ichnological analysis of contourites: Past, present
and future. Earth-science reviews, 28-41.

Romans, B.W., Castelltort, S., Covault, J.A., Fildani, A., Walsh, J.P., 2016. Environmental signal
 propagation in sedimentary systems across timescales. Earth-Science Reviews 153, 7-29.

Sato, T., Kameo, K. and Takayama, T. (1991). Coccolith biostratigraphy of the Arabian Sea. In:
Proceedings of the Ocean Drilling Program. Scientific Results, Oman Margin/Neogene Package:
Covering Leg 117 of the Cruises of the Drilling Vessel JOIDES Resolution, Port Louis, Mauritius, to
Port Louis, Mauritius, Sites 720-731, 19 August 1987-17 October 1987 (Eds. Prell, W.L., Niitsuma,
N., et al.), 117, 37-54.

- Schott, F. A., S.-P. Xie, J. P. McCreary, Jr., 2009. Indian Ocean circulation and climate variability.
 Reviews of Geophysics 47, RG1002.
- Schouten, M.W., de Ruijter, W.P., Van Leeuwen, P.J., Ridderinkhof, H., 2003. Eddies and variability in
 the Mozambique Channel. Deep Sea Research Part II: Topical Studies in Oceanography 50(12-13),
- 6551987-2003.
- Schulz, H., Lückge, A., Emeis, K., Mackensen, A., 2011. Variability of Holocene to Late Pleistocene
 Zambezi riverine sedimentation at the upper continental slope off Mozambique, 15°–21°S. Marine
 Geology 286, 21–34.
- Shanmugam, G., 2016 The Contourite Problem. In: Mazumder, R. (Ed.). Sediment Provenance.
 Elsevier, 2016, pp. 193–253.
- 661 Shchepetkin, A.F., and McWilliams, J.C., 2005. The regional oceanic modeling system (ROMS): a split-662 explicit, free-surface, topography-following-coordinate oceanic model. Ocean Model 9, 347–404.
- Sømme, T.O., Helland-Hansen, W., Martinsen, O.J., Thurmond, J.B., 2009. Relationships between
 morphological and sedimentological parameters in source-to-sink systems: a basis for predicting
 semi-quantitative characteristics in subsurface systems. Basin Research 21, 361-387.
- Swart, N.C., Lutjeharms, J.R.E., Ridderinkhof, H., de Ruijter, W.P.M., 2010. Observed characteristics of
 Mozambique Channel eddies. Journal of Geophysical Research: Oceans 115(C9),
 http://dx.doi.org/10.1029/2009JC005875.

- Thierstein, H.R., Geitzenauer, K., Molfino, B., and Shackleton, N.J. (1977). Global synchroneity of late
 Quaternary coccolith datum levels: validation by oxygen isotopes. Geology, 5, 400-404.
- Thran, A.C., Dutkiewicz, A., Spence, P., Müller, R.D., 2018. Controls on the global distribution of
 contourite drifts: Insights from an eddy-resolving ocean model. Earth and Planetary Science
 Letters 489, 228-240.
- Tew-Kai, E., and Marsac, F., 2009. Patterns of variability of sea surface chlorophyll in the
 Mozambique Channel: a quantitative approach. Journal of Marine Systems 77(1-2), 77-88.
- Ullgren, J.E., van Aken, H.M., Ridderinkhof, H., de Ruijter, W.P.M., 2012. The hydrography of the
 Mozambique Channel from six years of continuous temperature, salinity, and velocity
 observations. Deep Sea Research Part I: Oceanographic Research Papers 69, 36-50.
- van Aken, H.M., Ridderinkhof, H., de Ruijter, W.P.M., 2004. North Atlantic deep water in the southwestern Indian Ocean. Deep-Sea Res. I 51, 755–776.
- van Sebille, E., Scussolini, P., Durgadoo, J.V., Peeters, F.J., Biastoch, A., Weijer, W., Turney, C., Paris,
 C.B., Zahn, R., 2015. Ocean currents generate large footprints in marine palaeoclimate
 proxies. Nature communications 6, 6521.
- 684 Viana, A.R., Almeida, J.W., Machado, L.C., 1999. Different styles of canyon infill related to gravity and
- bottom current processes: Example from the upper slope of the SE Brazilian margin. Publicação
 Sexto Congresso International da Sociedade Brasileira de Geofisica, SBGF 014, 4 pp.
- Walford, H., White, N., Sydow, J., 2005. Solid sediment load history of the Zambezi Delta. Earth
 Planet. Sci. Lett. 238, 49e63. http://dx.doi.org/10.1016/j.epsl.2005.07.014.
- Weatherall, P., Marks, K. M., Jakobsson, M., Schmitt, T., Tani, S., Arndt, J.E., Rovere, M., Chayes, D.,
 Ferrini, V., Wigley, R., 2015. A new digital bathymetric model of the world's oceans, Earth and
 Space Science 2, 331-345.
- Weaver, P.P.E., 1993. High resolution stratigraphy of marine Quaternary sequences. Geological
 Society, London, Special Publications, 70, 137-153.

695	on the Atlantic Overturning Circulation. Journal of Physical Oceanography 29, 2266–2284.
696	Wiles, E., Green, A., Watkeys, M., Jokat, W., 2017a. Zambezi continental margin: compartementalized
697	sediment transfer routes to the abyssal Mozambique Channel. Marine Geophysical Research 38,
698	227–240.
699	Wiles, E., Green, A., Watkeys, M., Jokat, W., 2017b. The Zambezi Channel: a new perspective on
700	submarine channel evolution at low latitudes. Geomorphology 286, 121-132.
701	Zhang, Y., Liu, Z., Zhao, Y., Wang, W., Li, J., Xu, J., 2014. Mesoscale eddies transport deep-sea
702	sediments. Scientific reports 4, 5937.
703	Zhang, W., Hanebuth, T.J.J., Stober, U., 2016. Short-term sediment dynamics on a meso-scale
704	contourite drift (off NW Iberia): Impacts of multi-scale oceanographic processes deduced from the
705	analysis of mooring data and numerical modelling. Marine Geology 378, 81-100.
706	Zhu, M., Graham, S., Pang, X., McHargue, T., 2010. Characteristics of migrating submarine canyons
707	from the middle Miocene to present: implications for paleoceanographic circulation, northern
708	South China Sea. Marine and Petroleum Geology 27(1), 307-319.
709	
710	
711	
712	

Weijer, W., de Ruijter, W.P.M., Dijkstra, H.A., van Leeuwen, P.J., 1999. Impact of Interbasin Exchange

713 714

- 715
- 716
- 717
- 718
- 719

725 FIGURES CAPTIONS

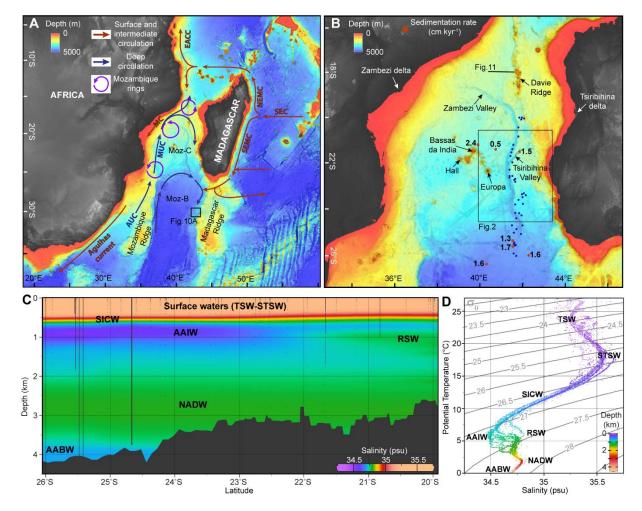
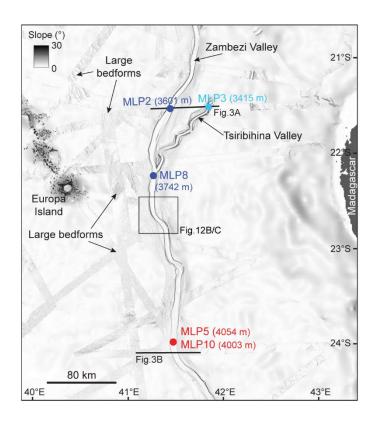


Fig. 1. (A) Bathymetry of the South East Indian Ocean (GEBCO and PAMELA cruises) showing the main
circulation patterns (based on van Aken et al., 2004 and Schott et al., 2009). AUC: Agulhas
Undercurrent; MC: Mozambique Current; MUC: Mozambique Undercurrent; SEC: South Equatorial
Current; NEMC: Northeast Madagascar Current; SEMC: Southeast Madagascar Current; Moz-C:
Mozambique Channel; Moz-B: Mozambique Basin. (B) Zoom of the Mozambique Channel
bathymetry. The blue dots represent the Conductivity Temperature Depth (CTD) profiles used in Fig.

1C. The mean sedimentation rates (cm kyr⁻¹) over the last 248-718 kyr, obtained from the sediment
cores and represented with red stars, are also indicated. (C) Salinity section along the Zambezi Valley
showing the distribution of the main water masses present in the area, based on CTD profiles located
in 1B. (D) Potential temperature-salinity diagram showing the different water masses present in the
Mozambique Channel. σ₀: potential density anomaly (kg m⁻³); TSW: Tropical Surface Water; STSW:
Sub-Tropical Surface Water; SICW: South Indian Central Water; AAIW: Antarctic Intermediate Water;
RSW: Red Sea Water; NADW: North Atlantic Deep Water; AABW: Antarctic Bottom Water.

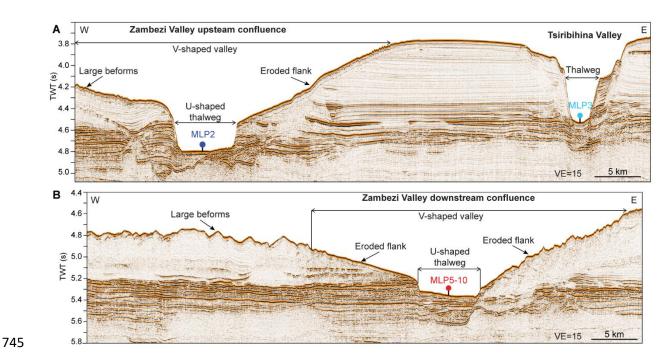
740



741

742 Fig. 2. Slope map obtained from the PAMELA project multibeam bathymetry and GEBCO bathymetry

showing the location (and depth) of the moorings. See location in Fig. 1B.



746 Fig. 3. Multi-channel seismic reflection profiles (A) PTO-SR-785 and PTO-SR-685; (B) MOZ2-SR-13B;

showing the location of the moorings MLP2, MLP3, MLP5 and MLP10. Moorings MLP5 and MLP10 are

projected on the seismic profile since they are located 13 km north of the profile. See location in Fig.

749 2.

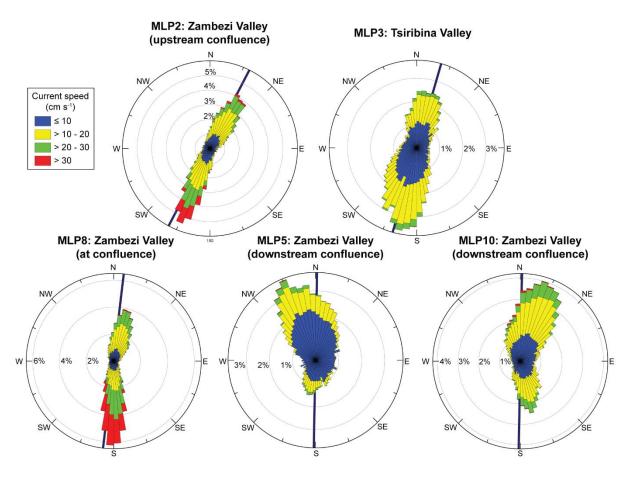
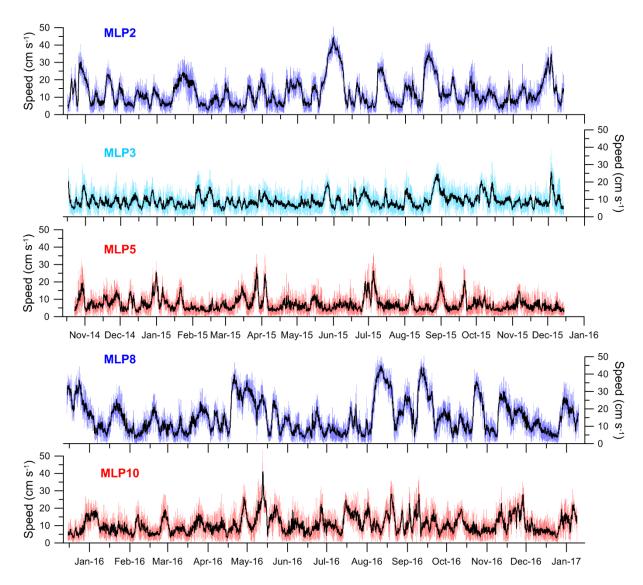
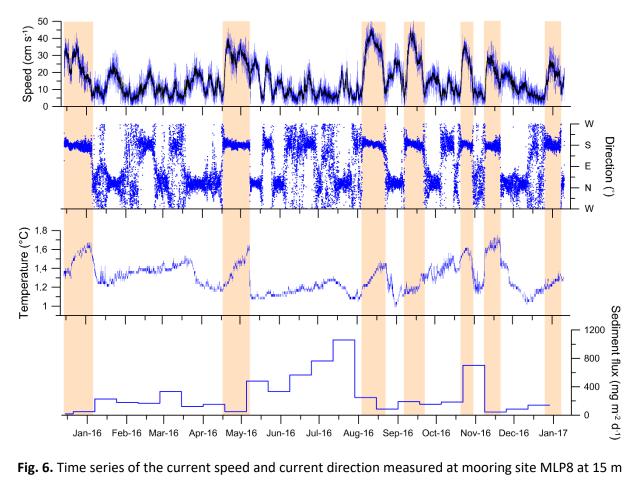


Fig. 4. Rose diagrams of current direction at 15 m above the seafloor at mooring sites MLP2, MLP3,
MLP5, MLP8 and MLP10. The colours represent the current speed and the dark blue lines the
orientation of the valley axis at the mooring sites. See Fig. 2 for mooring location.



756 Fig. 5. Time series of the current speed at 15 m above the seafloor at mooring sites MLP2, MLP3,

757 MLP5, MLP8 and MLP10. See Fig. 2 for mooring location and colour codes.



above the seafloor, temperature measured at the same mooring at 30 m above the seafloor, and sediment flux from a sediment trap located at 40 m above the seafloor. See Fig. 2 for mooring location.

758

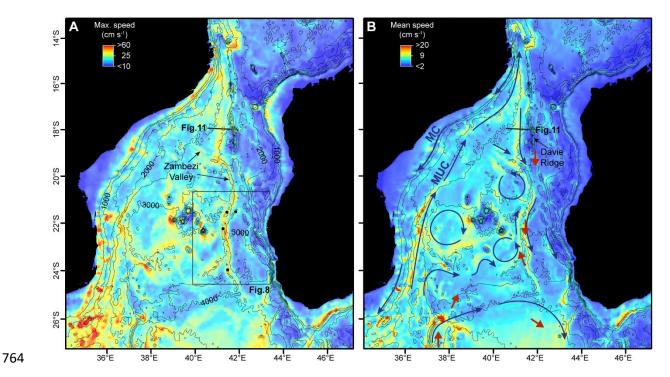


Fig. 7. Bottom circulation in the Mozambique Channel simulated from 1993 to 2014 with the Regional Ocean Modelling System (ROMS) model: (A) Maximum speed. The black dots indicate the location of the mooring sites; (B) Mean speed. The schematic arrows represent the mean bottom current directions obtained from the hydrodynamic model. Depth contours are shown every 500 m. MC: Mozambique Current; MUC: Mozambique Undercurrent. The red arrows represent the current direction inferred from seafloor photographs by Kolla et al. (1980).

772

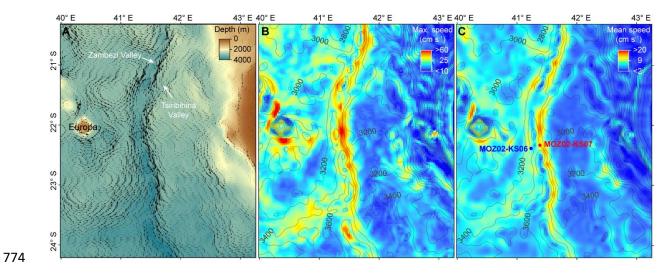


Fig. 8. Zoom of the simulated bottom circulation at the Zambezi turbidite system: (A) Bathymetry and
vectors of the mean bottom current velocity. The arrow size is proportional to the speed and the
orientation to the current direction; (B) Maximum speed; (C) Mean speed. Contours of the model
bathymetry are shown every 200 m. See Fig. 7 for location.

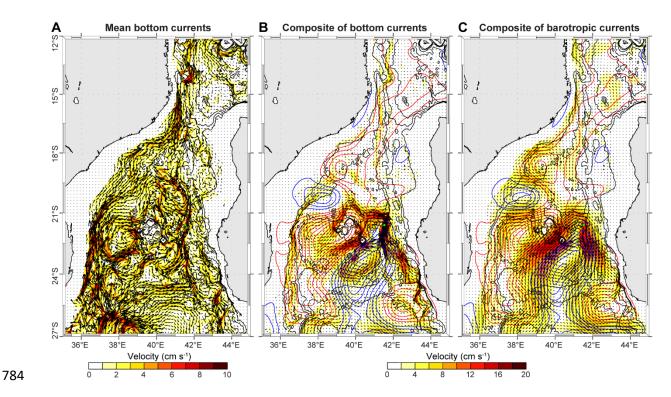


Fig. 9. (A) Mean bottom currents obtained from the ROMS model for the period 1993-2014. (B) 785 786 Composite of bottom currents obtained from the periods during which bottom currents at the mooring site MLP2 (indicated with a green dot) are above 25 cm s⁻¹, and composite of the Sea Level 787 788 Anomaly (SLA) during these periods of time (red and blue contours). SLA contours (red and blue lines) for the same period of time are indicated every 1 cm. The blue contours indicate cyclones 789 790 (SLA<0) and the red contours anticyclones (SLA>0). (C) Composite of barotropic currents (vertical 791 average of the currents) during the same period of time as (B). SLA is also indicated. Bathymetric 792 contours are indicated every 1000 m.

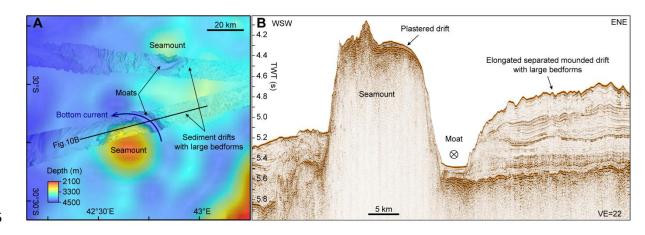


Fig. 10. Moats and sediment drifts related to seamounts near the Madagascar Ridge. (A) Bathymetric
 map (Gebco 2008 and PAMELA multibeam bathymetric data). See Fig. 1A for location. (B) Multi channel seismic reflection profile MOZ2-SR-21B (location in A).



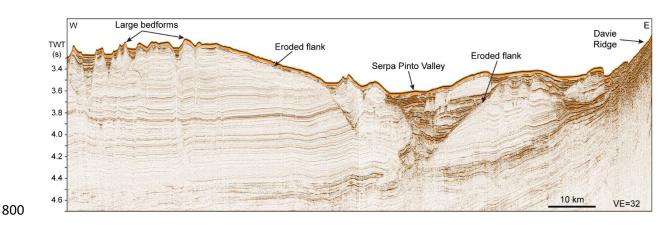


Fig. 11. Multi-channel seismic reflection profile MOZ4-SR-024 showing current-related features such
as large bedforms and erosional surfaces in the vicinity of the Serpa Pinto Valley. See Fig. 7 for
location.

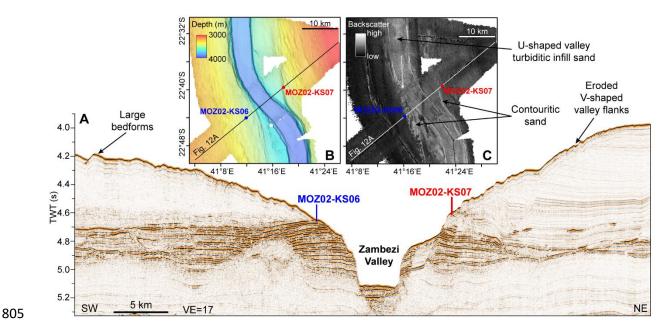


Fig. 12. Location of cores MOZ02-KS06 and MOZ02-KS07 on (A) multi-channel seismic reflection
profile PTO-SR-002, (B) multibeam bathymetry and (C) backscatter image of the Zambezi Valley,
showing high backscatter at the core sites. See Fig. 2 for location of B and C.

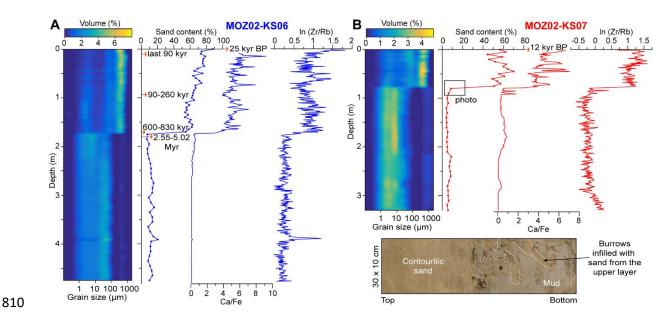


Fig. 13. Grain size distribution, sand content, XRF Ca/Fe ratio and XRF nepierian logarithm of the
Zr/Rb ratio of cores (A) MOZ02-KS06 and (B) MOZ02-KS07. The ages shown with red arrows were
obtained from radiocarbon dating and from nannofossil assemblages. The photo shows in real colour
the mud to contouritic sand transition in core MOZ02-KS07. See Fig. 12 for core location.

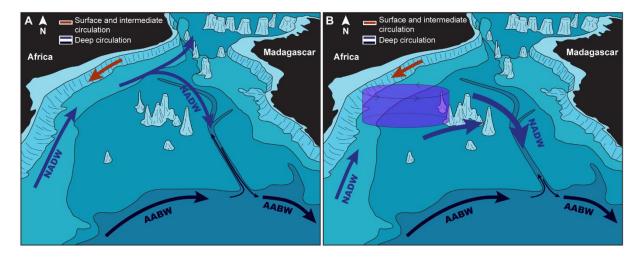




Fig. 14. 3D sketch of the circulation in the Mozambique Channel. (A) Common circulation pattern with part of the North Atlantic Deep Water (NADW) flowing northwards along the Mozambican margin as part of the Mozambique Undercurrent, and part flowing back southwards along the eastern part of the basin. (B) Circulation pattern when an anticyclonic eddy is located between the Mozambican slope and the group of islands and seamounts in the centre of the Mozambique Channel, resulting in the intensification of the southward NADW transport, and deepening of the NADW and the Antarctic Bottom Water (AABW) interface.