

# Oceanic versus continental influences over the last 7 kyrs from a mid-shelf record in the northern Bay of Biscay (NE Atlantic)

Aurélie Pénaud, Axelle Ganne, Frédérique Eynaud, Clément Lambert, Pierre-Olivier Coste, Maïwen Herlédan, Muriel Vidal, Jérôme Goslin, Pierre Stéphan, Guillaume Charria, et al.

#### ▶ To cite this version:

Aurélie Pénaud, Axelle Ganne, Frédérique Eynaud, Clément Lambert, Pierre-Olivier Coste, et al.. Oceanic versus continental influences over the last 7 kyrs from a mid-shelf record in the northern Bay of Biscay (NE Atlantic). Quaternary Science Reviews, 2020, 229, pp.106135. 10.1016/j.quascirev.2019.106135. hal-02895508

#### HAL Id: hal-02895508

https://hal.science/hal-02895508

Submitted on 21 Jul 2022

**HAL** is a multi-disciplinary open access archive for the deposit and dissemination of scientific research documents, whether they are published or not. The documents may come from teaching and research institutions in France or abroad, or from public or private research centers. L'archive ouverte pluridisciplinaire **HAL**, est destinée au dépôt et à la diffusion de documents scientifiques de niveau recherche, publiés ou non, émanant des établissements d'enseignement et de recherche français ou étrangers, des laboratoires publics ou privés.



1	Oceanic versus continental influences over the last 7 kyrs from a find-shell
2	record in the northern Bay of Biscay (NE Atlantic)
3	
4	Penaud A. <sup>(a)</sup> , Ganne A. <sup>(a)</sup> , Eynaud F. <sup>(b)</sup> , Lambert C. <sup>(c)</sup> , Coste P.O. <sup>(a)</sup> , Herlédan M. <sup>(a)</sup> ,
5	Vidal M. <sup>(a)</sup> , Goslin J. <sup>(d)</sup> , Stéphan P. <sup>(e)</sup> , Charria G. <sup>(f)</sup> , Pailler Y. <sup>(g)</sup> , Durand M. <sup>(h)</sup> , Zumaque
6	J. (i), Mojtahid M. (h)
7	
8	(a) Univ Brest (UBO), CNRS, UMR 6538 Laboratoire Géosciences Océan (LGO), F-
9	29280 Plouzané, France
10	(b) Univ Bordeaux, CNRS, UMR 5805 Environnements et Paléoenvironnements
11	Océaniques et Continentaux (EPOC), F-33405 Talence, France
12	(c) Univ Vannes (UBS), UMR 6538 Laboratoire Géosciences Océan (LGO), F-56000
13	Vannes, France
14	(d) Ifremer, Géosciences Marines, Centre de Bretagne. ZI Pointe du diable, CS 10070, F-
15	29280 Plouzané, France
16	(e) Univ Brest, CNRS, UMR 6554 Littoral Environnement Télédétection Géomatique
17	(LETG) Brest, F-29280 Plouzané, France
18	(f) Ifremer, Univ Brest, CNRS, IRD, UMR6523 Laboratoire d'Océanographie Physique
19	et Spatiale (LOPS), F-29280 Plouzané, France
20	(g) Inrap, UMR 8215 Trajectoires, IUEM, F-29280 Plouzané, France
21	(h) LPG-BIAF UMR-CNRS 6112, UNIV Angers, UNIV Nantes, CNRS, UFR Sciences, 2
22	bd Lavoisier, F-49045 Angers, France
23	(i) Geotop Université du Québec à Montréal, Montréal, Canada
24	
25	*Corresponding author. Tel.: +33-298-498-741; fax: +33-298-498-760.
26	E-mail address: aurelie.penaud@univ-brest.fr.
27	

#### **Abstract**

28

29 We discuss paleoenvironments of north-western France over the last 7 kyrs in terms of: i) long-term changes (relative sea-level rise and boreal summer insolation), ii) rapid climate 30 31 changes (millennial-scale Bond events and multi-decadal regimes of the North Atlantic 32 Oscillation: NAO) and iii) growing human impacts in watersheds. Our study focuses on the 33 CBT-CS11 core, retrieved in the northern Bay of Biscay, with new high-resolution (70 years) 34 palynological data (dinoflagellate cysts and pollen), combined with sedimentological and 35 oxygen stable isotopic records. This multiproxy approach enabled us to gain a better 36 understanding of the influence of varying Middle to Late Holocene climate regimes on 37 marine, coastal and terrestrial ecosystems as well as on human coastal societies. We 38 especially show that the slowdown of the relative sea-level rise, starting at around 5.9 ka BP. 39 led to the stabilization of tidal flats in estuarine environments. Subsequently, increasing river 40 flows to the ocean resulted in a progressive seasonal stratification of the shelf under 41 increasing winter precipitations and establishment of the modern winter thermohaline front at 42 3.3 ka BP. In addition, within the 4–2 ka BP interval, palynological and sedimentological 43 evidence suggests increasing river discharges in north-western France, in a context of a weakened Atlantic subpolar gyre and recurrent negative "NAO-like" conditions. Finally, we 44 45 identified a major transition at around 1.2 ka BP (Early Middle-Ages) that appears to be 46 linked to a period of maximal anthropogenic landscape opening and soil erosion, implying 47 stronger primary productivity in coastal surface waters of the studied region.

48

49

Keywords: Holocene; Vegetation dynamics; Stable isotopes; Atlantic subpolar gyre; Rapid climate changes; Precipitation regimes; Winter horizontal thermohaline front.

#### 1. Introduction

52

53

54

55

56

57

58

59

60

61

62

63

64

65

66

67

68

69

70

71

72

73

74

75

76

77

78

79

80

81

82

83

84

85

Paleoenvironmental studies of the Holocene (i.e., the last 11.7 kyrs) raise questions about environmental changes under mixed natural and anthropogenic forcings. However, in marine sediment archives, it is difficult to discriminate signals induced by natural modes of climate variability, integrating the complexity of atmosphere-ocean-biosphere-cryosphere-lithosphere interactions, from those produced by anthropogenic activities and their impacts on the surrounding watersheds. Studying Holocene sediment archives often requires interdisciplinary studies (e.g., combining geology, geography, geochemistry, paleoecology, archaeology) to unambiguously disentangle natural and human signatures of environmental changes recorded in sediments. Over the long-term decrease in summer insolation at boreal latitudes that started around 9 kyrs ago (Berger and Loutre, 1991), high-resolution Holocene studies mainly addressed the question of millennial time scale climate shifts (abrupt cooling events in the North Atlantic: Bond et al., 1997, 2001, also referred to as Rapid Climate Changes with a more global-scale perspective including cool poles and dry tropics: e.g., Mayewski et al., 2004). Previous studies suggested the existence of solar-induced cycles of 2,500 years throughout the Holocene (e.g., Debret et al., 2009). Superimposed on the latter, a 1,500-year (e.g., Bond et al., 1997, 2001; Debret et al., 2007, 2009; Wanner et al., 2008; Thornalley et al., 2009; Sorrel et al., 2012) or 1,250-year (Mojtahid et al., 2019) mode of periodicity was identified as having existed over the Middle to Late Holocene and attributed to internal forcings. Uncertainties nonetheless subsist concerning the main drivers of these latter modes and their different impacts according to the investigated area (e.g., Mayewski et al., 2004; Eynaud et al., 2018). Another concern is the impact of human activities on landscapes (deforestation and land use for cultures, pastoralism, living areas and access to terrestrial and/or marine resources; Ruddiman et al., 2016) and, by extension, on near-continent sea-surface water characteristics (e.g., sediment supply or coastal biodiversity) that have increased over the last thousand years and more intensively for 4 kyrs in western France (e.g., Gaudin, 2004; David, 2014). However, producing representative records of local anthropogenic influences can be challenging depending upon where the sedimentary archive is retrieved. For instance, localscale or regional-scale paleo-reconstructions depend on the proximal or distal position of the sediment cores. Furthermore, the anthropogenic signal is less transmitted to offshore depths (hemipelagic sediments) than to proximal sedimentary sinks (e.g., continental lakes, coastal environments or estuarine bays). Yet, as recently shown by the studies of Lambert et al.

(2017) and Ganne et al. (2016) on modern sediments from the Bay of Brest and Loire estuary (western France), respectively, anthropogenic pollen signals (Cerealia around 1%) suffer from an over-representation of arboreal pollen grains relative to the actual vegetation cover on the watersheds. Along the western European margin, it is therefore critical to select archives mitigating the proximity of continental sources with non-biased sedimentary records. To that end, the northern shelf of the Bay of Biscay (around 100 m water depth), located in a transitional domain, appears ideal for investigating Holocene rapid and long-term paleoenvironmental changes with a combined land-sea approach (Naughton et al., 2007; Mojtahid et al., 2019). In this study, we investigate the CBT-CS11 core, retrieved in the northern part of the Bay of Biscay (BoBy; northern part of the Grande Vasière mid-shelf sediment patch). Mojtahid et al. (2019) recently published their results on benthic foraminiferal content, benthic oxygen and carbon stable isotopes on epibenthic species Cibicides refulgens, grain-size analyses and XRF data. Their stable oxygen isotope measurements on C. refulgens showed a significant shift around 3.5–2.5 ka BP, which they interpreted as resulting from the onset of the modern winter thermohaline front. Here, we present new and complementary high-resolution records of dinoflagellate cyst data, pollen assemblages and benthic foraminiferal stable isotopic data on Ammonia falsobeccarii. By combining our dataset with previously published geochemical and sedimentological data from the CBT-CS11 core, and other sediment archives from the BoBy and North Atlantic basin, our Holocene study aims to: i) document the hydrographical changes on the BoBy shelf together with vegetation changes in north-western France watersheds, and ii) place those changes in the complex paleoceanographic and paleoclimatic context of the North Atlantic basin. This approach allows us to suggest synoptic mechanisms explaining the main drivers for precipitation and flood regimes over the last 7 kyrs in the studied region. Ultimately, our results will help the archaeological community integrate climate forcings into the framework of settlements and withdrawals from ancient coastal sites in the region since the Neolithic period.

86

87

88

89

90

91

92

93

94

95

96

97

98

99

100

101

102

103

104

105

106

107

108

109

110

111

112

# 2. Environmental context of the Bay of Biscay

# 2.1. The hydrographic pattern

114

115

142

116 The Bay of Biscay (BoBy) is an open oceanic basin in the north-eastern Atlantic Ocean, 117 fringed by the Spanish and French coasts (Figure 1). Today, seasonal atmospheric dynamics 118 (Isemerand Hasse, 1985; Pingree and Le Cann, 1989) and high river discharges (e.g., Lazure 119 and Jégou, 1998; Lazure et al., 2008; Ferrer et al., 2009) lead to a complex system of coastal 120 currents where residual shelf currents mainly depend on wind driven, tidally induced and 121 density driven flows (e.g., Vincent and Kurc, 1969; Pingree and Le Cann, 1989; 122 Koutsikopoulos and Le Cann, 1996; Castaing et al., 1999). 123 More precisely, the circulation of the BoBy shelf can be schematized as follows (Charria et 124 al., 2013; Figure 1b): in winter (October to March), a SW-dominant wind regime forces a SE 125 to NW shelf current (with more intense currents from October to December) while, in 126 summer (April to September), dominant winds from the NW sector force a NW to SE shelf 127 current (with greater shelf currents from July to September). From mid-autumn to early spring 128 (thus including winter as a whole), intense river flows associated with sustained wind activity 129 maintain this region under the influence of the northward plumes of the Gironde and Loire 130 rivers along the coast, with relatively low salinities between the coast and the 100 m isobath, 131 at around 20-40 km from the coast. Freshwater discharges from the main rivers (Loire, 132 Gironde, Vilaine and Adour; annual mean flow around 4,200 m<sup>3</sup>/s) in surface layers thus 133 induce steep density gradients driving a poleward circulation (about 10 cm/s) modulated by 134 wind forcing (Lazure and Jégou, 1998; Lazure et al., 2008). 135 An along-slope seasonal current, occurring between the autumn and winter, is also 136 characterized by cyclonic circulation (Pingree and Le Cann, 1989) and an intensified 137 poleward surface flow (Iberian Poleward Current, IPC; Figure 1b). This warm and saline 138 current (Frouin et al., 1990; Pingree and Le Cann, 1992a,b; Solabarrieta et al., 2014) can 139 extend up to the Armorican upper slopes (western France; Le Cann and Serpette, 2009; 140 Garcia-Soto and Pingree, 2012). 141

#### 2.2. Precipitation, river discharges, winter thermohaline front

143

171

144 The coastal environments of north-western Europe are connected to the main Atlantic 145 atmospheric regimes (e.g., North Atlantic Oscillation, NAO; East Atlantic pattern, EA). In 146 Brittany, these weather regimes and North Atlantic Sea Surface Temperatures (SSTs), are the 147 main mechanisms that drive the oceanic-rainfall regime, i.e., precipitation patterns and related 148 river discharges (Tréguer et al., 2014), as well as storminess (van Vliet-Lanoë et al., 2014). 149 During positive NAO modes, northern Europe generally has milder and wetter conditions and 150 has the opposite during negative modes (Hurrell, 1995; Hurrell et al., 2003). Present-day 151 environmental conditions in northern Europe (i.e., continental climate, as well as sea-surface 152 temperature and salinity changes) are thus strongly impacted by the NAO and associated 153 changes in seasonal precipitation and fluvial discharge regimes (Castaing et al., 1999; Charria 154 et al., 2013; Le Boyer et al., 2013; Tréguer et al., 2014). At the Holocene scale, previous 155 studies have discussed the possible role of the "NAO-like" pattern in westerly storm activity within the north-eastern Atlantic area (van Vliet et al., 2014; Goslin et al., 2018, 2019; Pouzet 156 157 et al., 2018) as well as in sea-surface and bottom hydrological conditions in the northern 158 (Zumaque et al., 2017; Durand et al., 2018; Mojtahid et al., 2019) and southern BoBy (Garcia 159 et al., 2013; Mojtahid et al., 2013; Mary et al., 2017). 160 Modelling work suggested that, in winter, the Loire estuarine plume completely covers the 161 Armorican shelf in the BoBy (Lazure and Jégou, 1998). Maximum (/minimum) values of river flows are greater than 1,500 m<sup>3</sup>/s during winter-early spring (/<300 m<sup>3</sup>/s during summer) 162 163 (hydro.eaufrance.fr; Castaing and Allen, 1981). The confluence of marine and fluvial water 164 bodies (turbid plumes; Jouanneau et al., 1999; Lazure and Jégou, 1998), then induces a winter 165 thermohaline front that vertically separates bottom oceanic waters from surface freshwaters (Castaing et al., 1999; Yelekci et al., 2017), and takes over with increasing summer 166 167 temperatures (Puillat et al., 2004). Consequently, a freshwater front also forms horizontally 168 along the 100 m isobaths in the BoBy (dotted line in Figure 1b), which will hereafter be 169 referred to as the "winter horizontal thermohaline front". 170

#### 2.3. The "Grande Vasière" deposit

172

191

173 The winter horizontal thermohaline front limits the offshore diffusion of continental 174 sediments, inducing the concentration of fine fluvial sediments within a massive mud patch 175 (225 km by 40 km long, ~100 m deep; Figure 1b) referred to as the Grande Vasière (GV; Dubrulle et al., 2007). The GV designates the upper part of the Holocene sediment 176 177 accumulation that built up at a rate of 0.1 to 0.2 cm/year (Lesueur et al., 2001) from the 178 sedimentary infilling of the Tertiary substratum during the last marine transgression (Bourillet 179 et al., 2006). Today, the GV deposit represents a seasonal compromise between a winter 180 period of sediment advection fed by fluvial supply, and a period of higher sediment settling 181 under weakened remobilization through wave actions (storminess and distant swell) between 182 April and September (Dubrulle et al., 2007). 183 Sediment grain size is spatially heterogeneous over the GV, with finer sediments brought in 184 by fluvial turbid plumes (Jouanneau et al., 1999; Dubrulle et al., 2007). The Loire River represents the second largest fluvial input volume after the Gironde (0.5–0.6.10<sup>6</sup> t/yr) and 185 186 contributes about 24% of the solid sediment charge entering the whole BoBy (Jouanneau et 187 al., 1999). In the northern part of the bay, the Loire and Vilaine Rivers together represent 95% 188 of the BoBy watersheds. Up to 90% of the nutrient contribution in the northern part of the 189 Armorican shelf comes from the Loire River, Vilaine River and southern Brittany coastal 190 river discharges making smaller secondary contributions (Guillaud et al., 2008).

#### 3. Material and methods

#### 3.1. CBT-CS11 study core and benthic foraminiferal analyses

The CBT-CS11 core (47°46.429'N; 4°25.308'W; 73m depth; 3.96 m long; Figure 1) was retrieved using a Calypso-Genavir corer during the CABTEX cruise (Ifremer) of the R/V *Pourquoi Pas?* in June 2010 (Dussud, 2010). The lithological log of the core, CaCO<sub>3</sub>-free grain-size analyses and XRF data (1 cm resolution) are fully described in Mojtahid et al. (2019), allowing the precise characterization of the deposits through time. Benthic foraminiferal assemblages have also been published in Mojtahid et al. (2019), with stable oxygen and carbon isotopes measured on the epibenthic species *Cibicides refulgens*, which was hand-picked from the 150–250 μm fraction (113 analyses, PSO, Plouzané, Table 2). In this study, we present a new isotopic dataset based on 101 analyses (~3–4 cm spacing; ~74 yr resolution) of *Ammonia falsobeccarii*, also hand-picked in the 150–250 μm and analysed at the PSO (Table 2). The external reproducibility (1σ) on repeated measurements of NBS19 international standard is ±0.04‰ and 0.09‰ for δ<sup>13</sup>C and δ<sup>18</sup>O, respectively.

### 3.2. Palynological analyses

A total of 114 samples (mean spacing of 3 cm between each) allowed us to reconstruct palynological assemblages with an optimal minimum (/mean) resolution of 20 years (/70 years). The same palynological procedure was applied for dinocyst and pollen extraction so as to allow direct comparison between terrestrial (pollen, spores and freshwater microalgae) and marine (dinocysts, other marine microalgae and foraminiferal linings) microfossils on the same palynological slide, thus avoiding chrono-stratigraphical issues. Palynological treatments (EPOC laboratory, Bordeaux University) were conducted on the < 150 µm fraction following the protocol of de Vernal et al. (1999) (Data in Brief).

A minimum of 300 dinocysts and 200 pollen grains were counted per level. In case of overrepresentation of a taxon (here *Lingulodinium machaerophorum* for dinocyst assemblages),

A minimum of 300 dinocysts and 200 pollen grains were counted per level. In case of over-representation of a taxon (here *Lingulodinium machaerophorum* for dinocyst assemblages), counts were prolonged until at least 100 other specimens were found, keeping in mind that the threshold of 100 individuals is required to identify 99% of major species (> 5%) (Fatela and Taborda, 2002). Palynomorph percentages (%) and concentrations (taxa/cm³) were then calculated (Table 2). Palynological taxonomical diversity was quantified by statistical analyses using the "Past version 1.75b" program (Hammer et al., 2001; indexes explained in Harper, 1999) (Table 2). In this study, we also established palynological ratios used for the

discussion of the main results (briefly detailed in Table 2) based on statistical analyses and described in Data in Brief.

225226

227

228

229

230

231

232

233

234

235

236

237

238

239

240

241

242

243

244

245

224

#### 3.3. Radiocarbon dates

By adding four more AMS-<sup>14</sup>C dates (three on lamellibranches and one on Turritella communis) to those from the study of Mojtahid et al. (2019), we were able to build a robust chrono-stratigraphy based on 25 dates; six dates being excluded from the final age model (Table 1, Figure 2a). All dates were calibrated (Table 1) with Calib 7.1 software, using the calibration curve IntCal13 (Stuiver and Reimer, 1993; Reimer et al., 2013), considering a reservoir age of -324 years to radiocarbon dates (age reservoir for western Brittany, Sein Island, Mangerud et al., 2006). The age model was then established using the *Bchron* package in R version 3.5.1 (Figure 2b), allowing the reconstruction of the last 7 kyrs with mean sedimentation rates of 74 cm/kyr from the base of the core to 5.5 ka BP, 33 cm/kyr from 5 to 1.8 ka BP, and 72 cm/kyr from 1.8 ka BP to the top of the core (Figure 2a). The top of the core is assumed to have been reworked because of chronological issues (Mojtahid et al., 2019; Figure 2a). Also, in this study, three pollen grains of Zea mays were observed at 44, 47 and 54 cm. Around the BoBy, maize cultivation began in northern Spain and France in the 17<sup>th</sup> century (Tenaillon and Charcosset, 2011), before really taking off in 1950. Thus, the rare grains observed in marine cores tend rather to be from the post-1950 period. Even though our numerous dates could support extrapolation to the top of the core, as a precaution, only data up to 60 cm (0.5 ka BP in age) will be discussed in this manuscript.

# 4. Palynological results and their associated interpretation

The description of palynological results led us to consider three main limits (A, B and C; introduced in Figure 3), as well as five palynozones (CBT 1 to CBT 5; shown in Figure 4 only). These boundaries/zones were established based on pollen and dinocyst observations in terms of both concentrations and percentages. In the following discussion, only limits A to C will be placed on Figures 5 to 10 to maintain the same scope as in the result section of this manuscript. Raw data are available in Data in Brief with a full description of the multivariate analyses conducted on pollen and dinocyst communities with other environmental variables.

#### 4.1. Dinoflagellate cysts

a. Diversity and concentrations

Thirty-nine different dinocyst taxa were identified in the whole core, with a mean species richness (Figure 3a) of 18 different taxa per slide. From the base of the core to limit A (296 cm), species richness was higher than the dataset average, then diversity was lower than average up to limit C (110 cm) and then continuously increased towards the top of the core (Figure 3a). The evolution of the diversity (Margalef index; Figure 3a) was anti-correlated with the trend of *Lingulodinium machaerophorum* percentages, which were higher between limits A and C, with the lowest diversity being recorded on both sides of limit B (200 cm) between 217 and 163 cm (yellow band on Figure 3) when *L. machaerophorum* percentages (Figure 3a) as well as concentrations and fluxes (Figure 3b) were the highest.

Total dinocyst concentrations (Figure 3b; as well as the dominance index: Figure 3a) were mainly influenced by *L. machaerophorum* occurrences and ranged between 450 and 10,500

Total dinocyst concentrations (Figure 3b; as well as the dominance index: Figure 3a) were mainly influenced by *L. machaerophorum* occurrences and ranged between 450 and 10,500 cysts/cm<sup>3</sup>, with mean values of around 3,300 cysts/cm<sup>3</sup>. Therefore, we plotted the concentrations of *L. machaerophorum* against the concentrations of other dinocysts to discriminate the respective parts occupied by this species and by the rest of the community (Figure 3b). Up to limit A, total concentrations of the other dinocysts were higher than *L. machaerophorum* ones. They, then followed a similar pattern between limits A and C, except in the interval "217–163 cm", which was characterized by the highest *L. machaerophorum* concentrations (~4,130 cysts/cm<sup>3</sup>) and fluxes (~140 cysts/cm<sup>2</sup>/yr), while the other cysts did not show any major variations. Finally, from limit C onwards, concentrations of the other dinocysts were highest (~5,000 cysts/cm<sup>3</sup> from 110 cm; Figure 3b).

#### b. Dinocyst assemblages and dinocyst-zones

Overall, dinocyst assemblages were dominated by 10 autotrophic taxa: L. machaerophorum, Spiniferites ramosus (group of S. ramosus and Spiniferites bulloideus), Operculodinium centrocarpum, Spiniferites lazus, cysts of Pentapharsodinium dalei, Spiniferites elongatus, Spiniferites mirabilis, Spiniferites bentorii, Spiniferites delicatus, Spiniferites membranaceus (group of S. membranaceus and Spiniferites belerius), and two heterotrophic taxa including Echinidinium spp. and Selenopemphix quanta (group of S. quanta and Protoperidinium nudum) (Figure 4a). The five dinocyst zones (labelled from CBT 1 to CBT 5; Figure 4a) were related to the fluctuations of major cyst taxa percentages. First zone CBT 1 was characterized by the dominance of S. ramosus, O. centrocarpum, and cysts of P. dalei, revealing decreasing trends in parallel with the progressive rise of L. machaerophorum percentages (Figure 4a). Second zone CBT 2 was marked by a strong increase of L. machaerophorum percentages from around 50 up to 90% at the top of the zone (Figure 4a). S. ramosus, O. centrocarpum and S. elongatus are still abundant and their percentages gradually decreased to the end of the zone. From limit B (CBT 2-CBT 3 transition), L. machaerophorum percentages decrease onwards. S. lazus increased during CBT 3, while oceanic taxa (association O. centrocarpum -S. elongatus) no longer reached values as high as before the L. machaerophorum peak. Zone CBT 4 was characterized by the highest percentages of cysts of *P. dalei* while CBT 5 was marked by maximal values of S. ramosus, although percentages of L. machaerophorum were still significant across both zones.

299

300

302

303

304

305

306

307

308

309

310

311

279

280

281

282

283

284

285

286

287

288

289

290

291

292

293

294

295

296

297

298

### 4.2. Pollen assemblages

#### a. Diversity and concentrations

A total of 70 different pollen taxa were identified in the core as a whole, with a mean species richness (Figure 3c) of 18 different taxa per slide. Species richness was slightly lower than 20 before limit C and reached 20 to 30 taxa per slide immediately after. This increase in diversity was associated with the opening of the landscape (*Quercus* drop; Figure 3c) and the diversification of herbaceous plants. Mean total pollen concentrations were around 2,800 grains/cm<sup>3</sup> (ranging between 500 and 16,400 grains/cm<sup>3</sup>), the highest values being representative of major peaks found between limits A and B, as well as in the top 60 cm. Total pollen concentrations are mainly driven by trees (especially *Quercus*). In addition to the type of vegetation cover, pollen production and river transport are the main factors influencing the concentration of pollen grains. Thus, seasonal synchronization between these

two factors likely leads to much higher pollen fluxes. A disconnection between river inputs and the pollination period should have led to an increase of other palynomorph fluxes at the expense of pollen grains. It is interesting to note that until limit B, pollen concentrations were higher than dinocyst ones (Figure 3d), and after limit B, total percentages of tree pollen declined in parallel with increasing fluxes of *L. machaerophorum* and lower pollen grain fluxes to the shelf. From limit C, the major observations were higher pollen concentrations and fluxes, as well as a diversification driven by grassland taxa.

319320

321

322

323

324

325

326

327

328

329

330

331

332

333

334

335

336

337

312

313

314

315

316

317

318

#### b. Pollen assemblages and pollen-zones

Zone CBT 1 (Figure 4b) was characterized by the dominance of arboreal pollen, mainly Quercus and Corylus, Ulmus, Tilia and Alnus being already present. Zone CBT 2 (Figure 4b) was marked by a slight increase of riparian trees (especially Alnus), Betula, and Corylus, with maximal values of *Alnus* percentages being reached at the end of the zone concomitantly with atypically high percentages of L. machaerophorum. Zone CBT 2 also showed a slight increase of Poaceae as well as the first discrete occurrences of cultivated taxa (i.e., Cerealia, Secale cereale, Fagopyrum at 224-227-230cm). Zone CBT 3 (Figure 4b) was then characterized by a continuous and rather high occurrence of Fagus, while thermophilic trees Ulmus and Tilia progressively faded out. This classic subboreal signature (Morzadec-Kerfourn, 1974) is the expression of the mid-Holocene freshening and increasing winter precipitations induced by the general decreasing summer insolation at 65°N (Naughton et al., 2007). Across Zone CBT 3 (Figure 4b), Corylus and Alnus percentages decreased, with Betula staying stable. Zone CBT 4 (Figure 4b) was marked by the highest values of Poaceae, ruderal plants and Cerealia, while mixed oak forest declined and Fagus nearly disappeared from the record. Pinus significantly increased in zone CBT 5, potentially indicating the appearance of pine forests in the 16th century.

#### 5. Discussion

338

339

340

341

342

343

344

345

346

347

348

349

350

351

352

353

354

355

356

357

358

359

360

361

362

# 5.1. Offshore-nearshore dinocyst communities and the freshwater front in the northern Bay of Biscay

a. Comparing offshore-nearshore dinocyst communities in the northern Bay of Biscay

Dinocyst ecology has been thoroughly described through the progressive development and compilation of Atlases of modern cyst distribution (Rochon et al., 1999; Marret and Zonneveld, 2003; Zoneveld et al., 2013). Nonetheless, there remains a need to better understand the paleohydrological signature of this complex group along onshore-offshore gradients and in the specific case of sediments from stratified, frontal and mixed-water regions (Marret et al., 2004). In order to discuss ecological changes within a marine as opposed to a continental context, we compared dinocyst data from three sediment cores strategically located along a marine (distal or offshore) to coastal (proximal or onshore) transect across the BoBy (Figure 5): i) the full-oceanic MD95-2002 core (2,174 m water depth; Zumaque et al., 2017; Figure 1b) was directly influenced by the North Atlantic Circulation (Frew et al., 2000); ii) the shelf CBT-CS11 core (73 m water depth; this study; Figure 1b) was under mixed oceanic and winter fluvial influences; iii) the coastal "A" core, collected within the Bay of Brest, comes from a shallow macro-estuarine environment (8 m water depth; Lambert et al., 2019; Figure 1b). By including different bathymetric ranges from the same temperate latitudes, we accounted for potential changes in hydrographical and/or stratification conditions that may have resulted from the Holocene relative sea level (RSL) rise under variable climate and/or anthropogenic forcings. To account for the overrepresentation of L. machaerophorum in coastal mudflats, percentages of other cyst taxa were represented for the A and CBT-CS11 cores without considering L. machaerophorum counts in the main dinocyst sum (Figure 5).

363

364

365

366

367

368

369

370

#### b. General observations

Along Brittany's coasts, the understanding of the modern distribution of coastal-oceanic dinocyst communities was initiated by studies such as those of Rossignol (1964, 1969), Reid (1974), Morzadec-Kerfourn (1974, 1977), and Wall et al. (1977), which have been recently complemented by Ganne et al. (2016) and Lambert et al. (2017). Previous studies showed the dinocyst groups of the oceanic zone (>100–150 m water depth, outer-neritic or neritic-oceanic assemblages) to be characterized by *Impagidinium aculeatum*, *O. centrocarpum*, *S. mirabilis*,

and S. elongatus (with S. ramosus and S. bulloideus in addition), with I. aculeatum being restricted solely to full-oceanic waters. In the coastal zone (inner-neritic), the association S. ramosus-S. bulloideus-S. bentorii was shown to be predominant, with S ramosus-S. bulloideus being more specifically characteristic of the whole Iroise Sea (Figure 1b). Finally, the estuarine zone was shown to be characterized by L. machaerophorum until the upper part of the tidal zone (Morzadec-Kerfourn, 1977), which corresponds to this species' tolerance of large drops in salinity and its proliferation in brackish environments (Reid, 1975; Morzadec-Kerfourn, 1977, 1992, 1997). The presence of these ecological groups is shown on Figure 5 by the green colour (A core) to the purple colour (MD95-2002 core) for selected major cyst taxa, making it possible to reveal the main estuarine to full-oceanic taxa found in the studied area. Concerning CBT-CS11 cyst data (shown in pink in Figure 5), there is some evidence for stratified water conditions in a shelf environment subject to both continental and oceanic influences: i) estuarine to coastal quasi-monospecific assemblages of L. machaerophorum, ii) inner-neritic assemblages characterized by the association S. ramosus-S. bulloideus, iii) outerneritic assemblages characterized by the association O. centrocarpum - S. mirabilis - S. elongatus, as well as iv) no full-oceanic Impagidinium-type observations. Offshore (MD95-2002), open-ocean taxa such as *I. aculeatum* (for temperate to subtropical environments) and B. tepikiense (for northern seasonally contrasted Atlantic environments; Rochon et al., 1999; Marret et al., 2004) are dominant while they are absent at mid-shelf depth (core CBT-CS11).

#### 391 <u>c. L. machaerophorum</u>, tracer for freshwater plumes under phosphate deficiency?

At offshore locations (core MD95-2002), *L. machaerophorum* was almost absent during the Holocene (always lower or equal to 2%, except between 4.5 and 2.5 ka BP when it just reached 5% in some periods; Figure 5). This is consistent with the fact that offshore surface conditions are influenced by the general North Atlantic circulation, while the circulation on the continental shelf is influenced by mixed fluvial/tidal currents restricted to the coast. In modern sediments, this taxon formed up to 30% of total cyst assemblages by 100 m water depth but barely reached 5% directly after 150 m water depth in full-oceanic Atlantic associations (Andreieff et al., 1971; Williams, 1971). 90 to 96% of *Lingulodinium polyedrum* resting cysts, i.e., *L. machaerophorum*, were found in surface sediments from north-western France estuaries (Vilaine, Loire, and Bay of Brest; Ters et al., 1968; Morzadec-Kerfourn, 1976, 1977; Ganne et al., 2016; Lambert et al., 2017). A front may thus prevent the offshore dispersion of *L. machaerophorum* outside the region under influence of freshwater plumes (Costoya et al., 2016). This freshwater front may act as a major hydrological barrier

preventing the transfer of fine river-borne material to the slope and the open sea near the 100 m isobath (Yelekci et al., 2017). In shelf sediments (CBT-CS11), the prevalence of the species over neritic to oceanic cyst taxa thus suggests coastal stratified waters are subject to strong continental influence. Additionally, phosphate deficiency in aquatic systems is considered a major nutritional condition required to form L. polyedrum resting cysts, which was deduced from culture experiments dedicated to investigating the sexual reproduction of this bloom-forming and widely distributed dinoflagellate (Figueroa and Bravo, 2005). Interestingly, L. machaerophorum percentages from the Bay of Brest (core A) and South Brittany shelf (core CBT-CS11) showed equivalent patterns with a clear shift at 5.9 ka BP (limit A; Figure 5), most likely corresponding to a marked slowdown in the rates of the RSL rise identified at a regional scale (Morzadec-Kerfourn, 1995; Goslin et al., 2015; Stéphan et al., 2015; Garcia-Artola et al., 2018; Figure 2a). This inflexion of RSL rise-rates likely facilitated the encroachment and development of tidal flats and subsequent saltmarshes along the coasts, thus fostering the development of terrestrial sedimentation (e.g., Joly and Visset, 2009; Menier et al., 2010; Stéphan et al., 2019). The formation of brackish marshes along the estuaries may explain the proliferation of L. machaerophorum cysts. Major occurrences of this species were particularly seen within the 4–2 ka BP interval, both in terms of percentages and concentrations (yellow band on Figure 5). Massive encystments may be attributed to unfavourable conditions (e.g., drops in salinity) in a context of phosphorus deficiency. This hypothesis gains weight when we consider that concentrations of other dinocyst taxa and overall species richness remained low, between 4 and 2 ka BP (Figures 3b and 5).

426427

428

429

430

431

432

433

434

435

436

437

438

405

406

407

408

409

410

411

412

413

414

415

416

417

418

419

420

421

422

423

424

425

#### d. Winter horizontal thermohaline front establishment

O. centrocarpum percentages reached around 40% offshore (core MD95-2002) before 3.3 ka BP (limit B, Figure 5; becoming inversely correlated with increasing S. mirabilis percentages at that time), and around 20% at mid-shelf depth (core CBT-CS11), suggesting a North Atlantic Current (NAC, Figure 1a) origin of this species (Turon, 1984; Rochon et al., 1999; Penaud et al., 2008). The decrease in O. centrocarpum at 3.3 ka BP in both cores may relate to a common hydrographic cause linked to a weaker NAC. Interestingly, while the oceanic O. centrocarpum pattern is similar in both shelf and hemipelagic cores, the oceanic S. mirabilis pattern (second major species in the MD95-2002 core) was not obvious beyond limit B on the shelf. CBT-CS11 was then characterized by rising percentages of S. lazus, followed after limit C by increasing values of cysts of P. dalei, both taxa rarely occurring within the deep-water core MD95-2002 at that time, while being found in the Central Celtic Sea at 118 m depth

(Marret et al., 2004). Along with the influence of the Iroise Sea (especially *S. ramosus*, Morzadec-Kerfourn, 1977), increasing presence of heterotrophic *S. quanta* with cysts of *P. dalei* from 1.2 ka BP (limit C) may indicate the existence of stratified high productivity conditions (Howe et al., 2010). In summary, the winter horizontal thermohaline front may thus be identified at 3.3 ka BP based on the pronounced disconnection of oceanic and shelf waters, the mid-shelf being characterized by enhanced stratification under increasing winter fluvial discharges, with a trophic change at 1.2 ka BP resulting from increasing nutrient bioavailability in surface waters.

447

448

449

451

452

453

454

455

456

457

458

459

460

461

462

463

464

465

466

467

468

469

470

439

440

441

442

443

444

445

446

# 5.2. Atlantic Meridional Overturning Circulation and subpolar gyre dynamics through the Holocene

a. The 5.9 ka BP limit: evidence of strong oceanic re-organization

The north-eastern Atlantic is a key climatic area requiring careful attention, particularly with regard to NAC vigour. This branch of the North Atlantic Sub-Polar Gyre (SPG; Sutton and Allen, 1997) affects the Atlantic Meridional Overturning Circulation (AMOC) by varying poleward heat transport intensity over time (Carton and Hakkinen, 2011). Some recently published data made it possible to synthesize the long-term Holocene trend considering AMOC dynamics (Figure 6). AMOC strength and SST south of Iceland were maximal until 6 ka BP (e.g., Eynaud et al., 2018; Ayache et al., 2018) before slowly decreasing (as shown by the general decline in bottom flow strength: Kissel et al., 2013). This breakdown in North Atlantic dynamics associated with hydrological reorganization occurred synchronously with the 5.9 ka BP limit previously discussed for the CBT-CS11 core and resulting from the slowdown of the RSL rise and the stabilization of estuarine banks. The final collapse of the Laurentide Ice Sheet (Dyke, 2004; Kaplan and Wolfe, 2006; de Vernal and Hillaire-Marcel, 2006) implies the start of the Labrador Sea convection (minimum of sea-ice concentrations in the eastern Fram Strait, northern Baffin Bay and Labrador Sea at  $6 \pm 0.5$  ka BP, de Vernal et al., 2013), thus impacting the AMOC through reduced poleward heat transport to the Nordic Seas, and then contributing to the establishment of the modern AMOC (Hoogakker et al., 2011; Ayache et al., 2018). Simultaneously, reduced summer SSTs in the north-eastern Atlantic (MD95-2002 core; Zumaque et al., 2017; Figure 6) reflect the half-cycle of the precessional signal implying decreasing summer insolation at 65°N for 9 kyrs (e.g., Berger and Loutre, 1991; Ayache et al., 2018).

471472

473

474

475

476

477

478

479

480

481

482

483

484

485

486

487

488

489

490

491

492

493

494

495

496

497

498

499

500

501

502

503

504

b. Eastern North Atlantic Central Water signature

Superimposed on this long-term RSL rise, AMOC, and insolation trends, North Atlantic SPG dynamics can be reconstructed at a sub-orbital timescale from marine sediment archives in the northern Atlantic Ocean (e.g., Giraudeau et al., 2010; Solignac et al., 2006, 2008; Zumaque et al., 2017; Ayache et al., 2018; Mojtahid et al., 2019). Millennial timescale events (Bond et al., 1997, 2001), as well as multi-decadal variability, related to internal modes of atmosphereocean teleconnection such as the "NAO-like" mechanism have exerted a control on the latitudinal position of westerly storm tracks (Sorrel et al., 2012; van Vliet et al., 2014; Goslin et al., 2018, 2019) and may have strongly impacted Atlantic gyre dynamics throughout the Holocene (Thornalley et al., 2009; Figure 6). Since the CBT-CS11 core was influenced by Eastern North Atlantic Central Waters (ENACW), which were themselves influenced by the NAC, Mojtahid et al. (2019) discussed the benthic  $\delta^{18}$ O signal of Cibicides refulgens as a proxy for ENACW waters mainly responding to subpolar rather than subtropical gyre influences. To complement these interpretations and go further, we produced another series of δ<sup>18</sup>O measures on the benthic foraminifera Ammonia falsobeccarii (Figure 6). Higher isotopic values on both species, here highlighting mainly higher salinities (such as tropical ENACW today; Voelker et al., 2015; Figure 6), match the density anomalies at sub-thermocline depths recorded in the southern Iceland basin (Thornalley et al., 2009; Figure 6). However, the two benthic isotopic records diverge at 3.3 ka BP (limit B; Figure 6), with the C. refulgens signature being characterized by a shift towards a new oscillating salinity state with heavier values after 3.3 ka BP. Mojtahid et al. (2019) interpreted this shift as an overall cooling state that occurred under the establishment of the winter thermohaline front (Figure 6). Since C. refulgens is an epibenthic/epiphyte species, we hypothesize that it may reflect an isotopic signature more characteristic of the surface (being transported by currents after first becoming attached to littoral plants) and thus a cooling related to fluvial water advections being plated to the coast up to the 100 m isobath. A. falsobeccarii, which is part of the surficial infauna, would calcify in equilibrium with poral waters, being less influenced by seasonal surface conditions related to river plumes and more by polar (ENACWP) than tropical (ENACWT) oceanic signatures (cf. Figure 1a). The C. refulgens isotopic record confirms the 3.3 ka BP limit as the main time when the modern winter thermohaline front was established (Mojtahid et al., 2019). A. falsobeccarii will be used as a SPG dynamic index in the following discussion (Figure 7).

#### c. Subpolar gyre dynamics and Bond events

As a second step, we compared the *A. falsobeccarii* record with Ice-Rafted Debris (IRD) data in the North Atlantic (Bond et al., 2001; Figure 7). From the mean value of both datasets, we established an anomaly scale: red (less IRD–weaker SPG, with a more pronounced ENACWT signature) and blue (more IRD under stronger EGC–stronger SPG, with a greater influence of ENACWP at our studied site and of the NAC in the Nordic Seas). The two signals show a good concordance, with enhanced SPG strength at times of peaks in IRD, especially across Bond events 4, 2 and 1 (Figure 7). These three major intervals (6.4–5.1, 3.3–2.7, and 1.6–1.2 ka BP) were coded with blue bands for the following discussion and the red/blue scale (SPG dynamics) based on the *A. falsobeccarii*  $\delta^{18}$ O oscillating signal (cf. Figure 7) was placed in parallel with other proxies to improve the mechanistic understanding of climatic and hydrographic changes and related environmental impacts over the last 7 kyrs (Figures 8 to 10).

# 5.3. Oceanic versus continental influences on the Bay of Biscay

#### **shelf**

The BoBy exhibits three kinds of hydrographic regime depending on the bathymetry: the abyssal plain, the continental slope and the northward widening continental shelf reaching 160 km on the Armorican shelf. The BoBy is thus influenced by large-scale oceanic circulation (which we will refer to as "oceanic influence") and local forcing implying seasonal wind regimes as well as river discharges and run-off (which we will refer to as "continental influence"). It is worth keeping in mind that our observations filter the mesoscale and interannual variability to depict multi-decadal scenarios of environmental forcing and related impacts.

#### a. From 7 to 5.9 ka BP (~Early–Middle Neolithic)

During this period, pollen concentrations were higher than dinocyst ones and seasonal synchronization between pollen production and river transport is assumed because of high pollen fluxes (Figures 3d and 9). These may correspond to high arboreal pollination (higher summer insolation at 65°N) having been synchronous with fluvial discharges of the main rivers, thus implying higher precipitations during spring. In terms of sediment facies, we suggest that the generally coarser sedimentation (Zr/Al ratio, D50 CaCO<sub>3</sub> free; Mojtahid et

al., 2019), resulting from spring fluvial currents, took over the winter supply of fine material by fluvial turbid plumes. This hypothesis appears to be supported by the overall coherence we observe between grain-size tracers and summer SSTs reconstructed in the Bay of Biscay (core MD95-2002; Figure 8). Until 5.9 ka BP, stronger occurrences of the cosmopolitan-oceanic O. centrocarpum species, suggested here as a potential tracer for the NAC (Rochon et al., 1999), than occurrences of L. machaerophorum (ratio "O. centrocarpum / L. machaerophorum" on Figure 9), would reflect an increasing strength of the NAC at a time of stronger AMOC (e.g., Ayache et al., 2018). We further suggest that stronger humidity through the NAC may have amplified seasonal continental humidity in Western France during the hypsithermal. Therefore, in a high boreal summer insolation context (Holocene Thermal Maximum; e.g., Renssen et al., 2012), strong pollination of trees coupled with spring precipitations would be responsible for higher arboreal pollen fluxes to the shelf. We entitled this configuration "summer-prevailing mode" and suggest that a north-west to south-east shelf residual circulation was prevalent within the BoBy (Figures 8 and 11). At that time of still rapid RSL rise (Garcia-Artola et al., 2018), southward residual shelf currents may have dominated seasurface circulation in the BoBy.

#### b. From 5.9 to 3.3 ka BP

At 5.9 ka BP, the reduced accommodation space on the shelf, as well as the stabilization of fluvial environments, favoured the development of alluvial plains and allowed the ripisylve to progressively colonize riverbanks (limit at 5.7 ka BP identified by Cyprien, 2002). This period of valley alluviation (increasing *Alnus* and *L. machaerophorum* percentages; Figure 9) corresponds to a still active poleward heat transport to the Nordic Seas via the NAC (as shown by the persistent high percentages of *O. centrocarpum*; Figure 8) and the rise of *Corylus* and *Betula* under increasingly fresher and wetter climate conditions. Thanks to the development of riparian hydrophilous shrublands along freshwater bodies, the stabilization of fluvial systems (i.e., development of vegetation on riverbanks and their fixation) may have implied: i) reduced sedimentation rates to the shelf by retaining solid and dissolved river inputs (Figure 9), and ii) increased brackish waters in coastal waters (major drops in salinity) as observed through *L. machaerophorum* cyst proliferation (Figure 9).

Two sub-periods can be identified within this time interval:

• 5.9 to 4 ka BP (~Recent–Late Neolithic): The sustained elevated abundances of *O. centrocarpum* and relatively coarse sedimentation may suggest mixed oceanic-continental influences with a non-oriented shelf residual circulation, referred to here as "autumn-prevailing mode" (Figures 8 and 11). This mode would have especially prevailed until 4 ka BP (equivalent values of neritic-oceanic and *L. machaerophorum* concentrations and fluxes, high tree pollen grain percentages; Figure 9). This period would correspond to the settlement and evolution of Recent and Late Neolithic coastal societies on the fringes of coastal zones (e.g., Molène archipelago; Pailler and Nicolas, 2019).

580

581

582

583

584

585

586

587

588

589

590

591

592

593

594

595

596

597

598

599

600

601

602

603

604

571

572

573

574

575

576

577

578

579

4 to 3.3 ka BP (~Early–Middle Bronze Age): This interval fits within the larger 4–2 ka BP interval identified in Figure 5 (yellow band). This latter also corresponds to a peculiar interval of generally higher winter SST and SSS (2 to 3 psu higher-thanaverage) within the MD95-2002 slope core (yellow band on Figure 6), which was synchronous with the strongest L. machaerophorum occurrences (Figure 9) and generally weaker SPG dynamics (Thornalley et al., 2009; Figures 6 and 9). Additionally, a shift at 4 ka BP from prevalently positive to prevalently negative NAO-like conditions until 2 ka BP was suggested from the study of a lake sediment record from south-western Greenland (Olsen et al., 2012; Figure 9). The long-term phase of recurrent negative NAO-like conditions may have resulted in an enhanced East Greenland Current and/or in some melting of the Greenland Ice Sheet according to Orme et al. (2018) who identified a major long-term SST cooling south of the Iceland Basin over the 4–2 ka BP interval. Our data tell a more complex story for this latter 4–2 ka BP interval and make it possible to divide it in three sub-periods. The 4– 3.3 ka BP period constitutes its first phase and is characterized by negative NAO-like recurrent modes. Poleward flows have been thoroughly studied (Pingree and Le Cann, 1989; Koutsikopoulos and Le Cann, 1996) and are known to occur frequently within the BoBy, pulsing during the autumn and winter seasons (Charria et al., 2013). This along-slope circulation (IPC; top 350 m of the water column; Figure 1b) implies seasonal warmer conditions extending up to the Armorican slope, and it has been suggested that, today, southerly winds represent the main contribution to the IPC intensification over the upper slope and outer shelf, generating anomalously high winter SSTs (e.g., Pingree and Le Cann, 1992a,b; Le Cann and Serpette, 2009; Garcia-Soto and Pingree, 2012). Here, we thus suggest that, between 4 and 3.3 ka BP,

prevalent southerly winds may have promoted a northward IPC, resulting in higher winter SSTs in the north-eastern Atlantic Ocean (MD95-2002; Figure 9). The highest *I. aculeatum* percentages recorded within core MD95-2002 during this time interval (Zumaque et al., 2017; Figure 5) reinforce the hypothesis of a major advection of subtropical waters during this interval. This context may have promoted major winter precipitation and thus major repeated flood events over the Loire riverbanks during the winter seasons. It is noteworthy that Delaine et al. (2015), who studied the Loire valley infilling near Nantes during the Holocene, reported a period of high erosional regime and/or intense reworking denoting high hydrodynamics of the Loire River from ~ 5.8 to 2.1 ka BP. In addition, a synthesis on the Loire showed a peak frequency and/or magnitude of floods between 4.4 and 3.5 ka BP (Val d'Orléan; Arnaud-Fassetta et al., 2010), concomitant with our observation.

#### c. From 3.3 to 1.2 ka BP

This period was characterized by a strong drop in Greenland air temperatures (Vinther et al., 2006; Figure 8), large global temperature anomalies (Marcott et al., 2013; Figure 8), as well as increasing annual precipitation and decreasing atmospheric temperature seasonality as shown by pollen-based climate reconstructions conducted in north-western France (Core VK03-58bis; Naughton et al., 2007; Figure 1b). At 3.3 ka BP, this change in precipitation resulted in major winter river discharges (Stéphan et al., 2015) and a large decrease in oceanic influence (major decline of O. centrocarpum percentages) in BoBy shelf waters. Finer sediments (Figure 8) thus correspond to winter advection of fine sediments and spring deposition under hypopycnal currents (similar to the present-day configuration: Charria et al., 2013). The establishment of the winter horizontal thermohaline front is obvious here at 3.3 ka BP and this configuration was named the "winter-prevailing mode" (Figures 8 and 11). The 4–2 ka BP interval of prevalent negative NAO-like conditions is interrupted by the 3.3– 2.8 ka BP interval (Bond event 2; Figures 8 and 9) during which persistent positive NAO-like conditions occurred, accompanied by enhanced SPG strength, decreased influence of the warm and salty poleward current (lower winter SST/SSS offshore), and strengthened northern Atlantic westerly storminess (Goslin et al., 2018; Figure 9). Regionally, this latter period (Middle to Late Bronze Age) was characterized by a scarcity of coastal archaeological remains. Indeed, it is generally accepted that the harsh meteorological conditions caused by this period of climatic deterioration, accompanied with widespread dune-sand invasions of

coastal areas (e.g., Tisdall et al., 2013; van Vliet et al., 2016), may have caused the withdrawal of coastal societies from the shores during the winter season or even permanently (Stéphan et al., 2013, 2018). Among other adaptive possibilities, this may have encouraged some populations to turn more towards land cultivation rather than exploitation of marine resources (although salt producers were probably also farmers or herders). This is suggested by the decreasing occurrences of Alnus and Corylus pollen grains in our data (and further emphasized by the ratio of Corylus to Quercus (explained in Table 2) in Figure 9), which may reflect major phases of upland clearance (Figure 9). The anthropogenic origin of this pollinic observation is also indicated by the fact that no comparable shifts appeared during either Bond event 4 or 1 while, on the contrary, both pollinic tracers (Alnus, Corylus) tended to increase (Figure 9). Accounting for the synchronous trend of increasing sedimentation rates (Figure 9), the drops in Alnus and Corylus percentages around 3.3–2.8 ka BP, while Betula percentages remain stable, could indicate an anthropogenic impact on the landscape, with preferential human selection of alluvial taxa in a context of landscape opening (a continuing decreasing trend of arboreal pollen percentages following the increase of Poaceae as well as of Plantago lanceolata; Figure 4b).

#### d. From 1.2 ka BP onwards

From 1.2 ka BP, which also corresponds to the end of Bond event 1, a sharp shift was observed in both pollen and dinocyst communities (Figure 10). Cultivated, ruderal and adventive plants clearly indicate massive landscape opening after this point (Figure 10). The increase in the area under cultivation and pasture was thus established from the Middle Ages, as previously noted (Barbier and Visset, 1997; Cyprien, 2002; Joly and Visset, 2009; David, 2014). At this time, the increase in sedimentation rates may thus have resulted from rainwater runoff over bare watersheds. The human imprint on coastal wetlands also became strong, especially for drainage or water intakes (Joly and Visset, 2009).

Increasing concentrations of *S. quanta*, a heterotrophic taxon, and of cysts of *P. dalei* (Figure 10) could be explained by an increase in the supply of nutrients to the shelf, most likely provoked by the reduction of the forest cover and the subsequent increase of soil erosion and continentally derived organic matter. This may indicate the existence of stratified high productivity conditions (Howe et al., 2010). Indeed, cysts of *P. dalei* increase when upper water salinities are reduced throughout the year as a result of increasing: i) freshwater riverine inputs (Zonneveld *et al.*, 2013) and ii) phosphate concentrations within the upper water column (Zonneveld *et al.*, 2012). Because *Lingulodinium polyedrum* cyst formations are

favoured in cultures in a media replete in phosphate levels (Figueroa and Bravo, 2005), the massive nutrient, and especially phosphate, influx from 1.2 ka BP would contribute to explaining the sharp drop in *Lingulodinium machaerophorum* occurrences. At that time, it should also be noted that the highest concentrations of diversified dinocysts (without *L. machaerophorum*: ~5,000 cysts/cm<sup>3</sup>; Figure 3b and 5) are recorded. The same trophic reorganization of coastal water bodies has recently been described in the Bay of Brest, though in much higher proportions, with sharp drops of *L. machaerophorum* percentages related to intensive agriculture practices after World War II (Lambert et al., 2018).

681

682

683

684

685

686

687

688

689

690

691

692

693

694

695

696

697

698

699

700

701

702

703

704

705

673

674

675

676

677

678

679

680

#### 5.4. Understanding western European river floods

a. Effects of climate-driven factors on anthropogenic palynological evidence

As a first general observation, the first clear retreat of mixed temperate forest was recorded between 4.5 and 4 ka BP, indicating the beginning of the landscape opening and onset of inland agro-pastoral practices (as shown by the presence of ruderal plants such as Rumex and P. lanceolata accompanied by first low Cerealia occurrences, Figure 10). This is consistent with other pollinic studies carried out in north-western France (e.g., Gaudin, 2004; David, 2014; Fernane et al., 2014, 2015), i.e., with the transition from the Neolithic to the Bronze Age cultural periods (Figure 10). The next major step in landscape opening dynamics occurred at the Bronze to Iron Age transition, shown well by the increase of ruderal and cultivated plants, as well as by a higher "dinocyst (without L. machaerophorum) to pollen" ratio (Figure 10). The rise of this ratio is probably based on two non-exclusive factors: i) a higher dinocyst productivity induced by nutrient enrichment of coastal waters, and ii) a smaller contribution of the strongest tree pollinators to the pollen assemblages induced by the clearing of regional woodlands. It is interesting to observe, however, that the most representative indices of anthropogenic impacts increase during periods of weakened SPG dynamics (or higher subtropical influence, red/blue scale on Figure 10). In other terms, palynological tracers of anthropic activity appear closely associated with more favourable climate conditions that allowed their transport and record to be left in marine sediments. This hypothesis is further confirmed by the fact that Echinidinium spp. percentages follow a pattern equivalent to the one followed by ruderal plants or Poaceae (Figures 4a and 10). The fluviatile (or river-plume) sensitive nature of *Echinidinium* spp. (Zonneveld et al., 2013) confirms that strengthened nutrient-enriched river discharges occurred during time intervals characterized by weakened SPG activity. This

illustrates the difficulty of accurately tracing past human dynamics using pollen indicators of anthropisation within marine sediments. Indeed, their occurrences may first be the expression of higher precipitation capable of transporting heavy pollen grains to the sea. These indices nonetheless seem to adequately depict the main trends of anthropogenic impacts in regional watersheds from the start of the Bronze Age and later, as illustrated by the regular Poaceae profile (dotted line in Figure 10: theoretical Poaceae trend).

712713

714

715

716

717

718

719

720

721

722

723

724

725

726

727

728

729

730

731

732

733

734

706

707

708

709

710

711

#### b. An atypical signal of arboreal expansion during the 1.8–1.2 ka BP interval

When looking at the general Poaceae trend since the start of the Bronze Age (Figure 10), it is tempting to connect the arboreal rise between 1.8 and 1.2 ka BP with a major human decline that coincided with the Roman period and transition to the start of the Middle-Ages (Lambert et al., pers. comm., for the Bay of Brest). For instance, working on a coastal sedimentary archive (southern edge of the Armorican Massif), Joly and Visset (2009) observed the reappearance of the oak during the Gallo-Roman period (as also observed in the Mayenne and Loire valleys, Barbier and Visset, 1997; Ouguerram and Visset, 2001; Cyprien, 2002), and suggested a link with possible strategies of forest management in reaction to forest overexploitation during the Iron Age. However, the sharp increase in sedimentation rates at 1.8 ka BP (Figure 10) that we attributed to human-induced soil erosion, suggests hydrographic changes could be responsible for this atypical arboreal re-increase. Several phases of SPG strengthening took place within the 1.8–1.2 ka BP interval (major climate deterioration of Bond event 1; Figure 10). This climatic context probably also had consequences for the arboreal versus Poaceae signatures; tree pollen grains being better preserved in marine sediments while, as previously discussed, the Poaceae signature is enhanced by stronger fluvial discharges. The impact of oceanic versus river processes on tree versus Poaceae occurrences and preservation would also be clearer in the context of an already opened landscape. This may explain the strong Poaceae decline observed during Bond event 1, but also the weaker ruderal signature observed during Bond event 2, while Bond event 4 occurred in a period during the Neolithic, when major forest clearings were not yet observed.

Interestingly, during the 1.8–1.2 ka BP interval, percentages of fluviatile-sensitive Echinidinium spp. taxa as well as the dinocyst to pollen ratio were characterized by sharp drops, suggesting a small impact of river discharges to our study site. Also, a recent study from Durand et al. (2018), carried out at the mouth of the Loire River for the Late Holocene, discussed the influence of positive NAO-like configurations responsible for lower terrigenous inputs to the sea in a period known for increased storminess. However, even if the absence of anthropogenic indices and the peak in arboreal pollen grains may not result from human causes (i.e., forest management, land abandonment in a context of wars or invasions), we cannot exclude that this climate event could have had serious consequences for coastal and inland societies because of storms and stronger humidity under recurrent positive NAO-like conditions.

746747

748

749

750

751

752

753

754

755

756

757

758

759

760

761

762

763

764

765

766

767

768

769

770

771

772

773

740

741

742

743

744

745

#### c. Factors required for major Holocene Loire discharges

Interestingly, major peaks of palynomorph fluxes (/drops of anthropogenic indexes), make it possible to understand the environmental conditions required for increasing (/decreasing) fluvial discharges from major north-western French rivers (Figure 9). During Bond events, strong positive NAO-like configurations are known to favour increased precipitation and storminess, then fostering fluvial discharges in north-western Europe (as observed by Tréguer et al., 2014, for the 1998–2013-time interval in the Bay of Brest). The opposite is true during negative NAO modes. Here, palynomorph fluxes (Figure 9) generally increased during periods characterized by weakened SPG dynamics and prevalent negative NAO-like conditions (Figure 9). This would imply that, at the location of the studied site (south Brittany), sediment supply is more influenced by river systems with watersheds extending southwards. The Loire River, and probably the Gironde, may thus largely explain our palynological concentration/flux records. Higher palynomorph fluxes (dates given in red in Figure 9) generally coincide with subtropical gyre strengthening and negative NAO-like conditions. On the general "summer-prevailing", "autumn-prevailing" and "winterprevailing" modes (Figure 8) linked with the long-term insolation trend (Berger and Loutre, 1991), we can therefore superimpose a millennial-scale mechanism implying SPG strength coupled with natural atmospheric oscillations (Figure 11). Indeed, it has been demonstrated that North Atlantic SPG response is strongly related to persistent NAO configurations even though a large non-linearity exists regarding the NAO response to atmospheric forcing (Lohmann et al., 2009). A steady weakening of the SPG was however found throughout the integration of negative NAO modes in a modelling study by Lohmann et al. (2009), while positive phases of the NAO strengthened the SPG with poleward advection of NAC waters. This is notably due to the wind-stress implied by northern-located mean westerly storm tracks (e.g., Giraudeau et al., 2010; Goslin et al., 2018). Stronger Loire River discharges from the start of the Late Holocene would therefore represent a conjectural phenomenon of stronger subtropical gyre influence under negative NAO-like modes. This latter scenario may have

been amplified by periods of solar minima (reduced solar activity or solar irradiance under lower magnetic waves; Steinhilber et al., 2009; Figure 8). Indeed, during solar minima, several observational revealed southward shifts of North Atlantic storm tracks towards central to southern Europe (south of the 50°N) as well as an increase of associated precipitation and flood frequency (e.g., de Jong et al., 2006, 2007; Costas et al., 2012; Laurenz et al., 2019). As far as our data is concerned, with the exception of some events (at 5.9, 3.4 and 1.3 ka BP), the correlation between solar forcing and palynomorph fluxes at a multi-decadal timescale is insufficiently significant, but was convincingly discussed for the mouth of the Loire River in a previous study (Durand et al., 2018).

#### 6. Conclusion

784

785

786

787

788

789

790

791

792

793

794

795

796

797

798

799

800

801

802

803

804

805

806

807

808

809

810

811

(Early Middle Ages).

Ecosystem resilience to natural hazards, as well as to human occupation or withdrawal from the coast, is a compelling issue across the Holocene. In the present study, we took advantage of the complex sedimentation context of the northern Bay of Biscay (BoBy) shelf, especially marked by the dual influence of both oceanic currents derived from the North Atlantic Current and winter fluvial discharges, to address several issues regarding the links between natural climate modes (including Atlantic subpolar gyre and North Atlantic Oscillation dynamics, storminess and floods) and the dynamics of terrestrial and marine ecosystems. Our study may therefore help the archaeology community to understand major phases of occupation or desertion of coastal sites on the western French coastal fringe, but also the climate community to place the Loire floods as observed today in a broader spatio-temporal context. The high-time resolution (~70 years on average) multi-proxy analysis on the CBT-CS11 midshelf core revealed the complexity of the palaeohydrological and palaeoclimatic signals recorded over the last 7 kyrs. At 5.9 ka BP, we identified major reorganizations of the hydrological systems accompanying the stabilization of the sea-level rise and the slowdown of the Atlantic Meridional Overturning Circulation. We also revealed repetitive intensifications of the fluvial discharges, here mainly connected to the hydrological regimes of the Loire River, and showed the links between these latter events and increased winter precipitations during periods of enhanced subtropical gyre dynamics coupled with negative NAO-like modes. Among these events, major ones occurred within the 4-2 ka BP interval with probable repercussions for coastal societies from the Early Bronze and Iron Ages (access to marine food resources in spring, flooding risks during winter). In addition, within the 4–2 ka BP interval, the 3.3 ka BP appeared as the establishment of the winter horizontal thermohaline front in the BoBy shelf. Finally, we revealed major soil erosion and primary productivity increase since 1.8 ka BP (Roman Period) and more specifically since 1.2 ka BP

# 7. Acknowledgments

Analysis benefited credits by a CNRS-INSU project HCOG2 (2013-2014) "Forçages climatiques Holocène et répercussions Côtières et Océaniques dans le Golfe de Gascogne" (ccord. A. Penaud) in the context of the LEFE-IMAGO research axis, and French ANR HAMOC (ANR-13-BS06-0003). <sup>14</sup>C dates were mainly obtained thanks to French national ARTEMIS <sup>14</sup>C AMS facilities (2013, 2014, 2015, 2019). We would like to thank Oanez Lebeau (IUEM, Brest) from the "Pôle Spectrométrie Océan" (IUEM, CNRS, IFREMER) for her help with isotope analyses. We also thank the Ifremer for core acquisition and laboratory facilities, especially Samuel Toucanne. Authors thank the ZABrI ("Zone Atelier Brest Iroise", CNRS-INEE) and the ArMeRIE program funded by the UBO (Univ Brest) for fruitful interdisciplinary exchanges about human dynamics and Holocene paleoenvironments. Raw data (sedimentological and palynological data) are available as online supplementary material (Data in Brief) or by contacting the first author (aurelie.penaud@univ-brest.fr).

#### 8. Table caption

- **Table 1:** CBT-CS11 AMS-<sup>14</sup>C dates. In black, dates previously published in Mojtahid et al.
- 828 (2018). In bold and red: new dates from ARTEMIS received in March 2019. Grey cells
- 829 represent levels averaged for the final age model. Dates in italic (with the annotation « \* »)
- were rejected for the final age model (Figure 2).

831

826

- **Table 2:** This table gathers CBT-CS11 data discussed in this study and describes the way data
- were obtained (methodology) and can be interpreted. It is worth noting that a Data in Brief
- paper complementary to this study describes multivariate analysis on which some taxa groups
- or ratios here listed were established.

836

837

## 9. Figure captions

- Figure 1: a) Geographical map of the "HAMOC" database subdivisions (provinces) with the
- location of the selected sedimentary records for the HAMOC synthesis (Eynaud et al., 2018;
- 840 Ayache et al., 2018) and the additional superimposed studied site CBT-CS11. b) Map
- illustrating the general surface circulation of the Bay of Biscay (Koutsikopoulos and Le Cann,
- 842 1996) and the extent of the Loire and Gironde catchment areas. Are indicated the locations of
- the CBT-CS11 core (studied site) and of the other cited cores in the text: VK03-58bis core
- Naughton et al., 2007); A core (Lambert et al., 2019); MD95-2002 core (Zumaque et al.,
- 845 2017). Map performed using the online EMODnet Portal for Bathymetry
- 846 (http://www.emodnet-bathymetry.eu/) and adapted from Mojtahid et al. (2019).

- Figure 2: Age model for the CBT-CS11 core. a) Age-Depth plot of all dates obtained on the
- core allowing to address three main trends in sedimentation rates. The plot is represented in
- parallel with: relative sea level (RSL) heights for southern Brittany from García-Artola et al.
- 851 (2018), northern Europe (western Denmark) paleo-tempetuosity as reconstructed by the
- 852 Aeolian Sand Influx (ASI) (Goslin et al., 2018), Bond Events as reconstructed through
- 853 hematite-stained quartz percentages with stacked North Atlantic Ocean cores (Bond et al.,
- 854 2001) and Total Solar Irradiance (TSI; Steinhilber et al., 2009). Blue horizontal bands
- represent stacked Eastern European Atlantic Storm Events (Pouzet et al., 2018) while dark
- blue vertical lines to the right only point to the southern Brittany paleostorminess record (Yeu
- island; Pouzet et al., 2008). The superimposition of both information allows to establish the

vertical storm scale also shown in Figures 8 and 9. **b**) Final age model established using the *Bchron* package in R version 3.5.1. **c**) Cultural subdivisions for western Brittany.

**Figure 3:** CBT-CS11 palynological data against depth (cm): Diversity indexes (Table 2) are drawn in blue for dinoflagellate cysts (**a**, in parallel with percentages of the major species *Lingulodinium machaerophorum*) and in green for pollen assemblages (**c**, in parallel with percentages of *Quercus* and Total Trees); Concentrations (in linear scale) and fluxes (in logarithmic scale) for dinocysts (**b**) and pollen grains (**d**). The yellow horizontal band underlines the atypical elevated signatures (percentages, concentrations, fluxes) of *L. machaerophorum*. A to C horizontal dotted lines consist in the main limits between the four palynozones discussed in the manuscript. To the left, all radiocarbon dates are represented in Cal BP with rejected dates in italic-grey and selected dates for age model in bold-red.

**Figure 4:** CBT-CS11 palynological data against depth (cm): major taxa occurring with values higher than 2% in palynological assemblages. **a)** dinoflagellate cyst (dinocyst) and **b)** pollen assemblages. Palynozones CBT 1 to CBT 5 are shown with CBT 5 being included in the probably reworked part of the top 60 cm of the studied core (grey band). A to C horizontal dotted lines consist in the main limits between the four palynozones discussed in the manuscript. To the left, all radiocarbon dates are represented in Cal BP with rejected dates in italic-grey and selected dates for age model in bold-red.

**Figure 5:** Nearshore-offshore dinocyst communities plotted in age (Cal years BP) from coastal (A core; Lambert et al., 2019; green code: line or full color), shelf (CBT-CS11 studied core; pink code: line or full color) to full-oceanic (MD95-2002 core; Zumaque et al., 2017; purple full color) waters in the northern Bay of Biscay. Data are expressed in percentages considering all dinocyst taxa for *Lingulodinium machaerophorum* percentages only, and without considering this latter species in the main dinocyst sum for all other taxa percentages. Yellow horizontal band underlines the atypical elevated signatures (percentages, concentrations) of *L. machaerophorum*. A to C horizontal dotted lines consist in the main limits between the four palynozones discussed in the manuscript.

**Figure 6:** Long-term Holocene insolation trends at 65°N (Berger and Loutre, 1991) in parallel with seasonal Sea-Surface Temperature (SST) and Sea-Surface Salinity (SSS) reconstructions in the north-eastern Atlantic Ocean (MD95-2002 core; Zumaque et al., 2017), as well as

qualitative estimates of summer SST South of Iceland (Orme et al., 2018; Eynaud et al., 2018). North Atlantic SubPolar Gyre (SPG) millennial-scale dynamics (density anomalies at sub-thermocline depths recorded in the southern Iceland Basin) are based on temperature and salinity reconstructions of the surface subpolar North Atlantic (Thornalley et al., 2009) and are compared with  $\delta^{18}$ O signatures of *Cibicides refulgens* and *Ammonia falsobeccarii* benthic foraminifera.  $\delta^{18}$ O SW (Sea Water) for isotope signatures of Northeast Atlantic water masses (Voelker et al., 2015). ENACW: Eastern North Atlantic Central Waters (P for Polar and T for Tropical). Yellow horizontal band underlines the atypical elevated occurrences of *L. machaerophorum* (cf. Figure 5). A to C horizontal dotted lines consist in the main limits between the four palynozones discussed in the manuscript.

**Figure 7:** Bond Event (BE) curve (Hematite-stained quartz grain percentages; Bond et al., 2001) in parallel with  $\delta^{18}$ O acquired on *Ammonia falsobeccarii* benthic foraminifera. From mean values of both datasets (i.e. locations of the coloured scale), a code based on positive/negative anomalies has been established in reference with the average of the considered dataset: Red (less Ice-Rafted Debris: IRD or weaker Sup-Polar Gyre: SPG) *versus* blue (more IRD or stronger SPG). Grey horizontal bands underline main common periods of stronger SPG–IRD between both proxies, and blue inserts to the right point to the selected intervals that will be drawn on Figures 8 to 10, especially representative of the *A. falsobeccarii*  $\delta^{18}$ O stronger negative anomalies (Bond events 4, 2 and 1). ENACW: Eastern North Atlantic Central Waters (P for Polar and T for Tropical). A to C horizontal dotted lines consist in the main limits between the four palynozones discussed in the manuscript.

**Figure 8:** Sedimentological (grain-size analyses and Zr/Al XRF ratio) as well as selected full-oceanic dinocyst data (percentages without *L. machaerophorum* in the main sum, and concentrations) plotted in age for the CBT-CS11 core, in parallel with NGRIP oxygen isotopes (Vinther et al., 2006) to the left as well as Bond events (Bond et al., 2001) and Total Solar Irrandiance (TSI; Steinhilber et al., 2009) to the right of the diagram. Note also additional data from the MD95-2002 slope core (Zumaque et al., 2017): dinocyst-based summer Sea-Surface Temperature (SST) as well as qualitative major occurrences of *O. centrocarpum* and *S. mirabilis* (depicted in percentages in Figure 5). Blue horizontal bands are representative of Bond events 4, 2 and 1 from the base to the top of the core. Yellow horizontal band underlines the atypical elevated occurrences of *L. machaerophorum* (cf.

Figure 5). A to C horizontal dotted lines consist in the main limits between the four palynozones discussed in the manuscript.

**Figure 9:** CBT-CS11 sedimentation rates and selected palynological data (cf. Table 2), in parallel with North Atlantic Oscillation (NAO) data as interpreted from the NAO index (Trouet et al., 2009; Olsen et al., 2012), northern Europe storminess (Goslin et al., 2018; ASI: Aeolian Sand Influx), and winter Sea-Surface Temperature (SST) in the northern Bay of Biscay (Zumaque et al., 2017). Blue horizontal bands are representative of Bond events 4, 2 and 1 from the base to the top of the core. Yellow horizontal band underlines the atypical elevated occurrences of *L. machaerophorum* (cf. Figure 5). A to C horizontal dotted lines consist in the main limits between the four palynozones discussed in the manuscript. IPC: Iberian Poleward Current. NAC: North Atlantic Current.

**Figure 10:** Selected palynological information from the continent (pollen) and marine (dinocyst) compartments from the CBT-CS11 core exclusively, addressed in parallel with sedimentation rates and Dinocyst *versus* Pollen ratios (cf. Table 2). Blue horizontal bands are representative of Bond events 4, 2 and 1 from the base to the top of the core. Yellow horizontal band underlines the atypical elevated occurrences of *L. machaerophorum* (cf. Figure 5). A to C horizontal dotted lines consist in the main limits between the four palynozones discussed in the manuscript. Cf. Figure 2 for cultural subdivisions in full text.

Figure 11: Synoptic approach of main hydrographic and climatic influences that prevailed at the western French coast scale. Superimposed on the "winter", "autumn" and "winter" modes linked with the long-term insolation trend, millennial and infra-millennial mechanisms imply SubPolar Gyre (SPG) strength coupled or forced by natural atmospheric oscillations such as the North Atlantic Oscillation (NAO) and solar activity. IPC: Iberian Poleward Current; ENACW: Eastern North Atlantic Central Water; NAC: North Atlantic Current; SST: Sea-Surface Temperature.

#### 954 **10. References**

- 955 Andreieff, P., Boillot, G., Buge, E., Gennesseaux, M., 1969. La couverture
- 956 sédimentairetertiaire à l'Ouest et au Sud-Ouest du Massif Armoricain. Bulletin du BRGM (2)
- 957 IV. Géologie générale IV (4), 23-37.
- 958
- 959 Arnaud-Fassetta, G., Carcaud, N., Castanet, C., Salvador, P.-G., 2010. Fluviatile
- 960 palaeoenvironments in archaeological context: geographical position, methodological
- approach and global change-hydrological risk issues. Quaternary International 216, 93-117.
- 962
- 963 Ayache, M., Swingedouw, D., Mary, Y., Eynaud, F., Colin, C., 2018. Multi-centennial
- 964 variability of the AMOC Over the Holocene: A New Reconstruction Based on Multiple
- 965 Proxy-derived SST Records. Global and Planetary Change 170, 172-189.
- 966
- 967 Barbier, D., Visset, L., 1997. Logn, a peat bog of European ecological interest in the Massif
- 968 Armorican, western France: bog development, vegetation and land-use history. Vegetation
- 969 History Archaeobotany 6, 69-77.
- 970
- 971 Berger, A., Loutre, M.F., 1991. Insolation values for the climate of the last 10 million years.
- 972 Quaternary Science Reviews 10 (4), 297-317.
- 973
- 974 Bond, G., 1997. A Pervasive Millennial-Scale Cycle in North Atlantic Holocene and Glacial
- 975 Climates. Science 278, 1257-1266.
- 976
- 977 Bond, G., Kromer, B., Beer, J., Muscheler, R., Evans, M.N., Showers, W., et al., 2001.
- 978 Persistent Solar Influence on North Atlantic Climate During the Holocene. Science 294,
- 979 2130-2136.

980

- 981 Bourillet, J.-F., Zaragosi, S., Mulder, T., 2006. The French Atlanticmargin and deep-sea
- 982 submarine systems. Geo-Mar. Lett. 26 (6), 311-315.

983

- 984 Carton, J.A., Hakkinen, S., 2011. Introduction to: Atlantic Meridional Overturning
- 985 Circulation (AMOC). Deep-Sea Res. II Top. Stud. Oceanogr. 58 (17), 1741-1743.

986

- 987 Castaing, P., Allen, G.P., 1981. Mechanisms controlling seaward escape of suspended
- sediment from the Gironde: A macrotidal estuary in France. Marine Geology 40(1), 101-118.

989

- 990 Castaing, P, Froidefond, JM, Lazure, P, Weber, O, Prud'homme, R, Jouanneau JM, 1999.
- 991 Relationship between hydrology and seasonal distribution of suspended sediments on the
- 992 continental shelf of the Bay of Biscay. Deep Sea Research Part II: Topical Studies in
- 993 Oceanography 46(10), 1979-2001.

994

- 995 Charria, G., Lazure, P., Le Cann, B., Serpette, A., Reverdin, G., Louazel, S., et al., 2013.
- 996 Surface layer circulation derived from Lagrangian drifters in the Bay of Biscay. Journal of
- 997 Marine Systems 109-110.

998

- 999 Costas, S., Jerez, S., Trigo, R.M., Goble, R., Rebêlo, L., 2012. Sand invasion along the
- 1000 Portuguese coast forced by westerly shifts during cold climate events. Quaternary Science
- 1001 Reviews 42, 15-28.

- 1003 Costoya, X., Fernandez-Novoa, D., de Castro, M., Santos, F., Lazure, P., Gomez-Gesteira,
- 1004 M., 2016. Modulation of sea surface temperature warming in the Bay of Biscay by Loire and
- Gironde Rivers. Journal of Geophysical Research Oceans 121, 966-979.

1006

Cyprien, A.L., 2002. Chronologie de l'interaction de l'homme et du milieu dans l'espace central et aval de la Loire (Ouest de la France). Thèse doctorat, Université de Nantes, Tome I, 183 pp; Tome II, 75 pp.

1010

- Dale, B., 1996. Dinoflagellate cyst ecology: modeling and geological applications. In: J.
- Jansonius and D.C. McGregor (Editors), Palynology: principles and applications, Vol. 3.
- 1013 AASP Foundation, Salt Lake City, 1 249-1 275.

1014

Dale, B., Thorsen, T. A., Fjellså, A., 1999. Dinoflagellate cysts as indicators of cultural eutrophication in the Oslofjord, Norway. Estuarine, Coastal and Shelf Science 48, 371-382.

1017

- David, R., 2014. Modélisation de la végétation holocène du Nord-Ouest de la France :
- 1019 Reconstruction de la chronologie et de l'évolution du couvert végétal du Bassin parisien et du
- Massif armoricain. Thèse doctorat, université de Rennes I, 284 pp.

1021

- Debret, M., Bout-Roumazeilles, V., Grousset, F., Desmet, M., McManus, J.F., Massei, N., et
- al., 2007. The origin of the 1500-year climate cycles in Holocene North-Atlantic records.
- 1024 Climate of the Past 3, 569-575.

1025

- Debret, M, Sebag, D, Crosta, X, Massei, N, Petit, J-R, Chapron, E, et al., 2009. Evidence
- from wavelet analysis for a mid-Holocene transition in global climate forcing. Quaternary
- 1028 Science Reviews 28, 2675-2688.

1029

- 1030 De Jong, R., Björck, S., Björkman, L., Clemmensen, L.B., 2006. Storminess variation during
- the last 6500 years as reconstructed from an ombrotrophic peat bog in Halland, SW Sweden.
- Journal of Quaternary Science 21, 905-919.

1033

- De Jong, R., Schoning, K., Björck, S., 2007. Increased aeolian activity during humidity shifts
- as recorded in a raised bog in south-west Sweden during the peast 1700 years. Climate of the
- 1036 Past 3, 411-422.

1037

- Delaine, M., Châtelet, E., Bout-Roumazeilles, V., Goubert, E., Le Cadre, E., Recourt, P.,
- 1039 Trentesaux, A., Arthuis, R., 2015. Multiproxy approach for Holocene paleoenvironmental
- 1040 reconstructions from microorganisms (testate amoebae and foraminifera) and sediment
- analyses: The infilling of the Loire Valley in Nantes (France). The Holocene 25, 407-420.

1042

- de Vernal, A., Hillaire-Marcel, C., 2006. Provincialism in trends and high frequency changes
- in the northwest North Atlantic during the Holocene. Global and Planetary Change 54, 263-
- 1045 290.

1046

- 1047 de Vernal, A., Henry, M., Bilodeau, G., 1999. Technique de préparation et d'analyse en
- 1048 micropaléontologie. Les Cahiers du GEOTOP vol. 3, Université du Québec à Montréal,
- 1049 Montréal, Canada.

- de Vernal, A., Hillaire-Marcel, C., Rochon, A., Fréchette, B., Henry, M., Solignac, S.,
- Bonnet, S., 2013. Dinocyst-based reconstructions of sea ice cover concentration during the

- Holocene in the Arctic Ocean, the northern North Atlantic Ocean and its adjacent seas.
- 1054 Quaternary Science Reviews 79, 111-121.

1055

- Dubrulle, C., Jouanneau, J.M., Lesueur, P., Bourillet, J.F., Weber, O., 2007. Nature and rates
- of fine-sedimentation on a mid-shelf: "La Grande Vasière" (Bay of Biscay, France).
- 1058 Continental Shelf Research 27, 2099-2115.

1059

- Durand, M., Mojtahid, M., Maillet, G.M., Murat, A., Baltzer, A., Schmidt, S., Blet, S.,
- Garlan, T., Marchès E., Howa, H. 2018. Late Holocene record from the Loire incised
- paleovalley (Bay of Biscay, Northeast Atlantic): insights into regional and global forcing
- factors. Palaeogeography, Palaeoclimatology, Palaeoecology 511, 12-28.

1064

1065 Dussud, L., 2010. CABTEX cruise, RV Pourquoi pas ? Sismer: doi:10.17600/10030050.

1066

Dyke, A.S., 2004. An outline of North American deglaciation with emphasis on central and northern Canada. Quaternary Glaciations: Extent and Chronology 2, 373-424.

1069

- Eynaud, F., Mary, Y., Zumaque, J., Wary, M., Gasparotto, M.C., Swingedouw, D., Colin, C.,
- 1071 2018. Compiling multiproxy quantitative hydrographic data from Holocene marine archives
- in the North Atlantic: A way to decipher oceanic and climatic dynamics and natural modes?
- 1073 Global and Planetary Change 170, 48-61.

1074

- Fatela, F., Taborda, R., 2002. Confidence limits of species proportions in microfossil
- assemblages, Marine Micropaleontology 45, 169-174.

1077

- 1078 Fernane, A., Gandouin, E., Penaud, A., Van Vliet-Lanoë, B., Goslin, J., Vidal, M., Delacourt,
- 1079 C., 2014. Coastal palaeoenvironmental record of the last 7 ka BP in NW France: sub-
- millenary climatic and anthropic Holocene signals. The Holocene 24, 1785-1797.

1081

- Fernane, A., Penaud, A., Gandouin, E, Goslin, J., Van Vliet-Lanoë, B., Vidal, M., 2015.
- 1083 Climate variability and storm impacts as major drivers for human coastal marsh withdrawal
- 1084 over the Neolithic period (Southern Brittany, NW France). Palaeogeography,
- Palaeoclimatology, Palaeoecology 435, 136-144.

1086

- Ferrer, L., Fontán, A., Mader, J., Chust, G., González, M., Valencia, V., Uriarte, A., Collins,
- 1088 M. B., 2009. Low-salinity plumes in the oceanic region of the Basque Country. Continental
- 1089 Shelf Research 29, 970-984.

1090

- Figueroa, R.I., Bravo, I., 2005. Sexual reproduction and two different encystment strategies of
- 1092 Lingulodinium polyedrum (Dinophyceae) in culture. Journal of Phycology 41, 370-379.

1093

- Frew, R.D., Dennis, P.F., Heywood, K.J., Meredith, M.P., Boswell, S.M., 2000. The oxygen
- 1095 isotope composition of water masses in the northern North Atlantic. Deep-Sea Res. I
- 1096 Oceanogr. Res. Pap. 47, 2265-2286.

1097

- 1098 Frouin, R., Fiúza, A.F.G., Ambar, I., Boyd, T.J., 1990. Observations of a poleward surface
- 1099 current off the coasts of Portugal and Spain during winter. Journal of Geophysical Research
- 1100 95, 679-691.

- Ganne A., Leroyer C., Penaud A., Mojtahid M., 2016. Present-day palynomorph deposits in an estuarine context: the case of the Loire Estuary. Journal of Sea Research 118, 35-51.
- 1104
- 1105 Garcia, J., Mojtahid, M., Howa, H., Michel, E., Schiebel, R., Charbonnier, C., Anschutz, P.,
- Jorissen, F. 2013. Benthic and planktic foraminifera of the last 12.8 cal ka BP in the
- southeastern Bay of Biscay: Paleoenvironmental implications. Acta Protozoologica 52, 161-
- 1108 180.
- 1109
- García-Artola, A., Stéphan, P., Cearreta, A., Kopp, R.E., Khan, N.S., Horton, B.P., 2018.
- Holocene sea-level database from the Atlantic coast of Europe. Quaternary Science Reviews
- 1112 196, 177-192.
- 1113
- 1114 Garcia-Soto, C, Pingree, RD, 2012. Atlantic Multidecadal Oscillation (AMO) and sea surface
- temperature in the Bay of Biscay and adjacent regions. Journal of the Marine Biological
- 1116 Association of the United Kingdom 92, 213-234.
- 1117
- 1118 Gaudin, L., 2004. Transformations spatio-temporelles de la végétation du nordouest de la
- 1119 France depuis la fin de la dernière glaciation. Reconstitutions paléo-paysagères. Thèse
- doctorat, université de Rennes I, 660 pp.
- 1121
- 1122 Giraudeau, J., Grelaud, M., Solignac, S., Andrews, J., Moros, M., Jansen, E., 2010.
- 1123 Millennialscale variability in Atlantic water advection to the Nordic seas derived from
- Holocene coccolith concentration records. Quaternary Science Reviews 29, 1276-1287.
- 1125
- Goslin, J., Fruergaard, M., Sander, L., Gałka, M., Menviel, L., Monkenbusch, J., Thibault, N.,
- 1127 Clemmensen, L.B., 2018. Holocene centennial to millennial shifts in North-Atlantic
- storminess and ocean dynamics. Scientific Reports 8, 12778.
- 1129
- Goslin, J., Gałka, M., Sander, L., Fruergaard, M., Mokenbusch, J., Thibaut, N., Clemmensen,
- 1131 L.B., Fruergaard, M., Sander, L., 2019. Decadal variability of north-eastern Atlantic
- storminess at the mid-Holocene: New inferences from a record of wind-blown sand, western
- Denmark. Global and Planetary Change 180, 16-32.
- 1134
- Guillaud, J, Aminot, A, Delmas, D, Gohin, F, Lunven, M, Labry, C, et al., 2008. Seasonal
- variation of riverine nutrient inputs in the northern Bay of Biscay (France), and patterns of
- marine phytoplankton response. Journal of Marine Systems 72, 309-319.
- 1138
- Hammer, Ø., Harper, D.A.T., Ryan, P.D., 2001. Past: Paleontological Statistics Software
- Package for Education and Data Analysis. Palaeontologia Electronica, vol. 4, issue 1, art. 4:
- 9pp., 178kb. http://palaeo-electronica.org/2001\_1/past/issue1\_01.htm.
- 1142
- Harper, D.A.T. (ed.). 1999. Numerical Palaeobiology. John Wiley & Sons, Chichester.
- 1144
- Hoogakker, B.A., Chapman, M.R., McCave, I.N., Hillaire-Marcel, C., Ellison, C.R., Hall,
- 1146 I.R., Telford, R.J., 2011. Dynamics of North Atlantic deep water masses during the Holocene.
- Paleoceanography 26. https://doi.org/10.1029/2011PA002155.
- 1148
- Hurrell, JW, 1995. Decadal trends in the North Atlantic Oscillation: regional temperatures
- and precipitation. Science 269, 676-679.
- 1151

- Hurrell, JW, Kushnir, Y, Ottersen, G, Visbeck, M, 2003. The North Atlantic Oscillation:
- 1153 Climatic Significance and Environmental Impact. Geophysical Monograph Series 134, 279
- 1154 pp
- 1155
- 1156 Isemer, H.-J., Hasse, L., 1985. The Bunker Climate Atlas of the North Atlantic Ocean, 2 Vols.
- 1157 Springer, Berlin. 218 and 252 pp.
- 1158
- Joly, C., Visset, L., 2009. Evolution of vegetation landscapes since the Late Mesolithic on the
- French West Atlantic coast. Review of Palaeobotany and Palynology 154, 124-179.
- 1161
- Jouanneau, JM, Weber, O, Cremer, M, Castaing, P, 1999. Fine-grained sediment budget on
- the continental margin of the Bay of Biscay. Deep Sea Research Part II: Topical Studies in
- 1164 Oceanography 46, 2205-2220.
- 1165
- Kaplan, M.R., Wolfe, A.P., 2006. Spatial and temporal variability of Holocene temperature in
- the North Atlantic region. Quaternary Research 65, 223-231.
- 1168
- Kissel, C., Toer, A.V., Laj, C., Cortijo, E., Michel, E., 2013. Variations in the strength of the
- North Atlantic bottom water during Holocene. Earth Planetary Science Letters 369-370, 248-
- 1171 259.
- 1172
- Koutsikopoulos, C., Le Cann, B., 1996. Physical processes and hydrological structures related
- to the Bay of Biscay anchovy. Sci. Mar. 60, 9-19.
- 1175
- 1176 Lambert C., Vidal M., Penaud A., Combourieu-Nebout N., Lebreton V., Ragueneau O.,
- 1177 Gregoire G., 2017. Modern palynological record in the Bay of Brest (NW France): Signal
- calibration for palaeo-reconstructions. Review of Palaeobotany and Palynology 244, 13-25.
- 1179
- Lambert, C., Penaud, A., Vidal, M., Klouch, K., Gregoire, G., Ehrhold, A., Eynaud, F.,
- 1181 Schmidt, S., Ragueneau, O., Siano, R., 2018. Human-induced river runoff overlapping natural
- climate variability over the last 150 years: Palynological evidence (Bay of Brest, NW France).
- Global and Planetary Change 160, 109-122.
- 1184
- Lambert C., Vidal M., Penaud A., Le Roy P., Goubert E., Pailler Y., Stéphan P., Ehrhold A.,
- 1186 2019. Palaeoenvironmental reconstructions during the Meso- to Neolithic transition (9.2 5.3
- cal ka BP) in Northwestern France: palynological evidences. The Holocene 29, 380-402.
- 1188
- Lambert, C., Penaud, A., Vidal, M., Erhold, A., pers. com. North Atlantic oceanic and
- atmospheric configurations as Western Europe main environment and climate changes drivers
- over the late Holocene.
- 1192
- 1193 Lazure, P, Jégou, AM, 1998. 3D modelling of seasonal evolution of Loire and Gironde
- plumes on Biscay Bay continental shelf. Oceanologica Acta 21, 165-177.
- 1195
- 1196 Lazure, P., Dumas, F., Vrignaud, C., 2008. Circulation on the Armorican shelf (Bay of
- 1197 Biscay) in autumn. J. Mar. Syst. 72, 218-237.
- 1198
- Le Boyer, A., Charria, G., Le Cann, B., Lazure, P., Marié, L., 2013. Circulation on the shelf
- and the upper slope of the Bay of Biscay. Continental Shelf Research 55, 97-107.
- 1201

- Le Cann, B., Serpette, A., 2009. Intense warm and saline upper ocean inflow in the southern
- Bay of Biscay in autumn-winter 2006-2007. Continental Shelf Research 29, 1014–1025.
- Lesueur, P., Jouanneau, J.M., Boust, D., Tastet, J.P., Weber, O., 2001. Sedimentation rates
- and fluxes in the continental shelf mud fields in the Bay of Biscay (France). Continental Shelf
- 1206 Research 21, 1383-1401.
- 1207
- Lohmann, K., Drange, H., Bentsen, M., 2009. Response of the North Atlantic subpolar gyre to
- persistent North Atlantic oscillation like forcing. Climate Dynamics 32, 273-285.
- 1210
- 1211 Mangerud, J, Bondevik, S, Gulliksen, S, Karin Hufthammer, A, Høisæter, T, 2006. Marine
- 1212 14C reservoir ages for 19th century whales and molluscs from the North Atlantic. Quaternary
- 1213 Science Reviews 25, 3228-3245.
- 1214
- 1215 Marcott, S.A., Shakun, J.D., Clark, P.U., Mix, A.C., 2013. A reconstruction of regional and
- global temperature for the past 11,300 years. Science 339, 1198-1201.
- 1217
- 1218 Marret, F., Zonneveld, K.A.F., 2003. Atlas of modern organic-walled dinoflagellate cyst
- distribution. Review of Palaeobotany and Palynology 125, 1-200.
- 1220
- Marret, F., Scourse, J., Austin, W., 2004. Holocene shelf-sea seasonal stratification dynamics:
- 1222 A dinoflagellate cyst record from the Celtic Sea, NW European shelf. The Holocene 14, 689-
- 1223 696.
- 1224
- Mary, Y, Eynaud, F, Colin, C, Rossignol, L, Brocheray, S, Mojtahid, M, et al., 2017. Changes
- in Holocene meridional circulation and poleward Atlantic flow: the Bay of Biscay as a nodal
- 1227 point. Clim. Past 13, 201-216.
- 1228
- Mayewski, P.A., Rohling, E.E., Curt Stager, J., Karlén, W., Maasch, K.A., David Meeker, L.,
- 1230 Meyerson, E.A., Gasse, F., Vvan Kreveld, S., Holmgren, K., Lee-Thorp, J., Rosqvist, G.,
- Rack, F., Staubwasse, M., Schneider, R.R., Steig, E.J., 2004. Holocene climate variability.
- 1232 Quaternary Research 62, 243-255.
- 1233
- Menier, D., Tessier, B., Proust, J.-N., Baltzer, A., Sorrel, P., Traini, C., 2010. The Holocene
- 1235 transgression as recorded by incised-valley infilling in a rocky coast context with low
- sediment supply (southern Brittany, western France). Bulletin de la Société Géologique de
- 1237 France 181, 115-128.
- 1238
- 1239 Mertens, K.N., Verhoeven, K., Verleye, T., Louwye, S., Amorim, A., Ribeiro, S., ...
- 1240 González, C., 2009. Determining the absolute abundance of dinoflagellate cysts in recent
- marine sediments: the *Lycopodium* marker-grain method put to the test. Rev. Palaeobot.
- 1242 Palynol. 157, 238-252.
- 1243
- Mojtahid, M., Jorissen, F.J., Garcia, J., Schiebel, R., Michel, E., Eynaud, F., et al., 2013. High
- resolution Holocene record in the southeastern Bay of Biscay: Global versus regional climate
- signals. Palaeogeography, Palaeoclimatology, Palaeoecology 377, 28-44.
- 1247
- Mojtahid M., Durand M., Coste P-O., Toucanne S., Howa H., Nizou J., Eynaud F., Penaud
- 1249 A., 2019. Millennial-scale Holocene hydrological changes in the northeast Atlantic: New
- insights from 'La Grande Vasière' mid-shelf mud belt. The Holocene 29, 467-480.
- 1251

- Morley, A., Rosenthal, Y., Demenocal, P., 2014. Ocean-atmosphere climate shift during the
- mid-to-late Holocene transition. Earth Planet. Sci. Lett. 388, 18-26.
- 1254
- Morzadec-Kerfourn, M.-T., 1974. Variations de la ligne de rivage armoricaine au Quaternaire.
- 1256 Analyses polliniques de dépôts organiques littoraux. Mémoires de la Société Géologique et
- 1257 Minéralogique de Bretagne 17, 208 pp.
- 1258
- 1259 Morzadec-Kerfourn, M.-T., 1976. La signification écologique des dinoflagellés et leur intérêt
- pour l'étude des variations du niveau marin. Revue de Micropaléontologie 18, 229-235.
- 1261
- Morzadec-Kerfourn, M.-T., 1977. Les kystes de Dinoflagellés dans les sédiments récents le
- long des côtes bretonnes. Revue de Micropaléontologie 20, 157-166.
- 1264
- 1265 Morzadec-Kerfourn, M.-T., 1992. Upper Pleistocene and Holocene dinoflagellate cyst
- assemblages in marine environments of the Mediterranean Sea and the north-west Atlantic
- 1267 coast of France. In: Head, M.J., and Wrenn, J.H. (eds.), Neogene and Quaternary
- 1268 Dinoflagellate Cysts and Acritarchs: American Association of Stratigraphic Palynologists
- 1269 Foundation, Dallas, 121-132.
- 1270
- 1271 Morzadec-Kerfourn, M.-T., 1995. Coastline Changes in the Armorican Massif (France)
- During the Holocene. Journal of Coastal Research Special Issue 17, 197-203
- 1273
- Morzadec-Kerfourn, M.-T., 1997. Dinoflagellate cysts and the paleoenvironment of Late-
- 1275 Pliocene early-pleistocene deposits of Brittany, Northwest France. Quaternary Science
- 1276 Reviews 16, 883-898.
- 1277
- Naughton, F., Bourillet, J.-F., Sanchez Goni, M.F., Turon, J.-L., Jouanneau, J.-M., 2007.
- 1279 Long-term and millennial-scale climate variability in northwestern France during the last
- 1280 8850 years. The Holocene 17, 939-953.
- 1281
- Olsen, J., Anderson, N.J., Knudsen, M.F., 2012. Variability of the Atlantic Oscillation over
- the past 5,200 years. Nature Geoscience 5, 808-812.
- 1284
- Orme, L.C., Miettinen, A., Divine, D., Husum, K., Pearce, C., Van Nieuwenhove, N., Born,
- 1286 A., Mohan, R., Seidenkrantz, M.S., 2018. Subpolar North Atlantic sea surface temperature
- since 6 ka BP: Indications of anomalous ocean-atmosphere interactions at 4-2 ka BP.
- 1288 Quaternary Science Reviews 194, 128-142.
- 1289
- Ouguerram, A., Visset, L., 2001. Histoire de la végétation et première mise en évidence d'un
- milieu marin pendant l'Holocène dans la vallée de l'Erdre et le val de Gesvres (bassin versant
- de la Loire, Massif armoricain, France). Quaternaire 12, 189-199.
- 1293
- Pailler, Y., Nicolas, C., 2019. Une maison sous les dunes : Beg Ar Loued, île Molène,
- Finistère. Identité et adaptation des groupes humains en Mer d'Iroise à la transition IIIe-IIe
- millénaire avant notre ère. Edition Sidestone Press, Leiden. ISBN: 978-9-088-90380-9. 736
- 1297 pp.
- 1298
- Penaud, A., Eynaud, F., Turon, J.L., Zaragosi, S., Marret, F., Bourillet, J.F., 2008. Interglacial
- variability (MIS 5 and MIS 7) and dinoflagellate cyst assemblages in the Bay of Biscay
- 1301 (North Atlantic). Marine Micropaleontology 68, 136-155.

1302

- 1303 Pingree, RD, Le Cann, B, 1989. Celtic and Armorican slope and shelf residual currents.
- 1304 Progress in Oceanography 23, 303-338.

1305

- 1306 Pingree, RD, Le Cann, B, 1992a. Three anticyclonic Slope Water Oceanic eDDIES
- 1307 (SWODDIES) in the southern Bay of Biscay in 1990. Deep Sea Research Part A.
- 1308 Oceanographic Research Papers 39, 1147-1175.

1309

- Pingree, RD, Le Cann, B, 1992b. Anticyclonic eddy X91 in the southern Bay of Biscay, May
- 1311 1991 to February 1992. Journal of Geophysical Research 97, 14353-14.

1312

- 1313 Pouzet, P., Maanan, M., Piotrowska, N., Baltzer, A., Stéphan, P., Robin, M., 2018.
- 1314 Chronology of Holocene storm events along the European Atlantic coast: New data from the
- 1315 Island of Yeu, France. Progress in Physical Geography 42, DOI:
- 1316 10.1177/0309133318776500.

1317

- Puillat, I, Lazure, P, Jégou, AM, Lampert, L, Miller, PI, 2004. Hydrographical variability on
- the French continental shelf in the Bay of Biscay, during the 1990s. Continental Shelf
- 1320 Research 24, 1143-1163.

1321

- Reid, P.C., 1974. Gonyaulacacean dinoflagellate cysts from the British Isles. Nova Hedwigia
- 1323 25, 579-637.

1324

- Reid, P.C., 1975. A regional sub-division of dinoflagellate cysts around the British Isles. The
- 1326 New Phytologist 75, 589-603.

1327

- Reimer, P.J., Bard, E., Bayliss, A., Beck, J.W., Blackwell, P.G., Ramsey, C.B., et al., 2013.
- 1329 IntCal13 and Marine13 Radiocarbon Age Calibration Curves 0-50,000 Years cal BP.
- 1330 Radiocarbon 55, 1869-1887.

1331

- Renssen, H., Seppä, H., Crosta, X., Goosse, H., Roche, D.M., 2012. Global characterization
- of the Holocene Thermal Maximum. Quaternary Science Reviews 48, 7-19.

1334

- Rochon, A., Vernal, A.d., Turon, J.-L., Matthießen, J., Head, M., 1999. Distribution of recent
- dinoflagellate cysts in surface sediments from the North Atlantic Ocean and adjacent seas in
- 1337 relation to sea-surface parameters. American Association of Stratigraphic Palynologists
- 1338 Contribution Series. 35, 1-146.

1339

- Rossignol, M., 1964. Hystrichosphères du Quaternaire en Méditerranée orientale dans les
- sédiments pléistocènes et les boues marines actuelles. Revue de Micropaléontologie 7, 83-99.

1342

- Rossignol, M., Gayet, M., Dubertret, L., André, C., Delienne, L., 1969. Sédimentation
- palynologique dans le domaine marin quaternaire de Palestine. Notes et Mémoires Moyen-
- 1345 Orient 10, 272 pp.

1346

- Ruddiman, W.F., Fuller, D.Q., Kutzbach, J.E., Tzedakis, P.C., Kaplan, J.O., Ellis, E.C.,
- Vavrus, S.J., Roberts, C.N., Fyfe, R., He, F., Lemmen, C., Woodbridge, J., 2016. Late
- Holocene climate: natural or anthropogenic? Rev. Geophys. 54, 93-118.

1350

- Solabarrieta, L., Rubio, A., Castanedo, S., Medina, R., Charria, G., Hernandez, C., 2014.
- Surface water circulation patterns in the southeastern Bay of Biscay: New evidences from HF
- radar data. Continental Shelf Research 74, 60-76.

1354

- 1355 Solignac, S., Giraudeau, J., de Vernal, A., 2006. Holocene sea surface conditions in
- thewestern North Atlantic: spatial and temporal heterogeneities. Paleoceanography 21,
- 1357 10.1029/2005PA001175.

1358

- Solignac, S., Grelaud, M., de Vernal, A., Giraudeau, J., Moros, M., McCave, I.N., Hoogakker,
- 1360 B., 2008. Reorganization of the upper ocean circulation in the mid-Holocene in the
- northeastern Atlantic. Can. J. Earth Sci. 45, 1417-1433.

1362

- Sorrel, P., Debret, M., Billeaud, I., Jaccard, S.L., McManus, J.F., Tessier, B., 2012. Persistent
- 1364 non-solar forcing of Holocene storm dynamics in coastal sedimentary archives. Nature
- 1365 Geoscience 5, 892-896.

1366

- 1367 Steinhilber, F., Beer, J., Zröhlich, C., 2009. Total solar irradiance during the Holocene.
- 1368 Geophysical Research Letters 36, L19704.

1369

- 1370 Stéphan, P., Pailler, Y., Tresset, A., Gandois, H., 2013. Changements paléogéographiques de
- 1371 l'archipel de Molène (Finistère, Bretagne, France): implications sur les peuplements humains
- du Néolithique à l'Age du Bronze. In Daire, M.Y., Dupont, C., Baudry, A., Billard, C., Large,
- 1373 J.M., Lespez, L., Normand, E., Scarre, C., (Eds.). Ancient Maritime Communities and the
- 1374 Relationship between People and Environment along the European Atlantic Coasts.
- 1375 Proceedings of the HOMER 2011 Conference, Vannes (France), British Archaeological
- 1376 Reports, International Series 2570, Oxford: Archaeopress, 647-660.

1377

- 1378 Stéphan, P., Goslin, J., Pailler, Y., Manceau, R., Suanez, S., Van Vliet-Lanoë, B., Hénaff, A.,
- 1379 Delacourt, C., 2015. Holocene salt-marsh sedimentary infillings and relative sea-level
- changes in West Brittany (France) from foraminifera-based transfer functions. Boreas 44,
- 1381 153-177.

1382

- 1383 Stéphan, P., Marguerie, D., Aoustin, D., Fichaut, B., Suanez, S., 2018. Changements
- paléogéographiques dans l'archipel de Molène, du Néolithique à aujourd'hui. In Y. Pailler
- and C. Nicolas (dir.). Une maison sous les dunes : Beg Ar Loued, île Molène, Finistère.
- 1386 Identité et adaptation des groupes humains en Mer d'Iroise à la transition IIIe-IIe millénaire
- avant notre ère. Edition Sidestone Press, Leiden., pp.69-107. ISBN: 978-9-088-90380-9.

1388

- 1389 Stéphan, P., Verdin, F., Arnaud-Fassetta, G., Bertrand, F., Eynaud, F., García-Artola, A.,
- Bosq, M., Culioli, C., Suanez, S., Coutelier, C., Bertran, P., Colin, A., Costa, S., 2019.
- 1391 Holocene coastal changes along the Gironde estuary (SW France): new insights from the
- North Medoc peninsula beach/dune system. Quaternaire 30, 47-75.

1393

- Stockmarr, J., 1971. Tablets with spores used in absolute pollen analysis. Pollen et Spores 13,
- 1395 615-621.

1396

- 1397 Stuiver, M., Reimer, P.J., 1993. Extended 14C database and revised CALIB radiocarbon
- calibration program. Radiocarbon 35, 215-230.

1399

- Sutton, R., Allen, M., 1997. Decadal predictability of North Atlantic sea surface temperature
- 1401 and climate. Nature 388, 563-567.
- 1402
- Tenaillon, M.I., Charcosset, A. 2011. A European perspective on maize history. C. R. Biol.
- 1404 334, 221-228.
- 1405
- 1406 Ters, M, Planchais, N, Azema, C, 1968. L'évolution de la basse vallée de la Loire, à l'aval de
- Nantes, à la fin du Würm et pendant la transgression flandrienne. Bulletin de l'Association
- 1408 française pour l'étude du quaternaire 5, 217-246
- 1409
- 1410 Thornalley, D.J.R., Elderfield, H., McCave, I.N., 2009. Holocene oscillations in temperature
- and salinity of the surface subpolar North Atlantic. Nature 457, 711-714.
- 1412
- 1413 Tisdall, E.W., McCulloch, R.D., Sanderson, D.C.W., Simpson, I.A., Woodward, N.L., 2013.
- 1414 Living with sand: A record of landscape change and storminess during the Bronze and Iron
- 1415 Ages Orkney, Scotland. Quaternary International 308-309, 205-215.
- 1416
- 1417 Tréguer, P, Goberville, E, Barrier, N, L'Helguen, S, Morin, P, Bozec, Y, et al., 2014. Large
- 1418 and local-scale influences on physical and chemical characteristics of coastal waters of
- 1419 Western Europe during winter. Journal of Marine Systems 139, 79-90.
- 1420
- 1421 Turon, J. L., 1984. Le palynoplancton dans l'environnement actuel de l'Atlantique Nord-
- 1422 oriental. Evolution climatique et hydrologique depuis le dernier maximum glaciaire.
- 1423 Mémoires de l'Institut de Géologie du Bassin d'Aquitaine 17, 313 pp.
- 1424
- van Vliet-Lanoe, B., Penaud, A., Henaff, A., Delacourt, C., Fernane, A., Goslin, J.,
- Hallegouet, B., Le Cornec, E., 2014. Middle- to late-Holocene storminess in Brittany (NW
- 1427 France): part II the chronology of events and climate forcing. The Holocene 24, 434-453.
- 1428
- Van Vliet-Lanoe, B., Goslin, J., Hénaff, A., Hallégouët, B., Delacourt, C., Le Cornec, E.,
- 1430 Meurisse-Fort, M.. 2016. The Holocene formation and evolution of coastal dune ridges,
- 1431 Brittany (France).CR Géosciences 348, 462-470.
- 1432
- 1433 Vincent, A, Kurc, G, 1969. Hydrologie. Variations saisonnières de la situation thermique du
- 1434 golfe de gascogne en 1967. Revues travaux Institut pêches maritimes 33, 79-96.
- 1435
- 1436 Vinther, B.M., Clausen, H.B., Johnsen, S.J., Rasmussen, S.O., Andersen, K.K., Buchardt,
- 1437 S.L., Dahl-Jensen, D., Seierstad, I.K., Siggaard-Andersen, M.-L., Steffensen, J. P., Svensson,
- 1438 A., Olsen, J., Heinemeier, J., 2006. A synchronized dating of three Greenland ice cores
- 1439 throughout the Holocene. Journal of Geophysical Resaerch 111,
- 1440 https://doi.org/10.1029/2005JD006921.
- 1441
- 1442 Voelker, A.H.L., Colman, A., Olack, G., Waniek, J.J., Hodell, D., 2015. Oxygen and
- hydrogen isotope signatures of Northeast Atlantic water masses. Deep Sea Research Part II:
- 1444 Topical Studies in Oceanography 116, 89-106.
- 1445
- Wall, D., Dale, B., Lohmann, G.P., Smith, W.K., 1977. The environment and climatic
- distribution of dinoflagellate cysts in modern marine sediments from regions in the north and
- south Atlantic oceans and adjacent seas. Marine Micropaleontology 2, 121-200.
- 1449

- Wanner, H., Beer, J., Bütikofer, J., Crowley, T.J., Cubasch, U., Flückiger, J., et al., 2008.
- 1451 Mid- to Late Holocene climate change: an overview. Quaternary Science Reviews 27, 1791-
- 1452 1828.

1453

- Williams, D.B., 1971. The occurrence of Dinoflagellates in marine sediments. In the
- Micropaleontology of Ocean, Funnel B.M. and Riedel W.R. Edit., 231-243.

1456

- 1457 Yelekçi, O., Charria, G., Capet, X., Reverdin, G., Sudre, J., Yahia, H., 2017. Spatial and
- seasonal distributions of frontal activity over the French continental shelf in the Bay of
- Biscay. Continental Shelf Research 144, 65-79.

1460

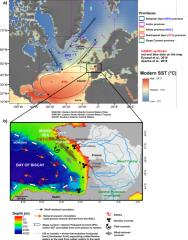
- 1461 Zaragosi, S., Eynaud, F., Pujol, C., Auffret, G., Turon, J.-L., Garlan, T., 2001. Initiation of the
- 1462 European deglaciation as recorded in the northwestern Bay of Biscay slope environments
- 1463 (Meriadzek Terrace and Trevelyan Escarpment): a multi-proxy approach. Earth Planetary
- 1464 Science Letters 188, 493-507.


1465


- Zonneveld, K.A.F., Marret, F., Versteegh, G.J.M., Bogus, K., Bonnet, S., Bouimetarhan, I., et
- al., 2013. Atlas of modern dinoflagellate cyst distribution based on 2405 data points. Review
- of Palaeobotany and Palynology 191, 1-197.

1469


- Zumaque, J., Eynaud, F., de Vernal, A., 2017. Holocene paleoceanography of the Bay of
- 1471 Biscay: evidence for west-east linkages in the North Atlantic based on dinocyst data.
- 1472 Palaeogeogr. Palaeoclimatol. Palaeoecol. 468, 403-413.




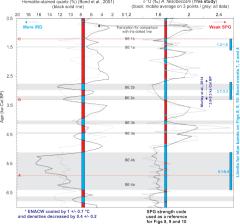


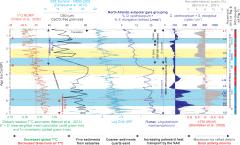





















Code	Depth (cm)	Sample nature	Age 14C BP	Error	Age min ( <u>mean</u> ) max Cal BP
SacA41576	$o^*$	Turritella communis	720	30	457( <b>481</b> )505
SacA 32019	$29^{*}$	Bivalve	715	35	451( <b>477.5</b> )504
SacA 32020	50	Turritella communis	645	30	305( <b>386.5</b> )468
Poz-71200	<i>79</i> *	Turritella communis	820	30	501( <b>525</b> )549
SacA 32021	91	Turritella communis	1340	30	923( <b>940.5</b> )958
SacA38446	101	Bivalve	1505	30	1049( <b>1115</b> )1181
SacA39684	120	Turritella communis	1765	30	1297( <b>1339.5</b> )1382
SacA39683	151	Turritella communis	2180	35	1713( <b>1793</b> )1873
SacA 32022	165	Turritella communis	2600	30	2307( <b>2326.5</b> )2346
SacA38447	170	Turritella communis	2750	30	2360( <b>2424.5</b> )2489
SacA 32023	187	Turritella communis	3080	30	2777( <b>2851.5</b> )2926
SacA55615	200	Bivalve	3410	30	3219( <b>3294.5</b> )3370
SacA 32024	203*	Dentalium	3695	30	3560( <b>3627</b> )3694
SacA55616	210	Turritella communis	3895	30	3834( <b>3869</b> )3904
Poz-71201	220	Turritella communis	3875	35	3720( <b>3823</b> )3926
SacA39682	220 *	Turritella communis	3425	35	3218( <b>3301.5</b> )3385
SacA55617	234	Bivalve	4265	30	4288( <b>4366.5</b> )4445
SacA55618	244	Bivalve	4450	30	4565( <b>4646</b> )4727
SacA39681	250*	Turritella communis	4940	35	5345( <b>5405</b> )5465
SacA39680	278	Turritella communis	5205	35	5583( <b>5622.5</b> )5662
SacA 32025	315	Turritella communis	5650	30	5997( <b>6096</b> )6195
SacA38448	316	Turritella communis	5630	30	5995( <b>6089</b> )6183
SacA 32026	360	Bivalve	6200	30	6667( <b>6698</b> )6729
SacA 32027	376	Turritella communis	6415	30	6910( <b>6952</b> )6994
SacA38449	385	Turritella communis	6480	30	6967( <b>7064</b> )7161

Table 1

CBT-CS11 data	Figures with data (D for Dinocyst and P for Pollen)	Methodology and/or Interpretation of the signal	
Radiocarbon dates	Table 1, Figure 1a	Calibration with the Calib 7.1 software using the calibration curve IntCal13 (Stuiver and Reimer, 1993; Reimer et al., 2013), with a reservoir age of -324 years (Mangerud et al., 2006)	
Age model	Figure2b	Bchron package under the R program version 3.5.1	
Palynomorph concentrations	Figures 3b (D), 3d (P), 5	Marker grain method with <i>Lycopodium</i> spores (de Vernal et al., 1999; Mertens et al., 2009):	
Pollen (P) – Dinocysts (D)	(D)	calibrated tablets of known numbers of <i>Lycopodium</i> spores are added to each sample before chemical treatments (Stockmarr, 1971)	
Palynomorph fluxes	Figures 3b (D), 3d (P), 9 (P and D)	Multiplication of concentrations (taxa/cm³) by sedimentation rates (cm/kyr), fluxes expressed in taxa/cm²/kyr	
Dominance index	Figures 3a (D), 3c (P)	Dominance ranges from 0 (all taxa are equally present) to 1 (one taxon dominates the community completely)	
Diversity (Margalef) index	Figures 3a (D), 3c (P)	Number of taxa per sample (S) and Margalef's richness index: $(S-1)/\ln(n)$ , where n is the number of individuals counted in each sample	
Major pollen taxa in assemblages	Figure 4b	Pollen percentages are calculated using a main sum excluding <i>Pinus</i> , spores, and indeterminable pollen grains	
Major dinocyst taxa in	Figures 4a (in depth), 5	Dinocyst assemblages are described by the percentages of each species calculated on the basis	
assemblages	(in age)	of the total dinocyst sum including unidentified taxa and excluding pre-Quaternary specimens.	
Sum <i>O. centrocarpum</i> and S. elongatus	Figure 8	Grouping of "North Atlantic subpolar gyre influence" taxa according to Detrended Correspondence Analysis analysis performed on dinocyst communities and other environmental variables (Data in Brief). Percentages calculated without Lmac in the main cyst sum.	
Ratio <i>O. centrocarpum</i> over	Figure 9	Ratio between North Atlantic Current (NAC) tracer and estuarine (Loire) tracer so as to discuss	
L. machaerophorum		oceanic versus continental influences at the mid-shelf core location	
Ratio Corylus over Quercus	Figure 9	As trees in general suffer deforestation in parallel with the increase in Poaceae, the ratio <i>Corylus</i>	
		over Quercus makes it possible to highlight the more pronounced/rapid decline of the corylaie	
Ratio Dinocyst / Pollen	Figure 10	Marine versus strict continental tracer allowing to address the influence of both compartments	
	F: 10	(aquatic and terrestrial realms) in the fine sediment deposits of the mid-shelf	
Sum <i>S. quanta</i> and	Figure 10	Grouping of "Coastal heterotrophic" taxa according to Detrended Correspondence Analysis	
Echinidinium spp.		analysis performed on dinocyst communities and other environmental variables (Data in Brief).  Percentages calculated without Lmac in the main cyst sum.	

δ <sup>13</sup> C and δ <sup>18</sup> O (‰VPDB)  A. falsobeccarii	Figures 6, 7	Foraminifera cleaned in a methanol ultrasonic bath for a few seconds, then roasted under vacuum at 380°C for 45 min to remove organic matter. Measurements at the IRMS platform: MAT253 mass spectrometer coupled with a KIEL IV preparation line for benthic species (PSO, Plouzané)
$\delta^{13}$ C and $\delta^{18}$ O (%VPDB)	Figure 6	Mojtahid et al., 2019. Measurements on the GasBenchII platform (PSO, Plouzané)
C. refulgens		
D50 CaCO₃-free grain-size	Figure 8	Mojtahid et al., 2019. Sediment decarbonatation with 1 M hydrochloric acid. Laser diffraction
		particle size analyzer (Malvern™ Mastersizer 3000; LPG-BIAF, Angers)
XRF data : Log (Zr/Al)	Figure 8	Proxy for coarser sediments quartz-sand according to Canonical Correspondence Analysis
		conducted on XRF data

Table 2