

Assessing the spatiotemporal dynamics of endangered mammals through local ecological knowledge combined with direct evidence: the case of pangolins in Benin (West Africa)

S. Zanvo, Philippe Gaubert, C.A.M.S. Djagoun, A.F. Azihou, B. Djossa, B.

Sinsin

▶ To cite this version:

S. Zanvo, Philippe Gaubert, C.A.M.S. Djagoun, A.F. Azihou, B. Djossa, et al.. Assessing the spatiotemporal dynamics of endangered mammals through local ecological knowledge combined with direct evidence: the case of pangolins in Benin (West Africa). Global Ecology and Conservation, 2020, 23, art. e01085 [12 p.]. 10.1016/j.gecco.2020.e01085 . hal-02887960

HAL Id: hal-02887960 https://hal.science/hal-02887960v1

Submitted on 22 Aug 2022

HAL is a multi-disciplinary open access archive for the deposit and dissemination of scientific research documents, whether they are published or not. The documents may come from teaching and research institutions in France or abroad, or from public or private research centers. L'archive ouverte pluridisciplinaire **HAL**, est destinée au dépôt et à la diffusion de documents scientifiques de niveau recherche, publiés ou non, émanant des établissements d'enseignement et de recherche français ou étrangers, des laboratoires publics ou privés.



Distributed under a Creative Commons Attribution - NonCommercial 4.0 International License

Version of Record: https://www.sciencedirect.com/science/article/pii/S2351989419307905 Manuscript_482a4676d635b9a4d2210c1d8012f4a1

1	Assessing the spatiotemporal dynamics of endangered mammals through local ecological
2	knowledge combined with direct evidence: the case of pangolins in Benin (West Africa).
3	
4	Stanislas Zanvo ^{1,2*} , Philippe Gaubert ^{2,3} , Sylvestre C.A.M. Djagoun ¹ , Akomian F. Azihou ¹ ,
5	Bruno Djossa ¹ , Brice Sinsin ¹
6	¹ Laboratory of Applied Ecology, University of Abomey-Calavi, Faculty of Agronomic
7	Sciences, University of Abomey-Calavi, 01 BP 526, Cotonou, Benin
8	² Laboratoire Evolution et Diversité Biologique, UPS/CNRS/IRD, Université Paul Sabatier,
9	118 route de Narbonne, Bât. 4R1, 31062 Toulouse, France
10	³ CIIMAR, Terminal de Cruzeiros do Porto de Leixões, Avenida General Norton de Matos,
11	S/N, 4450-208 Matosinhos, Portugal
12	* Corresponding author: Stanislas Zanvo - zanvostanislas@yahoo.fr
13	
14	Abstract
15	Although pangolins are considered to be one of the most trafficked wild mammals in the world,
16	their conservation status remains uncertain through most of their ranges, and notably in western
17	Africa. Using local ecological knowledge in combination with direct occurrence evidence, we
18	assessed the distribution and abundance of the white-bellied pangolin (Phataginus tricuspis)

organised focus groups with local hunters in 312 villages within sampling units of 25 km x 25
km covering the whole country. Participatory maps of past and current geographic ranges of
pangolins combined with direct evidence (96 collected scales) suggested that the white-bellied

and the giant pangolin (Smutsia gigantea) in Benin over the last two decades (1998 - 2018). We

23 pangolin had a wide distribution and reached higher latitudes than previously known, whereas

the giant pangolin could be restricted to a single forest and has been absent from the northern 24 part of the country over at least the last two decades. Local hunters perceived a significant 25 decline of the white-bellied pangolin (range contraction = 31 % in 20 years) and almost 26 unanimously an extirpation of the giant pangolin (93%), the latter being restricted to the Alibori 27 forest reserve (northern Benin). Protected areas were identified as the main potential occurrence 28 zones for pangolins: 77 and 100 % of the potential geographic ranges of the white-bellied and 29 the giant pangolins, respectively, overlapped partially or totally with the protected area network 30 of Benin. Using a generalized linear model, we showed that the probability of reporting recent 31 observations of the white-bellied pangolin was significantly higher for villages near protected 32 areas and distant from main roads. The forests perceived as having sustainable populations of 33 white-bellied pangolins were the Lama Forest reserve (southern Benin) and the complex 34 comprising Monts Kouffé - Wari Maro - Ouémé supérieur (central Benin), a view that was 35 36 supported by the great number of direct occurrence evidence collected in those areas. Overall, our study highlights an important geographic range contraction of the white-bellied pangolin 37 and a possible entire extirpation of the giant pangolin over the last two decades in Benin. 38

39

Key words: geographic range, local ecological knowledge, pangolins, population decline, local
extirpation, Benin

43 **1. Introduction**

Pangolins (Pholidota, Mammalia), or scaly anteaters, are one of the most trafficked wild 44 mammals in the world (Challender and Waterman, 2017; Heinrich et al., 2017). They are facing 45 unprecedented levels of harvesting to supply local bushmeat market networks (Mambeya et al., 46 2018) and, more importantly, to feed the ever-increasing demand from the Chinese Traditional 47 Medicine market (Challender et al., 2015; Boakye et al., 2016; Heinrich et al., 2016; Mwale et 48 al., 2017; Ingram et al., 2019). Because of a recent decline of the Asian pangolin populations, 49 an illegal, international trade sourcing from Africa into Asia has emerged (Baker et al., 2014; 50 TRAFFIC/WWF-UK, 2018; Challender et al., 2020), likely facilitated by the increasing 51 economic ties between East Asia (China) and many African countries (Ingram et al., 2019). 52 These trafficking routes probably follow the same criminal networks as the ivory trade 53 54 (TRAFFIC, 2019).

Globally, around 895,000 pangolins were trafficked since the early 19th century (Challender et 55 al., 2020) and the Gulf of Guinea is one of the main hub of the trade (Ingram et al., 2019). 56 Although recent investigations using CITES trade data (Challender et al., 2015; Heinrich et al., 57 2016), bushmeat and traditional medicine market surveys (Boakye et al., 2016; Ingram et al., 58 2018; Mambeya et al., 2018; Ingram et al., 2019) and DNA profiling of seized scales (Zhang 59 et al., 2015; Mwale et al., 2017) have shed light on the extent of the pangolin trade in Africa, 60 the ecology, distribution and population trends of the four species occurring across the continent 61 remain poorly studied. 62

Understanding spatiotemporal changes in distribution and abundance, and their drivers is a
prerequisite for implementing successful wildlife conservation actions (Parry and Peres, 2015).
Such investigations have been carried out in part of the ranges for *Manis pentadactyla*, *M*. *crassicaudata, and M. javanica* in China and Bangladesh (Nash *et al.*, 2016; Trageser *et al.*,
2017) and *Smutsia temminckii* in southern African (Pietersen *et al.*, 2016). Ingram *et al.* (2019)

highlighted the need of baseline ecological data for African pangolins in West Africa to inform
policy makers and implement efficient conservation efforts. As such, investigating the
spatiotemporal dynamics of African pangolins can help design effective conservation strategies
at the country and continental scales.

72 Two species of pangolins are reported to occur in Benin: the white-bellied pangolin (*Phataginus* tricuspis) and the giant pangolin (Smutsia gigantea). The white-bellied pangolin is considered 73 Endangered on both the IUCN Red List and the Red List for Benin, whereas the giant pangolin 74 is considered Endangered on the IUCN Red List and Critically Endangered on the Red List for 75 Benin. A certain number of discrepancies exist between the geographic range delineated for 76 each species on the Red List for Benin (Akpona and Daouda, 2011) and the global IUCN Red 77 List assessments (Pietersen et al., 2019; Nixon et al., 2019). Indeed, the IUCN Red List 78 79 suggested the uncertain presence (i.e. possible extinction, no recent observations) of the giant pangolin in northern Benin (citing Akpona and Daouda, 2011) and a latitudinally limited 80 (6°10'-10°0' N) distribution of the white-bellied pangolin, whereas the Red List for Benin 81 showed a widespread distribution of both species in the national parks and forest reserves from 82 southern to northern Benin. 83

In West Africa, pangolins are used for nutritional, medicinal and spiritual purposes, those 84 having constituted drivers of population decline since the last three decades (Soewu et al., 85 2020). There is an urgent need to re-assess the distribution and population trends of the two 86 species occurring in Benin, given the human-induced pressures that pangolins are facing, which 87 combine agricultural activities and road infrastructure development (Mama et al., 2013; Alohou 88 et al., 2017) and the local trade for bushmeat and traditional medicine (Codjia et al., 2004; 89 Akpona et al., 2008; Djagoun and Gaubert, 2009; Djagoun et al., 2012; S. Zanvo, unpublished 90 data). In addition, the international trafficking network has probably reached pangolin 91 populations in Benin, with 513 kg of pangolin scales recently seized at the international airport 92

93 of Cotonou (March 2018; Ingram *et al.*, 2019). So far, only one local-scale study has
94 investigated the ecological aspect of the white-bellied pangolin in Benin (in the Lama forest
95 reserve; Akpona *et al.*, 2008).

Large-scale (here, countrywide) assessments of species' distribution and population trends are 96 especially challenging for nocturnal and elusive species such as pangolins (Thompson, 2004; 97 Pillay et al., 2011). The lack of country-scale and long term data in Benin hampers a literature-98 based analysis, which can provide an alternative to surveys in countries where there is a paucity 99 of research (Mota-Vargas and Rojas-Soto, 2012). In this context, the use of local ecological 100 knowledge (LEK) represents a cost-effective, reliable approach for monitoring past and current 101 species distribution and population trends at large scales (Silvertown, 2009; Turvey et al., 102 103 2014). LEK has received growing interest in ecology over the last two decades (Brook et al., 104 2008; Bélisle et al., 2018). This approach is especially appropriate in tropical regions where people depend mainly on natural resources (Pardo de Santayana and Macía, 2015) and where 105 collection of biological data is scarce (Lima et al., 2017; Martinez-Levasseur et al., 2017), such 106 as in Benin (Gaillard, 2010). LEK has been recommended for studying the distribution and 107 population trends of cryptic and threatened species (Turvey et al., 2014), and has been used to 108 study the distribution and conservation status of pangolins in Asia (Nash et al., 2016; Trageser 109 et al., 2017) and southern Africa (Pietersen et al., 2016). 110

Our study combines LEK with sampling of direct occurrence evidence to assess over the last two decades (1) the distribution of the white-bellied and giant pangolins in Benin, (2) the perceptions of local hunters on their population trends, and (3) the landscape drivers influencing the current geographic distribution of pangolins.

115

116 **2. Material and Methods**

The study was conducted from April 2018 to March 2019 in the Republic of Benin, at a 118 countrywide scale. Benin is located between latitudes 6°10' - 12°25' N and longitudes 0°45' -119 3°55'E (Fig. 1). The country covers 114,673 km² with an estimated population of c. 10 M 120 inhabitants (INSAE, 2013). Benin is subdivided into three ecological regions (White, 1983): 1) 121 the Guineo-Congolian region located 6°10' - 7°15' N and characterized by bimodal rainfalls, 122 2) the Sudano-Guinean region extending 7°15' - 9°45' N, and 3) the Sudanian region between 123 9°45' - 12°25' N, both characterized by unimodal rainfalls. Benin shows a highly human-124 dominated landscape with mosaics of natural vegetation including savannah and forest patches 125 (White, 1983). Natural vegetation represents 26 % of total land area with 23.3 % of protected 126 127 areas patchily distributed across two national parks and 56 forest reserves (CENAGREF/PAPE, 2013). Forests are classified into two groups according to the national forest legislation: forest 128 reserves, protected and managed by public forest agents and community forests managed by 129 local communities (CENAGREF/PAPE, 2013). White-bellied and giant pangolins have been 130 reported to occur in most of the Beninese forest reserves and in some community forests 131 (Akpona and Daouda, 2011). The white-bellied pangolin has been confirmed through scientific 132 investigation exclusively in the Lama forest, southern Benin (Akpona et al., 2008), whereas the 133 giant pangolin was documented over three decades ago in the hunting zone of the Pendjari 134 Biosphere Reserve, northern Benin (Sayer and Green, 1984). 135

136 2.2. Sampling design and data collection

Benin was subdivided into 228 grids of 25 km x 25 km using ArcMap 10.1 (ESRI Inc.) (Fig.
1). At this grid size, 80 % of the sampling units included a core of natural or semi-natural
vegetation (potential hunting zones) with human presence, essential for collecting LEK. Fortysix grids were not considered due to the absence of villages within their boundaries. In southern,
central and a part of northern regions, grid-based surveys were conducted within 122 grids. This

sampling approach was not carried out for the remaining 48 grids in northern Benin and two 142 incomplete grids (i.e. a small portion of grid cell without any potential habitat) in central Benin. 143 We restricted our grid-based sampling efforts in northern Benin since we were able to gather 144 grid level data for these areas from the Pendjari and W National Parks staff, in addition to 145 professional hunters' associations (wildlife hunting management organizations, AVIGREF and 146 professional hunter organizations from the departments of Borgou and Alibori, ACPBA) and 147 former poachers. These structures (AVIGREF and ACPBA) are affiliated to the two National 148 Parks (Pendjari and W respectively). The two small portions of grid located in the central were 149 covered by discussions in neighbouring grid cells. 150

We gathered information on the past and current occurrence of pangolins on the basis of key-151 respondent surveys in villages surrounded by habitats potentially favourable to pangolins 152 (forest, tree and shrub savannah, gallery forest, wetland, swamped forest and old plantation). 153 Target villages were selected using the source origins of the pangolins found in 49 bushmeat 154 and traditional medicine markets (S. Zanvo, unpublished data) and the potential habitats 155 identified during meetings with stakeholder groups (and sometimes through informal 156 interviews when we did not detain any prior information). At least one village per grid was 157 sampled, except in the northern region where we were able to collect data for many grids from 158 a reduced grid number. The sampling efforts varied from a grid to another according to the 159 spatial extent of hunters' LEK, potential habitat diversity and size, and the presence of direct 160 evidence. We used a focus group technique to collect data with different stakeholder groups 161 (hunters, rangers and former poachers), except the wildlife-monitoring officers with whom we 162 performed individual interviews before starting data collection in the Pendjari and W National 163 Parks. Focus group technique is a cost effective approach that has been widely used for 164 addressing biodiversity conservation issues, notably in surveys of local communities with a 165 similar hunting background to ours (Nyumba et al., 2018). Such an approach was relevant in 166

the Beninese context where local hunters are likely to avoid giving their opinion individually,
fearing negative repercussions from forest management authorities (S. Zanvo, pers. obs. March
2018). Moreover, hunting fraternities are known to exist across Benin, with memberships
following well-defined internal rules to keep secrets and knowledge (Kougniazondé *et al.*,
2014).

Focus groups participants were identified through informal interviews with villagers and 172 mediated by local community leaders and/or gatekeepers (the authorities of particular divinities 173 'Vodoun' or a secret organizations in villages) whom assisted us during exchanges but not as 174 respondents. Single focus groups (8 - 15 persons) were organized in 312 villages. Respondents 175 selected to participate in the focus groups were local hunters, at least thirty years old generally, 176 volunteers and having long-term (>10 years) residency in the area (Kotschwar Logan et al., 177 2015). However, in some villages, twenty years old hunters were also involved in the focus 178 groups because they were strongly recommended as knowledgeable persons for recent 179 observations of pangolins. They have just provided information on the frequency of 180 observing/harvesting pangolins and potential habitats during the last five years. Snowball 181 sampling approach (Berg, 2001) was used to collect additional, potential occurrence sites of 182 pangolins with non-participants (i.e. people not included in the focus groups) who provided us 183 direct evidence at the end of focus groups. A local translator was used in some villages, 184 generally a student able to speak French in order to facilitate discussion with participants. All 185 participants were guaranteed confidentiality and anonymity before starting discussion. Groups 186 of participants were all composed of adult males, with at least one experienced hunter (over 50 187 years old) able to give us accurate trends on species dynamics over the last two decades. We 188 started surveys in southern Benin around two reference habitats close to our home institution: 189 the forest reserves of Pahou (unknown absence/presence) and Lama (confirmed presence). 190

These first two 'pilot' focus groups allowed us to validate our protocol before the countrywidesurvey.

193 A colour poster and an identification guide comprising the four African pangolin species were used to guide the debate during the focus groups (Beaudreau et al., 2011; Kotschwar Logan et 194 al., 2015). The poster comprised nine photographs of native mammals, with two photographs 195 of pangolins, and three photographs of non-native mammals. The combination of native and 196 non-native mammals on the poster was necessary to be sure that local hunters were able to 197 genuinely identify pangolins, in order to avoid any social desirability bias (Krumpal et al., 198 2013). For each pangolin species, the identification guide showed the different parts (head, 199 belly, tail and scales) of the animal in order to optimize identification by participants. 200 Discussions were conducted following three steps: 1) identification of mammalian species by 201 202 respondents on the poster; 2) identification of pangolin species occurring in the local environment (and based on the identification guide); 3) answer to a short questionnaire. During 203 204 the focus groups, participants were asked to identify the mammals that occur in their local environment and give their local names. If pangolins were included in the list, participants were 205 asked to spot the species they refer to among the four African species on the identification 206 guide. When the species was accurately identified, participants were asked to give their 207 perceptions on the abundance trends over the past 20 years (2018, 2013, 2008 and 1998), and 208 to list the drivers of these trends and the potential occurrence sites within the grid extent. The 209 proposed response options for characterizing the abundance trends were defined as follows: 210 'missing'- probability of observing an individual at the target period is zero in the local 211 environment; 'scarce'- probability of observing an individual at the target period is near to zero 212 in the local environment; 'medium' high probability of observing an individual every month in 213 the hunting season for the target period; and 'abundant' high probability of observing many 214 individuals every month in the hunting season at the target period in the local environment. 215

Questions on drivers and potential habitats were open. We delimited a period of two decades in
order to avoid the bias related to the probable loss of LEK with time (Saynes-Vasquez *et al.*,
2013; Aswani *et al.*, Sauer, 2018). The geographic coordinates of each village were recorded.
For each step, the consensual decision of participants was recorded, except for questions about
drivers of abundance trends and potential habitats where we recorded all responses.

The presence of pangolins determined during the focus groups was confirmed by the collection 221 of direct evidence -whenever possible- when respondents evoked opportunistic encounters 222 223 with a recently deceased animal or when scales collected some time ago were said to be kept in the village. The 'snowball' technique allowed us to collect the scale samples from both 224 participants and non-participants of focus groups, when the latter were recognized by 225 participants as possessing the scales. Three to five scales were collected in a plastic zip bag on 226 227 which the provider's code, harvesting year and habitat were recorded. The scale samples were deposited in the collections of the Laboratory of Applied Ecology, University of Abomey-228 Calavi, Benin. A monthly collection of direct evidence was conducted during the dry season 229 (January, February and March) in the villages where the presence of pangolins was declared by 230 local hunters during focus groups without providing direct evidence. 231

232 2.3. Data analysis

In order to build the distribution maps of the white-bellied and giant pangolins, we considered 233 the geographic coordinates of all the villages (N = 235) where focus group participants 234 successfully and in a consensual manner (100 % of participants when there is no direct 235 evidence) agreed on a pangolin species presence, with or without collecting direct evidence 236 (scales). Whenever the above conditions were not met, the species were considered absent from 237 the village. As such, only the villages where respondents reported pangolins to be "scarce", 238 "medium" or "abundant" for a given time period were considered as valid occurrences. We 239 used ArcMap 10.1 (ESRI Inc.) to generate superimposed layers (25 km x 25 km grids) 240

representing each period/species, where the grids containing villages reporting the presence of 241 pangolins were considered as occupancy areas of the targeted species. Occupancy area is here 242 defined as the probability that a grid was occupied at a given time period (over the past 20 243 years) by a pangolin species (see Latif et al., 2016). For each reported potential habitat with or 244 without direct evidence collection, the total area was calculated using the recent shapefile in 245 ArcMap 10.1 (ESRI Inc.). The management modality for each forest and its national 246 classification were extracted from official documents (FAO, 2010; CENAGREF/PAPE, 2013; 247 DGEFC, 2017). 248

In order to assess local people's perceptions about trends in the abundance of the white-bellied 249 and giant pangolins over the last two decades and identify factors causing these trends, each 250 focus group was considered as an independent observation. R version 3.5.1 (R Core 251 development team) was used for all the statistical analyses. Local hunters' perceptions 252 regarding pangolin abundance level (missing, scarce, medium and abundant) were plotted for 253 each species using the cumulative barplot in the ggplot2 R package for four different periods 254 (2018, 2013, 2008 and 1998). Differences among abundance levels across time periods were 255 tested with the Pearson's χ^2 test for the white-bellied pangolin and the Fisher exact test for the 256 giant pangolin due to low observation numbers. The drivers of pangolin declines as extracted 257 from the respondents were classified into the six following categories, for which frequencies of 258 citations were calculated: wood energy harvesting (deforestation), hunting, agriculture, 259 transhumance (livestock), fire and urbanization. 260

In order to understand the landscape characteristics that may influence the current geographic distribution of the white-bellied pangolin, we computed in ArcMap the Euclidean distances from villages to the nearest (i) protected areas (*DistAP*), (ii) permanent watercourses (*DistWater*), and (iii) main roads (*DistRoad*). For all the villages considered (N = 235), focus group participants were hunters with similar hunting background. So, we assume an equal understanding of the white-bellied pangolin distribution in the local areas among villages. Only
2018 was considered and presence/absence data were defined as described above, and were
modelled with these landscape variables (*DistAP, DistWater and DistRoad*) using a generalized
linear model. We did not model the current distribution of the giant pangolin because only two
villages reported its presence in 2018, without any direct evidence of occurrence.

271

272 **3. Results**

Focus groups gathered 3,282 respondents (hunters, rangers and former poachers), 291 local community leaders, 21 gatekeepers. The average age per focus group varied between 33 and 52 years old and all the participants were men. All the collected pangolin scales (96 samples) belonged to the white-bellied pangolin with 6, 38, 15 and 47 % harvested respectively in 2016, 2017, 2018 and 2019 by local people.

278 *3.1. Geographic range over the last two decades*

The geographic distribution of the two species of pangolins as extrapolated from the focus groups extended between 6°10' and 11°00' N, with the giant pangolin being restricted to 10° 20'-11°00' N (Fig. 2a and b). Our investigations suggested that the white-bellied pangolin over the last two decades (from 1998 to 2018) underwent a 31 % (14,169 km²) contraction of its occupancy area while that of the giant pangolin was reduced by 93 % (15,955 km²) (Table1). In total, c. 77 and 100 % of the occupancy areas (Table 1) of the white-bellied pangolin and the

giant pangolin, respectively, were partially or totally included in protected areas in 2018, against c. 60 % two decades ago (1998). Twelve forest reserves and two game ranches out of the 23 forest islands cited by local hunters are the current potential habitats of the whitebellied pangolin with only one out of 23 forests cited by local hunters for the giant pangolin (Table 2). These forest reserves and ranches are managed as wildlife reserves and for wood energy harvesting (Table 2). Forest reserves and ranches (protected areas) supplied 76 % of the
pangolin scales collected as direct evidence (66 % from wildlife reserves and 10 % from wood
energy forests). The wildlife reserve complex constituted by Monts Kouffé, Wari-Maro and
Ouémé supérieur in the central part of Benin provided 46 % of the scale samples and the Lama
forest in southern Benin provided 13 %.

3.2. Abundance trends according to respondents

Respondents perceived a decline in the abundance level of the white-bellied pangolin in Benin (Fig. 3a), and their perceptions depended significantly on time periods ($\chi^2 = 126.7, p < 0.001$) over the last two decades. The species was seen as abundant for 37 % of the focus groups in 1998, in comparison with 4 % in 2018. Inversely, its extirpation (missing) was mentioned in 33 % of the focus groups in 1998 against 54 % in 2018. The extirpation of the giant pangolin was perceived almost unanimously over the last period of our study (2013-2018; Fig. 3b), and this perception was also related to time periods (p < 0.001).

Respondents perceived wood energy harvesting (81.5 %), hunting (77.08 %) and agriculture

(70.84 %) (Table 3) as the major drivers of the white-bellied pangolin's decline, and hunting

(91.2%) as mainly driving the extirpation of the giant pangolin.

306 2.3. Drivers of geographic distribution of the white-bellied pangolin

GLM analysis revealed that distance from, villages to protected areas (*DistAP*) and villages to main roads (*DistRoads*) were the main landscape variables explaining the current distribution of the white-bellied pangolin (Table 4). The probability that hunters made recent observations of the white-bellied pangolin increased when villages were (i) closer to protected areas and (ii) further away from main roads.

312 **4. Discussion**

Our national-scale study offers an unprecedented reassessment of the distribution, population trends and landscape occupancy drivers of pangolins in Benin. Such a detailed level of investigation on pangolins at the regional or country-scale have so far only been done in Asia (Nash *et al.*, 2016; Trageser *et al.*, 2017) and southern Africa (Pietersen *et al.*, 2016) on other species.

Our approach combining LEK and direct evidence of occurrence (pangolin scales) yielded a 318 reliable assessment of the current ranges of pangolins in Benin, and likely improved the 319 accuracy of the current ranges delineated in global or national red lists that serve as references 320 for the community involved in wildlife conservation (Akpona and Daouda, 2011; Nixon et al., 321 2019; Pietersen et al., 2019). From the respondents and direct occurrence evidence collected in 322 this study, it appears that the ranges of both the white-bellied and giant pangolins probably 323 324 never occurred beyond a latitude of 11°00'N, at least within the last 20 years. The national parks occurring beyond that latitude are the Biosphere Reserve of Pendjari and the 325 326 Transboundary Park W, where wildlife biomonitoring done in recent years (camera traps and wildlife census, 2012-2015) by park managers has failed to report any sightings of pangolins 327 (S. Zanvo, pers. obs. December 2018). Unanimously, the oldest hunters, together with rangers 328 and former poachers stated that the two species of pangolins had never occurred in the National 329 Parks of Pendjari and W, and their surrounding areas, contradicting what was suggested in the 330 Red List for Benin on the basis of vague assumptions without photographic evidence or voucher 331 specimen (Akpona and Daouda, 2011). This contradiction is equally observed with the IUCN 332 Red List (Nixon et al., 2019), which listed the giant pangolin as "probably extant" in those two 333 national Parks (citing Akpona and Daouda 2011; but the supposed record from Pendjari comes 334 from Sayer and Green 1984). Although LEK may be subject to erosion through time (Saynes-335 Vasquez et al., 2013; Aswani et al., Sauer, 2018), we believe that the absence of the giant 336 pangolins from those two national parks is plausible since such northern latitudes may represent 337

unfavourable climatic conditions for the species. Our study suggests that the giant pangolin 338 was subject to a rapid decline and total extirpation from southern and central Benin, 339 representing 93 % of range contraction in the last 20 years. In the last five years, the giant 340 pangolin was only mentioned by a focus group from the Alibori forest reserve, showing a very 341 restricted potential range in Benin (10°20' - 11°00' N; c. 259,000 km²). No direct occurrence 342 evidence (scales) from giant pangolin was retained by villagers confirming the rarity of the 343 species in the country as reported in other parts of its range (Bräutigam et al., 1994), but is at 344 odds with the relatively widespread occurrence of the species in Benin suggested by Akpona 345 and Douada (2011). 346

Our survey suggested a more stable distribution dynamics of the white-bellied pangolin over 347 the past 20 years from southern to north-central Benin (6°10' N to 11°00' N), although the 348 species was identified as undergoing an important contraction of its range (31 %) over the last 349 two decades. Our survey indicates that the white-bellied pangolin is likely present in at least 23 350 351 Beninese forests, and this was confirmed by direct occurrence evidence in 17 (74 %) of the cases (Table 2). The current distribution of the white-bellied pangolin as delineated from our 352 interviews shows a more fragmented range in southern and central Benin, and demonstrates the 353 occurrence of the species at higher latitudes, increasing the range exposed by the IUCN Red 354 List (reaching approximately 10°20' N in Pietersen et al. (2019) versus 11°00' N in the present 355 356 study).

Globally, the two species of pangolins in Benin were seen as undergoing a significant decrease of their distribution range over the last 20 years (see above), associated with an increase in the proportion of their existing range falling in protected areas, reaching 100 % (one reserve) in the case of the giant pangolin. Such a pattern of range loss and "refugial" occupancy into protected areas is typical of populations undergoing rapid extirpation due to habitat deterioration and targeted hunting activities (Bauer *et al.*, 2015). Our survey also suggested an important decrease

in the abundance of the two pangolin species over the last two decades in Benin, as perceived 363 by local hunters. For the giant pangolin, 100 % of the focus groups declared the species either 364 rare (15 %) or missing (85 %) ten years ago, with the species being reported as missing in 2018 365 by 98 % of the groups. Such perceptions are consistent with general population trends for the 366 species, again supporting the view that the giant pangolin is generally rare and declining 367 throughout its range (Nixon et al., 2019). In Benin, traders from traditional medicine markets 368 also confirmed this trend (S. Zanvo, unpublished data). A decrease in abundance was also 369 perceived in the white-bellied pangolin over the last two decades, the species being declared 370 abundant in 1998 by 37 % of the focal groups but only by 4 % in 2018. Although the species is 371 considered the most common African pangolin (Pagès, 1975; Angelici et al., 1999; Gaubert, 372 2011), it is believed to be declining in Ghana and Guinea, and to near extinction in Rwanda 373 (Pietersen et al. 2019). Soewu and Ayodele (2009) also reported that 92 % of the traditional 374 375 practitioners in the nearby Ogun State, Nigeria, stated that the abundance of white-bellied pangolin was continuously decreasing. Although a previous study from the Lama Forest 376 Reserve in southern Benin reported a density of 0.84 individuals per km² (Akpona *et al.*, 2008), 377 our study suggests that such relatively high density estimates may not be common or reflective 378 of the current situation in the country. Khwaja et al. (2019) suggested that degraded habitats 379 could lead to a greater detection probability of the white-bellied pangolin, amplifying its time 380 of activity on exposed parcels. So, in the current context of highly degraded forests in Benin, 381 the general decline perceived by local communities over the last two decades could be 382 considered as a genuine representation of the population trends in pangolins. 383

Nixon *et al.* (2019) associated the decline of the giant pangolin to habitat alteration and unsustainable exploitation for bushmeat and traditional medicine, feeding both local and international markets (Djagoun *et al.*, 2012; Heinrich *et al.*, 2016; Ingram *et al.*, 2019). Its large size, low reproductive rate and terrestrial habits make it particularly vulnerable to

overexploitation (Kingdon et al., 2013). In Benin, the major cause for the species' depletion 388 was identified as hunting by c. 91 % of the focus groups, followed to a lesser extent by habitat 389 alteration (45 - 60 %), in agreement with Akpona and Douada, (2011). Because the species is 390 restricted to forested habitats (Gaubert, 2011), deforestation and agricultural activities might 391 have played a significant role in its local extinction and range fragmentation in Benin. Despite 392 almost one year of survey at the country scale, no direct occurrence evidence (scales) of giant 393 pangolin could be collected (whereas 96 items were collected for the white-bellied pangolin). 394 We posit that the giant pangolin, which was already considered rare in Benin 20 years ago, is 395 now at best restrained to the forest reserve of Alibori and is facing high extinction risk, 396 397 especially since its former presence in southern and central forest reserves did not prevent from its rapid extirpation. Field investigations using camera trapping (Khwaja et al., 2019; Morin et 398 al., 2020) are urgently needed to confirm the existence and status of the remaining populations 399 and to investigate their habitat use in order to propose concrete solutions for the conservation 400 of the giant pangolin in Benin. 401

Pietersen et al. (2019) linked the decline of the white-bellied pangolin across its range to habitat 402 alteration, wood plantation and unsustainable hunting. In Benin, the major causes of decline 403 were identified as deforestation (81 %), agriculture (70 %) and hunting (77 %). Although the 404 species predominantly occurs in moist tropical lowland forests, it can also be found in dense 405 woodlands and secondary growth forests such as abandoned oil palm or even teak plantations 406 (Sodeinde and Adedipe, 1994; Angelici et al., 1999; Akpona et al., 2008; Gaubert, 2011), thus 407 suggesting a certain level of adaptability to human-induced habitat transformation. However, 408 severe fragmentation of forested habitats by intense agriculture activities, growing urbanization 409 and forest exploitation for wood energy (FAO, 2010; Alohou et al., 2017) are likely to 410 significantly reduce the coverage of suitable habitats for the white-bellied pangolin in Benin. 411 The species is subject to intense exploitation across its range for bushmeat and traditional 412

medicine, and is the most represented pangolin species in bushmeat markets (Djagoun and
Gaubert, 2009; Djagoun *et al.*, 2012). The important quantity of direct occurrence evidence (96
samples of scales) collected during our survey showed that hunters stored pangolin scales in
their houses either as trophies or for uses in traditional medicine (Akpona *et al.*, 2008; Djagoun *et al.*, 2012), and possibly for supplying traditional medicine markets.

The expanding scale of the illegal international trade towards Asia (Challender and Hywood, 418 2012; Xu et al., 2016) is likely contributing to the depletion of white-bellied pangolin 419 populations. In Benin, international trafficking has been confirmed by a recent seizure of 513 420 kg of pangolin scales at the airport of Cotonou (Ingram et al., 2019). This potentially highlights 421 an extension of the western African pangolin trafficking network towards Asia, which was so 422 far preeminent in Sierra Leone, Ivory Coast, Ghana, and Nigeria (Xu et al., 2016). Our study 423 suggested that the white-bellied pangolin in Benin mostly occurred far from the road network 424 and near or within protected areas, emphasizing avoidance of the most disturbed human-425 dominated landscapes by road networks (Shanley and Pyare, 2011) and the crucial role played 426 by protected areas for the survival of the species. The road networks would have facilitated 427 defaunation from impacted areas due to the good access to pangolin's habitats for hunting 428 activities. However, the high percentage (76 %) of scales collected from protected areas is a 429 token of the ongoing poaching pressure within those reserves. Besides, the classification 430 objective into wood energy production of almost half of the forest reserves where the species 431 was reported to occur (Table 4) may prove rapidly unsuitable relative to the ecological 432 requirements of the species, which involve large trees for sheltering. 433

In the current context, conservation actions should be urgently engaged to design a sound species-conservation and land-management plan in Benin. The classification of the main reserves potentially housing pangolins to limit anthropogenic disturbance –especially deforestation– should be encouraged. An upstream regulation of local bushmeat and traditional medicine markets should also be implemented, in order to limit local trafficking (Djagoun and
Gaubert, 2009; Djagoun *et al.*, 2012). Because the Lama forest reserve in southern Benin and
the complex Monts Kouffé - Wari Maro - Ouémé supérieur in central Benin are the two sole
forest relics that have been identified as housing large populations of white-bellied pangolins,
those two areas, together with the Alibori forest reserve as the last potential stronghold for the
giant pangolin, should be urgently investigated.

Our study cross-validating LEK data with direct evidence constitutes a useful reference framework for future field-based investigations on pangolin populations in Benin and the establishment of a national strategy for pangolin conservation. Despite the reliability of our methodological approach, further field surveys based on newly validated methods (Khwaja *et al.*, 2019) will be essential to confirm occurrences, population status and population trends of pangolins in Benin.

450

451 **Declaration of competing interest**

452 All authors declare there are no conflicts of interest.

453

454 Acknowledgments

This study was approved by Public Forest Service through a research authorization and received the prior consent from local authorities in each district. We thank these different authorities without whom this study should not be possible. We are grateful to all the participants for generously giving their time to complete this survey. Léopold Woto played a significant role in data collection. We thank reviewers for their useful inputs on the early version of the manuscript.

462 **Role of the funding source**

This research received financial support from the program Jeune Equipe Associée à l'IRD
(RADAR-BE) for data collection and analysis. SZ is supported by a PhD grant "ARTS-IRD".

466 **References**

- 467 Angelici, F.M., Luiselli, L., Politano, E., Akani, C.G., 1999. Bushmeat and mammal-fauna: a
- survey of mammal trade in bushmeat markets of local people in the rainforests of south-eastern
 Nigeria. *Anthropozoologica* 30, 51–58.
- 470 Akpona, H., Daouda, I-S., 2011. Myrmecophagous mammals, In: Neuenschwander, P., Sinsin,
- 471 B., Gorgen, G. (Eds.), Nature conservation in West Africa: Red List for Benin. International
- 472 Institute of Tropical Agriculture, Ibadan, pp. 298–302.
- 473 Akpona, H.A., Djagoun, C.A.M.S., Sinsin, B., 2008. Ecology and ethnozoology of the three-
- 474 cusped pangolin *Manis tricuspis* (Mammalia, Pholidota) in the Lama forest reserve, Benin.
 475 *Mammalia* 72, 198–202.
- 476 Alohou, E.C., Gbemavo, D.S.J.C., Mensah, S., Ouinsavi, C., 2017. Fragmentation of forest
- 477 ecosystems and connectivity between sacred groves and forest reserves in southeastern Benin,
- 478 West Africa. *Trop. Conserv. Sci.* 10, 1–11.
- Aswani, S., Lemahieu, A., Sauer, W.H.H., 2018. Global trends of local ecological knowledge
- and future implications. *PLoS ONE* 13, e0195440.
- Bauer, H., Chapron, G., Nowell, K., Henschel, P., Funston, P., Hunterd, L.T.B., Macdonald,
- 482 D.W., Packer, C., 2015. Lion (*Panthera leo*) populations are declining rapidly across Africa,
- except in intensively managed areas. *PNAS* 112, 14894–14899.

- Baker, F., 2014. Assessing the Asian industry link in the intercontinental trade of African
 pangolins, Gabon. Master of Science at Imperial College London. https://www.iccs.org.uk/wpcontent/uploads/2011/10/Baker_Francesca-ConSci-2014.pdf.
- Bräutigam, A., Howes, J., Humphreys, T., Hutton, J., 1994. Recent information on the status
 and utilization of African pangolins. *Traffic Bull.* 15, 15–22.
- Beaudreau, A.H., Levin, P.S., Norman, K.C., 2011. Using folk taxonomies to understand
 stakeholder perceptions for species conservation. *Conserv. Lett.* 4, 451–463.
- Bélisle, A.C., Asselin, H., Le Blanc, P., Gauthier, S., 2018. Local knowledge in ecological
 modeling. *Ecol. Soc.* 23, 14.
- Berg, B., 2001. Qualitative research methods for the social sciences, fourth ed. Needham
 Heights, CA, Allyn & Bacon, Boston.
- Boakye, M.K, Kotzé, A., Dalton, D.L., Jansen, R., 2016. Unravelling the pangolin bushmeat
 commodity chain and the extent of trade in Ghana. *Hum. Ecol.* 44, 257–264.
- Brook, R.K., McLachlan, S.M., 2008. Trends and prospects for local knowledge in ecological
 and conservation research and monitoring. *Biodivers. Conserv.* 17, 3501–3512.
- 499 CENAGREF/PAPE., 2013. Analyse de mise en œuvre de la catégorisation actuelle des Aires
- 500 Protégées du Bénin et proposition d'une nouvelle catégorisation des Aires Protégées de la
- 501 République du Bénin selon les nouvelles lignes directrices de l'UICN. <u>http://www.cenagref.net/</u>
- 502 (Accessed on 25 February 2019)
- Challender, D.W.S., Hywood, L., 2012. African pangolins under increased pressure from
 poaching and intercontinental trade. *Traffic Bull.* 24, 53–55.
- 505 Challender, D.W.S., Harrop, S.R., Macmillan, D.C., 2015. Understanding markets to conserve
- trade-threatened species in CITES. *Biol. Conserv.* 187, 249–259.

- Challender, D., Waterman, C., 2017. Implementation of CITES Decision 2 17.239 B) and 507 17.240 on pangolins (Manis spp.). CITES **SC69** Doc. 57 Annex. 508 www.cites.org/sites/default/files/eng/com/sc/69/E-SC69-57-A.pdf. (Accessed on 10 January 509 2019) 510
- Challender, D.W.S. Heinrich, S., Shepherd, C.R., Katsis, L.K.D., 2020. International trade and
 trafficking in pangolins, 1900_2019, In: Challender, D.W.S., Nash, H.C., Waterman, C.,
 Nyhus, P.J. (Eds.), Biodiversity of the world: conservation from genes to landscape. Science,
- 514 Society and Conservation, London, pp. 259–274.
- 515 Codjia, J.T.C., Assogbadjo, A.E., 2004. Faune sauvage mammalienne et alimentation des
- populations holli et fon de la forêt classée de la Lama (Sud-Bénin). *Cah. Agric.* 13, 341–347.
- 517 DGEFC., 2017. Annuaire des Statistiques Forestières 2016. http://dgfrn-bj.org/. (Accessed on
 518 25 February 2019).
- Djagoun, C.A.M.S., Akpona, H.A., Mensah, G.A., Nuttman, C., Sinsin, B., 2012. Wild
 mammals trade for zootherapeutic and mythic purposes in Benin (West Africa): Capitalizing
 species involved, provision sources, and implications for conservation, In: Alves, R.R.N., Rosa,
- 522 I.L. (eds.), Animals in Traditional Folk. Springer-Verlag, Berlin, pp. 367–380.
- FAO., 2010. Evaluation des ressources forestières mondiales 2010. Rapport National, Bénin.
 http://www.fao.org/forestry/fra/. (Accessed on 28 February 2019).
- 525 Djagoun, S.C.A.M., Gaubert, P., 2009. Small carnivorans from southern Benin: a preliminary
- assessment of diversity and hunting pressure. *Small Carnivore Conserv.* 40, 1–10.
- 527 Gaillard, J., 2010. Etat des lieux du système national de recherche scientifique et technique du
- 528 Bénin. Paris, France: UNESCO.

- Gaubert, P., 2011. Order Pholidota, In: Wilson, D.E., Mittermeier, R.A. (eds.), Handbook of
 the mammals of the world. Volume 2 Hoofed Mammals. Lynx/Conservation International/
 International Union for Conservation of Nature, Barcelona, pp. 82–103.
- Heinrich, S., Wittmann, T.A., Prowse, T.A.A., Ross, J.V., Delean, S., Shepherd, C.R., Cassey,
- 533 P., 2016. Where did all the pangolins go? International CITES trade in pangolin species. *Glob*.
- 534 *Ecol. Conserv.* 8, 241–253.
- Heinrich, S., Wittman, T.A., Ross, J.V., Shepherd, C.R., Challender, D.W.S., Cassey, P., 2017.
- 536 The global trafficking of pangolins: a comprehensive summary of seizures and trafficking
- routes from 2010–2015. Petaling Jaya, Malaysia: Traffic. www.traffic.org/publications/the-
- 538 global-trafficking-ofpangolins.html. (Accessed on 10 January 2019).
- Ingram, D.J., Coad, L., Abernethy, K.A., Maisels, F., Stokes, E.J., Bobo, K.S., Breuer, T.,
 Gandiwa, E., Ghiurghi, A., Greengrass, E., Holmern, T., Kamgaing, T.O.W., Obiang, A-M.N.,
- 541 Poulsen, J.R., Schleicher, J., Nielsen, M.R., Solly, H., Vath, C.L., Waltert, M., Whitham,
- 542 C.E.L., Wilkie, D.S., Scharlemann, J.P.W., 2018. Assessing Africa-wide pangolin exploitation
 543 by scaling local data. *Conserv. Lett.* 11, 1–9.
- Ingram, D.J., Cronin, D.T., Challender, D.W.S., Venditti, D.M., Gonder, M.K., 2019.
 Characterising trafficking and trade of pangolins in the Gulf of Guinea. *Glob. Ecol. Conserv.*17, 1–10.
- INSAE. (2013). Quatrième recensement général de la population et de l'habitat, Bénin.
 (RGPH4). https://www.insae-bj.org/statistiques/statistiques-demographiques/. (Accessed on
 03 March 2019).
- Khwaja, H., Buchan, C., Wearn, O.R., Bahaa-el-din, L., Bantlin, D., Bernard, H., et al., 2019.
 Pangolins in global camera trap data: implications for ecological monitoring. *Glob. Ecol. Conserv.* 20, e00769.

- Kingdon, J., Happold, D., Butynski, T., Hoffmann, M., Happold, M., Kalina, J., 2013.
 Mammals of Africa. Volume 1: Introductory Chapters of Afrotheria, 2013 ed. Bloomsbury
 Publishing, London.
- 556 Kotschwar Logan, M., Gerber, B.D., Karpanty, S.M., Justin, S., Rabenahy, F.N., 2015.
- 557 Assessing carnivore distribution from local knowledge across a human-dominated landscape in
- central southeastern Madagascar. *Anim. Conserv.* 18, 82–91.
- 559 Kougniazondé, C., Asoba, S., Ehrenfeld, T., Godjo, R.B., Sasse, O., 2014. Sécurité publique
- 560 et confréries des chasseurs en Afrique de l'Ouest cas du Bénin. <u>https://library.fes.de > pdf-files</u>
- 561 <u>> bueros > benin/. (Accessed on 03 March 2019).</u>
- Krumpal, I., 2013. Determinants of social desirability bias in sensitive surveys: a literature
 review. *Qual Quant*. 47, 2025–2047.
- Latif, Q.S., Ellis, M.M., Amundson, C.L., 2016. A broader definition of occupancy: comment
 on Hayes and Monfils. *J. Wildl. Manag.* 80, 192e194.
- Lima, M.S.P., Oliveira, J.E.L., de Nóbrega, M.F., Lopes, P.F.M., 2017. The use of local
- 567 ecological knowledge as a complementary approach to understand the temporal and spatial
- patterns of fishery resources distribution. J. Ethnobiol. Ethnomed. 13, 30.
- Mama, A., Sinsin, B., de Cannière, C., Bogaert, J., 2013. Anthropisation et dynamique des
- paysages en zone soudanienne au nord du Bénin. *Tropicultural* 31,78–88.
- 571 Mambeya, M.M., Barker, F., Momboua, B.R., Pambo, A.F.K., Hega, M., Okouyi, V.G.O.,
- 572 Onanga, M., Challender, D.W.S., Ingram, D.J., Wang, H., Abernethy, K., 2018. The emergency
- of commercial trade in pangolin from Gabon. *Afr. J. Ecol.* 56, 1–9.
- 574 Martinez-Levasseur, L.M., Furgal, C.M., Hammill, M.O., Burness, G., 2017. Challenges and
- strategies when mapping local ecological knowledge in the Canadian Arctic: the importance of

- defining the geographic limits of participants' common areas of observations. Polar Biol. 40, 576 1501-1513. 577
- Morin, D.J., Challender, D.W.S., Ichu, I.G., Ingram, D.J., Nash, H.C., Panaino, W., Panjang, 578
- E., Sun, N.C-M., Willcox, D., 2020. Developing robust ecological monitoring methodologies 579
- for pangolin conservation, In: Challender, D.W.S., Nash, H.C., Waterman, C., Nyhus, P.J. 580
- (Eds.), Biodiversity of the world: conservation from genes to landscape. Science, Society and 581
- Conservation, London, pp. 546–552. 582

- Mota-Vargas, C., Rojas-Soto, O.R., 2012. The importance of defining the geographic 583 distribution of species for conservation: the case of the bearded wood-partridge. J. Nat. 584 Conserv. 20, 10-17. 585
- Mwale, M., Dalton, D.L., Jansen, D., De Bruyn, M., Pietersen, D., Mokgokon, P.S., Kotzé, A., 586
- 2017. Forensic application of DNA-barcoding for identification of illegally traded African 587 pangolin scales. Genome 60, 1–13. 588
- Nash, H.C., Wong, M.H.G., Turvey, S.T., 2016. Using local ecological knowledge to determine 589
- status and threats of the Critically Endangered Chinese pangolin (Manis pentadactyla) in 590 Hainan, China. Biol. Conserv. 196, 189-195. 591
- Nixon, S., Pietersen, D., Challender, D., Hoffmann, M., Godwill Ichu, I., Bruce, T., Ingram,
- D.J., Matthews, N., Shirley, M.H., 2019. Smutsia gigantea. The IUCN Red List of Threatened 593
- 2019: e.T12762A123584478. http://dx.doi.org/10.2305/IUCN.UK.2019-**Species** 594 3.RLTS.T12762A123584478.en. (Accessed on 10 January 2019). 595
- Nyumba, O.T., Wilson, K., Derrick, C.J., Mukherjee, N., 2018. The use of focus group 596 597 discussion methodology: Insights from two decades of application in conservation. Methods in *Ecol. Evol.* 9, 20–32. 598

- Pagès E., 1975. Ecological ethological study of *Manis tricuspis* by radio-tracking. *Mammalia*.
 39, 613–641.
- Pardo de Santayana, M., Macía, M.J., 2015. Biodiversity: the benefits of traditional knowledge. *Nature* 518, 487–488.
- Pietersen, D., Jansen, R., Swart, J., Kotze, A., 2016. A conservation assessment of Smutsia
- 604 temminckii, In: Child, M.F., Roxburgh, L., Do Linh San, E., Raimondo, D., Davies-Mostert,
- H.T. (eds.), the Red List of Mammals of South Africa, Swaziland and Lesotho. South African
 National Biodiversity Institute and Endangered Wildlife Trust, pp. 1–11.
- 607 Pietersen, D., Moumbolou, C., Ingram, D.J., Soewu, D., Jansen, R., Sodeinde, O., Keboy
- Mov Linkey Iflankoy, C., Challender, D., Shirley, M.H., 2019. *Phataginus tricuspis. The IUCN Red List of Threatened Species 2019*: e.T12767A123586469.
 http://dx.doi.org/10.2305/IUCN.UK.2019-3.RLTS.T12767A123586469.en. (Accessed on 10
 January 2019).
- Parry, L., Peres, C.A., 2015. Evaluating the use of local ecological knowledge to monitor hunted
 tropical-forest wildlife over large spatial scales. *Ecol. Soc.* 20, 15.
- Pillay, R., Johnsingh, A.J.T., Raghunath, R., Madhusudan, M.D., 2011. Patterns of
 spatiotemporal change in large mammal distribution and abundance in the southern Western
 Ghats, India. *Biol. Conserv.* 144, 1567–1576.
- Sayer, J.A., Green, A.A., 1984. The distribution and status of large mammals in Benin. *Mamm. Rev.* 14, 37–50.
- Saynes-Vásquez, A., Caballero, J., Meave, J.A., Chiang, F., 2013. Cultural change and loss of
 ethnoecological knowledge among the Isthmus Zapotecs of Mexico. *J. Ethnobiol. Ethnomed.*9, 1–10.

- Shanley, C.S., Pyare, S., 2011. Evaluating the road-effect zone on wildlife distribution in a rural
 landscape. *Ecosphere* 2, 1–16.
- 624 Silvertown, J., 2009. A new dawn for citizen science. *Trends Ecol. Evol.* 24, 467–471.
- 625 Sodeinde, O.A., Adedipe, S.R., 1994. Pangolin in South-West Africa: current status and
- 626 prognosis. *Oryx* 28, 43–50.
- Soewu, D.A., Ayodele, I.A., 2009. Utilisation of pangolin (*Manis spp.*) in traditional Yorubic
 medicine in Ijebu province, Ogun State, Nigeria. *J. Ethnobiol. Ethnomed.* 5, 39–49.
- 629 Soewu, D., Ingram, D.J., Jansen, R., Sodeinde, O., Pietersen, D.W., 2020. Bushmeat and
- 630 beyond: historic and contemporary use in Africa, In: Challender, D.W.S., Nash, H.C.,
- 631 Waterman, C., Nyhus, P.J. (Eds.), Biodiversity of the world: conservation from genes to
- 632 landscape. Science, Society and Conservation, London, pp. 252–255.
- Thompson, W.L., 2004. Sampling rare or elusive species: concepts, designs and techniques for
 estimating population parameters, second ed. Island Press, Washington DC.
- TRAFFIC/WWF-UK, 2018. Trade Mapper: an interactive tool to visualise trade data. Available
 at: https://trademapper.aptivate.org/. (Accessed on 11 January 2019).
- TRAFFIC, 2019. Singapore makes record-breaking African ivory and pangolin seizure.
- 638 https://www.traffic.org/news/singapore-makes-record-breaking-african-ivory-and-pangolin-
- 639 seizure/. (Accessed on 11 January 2019).
- Trageser, S.J., Ghose, A., Faisal, M., Mro, P., Mro, P., Rahman S.C., 2017. Pangolin
- distribution and conservation status in Bangladesh. *PLoS ONE* 12, e0175450.
- Turvey, S.T., Trung, C.T., Quyet, V.D., Nhu, H.V., Thoai, D.V., Tuan, V.C.A., Hoa, D.T.,
- Kacha, K., Sysomphone, T., Wallate, S., Hai, C.T.T., Thanh, N.V., Wilkinson, N.M., 2014.

- Interview-based sighting histories can inform regional conservation prioritization for highly
 threatened cryptic species. *J. Appl. Ecol.* 52, 422–433.
- 646 White, F. (1983). The vegetation of African: a descriptive memoir to accompany the
 647 UNESCO/AETFAT/UNSO vegetation map of Africa. Paris, UNESCO.
- Ku, L., Guan, L., Lau, W., Xiao, Y., 2016. An overview on pangolin trade in China. *Traffic Brieffing* 2016, 1–11.
- Zhang, H., Miller, M.P., Yang, F., Chan, H.K., Gaubert, P., Ades, G., Fischer, G.A., 2015.
- 651 Molecular tracing of confiscated pangolin scales for conservation and illegal trade monitoring
- in Southeast Asia. *Glob. Ecol. Conserv.* 4, 414–422.

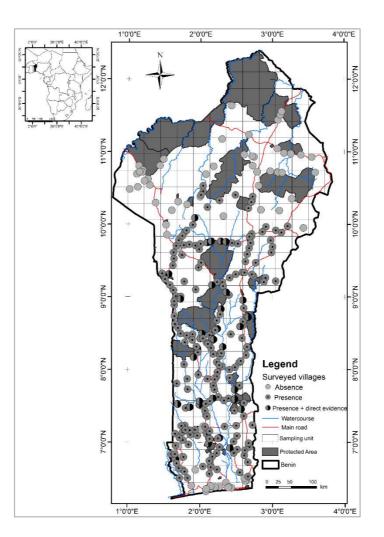


Fig. 1. Location of the 312 villages in which the focus groups were held with local hunters from April 2018 to March 2019 in combination with direct evidence collection. Grids (sample units) are 25 x 25 km. 'Absence': villages in which focus group participants mentioned the absence of pangolins; 'Presence': villages in which focus group participants mentioned the presence of pangolins without providing direct evidence (scales); 'Presence + direct evidence': villages in which focus group participants supported their statement with direct evidence (scales).

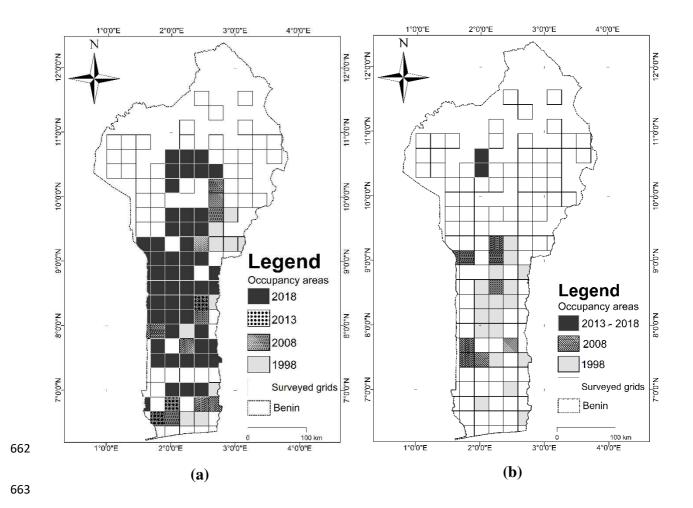
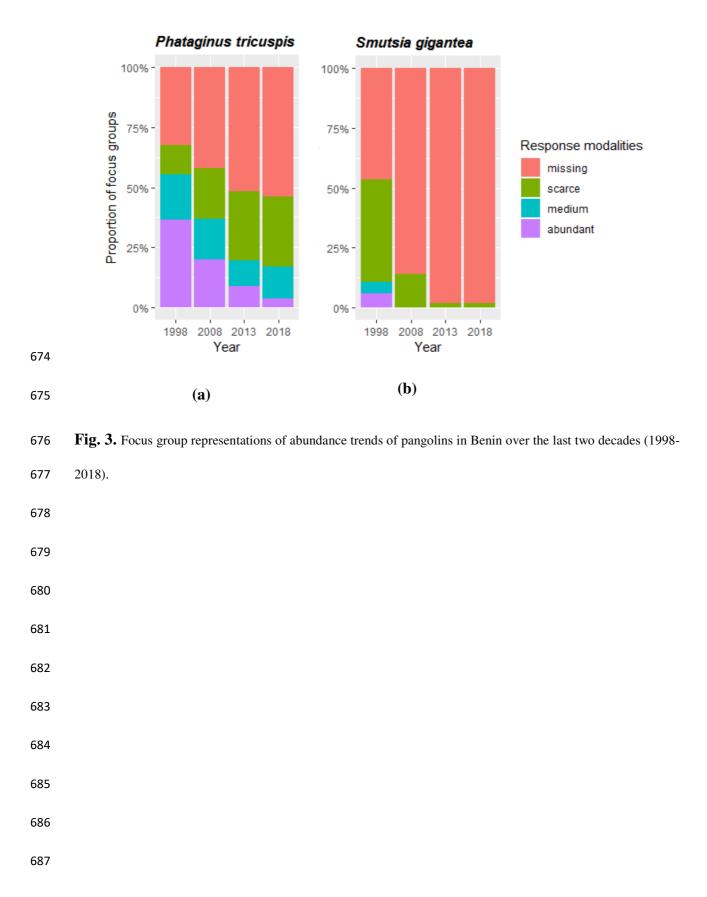


Fig. 2. Geographical range dynamics of (a) the white-bellied pangolin and (b) the giant pangolin in Benin from 1998 to 2018. Each grid cell represents an occupancy area for one or several time period(s) by overlaying sampled units (grids) and responses of focus groups. During this period, no new colonization and recolonization events have been mentioned by participants. Thus, the time of occupancy of a grid cell implies that the species has been present since 1998.

670

671



- 689 Twenty-year temporal trend in occupancy areas (global and protected) between the two species of pangolins in
- 690 Benin, as expressed by the focus groups.
- 691

	Phataginus tricuspis		Smutsia gigantea		
Year	Occupancy area	Occupancy area including a	Occupancy area (km ²)	Occupancy area including a	
	(km²)	protected area (km ²)		protected area (km ²) 693	
2018	30960.797	23820.235 (77 %)	1250	1250 (100 %)	
2013	32813.046	24445.235 (74 %)	-	-	
2008	39693.748	26945.235 (68 %)	6443.909	3943.909 (61 %)	
1998	45129.603	27934.588 (62 %)	17205.278	10540.684 (61 %)	

695 Characteristics of the current forests potentially housing the white-bellied and the giant pangolins, with frequency

696 of collected scales (direct evidence).

Forest/Habitat	Management modality	Classification objective	Total area (km ²)	Number o
				collected scales
Agoua*	Forest reserve	Wood energy	67052.18	5
Agrimey*	Forest reserve	Wood energy	3056.877	0
Alibori supérieur**	Forest reserve	Wood energy	259135.158	0
Atchin*	Community forest	Social service	37.992	1
Bassila*	Forest reserve	Wood energy	3040.771	0
Djaloukou	Game ranch	Wildlife reserve	3880	0
Dévé*	Community forest	Social services	3.83	2
Dogo*	Forest reserve	Wood energy	31630.365	4
Felea*	Community forest	Social services	42.759	0
Gbadagba	Game ranch	Wildlife reserve	1415	2
Gnanhouizoun*	Community forest	Social services	6.261	8
Ikpokporo*	Community forest	Social services	32.368	0
Kouvizoun*	Community forest	Social services	529.588	2
Lama*	Forest reserve	Wildlife reserve	17604.197	13
Lokoli*	Community forest	Social services	2942.103	1
Monlouvé*	Community forest	Social services	18.382	2
Monts Kouffé*	Forest reserve	Wildlife reserve	191652.549	27
Ouémé Boukou*	Forest reserve	Wildlife reserve	22437.079	4
Ouémé supérieur*	Forest reserve	Wildlife reserve	184768.521	12
Penessoulou*	Forest reserve	Wood energy	5247.062	1
Toui-klibo*	Forest reserve	Wildlife reserve	44131.032	2
Wari-Maro*	Forest reserve	Wildlife reserve	117615.512	7
Gallery forests*	NA	Soil and water protection	NA	8

697 (*) white-bellied pangolin (**) white-bellied and giant pangolins

698

Frequency of citations (%)		
P. tricuspis	S. gigantea	
81.25	59.88	
77.08	91.2	
70.84	45.05	
45.83	55.36	
29.16	3.16	
8.33	-	
	P. tricuspis 81.25 77.08 70.84 45.83 29.16	

701 Local hunters' perceptions about the drivers of pangolins' decline (N = 235 focus groups).

- Relative importance of landscape variables associated by local hunters to the recent observations of the white-
- bellied pangolin in Benin.

Variables (m)	Estimate	p-value
DistAP	-0.0001	0.0000 ***
DistRoad	0.0001	0.0000 ***
DistWater	-0.000031	0.1419