

Temporal approaches of historical extreme storm events based on sedimentological archives

Pierre Pouzet, Mohamed Maanan

▶ To cite this version:

Pierre Pouzet, Mohamed Maanan. Temporal approaches of historical extreme storm events based on sedimentological archives. Journal of African Earth Sciences, 2020, 162, pp.103710. 10.1016/j.jafrearsci.2019.103710. hal-02422247

HAL Id: hal-02422247 https://hal.science/hal-02422247

Submitted on 9 Jul2020

HAL is a multi-disciplinary open access archive for the deposit and dissemination of scientific research documents, whether they are published or not. The documents may come from teaching and research institutions in France or abroad, or from public or private research centers. L'archive ouverte pluridisciplinaire **HAL**, est destinée au dépôt et à la diffusion de documents scientifiques de niveau recherche, publiés ou non, émanant des établissements d'enseignement et de recherche français ou étrangers, des laboratoires publics ou privés.

1	Temporal approaches of historical extreme storm events based on
2	sedimentological archives
3	
4	Pierre Pouzet ^{1, 2*} and Mohamed Maanan ²
5	
6	¹ Université de Nantes, OSUNA – UMS 3281, Nantes, France.
7	² Université de Nantes, LETG – UMR CNRS 6554, Nantes, France.
8	* Corresponding author. E-mail: pierre.pouzet@univ-nantes.fr

9 Abstract

This paper presents the benefits of multiplying environmental indicators to better understand 10 the impacts of past storm events on the environment. It aims to describe the methodological 11 approaches used to reconstruct past extreme events from washover deposits, at the three main 12 13 temporal scales used in scientific bibliography: i) the long timescale (Holocene, since 12 000 years BP), ii) the meso timescale (for the last millenary) and iii) the short timescale 14 (Anthropocene, for the last centuries). This methodology is based on a "multiproxy" analysis 15 using sedimentology, geochemistry and various methods of isotope dating. Linking these 16 methods with other disciplines such as history, archaeology and meteorology leads us to 17 18 confirm with great certainty the existence of these extreme events, and to expose their impacts 19 on the environment and on past coastal societies. These different approaches enable us to enhance and refine our knowledge of coastal hazards, but also to apprehend possible storm 20 influences in the context of climate change. 21

22 Keywords

23 Storm event, climate change, sedimentology, historical archives, washover deposit

24 Highlights

- Washover detections use various techniques depending on the timescale used.
- Three examples at the long, meso and short timescale are presented.
- Historical data are necessary to attest the stormy origin of a marine deposit.
- 28

29 **1. Introduction: from the coastal flooding to the washover deposit**

Marine flooding is nowadays densely studied as its damages are expected to increase in the 30 future (Hinkel et al., 2014). The flooding risk of coastal areas may significantly be enhanced 31 by the meaningful sea level rise expected by the IPCC (Pachauri et al., 2014), crossed with the 32 evolution of meteorological hazards activity (e.g. Paciorek et al., 2002; Page et al., 2010; 33 Ulbrich and Christoph, 1999) and the expected increase of worldwide coastal population 34 (Lutz and Samir, 2010; Neumann et al., 2015). Marine flooding is induced by intense 35 meteorological and oceanological parameters producing a significant morphogenic activity 36 over coastal environments (Figure 1). A "storm surge" is produced when the air pressure falls 37 down and the wind is significant (Doodson, 1924; Doodson and Warburg, 1942; Pugh, 1996), 38 39 but also when the wave set-up and swash, producing the run-up altogether, are powerful (Cariolet, 2011a, 2011b; Stockdon et al., 2006). A significant storm surge can involve 40 allochthonous deposits, called "washovers", that come from the marine domain and go to a 41 coastal depositional environment. Three different main mechanisms can produce 42 "washovers" deposits from an "overwash" process (Donnelly et al., 2004) : 43

i) The "overflowing" stays the rarest case because it requires an exceptional water level. The 44 level has to be higher than the protecting barrier or dike (Figure 1). It is probably one of the 45 most dangerous processes because after the retreat of the tide, the water remains blocked by 46 the dike in the coastal low areas (Shimozono and Sato, 2016). ii) The "overtopping" by the 47 48 action of the waves corresponds to the crossing of waves over dunes or dikes. They propel water over the structure or dune (Figure 1). The water level is not higher than the height of the 49 protecting barrier. The significance of the crossing is mainly determined by the amplitude of 50 the wave swash, but also by the direction and force of the wind influencing water projections 51 (Leroy et al., 2015). iii) The breach of a protecting barrier (dune or dike) is the last marine 52 submersion mechanism (Figure 1). It can be induced by the first two mechanisms presented 53 above, and it is the one that can have the most human damages in coastal areas. It may be 54 punctual, in sections or sometimes characterized by a complete rupture. Even if protective 55 56 infrastructure serves to protect from the issues of the marine flooding hazards, peoples remains directly exposed during destruction (even partial) of these barriers (Kolen et al., 57 2002). Breaches also induce a coarser marine deposit than overtopping and overflowing 58 processes, with a grain size distribution from thicker to thinner sediment until the closing of 59 the lagoon. Their standard sedimentological signature is exposed in Figure 2. 60

To characterize an extreme event by sedimentology and to detect these washovers, three questions arise: i) *How to identify a marine layer and differentiate it from traditional lagoon, marsh or lake facies?* Thanks to sedimentological analyses, many indicators such as particle size and geochemistry are used to characterize the origin of sediments (Maanan et al., 2015). Marine deposits are then identified and underlined as allochthonous of the marsh (Pouzet et al., 2019). ii) *When was the identified marine layer deposited in this coastal depositional*

environment? After detecting the marine layers through sedimentological analyses, the 67 sedimentary core is then dated to estimate their dates of deposit periods. This isotopic dating 68 is done either by sediments from surface facies (e.g. Abrantes et al., 2008; Cuellar-Martinez et 69 al., 2017), or by the organic elements present in the core (e.g. Bregy et al., 2018; Feal-Pérez et 70 71 al., 2014). These methods can be used to estimate the precise age or period when the marine 72 layers settled. iii) How can we ensure that the marine layer comes from a natural hazard? Once the marine layer has been dated, historical data can be used to accurately characterize 73 74 the hazards that have induced the "overwash" process (Athimon and Maanan, 2018; Garnier et al., 2018; Liu et al., 2001). Direct estimation of return periods can lead to many reserves, 75 especially on macrotidal coasts. Linking this method with a statistical study can, however, 76 offer much stronger conclusions. As with the work of Mann et al. (2009), it can allow an 77 78 estimation of recurrence intervals on a broader scale. Data on relative sea level and climatic variations are essential to build an accurate estimation of the return periods of extreme events 79 (Goslin et al., 2018). 80

This paper presents three different methodologies used to detect past storm or phases of high 81 storminess at three different timescales (Pouzet, 2018): the long term (at the Holocene scale), 82 83 the mesoscale (corresponding to the last millennia), and the short term (the last centuries or decades). At these three timescales, a combination of methods is proposed to answer these 84 85 three different questions, allowing the link between a marine deposit and a past storm or a 86 phase of high storminess activity. Three distinct methodologies are detailed, including the choice of a relevant coastal depositional environment, of the fieldwork techniques according 87 88 to the sediment type, the laboratories analyses and the potential discussion that can be set at the three timescales determined. Benefits and limits of each methodology are also exposed. 89 They give a complete display of these three accurate combinations of methods discussed in 90 91 this paper that scientist may use to detect past extreme storm event from sedimentological archives. 92

93 2. State of art of methodological approaches to detect past storm deposits

The first reconstructions of ancient tropical cyclones from the Gulf of Mexico, in a coastal 94 lagoon in Alabama, were published by Liu and Fearn (1993). The sedimentological method 95 96 was then synthesized in a second study in Florida (Liu and Fearn, 2000). It became widely recognized scientifically from the early 2000s, and was then largely expanded throughout the 97 world. The method is based on the analysis of coastal marine sediment deposition transported 98 99 by extreme events and deposited in a marsh, lagoon or coastal lake. Liu and Fearn (2000, 1993) also discuss a relationship between the intensity of the past extreme event and its 100 101 sedimentological signature. They suggest a direct relationship between the deposition structure and the intensity of the hazard. This link is still being discussed nowadays, as the 102 size and extent of these deposits also appear to depend as much on hazard-related 103

meteorological parameters as on the geomorphological characteristics of the coredenvironment (Morton, 2002; Otvos, 2002; Sallenger, 2000).

As mentioned in many recent reviews (Clarke and Rendell, 2009; Kaniewski et al., 2016; 106 Oliva et al., 2017; Xiong et al., 2018), this method has grown considerably since the 2000s, 107 and is still widely used worldwide today. The United States, along the North American coasts 108 and the Caribbean Sea (e.g. Donnelly et al., 2001; J. P. Donnelly et al., 2004; Donnelly and 109 110 Woodruff, 2007; Lambert et al., 2008; Noren et al., 2002; Parris et al., 2009; Scileppi and Donnelly, 2007; Scott et al., 2003) was the first place where this characteristic method 111 significantly developed in the early 21st century. It was then expanded worldwide with some 112 notable examples of works in Oceania (Hayne and Chappell, 2001; May et al., 2016, 2015; 113 Nott et al., 2009; Nott and Hayne, 2001); Asia (Liu et al., 2001; Williams et al., 2015; 114 Woodruff et al., 2009; Yu et al., 2009); Africa (Bozzano et al., 2002; Khalfaoui et al., 2019); 115 in the North Sea (Chang et al., 2006; Jong et al., 2006); or in South America (Oliveira et al., 116 2014; Ramírez-Herrera et al., 2012). In western Europe, several studies have analyzed "cliff 117 top storm deposits" (e.g. Fichaut and Suanez, 2011; Hall et al., 2006; Hansom et al., 2008; 118 Hansom and Hall, 2009; Suanez et al., 2009; Williams and Hall, 2004), Mediterranean 119 lagoonal sequences (e.g. Abad et al., 2019; Degeai et al., 2015; Kaniewski et al., 2016; 120 Sabatier et al., 2012, 2010) and only few works have been conducted on the French Atlantic 121 coast (Baltzer et al., 2014; Poirier et al., 2017; Sorrel et al., 2009; Van Vliet Lanoe et al., 122 2014). The British Isles (e.g. Devoy et al., 1996; Kylander et al., 2019; Oldfield et al., 2010; 123 Orme et al., 2015; Wilson et al., 2004), Scandinavia (e.g. Björckl and Clemmensen, 2004; 124 Bondevik et al., 2019; Jong et al., 2006), and Portugal (e.g. Andrade et al., 2004; Dawson et 125 al., 1995; Hindson and Andrade, 1999) have also been deeply studied, mainly from 126 sedimentological deposits. 127

The first indicators of marine deposition mainly focused on changes in grain sizes. First works compared sandy marine deposits and lagoon continental clays/silts (Liu and Fearn, 1993). The range of indicators available has then grown rapidly over the years and published works (Clarke and Rendell, 2009; Kaniewski et al., 2016; Xiong et al., 2018). Organic matter (OM), geochemistry, radiography, pollen, foraminifera, colorimetry, magnetic susceptibility, clay minerals or several fauna assemblages are commonly used as evidence of a brutal environmental change in the stratigraphy of a coastal marsh.

This method was also extended from the early 2000s to the analysis of tsunami deposits, as mentioned in the works conducted along the Portuguese coasts. The study of tsunami deposits was used there to detect the event of 1755 (e.g. Costa et al., 2012; Cunha et al., 2010; Oliveira et al., 2009). New Zealand's coasts are also the subject of numerous studies of tsunami deposits from the 2000s onwards (e.g. Chagué-Goff et al., 2002; Goff et al., 2004, 2001). The method then extends across the entire Pacific Ocean coastline (e.g. Goto et al., 2012, 2010, 2007; May et al., 2016; Nanayama et al., 2000; Pinegina and Bourgeois, 2001; RamirezHerrera et al., 2007; Scheffers and Kelletat, 2003). As a result of this extensive work, the
geochemistry indicator has been popularized as a reliable indicator in sedimentological
research tracing the extreme coastal paleoevents in the world (Chagué-Goff et al., 2017). This
indicator is now also widely used in sedimentological studies of past cyclones (e.g. Das et al.,
2013; Oliva et al., 2017; Xiong et al., 2018). Distinction between stormy and tsunami deposits
is a problem still strongly debated today as these two marine deposits stay similar (Davies and
Haslett, 2000; Lario et al., 2010; Xiong et al., 2018). A presentation of the three timescales

149 employed is exposed in the Figure 3.

150 3. Methodology adapted to different temporal approaches

151 **3.1. Selection of the study sites**

The methodology used, detailed into Figure 4, is varied and combines different data collection and analysis techniques. The first step is to select the sampling area. The study areas are chosen according to three criteria: i) they must correspond to lowland coastal areas, as back barrier environment; ii) they mustn't have been impacted by mankind iii) and these areas have to be located in spaces with tempestuous activities dating back to several centuries, according to local studies.

We first selected several study sites using a century-long diachronic study from Geographic 158 Information Systems (GIS). We were able to retrieve the Cassini's maps from the end of the 159 XVIIIth century, from the Etat-Major map (XIXth century) and the first aerial photographs 160 taken around 1950. These different data were imported, georeferenced and processed in a GIS 161 according to the method extracted from Pouzet et al. (2015). These data allow us to better 162 understand the recent evolution of the selected sites and to estimate the origin of potential 163 human impacts. The second selection concerns the analysis of topo-bathymetric data. It 164 165 allows us to analyse the topography and the precise bathymetry, in order to evaluate the current geomorphology of the selected sites. They especially enable us to obtain precisely the 166 altitude of the protective sandy barriers and the protected lowlands cored. We were able to 167 produce a few geomorphological sections to choose the most relevant sites to study extreme 168 events deposits. Finally, we have affined our selection on lands that are regularly impacted by 169 170 storms (Athimon and Maanan, 2018; Feuillet et al., 2012; Le Roy et al., 2015). After selecting the study areas, sampling stations have to be selected. Coring too close to the protecting 171 barrier can induce a smaller recording of marine deposits. During the deposition process, the 172 sandy barrier usually protects the lowlands located a few meters back according to Liu and 173 Fearn (2000). As the sandy barrier is thicker nowadays than in the past, its protecting action is 174 175 more important today than before. To detect millenary storms in lowland protected by a 176 barrier which have been thickened, a coring close to the actual barrier may offer the detection 177 of historical storms (Pouzet, 2018).

Two different coastal environments can be studied: i) back barriers lowlands areas and ii) 178 ancient coastal marshes that are sealed today, as peat bog of coastal lakes. Back barriers 179 180 coastal marshes records past storms that hit the region during the last decades or centuries, depending of their age and the sedimentation rate assessed (e.g. Donnelly et al., 2004; Kenney 181 182 et al., 2016; May et al., 2015). This first type of coastal environment can be used to study past storms at a short or meso timescale. In sealed ancient coastal marshes, sedimentation rates are 183 lower and can testify of an ancient lowland connected with the sea. They are used to assess 184 185 Holocene storms or phases of high storm activity and can be used in the long term timescale analyses (e.g. Jong et al., 2006; Liu and Fearn, 1993; Orme et al., 2015; Stewart et al., 2017). 186

187 **3.2. Sampling methods**

Sedimentological cores allow us to study the vertical evolution of the sedimentary facies and
to analyse paleoenvironmental dynamics. They can include impacts of land use change (e.g.
Cuellar-Martinez et al., 2017; Maanan et al., 2014, 2018, 2015; Ning et al., 2018; Yim et al.,
2018), environmental changes such as sea level rise (e.g. Baltzer et al., 2015; Culver et al.,
2015; Fruergaard et al., 2015; Lambeck and Bard, 2000) and past storms detection (e.g.
Bennington and Farmer, 2014; Parris et al., 2010; Parsons, 1998).

Two coring methods are used depending on the type of environment and the time scale 194 considered: i) The « Beeker » handled corer is used into wet foreshore sediments (e.g. 195 Anderson et al., 1997; Fisher et al., 1992; Giuliani et al., 2015; Glew and Smol, 2016; Kanbar 196 et al., 2017). It can be used for the short term storm analysis of back barrier marshes with high 197 sedimentological dynamics (Figure 4). ii) The « vibracore » corer is used in sealed sediments 198 and can reach more important depths due to the compact sediment (e.g. DeVries-Zimmerman 199 200 et al., 2014; Francus et al., 2008; McGlue et al., 2015; Thompson and Baedke, 1995; Vance et al., 1992; Yuan et al., 2013). It can be used into back barrier environments which are less 201 dynamics and wetter (natural salt marshes or "schorres") into the mesoscale methodology. It 202 203 can also be used in ancient peat bog or sealed marshes for the long term analysis and the detection of Holocene storms or phases of storminess increases (Figure 4). 204

Cores are then longitudinally opened in the laboratory. The first half is analyzed and the second is archived and stored at 4°C to slow down deposit oxidation. A precise photograph is taken as soon as the cores are opened to preserve the colors of the different facies. A stratigraphic log is then constructed to describe the core (Figure 4). Sediments are characterized by a visual litho-microstratigraphic analysis, to identify major changes in granulometry, color, organic matter and to identify each macrofossil observed.

211 **3.3.** Sedimentological analyses for past storm detection

A high-resolution sampling is conducted before sedimentological analyses: a half centimeter 212 sampling is made for the geochemical signature determination and a centimeter sampling for 213 others treatments. Samples from each core will be analyzed by several scientific devices 214 (Figure 4). These analyses permit to characterize the physio-chemical and biological 215 216 parameters of sediments and to identify their origin (marine, continental or coastal). The dating of the various sedimentary levels of cores is done using ²¹⁰Pb and ¹³⁷Cs for the last 217 century (e.g. Abrantes et al., 2008; Keen et al., 2004), and radiocarbon (¹⁴C) for longer time 218 scales (e.g. Liu and Fearn, 2000b; Parris et al., 2010; Sorrel et al., 2009). 219

X-ray radiography by Scopix is used to provide images of the sedimentary structure of the 220 cores, the bioturbation, density and heterogeneity of the sediments, as well as the general 221 organization of the facies collected. This can also help identify fine sedimentological 222 variations which would be otherwise difficult to pinpoint, or even fine elements located in the 223 center of the core (shells, pebbles, remains of plants, etc.) when analyzing lithostratigraphy 224 (e.g. Coor et al., 2009; Migeon et al., 1998; Scott et al., 2003). Statistical analyses can be used 225 to select relevant indicators to characterize marine deposits made by storms (Pouzet et al., 226 2019). Marine flooding is identified by a typical sedimentary sequence that alternates between 227 a level of marine sand (the washover fan) and the lagoon layers surrounding composed of 228 vases or silts with continental chemical influence. The marine sand can also be identified by 229 230 its biology with a significant presence of marine species.

231 *3.3.1. The long scale analysis of Holocene periods of high storm activity*

After extracting a core from a sealed coastal marsh with a "vibracore" corer, samples with 232 high carbon concentration or shell or plants remains are dated with the ¹⁴C isotope (Figure 4). 233 The samples are burned at 500°C in a 1 L muffle furnace for four hours, in order to assess the 234 organic matter content by the loss in the ignition process (Santisteban et al., 2004). OM 235 236 proportion allows us to understand the paleoenvironmental changes of the study site, an important parameter in the long scale analysis. Grain size is measured with a Malvern 237 Mastersizer 2000 © particle size analyzer, after a 5% sodium hexametaphosphate dispersion 238 (Gee and Or, 2002). Sand, silt and clays proportion can be extracted according to the Blott 239 and Pye (2001) classification, and a sand dominated content generally testify of the marine 240 241 origin of the sediment. Sedimentological high-resolution elemental analyses are evaluated using an Avaatech[®] X-ray fluorescence (XRF) core scanner. Element intensities are 242 normalized by the total intensity (Bouchard et al., 2011; Martin et al., 2014). Strontium (Sr) 243 244 and Calcium (Ca) are the two elements which are mostly cited as marine (e.g. Chagué-Goff et al., 2017; Pouzet et al., 2019; Roy et al., 2010). Other possibilities of marine proxy are also 245 246 mentioned in bibliography, including foraminifera (e.g. Alday et al., 2006; Hippensteel and Martin, 1999), molluscan assemblages, (e.g. Bettinelli et al., 2018), pollens (e.g. Jong et al., 247 2006), or clay mineral (e.g. Sabatier et al., 2010) analyses. 248

Marine layers are then extracted after identifying the sediment origins of each facies. To 249 prove that the marine layers have been deposited during a Holocene storm phase, a 250 251 comparison with other geological works from the scientific bibliography is required (Figure 3). At the Holocene scale, storm phases can be identified from several geological methods, 252 253 such as other similar back barrier analyses (e.g. Liu and Fearn, 1993; May et al., 2016; Sabatier et al., 2012), "cliff top storm deposits" detection (e.g. Hall et al., 2006; Hansom and 254 Hall, 2009; Williams and Hall, 2004), bay sedimentation (e.g. Baltzer et al., 2014; Poirier et 255 256 al., 2017; Van Vliet Lanoe et al., 2014), dune evolution (e.g. Clarke and Rendell, 2006; Clemmensen et al., 2009; Jelgersma et al., 1995), beach ridges morphology (e.g. Nott et al., 257 2009; Scheffers et al., 2012; Thompson and Baedke, 1995), coral distribution (e.g. Gardner et 258 al., 2005; Hongo, 2018; Scoffin, 1993), and speleothems (e.g. Frappier et al., 2007; Zhu et al., 259 260 2017), tree-ring (e.g. Cook and Kairiukstis, 2013; Lafon and Speer, 2002; Nicolussi et al., 2005) or diatom (e.g. Nodine and Gaiser, 2015; Stager et al., 2017) production. The crossing 261 of sedimentological deposits with all these methods can be made to assess Holocene storm 262 activity in the same oceanic basin. 263

- The detection of storm phases at a large timescale gives us clues about Holocene storm 264 activity, underlying periods of increasing and decreasing storminess over the last 12 000 265 These phases can be linked to climate change influenced mechanisms, such as vears. 266 atmospheric circulation patterns (e.g. Goslin et al., 2018; Poirier et al., 2017; Stewart et al., 267 2017), temperature evolution (e.g. Sabatier et al., 2012; Sorrel et al., 2009; Van Vliet Lanoe et 268 al., 2017) or ecstatic sea level variation (e.g. Baltzer et al., 2014; Spencer et al., 1998; Tisdall 269 et al., 2013). As these different drivers can also be reconstructed in long timescales, they can 270 show correlation with Holocene storm phases regionally detected in sedimentology. It may 271 increase our understanding of atmospheric or oceanic storm influences. 272
- 273 <u>3.3.2. The mesoscale analysis of millenary extreme events</u>

A "vibracore" corer can be used to extract a core from less dynamic back barrier 274 environments such as natural salt marshes or "schorres" (Figure 4). Radiocarbon content and 275 upper sediments are then sampled to be dated with ¹⁴C, ²¹⁰Pb and ¹³⁷Cs. A crossing of the two 276 dating methods gives important dating precision to the entire core. To increase precision of 277 the OM estimation, a LECO © carbon analyzer estimates the CO² percentage after a 1400°C 278 dioxygen burning and a mineral decarbonizing with sulfuric acid solution (Andrews et al., 279 2008; Michaelson G. J. et al., 2011). Grain size and elemental analyses are also measured 280 281 with a Malvern Mastersizer 2000 © particle size analyzer, and a Avaatech© X-ray fluorescence (XRF) core scanner (Bouchard et al., 2011; Gee and Or, 2002; Martin et al., 282 283 2014). Marine geochemical ratios, extracted from a statistical study, are used (Pouzet et al., 2019). As a positive correlation between lightness and carbonate content has already been 284 demonstrated (Mix et al., 1995), lightness is estimated by colorimetric analyses with a 285

Minolta© Cm-2600d spectrometer. The magnetic susceptibility, which has been previously
used with success in other paleoenvironmental studies is measured with a MS2E-1©
Bartington-type (Bloemendal and deMenocal, 1989; Wassmer et al., 2010).

289 Once the marine layers are detected, they can be linked to extreme events or precise past storms thanks to historical archives (Figure 3) if the region has a dense historical 290 291 documentation (Liu et al., 2001). Numerous types of documents, such as ancient maps, 292 narrative sources (chronicles, diaries or memories) and documents preserved in libraries and 293 in regional archives (books of accounts, records of repairs, surveys conducted after a disaster, 294 barometric observations, newspapers for instance) can be used (Athimon and Maanan, 2018; 295 Pouzet et al., 2019). They expose observational and descriptive data on past extreme weather hazards such as the descriptions of the storm and the damage caused, as well as impacts on 296 297 societies and their reactions and adaptation (Garnier et al., 2018; Sarrazin, 2012; Sauzeau, 2014). Before being used to reconstruct the history of storms and sea flooding over a 298 relatively long period, documents have to be studied, analyzed and criticized (Athimon et al., 299 300 2016). A precise date can be assessed from historical archives for storms that hit the region several centuries ago and that have been detected in sedimentology. 301

Building a precise millennial storm chronology is a relevant tool to understand storm 302 303 dynamics. Numerous synoptic oceano-climatological patterns such as the North Atlantic 304 Oscillation (NAO) and the El Nino Southern Oscillation (ENSO) are mainly modelled into the 305 last centuries, or in the late Holocene (e.g. Baker et al., 2015; D'Arrigo and Jacoby, 1991; Trouet et al., 2012). To understand the influence of these patterns in storm dynamics, a 306 precise late Holocene storm chronology is required (e.g. Orme et al., 2016; Poirier et al., 307 2017; Sorrel et al., 2009). In the Atlantic basin, this mesoscale sedimentological and historical 308 309 coupling may also show storm activity variations between the three climatological main phases: the Medieval Warm Period (WMP), the Little Ice Age (LIA) and the Anthropogenic 310 actual warming (e.g. Degeai et al., 2015; Orme et al., 2016; Van Vliet Lanoe et al., 2014). 311 Understanding these evolutions is necessary to assess future stormy variations in this context 312 of climate change. 313

314 <u>3.3.3. The short scale analysis of recent storms</u>

The wet foreshore of a back barrier environment is cored with a "*Beeker*" type corer, and the top of the core is sampled to be dated with ²¹⁰Pb and ¹³⁷Cs (Figure 4). As any paleoenvironmental evolution of the study site is assessed at this short timescale study, OM content is not analyzed. Grain size, elemental analyses, lightness and magnetic susceptibility are also measured with a Malvern Mastersizer 2000 © particle size analyzer, a Avaatech© Xray fluorescence (XRF) core scanner, a Minolta© Cm-2600d spectrometer and an MS2E-1© Bartington-type (Bouchard et al., 2011; Gee and Or, 2002; Mix et al., 1995; Wassmer et al., 2010). New statistical grain size proxies, as deciles or quartiles, can be tested. Microtextural
characteristics of quartz grains can also be used as a proxy (e.g. P. Costa et al., 2012).

To be sure that the observed marine layers are related to a recent storm, numerous historical 324 data can be used (Figure 3). Local diaries offer interesting information about damages made 325 by past extreme events (Athimon and Maanan, 2018). National weather service's websites can 326 also present dense information about historical marine floodings (Pouzet et al., 2019). In 327 328 addition, sedimentological archives can also be linked to accurate meteorological data, such as wind speed and direction, air pressure or precipitations (Pouzet et al., 2018b). 329 330 Meteorological reanalysis offers a dense dataset of meteorological parameters for the XIXth and the XXth centuries (Weisse et al., 2009). As marine inputs testify about past marine 331 flooding in lowland areas, tide parameters can also be estimated in area undergoing a 332 333 significant tide gauge. It may assure that the past storm induced a temporally sea level rise, and can precisely give the hour when the storm surge occurred during high tides (Kolen et al., 334 2002). Finally, recent studies showing models of wave parameters during storm surges can 335 336 also offer additional information about the flooding which brought marine inputs in the coastal marsh (Bertin et al., 2012). 337

Other biological correlations can be assessed to complement knowledge in recent storms. For 338 339 instance, Pouzet et al. (2018b) showed that a dendrochronological approach can complement the sedimentological method to understand recent storm dynamics. Independently, 340 sedimentological and dendrochronological data exhibit the dating of some particularly 341 destructive storms in a specified area and their impacts on a back barrier coastal marsh and on 342 trees. The sedimentological study shows some of the strongest marine flooding reported, and 343 the tree-ring analysis offers an overview of the occurrence of the windiest storms at a forest 344 345 scale. This coupled approach requires the presence of a dune stand near the back barrier environment cored. 346

4. Three examples of storm detection from sedimentology at the three timescales

348 4.1. Long timescale series: The stormy period detection at the Yeu island

Stormy phases can be detected in several sites of a same area. The study of Pouzet et al. 349 (2018a) has been conducted in Yeu island, a French island regularly impacted by storms 350 (Athimon and Maanan, 2018). Three old sealed coastal marshes, which are separated from the 351 sea by high dunes, have been cored (Figure 5). The lithostratigraphy of the first core extracted 352 in the Marais de la Guerche is mainly composed of peat. Its main peaty layer is interrupted by 353 a large 40 centimeter wide sandy sheet. A strong event has deeply impacted this lowland, with 354 355 a marine sandy layer observed from centimeter 10 to 51. The marine occurrence is confirmed by the presence of Bittium Reticulatum marine shells, dated at 1800 cal y BP at centimeter 37, 356

and the high Ca and Sr values. The sharp contact between the lower peat and the marine layer 357 testifies of the suddenness of the event. It was produced by two consecutive increases in sand, 358 359 enhancing the mean grain size from 20 to 320 µm and decreasing the OM from 75 to 20% due to the high increase of marine sands (from 15 to 80%) and the disappearance of OM-reach 360 361 peats. The onset of these two successive increases is estimated at 2070 and 1940 cal y BP. 362 The Marais de La Croix is the second coastal lowland cored. At the bottom of the core, the environment is more energetic, with coarse sediments with low OM levels (10 to 20%), and 363 364 slight geochemical variations until cm. 55. An important event disturbs the environment near 2100 - 1950 cal y BP (50-55 cm). After this stormy period, there is a change in the 365 environment with a lower energetic depositional marsh with marked increases in OM (30 to 366 50%), notable mean grain size (20 to 10µm), and Sr (0.7 to 0.5) decreases, until the top of the 367 368 core. The Coulee Verte is the last environment studied. Several storm incursions are reported 369 in the entire core, including a disturbance starting near centimeter 100, increasing the OM rate from 40 to 60% from centimeter 100 to 90. This disturbance ends at centimeter 80, where a 370 significant grain size increase is estimated from 10 to 30µm, and sandy (from 5 to 45 %) Ca 371 (8 to 10) and Sr (from 1.1 to 1.4) peaks are detected. 372

In Yeu Island, this significant storm phase which deeply disturbed the three cored marshes is 373 estimated around Anno Domini (Figure 5). It has been assessed around 2100-1950 cal y BP 374 thanks to the ¹⁴C dating results of the three different cores. This storm series may have opened 375 a large breach in the Marais de la Guerche, which functioned as a permanent inlet for 1200 376 377 years (Pouzet et al., 2018a). From the crossing with other geological storm-related studies, we 378 can assess that the entire European coast underwent similar impacts near Anno Domini. Degeai et al., 2015 observed a high Mediterranean stormy period in southern France between 379 2044 and 1993 cal y BP. A storm event was also reported in Brittany at 2060 cal y BP by Van 380 Vliet Lanoe et al. (2014). Peaks of storminess have been reported from 2090 to 1970 cal y BP 381 in western Wales (Orme et al., 2015). Lastly, the start of a transgressive dune building period 382 383 at 2200 cal y BP is due to strong wind activity with sand invasion in central western Portugal 384 (Clarke and Rendell, 2006). These bibliographic correlations prove the stormy origin of the perturbation observed in the three Yeu island cores. 385

Overall, nine periods of storminess increases, called Yeu Stormy Periods (YSP), were 386 extracted from the three investigated cores analyzed in Pouzet et al., (2018a). YSP have then 387 been correlated with European paleo-environment studies from the scientific literature, in 388 order to extract five European Atlantic Stormy Events (EASE). EASE are global phases of 389 390 storm increase period at the scale of the European Atlantic coast, estimated around 600-300, 1700-1100, 2900-2500, 3500-3300, 5500-5100 and 7700-7100 cal y BP. From the correlation 391 with Holocene cold event estimated by Bond et al. (2001, 1997) from an ice rafted debris 392 study (and then extended worldwide by Wanner et al. (2011)), EASE are linked to the 393 Holocene cold climatic phases (Pouzet et al., 2018a). This hypothesis follows previous 394 395 correlations already established between European storm activity and cold Holocene phases,

which were particularly conducted by Degeai et al. (2015), Sabatier et al. (2010), and Vallve
and Martin-Vide (1998). Detection of Holocene storm phases from sedimentology can be a
useful tool to apprehend possible climatological influences of historical storm activity.

4.2. Meso-timescale series: an historical extreme event detected in Brittany clarified by

400 ancient archives

The Petite mer de Gâvres (PMG) is a French back barrier lagoon protected from the sea by a 401 high sandy dune in Brittany (Figure 6). The PMG paleoenvironment can be divided into two 402 different stages (Pouzet, 2018). The first one is at the base of the core (between cm. 115 and 403 280: pre- 768 ±230 AD; section A). It testifies about a calmer environment than the upper 404 405 centimeters of the core. A silty environment between cm. 180 and 280 is interrupted by several sandy EE. It characterizes the end of the protecting dune construction, with significant 406 grain size and geochemical variations. The dune construction transits until a mudflat 407 environment isolated from the sea once the littoral spit formed, between cm. 115 and 180. 408 This environment is composed of dense clays, rich of continental elements. The second main 409 410 stage characterizing the construction of this environment corresponds to the upper part of the core (cm. 0-115: post-768 ±230 AD period; section B). This section is more dynamic than 411 section A, with a dominance of marine sediments. Salicornia vegetation testifies about a salt 412 413 marsh environment undergoing tidal ranges. A succession of important extreme events deposits contributed to the formation of an important marine sandy deposit behind the 414 protecting dune, including a 1445 \pm 40 AD impacting event recorded at centimeter 79. It has 415 been dated with the crossing of ¹⁴C and ²¹⁰Pb/¹³⁷Cs methods. This extreme event induced a 416 significant mean grain size increase from 59 to 512 µm, a fall of CO² from 7 to 1% due to the 417 sandy input, and an increase of lightness from 44 to 68% depending on the brighter color of 418 sands compared to clays and silts. As a 3cm wide diameter pebble has been detected in this 419 420 layer, geochemical analyses and radiography have been interrupted. The pebble is the testament of about a highly impacting extreme event, producing significant oceanic dynamics, 421 which have deeply perturbed this coastal environment. 422

According to Athimon (2019) data, this significant impact can be linked to the storm that hit 423 the French Atlantic coast during the $27^{th} - 28^{th}$ January 1469 (n.st) AD, during a high Spring 424 tide assessed on January 28th. This storm induced significant damages into dikes and salt 425 marshes of the Bouin town, a former island submerged during the night. After this event, 426 427 historical records testify about the probable loss of 1 500 tons of salt, inducing major economic losses (Athimon and Maanan, 2018). Important breaches appeared, numerous 428 ridges or roads were destroyed and several fertile lands became sterile (Athimon et al., 2016). 429 The bell tower of Saint-Aubin fell down and numerous trees were uprooted near Angers 430 (Athimon, 2019). Into the Retz region, the seigneurial taxes had to be reduced due to the 431 432 important impact of the marine flooding (Athimon, 2019; Sarrazin, 2012, 2005). The information extracted from historical archives offers important details about economical and
societal impacts of storm, to complement environmental impacts detected in the
sedimentological sequence.

436 **4.3.** Short timescale series: a recent storm inducing marine flooding and tree ring

437 disproportions in the Traicts du Croisic

The Traicts du Croisic (TDC) is a French back barrier depositional environment located in 438 Loire-Atlantique, western France (Figure 7). From the analysis of several core extracted from 439 this environment, Pouzet et al. (2019) have identified twelve recent storms producing marine 440 441 flooding. One of them has been detected in the center of the lagoon at cm. 9 of the core. Mean 442 grain size increased from 80 to 175 µm, with a very slight increase of the tenth decile. Strontium/Iron (Sr/Fe) and Calcium/Titanium (Ca/Ti) respectively increased from 0.08 to 443 0.15 and from 9 to 22. After the event, lightness started to increase from 40 to 50% and the 444 magnetic susceptibility slightly decreased from 1 to 0. A significant impact is also visible in 445 the radiography. With ²¹⁰Pb and ²³⁷Cs dating, this marine layer has been deposited around 446 1977 AD, with a few years of error margin. 447

According to the recent historical documents, the two events of 2th December 1976 AD and 448 11th January 1978 AD could have caused this marine deposit. However, the 1976 AD storm 449 crossed a very low Neap tide, while a Spring tide occurred during the 1978 AD event. The 450 second date of 11th January 1978 AD is therefore used for this hypothesis. With a dozen 451 reported deaths, this storm crossed a large part of France involving important damages 452 453 reported from Dunkirk to the Gironde estuary. Numerous shipwrecks and marine flooding are 454 mentioned in French sources (Le Marin 1595, Metmar 101), and English documents for British damages such as Steers et al. (1979). This Britannic source explains that "many 455 houses were swept away by the waves" during the marine flooding that impacted England. 456 Significant windy damages are mentioned in these various sources, including uprooted trees 457 or devastated houses in several parts of the two countries. 130km/h winds are reported in 458 459 England, and no maximum wind is documented in France (Pouzet, 2018). Precise information 460 can be extracted from these recent data. They attest to the stormy origin of the deposit and to 461 offers further information about the meteorological and oceanological parameters recorded during the storm. 462

With an Index of Storm Disturbance estimated at 15 % during the 1977 – 1978 AD winter, Pouzet et al. (2018b) showed that this storm has also impacted the dune stand located a few kilometers north of the TDC. Based on tree ring growth disproportions, significant winds have induced the perturbation of 15% of the sampled living trees, attesting the power of the meteorological parameters during this storm. As both the dendrochronological and sedimentological methods underlined storm impacts during the 1977 – 1978 AD winter, it 469 confirms that this storm has induced significant winds coming from the south west and an
470 important marine flooding near the TDC area. These hypotheses have also been confirmed by
471 historical archives. The relation between sedimentological and dendrochronological archives
472 has yet to be developed with further precision nowadays.

473 **5. Discussion and conclusions**

474 The three methodologies expose three different accurate combinations to detect past storm impacts from sedimentological archives. However, several choices can be discussed to 475 improve the reliability of these results. At the Holocene timescale, the ¹⁴C dating of sealed 476 coastal marshes or peat bogs reaches higher uncertainties than the 210 Pb / 137 Cs method used at 477 the two other timescales. It remains, however, the most used and accurate dating method 478 479 found in bibliography for Holocene sedimentological stratigraphy (e.g. Engel et al., 2012; May et al., 2016; Page et al., 2010). This higher uncertainty does not allow the detection of a 480 precise past storm impact estimated to a day or a month. The detection of "storminess 481 increasing phases" rather than "precise storm impacts" is preferred. For ancient 482 reconstruction like the Holocene chronology, the only way to be certain of a past storm phase 483 is the comparison with other storminess found in various environmental studies (Pouzet et al., 484 2018a). Unlike the methodology presented for the two other timescales, historical archives 485 486 cannot prove old events at a Holocene timescale. Caution must therefore always be applied 487 when interpreting the paleostorm or paleotsunami marine deposits at this timescale. Furthermore, if several studies (mainly under a macrotidal regime) suggest a change in the 488 frequency or intensity of storm events throughout time (e.g. Donnelly and Woodruff, 2007; 489 490 Parris et al., 2010), the sedimentological study conducted must take the tide regime into 491 account. For a macrotidal coast, it remains challenging to discuss storm frequency or intensity 492 variations since a storm has to be crossed with a Spring tide to impact the coastal area. The marine deposits detected only prove that storms have more or less impacted the environment 493 studied at a precise time. 494

Even if the meso-timescale study reaches high dating precisions, the combination of 14 C with 495 ²¹⁰Pb / ¹³⁷Cs dating techniques can be discussed. If the two methods are accurate and give 496 precise results, the stratigraphical layers that are concerned in the core by the crossing 497 between the upper ²¹⁰Pb / ¹³⁷Cs and the lower ¹⁴C dating undergo high dating uncertainties. 498 Sediment compaction over the time has been proved to interfere with isotope dating. The 499 500 accumulation rate found can be different depending on the different dating methods used on a 501 same core, increasing uncertainties (Brain et al., 2015; Davidson et al., 2004; Edwards, 2006). To avoid confusion in the determination of precise past storm dates, the crossing of the two 502 503 dating techniques has to be conducted on a layer that is not concerned by marine inputs. The 504 meso-timescale methodology also sets out the primary interest of historical archives. In 505 addition to confirming ancient sedimentological hypotheses with a low uncertainty, it offers valuable understanding keys for finely characterizing the damage caused by the past events 506

detected. The socio-economic impacts of several centuries old storms are fully described and
the comparison of several past events can assess the society resiliency evolution across the
history (Athimon and Maanan, 2018).

510 A high resolution of past storm impacts is conducted at the Anthropocene timescale. Meteorological data and recent newspaper articles gives the precise meteorological and 511 oceanological parameters producing these recent storms. Even if geochemical ratios have 512 513 become a common use into storm and tsunami sedimentological chronologies (Chagué-Goff 514 et al., 2017), these proxies have to be used after a precise analysis of the sediment 515 composition. The geochemical signature depends on the environment studied, and the ratios built can differ depending on the oceanic basin and the continental inputs. A statistical study 516 with a Principal Component Analysis (PCA) and a dendrogram showing the main origin of 517 518 each element can be conducted (Pouzet et al., 2019). The dendrochronological crossing with sedimentological impacts of storm can still be improved nowadays. These two methods 519 cannot be strictly crossed because their impacts come from distinct parameters (wind activity 520 521 for the dendrochronology and oceano/meteorological parameters for the sedimentology). Both approaches are however efficient in their own way and their combination helps our 522 523 understanding of storm impact distribution in a specific area (Pouzet et al., 2018b).

524 In conclusion, this paper exposes methodologies used at three different timescales to 525 document sedimentological evidence of recent or ancient past storms, and Holocene storm 526 phases. Various coring methods, dating techniques and sedimentological analyses are employed, depending on the main objectives of the paleostorm study conducted. They have 527 528 been summarized in Figure 8, which illustrates the main points of all the methods exposed in this paper. We underline the necessity of proving the stormy origin of each marine deposit 529 530 detected and dated in the different cores. To attest to their oceano-atmospherical origin, 531 historical data study is essential. It proves that marine layers must come from natural coastal hazards. History can be used to date past event accurately, sometimes with a defined day or 532 533 time. Depending on the timescale used, it can be scientific bibliography, written sources or modern meteorological data such as reanalysis. It provides important information on the 534 535 impacts identified, characterizing the general magnitude of past events, offering precise 536 complements on societal and economic damages recorded, and the society reaction evolution across the history. Based on these historical data, the three methodologies presented expose 537 538 accurate combinations of multidisciplinary methods discussed in this paper, used to detect past extreme storm events extracted from sedimentological archives. 539

540 6. Acknowledgements

The authors gratefully acknowledge Cassandra Carnet for English corrections. Analyses,operating costs and field measurements were funded by the DREAL-Pays de Loire and the

543 OSUNA through the research program OR2C-AXE3 (History of coastal risk). We also thank
544 editor-in-chief Dr. Mohamed Abdelsalam and two anonymous reviewers for their useful
545 comments, which helped us to greatly improve this article.

546 7. References

547 Abad, M., Muñoz, A.F., González-Regalado, M.L., Ruiz, F., Rodríguez-Vidal, J., Cáceres, L.M., 548 Carretero, M.I., Monge, G., Pozo, M., Prudencio, M.I., Dias, M.I., Marques, R., Izquierdo, T., Tosquella, J., Romero, V., 2019. Evolución paleoambiental de una turbera finiholocena en el 549 550 sector suroccidental del Parque Nacional de Doñana (S.O. España). Estudios Geológicos 75, 551 087. https://doi.org/10.3989/egeol.43417.514 552 Abrantes, F., Alt-Epping, U., Lebreiro, S., Voelker, A., Schneider, R., 2008. Sedimentological record of 553 tsunamis on shallow-shelf areas: The case of the 1969 AD and 1755 AD tsunamis on the Portuguese Shelf off Lisbon. Marine Geology 249, 283–293. 554 555 https://doi.org/10.1016/j.margeo.2007.12.004 Alday, M., Cearreta, A., Cachão, M., Freitas, M.C., Andrade, C., Gama, C., 2006. Micropalaeontological 556 record of Holocene estuarine and marine stages in the Corgo do Porto rivulet (Mira River, SW 557 558 Portugal). Estuarine, Coastal and Shelf Science 66, 532–543. 559 https://doi.org/10.1016/j.ecss.2005.10.010 Anderson, W.T., Mullins, H.T., Ito, E., 1997. Stable isotope record from Seneca Lake, New York: 560 Evidence for a cold paleoclimate following the Younger Dryas. Geology 25, 135–138. 561 https://doi.org/10.1130/0091-7613(1997)025<0135:SIRFSL>2.3.CO;2 562 Andrade, C., Freitas, M.C., Moreno, J., Craveiro, S.C., 2004. Stratigraphical evidence of Late Holocene 563 barrier breaching and extreme storms in lagoonal sediments of Ria Formosa, Algarve, 564 565 Portugal. Marine Geology, Storms and their significance in coastal morpho-sedimentary dynamics 210, 339-362. https://doi.org/10.1016/j.margeo.2004.05.016 566 Andrews, J.E., Samways, G., Shimmield, G.B., 2008. Historical storage budgets of organic carbon, 567 568 nutrient and contaminant elements in saltmarsh sediments: Biogeochemical context for 569 managed realignment, Humber Estuary, UK. Science of The Total Environment 405, 1–13. https://doi.org/10.1016/j.scitotenv.2008.07.044 570 Athimon, E., 2019. "Vimers de mer" et sociétés dans les provinces de la facade atlantique du 571 royaume de France (XIVe-XVIIIe siècle) (phdthesis). Université de Nantes. 572 573 Athimon, E., Maanan, M., 2018. Vulnerability, resilience and adaptation of societies during major 574 extreme storms during the Little Ice Age. Climate of the Past Discussions 2018, 1–28. 575 https://doi.org/10.5194/cp-2018-62 Athimon, E., Maanan, M., Sauzeau, T., Sarrazin, J.-L., 2016. Vulnérabilité et adaptation des sociétés 576 littorales aux aléas météo-marins entre Guérande et l'île de Ré, France (XIVe - XVIIIe siècle). 577 578 VertigO - la revue électronique en sciences de l'environnement 16. 579 https://doi.org/10.4000/vertigo.17927 Baker, A., Hellstrom, J.C., Kelly, B.F.J., Mariethoz, G., Trouet, V., 2015. A composite annual-resolution 580 stalagmite record of North Atlantic climate over the last three millennia. Scientific Reports 5. 581 582 https://doi.org/10.1038/srep10307 Baltzer, A., Cassen, S., Walter-Simonnet, A.-V., Clouet, H., Lorin, A., Tessier, B., 2015. Variations du 583 584 niveau marin Holocène en Baie de Quiberon (Bretagne sud) : marqueurs archéologiques et 585 sédimentologiques. Quaternaire. Revue de l'Association française pour l'étude du 586 Quaternaire 26, 105–115. https://doi.org/10.4000/quaternaire.7201 587 Baltzer, A., Walter-Simonnet, A.-V., Mokeddem, Z., Tessier, B., Goubert, E., Cassen, S., Diffo, A., 2014. 588 Climatically-driven impacts on sedimentation processes in the Bay of Quiberon (south 589 Brittany, France) over the last 10,000 years. The Holocene 24, 679–688. 590 https://doi.org/10.1177/0959683614526933

- Bennington, J.B., Farmer, E.C., 2014. Recognizing Past Storm Events in Sediment Cores Based on
 Comparison to Recent Overwash Sediments Deposited by Superstorm Sandy, in: Learning
 from the Impacts of Superstorm Sandy. Academic Press, Cambridge, pp. 89–106.
- Bertin, X., Bruneau, N., Breilh, J.-F., Fortunato, A.B., Karpytchev, M., 2012. Importance of wave age
 and resonance in storm surges: The case Xynthia, Bay of Biscay. Ocean Modelling 42, 16–30.
 https://doi.org/10.1016/j.ocemod.2011.11.001
- Bettinelli, M., Dillenburg, S.R., Lopes, R.P., Caron, F., 2018. Pleistocene molluscan assemblage in the
 southern Coastal Plain of Rio Grande do Sul, Brazil: Implications in the evolution of a Barrier Lagoon System. Journal of South American Earth Sciences 86, 200–215.
- 600 https://doi.org/10.1016/j.jsames.2018.06.014
- Björckl, S., Clemmensen, L.B., 2004. Aeolian sediment in raised bog deposits, Halland, SW Sweden: a
 new proxy record of Holocene winter storminess variation in southern Scandinavia? The
 Holocene 14, 677–688. https://doi.org/10.1191/0959683604hl746rp
- 604Bloemendal, J., deMenocal, P., 1989. Evidence for a change in the periodicity of tropical climate605cycles at 2.4 Myr from whole-core magnetic susceptibility measurements. Nature 342, 897–606900. https://doi.org/10.1038/342897a0
- Blott, S.J., Pye, K., 2001. Gradistat : a grain size distribution and statistics package for the analysis of
 unconsolidated sediments. Earth Surface Processes and Landforms 26, 1237–1248.
 https://doi.org/10.1002/esp.261
- Bond, G., Kromer, B., Beer, J., Muscheler, R., Evans, M.N., Showers, W., Hoffmann, S., Lotti-Bond, R.,
 Hajdas, I., Bonani, G., 2001. Persistent Solar Influence on North Atlantic Climate During the
 Holocene. Science 294, 2130–2136. https://doi.org/10.1126/science.1065680
- Bond, G., Showers, W., Cheseby, M., Lotti, R., Almasi, P., deMenocal, P., Priore, P., Cullen, H., Hajdas,
 I., Bonani, G., 1997. A Pervasive Millennial-Scale Cycle in North Atlantic Holocene and Glacial
 Climates. Science 278, 1257–1266. https://doi.org/10.1126/science.278.5341.1257
- Bondevik, S., Lødøen, T.K., Tøssebro, C., Årskog, H., Hjelle, K.L., Mehl, I.K., 2019. Between winter
 storm surges Human occupation on a growing Mid-Holocene transgression maximum
 (Tapes) beach ridge at Longva, Western Norway. Quaternary Science Reviews 215, 116–131.
 https://doi.org/10.1016/j.quascirev.2019.05.006
- Bouchard, F., Francus, P., Pienitz, R., Laurion, I., 2011. Sedimentology and geochemistry of
 thermokarst ponds in discontinuous permafrost, subarctic Quebec, Canada. Journal of
 Geophysical Research: Biogeosciences 116, 14. https://doi.org/10.1029/2011JG001675
- Bozzano, G., Kuhlmann, H., Alonso, B., 2002. Storminess control over African dust input to the
 Moroccan Atlantic margin (NW Africa) at the time of maxima boreal summer insolation: a
 record of the last 220 kyr. Palaeogeography, Palaeoclimatology, Palaeoecology 183, 155–168.
 https://doi.org/10.1016/S0031-0182(01)00466-7
- Brain, M.J., Kemp, A.C., Horton, B.P., Culver, S.J., Parnell, A.C., Cahill, N., 2015. Quantifying the
 Contribution of Sediment Compaction to late Holocene Salt-Marsh Sea-Level
 Reconstructions, North Carolina, USA. Quaternary Research 83, 41–51.
 https://doi.org/10.1016/j.yqres.2014.08.003
- https://doi.org/10.1016/j.yqres.2014.08.003
 Bregy, J.C., Wallace, D.J., Minzoni, R.T., Cruz, V.J., 2018. 2500-year paleotempestological record of
 intense storms for the northern Gulf of Mexico, United States. Marine Geology, Geological
 Records of Extreme Wave Events 396, 26–42. https://doi.org/10.1016/j.margeo.2017.09.009
- 634 Cariolet, J.-M., 2011a. Inondation des côtes basses et risques associés en Bretagne : vers une
 635 redéfinition des processus hydrodynamiques liés aux conditions météo-océaniques et des
 636 paramètres morpho-sédimentaires (phdthesis). Université de Bretagne occidentale Brest.
 637 Cariolet, J.-M., 2011b. Quantification du runup sur une plage macrotidale à partir des conditions
- 638morphologiques et hydrodynamiques. Géomorphologie : relief, processus, environnement63917, 95–109. https://doi.org/10.4000/geomorphologie.9315
- 640 Chagué-Goff, C., Dawson, S., Goff, J.R., Zachariasen, J., Berryman, K.R., Garnett, D.L., Waldron, H.M.,
 641 Mildenhall, D.C., 2002. A tsunami (ca. 6300 years BP) and other Holocene environmental
 642 changes, northern Hawke's Bay, New Zealand. Sedimentary Geology, Coastal Environment

643 Change During Sea-Level Highstands 150, 89–102. https://doi.org/10.1016/S0037-644 0738(01)00269-X Chagué-Goff, C., Szczuciński, W., Shinozaki, T., 2017. Applications of geochemistry in tsunami 645 646 research: A review. Earth-Science Reviews 165, 203-244. 647 https://doi.org/10.1016/j.earscirev.2016.12.003 648 Chang, T.S., Flemming, B.W., Tilch, E., Bartholomä, A., Wöstmann, R., 2006. Late Holocene 649 stratigraphic evolution of a back-barrier tidal basin in the East Frisian Wadden Sea, southern North Sea: transgressive deposition and its preservation potential. Facies 52, 329–340. 650 651 https://doi.org/10.1007/s10347-006-0080-2 652 Clarke, M.L., Rendell, H.M., 2009. The impact of North Atlantic storminess on western European 653 coasts: A review. Quaternary International, Hurricanes and Typhoons: From the Field Records 654 to the Forecast 195, 31-41. https://doi.org/10.1016/j.quaint.2008.02.007 655 Clarke, M.L., Rendell, H.M., 2006. Effects of storminess, sand supply and the North Atlantic 656 Oscillation on sand invasion and coastal dune accretion in western Portugal. The Holocene 657 16, 341–355. https://doi.org/10.1191/0959683606hl932rp 658 Clemmensen, L.B., Murray, A., Heinemeier, J., de Jong, R., 2009. The evolution of Holocene coastal 659 dunefields, Jutland, Denmark: A record of climate change over the past 5000 years. 660 Geomorphology 105, 303–313. https://doi.org/10.1016/j.geomorph.2008.10.003 Cook, E.R., Kairiukstis, L.A., 2013. Methods of Dendrochronology: Applications in the Environmental 661 Sciences. Springer Science & Business Media, Netherlands. 662 663 Coor, J.L., Donoghue, J., Wang, Y., Das, O., Kish, S., Elsner, J., Hu, X.B., Niedoroda, A.W., Ye, M., 2009. 664 Development of a Long-Term Storm History for the Northwest Florida Coast Using Multiple 665 Proxies. AGU Fall Meeting Abstracts 11. Costa, P., Andrade, C., Dawson, A.G., Mahaney, W.C., Freitas, M.C., Paris, R., Taborda, R., 2012. 666 667 Microtextural characteristics of quartz grains transported and deposited by tsunamis and 668 storms. Sedimentary Geology 275–276, 55–69. 669 https://doi.org/10.1016/j.sedgeo.2012.07.013 Costa, PJM, Andrade, C., Freitas, M., Oliveira, M., Lopes, V., Dawson, A., Moreno, J., Fatela, F., 670 671 Jouanneau, J.-M., 2012. A tsunami record in the sedimentary archive of the central Algarve coast, Portugal: Characterizing sediment, reconstructing sources and inundation paths. The 672 673 Holocene 22, 899–914. https://doi.org/10.1177/0959683611434227 Cuellar-Martinez, T., Ruiz-Fernández, A.C., Sanchez-Cabeza, J.-A., Alonso-Rodríguez, R., 2017. 674 675 Sedimentary record of recent climate impacts on an insular coastal lagoon in the Gulf of 676 California. Quaternary Science Reviews 160, 138–149. 677 https://doi.org/10.1016/j.quascirev.2017.01.002 Culver, S.J., Leorri, E., Mallinson, D.J., Corbett, D.R., Shazili, N.A.M., 2015. Recent coastal evolution 678 679 and sea-level rise, Setiu Wetland, Peninsular Malaysia. Palaeogeography, Palaeoclimatology, 680 Palaeoecology 417, 406–421. https://doi.org/10.1016/j.palaeo.2014.10.001 681 Cunha, P.P., Buylaert, J.P., Murray, A.S., Andrade, C., Freitas, M.C., Fatela, F., Munhá, J.M., Martins, 682 A.A., Sugisaki, S., 2010. Optical dating of clastic deposits generated by an extreme marine 683 coastal flood: The 1755 tsunami deposits in the Algarve (Portugal). Quaternary 684 Geochronology, 12th International Conference on Luminescence and Electron Spin 685 Resonance Dating (LED 2008) 5, 329–335. https://doi.org/10.1016/j.quageo.2009.09.004 686 D'Arrigo, R.D., Jacoby, G.C., 1991. A 1000-year record of winter precipitation from northwestern New 687 Mexico, USA: a reconstruction from tree-rings and its relation to El Niño and the Southern 688 Oscillation. The Holocene 1, 95–101. https://doi.org/10.1177/095968369100100201 Das, O., Wang, Y., Donoghue, J., Xu, X., Coor, J., Elsner, J., Xu, Y., 2013. Reconstruction of paleostorms 689 690 and paleoenvironment using geochemical proxies archived in the sediments of two coastal 691 lakes in northwest Florida. Quaternary Science Reviews 68, 142–153. 692 https://doi.org/10.1016/j.quascirev.2013.02.014 693 Davidson, G.R., Carnley, M., Lange, T., Galicki, S.J., Douglas, A., 2004. Changes in Sediment 694 Accumulation Rate in An Oxbow Lake Following Late 19Th Century Clearing of Land for

695 Agricultural Use: A 210Pb, 137Cs, and 14C Study in Mississippi, USA. Radiocarbon 46, 755-696 764. https://doi.org/10.1017/S0033822200035797 697 Davies, P., Haslett, S.K., 2000. Identifying storm or tsunami events in coastal basin sediments. Area 698 32, 335–336. https://doi.org/10.1111/j.1475-4762.2000.tb00146.x 699 Dawson, A.G., Hindson, R., Andrade, C., Freitas, C., Parish, R., Bateman, M., 1995. Tsunami 700 sedimentation associated with the Lisbon earthquake of 1 November AD 1755: Boca do Rio, 701 Algarve, Portugal. The Holocene 5, 209–215. https://doi.org/10.1177/095968369500500208 702 Degeai, J.-P., Devillers, B., Dezileau, L., Oueslati, H., Bony, G., 2015. Major storm periods and climate 703 forcing in the Western Mediterranean during the Late Holocene. Quaternary Science Reviews 704 129, 37–56. https://doi.org/10.1016/j.quascirev.2015.10.009 705 Devoy, R.J.N., Delaney, C., Carter, R.W.G., Jennings, S.C., 1996. Coastal Stratigraphies as Indicators of 706 Environmental Changes upon European Atlantic Coasts in the Late Holocene. Journal of 707 Coastal Research 12, 564–588. 708 DeVries-Zimmerman, S., Fisher, T.G., Hansen, E.C., Dean, S., 2014. Sand in lakes and bogs in Allegan 709 County, Michigan, as a proxy for eolian sand transport. Geological Society of America. Special 710 Papers 508, 111–131. 711 Donnelly, J.P., Butler, J., Roll, S., Wengren, M., Webb, T., 2004. A backbarrier overwash record of 712 intense storms from Brigantine, New Jersey. Marine Geology, Storms and their significance in coastal morpho-sedimentary dynamics 210, 107–121. 713 714 https://doi.org/10.1016/j.margeo.2004.05.005 Donnelly, J.P., Roll, S., Wengren, M., Butler, J., Lederer, R., Webb, T., 2001. Sedimentary evidence of 715 716 intense hurricane strikes from New Jersey. Geology 29, 615-618. 717 https://doi.org/10.1130/0091-7613(2001)029<0615:SEOIHS>2.0.CO;2 Donnelly, J.P., Woodruff, J.D., 2007. Intense hurricane activity over the past 5,000 years controlled by 718 719 El Niño and the West African monsoon. Nature 447, 465–468. 720 https://doi.org/10.1038/nature05834 Doodson, A.T., 1924. Meteorological Perturbations of Sea-Level and Tides. Geophysical Journal 721 International 1, 124–147. https://doi.org/10.1111/j.1365-246X.1924.tb05363.x 722 723 Doodson, A.T., Warburg, H.D., 1942. Admiralty Manual of Tides. H. M. Stationary Office, London. 724 Edwards, R.J., 2006. Mid-to late-Holocene relative sea-level change in southwest Britain and the 725 influence of sediment compaction. The Holocene 16, 575–587. 726 https://doi.org/10.1191/0959683606hl941rp 727 Engel, M., Brückner, H., Pint, A., Wellbrock, K., Ginau, A., Voss, P., Grottker, M., Klasen, N., Frenzel, 728 P., 2012. The early Holocene humid period in NW Saudi Arabia – Sediments, microfossils and 729 palaeo-hydrological modelling. Quaternary International, Geoarchaeology of Egypt and the 730 Mediterranean: reconstructing Holocene landscapes and human occupation history 266, 731 131–141. https://doi.org/10.1016/j.quaint.2011.04.028 732 Feal-Pérez, A., Blanco-Chao, R., Ferro-Vázquez, C., Martínez-Cortizas, A., Costa-Casais, M., 2014. Late-733 Holocene storm imprint in a coastal sedimentary sequence (Northwest Iberian coast). The 734 Holocene 24, 477-488. https://doi.org/10.1177/0959683613520257 735 Feuillet, T., Chauveau, É., Pourinet, L., 2012. Xynthia est-elle exceptionnelle ? Réflexions sur 736 l'évolution et les temps de retour des tempêtes, des marées de tempête, et des risques de 737 surcotes associés sur la façade atlantique française. Norois nº 222, 27-44. 738 Fichaut, B., Suanez, S.S., 2011. Quarrying, transport and deposition of cliff-top storm deposits during 739 extreme events: Banneg Island, Brittany. Marine Geology 283, 36–55. 740 https://doi.org/10.1016/j.margeo.2010.11.003 741 Fisher, M.M., Brenner, M., Reddy, K.R., 1992. A simple, inexpensive piston corer for collecting 742 undisturbed sediment/water interface profiles. Journal of Paleolimnology 7, 157–161. 743 https://doi.org/10.1007/BF00196870 744 Francus, P., Bradley, R.S., Lewis, T., Abbott, M., Retelle, M., Stoner, J.S., 2008. Limnological and 745 sedimentary processes at Sawtooth Lake, Canadian High Arctic, and their influence on varve

746 formation. Journal of Paleolimnology 40, 963–985. https://doi.org/10.1007/s10933-008-747 9210-x Frappier, A.B., Sahagian, D., Carpenter, S.J., González, L.A., Frappier, B.R., 2007. Stalagmite stable 748 749 isotope record of recent tropical cyclone events. Geology 35, 111–114. 750 https://doi.org/10.1130/G23145A.1 751 Fruergaard, M., Andersen, T.J., Nielsen, L.H., Johannessen, P.N., Aagaard, T., Pejrup, M., 2015. High-752 resolution reconstruction of a coastal barrier system: impact of Holocene sea-level change. 753 Sedimentology 62, 928-969. https://doi.org/10.1111/sed.12167 754 Gardner, T.A., Côté, I.M., Gill, J.A., Grant, A., Watkinson, A.R., 2005. Hurricanes and Caribbean Coral 755 Reefs: Impacts, Recovery Patterns, and Role in Long-Term Decline. Ecology 86, 174–184. 756 https://doi.org/10.1890/04-0141 757 Garnier, E., Ciavola, P., Spencer, T., Ferreira, O., Armaroli, C., McIvor, A., 2018. Historical analysis of 758 storm events: Case studies in France, England, Portugal and Italy. Coastal Engineering 134, 759 10–23. https://doi.org/10.1016/j.coastaleng.2017.06.014 760 Gee, G.W., Or, D., 2002. 2.4 Particle-Size Analysis, in: Dane, J.H., Topp, C.G. (Eds.), SSSA Book Series. 761 Soil Science Society of America, San Diego, pp. 255–293. 762 https://doi.org/10.2136/sssabookser5.4.c12 763 Giuliani, S., Bellucci, L.G., Romano, S., Piazza, R., Turetta, C., Vecchiato, M., Nhon, D.H., Frignani, M., 2015. Exploring the possibility to detect recent temporal changes in highly disturbed 764 765 sedimentary records through sampling repetitions and core comparisons of porosity and 766 sand content. Environmental Monitoring and Assessment 187, 480. 767 https://doi.org/10.1007/s10661-015-4702-4 Glew, J.R., Smol, J.P., 2016. A push corer developed for retrieving high-resolution sediment cores 768 769 from shallow waters. Journal of Paleolimnology 56, 67-71. https://doi.org/10.1007/s10933-770 015-9873-z Goff, J., Chagué-Goff, C., Nichol, S., 2001. Palaeotsunami deposits: a New Zealand perspective. 771 772 Sedimentary Geology 143, 1–6. https://doi.org/10.1016/S0037-0738(01)00121-X Goff, J., McFadgen, B.G., Chagué-Goff, C., 2004. Sedimentary differences between the 2002 Easter 773 774 storm and the 15th-century Okoropunga tsunami, southeastern North Island, New Zealand. 775 Marine Geology 204, 235-250. https://doi.org/10.1016/S0025-3227(03)00352-9 776 Goslin, J., Fruergaard, M., Sander, L., Gałka, M., Menviel, L., Monkenbusch, J., Thibault, N., 777 Clemmensen, L.B., 2018. Holocene centennial to millennial shifts in North-Atlantic storminess 778 and ocean dynamics. Scientific Reports 8, 12778. https://doi.org/10.1038/s41598-018-779 29949-8 780 Goto, K., Chagué-Goff, C., Goff, J., Jaffe, B., 2012. The future of tsunami research following the 2011 781 Tohoku-oki event. Sedimentary Geology, The 2011 Tohoku-oki tsunami 282, 1–13. 782 https://doi.org/10.1016/j.sedgeo.2012.08.003 783 Goto, K., Chavanich, S.A., Imamura, F., Kunthasap, P., Matsui, T., Minoura, K., Sugawara, D., 784 Yanagisawa, H., 2007. Distribution, origin and transport process of boulders deposited by the 785 2004 Indian Ocean tsunami at Pakarang Cape, Thailand. Sedimentary Geology 202, 821–837. 786 https://doi.org/10.1016/j.sedgeo.2007.09.004 787 Goto, K., Miyagi, K., Kawamata, H., Imamura, F., 2010. Discrimination of boulders deposited by 788 tsunamis and storm waves at Ishigaki Island, Japan. Marine Geology 269, 34–45. https://doi.org/10.1016/j.margeo.2009.12.004 789 790 Hall, A.M., Hansom, J.D., Williams, D.M., Jarvis, J., 2006. Distribution, geomorphology and lithofacies 791 of cliff-top storm deposits: Examples from the high-energy coasts of Scotland and Ireland. 792 Marine Geology 232, 131–155. https://doi.org/10.1016/j.margeo.2006.06.008 793 Hansom, J.D., Barltrop, N.D.P., Hall, A.M., 2008. Modelling the processes of cliff-top erosion and 794 deposition under extreme storm waves. Marine Geology 253, 36–50. 795 https://doi.org/10.1016/j.margeo.2008.02.015 796 Hansom, J.D., Hall, A.M., 2009. Magnitude and frequency of extra-tropical North Atlantic cyclones: A 797 chronology from cliff-top storm deposits. Quaternary International, Hurricanes and

798 Typhoons: From the Field Records to the Forecast 195, 42–52. 799 https://doi.org/10.1016/j.quaint.2007.11.010 Hayne, M., Chappell, J., 2001. Cyclone frequency during the last 5000 years at Curacoa Island, north 800 801 Queensland, Australia. Palaeogeography, Palaeoclimatology, Palaeoecology 168, 207–219. 802 https://doi.org/10.1016/S0031-0182(00)00217-0 803 Hindson, R.A., Andrade, C., 1999. Sedimentation and hydrodynamic processes associated with the 804 tsunami generated by the 1755 Lisbon earthquake. Quaternary International 56, 27–38. 805 https://doi.org/10.1016/S1040-6182(98)00014-7 Hinkel, J., Lincke, D., Vafeidis, A.T., Perrette, M., Nicholls, R.J., Tol, R.S.J., Marzeion, B., Fettweis, X., 806 807 Ionescu, C., Levermann, A., 2014. Coastal flood damage and adaptation costs under 21st 808 century sea-level rise. PNAS 111, 3292–3297. https://doi.org/10.1073/pnas.1222469111 809 Hippensteel, S.P., Martin, R.E., 1999. Foraminifera as an indicator of overwash deposits, Barrier 810 Island sediment supply, and Barrier Island evolution: Folly Island, South Carolina. Palaeogeography, Palaeoclimatology, Palaeoecology 149, 115–125. 811 812 https://doi.org/10.1016/S0031-0182(98)00196-5 813 Hongo, C., 2018. The Hydrodynamic Impacts of Tropical Cyclones on Coral Reefs of Japan: Key Points 814 and Future Perspectives, in: Coral Reef Studies of Japan, Coral Reefs of the World. Springer, 815 Singapore, pp. 163–173. https://doi.org/10.1007/978-981-10-6473-9_11 816 Jelgersma, S., Stive, M.J.F., van der Valk, L., 1995. Holocene storm surge signatures in the coastal dunes of the western Netherlands. Marine Geology 125, 95–110. 817 818 https://doi.org/10.1016/0025-3227(95)00061-3 819 Jong, R. de, Björck, S., Björkman, L., Clemmensen, L.B., 2006. Storminess variation during the last 820 6500 years as reconstructed from an ombrotrophic peat bog in Halland, southwest Sweden. 821 Journal of Quaternary Science 21, 905–919. https://doi.org/10.1002/jqs.1011 822 Kanbar, H.J., Montargès-Pelletier, E., Losson, B., Bihannic, I., Gley, R., Bauer, A., Villiéras, F., Manceau, 823 L., Samrani, A.G.E., Kazpard, V., Mansuy-Huault, L., 2017. Iron mineralogy as a fingerprint of 824 former steelmaking activities in river sediments. Science of the Total Environment 599-600, 825 540-553. https://doi.org/10.1016/j.scitotenv.2017.04.156 826 Kaniewski, D., Marriner, N., Morhange, C., Faivre, S., Otto, T., Campo, E.V., 2016. Solar pacing of 827 storm surges, coastal flooding and agricultural losses in the Central Mediterranean. Scientific 828 Reports 6. https://doi.org/10.1038/srep25197 829 Keen, T.R., Bentley, S.J., Chad Vaughan, W., Blain, C.A., 2004. The generation and preservation of 830 multiple hurricane beds in the northern Gulf of Mexico. Marine Geology, Storms and their 831 significance in coastal morpho-sedimentary dynamics 210, 79–105. 832 https://doi.org/10.1016/j.margeo.2004.05.022 Kenney, W.F., Brenner, M., Arnold, T.E., Curtis, J.H., Schelske, C.L., 2016. Sediment cores from 833 834 shallow lakes preserve reliable, informative paleoenvironmental archives despite hurricane-835 force winds. Ecological Indicators 60, 963-969. 836 https://doi.org/10.1016/j.ecolind.2015.08.046 837 Khalfaoui, O., Dezileau, L., Degeai, J.-P., Snoussi, M., 2019. Reconstruction of past marine submersion 838 events (storms and tsunamis) on the North Atlantic coast of Morocco. Natural Hazards and 839 Earth System Sciences Discussions 1–14. https://doi.org/10.5194/nhess-2019-130 840 Kolen, B., Slomp, R., Jonkman, S.N., 2002. The impacts of storm Xynthia February 27–28, 2010 in France: lessons for flood risk management. Journal of Flood Risk Management 6, 261–278. 841 842 https://doi.org/10.1111/jfr3.12011 843 Kylander, M.E., Söderlindh, J., Schenk, F., Gyllencreutz, R., Rydberg, J., Bindler, R., Cortizas, A.M., 844 Skelton, A., 2019. It's in your glass: a history of sea level and storminess from the Laphroaig 845 bog, Islay (southwestern Scotland). Boreas. https://doi.org/10.1111/bor.12409 846 Lafon, C.W., Speer, J.H., 2002. Using dendrochronology to identify major ice storm events in oak 847 forests of southwestern Virginia. Climate Research 20, 41–54.

849 30 000 years. Earth and Planetary Science Letters 175, 203–222. 850 https://doi.org/10.1016/S0012-821X(99)00289-7 851 Lambert, W.J., Aharon, P., Rodriguez, A.B., 2008. Catastrophic hurricane history revealed by organic geochemical proxies in coastal lake sediments: a case study of Lake Shelby, Alabama (USA). 852 853 Journal of Paleolimnology 39, 117–131. https://doi.org/10.1007/s10933-007-9101-6 854 Lario, J., Luque, L., Zazo, C., Goy, J.L., Spencer, C., Cabero, A., Bardají, T., Borja, F., Dabrio, C.J., Civis, 855 J., González-Delgado, J.Á., Borja, C., Alonso-Azcárate, J., 2010. Tsunami vs. storm surge 856 deposits: a review of the sedimentological and geomorphological records of extreme wave 857 events (EWE) during the Holocene in the Gulf of Cadiz, Spain. Zeitschrift für Geomorphologie 858 54, 301-316. 859 Le Roy, S., Pedreros, R., André, C., Paris, F., Lecacheux, S., Marche, F., Vinchon, C., 2015. Coastal 860 flooding of urban areas by overtopping: dynamic modelling application to the Johanna storm 861 (2008) in Gâvres (France). Natural Hazards and Earth System Sciences 15, 2497–2510. 862 https://doi.org/10.5194/nhess-15-2497-2015 863 Leroy, S., Pedreros, R., André, C., Paris, F., Lecacheux, S., Marche, F., Vinchon, C., 2015. Coastal 864 flooding of urban areas by overtopping: dynamic modelling application to the Johanna storm 865 (2008) in Gâvres (France). Natural Hazards and Earth System Science 15, 2497–2510. 866 https://doi.org/10.5194/nhess-15-2497-2015 Liu, K., Fearn, M.L., 2000a. Reconstruction of Prehistoric Landfall Frequencies of Catastrophic 867 868 Hurricanes in Northwestern Florida from Lake Sediment Records. Quaternary Research 54, 869 238-245. https://doi.org/10.1006/qres.2000.2166 Liu, K., Fearn, M.L., 2000b. Holocene history of catastrophic hurricane landfalls along the Gulf of 870 871 Mexico coast reconstructed from coastal lake and marsh sediments, in: Zhu, H., Kamran, K. 872 (Eds.), Current Stresses and Potential Vulnerabilities: Implications of Global Change for the 873 Gulf Coast Region of the United States. Franklin Press, Plymouth, pp. 38–47. 874 Liu, K., Fearn, M.L., 1993. Lake-sediment record of late Holocene hurricane activities from coastal 875 Alabama. Geology 21, 793–796. https://doi.org/10.1130/0091-876 7613(1993)021<0793:LSROLH>2.3.CO;2 877 Liu, K., Shen, C., Louie, K., 2001. A 1,000-Year History of Typhoon Landfalls in Guangdong, Southern 878 China, Reconstructed from Chinese Historical Documentary Records. Annals of the 879 Association of American Geographers 91, 453–464. https://doi.org/10.1111/0004-880 5608.00253 881 Lutz, W., Samir, K., 2010. Dimensions of global population projections: what do we know about 882 future population trends and structures? Philosophical Transactions of the Royal Society of 883 London B: Biological Sciences 365, 2779–2791. https://doi.org/10.1098/rstb.2010.0133 884 Maanan, Mehdi, Maanan, Mohamed, Rueff, H., Adouk, N., Zourarah, B., Rhinane, H., 2018. Assess the 885 human and environmental vulnerability for coastal hazard by using a multi-criteria decision 886 analysis. Human and Ecological Risk Assessment: An International Journal 24, 1642–1658. 887 https://doi.org/10.1080/10807039.2017.1421452 888 Maanan, Mehdi, Ruiz-Fernández, A.-C., Maanan, Mohamed, Fattal, P., Zourarah, B., Sahabi, M., 2014. 889 A long-term record of land use change impacts on sediments in Oualidia lagoon, Morocco. 890 International Journal of Sediment Research 29, 1–10. 891 Maanan, Mohamed, Saddik, M., Maanan, Mehdi, Chaibi, M., Assobhei, O., Zourarah, B., 2015. 892 Environmental and ecological risk assessment of heavy metals in sediments of Nador lagoon, 893 Morocco. Ecological Indicators 48, 616–626. https://doi.org/10.1016/j.ecolind.2014.09.034 894 Mann, M.E., Woodruff, J.D., Donnelly, J.P., Zhang, Z., 2009. Atlantic hurricanes and climate over the 895 past 1,500 years. Nature 460, 880-883. https://doi.org/10.1038/nature08219 896 Martin, L., Mooney, S., Goff, J., 2014. Coastal wetlands reveal a non-synchronous island response to 897 sea-level change and a palaeostorm record from 5.5 kyr to present. The Holocene 24, 569-898 580. https://doi.org/10.1177/0959683614522306

Lambeck, K., Bard, E., 2000. Sea-level change along the French Mediterranean coast for the past

848

- May, S.M., Brill, D., Engel, M., Scheffers, A., Pint, A., Opitz, S., Wennrich, V., Squire, P., Kelletat, D.,
 Brückner, H., 2015. Traces of historical tropical cyclones and tsunamis in the Ashburton Delta (north-west Australia). Sedimentology 62, 1546–1572. https://doi.org/10.1111/sed.12192
- May, S.M., Falvard, S., Norpoth, M., Pint, A., Brill, D., Engel, M., Scheffers, A., Dierick, M., Paris, R.,
 Squire, P., Brückner, H., 2016. A mid-Holocene candidate tsunami deposit from the NW Cape
 (Western Australia). Sedimentary Geology 332, 40–50.
- 905 https://doi.org/10.1016/j.sedgeo.2015.11.010
- McGlue, M.M., Silva, A., Assine, M.L., Stevaux, J.C., Pupim, F. do N., 2015. Paleolimnology in the
 Pantanal: Using Lake Sediments to Track Quaternary Environmental Change in the World's
 Largest Tropical Wetland, in: Dynamics of the Pantanal Wetland in South America, The
 Handbook of Environmental Chemistry. Springer, Cham, pp. 51–81.
- 910 https://doi.org/10.1007/698_2015_350
- Michaelson G. J., Ping C. L., Jorgenson M. T., 2011. Methane and carbon dioxide content in eroding
 permafrost soils along the Beaufort Sea coast, Alaska. Journal of Geophysical Research:
 Biogeosciences 116, 10. https://doi.org/10.1029/2010JG001387
- Migeon, S., Weber, O., Faugeres, J.-C., Saint-Paul, J., 1998. SCOPIX: A new X-ray imaging system for
 core analysis. Geo-Marine Letters 18, 251–255. https://doi.org/10.1007/s003670050076
- Mix, A.C., Harris, S.E., Janecek, T.R., 1995. Estimating lithology from nonintrusive reflectance spectra :
 Leg 138. Proceedings of the Ocean Drilling Program, Scientific Results 138, 413–428.
- Morton, R.A., 2002. Factors Controlling Storm Impacts on Coastal Barriers and Beaches: A Preliminary
 Basis for near Real-Time Forecasting. Journal of Coastal Research 18, 486–501.
- Nanayama, F., Shigeno, K., Satake, K., Shimokawa, K., Koitabashi, S., Miyasaka, S., Ishii, M., 2000.
 Sedimentary differences between the 1993 Hokkaido-nansei-oki tsunami and the 1959
 Miyakojima typhoon at Taisei, southwestern Hokkaido, northern Japan. Sedimentary Geology
 135, 255–264. https://doi.org/10.1016/S0037-0738(00)00076-2
- Neumann, B., Vafeidis, A.T., Zimmermann, J., Nicholls, R.J., 2015. Future Coastal Population Growth
 and Exposure to Sea-Level Rise and Coastal Flooding A Global Assessment. PLOS ONE 10, 34.
 https://doi.org/10.1371/journal.pone.0118571
- Nicolussi, K., Kaufmann, M., Patzelt, G., Der, J.P. van, Thurner, A., 2005. Holocene tree-line variability
 in the Kauner Valley, Central Eastern Alps, indicated by dendrochronological analysis of living
 trees and subfossil logs. Vegetation History and Archaeobotany 14, 221–234.
 https://doi.org/10.1007/s00334-005-0013-y
- Ning, W., Nielsen, A.B., Ivarsson, L.N., Jilbert, T., Åkesson, C.M., Slomp, C.P., Andrén, E., Broström, A.,
 Filipsson, H.L., 2018. Anthropogenic and climatic impacts on a coastal environment in the
 Baltic Sea over the last 1000 years. Anthropocene 21, 66–79.
- 934 https://doi.org/10.1016/j.ancene.2018.02.003
- Nodine, E.R., Gaiser, E.E., 2015. Seasonal differences and response to a tropical storm reflected in
 diatom assemblage changes in a southwest Florida watershed. Ecological Indicators 57, 139–
 148. https://doi.org/10.1016/j.ecolind.2015.04.035
- Noren, A.J., Bierman, P.R., Steig, E.J., Lini, A., Southon, J., 2002. Millennial-scale storminess variability
 in the northeastern United States during the Holocene epoch. Nature 419, 821–824.
 https://doi.org/10.1038/nature01132
- 941Nott, J., Hayne, M., 2001. High frequency of 'super-cyclones' along the Great Barrier Reef over the942past 5,000 years. Nature 413, 508–512. https://doi.org/10.1038/35097055
- 943 Nott, J., Smithers, S., Walsh, K., Rhodes, E., 2009. Sand beach ridges record 6000 year history of
 944 extreme tropical cyclone activity in northeastern Australia. Quaternary Science Reviews 28,
 945 1511–1520. https://doi.org/10.1016/j.quascirev.2009.02.014
- Oldfield, F., Battarbee, R.W., Boyle, J.F., Cameron, N.G., Davis, B., Evershed, R.P., McGovern, A.D.,
 Jones, V., Thompson, R., Walker (née Wake), R., 2010. Terrestrial and aquatic ecosystem
 responses to late Holocene climate change recorded in the sediments of Lochan Uaine,
 Grimmenne Castland, Ouetermenn Science Reviews 20, 1040, 1054
- 949 Cairngorms, Scotland. Quaternary Science Reviews 29, 1040–1054.
- 950 https://doi.org/10.1016/j.quascirev.2010.01.007

- Oliva, F., Peros, M., Viau, A., 2017. A review of the spatial distribution of and analytical techniques
 used in paleotempestological studies in the western North Atlantic Basin: Progress in Physical
 Geography: Earth and Environment 41, 171–190.
- 954 https://doi.org/10.1177/0309133316683899
- Oliveira, F.M., Macario, K.D., Simonassi, J.C., Gomes, P.R.S., Anjos, R.M., Carvalho, C., Linares, R.,
 Alves, E.Q., Castro, M.D., Souza, R.C.C.L., Marques Jr., A.N., 2014. Evidence of strong storm
 events possibly related to the little Ice Age in sediments on the southerncoast of Brazil.
 Palaeogeography, Palaeoclimatology, Palaeoecology, Continental and Coastal Marine
 Records of Centennial to Millennial Changes in South American Climate since the Last Glacial
 Maximum 415, 233–239. https://doi.org/10.1016/j.palaeo.2014.03.018
- Oliveira, M.A., Andrade, C., Freitas, M.C., Costa, P.J., 2009. Modeling Volume Transfer between
 Beach-Foredune and the Backshore by the 1755 Lisbon Tsunami at Boca Do Rio Lowland,
 Algarve (Portugal). Journal of Coastal Research 2, 1547–1551.
- 964 Orme, L.C., Davies, S.J., Duller, G. a. T., 2015. Reconstructed centennial variability of Late Holocene
 965 storminess from Cors Fochno, Wales, UK. Journal of Quaternary Science 30, 478–488.
 966 https://doi.org/10.1002/jqs.2792
- 967 Orme, L.C., Reinhardt, L., Jones, R.T., Charman, D.J., Barkwith, A., Ellis, M.A., 2016. Aeolian sediment
 968 reconstructions from the Scottish Outer Hebrides: Late Holocene storminess and the role of
 969 the North Atlantic Oscillation. Quaternary Science Reviews 132, 15–25.
 970 https://doi.org/10.1016/j.quascirev.2015.10.045
- Otvos, E.G., 2002. Discussion of "Prehistoric Landfall Frequencies of Catastrophic Hurricanes..." (Liu
 and Fearn, 2000). Quaternary Research 57, 425–428.
 https://doi.org/10.1006/qres.2002.2333
- Pachauri, R.K., Allen, M.R., Barros, V.R., Broome, J., Cramer, W., Christ, R., Church, J.A., Clarke, L., 974 975 Dahe, Q., Dasgupta, P., Dubash, N.K., Edenhofer, O., Elgizouli, I., Field, C.B., Forster, P., 976 Friedlingstein, P., Fuglestvedt, J., Gomez-Echeverri, L., Hallegatte, S., Hegerl, G., Howden, M., 977 Jiang, K., Jimenez Cisneroz, B., Kattsov, V., Lee, H., Mach, K.J., Marotzke, J., Mastrandrea, 978 M.D., Meyer, L., Minx, J., Mulugetta, Y., O'Brien, K., Oppenheimer, M., Pereira, J.J., Pichs-979 Madruga, R., Plattner, G.-K., Pörtner, H.-O., Power, S.B., Preston, B., Ravindranath, N.H., 980 Reisinger, A., Riahi, K., Rusticucci, M., Scholes, R., Seyboth, K., Sokona, Y., Stavins, R., Stocker, 981 T.F., Tschakert, P., van Vuuren, D., van Ypserle, J.-P., 2014. Climate Change 2014: Synthesis 982 Report. Contribution of Working Groups I, II and III to the Fifth Assessment Report of the 983 Intergovernmental Panel on Climate Change. IPCC, Geneva, Switzerland.
- Paciorek, C.J., Risbey, J.S., Ventura, V., Rosen, R.D., 2002. Multiple Indices of Northern Hemisphere
 Cyclone Activity, Winters 1949–99. Journal of Climate 15, 1573–1590.
- 986 https://doi.org/10.1175/1520-0442(2002)015<1573:MIONHC>2.0.CO;2
- Page, M.J., Trustrum, N.A., Orpin, A.R., Carter, L., Gomez, B., Cochran, U.A., Mildenhall, D.C., Rogers,
 K.M., Brackley, H.L., Palmer, A.S., Northcote, L., 2010. Storm frequency and magnitude in
 response to Holocene climate variability, Lake Tutira, North-Eastern New Zealand. Marine
 Geology, From mountain source to ocean sink the passage of sediment across an active
 margin, Waipaoa Sedimentary System, New Zealand 270, 30–44.
 https://doi.org/10.1016/j.margeo.2009.10.019
- Parris, A.S., Bierman, P.R., Noren, A.J., Prins, M.A., Lini, A., 2010. Holocene paleostorms identified by
 particle size signatures in lake sediments from the northeastern United States. Journal of
 Paleolimnology 43, 29–49. https://doi.org/10.1007/s10933-009-9311-1
- Parris, A.S., Bierman, P.R., Noren, A.J., Prins, M.A., Lini, A., 2009. Holocene paleostorms identified by
 particle size signatures in lake sediments from the northeastern United States. J Paleolimnol
 43, 29–49. https://doi.org/10.1007/s10933-009-9311-1
- Parsons, M.L., 1998. Salt Marsh Sedimentary Record of the Landfall of Hurricane Andrew on the
 Louisiana Coast: Diatoms and Other Paleoindicators. Journal of Coastal Research 14, 939–
 950. https://doi.org/10.2307/4298846

1002 Pinegina, T.K., Bourgeois, J., 2001. Historical and paleo-tsunami deposits on Kamchatka, Russia: long-1003 term chronologies and long-distance correlations. Natural Hazards and Earth System Sciences 1004 1, 177–185. https://doi.org/10.5194/nhess-1-177-2001 1005 Poirier, C., Tessier, B., Chaumillon, E., 2017. Climate control on late Holocene high-energy 1006 sedimentation along coasts of the northeastern Atlantic Ocean. Palaeogeography, 1007 Palaeoclimatology, Palaeoecology 485, 784–797. 1008 https://doi.org/10.1016/j.palaeo.2017.07.037 1009 Pouzet, P., 2018. Étude des paléoévènements extrêmes le long de la côte atlantique française : 1010 Approches sédimentologiques, dendrochronologiques et historiques (phdthesis). Université 1011 de Nantes. NNT : 2018NANT2035 1012 Pouzet, P., Creach, A., Godet, L., 2015. Dynamique de la démographie et du bâti dans l'ouest du 1013 Marais poitevin depuis 1705. Norois 234, 83–96. https://doi.org/10.4000/norois.5589 1014 Pouzet, P., Maanan, M., Piotrowska, N., Baltzer, A., Stéphan, P., Robin, M., 2018a. Chronology of 1015 Holocene storm events along the European Atlantic coast: New data from the Island of Yeu, 1016 France. Progress in Physical Geography: Earth and Environment 42, 431–450. 1017 https://doi.org/10.1177/0309133318776500 1018 Pouzet, P., Maanan, M., Schmidt, S., Athimon, E., Robin, M., 2019. Correlating three centuries of 1019 historical and geological data for the marine deposit reconstruction of two depositional 1020 environments of the French Atlantic coast. Marine Geology 407, 181–191. 1021 https://doi.org/10.1016/j.margeo.2018.10.014 Pouzet, P., Robin, M., Decaulne, A., Gruchet, B., Maanan, M., 2018b. Sedimentological and 1022 1023 dendrochronological indicators of coastal storm risk in western France. Ecological Indicators 1024 90, 401-415. https://doi.org/10.1016/j.ecolind.2018.03.022 1025 Pugh, D.T., 1996. Tides, surges and mean sea-level. John Wiley & Sons Ltd, New Jersey. 1026 Ramirez-Herrera, M.T., Cundy, A., Kostoglodov, V., Carranza-Edwards, A., Morales, E., Metcalfe, S., 1027 2007. Sedimentary record of late-Holocene relative sea-level change and tectonic 1028 deformation from the Guerrero Seismic Gap, Mexican Pacific Coast. The Holocene 17, 1211-1220. https://doi.org/10.1177/0959683607085127 1029 1030 Ramírez-Herrera, M.-T., Lagos, M., Hutchinson, I., Kostoglodov, V., Machain, M.L., Caballero, M., 1031 Goguitchaichvili, A., Aguilar, B., Chagué-Goff, C., Goff, J., Ruiz-Fernández, A.-C., Ortiz, M., 1032 Nava, H., Bautista, F., Lopez, G.I., Quintana, P., 2012. Extreme wave deposits on the Pacific 1033 coast of Mexico: Tsunamis or storms? — A multi-proxy approach. Geomorphology 139–140, 1034 360-371. https://doi.org/10.1016/j.geomorph.2011.11.002 1035 Roy, P.D., Caballero, M., Lozano, R., Ortega, B., Lozano, S., Pi, T., Israde, I., Morton, O., 2010. 1036 Geochemical record of Late Quaternary paleoclimate from lacustrine sediments of paleo-lake 1037 San Felipe, western Sonora Desert, Mexico. Journal of South American Earth Sciences 29, 1038 586–596. https://doi.org/10.1016/j.jsames.2009.11.009 1039 Sabatier, P., Dezileau, L., Briqueu, L., Colin, C., Siani, G., 2010. Paleostorm events revealed by clay 1040 minerals and geochemistry in coastal lagoon: a study case of Pierre Blanche (NW 1041 Mediterranean Sea). Sedimentary Geology 228, 205–217. 1042 Sabatier, P., Dezileau, L., Colin, C., Briqueu, L., Bouchette, F., Martinez, P., Siani, G., Raynal, O., Von 1043 Grafenstein, U., 2012. 7000 years of paleostorm activity in the NW Mediterranean Sea in 1044 response to Holocene climate events. Quaternary Research 77, 1–11. 1045 https://doi.org/10.1016/j.yqres.2011.09.002 1046 Sallenger, A.H., 2000. Storm Impact Scale for Barrier Islands. Journal of Coastal Research 16, 890-1047 895. 1048 Santisteban, J.I., Mediavilla, R., López-Pamo, E., Dabrio, C.J., Zapata, M.B.R., García, M.J.G., Castaño, 1049 S., Martínez-Alfaro, P.E., 2004. Loss on ignition: a qualitative or quantitative method for 1050 organic matter and carbonate mineral content in sediments? Journal of Paleolimnology 32, 287-299. https://doi.org/10.1023/B:JOPL.0000042999.30131.5b 1051 1052 Sarrazin, J.-L., 2012. « Vimers de mer » et sociétés littorales entre Loire et Gironde (XIVe-XVIe siècle). 1053 Norois n° 222, 91–102.

1054 Sarrazin, J.-L., 2005. Le paysage salicole de l'île de Bouin à la fin du Moyen Âge, in: Chauvaud, F., 1055 Péret, J. (Eds.), Terres Marines, Histoire. Presses universitaires de Rennes, Rennes, pp. 57–67. 1056 Sauzeau, T., 2014. L'histoire, les tempêtes et la prospective littorale face aux changements 1057 climatiques, in: Laget, F., Vrignon, A. (Eds.), S'adapter à La Mer : L'homme, La Mer et Le 1058 Littoral Du Moyen Âge à Nos Jours, Enquêtes et Documents. Presses universitaires de 1059 Rennes, Rennes, pp. 71-86. 1060 Scheffers, A., Engel, M., Scheffers, S., Squire, P., Kelletat, D., 2012. Beach ridge systems – archives for 1061 Holocene coastal events? Progress in Physical Geography: Earth and Environment 36, 5–37. 1062 https://doi.org/10.1177/0309133311419549 1063 Scheffers, A., Kelletat, D., 2003. Sedimentologic and geomorphologic tsunami imprints worldwide—a 1064 review. Earth-Science Reviews 63, 83–92. https://doi.org/10.1016/S0012-8252(03)00018-7 1065 Scileppi, E., Donnelly, J.P., 2007. Sedimentary evidence of hurricane strikes in western Long Island, 1066 New York. Geochemistry, Geophysics, Geosystems 8, 25. 1067 https://doi.org/10.1029/2006GC001463 1068 Scoffin, T.P., 1993. The geological effects of hurricanes on coral reefs and the interpretation of storm deposits. Coral Reefs 12, 203–221. https://doi.org/10.1007/BF00334480 1069 1070 Scott, D.B., Collins, E.S., Gayes, P.T., Wright, E., 2003. Records of prehistoric hurricanes on the South 1071 Carolina coast based on micropaleontological and sedimentological evidence, with comparison to other Atlantic Coast records. GSA Bulletin 115, 1027–1039. 1072 1073 https://doi.org/10.1130/B25011.1 1074 Shimozono, T., Sato, S., 2016. Coastal vulnerability analysis during tsunami-induced levee overflow 1075 and breaching by a high-resolution flood model. Coastal Engineering 107, 116–126. 1076 https://doi.org/10.1016/j.coastaleng.2015.10.007 Sorrel, P., Tessier, B., Demory, F., Delsinne, N., MouazÉ, D., 2009. Evidence for millennial-scale 1077 climatic events in the sedimentary infilling of a macrotidal estuarine system, the Seine 1078 1079 estuary (NW France). Quaternary Science Reviews 28, 499–516. 1080 https://doi.org/10.1016/j.quascirev.2008.11.009 Spencer, C.D., Plater, A.J., Long, A.J., 1998. Rapid coastal change during the mid- to late Holocene: 1081 1082 the record of barrier estuary sedimentation in the Romney Marsh region, southeast 1083 England. The Holocene 8, 143–163. https://doi.org/10.1191/095968398673197622 1084 Stager, J.C., Cumming, B.F., Laird, K.R., Garrigan-Piela, A., Pederson, N., Wiltse, B., Lane, C.S., Nester, 1085 J., Ruzmaikin, A., 2017. A 1600-year diatom record of hydroclimate variability from Wolf 1086 Lake, New York. The Holocene 27, 246–257. https://doi.org/10.1177/0959683616658527 1087 Steers, J.A., Stoddart, D.R., Bayliss-Smith, T.P., Spencer, T., Durbidge, P.M., 1979. The Storm Surge of 1088 11 January 1978 on the East Coast of England. The Geographical Journal 145, 192–205. 1089 https://doi.org/10.2307/634386 1090 Stewart, H., Bradwell, T., Bullard, J., Davies, S.J., Golledge, N., McCulloch, R.D., 2017. 8000 years of 1091 North Atlantic storminess reconstructed from a Scottish peat record: implications for 1092 Holocene atmospheric circulation patterns in Western Europe. Journal of Quaternary Science 1093 32, 1075-1084. https://doi.org/10.1002/jqs.2983 1094 Stockdon, H.F., Holman, R.A., Howd, P.A., Sallenger, A.H., 2006. Empirical parameterization of setup, 1095 swash, and runup. Coastal Engineering 53, 573–588. 1096 https://doi.org/10.1016/j.coastaleng.2005.12.005 Suanez, S., Fichaut, B., Magne, R., 2009. Cliff-top storm deposits on Banneg Island, Brittany, France: 1097 Effects of giant waves in the Eastern Atlantic Ocean. Sedimentary Geology 220, 12–28. 1098 1099 https://doi.org/10.1016/j.sedgeo.2009.06.004 1100 Thompson, T.A., Baedke, S.J., 1995. Beach-ridge development in Lake Michigan: shoreline behavior in response to quasi-periodic lake-level events. Marine Geology 129, 163–174. 1101 1102 https://doi.org/10.1016/0025-3227(95)00110-7 1103 Tisdall, E.W., McCulloch, R.D., Sanderson, D.C.W., Simpson, I.A., Woodward, N.L., 2013. Living with 1104 sand: A record of landscape change and storminess during the Bronze and Iron Ages Orkney, 1105 Scotland. Quaternary International, Geoarchaeology: a toolbox of approaches applied in a

1106 multidisciplinary research discipline 308–309, 205–215. 1107 https://doi.org/10.1016/j.quaint.2013.05.016 Trouet, V., Scourse, J.D., Raible, C.C., 2012. North Atlantic storminess and Atlantic Meridional 1108 1109 Overturning Circulation during the last Millennium: Reconciling contradictory proxy records of NAO variability. Global and Planetary Change 84-85, 48-55. 1110 https://doi.org/10.1016/j.gloplacha.2011.10.003 1111 Ulbrich, U., Christoph, M., 1999. A shift of the NAO and increasing storm track activity over Europe 1112 due to anthropogenic greenhouse gas forcing. Climate Dynamics 15, 551–559. 1113 1114 https://doi.org/10.1007/s003820050299 1115 Vallve, M.B., Martin-Vide, J., 1998. Secular Climatic Oscillations as Indicated by Catastrophic Floods in 1116 the Spanish Mediterranean Coastal Area (14th–19th Centuries). Climatic Change 38, 473– 1117 491. https://doi.org/10.1023/A:1005343828552 1118 Van Vliet Lanoe, B., Goslin, J., Hallégouet, B., Hénaff, A., Delacourt, C., Fernane, A., Franzetti, M., Le Cornec, E., Le Roy, P., Pénaud, A., 2014. Middle- to late-Holocene storminess in Brittany (NW 1119 1120 France): Part I - morphological impact and stratigraphical record. Holocene 24, 413–433. 1121 https://doi.org/10.1177/0959683613519687 1122 Van Vliet Lanoe, B., Lauer, T., Meurisse-Fort, M., Gosselin, G., Frechen, M., 2017. Late Holocene 1123 coastal dune activity along the Dover Strait, Northern France – Insights into Middle Ages and Little Ice Age coastal dynamics constrained by optically stimulated luminescence dating. 1124 Zeitschrift der Deutschen Gesellschaft für Geowissenschaften 168, 53–66. 1125 1126 https://doi.org/10.1127/zdgg/2016/0043 1127 Vance, R.E., Mathewes, R.W., Clague, J.J., 1992. 7000 year record of lake-level change on the 1128 northern Great Plains: A high-resolution proxy of past climate. Geology 20, 879–882. https://doi.org/10.1130/0091-7613(1992)020<0879:YROLLC>2.3.CO;2 1129 Wanner, H., Solomina, O., Grosjean, M., Ritz, S.P., Jetel, M., 2011. Structure and origin of Holocene 1130 1131 cold events. Quaternary Science Reviews 30, 3109–3123. 1132 https://doi.org/10.1016/j.quascirev.2011.07.010 Wassmer, P., Schneider, J.-L., Fonfrège, A.-V., Lavigne, F., Paris, R., Gomez, C., 2010. Use of 1133 1134 anisotropy of magnetic susceptibility (AMS) in the study of tsunami deposits: Application to 1135 the 2004 deposits on the eastern coast of Banda Aceh, North Sumatra, Indonesia. Marine 1136 Geology 275, 255–272. https://doi.org/10.1016/j.margeo.2010.06.007 1137 Weisse, R., von Storch, H., Callies, U., Chrastansky, A., Feser, F., Grabemann, I., Günther, H., Pluess, A., Stoye, T., Tellkamp, J., Winterfeldt, J., Woth, K., 2009. Regional Meteorological–Marine 1138 1139 Reanalyses and Climate Change Projections. Bulletin of the American Meteorological Society 1140 90, 849-860. https://doi.org/10.1175/2008BAMS2713.1 Williams, D.M., Hall, A.M., 2004. Cliff-top megaclast deposits of Ireland, a record of extreme waves in 1141 1142 the North Atlantic—storms or tsunamis? Marine Geology 206, 101–117. 1143 https://doi.org/10.1016/j.margeo.2004.02.002 Williams, H., Choowong, M., Phantuwongraj, S., Surakietchai, P., Thongkhao, T., Kongsen, S., Simon, 1144 1145 E., 2015. Geologic Records of Holocene Typhoon Strikes on the Gulf of Thailand Coast. 1146 Marine Geology 372, 66–78. https://doi.org/10.1016/j.margeo.2015.12.014 Wilson, P., McGourty, J., Bateman, M.D., 2004. Mid-to late-Holocene coastal dune event stratigraphy 1147 1148 for the north coast of Northern Ireland. The Holocene 14, 406–416. 1149 https://doi.org/10.1191/0959683604hl716rp 1150 Woodruff, J.D., Donnelly, J.P., Okusu, A., 2009. Exploring typhoon variability over the mid-to-late 1151 Holocene: evidence of extreme coastal flooding from Kamikoshiki, Japan. Quaternary Science 1152 Reviews, Quaternary Ice Sheet-Ocean Interactions and Landscape Responses 28, 1774–1785. https://doi.org/10.1016/j.quascirev.2009.02.005 1153 1154 Xiong, H., Huang, G., Fu, S., Qian, P., 2018. Progress in the Study of Coastal Storm Deposits. Ocean Science Journal 53, 149–164. https://doi.org/10.1007/s12601-018-0019-x 1155 1156 Yim, J., Kwon, B.-O., Nam, J., Hwang, J.H., Choi, K., Khim, J.S., 2018. Analysis of forty years long 1157 changes in coastal land use and land cover of the Yellow Sea: The gains or losses in

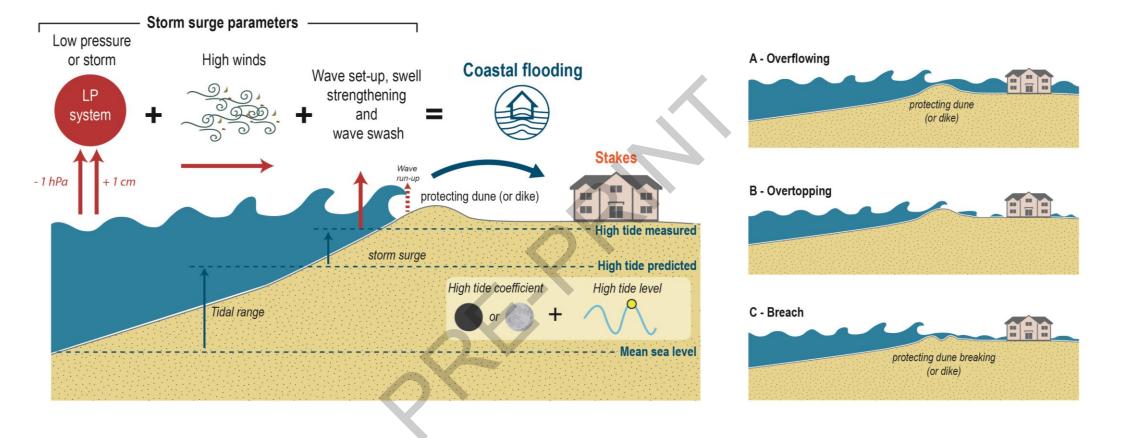
- ecosystem services. Environmental Pollution 241, 74–84.
- 1159 https://doi.org/10.1016/j.envpol.2018.05.058
- Yu, K.-F., Zhao, J.-X., Shi, Q., Meng, Q.-S., 2009. Reconstruction of storm/tsunami records over the
 last 4000 years using transported coral blocks and lagoon sediments in the southern South
 China Sea. Quaternary International 195, 128–137.
- 1163 https://doi.org/10.1016/j.quaint.2008.05.004
- 1164 Yuan, F., Koran, M.R., Valdez, A., 2013. Late Glacial and Holocene record of climatic change in the 1165 southern Rocky Mountains from sediments in San Luis Lake, Colorado, USA.
- 1166Palaeogeography, Palaeoclimatology, Palaeoecology 392, 146–160.
- 1167 https://doi.org/10.1016/j.palaeo.2013.09.016
- 1168Zhu, Z., Feinberg, J.M., Xie, S., Bourne, M.D., Huang, C., Hu, C., Cheng, H., 2017. Holocene ENSO-1169related cyclic storms recorded by magnetic minerals in speleothems of central China.
- 1170 Proceedings of the National Academy of Sciences 114, 852–857.
- 1171 https://doi.org/10.1073/pnas.1610930114 1172

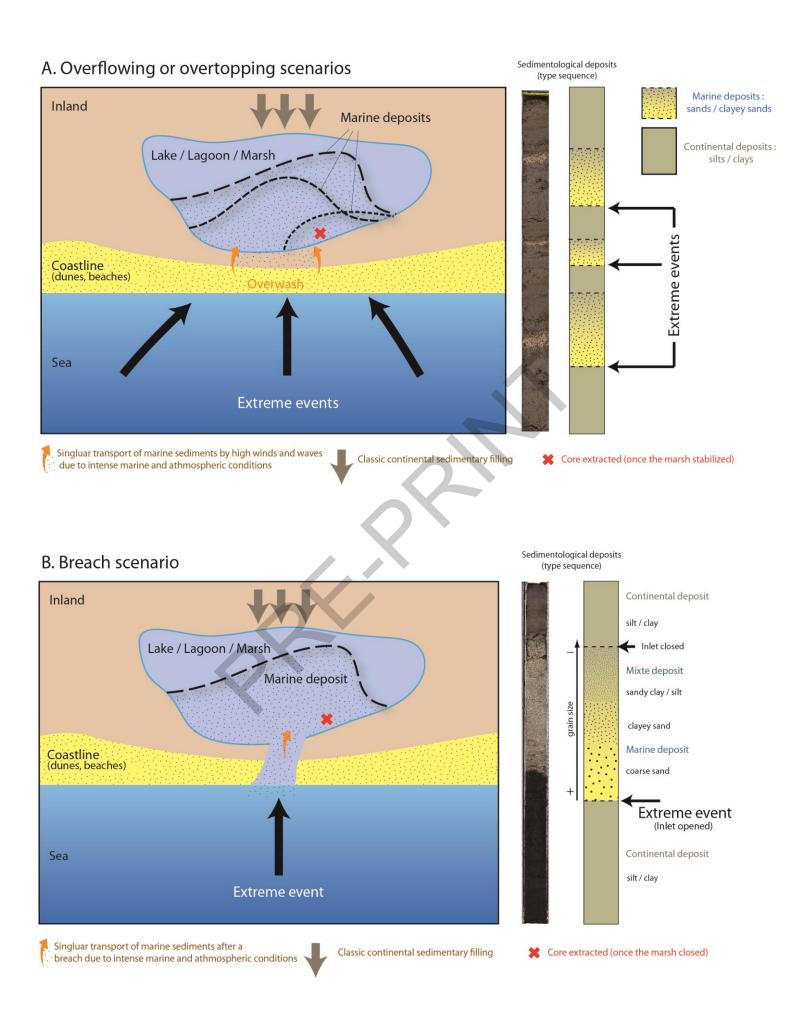
- 1173 Figure 1. Coastal flooding parameters and the three overwash mechanisms
- 1174 Figure 2. Presentation of the two marine deposit scenarios in a coastal marsh during an
- 1175 extreme event
- 1176 Figure 3. Presentation of the three different timescales
- 1177 Figure 4. Construction of the three methodologies presented at the three different timescales
- 1178 Figure 5. Presentation of a study conducted with the long timescale method in Yeu island,
- 1179 from Pouzet et al. (2018a), modified
- 1180 Figure 6. Presentation of a study conducted with the meso timescale method in the Petite mer
- 1181 de Gâvres, from Pouzet (2018), modified
- 1182 Figure 7. Presentation of a study conducted with the sort timescale method in the Traicts du
- 1183 Croisic, from Pouzet et al. (2019), modified
- 1184 Figure 8. Synthesis of the method used at the three different timescales for the detection of
- 1185 past storm with sedimentological analyses

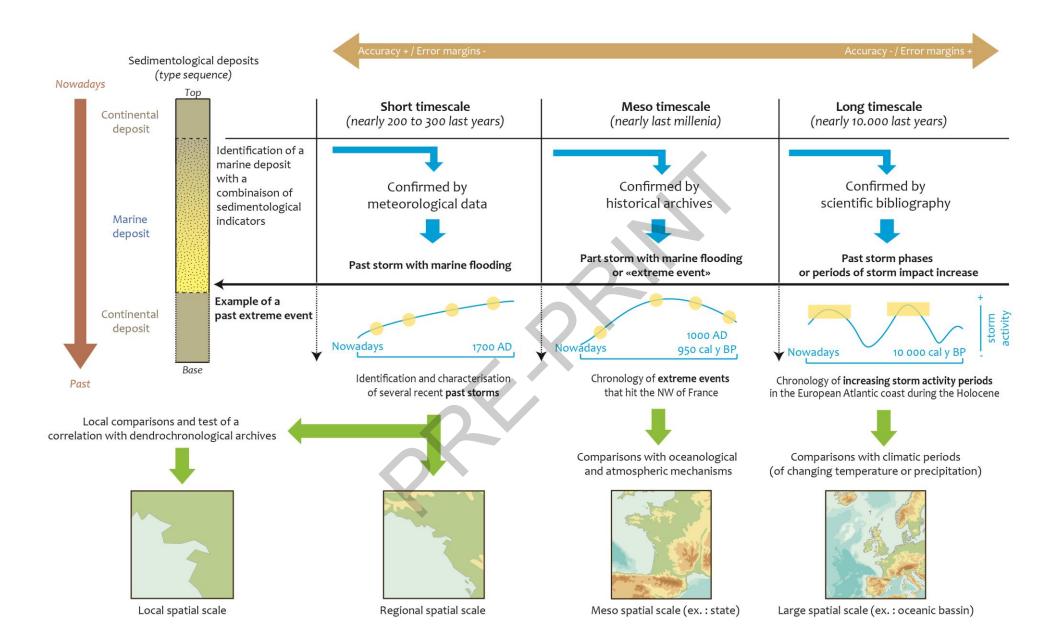
1186

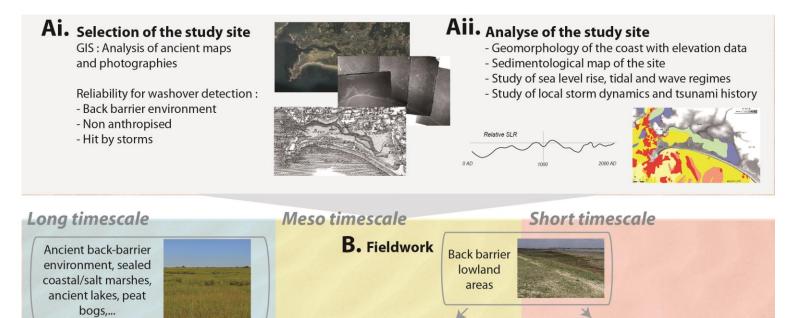
1187

- 1188
- 1189
- 1190
- 1191
- 1192









«Schorre»

environment of

the back barrier

lowland area

«Wet foreshore»

environment of

the back barrier

lowland area

Wet sediments

Beeker corer

One section of 1 -

1.5m depth

C. Sedimentological analyses

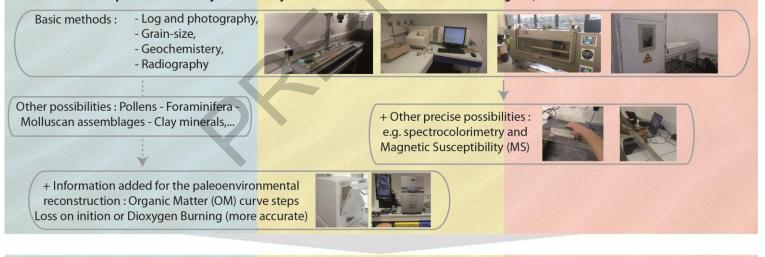
Compact

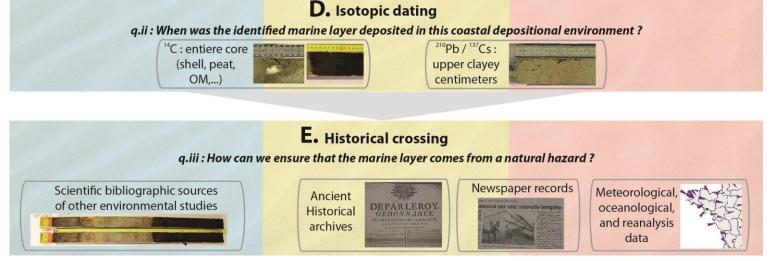
sediments

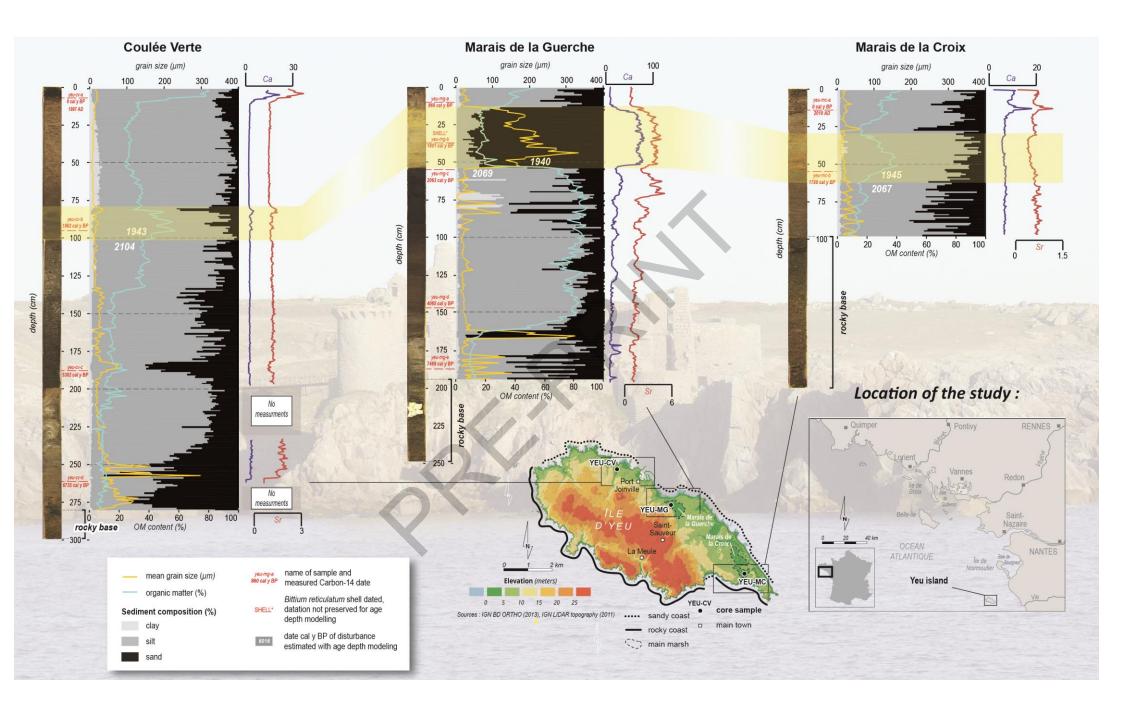
Vibracore corer

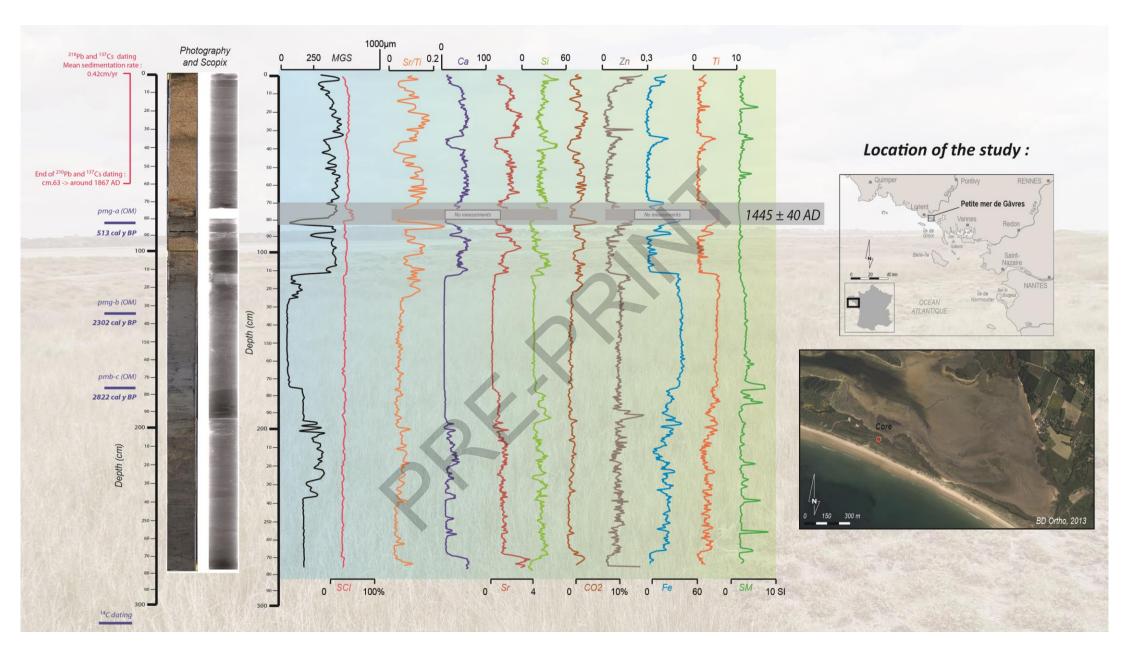
Higher depths

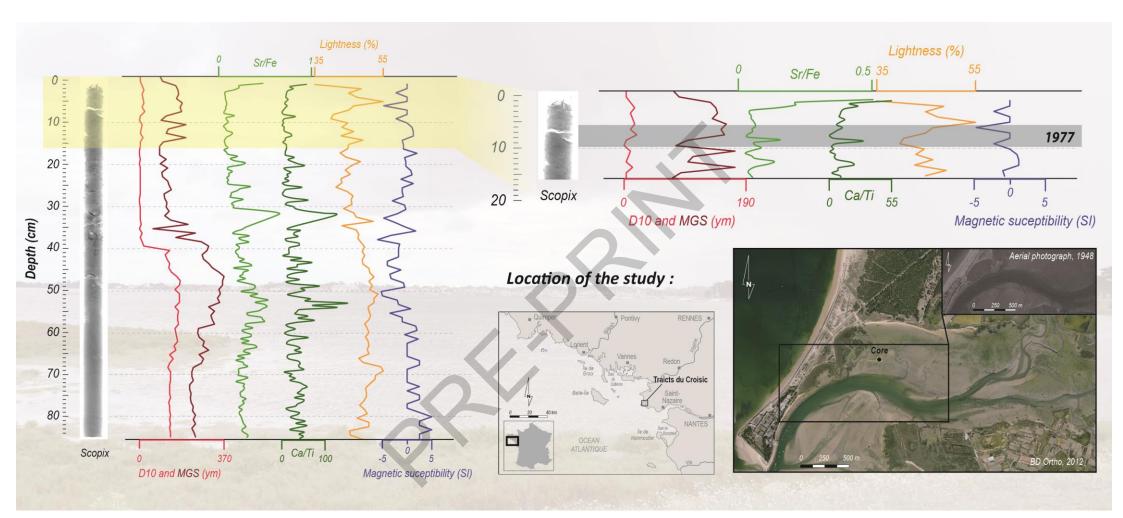
q.i : How to identify a marine layer and differentiate it from traditional lagoon, marsh or lake facies ?











ting holocene storm phases across a oceanic bassin mparing phases with global temperature variation Sealed ancient coastal marshes chorre » type or natural salt marshes bility of coring into compact sediment : Highers depths VIbracore corer 14 2 graphy	Understanding impacts of ancient storms with ocean-clima- tic mechanisms which may influence them + Analyzing socio-economic impacts from historical archives (geo-archaeology) Back barrier environments « Schorre » type or natural salt marshes Possibility of coring into compact sediment : Highers depths <i>Vibracore corer</i> - ²¹⁰ Pb and ¹³⁷ Cs : upper layers - ¹⁴ C : remaining downer layers until the base	Assessing impacts of recent events with oceanological or meteorological modelling + Estimating the resilience time of environments + Comparing results with a new dendrochronological method Dynamic back barrier environments Wet foreshore Wet and unsealed sediment : Depth of one meter at the maximum Beeker corer 210 _{Pb and} 137 _{Cs}
chorre » type or natural salt marshes bility of coring into compact sediment : Highers depths <i>Vibracore corer</i> 14 _C	« Schorre » type or natural salt marshes Possibility of coring into compact sediment : Highers depths <i>Vibracore corer</i> - ²¹⁰ Pb and ¹³⁷ Cs : upper layers	Wet foreshore Wet and unsealed sediment : Depth of one meter at the maximum <i>Beeker corer</i>
	- ²¹⁰ Pb and ¹³⁷ Cs : upper layers - ¹⁴ C : remaining downer layers until the base	²¹⁰ Pb and ¹³⁷ Cs
graphy		
Graphy Silt and Sand percentages Grain Size nemical elements	- Radiography - Mean Grain Size - Geochemical elements - Lightness - Magnetic Susceptibility	 Radiography Tenth decile Mean Grain Size Geochemical ratios (from a statistical analysis) Lightness
OM analysis for the paleoenvironmental evolution <i>Loss on Inition</i>	OM analysis for the paleoenvironmental evolution <i>Dioxygen burning</i>	- Magnetic Susceptibility No paleoenvironmental analysis because cores are too short
torm or tsunami increases periods	Ancient extreme events : Storm with marine flooding or tsunami	Recent storm with marine flooding or tsunami
Scientific bibliographic sources	Ancient historical archives	Precise data from meteorological and oceanological local agencies
-	Loss on Inition torm or tsunami increases periods epending on the coastline studied) Scientific bibliographic sources	paleoenvironmental evolution Loss on Inition torm or tsunami increases periods epending on the coastline studied) paleoenvironmental evolution Dioxygen burning Ancient extreme events : Storm with marine flooding or tsunami

Focus on the last 60 years
Dendrochronological analysis

Local spatial scale