

Evolution of the NW Zagros Fold-and-Thrust Belt in Kurdistan Region of Iraq from balanced and restored crustal-scale sections and forward modeling

E. Le Garzic, J. Vergés, F. Sapin, E. Saura, F. Meresse, J.C. Ringenbach

► To cite this version:

E. Le Garzic, J. Vergés, F. Sapin, E. Saura, F. Meresse, et al.. Evolution of the NW Zagros Foldand-Thrust Belt in Kurdistan Region of Iraq from balanced and restored crustal-scale sections and forward modeling. Journal of Structural Geology, 2019, 124, pp.51-69. 10.1016/j.jsg.2019.04.006 . hal-02394813

HAL Id: hal-02394813 https://hal.science/hal-02394813

Submitted on 22 Oct 2021

HAL is a multi-disciplinary open access archive for the deposit and dissemination of scientific research documents, whether they are published or not. The documents may come from teaching and research institutions in France or abroad, or from public or private research centers. L'archive ouverte pluridisciplinaire **HAL**, est destinée au dépôt et à la diffusion de documents scientifiques de niveau recherche, publiés ou non, émanant des établissements d'enseignement et de recherche français ou étrangers, des laboratoires publics ou privés.



Distributed under a Creative Commons Attribution - NonCommercial 4.0 International License

Evolution of the NW Zagros Fold-and-Thrust Belt in Kurdistan Region of Iraq from balanced and restored crustal-scale sections and forward modeling

- 3
- 4 **E. Le Garzic^{1*}** (legarzicedouard@yahoo.fr)
- 5 **J. Vergés**² (jvergesmasip@gmail.com)
- 6 **F. Sapin³** (<u>francois.sapin@total.com</u>)
- 7 E. Saura^{2,4} (<u>eduard.saura@gmail.com</u>)
- 8 **F. Meresse**³ (<u>florian.meresse@total.com</u>)
- 9 J. C. Ringenbach³ (jean-claude.ringenbach@total.com)

10

- ¹¹ ¹ Laboratoire des Fluides Complexes et leurs Réservoirs-IPRA, E2S-UPPA, Université de Pau et
- 12 des Pays de l'Adour, UMR5150, Pau, France.
- ¹³ ² Group of Dynamics of the Lithosphere (GDL), Institute of Earth Sciences Jaume Almera,
- 14 ICTJA-CSIC, Barcelona, Spain.
- ¹⁵ ³ Total SA, CSTJF, Avenue Larribau, 64000 Pau, France.
- ¹⁶ ⁴ Lithica SCCL, Santa Coloma de Farners, Spain.
- 17
- 18 Corresponding author: Edouard Le Garzic (legarzicedouard@yahoo.fr), France +33 6 84514187

19

- 20 Keywords
- 21 Zagros Fold-and-Thrust Belt; Multi-detachment folding; Mechanical stratigraphy; Late
- 22 Cretaceous obduction; Thin-skinned versus thick-skinned

23 Abstract

We present the first regional balanced and restored sections across the northwestern part 24 of the Zagros Fold-and-Thrust Belt in Kurdistan Region of Iraq and a 2D kinematic model that 25 illustrates the evolution of the belt since Late Cretaceous time. The balanced cross-section, based 26 on surface and sub-surface data, is characterized by multi-detachment folds detached above a 27 Lower Triassic basal ductile level, with intermediate detachment levels that induced internal 28 complexities like accommodation thrusting and/or disharmonic folding. Our work suggests that 29 the two main structural steps in the detachment level in the High Folded Zone may be related to 30 low-angle thrusts rooted at the brittle/ductile transition. Growth strata of Late Cretaceous and 31 Paleocene times have been recognized for the first time in the Kurdistan Fold-and-Thrust Belt. 32 33 This allows us to constrain timing of deformation and to estimate the evolution of the shortening and the advance of the deformation front since Late Cretaceous. Deformation of the Zagros belt 34 is characterized by a combination of thin- and thick-skinned tectonics that reactivated the Late 35 Cretaceous-Paleogene obduction belt. 36

37 **1. Introduction**

The Kurdistan Region of Iraq (KRI) is one of the most petroleum-rich provinces that 38 could become one of the main producers in the near future (English et al., 2015). All significant 39 hydrocarbon discoveries in the KRI occur in compressional structures buried in the foreland, 40 which are mostly produced from Cretaceous and Tertiary reservoirs, while older petroleum 41 systems are yet to be evaluated in detail (Jassim and Goff, 2006). In recent years, with the end of 42 the second Iraq War, the KRI has regained a strong interest for petroleum exploration-related 43 investigation which triggered numerous structural studies. These studies have investigated this 44 region focusing on (i) the stratigraphy and the geologic evolution of the Iraqi Zagros (e.g., Alavi, 45

46	2004; Aqrawi et al., 2010; Sissakian, 2013; English et al., 2015), (ii) the tectonic and river
47	drainage development of the High Folded Zone (e.g., Burberry et al., 2010; Bretis et al., 2011;
48	Burtscher et al., 2012), (iii) the structure of the belt and its deformation style (e.g., Vera et al.,
49	2009; Chalabi et al., 2010; Csontos et al., 2012; de Frehner et al., 2012; Hinsch and Bretis,
50	2015), (iv) the timing of deformation and the geodynamic evolution of the Zagros in KRI (e.g.,
51	Lawa et al., 2013; Koshnaw et al., 2017), and (v) the fracture patterns and their related
52	petrophysical properties (e.g., Reif et al., 2012; Awdal et al., 2016). Several structural cross-
53	sections have been published across KRI, mostly restricted to the upper part of the sedimentary
54	cover (Bretis et al., 2011; Csontos et al., 2012; Frehner et al., 2012; Awdal et al., 2013; Al-
55	Kubaisi, 2014; Zebari and Burberry, 2015). Very few of these cross-sections have been
56	constructed down to the basement to discuss the deep basement structure controlling the uplift of
57	the High Folded Zone (de Vera et al., 2009; Hayward, 2014; Hinsch and Bretis, 2015). Fold
58	mechanisms have been interpreted differently and the nature of the basal detachment level is still
59	discussed. Furthermore, the timing of deformation and large-scale orogenic evolution, although
60	crucial for hydrocarbons exploration, are still poorly known in this folded region.

The main goals of this study are (i) to discuss the role of the mechanical stratigraphy, and 61 its control on folding style, (ii) to address the significance of basement involvement and its role 62 on the stepwise morphology of the basal detachment level towards the hinterland, (iii) to 63 calculate the shortening by comparing the regional balanced and restored cross-sections, and (iv) 64 to determine the relative ages of tectonic deformation and the evolution of the orogenic system 65 since the Late Cretaceous. For these purposes, regional balanced and restored cross-sections 66 67 were constructed across the central part of the KRI Fold-and-Thrust Belt and the Mesopotamian basin, based on surface and sub-surface data (seismic lines and well data). In addition, a new 68

detailed geological map is proposed, combining published geological maps with our own work 69 based on several fieldwork campaigns, and remote sensing mapping using high resolution 70 satellite images. A 2D kinematic and geometric forward model that traces the evolution of the 71 KRI Fold-and-Thrust Belt from the latest Cretaceous to present has been performed. Nine new 72 vitrinite reflectance points, collected in different stratigraphic units, have been used to infer the 73 amount of burial and erosion in the KRI Fold-and-Thrust Belt. The forward model presented in 74 75 this study, integrates all datasets and provides a robust geological history of the KRI Fold-and-Thrust Belt. 76

77 2. Geological Setting

The Taurus-Zagros Fold-and-Thrust Belt extends over 2000 km from Turkey to SE Iran (Fig. 1) and resulted from the closure of the Neo-Tethys Ocean between the Arabian and Eurasian Plates (e.g., Dewey et al., 1973; Talbot and Alavi, 1996; Stampfli and Borel, 2002). This orogenic belt has two distinct trends, NW-SE between the Arabian and the Central Iranian Plates (called the Zagros trend), and E-W between the Arabian and South-Armenian Plates (called the Taurus trend). The KRI Fold-and-Thrust Belt includes the intersection of the Zagros and Taurus trends (Fig. 1).

The Zagros orogenic belt consists of five NW-trending tectonic domains, from NE to SW (Fig. 1): (i) the Urumieh-85 Dokhtar Magmatic Arc formed by the subduction of the Neo-Tethys Ocean, (ii) the metamorphic and magmatic 86 87 Sanandaj-Sirjan Zone, (iii) the Thrust Zone (Nappe Zone) in Kurdistan and the Imbricated Zone in Iran (also called High Zagros Thrust Belt or Crush Zone), (iv) the High Folded Zone (Mountain Foothills) in Kurdistan and the 88 89 Simply Folded Belt in Iran, and (v) the Low Folded Zone (Buried Foothills or Foothill Zone) in Kurdistan linking to 90 the SE with the Mesopotamian foreland basin and its continuation along the Persian Gulf. The Sanandaj-Sirjan Zone 91 and the Thrust Zone are separated by the Main Zagros Fault (MZF), which is classically interpreted as the Neo-92 Tethys suture (Blanc et al., 2003).

Figure 1.

94

The Thrust Zone is a highly deformed domain composed of multiple tectonic slices 95 including the distal part of the Arabian margin, fragments of Cretaceous ophiolites and remains 96 97 of island arcs and accretionary prisms (e.g., Blanc et al., 2003; Vergés et al., 2011b; Ali et al., 98 2014). The Thrust Zone was thrusted on top of the High Folded Zone (HFZ) above the High Zagros Fault (HZF; Fig. 1). The HFZ is mainly characterized by a fold and thrust system 99 100 involving the sedimentary cover of the Arabian Margin subducting Plate. In Iran, folding involved the whole sedimentary succession above a weak basal detachment level, which 101 corresponds to the lower Cambrian-Ediacaran Hormuz salt or lateral equivalent (Blanc et al., 102 2003; McQuarrie, 2004; Molinaro et al., 2004; Sherkati and Letouzey, 2004; Sepehr et al., 2006; 103 104 Alavi, 2007; Mouthereau et al., 2007; Vergés et al., 2011a). In the KRI, the basal detachment seems to be located higher in the sedimentary succession as indicated by de Vera et al. (2009), 105 106 Csontos et al. (2012), Awdal et al. (2013), Hayward (2014), and Hinsch and Bretis (2015). The 107 HFZ and the Low Folded Zone (LFZ) are separated by the Mountain Front Flexure or the Mountain Front Fault (MFF) (Falcon, 1961; Berberian, 1995), a major morphotectonic 108 discontinuity that uplifted the HFZ by 3-6 km with respect to the LFZ (Sepehr and Cosgrove, 109 2004; Sherkati et al., 2006; Emami et al., 2010). In map view, the MFF exhibits an irregular 110 shape defining arcs and embayments along the HFZ, from SE to NW: the Fars arc, the Dezful 111 embayment, the Lurestan arc (or Pusht-e Kuh arc), and the Kirkuk embayment (Fig. 1). 112

113 The development of the Zagros Fold-and-Thrust Belt began in the Late Cretaceous with 114 the obduction of sub-oceanic to oceanic crust above the Arabian continental margin from Campanian to Paleocene times, and culminated in the Neogene with the continental collision
between Arabian and Central Iranian blocks (Alavi, 2004; Homke et al., 2010; Saura et al.,
2015).

In the SE part of the KRI and in the Lurestan, three main tectonic slices were emplaced 118 during the obduction event, from bottom to top (e.g., Wrobel-Daveau et al., 2010; Ali et al., 119 120 2014): the Cretaceous Qulqula/Kermanshah radiolarian chert, the Triassic Avroman/Bisotun carbonates, and the Late Cretaceous ophiolite complex (Hasanbag, Mawat, Penjween and 121 Kermanshah ophiolites). In the Central part of the KRI, the Avroman-Bisotun Mesozoic 122 carbonate platform is missing suggesting that the continental block that was supporting it, did not 123 extend further to the NE (Fig. 1). The ophiolitic obduction above the Arabian continental crust 124 was associated with the development of an early foredeep or proto-foreland basins in response to 125 126 the flexure of the Arabian lithosphere: the Amiran Basin in the Lurestan Province (e.g., Homke et al., 2009; Saura et al., 2011), and the Kolosh/Tanjero Basin in the KRI (e.g., Aqrawi et al., 127 2010). In KRI, the earliest deformation events related to the obduction of the oceanic remnants 128 onto the Arabian Margin were only recorded in the hinterland (Lawa et al., 2013; Ali et al., 129 2014), but never in the foreland as it is described in Iran (Homke et al., 2009; Piryaei et al., 2010; 130 Saura et al., 2011; Farahpour and Hessami, 2012). 131

132

133 **Figure 2**.

134

The collision of the Iranian block onto the Arabian margin initiated during the Neogene 135 and is still active nowadays (e.g., Vernant et al., 2004). In KRI, the Eocene-Oligocene volcano-136 sedimentary rocks of the Walash-Naopurdan intra-oceanic island-arc (equivalent of the Gaveh 137 Rud domain in Iran) were accreted during the Miocene and were transported over the Cretaceous 138 ophiolite complex and the early foreland basin (Ali et al., 2014). Then, the Sanandaj-Sirjan Zone 139 composed of Mesozoic metamorphic rocks, including volcanic and intrusive rocks, was 140 141 emplaced and led to the development of the major Mesopotamian foreland Basin in response to 142 the crustal thickening in the hinterland. This foreland basin was later deformed with a general southwest propagation of deformation (e.g., Wrobel-Daveau et al., 2010; Lawa et al., 2013). The 143 144 Zagros belt is classically interpreted as a thin-skinned belt evolving to a thick-skinned tectonic wedge based on large-scale crustal sections (Vergés et al., 2011b; Mouthereau et al., 2012) and 145 146 numerical modeling (Saura et al., 2015). Recent studies established sequences of deformation for 147 the KRI Fold-and-Thrust Belt (Lawa et al., 2013; Ali et al., 2014; Koshnaw et al., 2017). Lawa et al. (2013) proposed a sequential deformation towards the foreland coeval to a decrease of the 148 deformation intensity. Koshnaw et al. (2017) suggested an out-of-sequence thrusting in the 149 hinterland and along the Mountain Front Flexure by means of low-temperature 150 thermochronology, stratigraphy and provenance results. 151

152 **3. Central KRI Fold-and-Thrust Belt**

The study area is located in the Central part of the KRI Fold-and-Thrust Belt (Fig. 2).
Map in Figure 2 is a new map based on existing 1:250000 scale geological maps of this region.
The HFZ has been entirely reinterpreted with the interpretation of high resolution satellite
images (AVNIR ALOS data) and mapping based upon our field data. Three field campaigns

covering mainly the HFZ were realized in 2015 and allowed the acquisition of hundreds of dip
data, the stratigraphic calibration and the sampling for vitrinite reflectance data.

The Kirkuk embayment is characterized by NW-SE trending folds, which are sub-parallel to the High Zagros Fault (HZF) that separates the HFZ from the Thrust Zone (Fig. 2). To the NE of the HZF, the Cretaceous ophiolite complex, the Qulqula radiolarite nappes, and the Paleogene Walash-Naopurdan accretionary complex are SW-transported thrust sheets cropping out along the Iraq-Iran border. The basal thrusts of these allochthonous sheets are low-angle (almost flat) thrust faults above footwall strata constituted by Paleocene-Miocene Red Beds (Fig. 2).

The youngest rocks exposed in the LFZ correspond mostly to Pliocene Bakhtiari 165 conglomerates and to Quaternary alluvium, while the Fars Formation forms the core of most of 166 167 the exposed anticlines (Fig. 2). In the HFZ, the most frequently exposed rocks are Cretaceous and Paleogene (Fig. 2). Anticlines are mostly capped by the competent limestones of the 168 Qamchuqa Fm., or by the thick reefal limestones of the Aqra and Bekhme formations, while 169 170 synclines are cored by units of Paleocene (Kolosh Fm.) to Miocene age (Fars Fm.). This abrupt change in the level of exposure illustrates the structural relief generated by the MFF. From the 171 Makook anticline to the HZF, anticlines are usually pierced revealing in their core Jurassic to 172 Triassic rocks (e.g. Makook, Handreen, Tanun anticlines), while the younger rocks exposed in 173 the synclines are of Late Cretaceous age. This second step in the level of exposure, accompanied 174 by an increase of elevation, suggests the presence of a second structural step below the Makook 175 anticline which delimits the Inner and the Outer HFZ (Fig. 2). 176

The LFZ is characterized by an irregular distribution of the anticlines, while the HFZ is an intensely folded area where anticlines are separated by narrow and tight synclines (Fig. 2). The anticlines are mostly NW-SE to NNW-SSE trending, and the axial traces are relatively straight, even if some anticlines have curvilinear shapes that can be interpreted as related to fold linkages (e.g., Bretis et al., 2011). In the Outer HFZ, very few thrust faults have been recognized. Field analysis as well as repetitions seen in the well data (Sapin et al., 2017) indicate that the amount of displacement along these faults is limited. In the Inner HFZ, thrusting becomes a more common feature (Fig. 2). Some anticlines (Zozic, Tanun, Makook and Bradost) show thrusted forelimbs with displacements up to 2-3 km.

The observed surface shape of many of the anticlines showing the so-called whaleback shape can be associated with detached concentric folding (Fig. 3b and 3d). However, it is rather common to find short wavelength disharmonic folds along the limbs of the main anticlines like "rabbit ear" or "gravity flap" structures (Fig. 3a and 3c). For example, in the Safeen-Shakrook area (Fig. 2), fieldwork indicates that the competent Qamchuqa platform thins in this area and is replaced by the softer Sarmord marly limestones unit that was activated as a restricted intermediate detachment level (Fig. 3c).

193

194 **Figure 3**.

195

196 **4. Stratigraphy of the Kurdistan and its mechanical behavior**

197 The Proterozoic crystalline basement of the Arabian Plate beneath KRI is covered by a 198 thick sedimentary pile (10-15 km)deposited from Cambrian to Cenozoic times and disrupted by 199 several sedimentary gaps (Fig. 4a). Most of the stratigraphy described in this section is based on fieldwork, unpublished commercial well data and published works from Van Bellen et al. (1959)
and Aqrawi et al. (2010).

202 4.1. The Paleozoic Gondwana intracratonic basin

The Paleozoic sequence is composed of a thick sedimentary pile (up to 7 km) divided by 203 two main unconformities (Fig. 4a). The Cambro-Ordovician epicontinental deposits, mainly 204 205 clastic, are composed by the Sadan quartzite, the Koruk dolomite and the Khabour quartziteshale formations, which are unconformably overlain by the Upper Devonian Pirispiki reds beds 206 (English et al., 2015). The Upper Devonian (Famennian) Kaista Formation is considered as a 207 transitional sequence from continental to marine sedimentation. This Late Devonian to Early 208 Carboniferous marine transgression is associated to the deposition of the Upper Devonian-Lower 209 210 Tournaisian Ora shales and the Lower Tournaisian-Lower Carboniferous Harur limestones (Fig. 4a). A second major unconformity is recognized between the Harur formation and the Permian 211 Chia Zairi limestones. 212

213 4.2. The Mesozoic Arabian passive margin

In the Early Triassic, a continental passive margin developed along the northeastern and 214 215 northern borders of the Arabian Plate related to the opening of the Neo-Tethys Ocean, which is characterized by the deposition of the Mirga Mir marly limestones and evaporites and the Beduh 216 shales in the Kurdistan Region of Iraq (Fig. 4a). During the Mesozoic, this region was dominated 217 by large carbonate platforms associated to the drowning of the Arabian margin during its passive 218 margin stage. From Middle Triassic to Late Jurassic, the depositional environment alternated 219 between semi-restricted platform and evaporitic lagoon (Van Bellen et al., 1959; Aqrawi et al., 220 2010), with the deposition of the extensive Middle and Upper Triassic carbonate-evaporite 221

sequences of the Geli Khana and Kurra Chine formations followed by the development of a
large-scale intrashelf basin. This Early Jurassic basin, relatively isolated from the open-marine
waters of the Neo-Tethys, was infilled by rich source rocks and evaporites (Fig. 4a): the Baluti,
Sarky, Sehkaniyan, Sargelu, Naokelekan and Barsarin formations (Aqrawi et al., 2010). A total
thickness of up to 3 km characterized the Triassic-Jurassic succession in the northeastern corner
of the Arabian Plate.

The restricted northeastern Arabian margin was replaced in Late Tithonian time with the 228 Balambo-Garau Basin, which was characterized by a more open depositional environment 229 following an important drowning of the Arabian margin. This basin is characterized by the 230 deposition of the basinal carbonates of the Balambo Fm., while the most external part of the 231 basin is characterized by the deposition of the Qulqula radiolarian sediments. The Balambo Fm. 232 233 passes laterally into the marly transitional Sarmord Fm. (outershelf carbonate) and the massive neritic limestones of the Qamchuqa Fm. (shallow marine carbonate) (Fig. 4a). The geometry of 234 the Balambo-Garau Basin is characterized by a main basin situated in the SE region of KRI and 235 in the Lurestan Province of Iran, while the Central and Northern part of the KRI is dominated by 236 the shallow marine carbonate platform of the Qamchuqa Fm. (Aqrawi et al., 2010). 237

238 4.3. The latest Cretaceous-Eocene obduction related foredeep to foreland basin

In response to the obduction of ophiolite and radiolarite thrust sheets on the northeastern margin of the Arabian Plate during the Campanian-Maastrichtian, passive margin conditions ended and a foredeep basin developed. The transition between the passive margin and the flexural basin conditions is recorded by the deposition of the Shiranish Fm. (Fig. 4a) that is composed of blue marls, and thin-bedded marly and globigerina limestones, which evidence the

presence of a clastic source. This flexural basin is filled by the Maastrichtian clastic Tanjero Fm. 244 (Fig. 4a), mainly formed by silty marls, siltstones and sandstones partially composed of detrital 245 ophiolite and radiolarian material revealing the subaerial erosion of the ophiolite nappe complex. 246 The effects of this obduction event extended during the Paleocene and Eocene epochs with the 247 deposition of the clastic deep-water to shelfal Kolosh Formation (Fig. 4a). Northeastwards, the 248 Kolosh Fm. passes laterally to the Red Beds continental deposits of the same age. The Sinjar 249 Fm., overlying the Kolosh Fm., is reef-like facies of the Paleocene and Lower Eocene epochs, 250 which forms a discontinuous wall with several separate reef-banks and islands (Aqrawi et al., 251 2010). Above, the predominantly continental Gercüs Fm. consists of red shales, sandy marls and 252 253 pebbly sandstones. Middle-Upper Eocene Pilaspi carbonate platforms, consisting of well-bedded white chalky limestones (Fig. 4a), infilled the early foreland basin related to obduction events 254 255 (see related Amiran basin in Iran, Homke et al., 2009; Saura et al., 2011).

256 4.4. The Miocene collisional foreland basin

257 In the inner part of the Zagros Fold-and-Thrust Belt, the sedimentation is characterized by a major hiatus encompassing the entire Oligocene and the Lower Miocene (Fig. 4a), while to the 258 SW, shallow-water carbonate platforms were deposited: the Oligocene Kirkuk Group and the 259 Lower Miocene Group. The sedimentation resumed with the onset of the Zagros collision, and a 260 typical foreland basin formed: the Mesopotamian Basin. During the Middle Miocene the marine 261 transgression extended South forming shallow basins with carbonate deposits, whereas in closed 262 lagoon domains, evaporites were deposited. The Middle Miocene Lower Fars Formation is 263 characterized by thick salt horizons occurring in the southern part of the KRI, while in the central 264 and northern parts the Lower Fars Fm. is mainly composed of sandstones, mudstones and red 265 claystones (Fig. 4a). From the Late Miocene, the marine environment changed to continental and 266

267	the Mesopotamian foreland Basin was filled by a classical lake-fluvial-alluvial sedimentary
268	succession coarsening upwards from the pebbly sandstones of the Upper Fars Fm. (Late
269	Miocene), conglomeratic sandstones of the Lower Bakhtiari (Pliocene) and massive
270	conglomerate of the Upper Bakhtiari (Pleistocene). In total, up to 5 km of Cenozoic sediments
271	were originally deposited within the Mesopotamian foreland Basin (Fig. 4a), with the greatest
272	thickness in the southeastern KRI and Iran, and thinning progressively up toward the Mosul High
273	in NW KRI.

274

Figure 4. 275

276

4.5. The Mechanical Stratigraphy 277

Figure 4 presents new mechanical subdivisions of the stratigraphy, based on fieldwork, 278 well data and seismic evidence, which consists of several competent structural units (mainly 279 limestones) that are separated by disharmonic levels consisting of interbedded shales-sandstones 280 or marls-limestones units, and detachment levels which correspond to shales and/or evaporitic 281 deposits (Fig. 4a). 282

The Paleozoic sequence is estimated 7 km thick and is considered as a competent 283 interval, which is mechanically linked with the Proterozoic basement. The Upper Devonian-284 Lower Tournaisian Ora shales correspond to the only known potential detachment level in the 285 286 Paleozoic succession, but fieldwork and remote sensing investigations performed in the Northern part of the Kurdistan reveal that Ora shales are deformed harmoniously with the rest of the
Paleozoic units, and thus is not considered as the main basal detachment level.

The Beduh and Mirga Mir formations are considered to be the basal detachment level in the Kirkuk Embayment (Fig. 4a). We assumed this because (i) the lithologies of these units (shales, marly limestones and evaporites) are consistent with an efficient detachment level, (ii) in the Northern part of the KRI near the Turkish border, field evidence of highly disharmonic deformation was observed at different scales into the Beduh and Mirga Mir units (Fig. 4d), and (iii) the anticline wavelengths that ranged between 5 and 8 km are inconsistent with a basal detachment deeper than the Beduh-Mirga Mir level.

The Pre-Campanian Mesozoic sequence in the KRI is approximately 4 km thick and is 296 297 considered at first order as one competent unit detached on the Beduh-Mirga Mir basal detachment level. However, three intermediate detachment levels have been identified from field 298 evidence and well data: the main anhydrite interval of the Kurra Chine Fm., the Baluti shales and 299 300 the Chia Gara shales (Fig. 4a). In the field, these levels are characterized by well-developed shear zones along the interface with the underlying unit and well-developed cleavage (Fig. 4b). 301 The most remarkable field evidence highlighting the presence of intermediate detachments is the 302 occurrence of short wavelength folds or "rabbit ears" on the limb of some anticlines as in the 303 Shakrook anticline showing short wavelength thrusted anticlines capped by the Qamchuqa 304 limestones and probably detached on the Chia Gara intermediate detachment layer (Fig. 3). 305 Moreover, it is common to find major bedding dip changes and repeated sections along wells 306 penetrating the Jurassic and Cretaceous intervals (Sapin et al., 2017). 307

In the pre-Campanian Mesozoic sequence, two main disharmonic intervals were identified (Fig. 4a): the Barsarin-Naokelekan formations (Fig. 4c), and the Sarmord formation. Usually, field observations reveal that these intervals are folded harmoniously with the above and below competent units, but it is common to observe disharmonic folding and minor thrusting in these formations that allow accommodating shortening in specific zones like the fold hinges, the deeper part of anticlines, or close to thrust faults.

From Campanian to present, the sedimentation is syn-tectonic and associated with the 314 development of two successive flexural foredeep-foreland basins that induced strong lateral 315 variations of thickness and facies, and thus variable mechanical behaviors. Within the 316 stratigraphic sequence related to the latest Cretaceous-Paleogene proto-foreland basin, three 317 main disharmonic levels exist: the Tanjero, the Kolosh and the Gercus formations (Fig. 4a). 318 319 Thickness, nature and distribution of these three formations influence folding style of the overlying competent Sinjar and Pilaspi limestones as described in the Lurestan (Casciello et al., 320 2009). These disharmonic units are responsible for the development of disharmonic folding, 321 rabbit ears, collapse structures and minor thrusting. 322

323 5. Balanced and restored sections across the Central Kurdistan Region of Iraq

The construction of the balanced and restored Erbil sections across the central KRI were carried out in MOVE software (Midland Valley Exploration, Scotland) in using line length restoration techniques for competent units and area balancing method for decollement layers, and in combining information from extensive fieldwork, remote sensing analysis, existing geological maps and subsurface data (Fig. 5). Formation tops from Mirawa-01, Qush-Tappa-01 and Bina-Bawi-04 wells were used to calibrate seismic reflectors and formations thicknesses, while dip

data from Safeen-01, Shakrook-01 and Bina-Bawi-04 wells allow the characterization of the 330 internal structure of anticlines. The 2D seismic data, that covers the south-western and central 331 segments of the cross-section, vary from high quality in the LFZ to very poor quality in the HFZ 332 because of surface conditions (topography, near-surface karstified rocks and steeply dipping 333 strata) as well as subsurface structural complexities. Most of the time, synclines are relatively 334 well-imaged, while seismic reflectors observed in the anticlines are often non-continuous and 335 inconsistent with dip data measured in the wells. The seismic lines were converted to depth using 336 a first-order velocity law provided by Total. The depth projection of all this data has been 337 calibrated down to the main Lower Triassic detachment level, whereas below this level the 338 339 section is less constrained. Finally, the cross-section proposed in this study is not a unique solution, but it represents a consistent interpretation accounting for all the available data along 340 341 the section trace, in addition to key geological features collected over the entire study area as 342 fold geometries, stratigraphic positions of intermediate detachment and disharmonic levels, and the localization of growth strata. 343

The NE-SW trending Erbil cross-section traverses all structural domains of the Central 344 KRI Fold-and-Thrust Belt: Thrust Zone, Inner HFZ, Outer HFZand LFZ (Fig. 2). The cross-345 section is balanced from the High Zagros Fault to the deformation front and is 206 km long (Fig. 346 6a). The Moho profile has been extracted from the crustal thickness map published by Jiménez-347 Munt et al. (2012), and shows Moho depths around 35 km in the LFZ, around 40 km in the HFZ, 348 and a maximum of 46 km in the Thrust Zone (Fig. 6a). Crustal thickening is accompanied by two 349 main structural steps that induced major uplift of the HFZ. These two steps correspond to the 350 Inner and the Outer HFZ. The proposed interpretation for these morphotectonic features is 351 crustal-scale thrusting rooted at the brittle/ductile transition and connected with the Beduh-Mirga 352

Mir basal detachment level, as it is classically interpreted in the Iranian Zagros belt (e.g.,
Berberian, 1995; Molinaro et al., 2005). The geometry of these crustal faults will be discussed
later.

The Erbil cross-section is composed of eight closely spaced anticlines in the HFZ (Tanun, 356 Zozic, Handreen, Korak, Makook, Shakrook, Safeen and Bina Bawi anticlines) and 4 anticlines 357 in the LFZ which are separated by large synclines (Kirkuk, Qarah Chauq, Khanuqah and Makhul 358 anticlines). The deformation style is characterized by multi-detachment folds, which have 359 evolved into thrusted tight folds in the Inner HFZ with larger shortening (Tanun, Zozic and 360 Makook anticlines; Fig. 6a). Fold shape is variable in terms of wavelength, vergence and amount 361 of thrusting. The pre-Campanian Mesozoic sequence is quite constant in thickness throughout 362 the section, and lateral facies variations have been integrated into the Early Cretaceous in the 363 364 detailed cross-section (Fig. 7). On the contrary, the post-Campanian units, which are composed of sediments related to the successive foreland basins, display major lateral thickness variations 365 (Fig. 6a). Analysis of these syntectonic deposits, especially their geometry and the occurrence of 366 specific sedimentary features (e.g. growth strata, progradation), is crucial for constraining the 367 flexure, the timing and the dynamics of the system. 368

369

370 Figure 5.

371

The two-step restored sections extend from the Deformation Front SW of the Makhul anticline to a pin line corresponding to the High Zagros Fault (Fig. 6). Cross-section restoration was performed to determine the geometry of the foreland basin, the evolution of the flexure, and
to estimate the amount of shortening in the sedimentary cover as well as its migration with time.
Restorations have been constructed at pre-Campanian time (i.e. before the obduction event, Fig.
and at Late Eocene time (i.e. after the obduction event, Fig. 6b).

To restore the pre-Campanian section, we used the top of the Qamchuqa Formation as the 378 379 horizontal datum for unfolding the sedimentary cover. The comparison of balanced and restored sections yields a total of 19 km of shortening within the sedimentary cover, corresponding to a 380 ratio of 8.4 %, of which 16.4 km (ratio of 22.7 %) corresponds to the HFZ (Fig. 6). The foreland 381 flexure through time has been estimated by flattening the top Tanjero, top Pilaspi, top Fars and 382 top Quaternary levels and calculating the bending of pre-Tanjero strata (Fig. 6c). In the HFZ, top 383 Tanjero and the top Pilaspi levels have been reconstructed by joining the maximum Tanjero and 384 385 Pilaspi stratigraphic thicknesses preserved in the synclines, while in the LFZ these lines are continuous and well calibrated by seismic data. The lines corresponding to the top Fars and the 386 top Quaternary are well calibrated by seismic data and are restricted to the LFZ. It is important to 387 note that flexure is underestimated because compaction and paleobathymetry are not included. 388

A restored cross-section illustrating the Late Eocene configuration of the basin was 389 constructed (Fig. 6b) to quantify the amount of shortening initiated during the latest Cretaceous-390 Eocene obduction event using the top of the Pilaspi Formation as the horizontal datum. When the 391 top of the Pilaspi is unfolded, the underlying strata still show folding, and therefore the amount 392 of shortening can be calculated (Fig. 6c). We determined the thickness of the eroded syn-tectonic 393 sediments on the crestal domain of anticlines in respecting their constant thinning observed in the 394 synclines. This is well calibrated in the Outer HFZ (field and seismic callibration), while in the 395 Inner HFZ the calibration is worst because it is based only on the syn-tectonic geometry of the 396

Latest Cretaceous Tanjero unit. But we believe that this approximation implies a small error on
 the Pre Eocene shortening estimation.

The restored cross-section at Late Eocene time is 220 km long, and gives a shortening related to the Late Cretaceous-Eocene obduction event around 5 km within the sedimentary cover (Fig. 6), 4 km of them being accommodated within the Inner HFZ. Field and seismic data suggest that the deformation front of the obduction phase was situated between the Safeen and the Bina Bawi anticlines (see following sections for more details).

404

405 Figure 6.

406

407 5.1. The Thrust Zone

The Thrust Zone is poorly constrained and is mainly based on the work of Ali et al. 408 (2014) and on scarce field observations. The allochthonous thrust sheets along the Iranian border 409 are composed of the Cretaceous ophiolite complex, the Qulqula radiolaritic nappes, and the 410 Paleogene Walash-Naopurdan accretionary complex and are bounded by flat-lying thrust planes 411 (Fig. 2). Map relationships show that the Paleogene Walash-Naopurdan units are overlain by the 412 Cretaceous ophiolite complex through out-of-sequence thrusting (Ali et al., 2014; Koshnaw et 413 al., 2017). Below the Walash-Naopurdan complex, we have represented the Qulqula radiolaritic 414 415 nappes (Fig. 7) stacked during the obduction event above the distal part of the Arabian margin as proposed by Ali et al. (2014). Indeed, this unit is not outcropping along the section but it is 416 observed a few kilometers on both sides of the section (Fig. 1). 417

418 5.2. The Inner High Folded Zone

The contact between the Thrust Zone and the HFZ consists of a highly deformed zone 10-20 m thick, characterized by a tectonic mélange of carbonates, basalts, ophiolitic breccia, volcano-sedimentary rocks and metamorphosed cherts. The main splay of the High Zagros Fault is NE-dipping (~45°), while the autochthonous Paleocene-Miocene Red Beds are dipping at 65-70° toward the NE along its footwall. These Red Beds are composed of pebbly sandstones, red shales and conglomerates, with several intercalations of limestones corresponding to the Oligocene Govanda Formation (Van Bellen et al., 1959). The Red Beds directly overlie Maastrichtian Aqra reef limestones with no apparent angular unconformity. The 100-150 m thick
Aqra limestones are dipping 40° to the NE and are conformable on Tanjero deposits in the
syncline NE of the Tanun anticline, while these limestones are directly deposited on Qamchuqa
limestones through an erosive contact on the crest of the anticline (Fig. 7). The Tanjero Fm.
showing thickness exceeding 1000 m in the growth syncline (Ahmed, 2013) thins dramatically
towards the crest of the Tanun anticline, and thus indicating its development during the
Maastrichtian epoch (Fig. 7c).

The Tanun and the Zozic anticlines are both characterized by NE-dipping thrust faults 433 cutting across the SW forelimbs (Fig. 7). These thrusts carry the Jurassic rocks to surface and put 434 them in contact with the Qamchuqa limestones SW of the Tanun anticline (Fig. 7f), and with the 435 Tanjero Fm. SW of the Zozic anticline. The relatively short wavelength of these anticlines and 436 437 the geometries observed at surface are inconsistent with a deep-rooted thrust, because of geometrical problems and a lack of space in the deeper part of the anticline. Thus, these thrusts 438 are proposed to branch into the Baluti intermediate detachment layer, while Triassic imbrications 439 are used at depth in order to balance these structures (Fig. 7). 440

The Handreen anticline with a length of about 50 km and a wavelength around 12 km is the largest fold intersected by the Erbil cross-section (Fig. 2). The shape of the Handreen anticline is sub cylindrical and shows a slight asymmetry with a steeper NE-dipping limb and a less inclined SW-dipping limb (Fig. 7). A thick isolated patch of reefal carbonates, corresponding to the Aqra-Bekhme formations, crops out along the crestal domain of the Handreen anticline grading to the Shiranish and Tanjero formations towards adjacent synclines (Fig. 7b). These changes in sedimentary facies and thus paleobathymetry indicate an early phase

448	of growth of the Handreen anticline during the latest Cretaceous as determined also in the
449	Amiran basin in Lurestan (Saura et al., 2012).
450	Towards the SW, the Korak and Makook anticlines are both characterized by outcropping
451	Jurassic units in their core along the strike of the line of the section (Fig. 2). The Korak anticline
452	shows a local NE-vergence whereas the Makook anticline is foreland verging (Fig. 7). Fold
453	asymmetry is believed to be related to thrust faults rooted in the Baluti intermediate detachment.
454	At depth, a multi-detachment geometry is proposed with fishtail thrusting as observed in the
455	large Shakrook anticline towards the SW (Fig. 7). This interpretation allows accommodation of
456	some shortening below the Baluti detachment along the cross-section.
457	
458	Figure 7.

459

460 5.3. The Outer High Folded Zone

461 The Outer HFZ is constituted by three large anticlines in which seismic lines and well462 data are available: Shakrook, Safeen and Bina Bawi anticlines from NE to SW (Fig. 5 and Fig.
463 7).

At surface, the Shakrook anticline presents an irregular geometry due to the disharmonic folding of the Early Cretaceous Qamchuqa unit (Fig. 7). The progressive thickness decrease of the competent Qamchuqa limestones in favor of the disharmonic Sarmord unit produced the modification of the mechanical stratigraphy and facilitated the activation of intermediate detachment levels in this area. This resulted in the development of typical rabbit ears in the limbs

of the Shakrook anticline (Fig. 3). The Shakrook-01 well (SHK-01 in Fig. 7) shows constant dip 469 of about 50° to the NE from top Jurassic to the Triassic Kurra Chine Fm., and a fault zone 470 duplicating the lowermost part of the Jurassic succession (Fig. 7). This steeply dipping limb is 471 situated in the central part of the anticline just below the rabbit ear observed at surface and thus 472 far away from the observed NE limb of the anticline at surface. Our interpretation suggests a NE-473 dipping thrust duplicating the Jurassic succession and a complex fishtail thrust system 474 475 interconnecting multiple detachment levels superposed in this part of the KRI Mesozoic basin from the evaporites of the Kurra Chine to the Chia Gara shales (Fig. 7). Fishtail thrust systems 476 involving several intermediate detachment levels is a common feature in multi-detachment 477 478 folding (e.g., Driehaus et al., 2014).

The Safeen anticline, with a length of about 50 km and wavelength of about 6 km, is 479 480 characterized by an extremely tight hinge at surface coinciding with the position of the lateral facies change between the competent Qamchuqa carbonates and the weaker Sarmord deeper 481 marly Formation (Fig. 7a). Dipmeter logs from the Safeen-01 well were used to construct the 482 geometry of the core of the Safeen anticline at depth (Fig. 7d). From 1000 m TVD/RT to 2100 m 483 TVD/RT, the well drilled through the Cretaceous Chia Gara Fm. and most of the Jurassic 484 succession. Along this interval, bedding changes from 25-40° toward NE, to sub-horizontal in 485 486 the upper part of the Sehkaniyan Fm., to 70-80° toward SE and finally to overturned in the lower part of the Sehkaniyan Fm. (Fig. 7d). In the next interval between 2100 m TVD/RT and 2500 m 487 TVD/RT, two main thrust faults bound an overturned domain of repeated Sehkaniyan Fm. (Fig. 488 7d). Finally, along the deeper 1800 m, the well drilled through the upper and middle Jurassic 489 succession, characterized by a dip domain with constant steep beds dipping to the SW. The core 490 of the Safeen anticline is thus constructed by a steep SW limb cut at high angle by a NE-verging 491

thrust fault probably rooted in the Baluti intermediate detachment level. In the deeper part of the 492 anticline, fishtails thrusting has been inferred to provide similar amounts of shortening than the 493 one determined for the units above the Baluti intermediate detachment (Fig. 7). Although the 494 trace of the Erbil cross-section is located away from the Safeen-01 well drilling position, we 495 accommodated the described Safeen anticline geometry in the study section. The geometry of the 496 adjacent syncline to the NE of the Safeen anticline is imaged at depth by seismic lines showing a 497 relatively constant thickness for the 300-400 m thick Maastrichtian Tanjero deposits but well-498 defined growth strata patterns for the 1500 m thick Paleocene-Early Eocene Kolosh Formation 499 (Fig. 7e). This suggests that folding of the Safeen and the Shakrook anticlines was active until 500 501 the Paleocene.

The Bina Bawi anticline is the frontalmost fold of the Outer HFZ (Fig. 6). The Bina Bawi 502 503 anticline shows a rounded geometry and NE-vergence due to its steeper forelimb dipping 55° to the NE, whereas the long and low 25°-SW dipping backlimb is combined with the flank of the 504 large monocline that separates the Outer HFZ from the LFZ in which the Kirkuk anticline is the 505 first cropping out fold (Fig. 7). The Bina Bawi anticline displays this typical whaleback 506 geometry when compared to the more complex fold geometries of Safeen and Shakrook because 507 of the higher competence of the thicker Early Cretaceous Qamchuqa carbonates. Subsurface data 508 509 (seismic lines and Bina Bawi-04 well) confirm the projection of the surface geometry of the anticline at depth (Fig. 7). The roughly constant thickness of the Paleocene-Early Eocene Kolosh 510 Fm. along the SW limb of the Bina Bawi anticline suggest that folding of this anticline postdated 511 Kolosh deposition. To the NE, however, the Safeen and Shakrook were clearly active during the 512 Kolosh deposition as indicated by the mutual growth syncline. The syn-Kolosh growth of the 513 Bina Bawi anticline is not possible to identify with the existing data set and thus the front of 514

deformation linked to the oceanic obduction was probably located in the Safeen anticline but notfurther SW.

517 5.4. The Low Folded Zone

Thick Neogene and Quaternary syntectonic sedimentary successions corresponding to the Fars and Bakhtiari formations fill the LFZ. These deposits progressively increase their thickness towards the NE reaching a maximum preserved thickness of 3500 m in the large syncline between the Bina Bawi anticline and the Kirkuk anticline (Fig. 6). This sedimentary succession corresponds to classical molasse sediments that are characterized by upward coarsening and thickening packages.

The underlying syntectonic sediments corresponding to the Late Cretaceous-Eocene 524 525 proto-foreland basin are characterized by their progressive thinning towards the SW. The clastic and deep-water deposits of the Kolosh Fm. pass laterally to the marly facies of the Aaliji Fm. in 526 the region of Kirkuk, while the clastic sediments of the Tanjero Fm. pass laterally to the marly 527 carbonates of the Shiranish Fm. to the southwest of the Bina Bawi anticline showing the flexural 528 propagation of the foreland from latest Cretaceous to Eocene (Fig. 6). This progradation is 529 530 observed in the seismic lines by well-imaged oblique reflectors dipping to the SW within the siliciclastic Kolosh Formation below the Sinjar carbonates (Fig. 7). 531

The Erbil cross-section intersects 4 anticlines in the LFZ that from NE to SW are: Kirkuk, Qarah Chauq, Khanuqah and Makhul (Fig. 6). The Kirkuk anticline is asymmetric with a short and steeper forelimb dipping 25-30° to the SW and a long and less inclined backlimb dipping 10° to the NE. Towards the foreland, the slightly SW-verging Qarah Chauq anticline shows a higher culmination as a result of its steeper limbs (Fig. 6). Both Kirkuk and Qarah 537 Chauq anticlines are characterized by cores showing fishtail thrust geometry connecting the Beduh-Mirga Mir basal detachment with higher intermediate detachments as observed in good-538 quality seismic lines. This structural style for the core of the anticlines has been used to construct 539 the structure of the core of some of the anticlines in the HFZ. The Khanuqah and Makhul 540 anticlines, in the front of the deformed foreland, are only constrained by data from the geological 541 map and simple detachment folding above the Beduh-Mirga Mir basal detachment is applied 542 543 (Fig. 6). In this region of the KRI, the Lower Fars formation is not evaporitic or is too thin to be an efficient detachment level, while this stratigraphic level strongly controlled the deformation 544 style in the SE region of KRI (Koshnaw et al., 2017) as well as in Iran (e.g., Sherkati et al., 545 546 2005). To the northeast of the Kirkuk anticline, short wavelength folding is identified in the Jurassic and Triassic successions, which are completely decoupled from the overlying 547 548 sedimentary pile by an intermediate detachment layer probably corresponding to the Jurassic 549 Alan Formation grading from anhydrite in the HFZ to salt in the Kirkuk Area (Fig. 6).

Although Neogene syntectonic patterns have not been observed in the data sets along the 550 Erbil cross-section, seismic data crossing the Kirkuk and Pulkhana thrust faults situated 80km SE 551 of the section line (Fig. 2) show typical growth strata geometries (Fig. 8). In the footwall of the 552 Pulkhana thrust, the Fars deposition seems pre-thrusting whereas the strong reduction of 553 554 thickness of the Bakhtiari Formation close to the thrust indicate its syn-sedimentary activity (Fig. 8). To the NE, the seismic line shows older growth strata in the footwall of the Kirkuk thrust and 555 thus indicating that the (Pliocene?) Kirkuk anticline occurred before the onset of growth in the 556 Pulkhana anticline (Pleistocene?) (Fig. 9). However, both anticlines were later thrusted and 557 transported to the SW on top of the Kirkuk and Pulkhana emerging thrust faults (Fig. 8). 558

559

560 **Figure 8**.

561

562 6. Evolution of the Central Kurdistan Region of Iraq Fold-and-Thrust Belt: Forward 563 modeling

The aim of the kinematic forward model is to validate the presented balanced and restored cross-sections using the sequence of deformation constrained by syntectonic deposits and crosscutting relationships. The restored cross-section is used as the initial set up and the balanced cross-section as the target. In addition, the kinematic forward model includes sedimentation and flexure in the foreland domain, while 9 new vitrinite reflectance data are used to determine more accurate amounts of erosion and uplift in the HFZ domain.

570 6.1. Modeling procedure

Three kinematic algorithms were used in Midland Valley 2DMove software during the 571 construction of the forward kinematic model: detachment fold, fault-bend fold and vertical shear. 572 The detachment fold algorithm was used to deform the Mesozoic sedimentary cover above the 573 574 Lower Triassic basal detachment level. The fault-bend fold algorithm was used to simulate (i) the accretion of tectonic slices above the Arabian Margin, (ii) the crustal-scale thrusting, and (iii) 575 the reactivation of the detachment folds initiated during the obduction tectonic event. The 576 vertical shear algorithm allowed reproduction of the flexure of the foreland basin using time lines 577 assuming a sub-horizontal deposition (Fig. 6c). 578

579 The restored cross-section illustrating the Late Cretaceous configuration of the Arabian 580 margin is used as a starting point for a 2D kinematic model showing the evolution of the Zagros 581 Fold-and-Thrust Belt along the Erbil cross-section up to present configuration (Fig. 6c). The successive stages of this evolution are constrained by syntectonic depositional patterns, flexural 582 estimations and shortening amounts determined for the four selected evolution stages. For each 583 main stage, we firstly modeled the stacking of tectonic slices above the Arabian Margin and 584 crustal-scale thrusting (fault-bend-fold method). Secondly, we determined the deformation in the 585 cover (detachment folding method), and finally we included the flexure (vertical shear method). 586 587 Although we only describe 4 main stages (Fig. 9 and Fig. 10), we constructed a total of 33 steps. The deformation in the marginal domain of the Arabian Plate, the emplacement of the 588 radiolaritic and ophiolitic slices and the accretion of the Walash-Naopurdan accretionary 589 590 complex have also been tentatively modeled to include them in the tectonic history of the Zagros Belt in KRI. Nevertheless, the reconstruction of the inner part of the Zagros Belt is not as 591 592 accurate as the HFZ and the LFZ.

The calibration of the amount of erosion throughout the HFZ is based on nine reflectance vitrinite points obtained from samples collected close to the Erbil cross-section (Fig. 2). The vitrinite reflectance values range from 0.55 to 1.51% progressively decreasing towards the top of the succession (Table 1). The erosion has been estimated using the general relation between depth of burial, vitrinite reflectance and geothermal gradient proposed by Suggate (1998). The depth of burial has been calculated for two geothermal gradients of 25°/km and 30°/km and the results are summarized in the Table 1.

600

601 **Table 1.**

602

603 6.2. Modeling results

The initial model reflects the geometry of the Arabian margin during pre-Campanian time not showing syntectonic deposits (Fig. 9a). To model the Late Cretaceous obduction, the marginal domain of the Arabian Plate and the Neo-Tethys oceanic crust are also represented using crustal thicknesses and paleobathymetry values used in Vergés et al. (2011b) in the Lurestan Region of Iran (Fig. 9a).

Step A, after 11 intermediate steps, reconstructs the geometry of the obduction-related 609 foreland basin along the Erbil transect after the deposition of the Tanjero and Agra sedimentary 610 successions at the Cretaceous-Tertiary boundary (Fig. 9b and Fig. 10a). During the Campanian 611 and the Maastrichtian, the obduction of ophiolitic rocks above the Arabian Margin resulted in the 612 development of the Tanjero flexural Basin occupying the present HFZ with a width of about 75 613 km (Fig. 9b). The Tanjero flysch succession was sourced from the ophiolitic and radiolaritic 614 thrust sheets as discussed in Homke et al. (2009) and Saura et al. (2011). In the external part of 615 616 the basin, the Tanjero flysch passes gradually to the Shiranish marls and limestones when far from the clastic influence (Fig. 9b). 617

Synchronous folding of the Mesozoic sedimentary cover above the Beduh-Mirga Mir basal detachment was modeled using detachment folding method (Fig. 9b and Fig. 10a). In this time step, the shortening is accommodated by 5 anticlines (Tanun, Zozic, Handreen, Korak and Makook) and is estimated around 4 km. Detachment folding was associated with growth strata patterns in the synclines and Aqra-Bekhme reefal carbonates growing on the crestal domains of some anticlines as described in the Lurestan by Saura et al. (2012). The deformation front at this time was most probably situated south of the Makook anticline (Fig. 9b and Fig. 10a).

Step B, after 5 additional steps, illustrates the geometry of the Arabian margin during the 625 Late Eocene stage after the deposition of the Pilaspi shallow water carbonates, which extend 626 along the entire Tanjero-Kolosh flexural basin, marking the near end of the obduction processes 627 (Fig. 9c and Fig. 10b). During the Paleocene and the Eocene, the ophiolitic thrust sheets 628 advanced towards the foreland resulting in the propagation of the flexure as well as the 629 deformation as documented in Barrier and Vrielynck (2008) and Saura et al. (2011). The flexural 630 631 foredeep filled up by the thick prograding clastic Kolosh Formation grading from shelf to deepwater facies associated to well-imaged SW-dipping clinoforms corresponding to the Sinjar 632 Formation (Fig. 7). Coeval shortening to Paleocene-Eocene Kolosh deposition produced regional 633 634 uplift of the Inner HFZ above a NE-dipping crustal-scale low-angle thrusting (Fig. 9c and Fig. 10b). We propose that the deposition of Paleocene-Eocene Red Beds in the Inner HFZ is the 635 636 sedimentary record of this thick-skinned thrusting. In this step B, the Kolosh foredeep extended 637 over the present Kirkuk anticline (Agrawi et al., 2010) showing a width around 100 km. In the external part of the basin, further to the southeast, the Kolosh Formation passes to the more 638 carbonated facies of the Aaliji Formation (Fig. 9c). The 1.5 km of shortening accommodated 639 along the crustal-scale thrust below the Inner HFZ was transferred to the sedimentary cover 640 along the Beduh-Mirga Mir basal detachment level allowing the development of the Shakrook 641 and Safeen anticlines as proved by growth strata in the Kolosh Formation (Fig. 7e). Then the 642 643 basin was sealed by a shallowing upwards depositional sequence ending with the terrestrial Gercus Formation and shallow marine carbonates of the Pilaspi Formation. At Late Eocene time, 644 the deformation front migrated to the front of the Safeen anticline and the amount of shortening 645 in the sedimentary cover is of about 5 km. 646

Step C, after 7 more intermediate modeling steps, corresponds to the Arabian margin at 647 the Miocene-Pliocene transition when continental collision between Arabia and Sanandaj-Sirjan 648 was already active (Fig. 9d and Fig. 10c). The final closure of the Neo-Tethys was accompanied 649 by the final accretion and emplacement of the Walash-Naopurdan accretionary complex above 650 both the Arabian Margin and the allochthonous ophiolite complex. The onset of the accretion-651 collision phase was initiated during the earliest middle Miocene (~18 Ma) contemporaneously 652 with the deposition of the Lower Fars Formation (Koshnaw et al., 2017). Deformation related to 653 this tectonic event was superimposed on the pre-existing obduction belt with the reactivation of 654 crustal units below the Thrust Zone and the Inner HFZ. Shortening accommodated along the 655 656 low-angle crustal-scale thrusts was transferred to the sedimentary cover tightening most of the pre-existing anticlines and thrusting them (Fig. 9d and Fig. 10c). Shortening in the hinterland 657 reactivated the previously emplaced ophiolitic thrust sheets producing large out-of-sequence 658 659 thrusting that mask the sequence of thrusting as indicated in Ali et al. (2012, 2014). Significant uplift of the Inner HFZ triggered erosion and deposition of relatively thin Miocene Red Bed 660 series. The deformation front is situated southwest of the Makook anticline, indicating that the 661 Safeen and Shakrook anticlines were not yet reactivated (Fig. 9d). 662

663 Step D, after 9 additional modeling steps, corresponds to the present-day geometry of the 664 Arabian margin (Fig. 9e and Fig. 10d). From Pliocene to present, the deformation propagated 665 towards the SW with the reactivation of the basement thrust beneath the Inner HFZ and then the 666 displacement of a new basement thrust sheet beneath the Outer HFZ producing the growth of the 667 Mountain Front Flexure. In response to the thick-skinned tectonics, shortening was transferred to 668 the sedimentary cover and the Safeen and Shakrook anticlines were tightened and thrusted, while 669 new folds grew in the LFZ: Kirkuk, Qarah Chauq, Khanuqah and Makhul anticlines (Fig. 9e).

670	Shortening also developed the NE verging Bina Bawi anticline at the frontal part of the HFZ.
671	The large amplification of the HFZ above the thick-skinned basement thrust imbrication
672	triggered the SW migration of the foreland basin with its main sedimentary depocentre between
673	the Bina Bawi and the Kirkuk anticlines as occurred in the Lurestan during the Fars deposition
674	(e.g., Vergés and Casciello, 2007). The amount of erosion predicted by this kinematic model in
675	step D (light colors above topographic line in Fig. 10d) is compared with vitrinite reflectance
676	data (Fig. 10d). For a high geothermal gradient of 30°/km, estimated erosion is 3 km at the
677	frontal part whereas it is about 5 km in the Inner HFZ (Fig. 10d). Using a lower geothermal
678	gradient of 25°/km, erosion increases up to 4 and 6 km, respectively.
679	
680	Figure 9.
681	
(02	
682	Figure 10.
683	
684	6.3. Modeling validity
685	The final step of the forward modeling (Fig. 9e) shows geometry close to the Erbil
085	
686	balanced cross-section (Fig. 6). Detailed geometries of some structures are sometimes
687	significantly different, but this comes from the difficulties to reproduce complex structures with
688	simple algorithms. For example, it is complicated to model with the Move software multi-
689	detachment folds, or deep structures involving the ductile lower crust below the Thrust Zone.

Some geometric parameters of these two models can be quantitatively compared. The 690 geometric and kinematic models show similar widths of the HFZ (71 km), and of the 691 Tanjero/Kolosh proto-foreland Basin (112 and 119 km respectively), while the width of the 692 Thrust Zone is overestimated in the kinematic model (66 km versus 32 km). The maximum depth 693 of the proto-foreland basin is 2.3 km in the geometric model and 3.4 km in the kinematic model. 694 This strong difference can be explained because compaction and paleobathymetry have not been 695 696 taken into account for flexure estimation (see section 6.1). On the other hand, the maximum depth of the Mesopotamian Basin is very similar in both models (3.4 km and 3.2 km). The 697 geometric and kinematic models also present similar maximum crustal thicknesses below the 698 699 Thrust Zone (46 km and 44 km respectively).

In addition, the final step of the kinematic model is relatively consistent with vitrinite reflectance data (Fig. 10d). In the Outer HFZ, the model fits perfectly with vitrinite reflectance data for a geothermal gradient of 25-30°/km. On the other hand, in the Inner part of the HFZ, the model underestimated the amount of erosion of around 1 km (Fig. 10d), but this could be explained by an increase of the geothermal gradient toward the hinterland or an underestimation of the growth-strata thicknesses in our structural model.

Finally, the kinematic model proposed in this study respects the sedimentary history of the flexural basins, their geometry, the timing of the deformation and the amount of shortening estimated from the crustal balanced and restored sections described previously. This confirms the geometrical viability of the balanced section.

710 7. Discussion

711 7.1. Cover folding style

The Zagros Fold-and-Trust Belt displays strong differences of structural style from the 712 Kirkuk embayment to the Fars arc, which are closely related to the changes in the mechanical 713 behavior of the sedimentary pile (e.g., Bahroudi and Koyi, 2003; Sepehr and Cosgrove, 2004; 714 Sherkati et al., 2006; Casciello et al., 2009; among others). Whereas the lower Cambrian-715 Ediacaran Hormuz salt is widely accepted as the basal detachment level in the Fars arc in Iran, 716 no consensus exists in the Lurestan arc and Dezful embayment as well as in the Kirkuk 717 718 embayment. In the Lurestan arc, the presence of the Hormuz salt is not proven but some authors suggested that geometry and distribution of large folds indicate detachment folds above a weak 719 level located near or at the base of the cover (e.g., Vergés et al., 2011a). In KRI, some authors 720 721 proposed the occurrence of a main detachment possibly in the Ordovician and Silurian shales (de Vera et al., 2009), the Carboniferous Ora shales (Hayward, 2014), or other undetermined levels 722 in the Paleozoic succession (Csontos et al., 2012; Hayward, 2014; Hinsch and Bretis, 2015), 723 724 while others used the lower Triassic units (Awdal et al. 2013; Hayward, 2014). The lower Triassic Beduh-Mirga Mir layer most probably constitutes the main detachment level in the KRI 725 belt fitting the surface and subsurface structural data and cross-section construction presented in 726 this study. Fold wavelengths in the Fars and the KRI regions show distinct distributions with 727 median values of 15.8 km (Mouthereau et al., 2007) and 7.4 km (this study), respectively (Fig. 728 11). This simple geometric analysis confirms that the basal detachment is shallower in the KRI 729 730 Belt than in the Fars region.

Fold mechanism in the KRI Fold-and-Thrust Belt has been variably interpreted as faultrelated folding (de Vera et al., 2009; Awdal et al., 2013), detachment folding (Frehner et al.,
2012; Hayward, 2014), fault-bend folding (Hinsch and Bretis, 2015), fold related to normal fault
positive inversion (Csontos et al., 2012; Al-Kubaisi, 2014), or a combination of these

mechanisms (Wrobel-Daveau, 2011; Hayward, 2014; Zebari and Burberry, 2015). According to 735 the mechanical stratigraphy and the Erbil regional balanced cross-section constructed in this 736 study, we propose that the KRI Fold-and-Thrust Belt is mainly composed by multi-detachment 737 folds detached. Indeed, the style of folding in the KRI Fold-and-Thrust Belt is characterized by 738 regularly spaced anticlines of similar amplitude and the lack of significant thrusts at surface 739 except near the High Zagros Fault (e.g., Tanun and Zozic anticlines) and where basement 740 741 faulting has been recognized (e.g., Makook anticline). The anticlines are commonly symmetrical and show a fairly simple geometry, which is typical of box-folds. These characteristics indicate 742 that most anticlines are detachment folds rather than fault propagation or fault bend folds. 743

744

745 Figure 11.

746

Surface and sub-surface data indicate that the two most efficient intermediate detachment 747 levels are the uppermost Triassic Baluti shales and the Lower Cretaceous Chia Gara shales 748 (Sapin et al., 2017). Increasing fold tightening modified earlier detachment folds to faulted-749 750 detachment folds, like Makook, Zozic and Tanun anticlines (Fig. 7). The intermediate detachment levels in the core of the anticlines are responsible for the increase of the structural 751 complexity, which is not always easy to solve by seismic interpretation, especially if anticline 752 limbs are steeper, augmenting the difficulty for exploring oil and gas creating the following 753 complications: (i) lateral shift of the anticline crests with depth, (ii) tight internal anticline with 754 narrower crestal domain, and (iii) fishtails and/or duplexes. 755

757 7.2. Basement structural style

The Mountain Front Flexure (MFF in Fig. 1) is a key structural step separating the 758 uplifted anticlines of the HFZ from the less-deformed and still buried LFZ (e.g., Berberian, 1995; 759 Saura et al., 2015). In KRI, from the MFF, the basal detachment level raises across two structural 760 761 and topographic steps (Fig. 12). The Outer structural step is located at the front of the HFZ corresponding to the MFF. The structural relief increases about 3.5 km between the foreland and 762 the outer HFZ whereas the topography increases about 800 m in 20 km across dip (the 763 intermediate step on the Fig. 12a). From the Bina Bawi anticline to the Shakrook anticline, the 764 structural relief is fairly constant along 30 km as determined by the position of the hinges of the 765 766 synclines. The inner structural step is situated below the Makook anticline corresponding to the boundary between the Inner and the Outer HFZ. The structural relief increase is 2 km with a 767 parallel topographic rise of about 600 m in less than 5 km of horizontal distance (Fig. 12a). 768 769 Finally, from the Makook anticline to the High Zagros Fault, the structural relief is subhorizontal along 25 km. 770

Several mechanisms have been proposed to explain this major uplift and to reconcile at
best the present geometry of the structural steps and the amount of shortening calculated for the
folded sedimentary cover: (i) duplex in the Paleozoic cover (Hayward, 2014; Hinsch and Bretis,
2015), (ii) crustal-scale blind newly-formed thrusts (de Vera et al., 2009), and (iii) blind thrusts
that possibly inverted earlier normal faults (Csontos et al., 2012).

Duplex structures of Paleozoic age in the core of the anticlines could explain the rise in
 regional elevation across the MFF by thin-skinned structural thickening. However, this model

causes a strong imbalance of shortening in the section between the lower Paleozoic unit and the 778 upper folded sedimentary cover. Hinsch and Bretis (2015) justified this inconsistency by 779 deformation transfer outside of the balanced section through shallower detachment levels, but the 780 amount of deformation that has to be transferred toward the LFZ is estimated by Hinsch and 781 Bretis (2015) around 16 km while the amount of shortening calculated in this study for the LFZ 782 does not exceed 3km. In addition, this duplex model can't explain the characteristic width of the 783 structural steps which suggests rather thick-skinned deformation, as proved by deep seismicity 784 below the HFZ (Berberian, 1995; Maggi et al., 2000; Utkucu, 2017; Tavani et al., 2018). 785

In order to reproduce the present geometry of these structural steps (uplift and width), we 786 performed some 2D kinematic forward models (2DMove [©]) of the deep structures. The main 787 factor controlling the morphology of the uplifted domains is the overall geometry of the thrust at 788 789 depth (geometry, dip and depth of flattening of the thrust plane): low-angle thrust will generate wide structural step and low upflit, while inverted high-angle normal faults will generate narrow 790 structural step and high uplift. The best geometrical fit to reproduce these two wide structural 791 steps below the Outer and the Inner HFZ consists of two crustal low-angle (15-30°) blind thrusts 792 rooted at the brittle/ductile transition (25-28 km) and connected with the Beduh-Mirga Mir basal 793 detachment level using foreland sequence of thrust emplacement as was already modelled in the 794 795 Lurestan region by Saura et al. (2015) (Fig. 12). Each basement blind thrust has a displacement of about 10 km. The first thrust below the Inner structural step is modelled with a complex 796 frontal geometry characterized by two thrust splays showing 6 and 4 km of displacement. The 797 blind thrust below the Outer structural step shows a hanging wall characterized by a low angle 798 monocline dipping towards the foreland where a thick syntectonic sedimentary succession of the 799 Fars Group is exposed (Fig. 12). The 13th November 2017 earthquake of Mw 7.3 rupturing near 800

the Iran-Iraq border at a depth of about 20 km above a fault plane dipping 16° to the NE (Utkucu,
2017; Tavani et al., 2018), perfectly fits with the geometry of the basement thrust system
proposed in this study (see location of seismic event in map Fig. 1 and in the cross-section in Fig.
12).

Finally, we believe that low-angle crustal blind thrusting is the principal mechanism behind the structural steps in the HFZ. However, this does not rule out the possibility of partially inverted and short cutting normal faults below the structural steps, but it is not our preferred scenario because (i) inversion of high-angle normal faults would generate narrower structural steps, and (ii) Permo-Triassic graben have never been evidenced in the KRI, on the field or on seismic.

811

812 Figure 12.

813

814 7.3. The early evolution of the Zagros Belt during Late Cretaceous period

In response to the obduction of the ophiolite on the northeastern margin of the Arabian Plate during the Campanian and Maastrichtian stages, flexural basins developed all along the Zagros belt from SE Turkey to Oman. The Tanjero-Kolosh foreland Basin corresponds to the lateral continuity of the well-known Amiran Basin in the Lurestan Province (e.g., Homke et al., 2009; Saura et al., 2011). The infill of this early foreland basin consists of a thick mixed siliciclastic-carbonate sedimentary succession composed by several formations in the KRI that are equivalent to the Lurestan ones: Tanjero and Kolosh Fm. (Amiran Fm.); Aqra, Bekhme and

Sinjar Fm. (Taleh Zang Fm.); Gercüs Fm. (Kashkan Fm.); and Pilaspi Fm. (Asmari-Shahbazan 822 Fm.). The reconstruction of the architecture and evolution of the Amiran Basin mainly based on 823 chronostratigraphic data, revealed a diachronous infilling related to the progressive propagation 824 of the foreland basin to the SW (Homke et al., 2009; Saura et al., 2011). This evolution is very 825 similar to the kinematic model proposed in this study for the Tanjero-Kolosh foreland Basin. 826 Indeed, we observed the same southwestward propagation of the basin flexure from the 827 Campanian-Maastrichtian clastic Tanjero Fm. to the Paleocene-Eocene Kolosh-Gercus 828 succession. The widths of the Tanjero-Kolosh and Amiran proto-foreland basins are also very 829 close, with values around 120-125 km in the Kirkuk embayment (this study) and 135 km in the 830 831 Lurestan arc (Homke et al., 2009; Saura et al., 2011). The proto-foreland basin changed along the strike with sedimentary thicknesses exceeding 2.3 km in the Central Kurdistan (this study) and 832 833 decreasing southeastward with values around 1.5 km in the Lurestan (Homke et al., 2009; Saura 834 et al., 2011). To the Northwest, the sedimentary thicknesses rapidly decrease and the sedimentation is characterized by the deposition of thick reef limestones of the Bekhme and Aqra 835 Formations revealing that flexure is insignificant in the Northern part of KRI and is probably 836 shifted northward in Turkey. 837

Several studies in the Lurestan domain show that folding initiated during the obduction stage and coeval development of the flexural basin (Homke et al., 2009; Piryaei et al., 2010; Saura et al. 2011; Farahpour and Hessami, 2012). Based on syntectonic sediments, Farahpour and Hessami (2012) demonstrate that a growth pattern involving Cretaceous units was recorded over the entire Zagros belt in Iran, with onset of folding since the Late Aptian in some areas. In the Amiran Basin, Saura et al. (2011) observed the earliest evidence for fold growth in the Amiran Fm. indicating at least a Maastrichtian age for the initiation of folding. In this study, we presented the first field and seismic evidences of early folding in KRI during the development of the Tanjero-Kolosh foreland basin. In addition, the presence of thick isolated Aqra-Bekhme patch reefs on top of several anticlines indicates a fold-growth control on carbonate distribution as proposed by Saura et al. (2012). These authors used stratigraphic numerical modeling approach and show that shallow bathymetries on top of growing folds enhance carbonate production and these authors proposed that build-ups on top of anticlines record its growth and can be used as a dating method.

The onset of the main Zagros deformation event related to the collision between the 852 Arabian and Iranian blocks is early Miocene and is characterized by the accretion of the 853 Sanandaj-Sirjan Zone above the Arabian margin and the development of the Mesopotamian 854 foreland basin. Deformation related to this tectonic phase is characterized by a combination of 855 856 thin- and thick-skinned tectonics (e.g., Molinaro et al., 2005; Mouthereau et al., 2007; Vergés et al., 2011b; Saura et al., 2015) that reactivated the Late Cretaceous-Paleogene obduction belt. 857 Folding propagated toward the foreland (e.g., Wrobel-Daveau et al., 2010; Lawa et al., 2013) in 858 response to the in-sequence involvement of crustal units beneath the HFZ. Displacement along 859 basement crustal-scale thrusts was transferred to the sedimentary cover reactivating and 860 tightening most of the pre-existing anticlines and developing new ones. As a consequence, the 861 kinematic model proposed in this study where each step of crustal thrusting (i.e. thick-skinned) is 862 followed by folding and minor thrusting of a part of the sedimentary cover (thin-skinned), allows 863 to have a satisfactory balancing of the amount of shortening between thick- and thin-skinned 864 deformation. 865

866 8. Conclusions

A new geological map of the Kurdistan Region of Iraq (KRI) is presented using the integration of fieldwork, remote sensing, and compilation of previous maps to improve the tectono-stratigraphic framework of the study region. The map integrates the lateral facies changes for the Lower Cretaceous Balambo basin and for the Late Cretaceous-Paleogene Tanjero-Kolosh foreland basin. These lateral changes of facies influenced the variations of the mechanical behavior of the depositional units and the changes in folding style.

We present a revisited mechanical stratigraphy of the Central KRI characterized by the Early Triassic Beduh-Mirga Mir formations as the basal detachment level, while the underlying Paleozoic rocks are considered mechanically linked with the crystalline basement. The Late Triassic Kurra Chine anhydritic level, the latest Triassic Baluti Fm., and the earliest Cretaceous Chia Gara Fm. are the main intermediate detachment levels in the up to 4.5 km thick Mesozoic sedimentary succession. This makes a significant change with respect to Lurestan in Iran where the basal detachment is located within the basement-cover interface.

Balanced and restored 200 km long cross-sections through Central KRI Fold-and-Thrust Belt, from the Sanandaj-Sirjan to the undeformed Mesopotamian foreland, characterized detachment folding style above the Lower Triassic ductile layer combined by an internal multidetachment system that induced complex disharmonic folding at different scales. The topographic and structural steps situated below the HFZ are triggered by a low-angle set of basement faults rooted at around 25 km of depth as indicated by recent large Mw 7.3 magnitude earthquake.

887 The comparison between the balanced and restored cross-sections yielded 19 km of total
 888 shortening in the sedimentary cover from the High Zagros Fault to the undeformed

Mesopotamian foreland basin: 5 km of those were synchronous of the Late Cretaceous-Early
Eocene obduction stage and 14 km were attributed to the Early Miocene continental collision
phase.

Late Cretaceous and Paleocene growth strata were widely determined along the trace of the Erbil cross-section constraining the time of folding from Late Cretaceous to Pliocene and to estimate the evolution of the shortening and the advance of the deformation front.

Forward modeling results performed in this study kinematically validate the Erbil
regional balanced cross-section proposed in this study using a sequence of deformation
constrained by syn-tectonic sediments and cross-cutting relationships. Deformation of the Zagros
belt is characterized by a combination of thin- and thick-skinned tectonics that reactivated the
Late Cretaceous-Paleogene obduction belt. In addition, this forward model was constrained by 9
new vitrinite reflectance samples in order to determine maximum burial thicknesses that reach 46 km in the HFZ.

902 Acknowledgments

This study is a contribution of the Group of Dynamics of the Lithosphere (GDL) within 903 the frame of a collaborative research project with Total S.A. and TEPKRI. We thank Total S.A. 904 for permission to publish this work. The authors would like to thank the research teams of 905 Sulaimaniya University (Dr. S.H. Ahmed, Dr. S.H.S. Hassan, Dr. I.M.J. Mohialdeen, Dr. F.A. 906 907 Ameen, Dr. D.H.M. Ameen, Dr. I.M. Ghafor, Dr. F.M. Qader, Dr. A.K.S. Bety, Dr. D.F. Hamamin, Dr. Amanj and Dr. G.A. Hamasur), Dohuk University (Mr. H.S. Shaban and Dr. N.T. 908 Shamoun) and Geological Survey of Sulaimaniya (Dr. N.M. Kadir and Dr. S.F. Ahmad) who 909 helped us greatly in our field campaigns with their knowledgeable advice and enthusiasm. We 910

- also are grateful to the Kurdistan Region of Iraq Ministry of Resources for their authorization to
- 912 publish this paper. A special thanks to the TEPKRI affiliate general manager, B. Sudreau, its
- 913 exploration manager, B. Chevallier and its security team, G. Drouet and G. Rouanet, who
- allowed us to carry out our field campaigns. Additional support from ALPIMED (PIE-CSIC-

915 201530E082) and SUBTETIS (PIE-CSIC-201830E039) projects.

916 **References**

- 917 Alavi, M., 2004. Regional stratigraphy of the Zagros fold-thrust belt of Iran and its proforeland
- 918 evolution. American Journal of Science, 304(1), 1-20. doi: 10.2475/ajs.304.1.1
- Alavi, M., 2007. Structures of the Zagros fold-thrust belt in Iran. American Journal of
- 920 Science, 307(9), 1064-1095. doi: 10.2475/09.2007.02
- Ali, S.A., Buckman, S., Aswad, K.J., Jones, B.G., Ismail, S.A., and Nutman, A.P., 2012.
- 922 Recognition of Late Cretaceous Hasanbag ophiolite-arc rocks in the Kurdistan Region of the
- ⁹²³ Iraqi Zagros suture zone: a missing link in the paleogeography of the closing Neotethys Ocean.
- 924 Lithosphere 4(5), 395-410. doi: 10.13140/2.1.3991.3769
- Ali, S.A., Mohajjel, M., Aswad, K., Ismail, S., Buckman, S., and Jones, B., 2014. Tectono-
- stratigraphy and general structure of the northwestern Zagros collision zone across the Iraq-Iran
- border. Journal of Environment and Earth Science 4(4), 92-110. doi: 10.3997/2214-
- 928 4609.20143580
- Al-Kubaisi, M.S., 2014. Faulted anticlines (desert roses) and linear slope deposits in Northwest
- 930 Iraq: analysis of some morphotectonic features. Arabian Journal of Geosciences, 7(3), 1001-
- 931 1015. doi: 10.1007/s12517-013-0857-x
- Ahmed, S.H., 2013. Tectonostratigraphic evolution of the northeastern Arabian Plate in
- 933 Kurdistan since the Jurassic. PhD thesis (467 pp.), Paris 6.

- Aqrawi, A.A.M., Goff, J.C., Horbury, A.D., and Sadooni, F.N., 2010. The Petroleum Geology of
 Iraq (424 pp.). Scientific Press, Beaconsfield, UK.
- Awdal, A.H., Braathen, A., Wennberg, O.P., and Sherwani, G.H., 2013. The characteristics of
- 937 fracture networks in the Shiranish formation of the Bina Bawi Anticline; comparison with the
- ⁹³⁸ Taq Taq field, zagros, Kurdistan, NE Iraq. Petroleum Geoscience, 19(2), 139-155. doi:
- 939 10.1144/petgeo2012-036
- Awdal, A.H., Healy, D., and Alsop, G.I., 2016. Fracture patterns and petrophysical properties of
- 941 carbonates undergoing regional folding: A case study from Kurdistan, N Iraq. Marine and
- 942 Petroleum Geology, 71, 149-167. doi: 10.1016/j.marpetgeo.2015.12.017.
- Bahroudi, A., and Koyi, H.A., 2003. Effect of spatial distribution of Hormuz salt on deformation
- style in the Zagros fold and thrust belt: an analogue modelling approach. Journal of the
- 945 Geological Society, 160(5), 719-733. doi: 10.1144/0016-764902-135
- Barrier, E., and Vrielynck, B., 2008. Palaeotectonic map of the Middle East, Atlas of 14 maps,
- 947 tectonosedimentary-palinspastic maps from Late Norian to Pliocene. Commission for the
- 948 Geologic Map of the World (CCMW, CCGM), Paris, France.
- 949 Berberian, M., 1995. Master "blind" thrust faults hidden under the Zagros folds: active basement
- tectonics and surface morphotectonics. Tectonophysics 241(3), 193-224. doi: 10.1016/0040-
- 951 1951(94)00185-C
- Blanc, E.P., Allen, M.B., Inger, S., and Hassani, H., 2003. Structural styles in the Zagros simple
- folded zone, Iran. Journal of the Geological Society, 160(3), 401-412. doi: 10.1144/0016-
- 954 764902-110

- 955 Bretis, B., Bartl, N., and Grasemann, B., 2011. Lateral fold growth and linkage in the Zagros fold
- and thrust belt (Kurdistan, NE Iraq). Basin Research, 23(6), 615-630. doi: 10.1111/j.1365-
- 957 2117.2011.00506.x
- 958 Burtscher, A., Frehner, M., and Grasemann, B., 2012. Tectonic geomorphological investigations
- of antiforms using differential geometry: Permam anticline, northern Iraq. AAPG bulletin, 96(2),
- 960 301-314. doi: 10.1306/06141110204
- 961 Casciello, E., Vergés, J., Saura, E., Casini, G., Fernández, N., Blanc, E., et al., 2009. Fold
- 962 patterns and multilayer rheology of the Lurestan Province, Zagros simply folded belt (Iran).
- 963 Journal of the Geological Society, 166(5), 947-959. doi: 10.1144/0016-76492008-138
- 964 Chalabi, A., Gagala, L., Vergés, J., Keller, P., and Bang, N., 2010. Structure of Zagros Simply
- Folded Zone. In 72nd EAGE Conference and Exhibition incorporating SPE EUROPEC 2010,
 Barcelona, 33.
- 967 Csontos, L., Sasvári, Á., Pocsai, T., Kósa, L., Salae, A.T., and Ali, A., 2012. Structural evolution
- 968 of the northwestern Zagros, Kurdistan Region, Iraq: Implications on oil migration. GeoArabia,
- 969 17(2), 81-116.
- De Vera, J., Gines, J., Oehlers, M., McClay, K., and Doski, J., 2009. Structure of the Zagros fold
- and thrust belt in the Kurdistan Region, northern Iraq. Trabajos de geología, 29(29), 213-217.
- 972 Dewey, J.F., PITMAN III, W.C., Ryan, W.B., and Bonnin, J., 1973. Plate tectonics and the
- evolution of the Alpine system. Geological society of America bulletin, 84(10), 3137-3180. doi:
- 974 10.1130/0016-7606(1973)84<3137:PTATEO>2.0.CO;2
- 975 Driehaus, L., Nalpas, T., and Ballard, J.F., 2014. Interaction between deformation and
- sedimentation in a multidecollement thrust zone: Analogue modelling and application to the Sub-

- 977 Andean thrust belt of Bolivia. Journal of Structural Geology, 65, 59-68. doi:
- 978 10.1016/j.jsg.2014.04.003
- 979 Emami, H., Vergés, J., Nalpas, T., Gillespie, P., Sharp, I., Karpuz, R., et al., 2010. Structure of
- 980 the Mountain Front Flexure along the Anaran anticline in the Pusht-e Kuh Arc (NW Zagros,
- Iran): insights from sand box models. Geological Society, London, Special Publications, 330(1),
- 982 155-178. doi: 10.1144/SP330.9
- 983 English, J.M., Lunn, G.A., Ferreira, L., and Yacu, G., 2015. Geologic evolution of the Iraqi
- 284 Zagros, and its influence on the distribution of hydrocarbons in the Kurdistan region. AAPG
- 985 Bulletin, 99(2), 231-272. doi: 10.1306/06271413205
- 986 Falcon, N.L., 1961. Major earth-flexuring in the Zagros Mountains of south-west Iran. Quarterly
- 987 Journal of the Geological Society, 117(1-4), 367-376. doi: 10.1144/gsjgs.117.1.0367
- 988 Farahpour, M.M., and Hessami, K., 2012. Cretaceous sequence of deformation in the SE Zagros
- fold-thrust belt. Journal of the Geological Society, 169(6), 733-743. doi: 10.1144/jgs2012-042
- 990 Frehner, M., Reif, D., and Grasemann, B., 2012. Mechanical versus kinematical shortening
- reconstructions of the Zagros High Folded Zone (Kurdistan region of Iraq). Tectonics, 31(3). doi:
- 992 10.1029/2011TC003010.
- 993 Frizon de Lamotte, D., Raulin, C., Mouchot, N., Wrobel-Daveau, J.C., Blanpied, C., and
- Ringenbach, J.C., 2011. The southernmost margin of the Tethys realm during the Mesozoic and
- 995 Cenozoic: Initial geometry and timing of the inversion processes. Tectonics, 30(3), TC3002. doi:
- 996 10.1029/2010TC002691
- 997 Hayward, T., 2014. The Opening of the Kurdistan Oil and Gas Province: The Making of a
- 998 Nation. AAPG Search and Discovery Article #10688.

- 999 http://www.searchanddiscovery.com/pdfz/documents/2014/110204hayward/ndx_hayward.pdf.ht 1000 ml
- 1001 Hinsch, R., and Bretis, B., 2015. A semi-balanced section in the northwestern Zagros region:
- 1002 Constraining the structural architecture of the Mountain Front Flexure in the Kirkuk Embayment,
- 1003 Iraq. GeoArabia, 20(4), 41-62.
- 1004 Homke, S., Vergés, J., Serra-Kiel, J., Bernaola, G., Sharp, I., Garcés, M., et al., 2009. Late
- 1005 Cretaceous–Paleocene formation of the proto–Zagros foreland basin, Lurestan Province, SW
- 1006 Iran. Geological Society of America Bulletin, 121(7-8), 963-978. doi: 10.1130/B26035.1
- 1007 Homke, S., Vergés, J., Van Der Beek, P., Fernandez, M., Saura, E., Barbero, L., et al., 2010.
- 1008 Insights in the exhumation history of the NW Zagros from bedrock and detrital apatite fission-
- 1009 track analysis: evidence for a long-lived orogeny. Basin Research, 22(5), 659-680. doi:
- 1010 10.1111/j.1365-2117.2009.00431.x
- 1011 Jasim, S.Z., and Goff, J.C. (Eds.), 2006. Geology of Iraq, 352 pp., Dolin, Prague and Moravian
- 1012 Museum Brno, Czech Republic.
- 1013 Jiménez-Munt, I., Fernàndez, M., Saura, E., Vergés, J., and Garcia-Castellanos, D., 2012. 3-D
- 1014 lithospheric structure and regional/residual Bouguer anomalies in the Arabia-Eurasia collision
- 1015 (Iran). Geophysical Journal International, 190(3), 1311-1324. doi: 10.1111/j.1365-
- 1016 246X.2012.05580.x
- 1017 Koshnaw, R.I., Horton, B.K., Stockli, D.F., Barber, D.E., Tamar-Agha, M.Y., and Kendall, J.J.,
- 1018 2017. Neogene shortening and exhumation of the Zagros fold-thrust belt and foreland basin in
- 1019 the Kurdistan region of northern Iraq. Tectonophysics, 694, 332-355. doi:
- 1020 10.1016/j.tecto.2016.11.016

- 1021 Lawa, F.A., Koyi, H., and Ibrahim, A., 2013. Tectono-stratigraphic evolution of the NW segment
- 1022 of the Zagros fold-thrust belt, Kurdistan, NE Iraq. Journal of Petroleum Geology, 36(1), 75-96.
- 1023 doi: 10.1111/jpg.12543
- 1024 Maggi, A., Jackson, J.A., Priestley, K., and Baker, C., 2000. A re-assessment of focal depth
- 1025 distributions in southern Iran, the Tien Shan and northern India: Do earthquakes really occur in
- the continental mantle?. Geophysical Journal International, 143(3), 629-661. doi:
- 1027 10.1046/j.1365-246X.2000.00254.x
- 1028 McQuarrie, N., 2004. Crustal scale geometry of the Zagros fold-thrust belt, Iran. Journal of
- 1029 Structural Geology, 26(3), 519-535. doi: 10.1016/j.jsg.2003.08.009
- 1030 Moghadam, H.S., and Stern, R.J., 2015. Ophiolites of Iran: Keys to understanding the tectonic
- 1031 evolution of SW Asia:(II) Mesozoic ophiolites. Journal of Asian Earth Sciences, 100, 31-59. doi:
- 1032 10.1016/j.jseaes.2014.12.016
- 1033 Molinaro, M., Guezou, J.C., Leturmy, P., Eshraghi, S.A., and Frizon de Lamotte, D., 2004. The
- 1034 origin of changes in structural style across the Bandar Abbas syntaxis, SE Zagros (Iran). Marine
- 1035 and Petroleum Geology, 21(6), 735-752. doi: 10.1016/j.marpetgeo.2004.04.001
- 1036 Molinaro, M., Leturmy, P., Guezou, J.C., Frizon de Lamotte, D., and Eshraghi, S.A., 2005. The
- 1037 structure and kinematics of the southeastern Zagros fold-thrust belt, Iran: From thin-skinned to
- 1038 thick-skinned tectonics. Tectonics, 24(3), TC3007. doi: 10.1029/2004TC001633
- 1039 Mouthereau, F., Tensi, J., Bellahsen, N., Lacombe, O., De Boisgrollier, T., and Kargar, S., 2007.
- 1040 Tertiary sequence of deformation in a thin-skinned/thick-skinned collision belt: The Zagros
- 1041 Folded Belt (Fars, Iran). Tectonics, 26(5), TC5006. doi: 10.1029/2007TC002098

- 1042 Mouthereau, F., Lacombe, O., and Vergés, J., 2012. Building the Zagros collisional orogen:
- 1043 timing, strain distribution and the dynamics of Arabia/Eurasia plate convergence.
- 1044 Tectonophysics 532, 27–60. doi: 10.1016/j.tecto.2012.01.022
- 1045 Oberhänsli, R., Candan, O., Bousquet, R., Rimmele, G., Okay, A., and Goff, J., 2010. Alpine
- 1046 high pressure evolution of the eastern Bitlis complex, SE Turkey. Geological Society, London,
- 1047 Special Publications, 340(1), 461-483. doi: 10.1144/SP340.20
- 1048 Piryaei, A., Reijmer, J.J., van Buchem, F.S., Yazdi-Moghadam, M., Sadouni, J., and Danelian,
- 1049 T., 2010. The influence of Late Cretaceous tectonic processes on sedimentation patterns along
- 1050 the northeastern Arabian plate margin (Fars Province, SW Iran). Geological Society, London,
- 1051 Special Publications, 330(1), 211-251. doi : 10.1144/SP330.11
- 1052 Reif, D., Grasemann, B., and Faber, R.H., 2011. Quantitative structural analysis using remote
- sensing data: Kurdistan, northeast Iraq. AAPG bulletin, 95(6), 941-956. doi:
- 1054 10.1306/11151010112
- 1055 Sapin, F., Allouche, H., Sterbecq, G., Chevallier, B., and Eriksen, B., 2017. Fast-Track 2D
- 1056 Seismic Processing While Drilling to Ameliorate Foothills Exploration and Optimize Well
- 1057 Trajectory: An Example from the Central Kurdistan Region of Iraq. In: Roure F., Amin A.,
- 1058 Khomsi S., Al Garni M. (Eds.), Lithosphere Dynamics and Sedimentary Basins of the Arabian
- 1059 Plate and Surrounding Areas, 187-202. Frontiers in Earth Sciences. Springer, Cham. doi:
- 1060 10.1007/978-3-319-44726-1_9
- 1061 Saura, E., Vergés, J., Homke, S., Blanc, E., Serra-Kiel, J., Bernaola, G., et al., 2011. Basin
- architecture and growth folding of the NW Zagros early foreland basin during the Late
- 1063 Cretaceous and early Tertiary. Journal of the Geological Society, 168(1), 235-250. doi:
- 1064 10.1144/0016-76492010-092

- 1065 Saura, E., Embry, J.C., Vergés, J., Hunt, D.W., Casciello, E., and Homke, S., 2013. Growth fold
- 1066 controls on carbonate distribution in mixed foreland basins: insights from the Amiran foreland
- 1067 basin (NW Zagros, Iran) and stratigraphic numerical modelling. Basin Research, 25(2), 149-171.
- 1068 doi: 10.1111/j.1365-2117.2012.00552.x
- 1069 Saura, E., Garcia-Castellanos, D., Casciello, E., Parravano, V., Urruela, A., and Vergés, J., 2015.
- 1070 Modeling the flexural evolution of the Amiran and Mesopotamian foreland basins of NW Zagros
- 1071 (Iran-Iraq). Tectonics, 34(3), 377-395. doi: 10.1002/2014TC003660
- 1072 Sepehr, M., and Cosgrove, J.W., 2004. Structural framework of the Zagros fold-thrust belt, Iran.
- 1073 Marine and Petroleum geology, 21(7), 829-843. doi: 10.1016/j.marpetgeo.2003.07.006
- 1074 Sepehr, M., Cosgrove, J., and Moieni, M., 2006. The impact of cover rock rheology on the style
- 1075 of folding in the Zagros fold-thrust belt. Tectonophysics, 427(1-4), 265-281. doi:
- 1076 10.1016/j.tecto.2006.05.021
- 1077 Sherkati, S., and Letouzey, J., 2004. Variation of structural style and basin evolution in the
- 1078 central Zagros (Izeh zone and Dezful Embayment), Iran. Marine and petroleum geology, 21(5),
- 1079 535-554. doi: 10.1016/j.marpetgeo.2004.01.007
- 1080 Sherkati, S., Molinaro, M., Frizon de Lamotte, D., and Letouzey, J., 2005. Detachment folding in
- 1081 the Central and Eastern Zagros fold-belt (Iran): salt mobility, multiple detachments and late
- 1082 basement control. Journal of structural Geology, 27(9), 1680-1696. doi:
- 1083 10.1016/j.jsg.2005.05.010
- 1084 Sherkati, S., Letouzey, J., and Frizon de Lamotte, D., 2006. Central Zagros fold-thrust belt
- 1085 (Iran): New insights from seismic data, field observation, and sandbox modeling. Tectonics,
- 1086 25(4). doi: 10.1029/2004TC001766

- 1087 Sissakian, V.K., 2013. Geological evolution of the Iraqi Mesopotamia Foredeep, inner platform
- and near surroundings of the Arabian Plate. Journal of Asian Earth Sciences, 72, 152-163. doi:
- 1089 10.1016/j.jseaes.2012.09.032
- 1090 Sissakian, V.K., Hagopian, D.H., Hasan, E.A., and Ibrahim, E.I., 1995, Geological map of al-
- 1091 Mosul Quadrangle, sheet Nj-38-13, State Co. of Geol. Surv. and Min., Baghdad.
- 1092 Sissakian, V.K., Ibrahim, E.I., and Al-Waíly, I.J., 1997, Geological map of Arbeel and Mahabad
- 1093 Quadrangles, sheets Nj-38-14 and Nj-38-15, State Co. of Geol. Surv. and Min., Baghdad.
- 1094 Stampfli, G.M., and Borel, G.D., 2002. A plate tectonic model for the Paleozoic and Mesozoic
- 1095 constrained by dynamic plate boundaries and restored synthetic oceanic isochrons. Earth and
- 1096 Planetary Science Letters, 196(1), 17-33. doi: 10.1016/S0012-821X(01)00588-X
- 1097 Suggate, R.P., 1998. Relations between depth of burial, vitrinite reflectance and geothermal
- 1098 gradient. Journal of Petroleum Geology, 21(1), 5-32. doi: 10.1111/j.1747-5457.1998.tb00644.x
- 1099 Talbot, C.J., and Alavi, M., 1996. The past of a future syntaxis across the Zagros. Geological
- 1100 Society, London, Special Publications, 100(1), 89-109. doi: 10.1144/GSL.SP.1996.100.01.08
- 1101 Tavani, S., Parente, M., Puzone, F., Corradetti, A., Gharabeigli, G., Valinejad, M., et al., 2018.
- 1102 The seismogenic fault system of the 2017 Mw 7.3 Iran-Iraq earthquake: constraints from surface
- and subsurface data, cross-section balancing and restoration. Solid Earth Discussions, 1-30. doi:
- 1104 10.5194/se-2018-21
- 1105 Utkucu, M., 2017. Preliminary seismological report on the November 12, 2017 Northern
- 1106 Iraq/Western Iran earthquake. Sakarya University. doi: 10.13140/RG.2.2.17781.27364
- 1107 van Bellen R. C., Dunnington H. V., Wetzel R., and Morton D. M. (1959). Lexique
- stratigraphique international, III, Asie, fasc. 10a, Iraq. Centre National de la Recherche
- 1109 Scientifique, Paris, pp 333.

- 1110 Vergés, J., and Casciello, E., 2007. Cover and basement structure across the Iranian Zagros Fold
- 1111 Belt from Fars to Lurestan Provinces. In International Symposium on Middle East Basin
- 1112 Evolution, Paris.
- 1113 Vergés, J., Goodarzi, M.G.H., Emami, H., Karpuz, R., Efstathiou, J., and Gillespie, P., 2011a.
- 1114 Multiple detachment folding in Pusht-e Kuh arc, Zagros: Role of mechanical stratigraphy. In:
- 1115 McClay, K., Shaw, J., and Suppe, J. (Eds.), Thrust fault-related folding, AAPG Memoir 94, 69-
- 1116 94. doi: 10.1306/13251333M942899
- 1117 Vergés, J., Saura, E., Casciello, E., Fernàndez, M., Villaseñor, A., Jiménez-Munt, I., et al.,
- 1118 2011b. Crustal-scale cross-sections across the NW Zagros belt: implications for the Arabian
- 1119 margin reconstruction. Geological Magazine, 148(5-6), 739-761. doi:
- 1120 10.1017/S0016756811000331
- 1121 Vernant, P., Nilforoushan, F., Hatzfeld, D., Abbassi, M.R., Vigny, C., Masson, F., et al., 2004.
- 1122 Present-day crustal deformation and plate kinematics in the Middle East constrained by GPS
- measurements in Iran and northern Oman. Geophysical Journal International, 157(1), 381-398.
- 1124 doi: 10.1111/j.1365-246X.2004.02222.x
- 1125 Wrobel-Daveau, J.C., 2011. From the rifting to the current collision, vertical movements and
- 1126 propagation of the deformation in the Zagros Belt, Iran. PhD thesis (328 pp.), Université de
- 1127 Cergy-Pontoise.
- 1128 Wrobel-Daveau, J.C., Ringenbach, J.C., Tavakoli, S., Ruiz, G.M., Masse, P., and Frizon de
- 1129 Lamotte, D., 2010. Evidence for mantle exhumation along the Arabian margin in the Zagros
- 1130 (Kermanshah area, Iran). Arabian Journal of Geosciences, 3(4), 499-513. doi: 10.1007/s12517-
- 1131 010-0209-z

Zebari, M.M., and Burberry, C.M., 2015. 4-D evolution of anticlines and implications for
hydrocarbon exploration within the Zagros Fold-Thrust Belt, Kurdistan Region, Iraq. GeoArabia,
20(1), 161-188.

1135

1136 Figures captions

Figure 1. Synthetic map showing the main tectonic units of Iran deformed between Arabia and 1137 Eurasia (modified from Vergés et al., 2011b). The map of the NW domain of the Thrust Zone is 1138 1139 compiled from Oberhänsli et al. (2010), Wrobel-Daveau et al. (2010), Ali et al. (2014) and 1140 Moghadam and Stern (2015). Main tectonic features of the Arabian Plate come from Frizon de Lamotte et al. (2011). ZDF - Zagros Deformation Front; MFF - Mountain Front Flexure; HZF -1141 High Zagros Fault; MZF - Main Zagros Fault. The focal mechanism of the 13th November 2017 1142 earthquake of Mw 7.3 is represented near the Iran-Iraq border (Utkucu, 2017; Tavani et al., 1143 1144 2018). 1145 Figure 2. New geological map of the Central KRI Fold-and-Thrust Belt based on field data, 1146 remote sensing and compilation of existing geological maps (Geological Map of Iraq, 1:250000). Red lines indicate the trace of the Erbil regional balanced cross-section. Positions of wells used 1147

1148 for cross-section construction are represented as green circles. Red circles correspond to samples

1149 for reflectance vitrinite analysis. BB-04: Bina-Bawi-04; MIR-01: Mirawa-01; QT-01: Quah-

1150 Tappa-01; SAF-01: Safeen-01; SHK-01: Shakrook-01. MFF - Mountain Front Flexure; HZF -

1151 High Zagros Fault.

Figure 3. Examples of folding style in the Central KRI Fold-and-Thrust Belt. (a) Google Earth
© view of the Shakrook anticline characterized by disharmonic folding and minor thrusting

along its limbs (rabbit ear). This multi-scale geometry of folding is highlighted by serial
topographic profiles. (b) Google Earth © view of the Hareer anticline, which is an example of
concentric fold exposed at the Aqra-Bekhme limestones level. This whaleback anticline
geometry is highlighted by serial topographic profiles. (c) Rabbit ear structure on the northern
limb of the Shakrook anticline. (d) Field view of the Hareer box fold characterized by short and
steep dip domains along the flanks of the anticline.

Figure 4. (a) Stratigraphic profile of the Central KRI Fold-and-Thrust Belt combined with mechanical stratigraphy showing detachments, and disharmonic and competent levels. Pictures from the field illustrate the mechanical behavior of (b) the Chia Gara intermediate detachment level, (c) the Upper Jurassic disharmonic level, and (d) the Lower Triassic Beduh-Mirga Mir basal detachment.

Figure 5. Data distribution along the Erbil cross-section. The structure of the LFZ and the Outer HFZ is constrained by seismic profiles, well data and surface data, while the Inner HFZ and the Thrust Zone are exclusively based on surface data.

Figure 6. Balanced and restored cross-sections through the Central KRI Fold-and-Thrust Belt. 1168 1169 (a) The structure of the Thrust Zone is modified from Ali et al. (2014), and the base of the crust 1170 has been adapted from Jiménez-Munt et al. (2012). The focal mechanism of the 13th November 2017 earthquake of Mw 7.3 is projected along the section (Utkucu, 2017; Tavani et al., 2018) 1171 and perfectly fits with the geometry of the basement thrust system proposed in this study. (b) 1172 Restored cross-section after the obduction event at Late Eocene time. The top Pilaspi is used as 1173 1174 the horizontal datum. (c) Restored cross-section before the obduction event at pre-Campanian 1175 time. The top Qamchuqa is used as the horizontal datum. Black lines correspond to the tops of

the Late Cretaceous-Quaternary units used to estimate the flexure. The comparison with the balanced section yields a minimum of 19 km of total shortening and a minimum of 5 km of shortening for the obduction event.

Figure 7. Zoom of the HFZ from the Erbil regional balanced section across the Central KRI 1179 Belt. Lateral sedimentary facies variations in the Cretaceous and Tertiary are integrated based on 1180 fieldwork, well data and remote sensing mapping. (a) Very tight hinge of the Safeen anticline 1181 located between the competent Qamchuqa platform and the slope carbonates of the disharmonic 1182 Sarmord formation. (b) Thick isolated patch of reefal carbonates of Aqra-Bekhme Fm. on the 1183 crest of the Handreen anticline, passing laterally to the marls and limestones of the Shiranish 1184 Formation towards the adjacent synclines. (c) Tanjero growth strata filling the syncline to the 1185 SW of the Tanun anticline indicating that folding was active during Maastrichtian time. (d) 1186 1187 Structural interpretation along the Safeen-01 well showing the tight geometry of the Safeen 1188 anticline, with its very steep forelimb developing thrusts detached along the Baluti level becoming SW-verging thrust ramps cutting the entire post-Baluti stratigraphy at high angles. (e) 1189 Growth syncline at the Kolosh Fm. level, between the Safeen and the Shakrook anticlines, 1190 showing that the onset of folding is of Paleocene age. (f) Perched syncline in the footwall of the 1191 1192 main thrust cutting through the SW limb of the Tanun anticline.

Figure 8. The folding and thrusting in the LFZ propagated to the southwest as indicated by the
growth strata geometries in the Bakhtiari deposits becoming younger from the Kirkuk to
Pulkhana thrusts.

1196 Figure 9. Crustal-scale evolution of the KRI Fold-and-thrust belt in 4 main steps. (a) Pre-

1197 Campanian initial stage showing the reconstructed geometry of the Arabian margin. (b) Step A at

Campanian-Maastrichtian ages displaying the development of the Tanjero flexural basin during Neo-Tethys oceanic obduction event. (c) Step B at Paleocene-Eocene ages reproducing the foreland wards propagation of the deformation and concomitant sedimentary depocentre. (d) Step C at Miocene age during the Fars deposition showing the continental collision dominated by thick-skinned tectonic. (e) Step D during the Bakhtiari and younger deposition reproducing thrusting beneath the Mountain Front Flexure and the thin-skinned propagation of the deformation in the LFZ.

Figure 10. Detailed evolution of the KRI Fold-and-Thrust belt in 4 main steps combined with erosion estimates (dotted lines) based on vitrinite reflectance data and two potential geothermal gradients of 30°C and 25°C. Same legend as in Figure 9.

Figure 11. Distribution of fold wavelengths in the Fars (Mouthereau et al., 2007) and in the KRI
Fold-and-Thrust Belt (this study).

Figure 12. (a) Geometry of the basal detachment below the HFZ. The width and the amount of 1210 1211 uplift of the two main structural steps are indicated. (b) Forward kinematic model based on the fault-bend fold algorithm (2DMove ©) showing the in-sequence thick-skinned deformation that 1212 1213 reproduces the geometry of the basal detachment level. (c) Cross-section using thin-skinned 1214 cover structure from surficial studies and thick-skinned basement structure based on forward modeling results. The focal mechanism of the 13th November 2017 earthquake of Mw 7.3 is 1215 projected along the section (Utkucu, 2017; Tavani et al., 2018) and perfectly fits with the 1216 geometry of the basement thrust system proposed in this study. 1217

1218

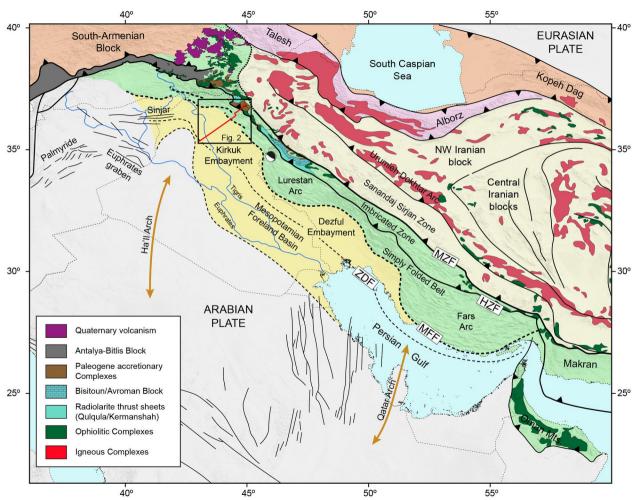
Tables

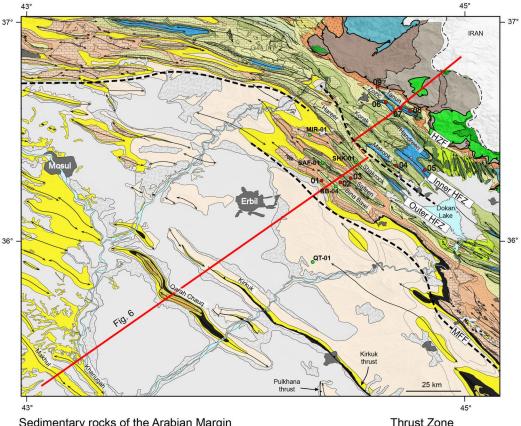
Sample	Age	Formation	Elevation	Туре	Standard	Number of	Eq Vro%	Ro	Burial	Burial
			(m)		Deviation	measurments	Bitumen	%	(km)	(km)
									25°/km	30°/km
01	Maastrichtian	Tanjero	946	Vitrinite	0.08	36	-	0.58	3.66	2.88
02	Early Eocene	Kolosh	1059	Vitrinite	0.05	40	-	0.59	3.74	2.94
03	Maastrichtian	Tanjero	991	Vitrinite	0.06	30	-	0.65	4.41	3.54
04	Malm	Sargelu	948	Anisotropic	0.10	9	1.18	1.2	5.94	4.92
				Bitumen						
05	Kimmeridgian	Barsarin	796	Bitumen	0.11	50	1.09	1.1	5.82	4.83
06	Malm	Sargelu	641	Anisotropic	0.12	50	1.51	1.51	6.24	5.18
				Bitumen						
07	Lias	Sarki	718	Vitrinite	0.15	40	-	1.41	6.13	5.10
08	Berriasian	Chia Gara	761	Vitrinite	0.03	4	-	1.25	5.99	4.96
09	Paleogene	Red Beds	834	Vitrinite	0.08	18	-	0.55	3.28	2.58

Table 1. Samples collected from the HFZ and related organic matter maturity. Burial values


1223 have been estimated using the general relation between depth of burial, vitrinite reflectance and

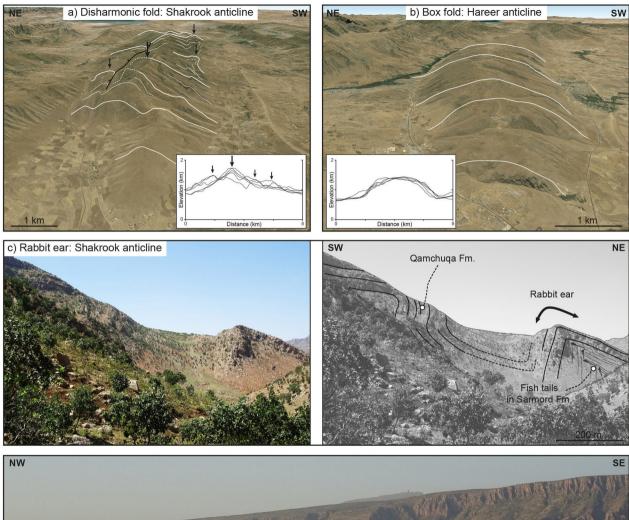
1224 geothermal gradient proposed by Suggate (1998).



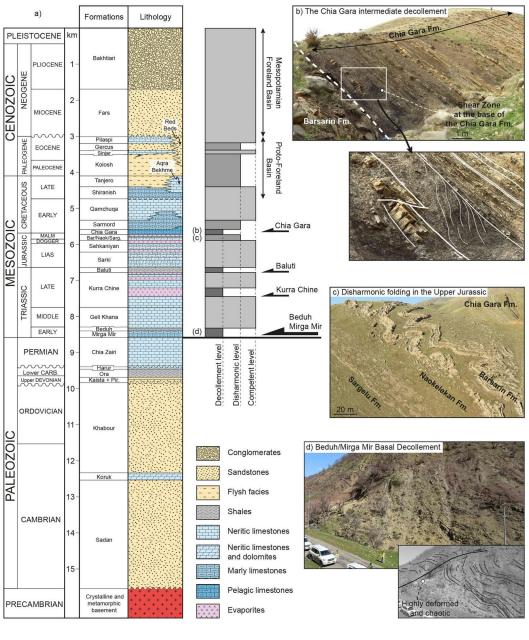


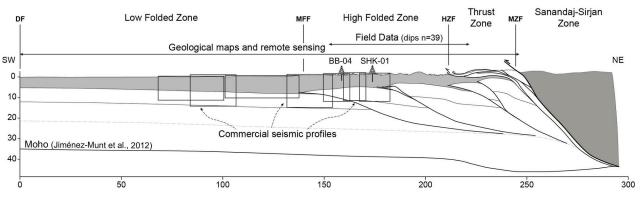
Sedimentary rocks of the Arabian Margin



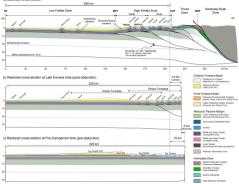


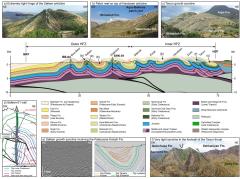





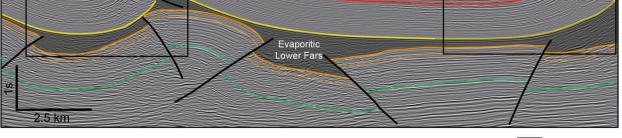


a) Balanced cross-section






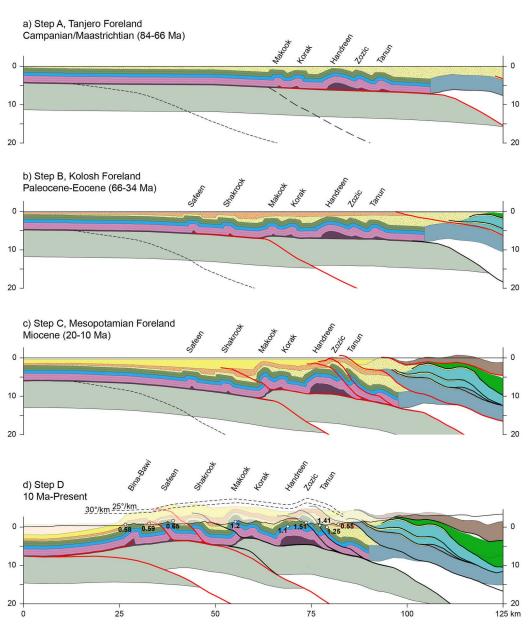


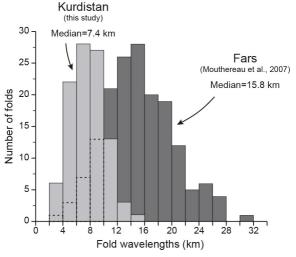


—— Intra Bakhtiari —— Top Upper Fars —— Top Lower Fars —— Top Pilaspi —— Top Qamchuqa 🚺 Syn-folding units

a) Initial stage. Before obduction. Pre-Campanian, 54 Ma







(a) Basement steps geometry

