

Precipitation chemistry and wet deposition in a remote wet savanna site in West Africa: Djougou (Benin)

A.B. Akpo, Corinne Galy-Lacaux, D. Laouali, Claire Delon, Catherine

Liousse, M. Adon, Eric Gardrat, Aurélie Mariscal, C. Darakpa

▶ To cite this version:

A.B. Akpo, Corinne Galy-Lacaux, D. Laouali, Claire Delon, Catherine Liousse, et al.. Precipitation chemistry and wet deposition in a remote wet savanna site in West Africa: Djougou (Benin). Atmospheric Environment, 2015, 115, pp.110-123. 10.1016/j.atmosenv.2015.04.064 . hal-02354422

HAL Id: hal-02354422 https://hal.science/hal-02354422

Submitted on 21 Sep 2023

HAL is a multi-disciplinary open access archive for the deposit and dissemination of scientific research documents, whether they are published or not. The documents may come from teaching and research institutions in France or abroad, or from public or private research centers. L'archive ouverte pluridisciplinaire **HAL**, est destinée au dépôt et à la diffusion de documents scientifiques de niveau recherche, publiés ou non, émanant des établissements d'enseignement et de recherche français ou étrangers, des laboratoires publics ou privés.

Accepted Manuscript

Precipitation chemistry and wet deposition in a remote wet savanna site in West Africa: Djougou (Benin)

A. Akpo, C. Galy-Lacaux, D. Laouali, C. Delon, C. Liousse, M. Adon, E. Gardrat, A. Mariscal, C. Darakpa

PII: S1352-2310(15)30068-6

DOI: 10.1016/j.atmosenv.2015.04.064

Reference: AEA 13801

To appear in: Atmospheric Environment


Received Date: 28 November 2014

Revised Date: 20 March 2015

Accepted Date: 29 April 2015

Please cite this article as: Akpo, A., Galy-Lacaux, C., Laouali, D., Delon, C., Liousse, C., Adon, M., Gardrat, E., Mariscal, A., Darakpa, C., Precipitation chemistry and wet deposition in a remote wet savanna site in West Africa: Djougou (Benin), *Atmospheric Environment* (2015), doi: 10.1016/j.atmosenv.2015.04.064.

This is a PDF file of an unedited manuscript that has been accepted for publication. As a service to our customers we are providing this early version of the manuscript. The manuscript will undergo copyediting, typesetting, and review of the resulting proof before it is published in its final form. Please note that during the production process errors may be discovered which could affect the content, and all legal disclaimers that apply to the journal pertain.



ACCEPTED MANUSCRIF

Precipitation chemistry and wet deposition in a remote wet
 savanna site in West Africa: Djougou (Benin)
 ³

A. Akpo¹, C. Galy-Lacaux², D. Laouali³, C. Delon², C. Liousse², M. Adon^{2,4}, E. Gardrat²,
A. Mariscal², C. Darakpa⁵

6

⁷ ¹ Département de Physique, Université d'Abomey Calavi, BP 526, Cotonou, Bénin.

8 ² Laboratoire d'Aérologie, UMR CNRS/UPS 5560, Toulouse, France.

- 9 ³ Département de physique, Université Abdou Moumouni, Faculté des Sciences, Niamey, Niger.
- ⁴Laboratoire de Physique de l'atmosphère, Université de Cocody, Abidjan, Cote d'Ivoire.

⁵ Institut de Recherche pour le Développement (IRD) Bénin.

12

13 <u>Correspondence to authors:</u>

14 Corinne Galy-lacaux (<u>lacc@aero.obs-mip.fr</u>)

15 Aristide Akpo (<u>akpoarist@yahoo.fr</u>)

16

17 Abstract.

18 In the framework of the IDAF (IGAC/DEBITS/AFrica) international program, this study aims to 19 study the chemical composition of precipitation and associated wet deposition at the rural site of Djougou in Benin, representative of a West and Central African wet savanna. Five hundred and 20 thirty rainfall samples were collected at Djougou, Benin, from July 2005 to December 2009 to 21 provide a unique database. The chemical composition of precipitation was analyzed for inorganic 22 (Ca²⁺, Mg²⁺, Na⁺, NH₄⁺, K⁺, NO₃⁻, Cl⁻, SO₄²⁻) and organic (HCOO⁻, CH₃COO⁻, C₂H₅COO⁻, 23 $C_2O_4^{2-}$) ions, using ion chromatography. The 530 collected rain events represent a total of 5706.1 24 25 mm of rainfall compared to the measured pluviometry 6138.9 mm, indicating that the collection efficiency is about 93%. The order of total annual loading rates for soluble cations is $NH_4^+ >$ 26 $Ca^{2+} > Mg^{2+} > K^+$. For soluble anions the order of loading is carbonates > HCOO⁻ > NO₃⁻ > 27 $CH_3COO^- > SO_4^{2-} > Cl^- > C_2O_4^{2-} > C_2H_5COO^-$. In the wet savanna of Djougou, 86% of the 28 29 measured pH values range between 4.7 and 5.7 with a median pH of 5.19, corresponding to a VWM (Volume Weighed Mean) H^+ concentration of 6.46 µeq.L⁻¹ This acidity results from a 30 mixture of mineral and organic acids. The annual sea salt contribution was computed for K⁺, 31 Mg^{2+} , Ca^{2+} and SO_4^{2-} and represents 4.2% of K⁺, 41% of Mg^{2+} , 1.3% of Ca^{2+} , and 7.4% of SO_4^{2-} 32 . These results show that K^+ , Ca^{2+} , SO_4^{2-} , and Mg^{2+} were mainly of non-marine origin. The 33 marine contribution is estimated at 9%. The results of the chemical composition of rainwater of 34

Djougou indicates that, except for the carbonates, ammonium has the highest VWM 35 concentration (14.3 μ eg.L⁻¹) and nitrate concentration is 8.2 μ eg.L⁻¹. The distribution of monthly 36 VWM concentration for all ions is computed and shows the highest values during the dry season, 37 38 comparing to the wet season. Identified nitrogenous compound sources (NOx and NH₃) are 39 domestic animals, natural emissions from savanna soils, biomass burning and biofuel 40 combustions. The second highest contribution is the calcium ion (13.3 μ eq.L⁻¹), characteristic of dust aerosols from terrigenous sources, Calcium contributes up to 46% of the precipitation 41 42 chemistry in Djougou. Finally, these results are compared to those obtained for other selected 43 African sites representative of other main natural ecosystems: dry savanna and forest. The study 44 of the African ecosystem transect indicates a pH gradient with more acidic pH in the forested 45 ecosystem. Nitrogenous contribution to the chemical composition of rain in Lamto, wet savanna, 46 (24%) is equivalent to the one estimated in Djougou (24%). The last contribution concerns 47 organic acidity, which represents 7% of total ionic content of precipitation at Djougou. The 48 relative particulate contribution PC and the relative gaseous contribution GC are calculated using 49 the mean chemical composition measured in Djougou for the studied period. The comparison 50 with other African sites gives 40% and 43% PC in wet savannas of Lamto (Côte d'Ivoire) and 51 Djougou (Benin) respectively, 20% PC in the equatorial forest of Zoetele (Cameroon) and 80% 52 PC in dry savanna of Banizoumbou (Niger). The results shown here indicate the existence of a 53 North-South gradients of organic, marine, terrigenous and nitrogenous contributions along the 54 transect in West and Central Africa

55

56 Keywords: Precipitation chemistry, wet deposition, neutralization factor, chemical composition.

57

58 **1. Introduction**

59 Atmosphere-biosphere interactions are important to understand the biogeochemical cycles of 60 atmospheric species that modulate the atmospheric composition. Anthropogenic emissions and 61 climate change play important roles in modifying atmospheric processes. In this context, wet and 62 dry- deposition of chemical species on the earth's surface play a significant role in controlling 63 the concentration of gases and aerosols in the atmosphere. The chemical composition of 64 atmospheric deposition is the product of several interacting atmospheric physical and chemical processes such as: emission and source strengths; transport processes and dynamics of the 65 atmosphere; atmospheric chemical reactions and removal processes among others. Future 66 67 changes in atmospheric composition require information on past and present atmospheric

68 composition. In a special issue of the Atmospheric Environment journal, three overview papers 69 dealing with atmospheric composition changes emphasized that trace atmospheric constituents 70 are changing the earth's climate (IPCC, 2007), the global biodiversity (Millennium Ecosystem 71 Assessment, 2005) and the biogeochemical cycle of key atmospheric components such as nitrogen, carbon, and sulfur (Laj et al., 2009; Monks et al., 2009; Fowler et al., 2009). Moreover, 72 73 these papers focused on the need to optimize observing systems coordinated from regional to 74 global scale to analyze and predict future atmospheric composition. The study of deposition processes and their quantification thus allows for identifying the spatial and temporal evolution 75 76 of atmospheric chemistry and is an important way for distinguishing between natural and 77 anthropogenic influences. In regions where biogeochemical cycles are disturbed by human 78 activities, atmospheric deposition can either be a source of toxic substances or a source of 79 nutrients for the ecosystems. Having an understanding of chemical deposition fluxes is therefore 80 an essential aspect of a global interdisciplinary approach in order to develop a predictive 81 capacity for the functioning ecosystems and determining the impacts on biogeochemical cycles 82 (Brimblecombe et al., 2007; Bobbink et al., 2010, Vitousek et al., 1997, Whelpdale et al., 1996; 83 Pienaar, 2005).

Since the last three decades rainwater chemistry is subject of intensive research in many 84 85 countries and in different ecosystems. In 1995, the first WMO global precipitation chemistry 86 assessment provided a critical review of worldwide acidic atmospheric deposition (Whelpdale 87 Kaiser, 1996). In the framework of WMO/GAW (World Meteorological and 88 Organization/Global Atmospheric Watch), a recent assessment has presented a global overview of worldwide precipitation chemistry and deposition by using quality assured measurements to 89 90 complement and validate available global models (Vet et al., 2014). The assessment presents 91 precipitation chemistry and deposition measurements obtained from several regional and 22 92 national monitoring networks for North America, South America, Europe, Africa, Asia Oceania, 93 and the oceans. This report demonstrates that deposition data computed from quality assured 94 measurements were limited in many regions, especially in the tropics. The IDAF project has 95 contributed to this work and has been recognized by WMO/GAW to provide a unique deposition 96 database for some African sites. DEBITS (Deposition of Biogeochemically Trace species), a 97 task of IGAC (International Global Atmospheric Chemistry) since 2005, represents one of these 98 regional networks dedicated to study atmospheric deposition in the tropics (Pienaar et al., 2005). 99 In the framework of DEBITS, the IDAF (IGAC/DEBITS/AFRICA) project started in 1994 and 100 aims to study dry and wet deposition fluxes in Africa. The goal of IDAF program is to provide a 101 long-term measuring network to study atmospheric composition and wet and dry atmospheric processes and fluxes. During the Long Observation Phase of the AMMA (African Monsoon
Multidisciplinary Analysis) program, IDAF took an active part in investigating rainwater
chemistry and in determining aerosols and gas concentrations in the atmosphere over
West/Central Africa (AMMA/ LOP, Lebel et al., 2009; Mougin et al., 2009; Mari et al., 2010).

106 The measuring network of the IDAF project includes 10 monitoring sites covering three types of 107 ecosystems over West and Central Africa: dry Savanna (Banizoumbou in Niger, Katibougou and 108 Agoufou in Mali, Louis – Trichardt, Amersfoort and Cape Point in South Africa), wet savanna 109 (Lamto in Ivory Coast and Djougou in Benin) and equatorial forest (Zoetele in Cameroon and 110 Bomassa in Congo).

Among studies performed in Africa, the works on precipitation chemistry done by Lacaux et al., 1992; Sigha et al., 2003; Yoboué et al., 2005; Galy-Lacaux et al., 2009, Laouali et al., 2012, Mphepya et al., 2004 and 2006 represent some synthesis papers on wet deposition fluxes representative at the scale of main African ecosystems. In the present investigation, we show wet only sampling and analysis of a 4 year database of rainwater chemistry, at a regional representative wet savanna site in the area of Djougou in Benin. This work complements the previous work of Yoboué et al. in 2005 in the wet savanna of Lamto in Côte d'Ivoire.

118 The objectives of this work are (1) to provide a background study of rainwater chemistry in Benin with samples collected from 2005 to 2009, (2) to provide a better understanding of the 119 120 source types that contribute to the precipitation content at the scale of the year and the season, 121 (3) to analyze the inter-annual variability of rainwater composition and associated wet deposition 122 fluxes for all the different ionic species. Finally, results are compared to the results obtained for 123 other African sites of the IDAF project representative of wet, dry savannas and forest. Results 124 presented in this paper allow establishing a baseline record against which possible changes in 125 rainwater chemistry due to the changing of emissions. This study should be considered as a new contribution to answer to the WMO/GAW recommendations that emphasize the scarcity of 126 127 deposition measurements at the scale of the African continent where a strong population growth, an industrial development or agriculture intensification are observed. 128

129

130 **2.** Study area

Djougou is a village situated in Northwest Benin. The IDAF site is located in Nangatchori (9°65'N, 1°74'E) near Djougou, approximately 460 km from Cotonou. The average altitude is 430 m. Nangatchori belongs to the wet savanna region of Benin (Figure 1). Figure 1 shows the 10 IDAF sites, operating in 2014, on a vegetation map of Africa (Mayaux et al., 2004).

The climate of Djougou is sub - Sudanese with a mean annual rainfall of 1190mm, measured 135 136 over 50 years (Le Barbe, 2002; Le Lay et al., 2005). It is characterized by a wet season from 137 April to October, and a dry season from November to March. These seasons are schematically 138 determined by the position of the Intertropical Convergence Zone (ITZC), the surface formed by 139 the convergence of Saharan and oceanic air masses. The wet season starts when the position of 140 the Intertropical Front reaches rather high latitudes. It allows the south air masses, loaded with 141 moisture of the Atlantic Ocean, to move northward the Saharan hot and dry air masses. This 142 moisture transport is a key factor for the monsoon system in West Africa (Lebel et al., 2009). The daily mean temperatures vary from 25 °C in August to 31 °C in March. Daily amplitude of 143 144 temperatures achieves 20°C during the Harmattan period (January) with minimum values from 16°C to 19°C to maxima are about 36°C-39°C. In August, the daily amplitude of temperatures is 145 146 less marked with an order of magnitude around 5°C.

Approximately 70 % of the population of this region dedicates itself to agricultural activities (<u>http://www.gouv.bj/</u>). The main cultures are yam, corn, sorghum, mil, groundnut, cowpea and cotton. The relief is little bumped and represents a plateau strewed with some hills by place. It is also necessary to notify that this region is just in the South of the Atakora mountain, thus explaining that the rainfall amount is higher compared to more Eastern zones in Benin.

- Vegetation is composed of a mosaic of dry forests and savannah, with dense and tall herbaceous strata, mainly composed of perennial grasses, and more or less dense woody strata. In the Global Land Cover Classification, our site is classified as deciduous open woodland (Mayaux et al., 2004, Adon et al., 2010). Ninety-five percent of the area of the Sudanian site is on tropical ferruginous soil (Seghieri et al., 2009, Kamagate et al., 2007). Most of the landscape is undergoing hydric erosion.
- We assume that the IDAF site of Djougou is rural and representative of a remote site of africanwet savanna.
- 160 161

162 **3. Material and methods**

3. 1. Rain sampling

164 Rainwater samples at Djougou were collected using an automatic precipitation collector 165 designed for the IDAF network. The principle of functioning is as follows:

166 - The first rain droplets order the rain detector to open the lid of the collector

167 - To collect rainwater, polyethylene single-use bags are used. In order to avoid any
 168 contamination by aerosols and insects, the rain collector remains closed before and after the rain.

- 169 Rain samples are immediately collected by a local observer after the rain event.
- Samples are stored in 50 ml Greiner tubes of 50 ml in a freezer -18°C (WMO-GAW report n°160, 2004).
- After collection, samples are sent for analysis to the Laboratoire d'Aérologie in Toulouse in the
 strict respect of the cold chain, where they are stored in a freezer until analysis.
- 174

During all the sampling period, an automatic pluviometer has registered all rain events with a time resolution from 5 min to 1 hour at the Djougou site. In addition, during the long-term observation period of the AMMA program (2005-2007) 3 other rain gauges of the same type were settled at the site in the framework of an hydrological project (Depreater et al., 2009). All equipments were in good agreement and provided rain event depth with a maximum uncertainty of 1/10 mm.

Table 1 shows the seasonal and annual precipitation (mm) at Djougou site for the 2005-2009 181 182 period. Annual precipitation varies from a minimum of 1143.5mm in 2006 to a maximum of 1537.2 mm in 2009. Le Barbé et al., 2002 and Le Lay et al., 2005 have measured a mean annual 183 184 rainfall of 1190mm (over 50 years) at Djougou in the framework of the upper Ouémé catchment 185 study. In the present study, the mean annual precipitation measured at Djougou from 2005 to 2009 exceeds this value with a mean annual value Pt of 1338.7 mm. The dry season, defined 186 187 from November to March, represents 4±3% (23.2 to 126 mm) of the total annual precipitation. The wet season, from April to October, represents 96 $\pm 3\%$ (1088.3 to 1499.7 mm) of the total 188 189 annual precipitation.

190 Table 2 presents the annual total precipitation (P_t) in mm, the percent total precipitation (%TP) in 191 percent and the interannual variability in % relative to the mean annual rainfall for the 2005-192 2009 period. The percent total precipitation %TP was calculated as the ratio between the annual 193 precipitation depth P_t and the collected rain depth Pc, as defined by WMO-GAW (report n° 160, 194 2004). The Percent Coverage Length (%PCL) has been annually and quarterly calculated during all the sampling period (report n° 160, 2004, Table 2). From July 2005 to December 2009, the 195 196 total rainfall amount is 6138 mm and the collected rain samples represent a total of 5706.1 mm 197 (530 rainy events collected). The mean collection rate is estimated at 93% and the PCL at 100% (Table 2), except for 2005. The percent Total Precipitation (%TP) in 2005 is around 53%. From 198 199 2006 to 2009 it ranges between 92% and 95%. In this study, annual mean values of VWM and 200 WD are calculated for the 2006-2009 period when all completeness criteria were verified. In 201 2005, according to the quarterly %PCL results, only data from July to December were used for

the computation of monthly average of Volume Weighted Mean (VWM) and Wet Deposition(WD).

According to all the parameters calculated in Table 2, in reference to WMO international standards, we assume that the precipitation collection at Djougou is representative of the studied period 2005-2009.

207

208 **3. 2. Analytical procedure**

209 The chemical analyses of the samples are performed at the Chemical Laboratory of the210 Laboratoire d'Aérologie (LA), Toulouse, France.

211 It includes measurements of pH and conductivity and determination of the inorganic (Na⁺, NH₄⁺,

212 K^+ , Mg^{2+} , Ca^{2+} , Cl^- , NO_3^- , SO_4^{2-}) and organic ions (HCOO⁻, CH_3COO^- , $C_2H_5COO^-$, $C_2O_4^{2-}$) by

213 ion chomatography as described in Galy-Lacaux and Modi, 1998. pH is measured with an ATI

Orion 350 instrument with a combined electrode (ATI Orion model 9252) filled with KCl (4 M) and satured with AgCl. Two standard solutions (WTW) at pH 4.01 and 7.00 are used for its

216 calibration. The precision is 0,01pH unit.

The ion chromatography analyses are performed using DIONEX DX500 and ICS 1000 ionic chromatographs with two automatic samplers (AS50). The eluents for anions and cations are NaOH and MSA, respectively. Certified ionic standards are used for IC calibration. Carbonates are analysed with the DX500, using an AS1 column with ionic exclusion and an isocratic mode $(100\% H_2O)$.

Since 1996, the Laboratoire d'Aérologie participates to the WMO-GAW precipitation quality assurance program twice a year. Results are available under the reference 700106 at the following address: <u>http://qasac-americas.org/</u>. Analytical performances of the Laboratoire d'Aérologie for the 2005-2009 period have been published in Laouali et al., 2012 using the ring diagrams representation. According to these WMO inter-comparison tests, analytical precision is estimated to be 5% or better for all ions, within the uncertainties on all measured values presented here.

229

230 **3.3. Data quality control**

To improve the quality of the IDAF dataset, the WMO quality criteria were applied to all the IDAF precipitation samples. These criteria were based on the calculation of ion sum (IS) and ion difference (ID) for each sample to consider the ionic balance (IB):

ACCEPTED MANUSCRIPT

- 235 $IS = \sum_{cations} C_i + \sum_{anions} C_i$ (1)
- 236 $ID = \sum_{cations} C_i \sum_{anions} C_i$ (2)

$$237 \qquad IB = \left(\frac{ID}{IS}\right) * 10^2 \tag{3}$$

- where:
- 239 C_i is the concentration of ion type in a specific sample, expressed in μ eq.L⁻¹.
- IS is the sum of all ion concentrations and ID is the difference between the sum of cation 240 concentrations and the sum of anion concentrations. IS and ID are expressed in $\mu eq.L^{-1}$. IB 241 expresses ID in percent of sum of all concentrations IS. WMO acceptance criteria are presented 242 in the WMO-GAW report n° 160 (2004). ID criteria have been calculated for all database i.e. 243 530 samples collected at Djougou (July 2005 - December 2009). Results indicate that 490 244 samples, i.e. 92% of collected samples, are in the WMO acceptance range and will be considered 245 in all the calculations presented in the result sections. 14 samples have been rejected from the 246 247 database because of very low precipitation depths, preventing from pH and conductivity measurements, and chemical analysis. The final database used in this paper corresponds to 476 248 249 samples on a total of 530, representing 90% of qualified samples.
- 250

4. Results and discussions

252

4.1. Annual volume - weighted mean precipitation concentrations and wet deposition

The annual volume-weighted mean concentrations (VWM) of ionic constituents in Djougou rainwater have been calculated using:

256 VMW (µeq.L⁻¹) =
$$\sum_{i=1}^{N} C_i P_i / \sum_{i=1}^{N} P_i$$
 (4)

Where, C_i is the ionic concentration for each element in μ eq.L⁻¹, P_i the precipitation amount for each rainy event in mm, and N the total number of rain events. Concentrations of H⁺ were calculated from measured pH values. The annual wet deposition (WD) expressed in kg.ha⁻¹.yr⁻¹ is calculated by multiplying the VWM in mg.L⁻¹ concentrations by the annual average rainfall amount (Pt in mm) according to equation 5.

262 $WD(kg.ha^{-1}.yr^{-1}) = VWM(mg.L^{-1})*\frac{P_t}{100}$ (5)

263 VWM concentration (μ eq.L⁻¹) and annual WD in precipitation over the five-year period (2005-264 2009) at the wet savanna site of Djougou are displayed in table 3. In 2005, samples have been

collected since July (after the beginning of the rainy season, May and June have not been 265 sampled). Table 2 indicates that collected rains represent only 53 % of the 2005 pluviometry. 266 267 For this reason, the year 2005 is excluded to calculate the mean characteristics of the chemical composition of rain over the study period. Table 3 presents the mean VWM and WD with 268 associated standard deviations during the 2006-2009 period. As a matter of fact, collected 269 270 samples in July, August September and October 2005 have a very good representativity with an 271 efficiency of collection comprised between 79 and 99% for these four months of the wet season. The most important ions in Djougou rainwater samples are carbonates ions, NH₄⁺ and Ca²⁺. 272 NH_4^+ and Ca²⁺ VWM concentrations represent 66% of the total cations VWM concentrations. 273 The carbonates and HCOO⁻ VWM concentrations represent 53.6% of the total anions VWM 274 concentrations. Afterwards, in decreasing order, we find NO₃, HCOO⁻, CH₃COO⁻, H⁺, SO₄²⁻,

concentrations. Afterwards, in decreasing order, we find NO₃⁻, HCOO⁻, CH₃COO⁻, H⁺, SO₄²⁻, Na⁺, Cl⁻, Mg²⁺, K⁺, and C₂H₅COO⁻. The concentration of cations follows a general pattern NH₄⁺ > Ca²⁺ > Na⁺ > Mg²⁺ > K⁺, while concentration of anions follows a general pattern Carbonates > HCOO⁻ > NO₃⁻ > CH₃COO⁻ > SO₄²⁻ > Cl⁻ > C₂O₄²⁻ > C₂H₅COO⁻.

279

280 4.1.1. Marine and terrigenous contributions

In order to identify the origin of elements in rainwater, sea salt contribution and corresponding enrichment factors have been calculated according to the method suggested by many authors (Keene et al., 1986; Chao and Wong, 2002; Quiterio et al., 2004) using equations 6 and 7.

- 284 Enrichment factors (EF) were calculated using equation 6.
- 285 $(EF)_x = [X/Na^+]_{rain} / [X/Na^+]_{seawater}$

(6)

- where, EFx is the enrichment factor of the species X, Na⁺ is used as the marine reference, 286 $(X/Na^{+})_{rain}$ is the ratio of the X ion amount to Na⁺ in rain, and $(X/Na^{+})_{seawater}$ is the ratio of 287 species X to Na⁺ in seawater. Reference values [X/Na]_{seawater} for the different ions are taken from 288 289 Keene et al. (1986) to compute EF for marine contribution. EF for marine contributions are calculated from mean VWM of K⁺, Cl⁻, Mg²⁺, SO₄²⁻, Ca²⁺ (Table 3). The sea-salt fraction (SSF) 290 for some selected ionic components X of rainwater is calculated considering the ionic proportion 291 to Na⁺ in seawater and suggesting that Na⁺ concentration represents the marine reference using 292 293 equation 7 (Keene et al., 1986; Singh et al., 2008; Pauliquevis et al., 2012).
- 294 $[X]_{ss} = [X/Na^+]_{seawater} x [Na^+]_{rainwater}$

(7)

In addition, a correlation analysis between the different ionic species has been performed using the Spearman Method for the 476 rain events in agreement with the WMO criteria (table 4). High correlation could indicate that concerned ions have the same origins or participate in a same chemical reaction. Results of sea salt fractions and enrichment factors for K^+ , Cl^- , Mg^{2+} , ACCEPTED MANUSCRIPT

 SO_4^{2-} , Ca^{2+} ions are given in table 5. The SSF for K⁺, Mg^{2+} , Ca^{2+} and SO_4^{2-} are estimated to be 299 around 4.2%, 41%, 1.3 % and 7.4 % respectively. EF_{marine} for Cl⁻ is lower than 1 showing that 300 301 Cl⁻ was almost 100% marine assuming that all the sodium is from marine source (Cao et al., 302 2009). The high correlation between Na⁺ and Cl⁻ (r = 0.93) suggests that both have mainly a marine origin. K^+ and Mg^{2+} are highly correlated with Na⁺ (r = 0.89, and r = 0.84, respectively) 303 and with Cl^{-} (r = 0.87, and r = 0.83, respectively) showing that they also have a marine origin. 304 K⁺, Mg²⁺ and SO₄²⁻ are also correlated with Ca²⁺ (r = 0.70, r = 0.93, r = 0.77 respectively) 305 emphasizing the contribution of the crustal source. Ouafo et al., (personal communication 2014) 306 307 have recently studied the chemical composition of the aerosols collected at Djougou from 2005 308 to 2009. This work indicates that during the wet season, the Particulate Organic Matter is 309 predominant, followed by dust and Elemental Carbon in both sizes (PM2.5 and PM10). These results point out the importance of biofuel combustion used for cooking, and biogenic emissions 310 during the wet season. This combustion source certainly explains one part of the potassium 311 signature measured in rains. The positive relationship between K^+ , Mg^{2+} , SO_4^{2-} and Ca^{2+} 312 313 confirms the importance of particles coming from the desert and semiarid regions in the 314 chemical composition of rainfall. The North African desert areas (Sahel and Sahara) are 315 probably the most important mineral aerosol source (Kaufman et al., 2005, Marticorena et al, 316 2010). Due to the partial dissolution of soil dust terrigenous components, rain in the wet savanna 317 of Benin is loaded with dissolved calcium and carbonates (calcite), which may account for a large part of the ionic concentrations of rainwater. In addition to calcite, dolomite, and gypsum, 318 the dissolution of other key minerals such as illite, smectite, palygorskite that compose African 319 dusts, explains the enrichment of Mg^{2+} , SO_4^{2-} and K⁺ (Avila et al., 1997). This result is similar 320 321 to that obtained in other African ecosystems and regions of the world such as in Asia (Loye-Pilot 322 et al., 1986; Sigha et al., 2003; Galy-Lacaux et al., 2009; Laouali et al., 2012, Kandler and 323 Shultz, 2007; Celle-Jeanton et al., 2009; Desboeufs et al. 2010; Kulshrestha et al., 2009).

324

325 4.1.2. Nitrogenous compounds

The chemical composition of rainwater at Djougou indicates that nitrogenous compound concentrations represent an important contribution, about 23% of the total ionic charge. Ammonium has the highest VWM concentration with $14.3 \pm 2.2 \,\mu eq.L^{-1}$. Nitrate concentration is $8.2 \pm 0.5 \,\mu eq.L^{-1}$ (Table 3). These results are in accordance with data obtained at the wet savanna site of Lamto where NH₄⁺ and NO₃⁻ are 16.8 $\mu eq.l^{-1}$ and 8.9 $\mu eq.L^{-1}$, respectively (Yoboué et al., 2005). NH₄⁺ is also the main nitrogenous ion found in the rain samples at the three dry savannas sites: Agoufou (25.2 μ eq.L⁻¹), Banizoumbou (17.9 μ eq.L⁻¹), Katibougou (19.1 μ eq.L⁻¹) (Laouali et al., 2012). Note that atmospheric monthly NH₃ surface concentrations (3.9±1.2 ppb) measured using passive sampling (Adon et al., 2010) are also higher than NO₂ (1.1±0.1 ppb) at the Djougou site.

336 Sigha et al., 2003 and Yoboue et al., 2005 suggested that ammonium content in precipitation 337 results from the inclusion of gaseous ammonia and particles contained in clouds and rainwater. 338 These inclusions are due to the prevailing emission sources around the studied site. Major 339 sources of NH₃ include bacterial decomposition of urea in animal excreta and emission by 340 natural or fertilized soils (Schlesinger and Hartley, 1992; Galy-lacaux and Modi, 1998). Biomass 341 burning during the dry season, domestic combustions and incomplete traffic sources all along the 342 year are the other principal sources of NH₃ (Delmas et al., 1995, Brocard et al., 1996; Lacaux et 343 Modi 1998, Laouali et al., 2012). To explain nitrate and ammonium concentration in rains, we assume that nitrogenous gaseous compounds such as NOx and NH₃ are related to main sources 344 345 such as biomass burning, biogenic NO emissions from soils, NH₃ volatilization and biofuel and 346 fossil fuel combustions (Junker and Liousse 2008, Delon et al., 2012, Galy-Lacaux and Delon, 347 2014, Liousse et al., 2014).

348

349 Figure 2 presents the relative contributions of each source, i.e. Biogenic NO, biofuel and incomplete traffic (BF), biomass burning (BB) and volatilization processes (Vol.). Fluxes are 350 351 calculated at a spatial resolution of 5° by 5° around the Djougou site from 2002 to 2007 with a monthly resolution. These calculations use both satellite data and simulation results, following 352 353 the methodology developed by Delon et al. (2012), and by Galy-Lacaux and Delon 2014. Biogenic NO emissions from soils have been simulated using a parameterization developed in 354 355 Delon et al. 2007. The contribution of domestic fires and incomplete traffic to NOx and NH₃ 356 emissions is estimated according to the work of Junker and Liousse, 2008 and Liousse et al., 357 (2014) based on African fuel consumption and specific emission factors. The contribution of 358 biomass burning fires is estimated according to Liousse et al., 2010, based on L3JRC burnt area 359 satellite product, Global Land Cover (GLC) vegetation map and data on burning efficiencies and 360 emission factors. No industrial sources are found in the area of Djougou. NH₃ volatilization is 361 computed from the N input by organic fertilization. Synthetic fertilization in West Africa is considered as negligible (Delon et al., 2012). N input by organic fertilization is the product of N 362 release by livestock (in kgN.animal⁻¹.yr⁻¹), by the animal population in Benin (Food and 363 Agriculture Organization, FAO, (2009) (http://kids.fao.org/glipha.). For Djougou, this N input is 364 estimated to be 8 kgN.ha⁻¹.yr⁻¹. 30% of this value volatilized as NH₃. the remaining 70% N stay 365

- in the soil and contribute to NO biogenic emission (Delon 2012, Galy –Lacaux and Delon 2014).
- 367 Uncertainties in the estimation of NH_3 volatilization is 50%, as described in Galy and Delon 368 2014, and reaches 60% for NH_3 and NOx biofuel emissions.
- 369 As a result, we can notice that NO in the wet savanna of Djougou is mainly produced by soil 370 emission and biomass burning (figure 2). NO is oxidized into NO₂ and HNO₃ by photochemical 371 reactions. HNO₃ is further scavenged by clouds. Simulations of biogenic NO soil emission at the Djougou site during the 2002-2007 period shows mean rates of 3.2 ± 0.6 kgN.ha⁻¹.yr⁻¹ during the 372 wet season and 2.3 \pm 1.2 kgN. ha⁻¹. yr⁻¹ as yearly mean (Figure 2). Biogenic NO fluxes from 373 soils strongly depend on soil humidity and are lower during the dry season, when microbial 374 375 activity at the origin of N formation in the soil is less active (Yienger and Levy, 1995; Meixner et al., 1997, Hudman et al., 2012). NH₃ is mainly produced by volatilization processes, biofuel 376 377 and biomass burning at the Djougou site.
- 378 In terms of nitrogenous particulate content in precipitation, gaseous ammonia is transformed into 379 particulate ammonium in the atmosphere and is associated with various anions to form 380 (NH₄)₂SO₄, NH₄Cl, and NH₄NO₃. NH₄NO₃ is formed by the reaction of HNO₃ with NH₃ on 381 moist soil surfaces, partly because of the formation of un-dissociated NH₄NO₃ when relative 382 humidity is more than 62% (Singh and Mondal 2008; Saxena et al., 1996). Nitrate in rainwater might be the result of homogenous and heterogeneous gas-phase transformations of NOx to 383 384 HNO₃, followed by reaction with NH₃ to form NH₄NO₃. Dominance of NH₄NO₃ has been reported in rainwater by many authors and reflects the influence of biodegradation and 385 agricultural activities. In this study, correlations between NH_4^+ and SO_4^{2-} (r =0.82), NH_4^+ and 386 Cl⁻ (r = 0.74), and between NH₄⁺ and NO₃⁻ (r = 0.86) confirm that ammonium is associated in 387 388 multiphase reactions.
- 389

390 4. 1.3. Acid contribution

391 The measured pH values in rainwater samples collected from 2005 to 2009 are between 3.96 and 392 7.47. 86% of rain samples pH range between 4.7 and 5.7. Figure 3 shows the pH distribution frequency. The median pH is 5.19 and corresponds to a mean VWM H^+ concentration of 6.46 ± 393 394 2,19 µeq.L⁻¹ During the studied period (2005-2009), 82% of rainy events had pH values less 395 than 5.60. 5.60 represents the pH value resulting from the equilibrium between atmospheric CO₂ 396 and pure distilled water. This result confirms that the majority of rainy events collected in 397 African wet savannas are acidic (Lacaux et al., 1992, Galy-Lacaux et al., 2009, Yoboue et al., 2005, Sigha et al., 2003). The highest pH values superior to 5.9 are essentially found in rain 398

ACCEPTED MANUSCRIF

399 samples with high concentration of calcium, carbonates and magnesium. This demonstrates the400 associated basic contribution of dust present in rain composition.

401 Annual acetic, formic, propionic and oxalic volume weighed mean concentrations were 402 calculated for the 2005-2009 period excluding data of 2007 because organic ions VWM could 403 not be measured for this year. Measured VWM concentrations of organic acids are relatively 404 high. Mean HCOO⁻ (formic) and CH₃COO⁻ (acetic) concentrations are 8.6 and 6.70 μ eq.L⁻¹, respectively. VWM concentrations of $C_2O_4^{2-}$ and $C_2H_5COO^{-}$ are lower by a factor of 7 and 15 405 respectively. HCOO⁻ and CH₃COO⁻ VWM concentrations are comparable to those measured at 406 407 the Lamto wet savanna site, and higher than in Congo (Dimonika Forest, Lacaux et al., 1992). 408 These concentrations represent about half of organic acids VWM concentrations measured in big 409 cities of the world such as Singapore or Sao Paulo (Vet et al., 2014).

410 In terms of concentration, the more important acids in the atmosphere are acetic and formic acids generally derived from the following sources: vegetation, biomass burning and bio fuel, 411 fossil fuel, agricultural emissions and soils (Paulot et al., 2011). Wet deposition is one of the 412 413 major sinks of organic acids. Therefore, at Djougou, the rain composition with high organic 414 acidity could be mainly explained by two strong sources: BVOC (Biogenic Volatile Organic 415 carbon) from vegetation and VOC from combustions. Saxton et al., (2007) have performed 416 BVOC measurements during the AMMA 2006 wet season at Djougou and have shown that 417 BVOC levels are high, especially for isoprene and monoterpene. For some specific species, levels in Benin are higher than VOC measurements performed in a forest of the North Congo 418 419 (Serca et al., 1998). On the other hand, the Djougou site is also influenced by VOC emissions from combustions. Ouafo et al., 2014 (personal communication) and Liousse et al., 2010 420 421 demonstrate that if biomass burning remains the major source of organic aerosols during the dry 422 season in Benin, domestic fires using fuelwood, charcoal and animal waste are also important 423 sources which remain stable all over the year and thus important during the wet season.

424 To evaluate the acidic contribution to the rain, we consider SO_4^{2-} , NO_3^{-} and $HCOO^{-}$, CH_3COO^{-} , 425 $C_2O_4^{2-}$ and $C_2H_5COO^{-}$ as the main acidifying components of rains, for mineral and organic 426 acidity respectively. We define the potential acidity (pA) as the sum of nitrate, sulfate, formate 427 and acetate VWM concentrations, supposing that all ions are associated with H⁺ (equation 8).

428
$$pA = \sum anions = [SO_4^{2-}] + [NO_3^{-}] + [HCOO^{-}] + [CH_3COO^{-}] + [C_2H_5COO^{-}] + [C_2O_4^{2-}]$$
 (8)

Using pA calculations, we also calculate the Fractional Acidity FA (Balasubramanian et al.,
2001, Cao et al., 2009, Cheng Y. et al., 2011) according to equation (9).

ACCEPTED MANUSCRIP

432
$$\sum FA = [H^+]/([SO_4^{2-}] + [NO_3^{-}] + [HCOO_{-}] + [CH_3COO_{-}] + [C_2H_5COO_{-}] + [C_2O_4^{2-}])$$
 (9)

According to Balasubramanian et al., (2001), if FA equals to 1, the acidity generated by acids is not neutralized at all. In Djougou precipitations, the annual average of FA is 0.23 indicating that about 77% of the rain acidity is neutralized by alkaline ions. The evaluation of the relative contribution of each anion to the Potential Free Acidity (PFA) of precipitation was determined using the following formula (10) (Dos Santos et al., 2008):

438
$$PFA = \frac{[X]}{\sum anions}$$
 (10)

where, [X] is the individual VWM concentration (µeq.L⁻¹) of the concerned anion. Relative 439 contributions of each organic and inorganic acid to the Potential Free Acidity in Djougou 440 rainwater are presented in Table 6. Relative contributions of organic and inorganic acids are 441 442 49.6% and 50.4% respectively. Assuming that all major organic and inorganic anions (NO₃, Cl⁻, SO_4^{2-} , HCOO⁻, CH₃COO⁻ and C₂O₄²⁻) measured in rainwater composition could be in the form of 443 free acids, the pA is estimated to be 28.6 μ eq.L⁻¹, leading to a pH of 4.5. This pH is lower than 444 445 the measured pH of 5.19. That means that a fraction of the acidity is neutralized, especially by alkaline species such as Ca²⁺, NH₄⁺. 446

447 Neutralization Factor NF has also been calculated to appreciate the neutralization of rainwater by 448 different alkaline ions NH_4^+ , Ca^{2+} , Mg^{2+} , and K^+ (Rastogi and Sarin, 2005, Celle-Jeanton et al. 449 2009). In this study, considering the significant VWM values of CH_3COO^- and $HCOO^-$, the 450 Neutralization Factor was calculated using equation (11):

451
$$NFx_i = \frac{[x_i]}{[NO_3^{-}] + [SO_4^{2^{-}}] + [HCOO_{-}] + [CH_3COO^{-}] + [C_2O_4^{2^{-}}] + [C_2H_5COO^{-}]}$$
 (11)

452 Where
$$x_i$$
 are cations of interest, and all ionic concentrations are expressed in μ eq.L⁻¹.

The NF values for NH_4^+ , Ca^{2+} , Mg^{2+} , and K^+ are 0.499, 0.464, 0.074 and 0,070 respectively. 453 These values represent 45%, 42%, 7% and 6% of the contribution to the neutralization process 454 respectively. These results show that NH_4^+ and Ca^{2+} are the main neutralization ions in 455 rainwater. The analysis of correlation coefficient shows that the acidity (H+) is not correlated to 456 mineral acids (NO₃⁻ and SO₄²⁻) (table 4). In addition, the good correlation between Ca²⁺ and 457 NO_3^- (r = 0.75) indicates the presence of heterogenous chemistry processes of neutralization 458 459 between alkaline dust particles and gaseous nitric acid. Galy-Lacaux et al., 2001 have shown that 460 this capture could be complete and could explain to a large extent the neutralization processes of 461 the rain potential acidity. This result has been widely emphasized in other parts of the world 462 where desert soil dust emissions influence rain chemistry, as for example in Spain or in the

463 Mediterranean basin (Avila, 1997, 1998; Herut et al., 2000), in Asia (Kulshrestha et al., 2003, 464 2005; Hu et al., 2003). H⁺ is only slightly correlated with HCOO⁻, CH₃COO⁻, C₂H₅COO⁻ and 465 $C_2O_4^{2-}$ (Table 4). One part of the organic acidity is neutralized by dissolved gases such as 466 ammonia, explaining the low remaining acidity (6.5 µeq.L⁻¹) compared to the pA (28.6µeq.L⁻¹). 467 This result is illustrated by the correlation coefficients between NH₄⁺ and all organic ions (r 468 varies from 0.55 to 0.74).

469

470 4. 2. Monthly variation of concentrations and wet deposition of chemical constituents at the 471 wet savanna site of Djougou

472 Mean monthly distribution of VWM concentrations are presented in Figure 4(a-d), for the main 473 chemical constituents grouped by sources contribution along the year, i.e: marine (4a), 474 terrigenous (4b), nitrogenous (4c) and organic (4d). Vertical bars indicate the standard deviation 475 while the mean monthly rain depth is superimposed on the monthly VWM ion concentrations. 476 Uncertainty bars for December, January and February are not plotted because of a too low 477 number of rains for these months (table 1).

478 Results show the large monthly difference in VWM concentrations for the main chemical 479 constituents in rainwater during the dry season compared to wet season. The first (January to 480 March) and last (November to December) rainfall event of a year presents very high monthly 481 VWM concentrations for the four groups of rain components. These high VWM concentration 482 values obtained during the dry season are due to dust particles in the atmosphere coming from 483 Harmattan winds and to gases emitted by biomass burning (figure 2).

In the core of the wet season (April to September), measured VWM concentrations are 2 to 20 484 times lower. Monthly NH_4^+ VWM varies from 230.9 in January to 9.4 µeq.L⁻¹ during the wet 485 season. Monthly Ca^{2+} VWM concentrations range from 130.5 to 7.2 µeq.L⁻¹; NO₃⁻¹ from 120.6 to 486 6.1 µeq.L⁻¹ and HCOO⁻, CH₃COO⁻, SO₄²⁻, K⁺, Mg²⁺, Cl⁻ and Na⁺ monthly VWM concentrations 487 vary respectively from 114 to 6.0 μ eq.L⁻¹, from 47.8 to 3.8 μ eq.L⁻¹, from 52.4 to 5.4 μ eq.L⁻¹, 488 from 37.1 to 1.1 μ eq.L⁻¹, from 48.5 to 1.2 μ eq.L⁻¹, from 34.4 to 2.4 μ eq.L⁻¹ and from 21.4 to 2.5 489 μ eq.L⁻¹. Seasonal VWM concentrations were calculated. Results indicates that VWM 490 491 concentration of major ions in Djougou rainwater are on average 5±2 higher in the dry season (November-March) than in the wet season (April-October). The impact of the high VWM 492 493 concentrations during the dry season on the annual VWM concentrations has been calculated, and shows that results are species dependent. Mg²⁺, NH₄⁺, Ca²⁺, K⁺, NO₃⁻ and CH₃COO⁻ VWM 494 495 concentrations during the dry season represent 15%, 11%, 11%, 10%, 7% and 8% of the mean annual VWM concentration, respectively. It represents only 2% or 3% for Na⁺, Cl⁻, SO₄²⁻ and 496

497 carbonates. These proportions show that dry season rains, representing only 4% of the total 498 annual rain depth contributes to about 10% of the total measured chemical composition of 499 precipitation. Equation (5) is used to compute mean monthly WD for the period (Figure 5). 500 Results suggest an opposite picture compared to monthly VWM repartition. WD is maximum 501 during the wet season from July to September and increases proportionally to the rain depth 502 amount. Maximum occurs in July and August.

503

504 **4.3 Inter-annual variability of rain chemistry**

505 At the IDAF site of Djougou, the total annual precipitation varies from 1144mm to 1539mm during the sampling period (2005-2009), with a mean of 1325mm. The variability of the 506 507 precipitation annual amount corresponds to $\pm 16\%$. pH values range from 3.96 to 7.47 and the annual mean pH is 5.19 with a maximum deviation of \pm 0.15. To investigate the inter-annual 508 509 variability of the rain chemical composition, the variation around the mean VWM concentrations has been calculated for groups of ionic components, representative of the different contributions 510 identified in previous sections. For the marine contribution, VWM concentrations of Na⁺, Cl⁻, 511 $ssCa^{2+}$, $ssMg^{2+}$, $ssSO_4^{2-}$ and ssK^+ are summed. For the nitrogenous and the terrigenous 512 contribution, of the sum of NO_3^- and NH_4^+ and carbonate ions, $nssCa^{2+}$, $nssMg^{2+}$, $nssK^+$ and 513 $nssSO_4^{2-}$ VWM concentrations are considered, respectively. Finally, the group representing the 514 organic contribution is composed of organic ions, HCOO⁻, CH₃COO⁻, C₂O₄²⁻ and C₂H₅COO⁻. 515 For the acidic contribution H⁺ VWM concentration is used, calculated from pH values. Results 516 show that the marine contribution varies from 5.4 to 11.5 μ eq.L⁻¹ with a mean value of 8.8±2.56 517 μ eq.L⁻¹. The nitrogenous contributions vary from 20.3 to 25.3 μ eq.L⁻¹ with a mean value of 22.5 518 $\pm 2.2 \,\mu \text{eg.L}^{-1}$. The terrigenous contribution ranges from 36.7 to 49.8 $\mu \text{eg.L}^{-1}$ with a mean value of 519 44.0±6.4 µe.L⁻¹. The VWM concentration related to the organic source varies from 8.3 to 17.7 520 $\mu eq.L^{-1}$ with a mean value of 14.2 ±5.1 $\mu eq.L^{-1}$. Ion H⁺ VWM concentrations range from 4.5 to 521 8.9 μ eq.L⁻¹ with a mean value of 6.46 μ eq.L⁻¹. At Djougou, the inter-annual variation of rain 522 chemical composition, through the analysis of the different sources contribution, indicates that 523 the marine, the nitrogenous, the organic and the terrigenous contributions vary around 29%, 524 10%, 36% and 15% respectively around the mean calculated for the period 2005-2009. The 525 mean total ionic charge of rain samples is between 93.0 and 98.9 μ eq.L⁻¹. Even if differences in 526 527 the total ionic charge are measured, with a minimum in 2007, wet deposition increases from 528 2006 to 2009 and follows the same pattern as the rainfall gradient. The total mean annual WD for this period is 51.3kg.ha⁻¹.yr⁻¹. During the experimental period, the WD varied from 42 kg.ha⁻¹ 529 ¹.yr⁻¹ in 2006 to 59.7 kg.ha⁻¹.yr⁻¹ in 2009. The total mean WD does not take into account data 530

531 from 2007 because organic ions VWM could not be measured for this year. S deposition is calculated from SO_4^{2-} , and N deposition from NO_3^{-} and NH_4^{+} (Table 3). The results show that 532 sulfur wet deposition, in kg.ha⁻¹.yr⁻¹ varies from 1.28 to 1.38, with a mean value of 1.31. 533 Nitrogen wet deposition ranges from 3.4 to 4.6 kg.ha⁻¹.yr⁻¹, with a mean value of 3.9 ± 0.6 kg.ha⁻¹.yr⁻¹ 534 ¹.yr⁻¹. The computation of standard deviation on VWM and WD from 2006 to 2009 indicates that 535 536 concentration and deposition variations never exceed 20%. WD interannual variability for dry and wet season has been computed. During the dry season, Mg^{2+} , NH_4^+ , Ca^{2+} , K^+ and NO_3^- 537 present a variation of 21%, 13%, 15%, 17% and 10% respectively. Cl⁻, SO₄²⁻, HCOO⁻, CH₃COO⁻, 538 539 $C_{2}H_{5}COO^{-}$, $C_{2}O_{4}^{--}$ and carbonates vary within 9%, 7%, 15% 14% 13%, 16% and 4% respectively 540 during the period 2005-2009. Overall, wet deposition during the dry season months represents an 541 average of 8% of the total annual wet deposition. That means that 92% of deposition fluxes 542 occur from april to october. However, the results show that the wet deposition measured at Diougou during the dry season accounts for up to 20% of the annual wet deposition for some 543 species, namely magnesium and organic acids, which is not negligible. We assume that biomass 544 545 burning during the dry season months affects significantly rain chemistry of the first rainy events 546 with emissions of organic compounds.

547

548 **5. Discussion and conclusions**

549

The results and analysis examined in the previous sections allow us to comment on several aspects of rainwater chemistry in the wet savanna site of Djougou, and to make a comparison with other sites on the transect dry savanna-wet savanna and forest in West and Central Africa.

553 The mean pH value of 5.19 measured in Djougou precipitation is close to results obtained in the 554 wet savanna site of Lamto in Côte d'Ivoire (5.16, Yoboué et al., 2005). The acidity in the wet 555 savanna of Djougou is the result of a mixture of inorganic and organic acids, where the organic acids (HCOOH, CH₃COOH, C₂H₅COOH and H₂C₂O₄) are responsible for 49% of the potential 556 acidity. NH_4^+ and Ca^{2+} are identified as the main neutralization ions for the acidity of rainwater 557 558 in Djougou. The variation of these compounds and their chemical association regulate the acidity 559 which increases from dry savanna to forest. Higher pH are measured in dry savannas at Banizoumbou in Niger (5.75), at Katibougou and Agoufou in Mali (5.54) and (6.28), 560 561 respectively (Laouali et al., 2012). In the equatorial forest at Zoetele in Cameroon, acidic pH is 562 measured (pH=4.92), (Sigha et al. 2003). This pH is comparable to low values of pH measured in the dry savannas sites of South Africa (Louis Trischardt: 4.91 and Amersfoort: 4.32) 563 564 (Mpephya et al., 2004, 2006) affected by anthropogenic sources. To compare the mean chemical

characteristics of precipitation in the wet savanna of Djougou with other IDAF sites, we have 565 566 calculated the mean contribution of marine, nitrogenous, terrigenous and acidic species for all 567 the sites over the studied period. This calculation is done according to results published for dry 568 savannas by Galy-Lacaux et al., (2009), Laouali et al., (2012), for the wet savanna of Lamto by 569 Yoboué et al., 2005 and for the forest by Sigha et al., 2003. These papers present studies of rain 570 data collection and associated chemical analysis integrated over 4 to 10 years. Figure 6 (a, b, c, 571 d) presents the contributions of groups of species in % for the wet savanna of Djougou in Benin 572 (Figure 6a) and Lamto in Ivory Coast (Figure 6b), the dry savanna of Banizoumbou in Niger 573 (Figure 6c) and the forest of Zoetele (Figure 6d). The terrigenous contribution represents 55% of 574 the total composition at the dry savanna site of Banizoumbou whereas it represents 46% in 575 Djougou and 34% in Lamto. Nitrogenous contribution in Lamto is 24%, 23% in Djougou, 24% 576 in Zoetele and 21% in Banizoumbou. To investigate the relative contribution of particles and gases in rainwater, we applied the methodology proposed by Yoboue et al., 2005 to our study. 577 578 We calculate the relative particulate contribution (PC) and the relative gaseous contribution (GC) 579 using the mean chemical composition measured in Djougou for the period 2006-2009. Mean GC 580 is 57% and mean PC is 43% in Djougou precipitation. For the wet savanna of Lamto, Yoboué et 581 al., 2005 indicates a GC of 58% and a PC of 42%. In the dry savanna site of Banizoumbou, 582 results give 30 % for GC and 70% for PC (Galy Lacaux et al., 2009) and for the forest of Zoetele 583 Sigha et al., 2003 report 50% of GC and 50% of PC. These results show that the gaseous 584 contribution in rainwater is more important in wet savanna and forest ecosystems than in dry 585 savanna, where particulate contributions dominates the chemical composition of rain. The 586 sources of nitrogenous compounds have been identified in this study as significative at Djougou 587 all year. The main nitrogenous sources are the biomass burning and soils during the dry season 588 and vegetation and soil sources during the wet season. The analysis of the identified 589 contributions suggests that the precipitation chemistry at Djougou is influenced by a combination 590 of sources. Four main contributions have been identified. It includes the terrigenous contribution 591 (soil and dust), the nitrogenous contribution (biomass burning, livestock, biofuel and biogenic 592 emissions), the marine and the organic contributions. The computation of the inter-annual 593 variability of wet deposition at Djougou (2005-2009) is in the range of 20±7 % for marine, 594 terrigenous, organic, nitrogenous and acidic contributions respectively. The largest uncertainties 595 concern the concentrations of organic acids due to difficulties in sample preservation. The 596 seasonal analysis of the wet deposition (WD) shows that its value during the wet season 597 represents an average of 92 % of the wet annual deposition. This seasonal analysis has also 598 shown that rainy events during the dry season months are strongly affected by biomass and biofuel combustion sources and charged in organic acidity, explaining 20% of the organic acidsmeasured in annual chemical composition of precipitation.

601 To conclude, this study describes 4-5 years of continuous measurement of rain chemistry in the 602 wet savanna site of Djougou in Benin. The rainwater chemistry presented in this work may be considered as background estimation for Benin and responds to concerns of climate change in a 603 604 tropical region where limited databases are available. These data provide an ideal baseline 605 against which changes in rainwater chemistry as a result of local and regional land use may 606 occur. In this way, the IDAF project based on a long term monitoring of atmospheric deposition 607 should help to document possible trends in Africa, a continent where demographic pressure, land 608 use change and atmospheric emissions could strongly evolve in the future.

- 609
- 610
- 611

612 Acknowlegements

This study was part of the IDAF (IGAC/DEBITS/AFRICA) project. It has been supported by the CNRS/INSU (Centre National de la Recherche Scientifique). The authors thank the IRD (Institut de Recherche pour le Developpement) in Benin for assistance and the AUF (Agence Universitaire pour la Francophonie) for a financial support to Mr. Akpo's working stay in the Laboratoire d'Aérologie in Toulouse France within the framework of this study. We also thank AMMA – Catch regional observing system and particularly Marielle Gosset for meteorological data.

- 620
- 621
- 622

623

624625 Références

- Adon, M., Galy-Lacaux, C.,. Yoboue, V., Delon, C., Lacaux, J. P., Castera, P., Gardrat, E.,
 Pienaar, J., Al Ourabi, H., Dungall, L., Diop, B., Sigha, L., Akpo, A., Lavenu, F., and
 Mougin, E., 2010. Long-term measurements of sulphur dioxide, nitrogen dioxide,
 ammonia, nitric acid and ozone in Africa using passive samplers, Atmos. Chem. Phys., 10,
 7467 -7487.
- Avila, A., Queralt-Mitjans, I., and Alarcon, M.,1997. Minerological composition of Africa dust
 delivered by red rains over northeastern Spain,, J. Geophys. Res., 102(D18), 21977–
 21996.
- Avila, A., Alarcon, M. and Queralt-Mitjans, I.,1998. The chemical composition of dust
 transported in red rains-Its contribution to the biogeochemical cycle of a holm oak forest in
 Catalonia (Spain), Atmos. Environ., 32, 179-191.
- Balasubramanian , R., Victor, T., Chun, N., 2001. Chemical and statistical analysis of
 precipitation in Singapore, Water, Air and Soil Pollution, 130, 451-456.

- 639 Bobbink, R., Hicks, K., Galloway, J., Spranger, T., Alkemade, R., Ashmore, M., Bustamante, 640 M., Cinderby, S., Davidson, E., Dentener, F., Emmett, B., Erisman, J. W., Fenn, M., 641 Mari, C.H., Reeves, C.E., Law, K.S., Ancellet, G., Hernández, M.D.A., Barret, B., 642 Bechara, J., Borbon, B., Bouarar, I., Cairo, F., Commane, R., Delon, C., Evans, M.J., 643 Fierli, F., Floquet, C., Galy-Lacaux, C., Heard, D.E., Homan, C.D., Ingham, T., Larsen, 644 N., Lewis, A.C., Liousse, C., Murphy, J. G., Orlandi, E., Oram, D.E., Saunois, M., Serça, 645 D., Stewart, D.J., Stone, D., Thouret, V., van Velthoven, P., Williams, J.E., 2010. Atmospheric composition of West Africa: highlights from the AMMA international 646 647 program, accepté dans Atmospheric Science Letter,
- Brimbecombe, P. Hara, H., Houle, D., Novak, M., 2007. Acid rain-deposition to recovery. Water
 Air Soil Pollution: Focus, vol. 7, Issues 1-3
- Brocard, D., Lacaux, C., Lacaux, J.P., Kouadio, G., Yoboué, V., 1996. Emissions from the
 combustion of biofuels in western Africa. In: Levine, J.S. (Ed.), Global Biomass Burning.
 MIT Press, Cambridge.
- Cao , Y.-Z., Wang, S., Zhang, Gan, Luo, J. and Lu, S., 2009. Chemical characteristics of wet
 precipitation at an urban site of Guangzhou, South China, Atmos. Res., 94, 462-469.
- 655 Chao, C.Y., Wong, K.K., 2002. Residential indoor PM10 and PM2.5 in Hong Kong and the 656 element composition. Atmos. Environ. 36, 265-277
- 657 Celle-Jeanton, H., Travi, Y., Loÿe –Pilot, M.-D., Huneau, F. And Bertrand, G., 2009. Rainwater
 658 chemistry at a Mediterranean inland station (Avignon, France) : local contribution versus
 659 long-range supply Atmos. Res., 91, 118-126.

- 661 Cheng, Y., Liu Y., Huo, M., Sun, Q., Wang, H., Chen, Z., Bai, Y., 2011. Chemical characteristics
 662 of precipitation at Nanping Mandang Mountain in Eastern China during spring, Journ. Of
 663 Env. Sci. 23(8), 1350-1358.
- Delon, C., Galy-Lacaux, C., Adon, M., Liousse, C., Serça, D., Diop, B., Akpo, A., 2012.
 Nitrogen compounds emission and deposition inWest African ecosystems: comparison between wet and dry savanna, Biogeosciences, 9, 385–402.
- Delon, C., Galy-Lacaux, C., Boone, A., Liousse, C., Serça, D., Adon, M., Diop, B., Akpo, A.,
 Lavenu, F., Mougin, E. and Timouk, F. , 2010. Atmospheric nitrogen budget in Sahelian
 dry savannas, Atmos. Chem. Phys., 10,2691-2708.
- Delon C., D. Serça, C. Boissard, R. Dupont, A. Dutot, P. Laville, P. De Rosnay, R. Delmas.,
 2007, Soil NO emissions modelling using Artificial Neural Network, Tellus B, 59B, 502513.
- Depraetere, C., Gosset, M., Ploix S., Laurent H., 2009. The organization and kinematics of
 tropical rainfall systems ground tracked at mesoscale with gages: First results from the
 campaigns 1999–2006 on the Upper Ouémé Valley (Benin)
- 676 Desboeufs, K., Journet, E., Rajot, J.-L., Chevaillier, S., Triquet, S., Formenti, P. and Zakou,
 677 A., 2010. Chemical properties of rain events during the AMMA campaign: an evidence of
 678 dust and biogenic influence in the convective systems, Atmos. Chem. Phys. Discuss., 10,
 679 15263-15293.
- Dos Santos, M., A., Illanes, C., F., Fornaro, A. And Pedrotti, J.J., 2007. Acid rain in downtown
 Sao Paulo City, Brazil, Water Air Soil Pollut., 7, 85-92.
- 682 Fowler, D., Pilegaard, K., Sutton, M.A., Ambus, P., Raivonen, M., Duyzer, J., Simpson, D., Schjoerring, J.K., Neftel, A., Burkhardt, J., Daemmgen, 683 Fagerli, Н., U.. 684 Neivrink, J., Personne, E., Wichink-Kruit, R., Butterbach-Bahl, K., Flechard, C., Tuovinen, J.P., Coyle, M., Gerosa, G., Loubet, B., Altimir, N., Gruenhage, L., Ammann, 685 686 C., Cieslik, S., Paoletti, E., Mikkelsen, T.N., Ro-Poulsen, H., Cellier, P., Cape, J.N., Horvath, L., Loreto, F., Niinemets, U., Palmer, P.I., Rinne, J., Misztal, P., Nemitz, 687 688 E., Nilsson, D., Pryor, S., Gallagher, M.W., Vesala, T., Skiba, U., Brueggemann,

- N.,Zechmeister-Boltenstern, S., Williams, J., O'Dowd, C., Facchini, M.C., de Leeuw,G.,
 Flossman, A., Chaumerliac, N., Erisman, J.W., 2009. Atmospheric composition change:
 ecosystems and atmosphere exchange 43, 5192–5263
- 692 Galy-Lacaux, C. and Delon, C., 2014. Nitrogen emission and deposition budget in West and
 693 Central. Environ. Res. Lett. 9 125002, 2014, doi:10.1088/1748-9326/9/12/125002.
- 694 Galy-Lacaux, C. and Modi, A. I.,1998. Precipitation chemistry in the Sahelian savanna of Niger,
 695 Africa, J. Atm. Chem., 30, 319 343.
- 696 Galy- Lacaux, C., Laouali, D., Descroix, L.,and Liousse, C., 2009. Long term precipitation
 697 chemistry and wet deposition in a remote dry savanna site in Africa (Niger) Atmos. Chem.
 698 Phys.,9, 1579-1595.
- Galy-Lacaux, C., Carmichaël, G. R., Song, C. H., Lacaux, J. P., and Modi, I., 2001.
 Heterogenous processes involving nitrogenous compounds and Saharan dust inferred from measurements and model calculations Region, J. Geophys. Res., 106, 12559–12578.
- Herut, B., Starinsky, A.,Katz, A., Rosenfeld, D., 2000. Relationship between the acidity and
 chemical composition of rainwater and climatological conditions along a transition zone
 between large deserts and Mediterranean climate, Israel. Atmospheric environment 34,
 1281-1292.
- Hu, G. P., Balasubramanian, R., Wu, C. D.,2003. Chemical characterization of rainwater in Singapore. Chemosphere 51,747-755.
- Hudman, R. C., Moore, N. E., Mebust, A. K., Martin, R. V., Russell, A. R., Valin, L. C., Cohen,
 R. C.,2012. Steps towards a mechanistic model of global soil nitric oxide emis-sions:
 implementation and space based-constraints, Atmos. Chem. Phys., 12, 7779–7795.
 doi:10.5194/acp-12-7779-.
- IGAC, 2003. Atmospheric chemistry in a changing word, An Integration and Synthesis of
 Decade of Tropospheric chemistry Research, Series: Global Change-The IGBP Series,
 Brasseur, Guy P.,Prinn, Ronald, G., Pszenny, Alexander, A. P. (eds.), Issue XIV, 300 p.
 131 illus., Hardcover. W. H. Freeman and Company, New York, 446 pp.
- 716 IPCC, 2007. The Physical Science Basis. Contribution of Working Group I to the Fourth
 717 Assessment Report of the Intergovernmental Panel on Climate Change. Cambridge
 718 University Press, New York, USA. Available at: http://www.ipcc.ch/
- Junker, C., Liousse, C., 2008. A global emission inventory of carbonaceous aerosol including
 fossil fuel and biofuel sources for the period 1860–1997. Atmospheric Chemistry and
 Physics 8, 1–13.
- Kamagaté, B., Séguis, L., Favreau, G., Seidel, J.-L., Descloitres, M., Affaton, P., 2007.
 Processus et bilan des flux hydriques d'un bassin versant de milieu tropical de socle
 au Bénin (Donga, haut Ouémé), Comptes Rendus Geoscience Vol. 339, N° 6, pp. 418-429.
- Kandler, K., Schutz, L., 2007. Climatology of the average water-soluble volume fraction of
 atmospheric aerosol. Atmospheric Research 83, 77–92.
- Kaufman, Y. J., Koren, I., Remer, L.A., Tanre, D., Ginoux, P., Fan, S., 2005. Dust transport and deposition observed from the Terra- Moderate resolution Imaging Spectroradiometer (MODIS) spacecraft over the Atlantic Ocean. J. Geophys. Res. 110 (D24202). Doi: 10.1029/2003JD004436.
- Keene, W. C., Pszenny, A. A., Galloway, J. N., 1986 and Hartley, M. E.: Sea-salt corrections and
 interpretation of constituent ratios in marine precipitation, J. Geophys. Res. 91, 6647–6658.
- Kulshrestha, A., Satsangi, P.G., Masih, J., Taneja, A., 2009. Metal concentration of PM2.5 and
 PM10 particles and seasonal variations in urban and rural environment of Agra, India. Sci.
 Tot. Env. 407, 6196-6204.
- Kulshrestha, U. C., Granat, L., Engardt, M., and Rodhe, H., 2005. Reviewof precipitation
 monitoring studies in India-a search for region patterns, Atmos. Environ., 39, 7403–7419.

ACCEPTED MANUSCRIPT

- Kulshrestha, U. C., Kulshrestha, M. J., Sekar, R., Sastry, G. S. R., and Vairamani, M.,2003.
 Chemical characteristics of rainwater at an urban site of south-central India, Atmos.
 Environ., 30, 4149–4154.
- Lacaux, J., P., Delmas, R., Kouadio, G., Cros, B., and Andreae, M., O., 1992. Precipitation
 chemistry In the Mayombe Forest of equatorial Africa, Journal of Geophysical Research,
 Vol. 97, 6195-6206.
- 744 Laj, P., Klausen, J., Bilde, M., Plab-Duelmer, C., Pappalardo, G., Clerbaux, C., Baltensperger, 745 U., Hjorth, J., Simpson, D., Reimann, S., Coheur, P.-F., Richter, A., DeMaziere, M., 746 Rudich, Y., McFiggans, G., Torseth, K., Wiedensohler, A., Morin, S., Schulz, M., Allan, J., Attie, J.-L., Barnes, I., Birmilli, W., Cammas, P., Dommen, J., Dorn, H.-P., Fowler, D., 747 748 Fuzzi, J.-S., Glasius, M., Granier, C., Hermann, M., Isaksen, I., Kinne, S., Koren, I., Madonna, F., Maione, M., Massling, A., Moehler, O., Mona, L., Monks, P.S., Muller, D., 749 750 Muller, T., Orphal, J., Peuch, V.-H., Stratmann, F., Tanre, D., Tyndall, G., Riziq, A.A., Van 751 Roozendael, M., Villani, P., Wehner, B., Wex, H., Zardini, A.A., 2009. Measuring
- Atmoshheric composition change 43,5345–5406.
- Laouali, D., Galy-Lacaux, C., Diop, B., Delon C., Orange, D., Lacaux, J., P., Akpo A., Lavenu,
 F., Gardrat E., Castera, P., 2012. Long term monitoring of the chemical composition of
 precipitation and wet deposition fluxes over three Sahelian savannas, Atmos. Environ.50,
 314-327.
- Le Barbé ,L., Lebel, T., and Tapsoba, D., 2002. Rainfall variability in West Africa during the
 years 1950-1990, J. Climate, 15,187-202.
- Le Lay, M., Galle, S., 2005. Variabilité interannuelle et intrasaisonnière des pluies aux échelles
 hydrologiques. La mousson Ouest Africaine en climat soudanien. Hydro. Sc. Journ.,
 50(3).
- Lebel, T.,Parker, D., Bourles, B., Flamant, C., Marticorena, B., Peugeot, C.,Gaye, A., Haywood,
 J., Mougin, E., Polcher, J., Redelsperger, J-L, and Thorncroft, C. D., 2009. The AMMA
 field campaigns: Multiscale and multidisciplinary observations in the West African region,
 Quarterly Journal of the Royal Meteorological Society.
- Liousse C., Guillaume, B., Grégoire, J.,M., Mallet, M., Galy, C., Pont, V., Akpo, A., Bedou M.,
 Castéra, P., Dungall, L.,Gardrat, E., Granier, C., Konaré, A., Malavelle, F., Mariscal, A.,
 Mieville, A., Rosset, R., Serça, D.,Solmon, F., Tummon, F., Assamoi, E., Yoboué, V. and
 Van Velthoven, P., 2010. Updated African biomass burning emission inventories in the
 framework of the AMMA IDAF program, with an evaluation of combustion aerosols ,
 Atmos. Chem. Phys., 10, 9631 9646.
- Liousse, C., Assamoi, E., Criqui, P., Granier, C., and Rosset, R. (2014). Explosive growth in
 African combustion emissions from 2005 to 2030. *Environmental Research Letters*, 9(3),
 035003. doi:10.1088/1748-9326/9/3/035003
- 775
- Löye-Pilot, M. D., Martin, J. M., and Morelli, J., 1986. Influence of Saharan dust on the rain
 acidity and atmospheric input to the Mediterranean, Nature, 321, 427–428.
- Mari, C. H., Reeves, C.E., Law, K.S., Ancellet, G., Andres-Hernandez, M. D., Barret, B.,
 Bechara, J., Borbon, A., Bouarar, I., Cairo, F., Commane, R., Delon, C., Evans, M.J.,
 Fierli, F., Floquet, C., Galy-Lacaux, C., Heard D.E., Homan C.D., Ingham T., Larsen N.,
 Lewis A.C., Liousse, C., Murphy, J.G., Orlandi, E., Oram, D.E., Saunois ,M., Serca, D.,
 Stewart, D.J., Stone, D., Thouret, V., van Velthoven, P., Williams, J.E., 2010. Atmospheric
 composition of West Africa: highlights from the AMMA international program, *ATMOS SCI LETT*, **12**, pp.13-18. doi: 10.1002/asl.289.
- Marticorena, B., Chatenet, B., Rajot, J. L., Traoré, S., Coulibaly, M., Diallo, A., Koné, I., Maman, A.,
 NDiaye, T., and Zakou, A.: Temporal variability of mineral dust concentrations over West

ACCEPTED MANUSCRIPT

- 787 Africa: analyses of a pluriannual monitoring from the AMMA Sahelian Dust Transect, 2010
 788 Atmos. Chem. Phys., 10, 8899–8915, doi: 10.5194/acp-10-8899-2010
- 789
- Mayaux,P., Bartholomé, E.,E., Fritz, S., and Belward, A., 2004. A new land-cover map of Africa
 for the year 2000, J. Biogeography, 31, 861-877.
- Meixner, F. X., Fickinger, T., Marufu, L., Serça, D., Nathaus, F. J., Makina, E., Mukurumbira,
 L., and Andreae, M. O., 1997. Preliminary results on nitric oxide emission from a southern
 African sources Nutr. Curl. Astronomy 48, 122, 128
- African savanna ecosystem, Nutr. Cycl. Agroecosys., 48, 123–138.
- Millenium Ecosystem Assessment Ecosystems and Human Well-Being: Synthesis 2005. Island
 Press.Washington D.C.
- Monks, P.S., Granier, C., Fuzzi, S., Stohl, A., Williams, M., Akimoto, H., Amman, M.,
 Baklanov,A.,Baltensperger,U.,Bey,I.,Blake,N.,Blake,R.S.,Carslaw,K.,Cooper,O.R.,
- 801 Dentener, F., Fowler, D., Fragkou, E., Frost, G., Generoso, S., Ginoux, P., Grewe, 802 V., Guenther, A., Hansson, H.C., Henne, S., Hjorth, J., Hofzumahaus, A., Huntrieser, H., 803 Isaksen, I.S.A., Jenkin, M.E., Kaiser, J., Kanakidou, M., Klimont, Z., Kulmala, M., Laj, P., Lawrene 804 , M.G., Lee, J.D., Liousse, C., Maione, M., McFiggans, G., Metzger, A., Mieville, A., 805 Moussiopoulos, N., Orlando, J.J., O'Dowd, C., Palmer, P.I., Parrish, D., Petzold, A., Platt, 806 U., Poschl, U., Prevot, A.S.H., Reeves, C.E., Reiman, S., Rudich, Y., Sellegri, K., Steinbrecher, R., Simpson, D., ten Brink, H., Theloke, J., van der Werf, G., Vautard, R., 807 808 Vestreng, V., Vlachokostas, Ch., von Glasow, R., 2009. Atmospheric composition 809 change – global and regional air quality 43, 5268–5350.
- 810 Mougin, E., Hiernaux, P., Kergoat, L., Grippa, M., de Rosnay, P., Timouk, F., Dantec, L. V., 811 Demarez, V., Lavenu, F., Arjounin, M., Lebel, T., Soumaguel, N., Ceschia, E., Mougenot, 812 B., Baup, F., Frappart, F., Frison, P. L., Gardelle, J., Gruhier, C., Jarlan, L., Mangiarotti, S., 813 Sanou, B., Tracol, Y., Guichard, F., Trichon, V., Diarra, L., Soumar, A., Koité, M., 814 Dembélé, F., Lloyd, C., Hanan, N. P., Damesin, C., Delon, C., Serça, D., Galy-Lacaux, C., 815 Seghieri, J., Becerra, S., Dia, H., Gangneron, F. & Mazzega, P., 2009. The AMMA-816 CATCH Gourma observatory site in Mali: Relating climatic variations to changes in 817 vegetation, surface hydrology, fluxes and natural resources. IN Journal of Hydrology, 375. 818 14-33.
- Mphepya, J. N., Pienaar, J. J., Galy-Lacaux, C., Held, G., and Turner, C. R., 2004. Precipitation
 Chemistry in Semi-Arid Areas of Southern Africa: A Case Study of a Rural and an
 industrial Site, J. Atmos. Chem., 47, 1–24.
- Mphepya, J. N., Galy-Lacaux, C., Lacaux, J. P., Held, G., and Pienaar, J. J., 2006. Precipitation
 Chemistry and Wet Deposition in Kruger National Park, South Africa, J. Atmos., 53, 169–
 183.
- Murphy, J.,G., Oram, D., E., and Reeves, C. E., 2010. Measurements of volatile organic
 compounds over West Africa, Atm. Chem. Phys. Vol. 10, 5281.
- Ouafo-Leumbe, M., Galy-Lacaux, C., Liousse, C., Pont, V., Akpo, A., Doumbia, T., Gardrat, E.,
 Castera, P. Zouiten, C. Ekodeck, G. E., 2014. Chemical composition and sources of
 atmospheric aerosols at Djougou (Benin), personal communication 2014.
- Pauliquevis, T., Lara, L. L., Antunes, M. L. and Artaxo, P., 2012. Aerosol and precipitation
 chemistry measurements in a remote site in Central Amazonia: the role of biogenic
 contribution, Atmos. Chem. Phys., 12, 4987-5015.
- Paulot, F., Wunch, D., Crounse, J. D., Toon, G. C., Millet, D. B., De Carlo P. F., Vigouroux, C.
 Deutscher, N. M., Gonz´alez Abad, G., Notholt, J. Warneke, T. Hannigan, J. W.,
 Warneke, C., de Gouw, J. A., Dunlea, E. J., De Mazière M., Griffith, D. W. T., Bernath, P.,

- Jimenez, J. L., and Wennberg, P. O., 2011. Importance of secondary sources in the
 atmospheric budgets of formic and acetic acids, Atmos. Chem. Phys., 11, 1989–2003.
- 838 Pienaar, J. J. 2005. Proposal of a new IGAC II task: DEBITS II (Deposition of
 839 BiogeochemicallyImportantTrace Species), available at:
 840 http://www.igac.noaa.gov/DEBITS.php.
- Quiterio, S.L., Sousa, D.S., Célia, R., Arbilla, G., 2004. Escaleira: metals in airborne particulate
 matter in the industrial district of SantaCruz, Rio de Janeiro, in an annual period. Atmos.
 Environ. 38, 321-331.
- Rastogi, N. And Sarin, M. M., 2005. Chemical characteristics of individual rain events from
 semi-arid region in India: Three-year study, Atmos. Env., 39, 3313-3323
- 847 Saxena, A., Kulshrestha, U.C., Kumar, N., Kumari, K.M., Srivastava, S.S., 1996.
- 848 Characterization of precipitation at Agra. Atmos. Environ. 30 (20).

- Saxton, J., E., Lewis, A., C., Kettlewell, J., H.,Ozel, M.,Z., Gogus F., Boni., Y., Korogone, S. O.,
 U., and Serça, D., 2007. Isoprene and monoterpene measurements in a secondary forest in
 northern Benin, Atmos. Chem. Phys., 7, 4095 4106.
- Schlesinger, W. H., Hartley, A.E., 1992. A global budget for atmospheric NH₃.
 Biogeochemistry, 15 (1992), pp. 191–211.
- Seghieri, J., Vescovo, A., Padel, K., Soubie , R., Arjounin, M., Boulain, N., de Rosnay , P.,
 Galle , S., Gosset, M., Mouctar, A. H., Peugeot, C., Timouk, F., 2009. Relationships
 between climate, soil moisture and phenology of the woody cover in two sites located
 along the West African latitudinal gradient, Journ. Of Hydrology , vol. 375, Issues 1-2, 7889.
- Serça, D., Delmas, R., Le Roux, X., Parson, D. A. B., Scholes, M. C., Abbadie, L., Lensi, R.,
 Ronse, O., Labroue, L., 1998. Comparison of nitrogen monoxide emissions from several
 African ecosystems and influence of season of fire, Gobal Biogeochem. Cycles, 12(4), 637651.
- Sigha Nkamdjou, L., Galy-Lacaux, C., Pont, V., Richard, S., Sighomnou D. and Lacaux J. P.,
 2003. Rainwater chemistry and wet deposition over the equatorial forested ecosystem of
 Zoetele, J. Atm. Chem., 00, 1-26.
- Singh, A., K. and Mondal , G.C., 2008. Chemical characterization of wet precipitation events
 and deposition of pollutants in coal mining region, India J. Atmos. Chem., 59, 1 23.
- Vet R., Artz, R.S., Carou, S., Shaw, M., Ro, C., Aas, W., Baker, A., Bowersox, V., Dentener,
 F., Galy-Lacaux, C., Hou, A., Pienaar, J.J., Gillett, R., Forti, M.C., Gromov, S., Hara,
 H., Khodzher, T., Mahowald, N.M., Nickovic, S., Rao, P.S.P., Reid, N. W., 2014. A
 global assessment of precipitation chemistry and sulfiur nitrogen, sea salt, base cations,
 organic acids a, d pH, and phosphorus". Atmospheric Environment, 93, 3-100.
- Vitousek, P. M., J. D. Aber, R. W. Howarth, G. E. Likens, P. A. Matson, D. W. Schindler, W. H.
 Schlesinger, and D. G. Tilman., 1997. Human alteration of the global nitrogen cycle:
 sources and consequences. *Ecological Applications* 7: 737-750.
- Whelpdale, D. M., Summers, P. W. and Sanhueza, E., 1996. A global overview of atmospheric
 acid deposition fluxes, Environmental Monitoring and Assessment 48: 217–247,
 1997.Whelpdale, D. M., and Kaiser M. S., 1996. 106, WMO TD n°777, 150 pp.
- WMO, 2004. Manual for the GAW Precipitation Chemistry Programme Guidelines, Data
 Quality Objectives and Standard Operating Procedures (WMO TD No. 1251) 186 pp .
- Yienger, J. J. and Levy II, H., 1995. Empirical model of global soil biogenic NOx emissions, J.
 Geophys. Res., 100, 11447–11464.
- Yoboué, V., Galy-Lacaux, C., Lacaux J. P., and Silue S. 2005. Rainwater chemistry and wet
 deposition over the wet Savanna ecosystem of Lamto (Côte d'Ivoire), J. Atm. Chem., 52,
 117-141,.

ACCEPTED MANUSCRIPT

- 886 <u>http://www.lthe.hmg.inpg.fr/catch/index.php?lang=fr</u>
- 887 <u>http://www.gouv.bj/.</u>
- 888 http://www.qasac-americas.org.
- 889 http://kids.fao.org/glipha

Table 1. Seasonal and annual precipitation (Pt in mm) at Djougou site for the 2005-2009

periods.

January February March	200		20	006	20	007	20	008	20)09	
February	12								2009		
	12	_									
March	12										
Watch		.6	5	5.2	1	8.6	23.2		29.7		
April											
May											
June											
July											
August											
September											
October	126	7.7	10	88.3	12	23.8	134	45.3	1499.7		
November							5				
December	0		0		4.4		3.9		7.8		
Seasonal											
representativity											
to annual											
precipitation											
in %											
Dry Wet											
	9.0%	91%	4.8%	95.2%	1.8%	98.2%	2.0%	98.0%	2.4%	97.6%	
Pt	1393			43.5		46.8		72.4		37.2	

Table 2. Rainwater collection at Djougou (2005-2009) : Annual Total Precipitation (Pt in mm),
 Inter-annual variability of precipitation in %, collected precipitation (Pc in mm), percent Total

Precipitation (%TP), Annual Percent Precipitation Coverage Length (%PCL) and in bracket:
%PCL for each quarter (0 and 1 means 0% and 100% respectively)

Year	2005	2006	2007	2008	2009
Pt (mm)	1393.6	1143.5	1246.8	1372.4	1537.2
Inter Annual variability (%)	+4.3%	- 4.6%	- 6.9%	+2.5%	+14.8%
Pc (mm)	735.4	1047.7	1171.1	1294.7	1457.2
%TP (%)	53	92	94	94	95
%PCL annually (%) (quarterly)*	50 (0011)	100 (1111)	100 (1111)	100 (1111)	100 (1111)

Precipitation chemistry and wet deposition in a remote wet savanna site in West Africa- Djougou (Benin)

	VWM	WD	VWM	WD	VWM	WD	VWM	WD	VWM	WD	VWM	$\sigma_{\rm vwm}$	WD	σ_{w_D}
	2005		2006	5	2007		2008	3	2009	<u> </u>	Mean (06-09)		Mean (06-09)	
H^+	9.87	0.14	8.92	0.1			4.54	0.06	7.01	0.11	6.46	± 2.19	0.09	± 0.02
Na ⁺	4.8	1.54	5.5	1.44	3.4	0.98	4.2	1.32	2.15	0.76	3.8	±1.4	1.13	± 0.31
$\mathrm{NH_4}^+$	8.4	2.11	17.3	3.58	12.2	2.75	13.4	3.31	14.3	3.97	14.3	± 2.2	3.40	± 0.51
$N- NH_4^+$		1.64		2.78		2.14		2.57		3.09			2.64	± 0.40
K ⁺	1.8	0.96	2.4	1.10	1.9	0.92	2.2	1.16	1.5	0.92	2.0	± 0.4	1.02	± 0.12
Ca ²⁺	9.6	2.68	13.8	3.15	13.9	3.47	14.2	3.89	11.5	3.53	13.3	± 1.2	3.51	± 0.30
Mg ²⁺	1.2	0.21	2.1	0.30	2.0	0.30	2.5	0.42	1.8	0.33	2.1	± 0.3	0.34	± 0.06
NO ₃ ⁻	6.1	5.27	8.0	5.65	8.0	6.21	7.9	6.73	9.0	8.6	8.2	± 0.5	6.8	± 1.28
N- NO ₃ ⁻		0.95		1.01		1.11		1.21		1.54			1.22	± 0.23
Cl	4.2	2.06	3.7	1.52	3.7	1.65	3.8	1.86	2.3	1.27	3.4	± 0.7	1.58	± 0.25
SO4 ²⁻	6.9	4.63	7.3	4.04	5.9	3.53	6.1	4.03	5.6	4.13	6.2	± 0.8	3.93	± 0.27
S- SO ₄ ²⁻		1.54		1.35		1.18		1.34		1.38			1.31	± 0.09
HCOO ⁻ (HCOO*)	14.2 (13.4)	8.91	9.5 (9.0)	4.87			5.0 (4.3)	3.09	11.3 (10.7)	7.81	8.6 (8.0)	± 3.2	5.27	± 1.95
CH ₃ COO ⁻ (CH ₃ COO*)			8.8 (6.1)	5.93			3.7 (3.0)	3.04	7.7 (5.4)	7.01	6.8 (4.8)	± 2.6	5.33	± 3.15
C ₂ H ₅ COO ⁻ (C ₂ H ₅ COO*)		0.4 (0.3)	0.37			0.3 (0.2)	0.32	0.5 (0.3)	0.53	0.41 (0.28)	± 0.08	0.41	± 0.11
$C_2O_4^{2-}(C_2O_4^*)$	0.8 (0.7)	0.51	1.3 (1.2)	0.81			1.1 (0.9)	0.68	1.4 (1.3	0.87	1.2 (1.1)	± 0.2	0.59	± 0.10
Carbonates			13.2	9.20	27.5	20.93	25.8	21.63	21.2	19.89	21.9	± 6.4	17.91	± 5.85
pH	5.01		5.05				5.34		5.15		5.19*			
Pt in mm	1393.7 (83	8.9)**	1143.5		1246.8		1372.4		1537.2		1325***			
	1575.7 (85	0.7)	1143.5		1240.0		1372.4		1557.2		1525			_

53 54

*Median pH. ** Total precipitation during collection period in yr 2005; *** Mean Annual Precipitation σ_{VWM} and σ_{WD} are the standard deviation of VWM and WD respectively ; in brackets dissolved part for organic acids.

Variables	H⁺	Na⁺	${\sf NH_4}^+$	K⁺	Ca ²⁺	Mg ²⁺	NO ₃ ⁻	Cl	SO4 ²⁻	HCOO ⁻ C	H₃COO ⁻ (2₂H₅COO- C	204 ²⁻
H⁺	1												
Na⁺	-0.20	1											
NH_4^+	-0.03	0.73	1										
K+	-0.17	0.89	0.79	1									
Ca ²⁺	-0.39	0.73	0.73	0.70	1								
Mg ²⁺	-0.33	0.84	0.81	0.82	0.93	1							
NO ₃ ⁻	-0.03	0.68	0.85	0.71	0.75	0.81	1						
Cľ	-0.24	0.93	0.74	0.87	0.75	0.83	0.74	1					
SO4 ²⁻	-0.05	0.73	0.82	0.70	0.77	0.79	0.77	0.72	1				
HCOO-	0.42	0.40	0.60	0.40	0.43	0.43	0.52	0.32	0.54	1			
CH ₃ COO-	0.31	0.38	0.63	0.42	0.38	0.41	0.51	0.32	0.49	0.80	1		
C ₂ H ₅ COO-	0.24	0.32	0.55	0.37	0.33	0.36	0.45	0.28	0.42	0.69	0.93	1	
C ₂ O ₄ ²⁻	0.24	0.51	0.74	0.55	0.49	0.55	0.66	0.49	0.65	0.81	0.78	0.71	1

Table 4. Correlation coefficients between ions in rainwater (2005-2009). The "Spearman" method was used with a 1% confidence level

	Cl ⁻ /Na ⁺	SO4 ^{2-/} Na ⁺	K ⁺ /Na ⁺	Ca ²⁺ /Na ⁺	Mg ²⁺ /Na ⁺
Sea water ratios	1.167	0.121	0.022	0.044	0.227
(Keene et al., 1986)					
Ratios in rain	0.896	1.638	0.527	3.449	0.554
EF _{MARINE}	0.8	13.5	24.2	79.7	2.4
SSF (%)	100%	7.4%	4.2%	1.3%	41%
NSSF (%)	0	92.6%	95.8%	98.7%	59%

Table 5. Comparison of sea water ratios with rain water components at Djougou. EF_{Marine} = Enrichment Factor, SSF%=Sea-Salt Fraction NSSF = Non Sea-Salt Faction

Δ	CEP	TED	MAN	C R I P
T C				

Table 6. Relative contribution of organic and mineral acidity to the total acidity measured at Djougou.

1 Figure captions

2

Figure 1. Situation of the IDAF Djougou site, vegetation and localization map of the 10
 measurement stations of the IDAF network.

- Figure 2. Mean monthly distribution of nitrogen compounds emissions and associated uncertainties
 in kg N.ha⁻¹ yr⁻¹. BB=Biomass Burning, vol= volatilization, BF= Bio Fuel, for the Djougou site
 (2002-2007).
- 10

12

11 Figure 3. Frequency distribution of pH.

Figure 4.Distribution of monthly means VWM of major ions in rainwater (μ eq.L⁻¹) and mean monthly precipitation depth (mm) 4- a for Na+; Cl⁻ and K⁺; 4-b for Ca²⁺, Mg²⁺ and SO₄²⁻, 4c for NH₄⁺ and NO₃⁻; 4-d for HCOO⁻ and CH₃COOH for the Djougou site (2005 -2009).

16 Vertical bars represent the standard deviation around each monthly mean.

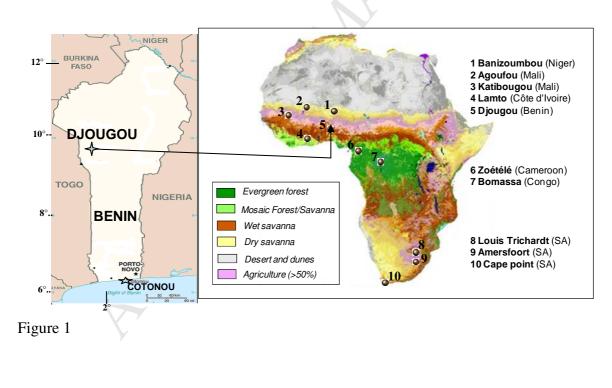
17

Figure 5. Distribution of monthly mean Wet Deposition of major ions in the wet savanna site of Djougou (2005 -2009).

20

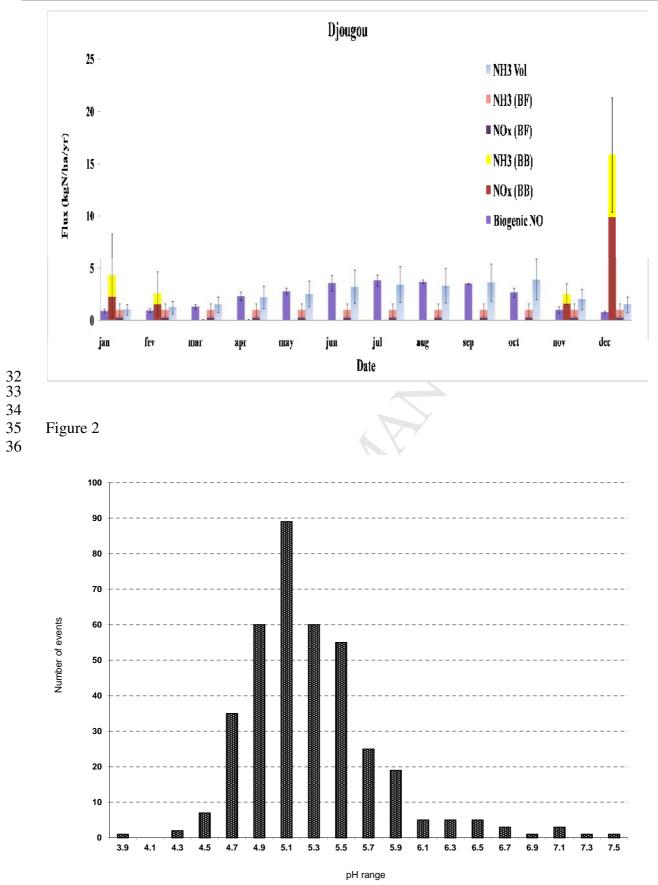
21 Figure 6 Estimation of the marine, the nitrogenous, the organic, the acidity and the terrigenous

- 22 contributions to the rain chemical content along West and Central African ecosystems.
- 23 24



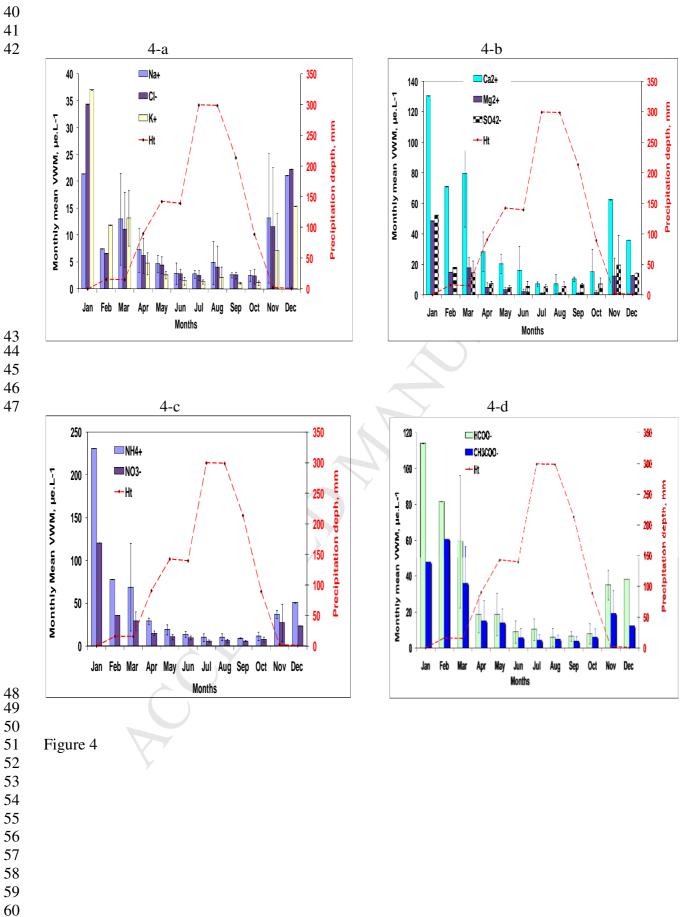
27 28

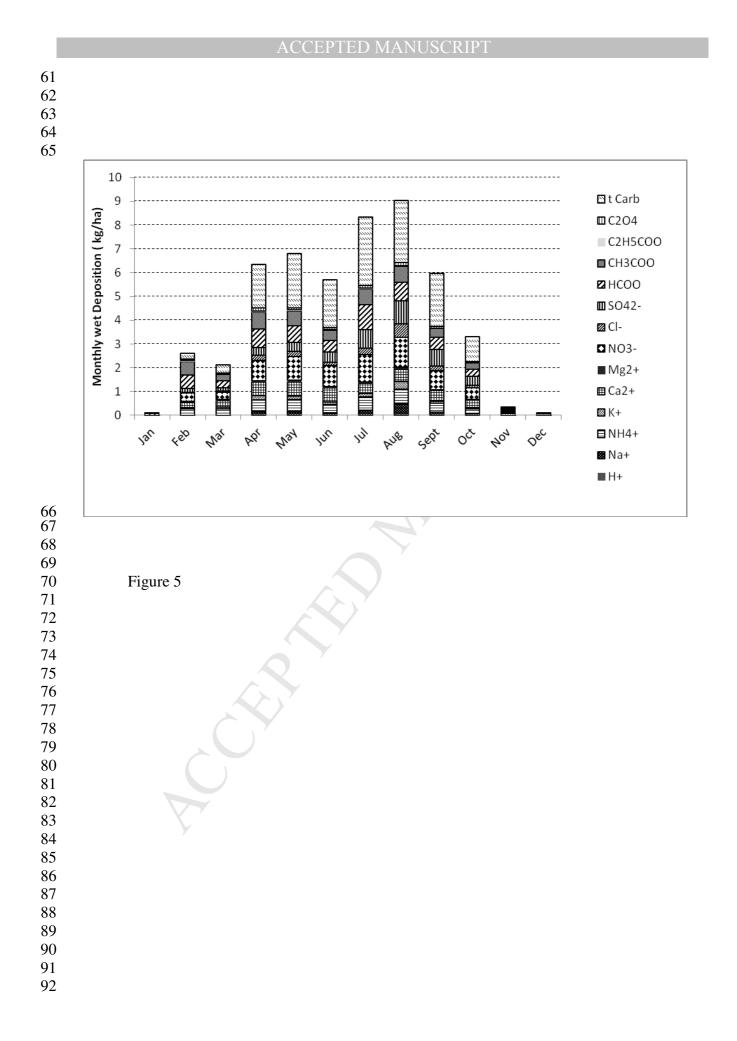
- 29
- 30
- 31

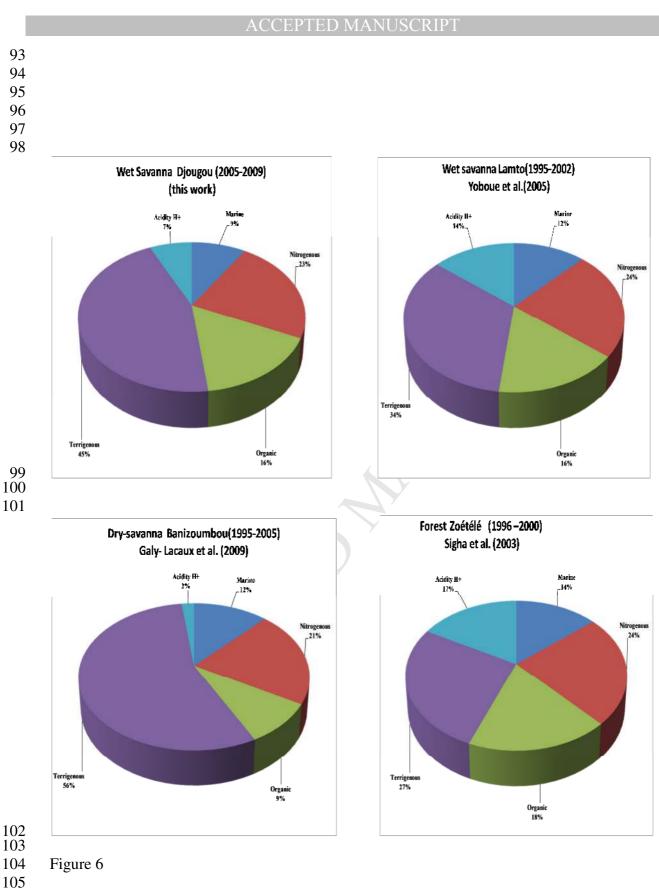


3738 Figure 339

ACCEPTED MANUSCRIPT







Highlights

- 1. We provide a background study of the rain chemistry of a rural wet savanna site.
- 2. The frequency distribution of pH of rainwater at Djougou (Benin) is computed.
- 3. We estimate the nitrogenous compound emitted monthly by different sources.
- 4. We compute the distribution of monthly means of the wet deposition of major ions.
- 5. We estimate the sources contributions to the rain chemical content in West Africa.