

To Governor Luca Zaia, Veneto Region (Italy). Forest Biodiversity, Soil Functions and Human Behavior - A case study: the October 29 2018 catastrophe in North-East Italian Alps

Augusto Zanella, Jean-François Ponge, Anna Andreetta, Michael Aubert, Nicolas Bernier, Eleonora Bonifacio, Karine Bonneval, Cristian Bolzonella, Oleg Chertov, Edoardo A. C. Costantini, et al.

▶ To cite this version:

Augusto Zanella, Jean-François Ponge, Anna Andreetta, Michael Aubert, Nicolas Bernier, et al.. To Governor Luca Zaia, Veneto Region (Italy). Forest Biodiversity, Soil Functions and Human Behavior - A case study: the October 29 2018 catastrophe in North-East Italian Alps. 2019. hal-02342793v3

HAL Id: hal-02342793 https://hal.science/hal-02342793v3

Preprint submitted on 15 Nov 2019 (v3), last revised 16 Dec 2019 (v4)

HAL is a multi-disciplinary open access archive for the deposit and dissemination of scientific research documents, whether they are published or not. The documents may come from teaching and research institutions in France or abroad, or from public or private research centers.

L'archive ouverte pluridisciplinaire **HAL**, est destinée au dépôt et à la diffusion de documents scientifiques de niveau recherche, publiés ou non, émanant des établissements d'enseignement et de recherche français ou étrangers, des laboratoires publics ou privés.

Public Domain

To Governor Luca Zaia, Veneto Region (Italy). Forest Biodiversity, Soil Functions and Human Behaviour - A case study: the October 29, 2018 catastrophe in North-East Italian Alps.

*¹Zanella A., ²Ponge J.-F., ³Andreetta A., ⁴Aubert M., ²Bernier N., ⁵Bonifacio E., ⁶Bonneval K., ¹Bolzonella C., ⁷Chertov O., ⁸Costantini E. A. C., ⁹De Nobili M., ¹Fusaro S., ³Giannini R., ¹⁰Giosele V., ¹¹Hager H., ¹²Junod P., ¹¹Katzensteiner K., ¹³Kwiatkowska-Malina J., ⁵Matteodo M., ¹Menardi R., ¹⁴Mo L., ¹⁵Safwan M., ¹⁶Schnitzler A.,, ¹⁷Sofo A., ¹⁸Tatti D.,

- 2 Muséum National d'Histoire Naturelle de Paris, FR bernier@mnhn.fr; ponge@mnhn.fr
- 3 Università degli Studi di Firenze, IT anna.andreetta@unifi.it; raffaello.giannini@unifi.it
- 4 UFR Sciences et Techniques, Université de Rouen, FR michael.aubert@univ-rouen.fr
- 5 Università degli Studi di Torino, IT eleonora.bonifacio@unito.it; magali.matteodo@gmail.com

6- École Nationale des Beaux-Arts d'Angoulême, École supérieure des Arts décoratifs de Strasbourg, FR - <u>karien@karinebonneval.com</u>

- 7 University of Applied Sciences Bingen, GE oleg chertov@hotmail.com
- 8 Academy of Georgofili, Florence, National Academy of Agriculture, Bologna, Italy- eac.costantini@gmail.com
- 9 Università degli Studi di Udine, IT maria.denobili@uniud.it
- 10 Istituto Degasperi, Borgo Valsugana, IT valtergiosele@gmail.com
- 11 Universität für Bodenkultur Wien, AU herbert.hager@boku.ac.at; klaus.katzensteiner@boku.ac.at
- 12 Service de la faune, des forêts et de la nature (SFFN) Boudry, CH junod@bzwlyss.ch
- 13 Warsaw University of Technology, PL j.kwiatkowska@gik.pw.edu.pl
- 14 Guangzhou University, CN and Universià degli studi di Padova, IT lingzi.mo@phd.unipd.it
- 15 University of Debrecen, HU safwan.mohammad.bcdu@gmail.com
- 16 Université de Lorraine, FR annik.schnitzler@univ-lorraine.fr
- 17 Università degli Studi della Basilicata, IT adriano.sofo@unibas.it
- 18 Haute école des sciences agronomiques, forestières et alimentaires HAFL, CH dylan.tatti@bfh.ch

*Corresponding author

Augusto Zanella started the discussion, coordinated the authors and collected the contributions which were reviewed by Jean-François Ponge. Other Authors in alphabetical order.

^{1 –} Università degli Studi di Padova, IT – <u>cristian.bolzonella@unipd.it;</u> <u>fusaro.silvia.17@gmail.com;</u> <u>roberto.menardi@unipd.it;</u> <u>augusto.zanella@unipd.it</u>

Abstract

The forests of 473 Italian Alpine municipalities were severely damaged by a strong wind at the end of October 2018. The affected forest area covers 42,500 ha. The president of one of the damaged regions asked for help from the TESAF department of the University of Padua. 26 international scientists (listed: 25; anonymous: 1) responded to the appeal and collectively wrote this article. At first the value of ramial chipped wood was discussed; then of leaving or not the forest to its natural evolution; there was no lack of bark beetles; the biodegradation times of fallen trees were estimated according to the on-site forms of humus; and ends also in political and social considerations. After eight months of discussion, with various reworkings and cuts, a controversial text was born, complete and practical at the same time. There are several ways to read an article that seems too long:

a) focus on Conclusions. In this article there are two types of them: 1) Part Three "Conclusions": a letter to the Governor of the Region, with applied considerations; 2) Part Two "Actions", in chapter "2.2.1. Silviculture on 75% of the damaged area - Synthetic plan", with the practical things to do in the field;

b) having a little more time: pass through titles of all paragraphs and jump here and there inside if attracted by interesting issues; crucial piece: figure 7;

c) while discussing, both traders and artists did not stop working. Just look at figures 8 and 9 or listen to Vaia's scream.

Do not hesitate to contact us for clarification or to continue the debate.

Keywords: VAIA; Wind damages; Soil organic carbon; Humus; Climate change; Ramial chipped wood

Musical suggestion

If you are used to listening to music while reading, we recommend Beethoven's Fifth. According to the words of the author himself, the twice played four initial notes (sol-sol-sol miii; fa-fa-fa reee; or G-G-G Eeee; F-F-F Dddd) represent "the destiny that knocks on the door". Today there is also a "visual" version. Numerical, attractive and full of colours, it gives us the measure of modern time. Geometry of Music: Visualizing Beethoven's Fifth Symphony: <u>https://www.youtube.com/watch?v=XTv8g_DEH5Q</u>

Table of Contents

Abstract 2						
PART ONE: STATE OF THE ART 5						
Zanella (IT) (IT), Cristia	we doing science or politics? Augusto , Nicolas Bernier (FR), Valter Giosele n Bolzonella (IT)					
1.2. The	October 27-29 catastrophe (Motta et					
al., 2018), with the authors' permission7						
1.2.1.	Data7					
1.2.2.	Criticalities8					
affected ar (IT), Jean-F	npressions of an ecologist living in the ea. Roberto Menardi (IT), Valter Giosele rançois Ponge (FR), Augusto Zanella (IT) 					
1.4. Eco	logical catastrophes and "butterfly					
effect". Au	gusto Zanella (IT), Edoardo Costantini					
(IT) 11						
1.4.1.	Perpetual disturbance and equilibrium					
	11					
1.4.2.	Catastrophe?11					
1.5. Why is soil so important after a catastrophic event like Vaia? Augusto Zanella (IT) 11						
1.5.1.	Is soil an after storm available seed					
bank?	11					
1.5.2.	What is soil? 12					
1.5.3.	Soils affected by VAIA storm 13					
1.6. A crucial question: Why not let Nature						
curing its w	ounds by Herself? 13					
Jean-Frai	Jean-François Ponge (FR)13					
Oleg Chertov (GE)14						
Anonymous scientist (GE)14						
Maria De Nobili (IT)14						
Dylan Tatti (CH)15						
Herbert Hager (AU)16						
Raffaello Giannini (IT)17						
Annik Schnitzler (FR)18						
Nicolas Bernier (FR) 19						
Eleonora Bonifacio (IT) 20						
Jolanta Kwiatkowska-Malina (PL) 21						

Silvia Fusaro (IT)22
Safwan Mohammed (HU)23
Cristian Bolzonella (IT)24
Pascal Junod (CH), Augusto Zanella (IT)24
PART TWO: ACTIONS20
2. Short term (1-2 years) actions20
2.1. Security, vulnerability/sensitivity analysis and
maps. Klaus Katzensteiner (AU)
2.2. Silviculture on 75% of the damaged area -
Synthetical plan. All Authors
3. Long term (1-20 years) action: Research -
Transform the event in an international research
field, monitoring actions and submitting them to
scientific critique on the Internet. On 25% of the
damaged area and on undamaged areas32
3.1. Why not using this destroyed forest as a
long-term experiment? Magali Matteodo (IT)3
3.2. Possible research on soil erosion, N cycle,
biology and biodiversity. Michael Aubert (FR)3
3.3. Possible research on N and C cycles, erosion,
leaching, evapotranspiration, nitrate
concentration in forest soil solutions after
windthrow. Anna Andreetta (IT)
3.4. Studies on soil microbial communities.
Adriano Sofo (IT)32
PART THREE: CONCLUSIONS
4. Response to Governor Luca Zaia. All
authors33
4.1. Thank you asking for scientific advice
4.2. Short term actions (1-2 years)
4.3. Long term measures (coming 20 years): 34
4.4. Forest microbiome, curious and related to
climate warming. Selected phrases from (Popkin,
2019) 36
4.5. An article in The Guardian, two years ago.
Maria De Nobili (IT), Augusto Zanella (IT)
4.5. Artistic interpretation
4.6. Would you protect and enter the average
air temperature of planet Earth (mean surface air temperature = 15 ± 2 °C) in the UNESCO WORLD
HERITAGE LITST?
Supplemental Material
References42

PART ONE: STATE OF THE ART

1.1. Are we doing science or politics? Augusto Zanella (IT), Nicolas Bernier (FR), Valter Giosele (IT), Cristian Bolzonella (IT)

SADS (Soil As Digestive System) is a multinational group (the 25 authors of this article and an anonymous ecologist), composed of minds of disparate and co-evolving scientific opinions. The group took birth after a major storm over the North Veneto region (Italy) that came to an overall destruction of trees.

We know that forests generate from soil. A forest ecosystem is composed of living organisms that use the soil as a secondary source of nutrients, primary source being photosynthesis. The soil corresponds to a mandatory recycling center necessary for forest survival, in harmony with a local and relatively fixed climate and a geological substrate. Soil organisms digests dead organisms or parts of them, allowing reinvesting the products of past biological activities in living structures through the photosynthetic process. As for egg henne. was the soil born before and photosynthesis or vice versa? The process of photosynthesis took probably place in a soil, at the origin, but in contrast with the digestive processes, the chloroplast activities are poorly diversified. Regardless plant species the photosynthetic function is taken in charge quite unchanged. The digestive system is in contrast highly diversified and unequally distributed among the soil organisms. Unfortunately, it lies beneath the surface and remains quite invisible, and may be the Achille's heel of every ecosystem.

Cristian claims that the management required after an event of such a high economic impact is not a task for university experts. That the present matter is not a question of biodiversity, biodegradation, litter and worms, but of millions of cubic meters of lumber to be taken to sawmills for mountain inhabitant's sustainability. Are soil ecologists able to furnish indications on the soil of forests destroyed by wind that can help to revive/sustain a mountain economy, respecting the ecological peculiarities of the damaged sites? Here down the collected opinions and suggested measures of intervention.

Given this general societal and natural context, and the current changing climate, the problem that

we would like to solve as an example for other similar events, is located in Italy. The issues would be the same in other countries. We would like to know how to manage correctly a forest knocked down by wind. Would long term solutions be in agreement with short term ones? Have we to take away the fallen trees, eventually how much of them, or let them on the forest ground? Is it possible to transform this tragedy into an economic wealth? Is there something at risk to be lost forever? It is relatively easy to adopt a positive attitude and believe that the forest will soon return as it was before the storm; that, just now we have more wood to work. Is this scientific or magic thought?

Luca Zaia, president of the Veneto region, requested the intervention of the TESAF (Territorio E Sistemi Agro-Forestali) department of the University of Padua: "Please, send me directives as soon as possible".

We like mixing science and philosophy or even society ambitions.

1.1.1. Doing science

Scientists have fewer and fewer choice other than scientific knowledge engaging in societal challenges. However, is it compatible with "doing science"? This question is worth asking since the future is not precisely fated, and ecological predictions may look like charlatanism. Strengths and weaknesses of ecology hold precisely in the unpredictable dimension of nature. The stochastic dimension brings considerable richness, allowing mechanisms such as interchangeability, founder effects, resilience, etc. System indeterminism is at the origin of ecologist discomfort when meeting requests for recipes. The duty of science holds probably more toward educating the glance than to manipulating nature. If society wishes more nature, it should agree to lose some control on it in order to let every organism filling empty spaces and sharing the variety of ecological niches. In turn, every organism will be (or will construct) a habitat for adding a multitude of other species. Consequently, the "letting go" philosophy or the will to let nature going by itself is at the center of the educational duty for scientists. Scientists must set up a back control of the way by which spontaneous dynamics serve mankind in order to check if this "letting go" philosophy bring some fruits, i.e. if the ecosystem goes in the direction of niche sharing and differentiation that is a promise of biological richness. In this frame scientists may play an active role in the society, explaining differences between natural wilderness and natural gardening. Both systems may hold a similar level of species diversity, but the former is self-organized while the second needs human skills to stabilize the ecological niche of each component. The second alternative has an operational cost.

Sociology and ecology, a natural wedding?

Society and nature must evolve together. Humans are an outcome of Mother Nature. Humans cannot live without nature, but nature can exist and live without humans. A complete artificial world cannot exist because we are unable to replicate the natural recycling of elements without producing trash. The cycle of plastic is a clear example (https://storyofstuff.org/the-story-of-plastic/theproblem-with-plastic). The dynamics of living systems occurs by jumps. Nature tries a way. If it doesn't work, Nature tries another way. We need to deconstruct our human-sided view of nature because the "correct way" does not exist a priori. What exists before doing something is "indeterminism". Speciation is a natural mechanism that drives living beings to fill the between occupied ecological niches. gaps Nowadays, world ecosystems have to cope with mundialization that brings new flows and new channels. Increasing mobility brings upheaval in both ecology and society. Species and populations carried away from any places around the world bring disruption of local equilibria. Population dynamics, in an environment with limited resources, are known since a long time (Kingsland, 2015; Volterra, 1926). A new incoming population increases slowly first, then rapidly and finally reaches an overall equilibrium, oscillating around a relatively stable value of environmental resources. Invasive species may be considered as monopolistic (a factor depleting biodiversity) or on the contrary as a mean to increase local biodiversity. The exportation of a universal model of sociological development upset the equilibrium of a millennium share of resources between human and nature. The belief and the system value that support the search for a new equilibrium cannot overlook economic constraints and the fact that richness is unequally distributed. On one hand, an ecological system is ultimately a biological solution to dissipate solar energy (Zanella, 2018), and on the other hand a sociological system is a solution to dissipate richness. Putting the analogy to the end, we know that an ecological system has also a hidden face that is soil as a digestive system (Sads) and we may wonder what a Sads could be for society?

From a regulatory point of view (because Sads is the regulatory focus of every ecosystem) the counterpart of Sads to the society is a social regulation, because the consumption of economic a "heterotrophic" (dissipatory) goods is mechanism. The tools of such social Sads consist in taxes, and public services finally enhance the consumer society. Unfortunately, this captivating drawing may work only in a virtual world with unlimited resources and this is the main reason we need to reconcile with nature, i.e. social and natural Sads need to meet themselves.

Humans struggled to distinguish between what comes from natural evolution (genetic) and what corresponds to human progress (culture). Unfortunately, humans hardly find way to discern science from witchcraft. The "genetically modified organisms" are a good example of scientific ambiguous attitudes: are these organisms the fruit of useful knowledge or models of unsafe progress? Does the export of matter forest ecosystems influence from forest consistence in the future? It is sufficient to take away from forest matter and to wait? Is it simultaneously satisfying both to cut old trees and to preserve old-growth forests, as if the forest could work as a magic tool (as if living organisms could appear from nothing)? Is it the only problem to take away less than the forest would be able to rebuild? Is it safe to take away no more than the annual increment? Nobody ever said that people cannot take away something from the forest without giving something in exchange to the forest. Even forest scientists stay silent on this point because forests are hardly considered as "living integer systems". We know that people may cut trees and forests regenerate. People could even change the species composition of a forest without encountering difficulties; taking away even historical species and growing in their place new ones is generally accepted if economically advantageous. Is this science or sorcery? Scientists wrote books on this matter that people can read and use for forest management.

After presenting official data on the catastrophe, we selected published studies that allow suggesting some recommendations. The main issues are listed in the Conclusions as a letter addressed to President Zaia, one of the rare politicians who asked for a scientific support before taking operational decisions.

1.1. The October 27-29 catastrophe (Motta et al., 2018), with the authors' permission

On October 27-29, 2018, intense sirocco currents, boosted by their passage over the Mediterranean Sea (during a summer season much warmer than average), struck north-eastern Italy. Wind currents were channeled along the slopes of many Alpine valleys reaching speeds of over 150 km/h (Fig. 1).

The Directorate General Forests of the Ministry of Agriculture, Food and Forestry and Tourism

established a technical table with the Regions and Autonomous Provinces of Northern Italy affected by the storm. A few weeks after the disastrous event, the committee has released the first quantitative analyzes of the extensive damages to the national forest heritage. The analyzes are based on estimates of the damage by local authorities through field surveys and interpretation of aerial and satellite images, and with the support of numerous universities and forest research institutes (Fig. 1).



Figure 1. Left: Alpine Ecology Center (Belluno, Dolomites, Italy) on October 30, 2018, on the day after the event. Notice fallen trees on the roof of the building and part of the damages done in its vicinity. Right: Same position two months later (January 4, 2019), with the first restoration works (Photographs: Roberto Menardi).

1.2.1. Data

The forests of 473 municipalities were damaged. The affected forest area covers 42,500 ha, where an almost total knockdown of trees was observed, to which a similar surface having suffered partial damages should be added. Most affected areas are the Autonomous Province of Trento with over 18,000 ha of felled forests and Veneto with over 12,000, followed by Alto Adige, Lombardy and Friuli. Slight damages were noticed in Piedmont and Valle d'Aosta. The volume of timber on the ground in the 42,500 most damaged areas reaches about 8,300,000 cubic meters. Based on these estimates, the Vaia storm is the most destructive event ever recorded in Italian forests.

This kind of storm in Central Europe is now quite common and is the cause of about 50% of forest damage in the last 100 years. The average rate of major or critical storms which hit Central Europe is two a year (the most famous cases being Vivian in 1990 and Lothar in 1999 with damages equal to about 200 million cubic meters).

1.1.2. Criticalities

Downstream damaged forests, the function of protection of settlements and human activities will be severely affected by falling rocks, avalanches, landslides for a period ranging from a few to tens of years. This situation will last until post-storm renewal has been established.

Risks of disease to surviving forest stands, especially dominated by northern spruce (Picea abies (L.) Karst), are caused by the proliferation of Scolytidae's insects. They deposit eggs in fallen wood from which the populations can invade the surrounding forest stands, especially in the presence of a hot spring.

The danger of spreading fires is caused the high amount of dead wood mixed with grass and shrubs. This can give rise to highly flammable fuel and generates high flame front intensities.

Significant economic damages to the chain of wood production are due to the low price at which wood is sold on the ground, a price which still decreases rapidly in the course of time because of alteration of technologic quality. This strongly reduces the opportunity of public and private owners to benefit from the economic value of these highly productive forests. At the same time, harvesting all fallen timber will require 2-3 years, enough to bring down the price of wood in a period of excess supply, with negative effects on the national forest sector of activity.

Ordinary forest management is abandoned in nondamaged stands, as foreseen by planning tools, following commitment for emergency management of harvested timber.

There is a high criticality with regard to the safety of the personnel employed in crashed forest site areas, where felling and extraction of wood is complex and dangerous due to strong wood tensile forces (some workers have already lost their lives on the work sites in progress). For these activities a high professionalism of the operators is required.

We expect a significant modification in the structure and composition of habitats of

Community interest (Natura 2000 network), with inevitable repercussions on behavior, survival and dispersal of animal and plant species.

1.3. First impressions of an ecologist living in the affected area. Roberto Menardi (IT), Valter Giosele (IT), Jean-François Ponge (FR), Augusto Zanella (IT)

From the beginning, the experts were induced to correlate the increase in temperature of the Mediterranean Sea with the greater quantity of energy and water vapor which corresponded to the incredible virulence of the specific meteorological phenomena occurring on October 29, 2018. Was the Vaia storm a perverse fruit of those climate changes on which so much is discussed? The soils would be "fluidized" by reducing the root seal. The strong winds (about 100-130 km/h) produced localized whirlwinds due to roughness and microorographic peculiarities which, allied to canopy rocking. caused the observed damages (Barcikowska et al., 2018; Cat Berro et al., 2018).

What percentage of vegetation would still be let in place if more advised forest practices had favored a diversification of forest stands (Arts et al., 2013; Bormann and Likens, 2012; Motta et al., 2018)? Great neglect is given meanwhile to the margins of forest stands: compactness of the border vegetation between a meadow and the forest is almost always lacking (Fig. 2, Left compared Right pictures).

You can enter immediately in the heart of the forest, too often thinned out by intensive use, more especially in private forests. In most low and medium mountain forests, in search for a greater economic rent, spruce has always been favored, "cultured" in even-aged pure populations (Gonzalez et al., 2010; Indermühle et al., 2005; Kauppi et al., 2018). This species has a superficial root system (Fig. 3 Right) and, in the event of a wind blow, its stands suffer from a domino effect (Merzari et al., 2018), as it also happened this time (Fig. 3 Left).



Figure 2. Left: Forest without a mantel, easily subject to wind blows. Cadino Valley, Trento (photograph: Valter Giosele, July 8, 2019). Right: forest with shrubby mantel that resists strong winds. Boite valley, Belluno (Roberto Menardi, July 11, 2019).



Figure 3. Left: In this population of spruce and larch destroyed by the Vaia storm, only some larches remained standing. The deeper, more solid root system and the lighter foliage probably made the difference (photograph: Roberto Menardi, November 9, 2018). Right: the root system of Picea abies does not allow isolated trees to withstand strong winds (photograph: Roberto Menardi, January 4, 2019).

In forest stands where trees were more diversified in age and species, devastating effects of the wind were more restricted, with a better resistance due to a different morphology of the root system (white fir, larch, beech and other deciduous trees). In spoiled areas only some larches (with little "sail effect" causing canopy rocking) and sometimes hardwoods remained standing. They surviving the disaster for "intrinsic properties", not only because they were bypassed by crashed vegetation (Fig. 3 Left). Merzari et al. (2018) say: "Reasonably if we had mixed woods with different species (like spruce, fir, beech and other species) of different ages able to better use the vertical space of the foliage, and with younger and more elastic plants, all this would have been limited to some portion of the forest if not a few hundred single trees here and there". If true, Italian forest managers should end up in jail (there have been deaths and extensive damage), because this type of diversified forest has been promoted for years in books of the founder of the Centre of Alpine Ecology (Fig. 1) and the School of Forestry Science of the University of Padua (Giannini and Susmel, 2006; Susmel, 1980).

It is hoped that management errors will be recognized and, after having removed where and when possible fallen timber, management will follow the principles of close-to-nature forestry. It is hoped that foresters will concretely apply these principles according to the vocation of individual forest sites to spontaneously evolve in natural succession: from pioneer species of open spaces (for example larch) to the multi-layered uneven, multi-species high forest to which, where allowed by altitude, broadleaved trees like beech or maple conspicuously participate with adequate density.

The hydrogeological defense action of the forest and rainwater regulation can still be carried out, above all on the steepest and most inaccessible areas where it is more difficult and dangerous to collect timber. Compared to an entirely denuded ground, trunks fallen on the ground may protect it (BAFU, 2008; Cislaghi et al., 2019). Infestations of xylophagous insects may undoubtedly happen in spring but they can be opposed in turn by other competitors. So, in any case it is preferable, when possible, to prevent landslides. In general, careful attention should be paid to the use of forestry machinery that can affect the ground and cause irreparable secondary damages, resulting in gulling erosion figures (Fig. 4).



Figure 4. The passage of mechanical machinery necessary for the removal of fallen trees causes irremediable injuries to the soil. Near Perarolo (Belluno province) (photographs: Augusto Zanella, May 4, 2019).

1.4. Ecological catastrophes and "butterfly effect". Augusto Zanella (IT), Edoardo Costantini (IT)

1.4.1. Perpetual disturbance and equilibrium

Almost all wind-damaged areas were managed in a sustainable manner according to international standards of PEFC (Program for the Endorsement of Forest Certification: https://www.pefc.org), a non-government organization that certifies the sustainable management of forests and forest products. Therefore, the cause of the bad state of damaged forests is certainly not attributable to their abandonment. On the other hand, perpetual disturbance and disequilibrium could be a natural law (Motta, 2018). Certainly, without equilibrium, a system does not stand up, and this contradicts a thesis of perpetual disequilibrium. It could be the sheet of a system in balance "instable equilibrium", i.e. a constantly evolving complex ecosystem. A forest displays century-old cycles, inserted in geological cycles of several millennia. A forest is made of trees with several-century growth cycles, of plants and animals with 10-yr, annual or monthly cycles, up to the cycles of micro-organisms that are of days to hours or even minutes. Everything moves in a changing equilibrium. Thinking there exist a world without equilibrium means disregarding ecology. The catastrophe just stirs the pot. There is undoubtedly a trend to recover the original equilibrium (as in the aging of every natural system, like the growth of a child), even if this reference point is theoretical. This "theoretical forest" will be mobile but measurable after the forest has started to regrow. We are talking about a concept attributable to the chaos theory (Lorenz, 1963; Mandelbrot, 1983; Gleick, 1988; Nottale and Schumacher, 1998; Nottale, 2003; Ponge, 2005; Zanella, 2018).

1.4.2. Catastrophe?

It is useful to make reference to the term "catastrophe" as used in ecology, in the framework of the epistemology of complexity. Nature is a complex system whose components interact in multiple ways and follow local rules, meaning there is no reasonable higher instruction to define the various possible interactions (Nicolis and Auchmuty, 1974; Prigogine et al., 1974; Zeeman, 1976). The theory of catastrophes applied to different domains was firstly exposed by René Thom in the 60ies. For us, all this is relevant because we can formulate plans of actions, on the basis of our different knowledges and experiences, but without having the presumption to provide solutions valid for everywhere. Also for this reason, it is better to remain general in our approach and suggestions: i) use the timbers, since there is an immediate economic and social interest, besides reducing the risks of fire and landslides, ii) leave all the rest on the ground to protect soil from water erosion. This second solution could actually be tuned according to the amount and kind of necromass left, the type of soil and humus profile, and other local factors. Possibly a sort of Decision Support System or guidelines are much more practically useful than lab experiments.

1.5. Why is soil so important after a catastrophic event like Vaia? Augusto Zanella (IT)

1.5.1. Is soil an after storm available seed bank?

Yes, it is, but:

Soil as a seed bank is affected by the action of the entire ecosystem (which it nourishes and sustains) on the fate of seeds, on how and when to activate them to germination. The diversity of life forms, lengths of growing season, and dominant environmental conditions affect seed bank functioning (Alessio Leck et al., 1989).

Fundamental statement in (Thompson, 2000): "If reproduction fails completely, an annual plant with no seed bank becomes extinct, but a perennial does not. In other words, perennialism itself significantly reduces the effect of environmental uncertainty. We would therefore expect adult longevity to trade off against seed persistence in much the same way as seed size and dispersal. This intuitive expectation is supported by explicit models; under most realistic conditions, increased adult longevity always selects against seed persistence (Rees, 1994)."

From (Berger et al., 2004a) in Conclusions and management implications:

"The main goal of this study was to evaluate the risk of weeds which may limit the success of conversions of secondary pure spruce stands to mixed species stands. According to Thompson (2000) no mature forest tree species in northwestern Europe has persistent seeds, for the simple reason that the lifespan of the dominant trees exceeds that of even the most long-lived seeds. In fact, no seeds of *Picea abies* or *Fagus sylvatica*, the dominant forest species within the overstorey of the studied stands, were found in the soil seed bank, underlining the importance of this issue for forest restoration management practices due to a possible competition of tree species with weeds."

In addition, in (Thompson et al., 2003): "Longterm seed persistence in the soil owes little to dormancy and is much more a consequence of exacting germination requirement and, crucially, an absolute light requirement (...) Persistence clearly depends, as a necessary first step, on avoiding germination under inappropriate circumstances. Nevertheless, even among seeds that manage to avoid immediate germination, **interspecific variation in longevity spans about two orders of magnitude**, from a few years to a few centuries."

Further studies, from (Berger et al., 2004b): "Overstorey species composition (pure versus mixed) did not significantly affect the seed bank density of the persistent seeds. However, there is a trend that densities of the highly abundant graminoids Juncus effusus and Carex pallescens, which form long-term persistent seed, are higher under pure spruce than under mixed species, probably due to increased predation and burial at excessive depth under the mixed species stand. Due to comparisons between seedling densities estimated from soil samples collected later in the vegetation period and in spring we hypothesize that mixed spruce-beech stands advance the transient seed bank while pure spruce stands stimulate the persistent seed bank. Hence, the season of the year may play an important role for mixed species stands whether disturbances by thinning or clearing promote the risk of weeds. The soil substrate affects seed bank density and maximum depth of burial of viable seeds significantly. Seed bank densities are higher for the nutrient rich soil on Flysch than for the nutrient poor, acidic soil developed on Molasse with clear signs of carbon sequestration in the top horizons. Greater vertical mixing of the soil and its seeds may be caused by a higher abundance of earthworms in the nutrient rich soil on Flysch. In addition, small seeds like that of Juncus spp. may percolate through loamy to clayey soils (e.g., soils on Flysch) that were cracked after summer dryness. Nitrate treatments did not promote

germination of viable buried seeds. This fact justifies the conclusion that the number of emerged seedlings is a realistic indicator of the seed bank density for the studied stands. The majority of emergents are the graminoids *Juncus effusus* and *Carex pallescens* which were not present at all in the aboveground vegetation. Hence, care should be taken if management strategies create conditions that are generally favorable to germination. Due to a **possible competition of favorable tree species with graminoids** the success of forest regeneration or a conversion of pure spruce to mixed species stands could be endangered by any disturbance, which causes an immediate increase of light levels."

And, from (Winter et al., 2015): "forests are naturally resilient in terms of regeneration if high browsing intensities do not prohibit the establishment of new seedlings. The bark beetle outbreaks appear to have generated an acceleration of development away from human influenced pure Norway spruce forests toward a more natural species composition".

And finally, speaking of **ramial chipped wood**: the first experiences were conducted by Edgar Guay in 1974. The wood fragments contain amino acids, sugars, nutrients, trace elements and lignin. **They make a degraded soil alive and fertile, improving its pH and doubling the content of organic substance**. The yields increase, they act positively on the soil structure and can eliminate the pathogenic agents of the crops, captivating review in (Asselineau and Donenech, 2013).

1.5.2. What is soil?

- a) Soil corresponds to a huge digestive and accumulative system fed by organic and/or mineral compounds (Zanella et al., 2018c). The biological processes of demolition, selection, storage, reapplication of energy and building material from transformed mineral and organic matters occur in every living organism (belly, with the meaning of "internal and under control soil"). The evolution of life on Earth, expressed in increasingly complex natural ecosystems, is realized by breaking down mineral and organic structures and using the resulting elemental pieces and energy for assembling organisms in new habitats new and ecosystems (Gobat and Guenat, 2019).
- b) Earthworm communities are related to different types of European forests in coevolving soils (Wandeler, 2018);

organisms and plants respond to the environment as a single system.

- c) Trees seem to speak each other as in a big family that occupies a whole forestecosystem (Wohlleben, 2018, 2016). The mean of communication of trees are molecular signals that fly in the air or travel in the soil. This "chemical language" allows trees to face adversity and dangerous parasites as well as to find resources for feeding themselves and their progeniture. Wohlleben's books are founded on scientific truth and may recall the concept of Gaia developed by Lovelock and Marginus (Lovelock and Margulis, 1974).
- There is a French small book entitled "Jamais d) Seul. Ces microbes qui constituent les plantes. les. animaux et les civilisations" (Never Alone. These microbes that build plants, animals and civilizations). Its very nice black and white cover expose in a glance the content of the book (Selosse, 2017). Go and look at it here: https://www.actes-

sud.fr/catalogue/sciences/jamais-seul .

Summarizing the preceding 1.5.1. and 1.5.2. sections

- Managers have to expect shortage of tree seeds in old even-aged forests; on the contrary, a rich bank of tree seeds may be found in the juvenile phases of more natural uneven-aged forests;
- 2) Seed bank densities are higher in nutrient-rich soils;
- Nitrate treatments do not promote germination of viable buried seeds;
- 4) The spruce forest regeneration starts where light reaches the ground; however, light will above all favor the development of grass seeds and it will be necessary to cover the soil (with branches of fallen trees) to favor the growth of trees;
- 5) No matter how much biomass lies on the ground today, the soil-system will digest everything. Bark beetles can destroy the still living part of the forest system, especially if the standing forest has an anthropic origin and is not in equilibrium with the environment in which it developed. A healthy forest will not let the bark beetles dictate their law;
- 6) If man intervenes as little as possible, the new forest will be built in harmony with the climate and environment of the region. By integrating the carbon of dead trees into new

living organisms, the forest will even mitigate ongoing climate change;

- 7) The ramial chipped wood technique seems to be made for our case and deserves a largescale attempt. Why not try at least in areas where rehabilitation requires human intervention?
- 8) Specific composition of the tree population and humus forms are very correlated. The reason lies in the quality of the bedding produced by trees, which is related to soil biodiversity.

1.5.3. Soils affected by VAIA storm

The soils of forest damaged by Vaia were identified by delimiting the boundaries of the forest area destroyed by the Vaia storm (Chirici et al., 2019) on the map of the soils of the Veneto (Agenzia Regionale per la Prevenzione e Protezione Ambientale del Veneto, 2015). The main references to soil and humus affected by the event are listed in Table 1S (in Supplemental material). We see Leptosols, Cambisols, Phaeozems, Luvisols and Podzosols with Mull, Moder, Amphi, Tangel and Mor humus systems. In Chapter 3.2.1. we will use this knowledge to estimate the duration of biodegradation of wood material on different humus systems.

1.6. A crucial question: Why not let Nature curing its wounds by Herself?

Below we summarize the answers of several scientists. For practical reasons related to the size of the article, the complete answers of the various authors with bibliographic references are reported as supplemental material.

Jean-François Ponge (FR)

- a) Do not chip fallen wood.
- b) Wait at least 10 years before intervening, letting Nature to try something by Herself first.

In response to a first hypothesis that wanted to transform the largest part of the fallen mass in chipped wood and to disperse it on the forest ground for nourishing soil and natural regeneration I am sure that there is a risk to destroy a large part of soil biodiversity just because ramial chipped wood is rich in phenols and terpenes (more especially in coniferous wood) which are toxic to fauna and microflora before being degraded by microbial enzymes (Machrafi et al., 2006; Taylor and Carmichael, 2003).

Second, you now that when suddenly applying a large amount of non-composted organic matter on the ground, this starts a thermophilic stage during which most indigenous organisms are killed by heat (Strom, 1985; Tang et al., 2004). Both reasons argue against such massive operations, which can be more aggressive than the present destruction of the forest canopy.

Better, it would be advisable to let the forest regenerate at its own rhythm, and wait for some years (say, no less than 10 years) before deciding to do something. This could be also a good occasion to increase biodiversity, in particular concerning wood-inhabiting fungi and animals (Stokland et al., 2012), and to hopefully give more chance to hardwoods to reconstruct the forest (Spurr, 1956). As I can see from the photographs thereby provided by other authors, it seems that most affected forests where even-aged coniferous forests resembling more to "agricultural" forests (as can be seen in Southwest France) than to "true" forests. Maybe something better could be hoped in the future, but please, let Nature try to do something by Herself before helping Her. Nature has no political feeling, just She likes to do things at their own pace.

Oleg Chertov (GE)

c) Eventually, re-create multiplane and multiage forests. We are now starting the activity that is also carried out in forest ecology and management under different names: sustainable forestry, ecological forestry and so on. However, as I understood, only to solve one concrete task: how to increase forest ecosystem resistance against wind damage?

I am a person from flat lands but there was a great wind damage (actually tornado) on Karelian Isthmus about 20 years ago with the formation of a wide corridor of totally fallen trees from Ladoga Lake to Finnish border (about 50 km). The fallen wood was utilized, the damaged area remained for natural regeneration and sometimes for planting.

In the Karelian case, there was no danger of soil erosion, but I am sure that foresters in Italy have an experience of how to protect forests on upwind slopes. In the Russian case no wide information and discussions in media took place after this catastrophe.

My opinion, generally, is that it should be created "uneven-aged stands" having trees of all age classes from very young to very old as this takes place in "pristine, untouched, natural" forests. Local tree species with deep root systems should be planted on this upwind slope (for example, local oak species with shrub undergrowth). Soil preparation should be made by creating horizontal rows (following contour lines) only. This forest should be excluded from cutting and grazing but it should be under fire control.

Anonymous scientist (GE)

- d) Do not leave dead wood on the ground; a fast intervention that takes away the timbers will prevent bark beetle damage.
- e) Mixed forests are the natural vegetation and are much more stable.

I am not sure if it is a good idea to leave wood on the ground. Timber has a high market value and the money would compensate for some of the damage, but only if foresters are fast enough to secure the wood before bark beetles destroy it. In Germany wood was put on heaps and irrigated to prevent bark beetle damage until it was sold and transported off. Continuing bark beetle damage of still standing trees may happen in spruce forests because beetles are attracted by the volatiles emitted by sun-exposed tree trunks. Is spruce naturally occurring on the sites? North of the Alps spruce forests occur naturally only above 1000 m a.s.l. Spruce forests below 1000 m are man-made and prone to disturbance. They are fragile to wind, and on average every 80 years a strong storm would hit a forest (even before present-day climate change), but spruce is harvested after 100 years so there is always the risk of losing it. In the Bohemian Forest, and its Bavarian counterpart on the German side, huge (man-made) spruce forests were destroyed by wind and bark beetles but were left to natural succession, because beech or mixed forests are the natural vegetation and are much more stable.

Maria De Nobili (IT)

- f) no action is not a suitable option, but neither is log harvesting without soil conservation plans;
- g) soil erosion must be prevented at any cost.

The Alps are not the Rocky Mountains, but a heavily anthropized environment. Their much natural and even wild-looking landscapes have been shaped by centuries of human activities. Their beautifully diverse pastures and woods were created and assiduously maintained by local populations. Villagers did exploit all possible resources, but they were aware that survival also depended on the conservation of the environment, which often involved cutting rocks and moving stones by bare hands. It is their painstaking care that maintained the hydrology and the biodiversity of the Alps in the wondrous equilibrium that lasted up to these days. Alpine communities must therefore become directly involved in any future management plan.

No action is not therefore a suitable option, but the solution is not just log harvesting with heavy machinery without undertaking any action to conserve the soil. Truly, first of all, in this type of situation timber must be removed at all sites where slopes are steep, and valleys are narrow with creeks flowing at the bottom (a most common situation in these areas). The woody material might be transported further down by rainstorms and block the creeks with debris, forming dikes and unstable lakes that may suddenly collapse causing villages, which are often located at the bottom of valleys, to face violent uncontrolled flash flood waves.

The stronger risks, however, are erosion and landslides. Soil on steep slopes is shallow and unearthed trees leave bare patches were water will infiltrate and eventually freeze during winter, breaking down rock even more and destabilizing mountain slopes. Erosion will be severe, leaving only exposed subsoil or even bare rock. Heavy machinery should be employed with great care, as not only it is responsible for soil compaction, but also damages topsoil layers by creating preferential furrows which allow fast surface runoff.

The subsoil, in many parts, is not fit to allow the regrowth of trees. It is likely that the long unusual summer droughts, which are another typical feature of climatic changes that this part of the Alps has recently experienced, will repeat themselves. Erosion reduces the capability of soil to retain water. If erosion occurs, trees will never regrow for lack of water during summer months. Autumn rains will carry away what is left of the soil and, if not retained, will swiftly engross rivers with fast running floods, carrying over all type of debris.

How can we prevent soil erosion on cleared slopes? Chipping logs would not be good: chips are small, and light thus will be carried away by storms. It is better to secure intact branches to the slopes: they will protect the soil from erosion and seeds from being carried away. This seems easy but is not: how much branches should be left in place? It is enough to minimize rain impacts, but not so much as to hamper the emergence of seedlings. How should the branches be anchored to the soil (think of the terrible wind: no doubt it will come again)? Wood pecks and branches are abundant and cheap leftovers from logging operations and will be in the end assimilated in the soil. Certainly, neither metal or plastic materials should be used.

Climate change will increase the mineralization of soil organic matter, so it is important to preserve organic matter reserves in alpine soils. Indeed, last summer the humus layer suffered and thinned down terribly in many places. Just before the event I went to a field excursion with my students to the forest of Fusine where I used to show them some nice thick non zoogenic nozOF horizons, but they were reduced to patchy barely visible remnants. This is another aspect of the same problem, and we will have to deal with it as well. Even in places not affected by catastrophic events, erosion and mineralization will become faster and faster. Will Nature have the possibility to react? Most nutrients are stored within the organic-rich surface layers of the soil. When they have gone, recovery is slow and difficult. Sooner or later some soil will form again, woods will regrow, but the time scale involved might be of centuries. We cannot afford it.

All this is part of something happening much faster than predicted by even the worse scenarios. We should not be worried over by interfering with things such as nutrient balances and biodiversity which are already strongly endangered by climate change. Climate change is here: it will not go away. There is no way we can stop it: it is too late, but we can slow it up and this is no small thing. To gain time will make a lot of difference, not only in terms of preserved biodiversity, but even more in saved lives and containment of economic losses.

Dylan Tatti (CH)

- h) The context of such a problematic is essential; there's certainly no quick fix and it is important to consider a maximum of parameters (of course including ecological, socio-economical and historical parameters) before doing anything;
- i) Everything is a question of quantity: mixed actions, in proportion to damage and considering each context;
- j) Point zero for new scientific studies.

In addition to all the scientific publications dealing with such a topic, it also seems of prime

importance to contextualize the approach as much as possible and to keep in mind the different socio-economic and historical realities of the concerned areas. There's no "miracle" solution and everything is a question of quantity and spatial and temporal scale involved.

It may sound (very) trivial, but it is easy to lose sight of certain things and it is therefore important to learn as much as possible about the context before doing anything. What about forest policies of the different regions affected? What kinds of vegetation and soils are present? Are these areas strongly linked with tourism? What about the security for workers, hikers or other buildings nearby? Are also agricultural areas indirectly affected by such an event?

As strong as our scientific knowledge and experience is, it is important to remain humble and not to consider things as more trivial than they really are. There may always be a "little something" that we may have forgotten (due to a specific context), even if it can appear obvious afterwards.

For example, a few years ago, a small forest near the place where I worked was partially destroyed (should we rather talk of regeneration?) by wind. I remember some fellow biologists who then simply said something like "We have already seen something like this and one of the best things to do is certainly just to plant new trees while ensuring a sufficient soil coverage to avoid too much erosion". Then after an interesting discussion with the department forester we learned that it was more complicated and different from another situation that we first considered as similar. In the present case the fallen trees had opened a breach where the wind could rush more easily thus endangering the entire forest stand. In this context, it was finally decided to cut most of the affected area to avoid a "domino effect" (there were also several buildings nearby) and to insure an adequate forest regeneration.

Afterwards the choice made by the foresters seemed obvious (in this specific context), but this illustrates that even for aware people there can always be a "little something" that we did not think about (although sometimes appearing then as very logical) and that it is important to think on different scales, both local and global before going for any concrete action.

Another point is about what is sometimes called letting the forest regenerating itself in a "natural

way". Such a think appears at first sight as very interesting, but the question also arises of the place of "naturalness" in some forests already strongly transformed by man. Is a "natural regeneration" always beneficial for a forest stand heavily managed by man for decades?

Finally, and as trivial as it could appears, it is important in such cases to keep in mind that everything is always a question of quantity and the good "approach" will probably be a mixed approach consisting of removing wood in some areas and leaving some "hot spots" (e.g. with a high concentration of dead wood) in other places.

Despite these many uncertainties and the difficulties to choose the "good" approach (somewhere between too much and not enough), it is sure that such an event (and as difficult it could be for many socio-economic reasons) can be a very interesting starting point for new scientific studies. This can allow us to learn new things and bring new knowledge about such an event in a specific context.

Herbert Hager (AU)

- k) The blowdown areas need to be assessed or classified according to their specific site condition and situation in the landscape (a concerted effort should be started to retrieve old records of local natural forest vegetation).
- In a second time, differentiated site and landscape adequate reactions (soil potentiality in the context of sites and differentiated priorities) should be planned.

I would like to throw some ideas which I see not adequately dealt with in this discussion. We have looked at humus and soil dynamics in the landscape and I think we should retain us from polarizing views like "let nature work and all will be fine", or "we have to immediately intervene and restore forest ecosystem functions". I think that for the first (no intervention) we may leave endangered communities which need the protective functions of forest ecosystems unattended, and for the second local government offices will not have all the necessary resources and manpower to deal with the problem, given the surface of wind-damaged areas. Therefore, I would like to plead for site and landscape differentiated reactions, like medical doctors do first an anamnesis before coming down with a diagnosis and, last but not least, a therapy or treatment. So, I think that blowdown areas need to be assessed or classified according to their specific site condition and situation in the landscape. Then possible geomorphological and hydrological risks (e.g. large sources of mobile sediment sources in the watersheds, avalanche risk, etc.) and forest pathological dangers should be considered. Furthermore, I would think that a concerted effort should be started to retrieve old records of local natural forest vegetation (e.g. pollen records), especially concentrating on broadleaved species fitted for montane and lower elevation zones. I do not want to abrogate the role of soils as digestive systems but let us see it in the context of site and differentiated priorities.

Raffaello Giannini (IT)

- m) Take example from other similar events (Fig. 5) and consequent results of given interventions.
- n) Space (dimension of the damaged area) and time (forest cycle) should be considered as

well as the origin of the species used in eventual plantations.

o) Coppices should be banned from the VAIA area.

It is absolutely necessary to look at what already happened in the past, like the forest damages which occurred at the beginning of the first decade of the 20th century 20th along the Piave river in Valvisdende Valley (BL), or during the 1966 alluvium flood in Cadino Valley (TN): see what they have done and how things are moving forward.

From the net: Fig. 5 and translated text: L'alluvione del 1966 (The flood of 1966) (http://www.forestedemaniali.provincia.tn.it/forest edemaniali/cadino/pagina2.html)




Figure 5. View of the state forest of Cadino Valley, resumed the day after the flood of November 4, 1966, taken from Aprie (http://www.forestedemaniali.provincia.tn.it/forestedemaniali/cadino/pagina2.html).

It was an event that greatly changed the aspect of wooded slopes in the Cadino Valley and the environmental value that the population of Molina and the lower Val di Fiemme attributed to the forest and the cultural landscape. The current structure of the environment and of the wooded stands was modified, in addition to the productive management of natural resources, by the numerous destructive phenomena caused by the wind, the so-called crashes, from water and landslides.

From 1882 to today there have been at least 7 damage events caused by extraordinary meteorological events, of which the most catastrophic is undoubtedly coinciding with the historical flood of 1966. The 4th November cyclone struck above all the southern part of the

forest, causing the loss of over 90,000 cubic meters of timber equaling 27% of the total mass. The damage to the infrastructures along the River Cadino was also very serious, with bridges, buildings and roads taken away or partially destroyed.

Recovering all fallen and uprooted timber took more than a year of intense work on more than 70 ha, employing men and vehicles of all kinds. These included some tugboats that were used to pull the fallen timber to Lake Stramentizzo, a particularly difficult operation, experienced by the population with trepidation and intensity.

After census of the damage reforestation operations began immediately in the most affected areas, in order to avoid and prevent further damages caused by erosion. For an immediate recovery of forest vegetation more than 150,000 seedlings were planted in the period 1968-1971, almost all of spruce.

1. Effects. What happens (happened) and what could happen? Numerous interacting factors are responsible; the joint action of these factors creates very different situations depending on wind speed, orography of the territory, naturalness and type of the ground, succession phase (this point seems neglected while the literature is rich, at least the old one!). I have some doubts about the effects of global change (the one caused by man), but it has to be considered. Among other things, it is necessary to remember what was written on the type of forestry or on forestry practices in Oregon Douglas fir forests. So, a good summary is possible by considering all forest ecosystem components.

2. Recovery strategies. Here is the dilemma! Two bottlenecks are space and time. Forest cycles are long because nature has limits that do not coincide with human goodwill. Of course, nature has to be followed. For a wind damage in Tuscany, an area of 2,000 m² was considered a discriminating limit (Bottalico et al., 2016; Chirici et al., 2018; Motta et al., 2018). It could be, but to get what? A soil cover or a forest? Would it be different with an area of say 50,000 m²? Evolutionary dynamics are also conditioned by the dissemination phase: which seeds and when and how will they arrive? In subalpine areas mast years (years of greatest seed production on which you can count) happen every 15 years (Motta et al., 2006, 2002). What are the relationships between seed and soil? Then between tree seedlings and herbaceous vegetation? etc. These things already written need

to be taken up again. Instead, if you plant the new forest with propagating material that nobody produces anymore in Italy (you can find it in Finland), you have to take care of it for the rest of your life! This too must be remembered.

3. About coppices. An extensive literature reports that the extent and intensity of wind damages on forests result from interactions between characteristics of the meteorological event and other components such as orography and site characteristics among which consistency and imbibition of the soil, species-specific typology, forest structure, forestry system (Gardiner et al., 2013), and today, not the least, climate change. For example, pure high natural forests, at highdensity maturity (e.g. indigenous Canadian spruce forests), built by species with superficial root systems on permafrost, are subject to much more frequent wind damages. Mixed multi-layered forests exhibit a greater resistance than those characterized by a single crown layer. It may be asked whether coppices, which represent an extreme model of forest biomass use, can possess greater or lesser resistance and resilience compared to the high forest. A correct answer to the question must take into consideration and evaluate various collateral and temporal effects related to the type of management. This is the case of the erosive action of violent rains (cloudbursts, water bombs) that almost always accompanies wind in hurricanes and storms. In reference to this we remain perplex about the current and widespread management policies on the use of forests, even at European level, aiming at valorizing the coppice itself. This word, "valorizing", can take different meanings, whether it is understood from an immediate financial point of view, leading to a strong reduction of aestheticsocial and environmental services provided by the forests, or on the contrary from the point of view of stability and well-being for future generations (Clauser, 2018).

Annik Schnitzler (FR)

- p) after events like VAIA, if forester let forests unmanaged, they recover rapidly, depending on soil and altitude (if VAIA forests were intensively transformed by humans, the "catastrophe" was not the windstorm, but the forest management).
- q) Animals have a strong impact on plant regeneration: are large herbivores regulated by carnivores?

I have read all the proposals for the 30th October story, and really enjoyed all the discussion. Before

proposing some additional text to this interesting discussion, I would like to debate about the word "catastrophe". Is VAIA really a "catastrophe"? This word is not neutral, it is negative. I propose the word "event". Catastrophe is related to human disasters (death of humans, severe negative impacts on forest economy). Rather, in forest dynamics, there is no "catastrophe". Forests are adapted to windstorms, even at higher wind speed. For example, as far as I remember, in 1987 and 1990 successive windstorms reached more than 200 km/h, and forests recovered more or less rapidly, depending on soils and altitude, when forester had let them unmanaged. They are simply exceptional events, whose impacts on forest architecture and dynamics are greater than usual. Forests are adapted to such events, and forests have enough time to cope with them in particular if their surfaces are wide enough, which is the case here. Of course, affected patches do not recover exactly in the same manner, but this is depends perfectly natural: it on local characteristics which are shaped partly by nature, partly by human uses. For example, the impact of large mammals on regeneration depend on many factors, unnatural (hunting activity, predator presence or absence, plantations around, and further management) and natural (soil, exposure, slope).

That is why I propose to evaluate the vulnerability Italian forests with regard to of forest management: which kind of forestry was practiced here (either even-aged monospecific stands, or mixed uneven-aged forests with old trees with small roads and slow cutting rotation)? Which species were favored? Were the stem densities of spruce natural? Was the canopy closed or too opened by roads and clearings? If these forests were intensively transformed by humans, the "catastrophe" was not the windstorm, but rather the forest management. This question has been largely debated in Europe after the 1990s windstorms.

A second aspect could be added from the start: the integrity of the whole trophic network. Normally, these forests are a home for large mammals at relatively high densities, even when predators are present. So, what are the human practices? Are large herbivores still present? Are they regulated by Italian wolves? Animals have a strong impact on plant regeneration. In Italy there have been highly valuable efforts for restoring the wild fauna, which do not exist in France. But I do not know the situation in the Alps.

Nicolas Bernier (FR)

- r) When regeneration becomes improbable on the ground, it is very often vigorous on the trunks of decaying trees.
- s) In case of fragile forests, it would be better to cut batches of trees and abandon them on the site to increase the dead wood mass on the ground.
- t) Identify areas with pre-existing forest tree seedlings within the perimeter affected by the storm.
- u) Identify patches of dense ground vegetation (of ericaceous type, Calamagrostis, etc.) which could in the near future show an explosive type of development and in this case avoid clearing the windthrow.
- v) Take a close look at mounds and pits of uprooted trees because they are environments where the bare mineral soil is a micro-site favorable to regeneration. It can be beneficial to bring maximum light to these mounds.

It should not be forgotten that when regeneration becomes improbable on the ground, it is very often vigorous on the trunks of decaying trees, so much that tens of years later, we can find tree alignments materializing the old windfall. Not sure that we get favorable seedbeds if we break branch wood into small chips. To regenerate the forest on windfall areas following a storm like VAIA, it is necessary that wood could rot for 20-50 years (according to altitude and degree of hygiene) unless rotten wood is already present on the site. The only thing that I see to be very similar is North American wave regeneration: windfall in wave lines and regeneration thereafter. Unfortunately, regeneration microsites and time scales are not specified in published studies (Attenborough, 1995; Fukasawa, 2012; Génot et al., 2011: Guo, 2016: Motta et al., 2006: Orman and Szewczyk, 2015; Szewczyk and Szwagrzyk, 1996; Tsujino et al., 2013; Zielonka, 2006; Zielonka and Piatek, 2004; Zielonka and Piatek, 2001).

When faced with an ecological event of the "disaster" type, such as this storm of great magnitude, we mistakenly tend to focus on what is most visible, i.e. a lot of dead trees. To be able reading between the lines we have to look for what remains alive and what will constitute bricks of the future forest. Clearly, when a storm occurs in a forest, damage is concentrated on large trees (first touching the least stable ones). In general, seedlings and young trees are almost spared. However, these seedlings are more or less overcome and hidden by the huge biomass of dead trees (Jane, 1986; Xi and Peet, 2011)

There is therefore an emergency at first to release seedings. If the demographic balance of the forest affected by the hurricane was good, then the identified areas should be large. A healthy forest must have an inverted J-shaped population, which means a high proportion of young trees and a small proportion of old trees. Paradoxically, the more a forest is of the "old-growth" type, the more the inverted J is marked (but with a long tail). On the other hand, an exploited forest is too often structured around a single cohort. In the Alps, given the industrial past of the economy, a large number of highland coniferous forests have cohorts centered on ages between 100 and 150 years. Many highland forests therefore display structural weaknesses that expose valleys to the risk of recurrent deforestation.

In summary, recommendations should focus on two levels:

1st (preventive): preventive measures to improve the demographic structure of forests before they are affected by hurricanes. The action can be summed up in group regeneration cutting aimed at mimicking small-scale storms with the creation of openings with or without the export of timber according to regeneration hazards (in case of fragile forests, it would be better to cut batches of trees and abandon them on the site to increase the mass of dead wood lying on the ground (Diaci et al., 2017)).

2nd (after the storm): identify, within the perimeter affected by the storm, areas with preexisting forest tree seedlings. It is also important to identify patches of ground vegetation which could in the near future show an explosive type development (of ericaceous type, Calamagrostis, etc.) and in this case avoid clearing the windthrow (Fischer et al., 2002).

Also take a close look at mounds and pits of uprooted trees because these are environments where the exposed mineral soil is a micro-site favorable to regeneration. It can be beneficial to bring maximum light to these micro-sites. It is also necessary to be attentive to the slope which in be this circumstance can an additional destabilizing factor (Ilisson et al., 2007: Kuuluvainen, 1994). Notice that spruce has a pioneering habit on mineral soils which share some properties with Mull humus systems (Gensac, 1989).

A third idea to take advantage of this event is to perform experimental ecology by separating, for example, sectors without any intervention and other sectors where we would carry out experimental release interventions targeted on sowing in place in accordance with microtopography, like this was reported in Martiník et al. (2014).

Eleonora Bonifacio (IT)

- w) many years (from 57 to 106 years) are needed to achieve an advanced decay for fir and spruce logs, while leaves, needles and small branches will provide an important input of organic matter at the soil surface in the short time.
- x) lack of a forest cover will enhance nutrient losses because of lack of biological recycling of elements; 3) if a long time passes before revegetation occurs, the new equilibrium between forest and soil will favor a poorly fertile system.

After such an intense disturbance, it is important to split what is likely to occur to the soil from the problems of revegetation dynamics even if forest cover affects the soil in many ways. Forest provides organic matter (OM) through root and leaf litter, it decreases soil water content through transpiration, it affects nutrient cycles as plants uptake elements from deep soil layers and give them back to the surface through litterfall. On mountain slopes, a forest cover protects the soil from being eroded, both through canopy cover and by protecting the uppermost soil horizons thanks to the mulching effect of litter. All these aspects should be considered when evaluating the best practice to be put in action after a catastrophic disturbance. The equilibrium that is present between the soil and the forest cover is affected in many ways, both if nothing is done and nature allowed to follow its course (e. g. no timber harvest, natural regeneration), and if anthropic actions intervene (e.g. wood harvest, tree plantation). In both cases it is important to realize that the soil must be protected as longer time schedules are needed for building soil than for revegetating a site, and if soil is lost then the forest cover will not find the same soil conditions as those that were present before the event.

After the Vaia storm, a patchy distribution of trunks and plant residues covers the slopes, originating in bare surfaces and areas of dead material accumulation. The decomposition of dead wood depends on the size of the material and on the environmental conditions, thus from 57 to

106 years are needed to achieve an advanced decay of fir and spruce logs (Přívětivý et al., 2016). During that time, inputs of organic matter to the soil will decrease, since the forest cover will not provide leaf litter and the slow decomposition of logs will decrease the quality of soil organic matter (SOM) towards a lignin-rich and N-poor composition (Spears and Laitha, 2005), besides increasing the amounts of dissolved organic matter (Magnússon et al., 2016). Leaves, needles and twigs will instead provide an important input of easily available organic matter at the soil surface; when these materials are left on the soil after clearcutting an increase from 2.2 to 5 kg organic carbon (OC) m^{-2} in the topsoil layers has been reported two years later (Falsone et al., 2012). In case trunks are removed and smaller debris are left in the forest stand, the trend of OM input to the soil is likely to show a fast increase then a decrease before a new forest cover has developed and a new equilibrium is reached. In addition, while an equilibrium between inputs of OM to the soil surface (leaf litter) and within the soil (root litter) was present before, we can expect a decrease in root litter after the initial increase, with effects on soil structure and on mechanisms of OM stabilization through interactions with soil minerals (Jastrow et al., 2007; Liang et al., 2017). Even if trunks are harvested, the abundance of woody residues will increase the C/N ratio of soil OM (Smolander et al., 2008), with effects on the abundance and composition of microbial communities, and consequent effects on the nitrogen cycle (Strukelj et al., 2013).

Bio-cycling is the mechanism that provides most nutrients to forests and guarantees the growth of forest trees when no fertilizer is used. Elements taken up by plant roots are released back to the soil through litterfall and are made available again upon litter mineralization (Jobbágy and Jackson, 2001). This process is particularly effective in nutrient-poor forest soils, where it actively counteract the leaching of mobile elements (Bonifacio et al., 2013). The lack of a forest cover that uptake the elements released by litter mineralization leads to nutrient losses through leaching (Balogh-Brunstad et al., 2008) and the longer the time bare surfaces are exposed, the higher the losses. The level of soil development has an important effect on the magnitude of element losses; in well-developed soils, clay surfaces will provide an effective sink for Ca and K, while in sandy, less developed soils losses driven by fast drainage are further enhanced because of the lack of active surfaces. The weathering of minerals and the release of elements from unavailable pools in the soil solution occurs over much longer times, thus a new forest cover will develop under a new equilibrium on poorly fertile soils. The new equilibrium will also be determined by the extent of soil erosion on deforested surfaces. Some protective effects of forest cover effects are direct, such as the presence of the canopy cover that intercepts rainfall or of the litter layers that protect the upper mineral horizons from particle detachment. Others are indirect and related to the effects organic matter has in decreasing soil erodibility: well-decomposed organic matter incorporated in mineral horizons affects soil structure and soil aggregate stability. A change in the pattern of organic matter addition to the soil is likely to have a great impact, as OM is the main aggregating agent in mountain soils (Stanchi et al., 2012). Certainly, the removal of fallen trunks and any other machine operation will physically disturb the soil. The effects will depend on timing and weather conditions, and of course on soil type. It is probably during this phase that all measures to avoid soil losses have to be put into practice.

Jolanta Kwiatkowska-Malina (PL)

- y) Removing fallen trees as quickly as possible increases the possibilities of rational wood management and protects against pest degradation.
- z) In managed forests, the adopted scheme of actions after hurricane disasters consist in "clearing up" damaged trees and artificially regenerate post-mortem areas, which from the point of view of natural forest ecosystems should be considered inappropriate.
- aa) Attention should be paid to the role of the storms in the natural dynamics of the forest, a consequence of this should be a departure from the acute elimination of windstorm effects in favor of partially leaving the forest to natural succession and regeneration processes.

In Poland, the biggest hurricane windstorm in the last 100 years was caused by a hurricane on August 11, 2017. According to the information of the (Directorate-General of the State Forests, 2017), losses were estimated to 7.7 million m³ of felled trees and 80,000 ha of forests will require renewal. Crisis teams were established that dealt with the organization and coordination of activities aimed at securing the affected sites against forest damage, cleaning fallen trees

mainly from forest roads, conducting a detailed inventory of damage (including using drones), and then developing activities allowing to export as quickly as possible wood from windbreaks and proceed with the renovation of damaged stands. Removing trees as quickly as possible increases the possibilities of rational wood management and protects against pest infestations, among others bark beetles which are a common pest in pine monocultures. After the degraded area has been cleared, a gradual introduction of a new generation of trees is planned. The species composition of the 'new' forest depends on the habitat and, above all, on the type of soil.

The hurricanes, from the point of view of raw wood production, cause economic losses, but ecologically they constitute natural processes increasing the biological diversity of forests (Wesołowski and Zmihorski, 2018). So far, in managed forests, the adopted scheme of actions after the hurricane disaster, consisting in "clearing up" damaged trees and artificial regenerate postmortem areas, should be considered inappropriate from the point of view of natural forest ecosystems. On the basis of an analysis of studies on the effects of storms, it can be stated that in order to increase the resilience of forests for future hurricane winds, more emphasis should be placed on the role of natural processes in the restoration and regeneration of stands. This approach is particularly important now that forecasts predict that such extreme weather events will happen even more often and will become a new "norm" (Seidl et al., 2017).

The artificial renewal of windbreaks (planting large areas with mainly pine saplings) will result in the continuation of plantation monoculture and, as a consequence, in future exposure to economic losses caused by the intensification of the occurrence of extreme weather phenomena. By "cleansing" windbreaks, we reduce forest biodiversity by removing the habitats created by wind and the organism's dependent on them. Attention should be paid to the role of the storm in shaping the natural dynamics of the forest. The consequence of this should be a departure from the acute elimination of windstorm effects, in favor of partially leaving the forests to natural succession and regeneration processes.

I agree with Silvia Fusaro (see below), that it would also be interesting to proceed in different ways to study ecological recolonization in the field in various situations.

Silvia Fusaro (IT)

- bb) protected areas could not to be subjected to any interventions.
- cc) In other managed state forests, it would be advisable to remove just a part of bigger logs.
- dd) In cleared areas, leaving branch wood on the ground could be very useful to protect the soil ecosystem.
- ee) The population should be informed with the production of leaflets and updated on the situation in itinere.

After a detailed recognition and mapping of the forest situations, it is good to distinguish among different environmental protection grades, if there are protected areas such as natural parks, or managed state forests.

Taking the cue from a multidisciplinary approach which developed a growth simulation model for the management of a mountain spruce forest (Machar et al., 2016), protected areas should not to be subjected to any intervention. Therefore, every fallen tree should be left in situ, favoring the natural evolution of this climatic event, erroneously defined as "catastrophic" by some of us (see Annik Schnitzler's comments).

In other managed state areas, it would be advisable to remove just part of bigger logs, those interrupting pathways, streets or watercourses, but not all of them, since a fallen tree is a good natural resource for biodiversity (for food and microhabitats) and for long-term organic matter balance. Different possible management types in a similar climatic situation (windstorm but associated to wildfire) are described bv Barančíková et al. (2018).

Removal of bigger logs should be done with care not to enter the forest with heavy vehicles (or limiting as much as possible their use) that induce soil compaction (Fig. 4), causing severe damages to the soil such as reduced porosity, oxygen and water supply and, in particularly problematic cases, preventing for a long time natural forest regeneration (Cambi et al., 2015). Examples of different harvesting machines, i.e. self-propelled cut-and-chip or tractor-pulled whole stems, can be found in Berhongaray and Ceulemans (2014). To use tracked vehicles may be advisable in order to reduce pressure on the ground, but it depends on soil texture, moisture and slope grade (Cambi et al., 2015).

In cleared areas, leaving the branches of removed logs on the ground could be very useful to protect

the soil ecosystem. These branches could be beneficial in order to:

- protect the soil from erosion and the impact of exogenous agents (rain, snow, wind, frost, etc.);
- maintain part of the biomass in situ;
- increase the number of microhabitats.

Soil systems affected by the fall of trees and the in situ retention of logs and branches on the ground could be an excellent field of study for soil fauna, like soil nematode communities that Čerevková and Renčo (2009) analyzed in a similar situation (windfall associated to wildfire) that happened in 2004-2005 in a larch-pine forest in the High Tatras (Slovakia).

Surely it would be very interesting to follow community changes of xylophages, degraders and decomposers (Siira-Pietikäinen et al., 2001), even if microclimatic anomalies such as drought conditions caused by the lack of canopy cover could be a favorable situation for spruce bark scolytid beetle (Ips typographus) outbreaks. Monitoring of this pest, one of the most destructive insects infesting spruce forests (Faccoli and Bernardinelli, 2014), should be necessary.

To restore the forest ecosystem, it could be helpful to let free some areas, such as some clearings, in order to differentiate habitats, thus creating ecotonal zones: some of these areas could be kept free for lawn, others could favor the natural growth of trees and shrubs.

As regards the slopes most at risk of landslide, fallen and unsafe logs should be removed for public safety. From an ecological point of view Baran et al. (2018) and Barančíková et al. (2018) studied the botanical species composition and richness of ravine forests subjected to different management practices (protected areas or managed, that is with removal of single trees) and they concluded that low intensity forest management resembles natural disturbances, to whom these plant communities are adapted.

From a hydro-geological safety point of view, since plant roots can decrease soil water content and, meanwhile, increase its mechanical strength, then by suddenly lacking vegetation dangerous landslide phenomena could likely occur (Bischetti et al., 2009). To mitigate these natural hazards, it would be advisable to perform a controlled plantation to accelerate and guide slope consolidation according to the different roles of alpine forest species in stabilizing the slopes in terms of root cohesion (Bischetti et al., 2009; Cislaghi et al., 2019). Another concern to take into consideration for reforestation guidelines is the upper altitudinal limit of spruce bark beetles (Faccoli and Bernardinelli, 2014).

Meanwhile, other useful activities than the ecological-functional sphere sensu stricto would be advisable:

- in order to involve economic activities of damaged areas, it would be positive to make the operators of timber exploitation aware for a responsible and sustainable use of the resource (wood) that will be taken out;
- as pointed out by (Sadri et al., 2017) about the consciousness of common people on the interactions between forest and climate change, the population should be informed, for example with the production of leaflets and updated on the situation in itinere thinking, in the near future, of some didactic-training thematic paths and thus promoting a responsible and sustainable tourism (so that our mountains are not abandoned);
- this "catastrophic" climatic event could be an opportunity for field ecological studies of recolonization, according to different types of management (Barančíková et al., 2018), as proposed by Magali Matteodo in the present paper.

Safwan Mohammed (HU)

- ff) Climate change is considered as one of the big threats for forestry.
- gg) Fallen trees should be removed.
- hh) Soil nutrients increase in damaged areas due to reduction of biological demand; 4) the new forest should be adapted to incoming extreme events.

In this decade, climate change was considered to be one of the big threats that faced forestry sectors, where extreme windthrow events increased rapidly resulting in big damages to the forest landscape (Andersson et al., 2018; Keenan, 2015). Therefore, forest management after any disaster is an essential tool for rehabilitation in terms of sustainability. Many researchers argue about the actions that should be taken after storm events (i.e. extreme windthrows and hurricanes). Valinger et al. (2019) indicate that after evaluating primary effects within damaged areas, removing felled trees from the forest are an important act to minimize secondary effects (i.e. insects).

On the contrary, McNulty (2002) reported that hurricanes had a good impact on nitrogen and other nutrient inputs to the forest soil even though the C/N ratio was high but increased nutrient availability was mainly due to direct effects of soil warming and reduction of biological demand. Nevertheless, Valinger et al. (2014) highlighted the importance of risk management awareness in forestry sectors as a key factor for resilience to and mitigation of extreme events, where adapted measures are the most crucial issue in the forestry sector (IPCC, 2014).

Cristian Bolzonella (IT)

ii) A serious applied science should not be limited to the identification of guidelines but should give indications that are "scientifically proven" on how to act.

Man is a gregarious animal and this behavior is reflected both in the scientific world and in the rest of human society. Human society tends to aggregate in lobbies according to common interests and objectives.

We also find similar behavior in the soil, where individual particles tend to aggregate into lumps. By ensuring the presence of air and water in the right balance, aggregates form a structure that allows life inside the soil. In soils without lumps an incoherent, anoxic environment is created that is incapable of sustaining life.

The current policy is the expression of lobby purposes, which go beyond traditional old ideologies, taking shape in similar stakeholders in various European countries (e.g. France, Italy, Spain, Hungary, etc.). A serious policy should not be based only on slogans (indispensable tools to reach a high level of consensus and reach the button rooms) but carry out an agenda of actions. Similarly, a serious applied science should not be limited to the identification of guidelines (slogans) but should also give indications that are "scientifically proven" on how to act.

Pascal Junod (CH), Augusto Zanella (IT)

jj) Producing wood: yes, but first ensuring that the forest provides its protective, ecological and social benefits over the long term = holistic forestry! (Fig. 6).

The forest ecosystem is creative and adaptive. Forest managers should be patient and humble towards this living community and trust their ability to heal. After a storm, there is no place for either hectic or laborious cleanup works. The effort to be made is that of thinking to voluntarily not do the same thing everywhere; thinking about how it is possible to make the ecosystem more complex and imagine its evolution. Avoid simplifying, homogenizing, respecting surviving trees, accepting pioneer species, tolerating gaps. The greater the complexity of the forest - in terms of mix, structure, micro-relationship - the more resilient, adaptable, multifunctional and productive in the long run.

In Switzerland we knew Lothar, a very strong storm at the end of December 1999. In the 288 ha Creux du Van forest (canton of Neuchâtel), despite the fear and protests of neighboring forest owners (due to a possible rapid reproduction and spread of bark beetles), it was decided to leave all the fallen trees in place on a surface of 102 ha and to build a forest sanctuary (disturbances are opportunities to restore natural processes). 20 years later, the renewal of this area (Abieti-Fagetum) shows unpredictable vigor (Fig. 6 Left), astonishing efficacy as well as perfect mixture and heterogeneity. Beech and spruce renew without problem. Even the young white firs (Fig. 6 Right) regenerate much better than in areas in which fallen trees were removed. The ungulates hardly enter between disorderly overlapping trees (which could be a good hiding place for the lynx).

In general, it is essential to promote the use of wood in all its forms (home, furniture, equipment, flooring ...), to index the price of wood energy to that of other energy sources, to adapt certain structures and to further develop the possibilities of biological and technical rationalization. The margins for maneuver are limited and it will probably not be possible to return to a forest management that brings consistent gains from the sale of timber. Exploitation of resources and conservation of these are in permanent opposition. There is also a need to sensitize beneficiaries of forestry services so that they participate more consciously in financing these services. In the canton of Neuchâtel as well as in Veneto region most of the drinking water comes from the mountains, where the forests act as filters and biological regulators of the quality and outflow. Forest owners receive no compensation from water distributors. How much does the quality of the water we drink (and the air we breathe) cost? What value can we give to the forest in which we walk, and which keeps us in shape? What value can we give to the song of the birds that are

around us even in the city thanks to the forest trees of the parks that welcome them? The time has come to give a respectful value to all these services related to the forest.

In Trentino Alto-Adige (Italian central-eastern Alps) we know a mountain use system that could be an example to the whole world. It is an Austro-Italian recipe with which you can populate the mountain in a sustainable way. It is based on respect for natural resources considered as the founding basis of the design of economic development. The latter operated to recover those values and lifestyle of the past that deserved to continue to exist: the beauty of homes, barn and forest animals, peasant clothes and festivals, healthy eating, a congruent deference also for proven and shared religious references that give the woman a position equal to that of man and to family. school and administration wellsafeguarded and respected roles, an agriculture equipped in a way adapted to the mountain (which respects the environment), a viability impeccable and well maintained, a trade in quality products and protected by brand, a tourism made up of small niches distributed over the territory and, finally, an attention given to the political and administrative class of the area that has been able to control and distribute also the important financial resources (because the Region has a special statute) coming from the Italian State. The same resources also given to other special Italian Regions produced more mitigated effects. In reality, an economic system and a society work only if supported by sound principles of respect the environment for and



Figure 6. Left: the young spruce trees grow vigorously between the trunks of fallen and decaying trees. Notice how the trunk on the left that touches the ground is more decomposed than the one on the right held up above the ground by its branches. Right: A vigorous silver fir with annual growth in height of 20 cm. Behind him a decomposing trunk covered with mosses. Note that behind the fir branches there are beech and lime to compose a mixed forest. Soil: from Rendzic Phaeozems - Entic Hapludolls to Haplic Cambisols - Inceptic Haprendolls; Humus systems: from Amphi to Mull respectively. The decomposition process appears to be in line with the provisions in Table 1 and Fig. 7, between the lines of Mull and Amphi-Moder systems.

for other citizens that are learned only in the family, at school and following the example of fellow citizens responsible for a well-being not only individual but common to the entire local society. It looks like a religious sermon. It would be a scientific observation, as a Prisoner's dilemma. From Wikipedia:

(https://en.wikipedia.org/wiki/Prisoner%27s_dile mma):

The prisoner's dilemma is a standard example of a game analyzed in game theory that shows why two completely rational individuals might not

cooperate, even if it appears that it is in their best interests to do so. It was originally framed by Merrill Flood and Melvin Dresher while working at RAND in 1950. Albert W. Tucker formalized the game with prison sentence rewards and named it "prisoner's dilemma", presenting it as follows:

Two members of a criminal gang are arrested and imprisoned. Each prisoner is in solitary confinement with no means of communicating with the other. The prosecutors lack sufficient evidence to convict the pair on the principal charge, but they have enough to convict both on a lesser charge. Simultaneously, the prosecutors offer each prisoner a bargain. Each prisoner is given the opportunity either to betray the other by testifying that the other committed the crime, or to cooperate with the other by remaining silent. The offer is:

If A and B each betray the other, each of them serves two years in prison;

If A betrays B but B remains silent, A will be set free and B will serve three years in prison (and vice versa);

If A and B both remain silent, both of them will serve only one year in prison (on the lesser charge).

PART TWO: ACTIONS

2. Short term (1-2 years) actions

2.1. Security, vulnerability/sensitivity analysis and maps. Klaus Katzensteiner (AU)

Follow examples:

https://www.wabo.boku.ac.at/fileadmin/data/H03 000/H91000/H91200/Schriftenreihe/Band_21.pdf

and http://www.bioone.org/doi/10.1659/MRD-JOURNAL-D-14-00094.1

In short:

1) Experts on Alpine Natural Hazards / Torrentand Avalanche Control) can map critical zones for It is implied that the prisoners will have no opportunity to reward or punish their partner other than the prison sentences they get and that their decision will not affect their reputation in the future. Because betraying a partner offers a greater reward than cooperating with them, all purely rational self-interested prisoners will betray the other, meaning the only possible outcome for two purely rational prisoners is for them to betray each other. The interesting part of this result is that pursuing individual reward logically leads both of the prisoners to betray when they would get a better individual reward if they both kept silent. In reality, humans display a systemic bias towards cooperative behavior in this and similar games despite what is predicted by simple models of "rational" self-interested action. This bias towards cooperation has been known since the test was first conducted at RAND; the secretaries involved trusted each other and worked together for the best common outcome. Review in (Fehr and Fischbacher, 2003).

A recently published continuation of the prisoners' dilemma (Lambert et al., 2019), with politicalpractical consequences (especially addressed to President Zaia): forced bargaining leads to more egalitarian agreements because players who are forced to bargain are more inclined to concessions within the negotiation than the pairs which freely bargain.

those disasters (there may be positive effects of residuals as they create surface roughness and prevent snow gliding, there may be negative effects by stems blocking streams, etc.) with priority ranking and, depending on the situation, advices on the degree of intervention.

2) Experts on area types (ownership, accessibility) can map forest type, structure and management, soil and humus types.

3) Bark beetle risk assessment, as in: <u>http://ifff-</u> server.boku.ac.at/wordpress/index.php/home/phen ips-online/

4) Regeneration, the question of natural regeneration versus planting is an issue and will determine costs. How to make use of that potential?

5) Ungulate browsing will be a serious issue in the future. How to act on that?

I don't have time to come up with a careful DPSIR analysis by now, but I will continue to work along those lines.

6) Set up an Endnote-Web literature database.

7) Mapping: a) Critical zones and SECURITY, b) Accessibility (roads) and c) Regeneration and ungulate pressure.

2.2. Silviculture on 75% of the damaged area -Synthetical plan. All Authors

DEFINITIONS (Zanella et al., 2019, 2018d, 2018e)

Mull system: absence of OH horizon

Moder system: Presence of zoOH horizon pH (A horizon) ≤ 5

Amphi system: presence of zoOH horizon, pH (A horizon) > 5; thickness of $A \ge \frac{1}{2}$ thickness of OH

Tangel system: presence of zoOH horizon, pH (A horizon) > 5; thickness of A $< \frac{1}{2}$ thickness of OH

Mor system: nozOF or/and szoOH present; pHwater of A or AE or E < 4.5

CODES' LEGEND

- **A.** Natural forests (reserves, parks...), not cut or very little, not for timber production
- **B.** Forests submitted to natural forestry (no plantation, never clear-cut)
- **C.** Forests subjected to more impacting cutting operations = wood production forests, band and spot cut
- **D.** Forests from which fallen trunks have been removed and which have suffered damage to the soil and on the renewal due to the heavy means used for logging operations

AND

- 1. damaged by wind in spots or on less than 25% of coverage,
- 2. damaged on 25-50% of coverage and
- **3.** damaged on 50% or larger surfaces;

AND

y. presence or potentially possible natural regeneration

n. absence or potentially difficult natural regeneration

Examples:

A1y: Natural forest (A), lowly damaged in spots (1) with potential or real natural regeneration (y);

B2n: Forests submitted to natural forestry (B), damaged on 25-50% of coverage (2) and

absence or potentially difficult natural regeneration (n).

2.2.1. Reactions on the different humus systems

On Mull system [digestive system of temperate environment and neutral substrate, developed at the top of Cutanic Luvisols - Typic or Inceptic Hapludalfs or Haplic Cambisols - Typic Udorthents or Endogleyic Cambisols – Aquic Eutudents or Luvic Phaeozems – Typic Argiudolls (IUSS Working Group WRB, 2015; Soil Survey Staff, 2015)] areas: let 1/2 of the material (steams, branches...) to the natural digested; estimated time of material digestion and transformation: 4-8 years (Tab. 2, Fig. 7).

A large (7-40 cm) A organic-mineral horizon is expected to be generated and/or enriched in OC.

A permanent or temporary switch to an Amphi system (formation of a zoogenic OH horizon) is possible under thick organic rests.

On Moder system [digestive system of coldtemperate environment and acidic substrate, developed at the top of Dystric Cambisols – Spodic Dystrudents or Entic Podzols – Humicryods (IUSS Working Group WRB, 2015; Soil Survey Staff, 2015)] areas: let 1/3 of the material (steams, branches...) to the natural digestion; estimated time of digestion: 14-28 years (Tab. 2, Fig. 7).

We expect the formation of a thick Organic OH horizon (3-20 cm) and a thin organic-mineral A horizon (< 7 cm). A permanent or temporary switch to a Mor system is possible, with the

formation of a thick organic layer in which a fungal biodegradation dominates.

On Amphi system [digestive system of coldtemperate environment and limestone or dolomite substrate, developed at the top of Skeletic Luvisols – Inceptic Hapudalfs or Epileptic Phaeozems – Lithic Hapudolls or Rendzic Leptosols or Cambisols – Cryendolls (IUSS Working Group WRB, 2015; Soil Survey Staff, 2015)] areas: let 1/3 of the material (steams, branches...) to the natural digestion; estimated time of digestion: 14-28 years (Tab. 1, Fig. 7).

We expect the formation of a thick Organic OH horizon (3-20 cm) and a thick organic-mineral A horizon (7-40 cm). A permanent or temporary switch to a Tangel system is possible, with the formation of a thick organic layer in which a zoogenic biodegradation dominates.

The becoming of dead wood on the forest floor and the classification of the material in the evolving phases have been described and published by (Tatti et al., 2018; Zanella et al., 2018b). No estimates were made on the time needed for the biotransformation of wood because factors that influence the the speed of biodegradation are numerous and interdependent (Tatti et al., 2018): geological substrate, soil (pH, CEC...), climate, topography and contact surface between soil and deadwood, living organisms microbial organisms, including type of surrounding vegetation, tree/shrub species, initial of the woody material. decay stage quantity/volume, type, shape and size of the initial woody material.

Years for a complete	Litter (leav branches)	es, needles small	Fallen trees (who strain)	le tree and visible
biodegradation	fast (1)	slow (2)	fast (3)	slow (4)
Mull	0.1	1.9	4	8
Amphi-Moder	2	6.9	14	28
Tangel-Mor	7	14 or more	28 or more	56 or more
(1) as good deciduous litter		(3) = 2 * (2)		
(2) as coniferous litter			(4) = 2 * (3)	

Table 1. Estimation of the time necessary for a complete biodegradation of the fallen trees in three groups of humus systems. Mor and Tangel systems are very rare in the VAIA area.

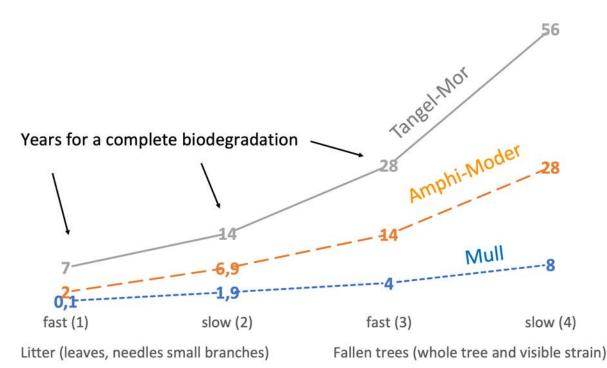


Figure 7. Estimation of the time necessary for a complete biodegradation of the fallen trees in three groups of humus systems. Mor and Tangel systems are very rare in the VAIA area and give an idea of what arrives in sites of slow biodegradation. We started with values published for litter, (1) good deciduous litter, (2) coniferous litter. As the time for lignin biodegradation is double compared to cellulose (Berg and McClaugherty, 2014; Zanella et al., 2018a), we used a factor 2 from column (2) to column (3) and from column (3) to column (4). Consider that: a) lignin nearly doubles in % from leaves-needles to wood; b) lignin is higher in coniferous than in deciduous material; c) from Mull to Tangel or Mor, coniferous increases and deciduous decrease in the population trees. of

We know that: a) there is a negative correlation between lignin content and tree wood formation (Novaes et al., 2010); b) in different tree species the lignin content varies from 15 to 40% (Sarkanen and Ludwig, 1971); c) in each species the content varies by only a few units (26% + / - 2% in Picea abies (Raiskila, 2008)). Since Picea abies is the species that suffered the greatest damage, we think that the biodegradation times can reasonably be enclosed on the graph between the two lines of the Mull and Tangel-Mor, moving downwards in Mull more favorable conditions (high temperature and humidity) and upwards in opposite cases.

In 1966, McFee and Stone (1966) described a forest near New York where dead wood persisted in the soil long after being incorporated. After more than 100 years, the wood incorporated in the upper part of the soil was estimated at 15 or 30% of the initial volume. Even in the soil, these pockets of dead wood of more than 100 years show contents in N and P lower than the surrounding humus. Næsset (1999) states that the degree of contact with humus is one of the factors favoring the decomposition of wood. In particular, the author speaks of moisture rising from the ground ("Cross-section diameter, ground contact, soil moisture, and aspect were all found to have significant impacts on the decomposition rate constant. For different combinations of these characteristics the decomposition rate constant ranged from a minimum of 0.0165 per year to a maximum of 0.0488 per year"). This could mean that in a Mull (richer in organo-mineral aggregates and thus in water), the rise of moisture could be favored compared to a Moder.

However, a study by Bütler et al. (2007) assessed the relationship between the degree of decomposition of dead wood and the humus form but finds no link between the two. They take up the idea that only the rise of humidity counts.

With the study of Heilmann-Clausen (2001), a link between floristic wealth (which is probably associated with a soil richness gradient) and the diversity of wood decomposers, hence the rate of decomposition of wood. There is also talk of rising moisture, but also of pre-existing decomposers in the soil (Couture et al., 1983).

Culliney (2013) followed the decomposition of samples of wood included in different forms of humus and concluded the determining role of the macrofauna. This study shows that once integrated with humus, buried wood decomposes much faster in the mull than in the moder. This is one of the rare studies that goes in the direction of Figure 7 but unfortunately it lacks concrete elements to deduce a generalization to a forest context.

In conclusion, woody biomass generated by VAIA will mechanically increase the frequency of a very particular humus system, Legno, with all associated biological diversity. This "Para humus system" (Tatti et al., 2018; Zanella et al., 2018b) is usually "incorporated" punctually into another system. If the original system is a Mull, the biodegradation of wood may be faster than in a Moder (Fig. 7). The literature shows that even a Legno humus hidden system, which is incorporated under the soil surface, lasts a very long time and could even be a means of sustainably storing woody carbon in the soil to cope with global warming (Moroni et al., 2010).

It would be very interesting to see what happens with the VAIA material and to compare real data with the forecasts calculated in Fig. 7.

2.2.2. Things to do in detail

In A, it is not necessary to detect the humus system:

- A1: do nothing

- A2: remove only the stems easy to take out of the forest without damaging the soil (along the roads);

- A3: remove of the stems easy to take out of the forest without damaging the soil (along the roads and using a light and low-impact cableway); In B:

- B1y and B2y: where possible with light soil damages, remove only the good-for-sawmill stems;

- B1n, B2n and B3y: do nothing;

- B3n: where possible with light soil damages, remove ½ or 2/3 of the steams in case of Mull or (Moder and Amphi) respectively;

In C:

As in B; in addition, where possible, fragment half the branches let on the soil.

In D:

Fragment half the branches and let the sites to natural evolution. In case of erosion danger, plants with native species in harmony with the surrounding natural forest. 3. Long term (1-20 years) action: Research -Transform the event in an international research field, monitoring actions and submitting them to scientific critique on the Internet. On 25% of the damaged area and on undamaged areas

3.1. Why not using this destroyed forest as a long-term experiment? Magali Matteodo (IT)

Why not using this destroyed forest as a long-term experiment? This can be done by comparing two forest parcels, one in a damaged area and one in an undamaged one, with similar characteristics in terms of elevation, aspect, and vegetation community. Then, the two parcels could be monitored over time. The hypothesis is that the two parcels will differ in terms of succession of micro- and macrofauna communities, forest regeneration success, evolution of soil organic parameters and changes on humus forms.

The catastrophic event which interested the Veneto region could then been transformed in an international experimental site devoted to the study of forest regeneration processes. The study would certainly produce several scientific papers published in international journals and attract foreign forest ecologists to the Veneto region. Moreover, beside the evident scientific interest, this initiative will likely help policy makers, from Italy and abroad, to take appropriate measures of forest management. By the term "appropriate", we intend those measures that respect all ecosystem services furnished by the forest, such as wood production, place of leisure activities, biodiversity and climate change mitigation.

3.2. Possible research on soil erosion, N cycle, biology and biodiversity. Michael Aubert (FR)

In slope erosion issues on slopes Battany and Grismer (2000) and Stanko et al. (2011), in an experiment on soil erosion of vineyards, showed that below 16% slope, if erosive processes exist they are minors compared to steeper slopes. Holvoet and Muys (2004), Linser et al. (2018) and Rogers and Schumm (1991) specified that runoff in a forest context becomes intense from 20% slope if there is no ground cover. Runoff is slowed down as soon as 8 to 10% of the area remains afforested by bands parallel to the contours. A more recent synthesis (Gobin et al., 2004; Guerra et al., 2017) mentions that any landscape with a slope >3-5% is subjected to soil erosion.

In detail always, there are questions on the flow of nitrogen especially in the form of nitrates that enrich streams but impoverish forest soils. Törmänen et al. (2018) recently experienced the effect of the contribution of 40 kg/m² of exploitation residues on the N cycle in soil superficial horizons (0 and 0-5cm). They tested it for 3 species, Betula pendula, Picea abies and Pinus sylvestris. All species combined, 18 months after the intake, between 150 and 200mg/kg o.m. nitrate was produced. There was no nitrification in the control (now input of residues) for which the mineral N production was limited to ammonium. However, in a simple clear-cut without the addition of milling material, Smolander et al (1999), Finér et al. (2016) and Smolander and Heiskanen (2007), by comparing a clear-cut spruce stand with an existing stand, showed that the net N mineralization rate was low without producing NO₃⁻ in the stand in place while mineralization and nitrification rates were very high in the cut area. Net nitrification was 29 times higher in the clearcut, in line with Likens' work.

Then there are all the effects on soil biology, we export everything, we do not export everything, it's always the same question. The "cleaning" of the cut area with the export of slash is unfavorable to biodiversity. Indeed according to Landmann et al. (2009, 2014, 2015), wood debris are home to many living species, different from those of large dead wood. They are home to a large part of saproxylic insect and ascomycete communities. They provide shelter for amphibians, reptiles, small mammals, promote colonization by mycorrhizae, and microclimatic maintain conditions favorable to mosses. The few studies available in temperate forests show that compared to a conventional harvest leaving slash on the ground, the export of small wood remains decreases in the short term the diversity of saproxylic insect communities at plot scale, by modifying their composition (Canadian Institute of Forestry, 2019).

3.3. Possible research on N and C cycles, erosion, leaching, evapotranspiration, nitrate concentration in forest soil solutions after windthrow. Anna Andreetta (IT)

Increased levels of nitrate concentration in the soil solution could be expected after forest damages following strong wind events. An increase in nitrate leaching into the deeper soil horizons was observed in previous studies on forests affected by storms (Hellsten et al., 2015; Legout et al., 2009) as well as by clear-cut harvests (Gundersen et al.,

2006; Kreutzweiser et al., 2008). Diminished nitrogen uptake by plants and/or increased mineralization rates could be the driving process that explain nitrogen losses by leaching after forest disturbance (Ranger et al., 2007; Vitousek et al., 1979). Changes in the soil climate of forest gaps due to decreased transpiration and increased sun exposure (Kreutzweiser et al., 2008) favor organic matter decomposition and nitrate formation after nitrification. Nitrate concentration in soil water has been found to reach a maximum a few years after the storm, up to 15 years depending on the study case. Indeed, the impact of windthrow on nitrate leaching is modulated by important factors such as the level of nitrogen deposition (Akselsson et al., 2004), the extent of ground vegetation cover (Hellsten et al., 2015; Legout et al., 2009) and the magnitude of the area affected by windthrow.

Nitrate leaching below the rooting zone may potentially contaminate groundwater, cause eutrophication of surface water (Kreutzweiser et al., 2008) and contribute to soil acidification. This could further worsen the already critical situation of the VAIA forest ecosystems. European forests have been exposed to acidifying anthropogenic deposits for several decades and the Alps are still receiving high loads of atmospheric reactive nitrogen due to the proximity of emission sources in the Po Valley (Rogora et al., 2016). High inorganic nitrogen concentrations in soil solutions were found in sites with high N deposition loads (Andreetta et al., 2019), where a regular N flux out of the rooting zone can represent a risk of ground- and freshwater pollution. Increased nutrient availability could also affect tree carbon partition patterns, with a shift of carbon allocation from roots to aboveground woody biomass (Janssens and Luyssaert, 2009). This nitrogeninduced carbon allocation pattern could ultimately increase the sensitivity of trees to extreme windstorms, likely leading to an alarming positive feedback loop.

3.4. Studies on soil microbial communities. Adriano Sofo (IT)

In my opinion, before considering the whole forest soil as a digestive system or to subdivide the soil in parcels with different "managements", as an agricultural chemist I would recommend observing in the lab the degradation of the fragmented wood by endogenous microorganisms. It could be possible to identify and isolate at least the dominant ones and let them grow under controlled conditions using wood as a substrate. Soil respiration (IRGA), changes in wood composition (LC-MS) and composition of microbial communities (DGGE, 16S/18S-RNA fingerprinting) could be studied. This could be a preliminary basis before infield studies, in order to get an idea about the best strategy to be applied in the whole forest.

Soil microbial communities can play several important ecological and physiological functions in a forest (soil organic matter decomposition and control of its cycle; regulation of mineral nutrient availability for plants; atmospheric nitrogen fixation; formation of mycorrhizae; production of biologically active substances able to stimulate plant growth; etc.), ameliorating soil physical and chemical conditions, and consequently soil habitability for plants, as observed in many soilplant systems (Sofo et al., 2010, 2012, 2014). There is a growing interest in the maintenance of forest functionality and its connected ecosystem services. It seems that the soil microbiota, particularly its biodiversity, allows forest systems better overcome natural and anthropic to perturbations by improving their recovering capacity (resilience concept). Thus, a survey on soil microbiological data of the forests of North-East Italian Alps, that were strongly damaged by wind on 30 October 2018, is urgent for planning the best strategies for their management in the next future. Particularly, attention should be given to changes in the structure, dynamics and complexity of soil microbial communities, in order to evaluate soil health status before and after planned interventions.

One of the easiest and reliable techniques for defining soil microbiological status is the determination of microbial metabolic/functional diversity by the spectrophotometric Biolog[®] method, that has a high discriminating power between microbial soil communities from different soil environments. Culture-based and genetic techniques have been used successfully in forests to ascertain the presence of some types of microorganisms. This is particularly important in damaged forests, where soil microorganisms, and particularly fungi, can play an important role for fast forest recovery, as both bacteria and fungi respond to forest perturbation already in the short term. Besides microbiological and genetic analyses, nowadays next-generation sequencing (NGS), coupled with bioinformatic tools and metagenomic approach, made it easier to comprehensively analyze microbial communities in any type of matrix, including soils.

On this basis, short-time effects on microbial functional and genetic diversity of different management systems after the 30th October disaster could be evaluated by a combination of culture-dependent and culture-independent methods, accompanied by microscopy. This is urgent for better understanding the degree of forest resilience in our case study.

For achieving this aim, it is possible to adopt the following methodologies:

Total/specific microbial counts and microscopic analysis.

Polymerase chain reaction (PCR) and denaturing gradient gel electrophoresis (DGGE) of 16S rDNA amplicons (bacteria) and 18S rDNA amplicons (fungi).

Identification of specific microbial taxa based on a 16S rDNA- and 18S rDNA-based metagenomic approach

Microbial community metabolic profiles and calculation of related indices of microbial functional diversity using Biolog® 96-well microplates (AES Laboratory, France).

The following activities should be carried out:

1) Soil sampling. Composite samples of bulk soil (20 seven-cm-diameter cores pooled on site per each treatment) will be randomly collected from topsoil layers (0-30 cm) in different soil management system/location combinations. Soil physicochemical properties will be evaluated. Time: 1 week for each sampling date.

2) Microbial counts and microscopic analysis. Microorganisms grown on specific agar media will be counted after a period of incubation. Identification of isolates by a light microscope will be carried out and results compared with those deriving from genetic analysis (point 3). Time: approximately 3 months.

3) Genetic analysis. After DNA and RNA extraction, PCR amplification will be performed at different conditions and temperature schemes in order to find the best amplification protocol. DGGE and bioinformatic/metagenomic analyses will be performed. Time: minimum 12 months.

4) Functional analysis. The appropriate observation period will be chosen as the time at which most of the substrate is used in Biolog® 96-well microplates, before color changes in

control wells and by the rate at which color develops. The most important diversity indices (average well-color development, Shannon index, eveness and richness) will be calculated. Time: 4-5 months, excluding data analysis.

5) Statistical analysis. DGGE profile comparison and clustering will be performed by applying the Unweighted Pair-Group Method using Arithmetic Average (UPGMAA) clustering algorithm, based on Pearson correlation coefficient. Principal component analysis (PCA) will be applied (PROC FACTOR) on Biolog® absorbance in order to characterize the structure of microbial communities on the basis of their substrate utilization patterns. The most abundant and long reads in each OTU (Operational Taxonomic Unit) will be selected as representative sequences. These sequences will be then used for taxonomic assignments using public, open-source databases. All results will be treated by analysis of variance (ANOVA) using SAS software (SAS Institute, NC, USA) and means will be separated according to Fisher's LSD tests at different p levels. Time: 4 months.

PART THREE: CONCLUSIONS

4. Response to Governor Luca Zaia. All authors.

Dear Governor of Veneto Region Luca Zaia,

4.1. Thank you asking for scientific advice.

In a democratic context there are divergence of opinions on the matter we are treating. Scientists do not have one but many solutions which depend from their inherited character, formation, past experience and economic situation. Consciously accept to entry into a "Anthropocene", may be to admit that planet Earth could still be the single common home for humans with very different identities and behaviors, and for a long time. In line with this "precautionary principle", we propose below the average advice of the authors of this article concerning the part of the Alpine forest ecosystem touched by the storm VAIA.

4.2. Short term actions (1-2 years)

In chapter 2, after a prelude dedicated to security, vulnerability/sensitivity analysis and maps, we proposed a list of measures for the ³/₄. of the damaged surface: in chapter 2.2.1. fast

stratifications of the damaged area and main controlled actions; in 2.2.1. things to do in detail in each unit. For the proposed measures we chose to remove as little wood as possible from the damaged forest, respecting the common sense of not losing the comfortable and easy to remove without damaging the natural renewal of the forest and the soil. In Chapter 3 we suggested to dedicate ¹/₄ of the surface to research projects (in 3.2.2. some examples).

4.3. Long term measures (coming 20 years):

4.3.1. In response to the question whether it is better to let nature treat its wound

in chapter 1.6 you will find the summary opinion of the authors of the article. In chapter 3 you have few ideas that allow to transform your regional forest in an international field of research. Here down 5 complemental rules to follow:

- 1) To promote all ages structure, mixt new forests is a good move. They are more equilibrate and biodiverse and can resist future storms better than coetaneous monospecific forests. These new forests will generate themselves if their humus system is not disturbed [a beautiful synthetic review in (O'Hara, 2019)]. We recommend "letting nature act", because it will be able to respond to ongoing climate change better than what we will be able to do. We will not only see the upward movement of the current phytoclimatic bands, but the genesis of new vegetative belts balanced in new ecosystems;
- 2) to preserve as much as possible the original soil conditions (a living soil and its stored organic matter are the starting point of every new terrestrial ecosystem) and to save the forest regeneration cores (groups or single young trees), protecting them during the phases of planned trunks removing is mandatory. We did not agree on a generalized dispersion of ramial chipped wood; it works in agricultural soils, so we recommend using it in places where the use of heavy logging machines upset the ground. On the other hand, we would leave the management of soil-seed banks to nature at least for the first 20 years, taking into account the difficulties of harmoniously following the ongoing climate change;

- to make of this event a large-scale international research program on forest management and response to climatic change is a very good idea. Ask for responsibility: "I give you public money, you will be responsible of eventual failures of your actions";
- to foresee the arrival of other disastrous events to stem (landslides, floods and fire) and to plan the control of exaggerated explosions in the number of bark beetles is necessary too;
- 5) society and environment should coevolve, both increasing their biodiversity and interdependence. Especially in a mountain context (in all difficult situations in fact), migrants may be a source of cultural diversity and force. The future is the fruit of a natural evolution and requires the coexistence of opposing processes (fusion and speciation = our impression of schizophrenia). Erecting walls brings short-term advantages that cannot compete with crucial exchanges for a life in the long run. Cultural exchange (like in a large-scale meiotic hvbridization) and speciation (scientific specialized knowledge and discoveries) should allow humans to imitate Nature to live well all together. Humans should focus on a positive feeble growth (not as high but as low as possible growth), increasing in parallel with the natural biodiversity of planet Earth. A sign of too high economic increase is a general biodiversity decrease. Biodiversity should always increase, as well as the human economic welfare. In the VAIA case, if we take away a lot from forest today, we have to wait a long time to get a return of biological stability and increase from this forest environment.

4.3.2. Additional economical last-minute considerations. Cristian Bolzonella (IT), Lingzi Mo (CN), Augusto Zanella (IT)

4.3.2.1. VAIA market

From an economic point of view, VAIA had an interesting dynamic effect on the timber price. After VAIA, the prices of timber had literally dropped (Ebner, 2018; Talignani, 2019), with the consequent disadvantage of using most of the fallen timber. As a consequence, according to scientists, there were problems related to the spread of insects and fungi harmful even to the living woods that remained standing. However, in a second time the fall in the price of timber attracted unexpectedly forest companies and foreign European and Chinese buyers, arising the timber price which doubled. Market could be very efficient to use resources.

The figure 8 shows the dynamic of the standing timber price and the logs price in the Trento province.

The collapse of the prices hit in particular the standing timber that fell from 67,6 \notin m3 to 29,36 \notin m3 (-56.6%) from October to November 2018, while the price decline of logs has been more limited (-16%).

In the first months of 2019 there has been a recovery in the price of logs $(64 - 67 \notin m3)$ due to

the effect of foreign buyers, while the price of standing timber remains at very low levels $(19 - 20 \notin m3)$.

Currently the companies are removing all the woody material, without releasing wood on the ground, as if VAIA was an unexpected sylvicultural cut operated a large forest area (as it currently arrives in Canadian, Swedish, Russian woodlands).

If we want to let part of the material on the ground for stimulating the soil functionality, it is necessary to intervene rapidly raising artificially the timber price (imposing a minimum price) or establishing artificial constraints in the contract specifications (defined quantities of material to be released in the forest), in order to guarantee the renewal of the forest in the long term.

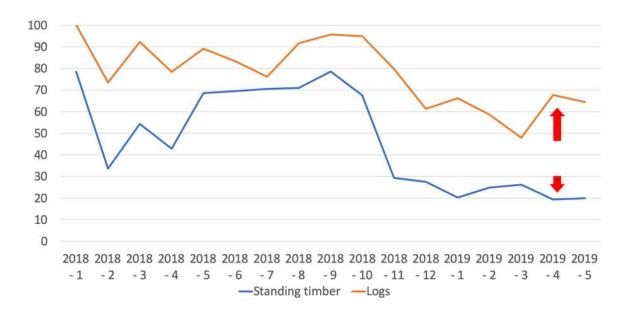


Figure 8. Dynamic of the monthly timber prices (\notin /m3) in the period January 2018 – May 2019. Source Commerce chamber of Trento (IT), <u>www.legnotrentino.it/asteonline</u>

Another interesting aspect is linked to the dynamics of the free market. The storage of timber has a cost that risks not being compensated for by an expected price increase that remains unpredictable in a globalized market. It is sufficient that another catastrophic event arrives elsewhere to defeat the price forecasts.

It is therefore more prudent to store only the wood that can be used for local activities and to rely on a global market for the rest.

4.3.2.2. The Chinese intervention in the VAIA timber market

With growing domestic demand and booming export industry, China is both a major importer and exporter of wood products. Coupled with an environmental policy to protect the country's remaining natural forests and economic policy, China has not only increased its import of timber products but has tended to import less processed materials.

In 2018, China's logwood imports had increased by 8% compared to the previous year, rising to an overall of 60 million m³, of which about 42 million m³ (+ 9%) were softwood and 19 million m³ (+ 8%) were hardwood logs (Jauk, 2019).

Zhu (2019) (Zhu, 2019) shows (Tab. 2S) that imported softwood logs quantity and price of China in 2018, 42% of softwood logs shipments arrived from New Zealand and 19% from Russia, followed by the US (12%), Australia (10%), Canada (6%) and Uruguay (5%), and the average price is about 139 m^3 (around 125 m^3). The 8 million m³ of VAIA's timber correspond to a volume of softwood within the reach of Chinese buyers, and the price fluctuations of Trento timber (Fig. 8: months 2019-3, 2019-4) could be related to their preferences. In fact, in order to avoid empty export containers back to China, trading companies arrived in Europe would choose to transport logs back to China. Such logs are most likely used to produce medium grade furnishings sold in the country. Therefore, Chinese buyers were likely to buy logs and not standing timber whose prices remain low (Fig. 8). The fact that the price of timber rose to avoid returning to China with empty containers (and not for reasons of competition with European companies) left everyone stunned. The unforeseeable ... is not predictable. In this case, for example, timber extraction has become economically advantageous even in less accessible parts of the forest, with an additional consequent ecological impact to be taken into account. This could be an example of unforeseeable behavior to have in mind, if it were decided in the future to seriously face global warming.

4.4. Forest microbiome, curious and related to climate warming. Selected phrases from (Popkin, 2019)

Trees, from the mighty redwoods to slender dogwoods, would be nothing without their microbial sidekicks. Millions of species of fungi and bacteria swap nutrients between soil and the roots of trees, forming a vast, interconnected web of organisms throughout the woods. Now, for the first time, scientists have mapped this "wood wide web" on a global scale, using a database of more than 28,000 tree species living in more than 70 countries. Earth has about 3 trillion trees. Each tree is closely associated with certain types of microbes. For example, oak and pine tree roots are surrounded by ectomycorrhizal (EM) fungi that can build vast underground networks in their search for nutrients. Maple and cedar trees, by contrast, prefer arbuscular mycorrhizae (AM), which burrow directly into trees' root cells but form smaller soil webs. The researchers wrote a computer algorithm to search for correlations between the EM-, AM-, and nitrogen-fixer– associated trees and local environmental factors such as temperature, precipitation, soil chemistry, and topography.

In cool temperate and boreal forests, where wood and organic matter decay slowly, networkbuilding EM fungi rule. About four in five trees in North America, Europe, and Asia associate with these fungi. By contrast, in the warmer tropics where wood and organic matter decay quickly, AM fungi dominate. These fungi form smaller webs and do less inter-tree swapping, meaning the tropical wood wide web is likely more localized. About 90% of all tree species associate with AM fungi.

The findings could, for example, help researchers build better computer models to predict how much carbon forests will squirrel away and how much they will spew into the atmosphere as the climate warms. As the planet warms, about 10% of EMassociated trees could be replaced by AMassociated trees. Microbes in forests dominated by AM fungi churn through carbon-containing organic matter faster, so they could liberate lots of heat-trapping carbon dioxide quickly, potentially accelerating a climate change process that is already happening at a frightening pace.

4.5. An article in The Guardian, two years ago. Maria De Nobili (IT), Augusto Zanella (IT)

Title: From dead woods to triumph of nature, 30 years after the Great Storm. The devastating winds of 1987 felled 15 million trees but also prompted a radical change to the way we work with the countryside to let it heal itself. Author: Dan Glaister. Sun 15 Oct. 2017.

a) "Scords Wood was left alone," says Tom Hill, the National Trust's trees and woodlands specialist. "There's been no intervention at all, and it's now a thriving woodland in terms of its diversity."

- b) "Veteran trees have decay and growth happening at the same time. One of the biggest attitudes that changed was the process of decay being seen as an integrated part of life not just something dirty or rotten."
- c) "Storms mix things up, they allow light to get in, which is a vital factor. Toys Hill is like a mosaic of different habitats and

light and shade, and it has a very diverse structure. That's exactly what you want if you're seeking to maintain healthy woodland. Destruction is very important, and nature is self-destructive and selfhealing at the same time."

https://www.theguardian.com/environment/20 17/oct/15/british-woodlands-30-years-aftergreat-storm

4.5. Artistic interpretation

4.5.1. "Vertimus" and "Se planter", of Bonneval Karine (FR)

(Tree photographed by Eric Badel, INRA PIAF; composition, layout and color by Karine Bonneval



Figure 9. Left: Vertimus. Instead of opposing the forces of nature, why not indulge their natural evolutionary tendency, inserting us into the mechanism as all other living beings do with innate mastery? Considering the soil as source of life. Right: Se planter, Plant yourself.

4.5.2. "L'urlo di Vaia", with the permission of the authors Vera Bonaventura and Roberto Mainardi

Inside Malga Costa (alpine hut for cows) it will be possible to relive, condensed in 5 minutes, what the populations and trees of Trentino have lived in 5 hours between 28 and 29 October 2018. "We probed the various forms of art we could use ... and we found ourselves with only a sound in our hands ... which, from interviews with people who lived Vaia, was an element tragically imprinted in our memory". A glimpse of this sound, from youtube: <u>https://www.youtube.com/watch?v=SFGWU7gjQ48</u>

4.6. Would you protect and enter the average air temperature of planet Earth (mean surface air temperature = 15 ± 2 °C) in the UNESCO WORLD HERITAGE LITST?

Dear Reader,

To organize a first worldwide cell-phone referendum and to put the planet Earth's air mean temperature on the UNESCO list of World Heritage Sites might correspond to the first conscious and democratically determined step in the Anthropocene (Fig. 10). Do you feel like signing it?

https://secure.avaaz.org/it/petition/Toshiro_Muto_Tokyo_Organising_Committee_of_the_Olympic_Games_2020_As_planet_Earth_citizens_will_you_stop_the_climate_fro/ .




Figure 10. The figure illustrates the evolution of biodiversity on our planet. It develops between the molecular world of the organic substance in the soil and the nearest galaxy clusters. The orange background corresponds to the threat of an average rising air temperature. In the middle, the "Pioneer plaque" launched in 1972 by NASA in the space to indicate our position in the universe to other extraterrestrial living beings.

Supplemental Material

Table 1S. European soil regions and subregion (EDGI, 2016), altitude, soil references (IUSS Working Group WRB, 2015; Soil Survey Staff, 2015) and humus systems (Zanella et al., 2018e) examples. From (Agenzia Regionale per la Prevenzione e Protezione Ambientale del Veneto, 2015), synthetic overview extracted by Augusto Zanella.

Soil region	Soil subregion	Soil subregion description	Altitude (m)	Examples of common soils	Soil diagnostic horizons	Humus system (diagnostic horizons)
37.1	MA1	Soils formed from moderately competent silicatic lithotypes. They are located on high slopes and at the top of the main mountain ranges, at medium energy of the relief, with common coverings of glacial and slope deposits.	1900-2500	Moderately deep, stony soils, with moderate profile differentiation and locally with moderate translocation of aluminum and iron sesquioxides in depth (Dystric Cambisols - Dystrudepts) and moderately deep, stony soils, with high profile differentiation, with deep sesquioxide and organic substance translocation (Entic Podzols - Humicryods)	A(AE}-Bs-CO; A-Bhs-Bs-BC C	Moder (OL, zoOF, zoOH or szoOH, sgA or Mor (OL, nozOF or szoOH, msA or sgA or absence of A horizon)
	MB1	Soils formed from moderately competent silicatic lithotypes. They are located on medium and low slopes of main mountain ranges and secondary chains, at medium energy of the relief, with extensive coverage of glacial and slope deposits	1000-1900	Moderately deep, story soils, with moderate profile differentiation and moderate translocation of aluminum sesquioxides and deep iron (Dystric Cambisols - Dystrudepts)	AE-Bs-BC-C	Moder (OL, 200F, 200H, miA)
34.3	DA1	Soils formed from very competent carbonate lithotypes. They are located on high slopes and at the top of the main mountain ranges, high-energy relief, with common coverings of glacial and slope deposits.	1700-2800	Thin, very stony soils with low profile differentiation and accumulation of organic matter on the surface (Rendzic Leptosols - Cryrendolls)	OA-AC-C	Tangel (OL, 200F, 200H or s200H, me/ or absence of A)
	DA2	Soils formed from moderately competent silicatic lithotypes. They are located on high slopes and at the top of the main mountain ranges, at medium energy of the relief, with common coverings of glacial and slope deposits	1600-2500	Moderately deep, story soils with high profile differentiation, with deep sesquioxide and organic substance translocation (Entic Podzols - Typic Humicryods) and moderately deep, story soils, with moderate profile differentiation, with moderate translocation of aluminum and iron sesquioxides (Dystric Cambisols - Spodic Dystrudepts)	OA-Bhs-Bs-BC-C; OA-Bhs- Bs-BC-C	Mor (OL, nozOF or szoOH, msA or sgA or absence of A horizon) or Moder (OL zoOF, zoOH, miA)
	DA3	Soils formed from moderately competent carbonate lithotypes. They are located on high slopes and at the top of the main mountain ranges, at medium energy of the relief, with common coverings of glacial and slope deposits.	1700-2500	Thin, very story soils, with low profile differentiation, on steep and / or eroded surfaces (Rendzic Leptosols - Cryrendolls) and moderately deep, story soils, with high profile differentiation, with leaching of days on stable surfaces (Skeletic Luvisols - Inceptic Hapludalfs).	OA-AC-C; A-E-Bt-BC-C	Tangel (OL, zoOF, zoOH or szoOH, me/ or absence of A) or Amphi (OL, zoOF, zoOH, meA or maA)
	D81-2	Soils formed from very competent carbonate lithotypes. They are located on medium and low slopes of main mountain ranges and secondary chains, high-energy relief, with extensive coverage of glacial and slope deposits.	500-2100	Thin, very stony soils with low profile differentiation (Rendzic Phaeozerns - Typic Haprendolfs).	A-{AC}-C	Mull (OL, zoOF, maA) or Amphi (OL, zoOF, zoOH, meA or maA}
	D83	Soils formed from moderately competent silicatic lithotypes. They are located on medium and low slopes of main mountain ranges and secondary chains, at medium energy of the relief, with extensive coverage of glacial and slope deposits.	1000-2000	Moderately deep, stony soils, with moderate profile differentiation and moderate translocation of aluminum sesquioxides and deep iron (Dystric Cambisols- Spodic Dystrudepts).	AE-Bs-BC-C	Mull (OL, zoOF, maA) or Moder (OL, zoOF, zoOH, miA}
	D84	Soils formed from moderately competent carbonate lithotypes. They are located on steep surfaces and / or subject to erosive phenomena, of medium and low slopes of main mountain ranges and secondary chains, at medium energy of the relief, with extensive coverage of glacial and slope deposits	400-2300	Deep, stony soils with high profile differentiation, with deep clay accumulation (Skeleti-Cutaric Luvisols Inceptic Hapludalfs) and moderately deep, stony soils with moderate profile differentiation (Haplic Cambisols -Typic Udorthents)	A-E-B1-BC-C; (OA)-A-Bw- BC-C	Mull (OL, zoOF, maA) or Amphi (OL, zoOF, zoOH, meA or maA)

DB5-6	Soils formed from competent carbonate lithotypes. They are located on stable surfaces of medium and low slopes of main mountain ranges and secondary chains, at medium energy of the relief and with extensive coverage of glacial and slope deposits	400-2000	Soils from moderately deep to deep, stony, with high profile differentiation, with accumulation of clay in depth (Cutanic Luvisols - Typic Hapludalfs), or with moderate profile differentiation with evident hydromorphy (Endogleyic Cambisols - Aquic Eutrudepts)	A-{BE}-Bt-C; A-Bw-{BCg}- Cg	Mull (OL, zoOF, maA)
SA1-2-3-4	Soils on surfaces from sub-floors to undulating and slopes, in hard limestone, locally affected by karst phenomena	600-1800	Moderately deep soils, on rock, with high profile differentiation, with deep clay accumulation (Leptic Luxisols – Inceptic Hapludalfs) on wooded surfaces and thin soils, on rock, with moderate profile differentiation, with accumulation of organic substance on the surface (Leptic Cambisols - Typic Eutrudept); Soils on weakly concave surfaces affected by colluvial and alluvial troughs.	A-Bt-R; A-Bw-BC-R; A- (EB)-Bt	Mull {OL, zoOF, maA} or Amphi {OL, zoOF, zoOH, meA or maA}
			Deep, stony soils with high profile differentiation and deep day accumulation (Luvic Phaeozems - Typic Argiudolls)		
SD1	Soils on high-slope slopes formed by hard limestone with abundant debris deposits on the foot and in the watersheds.	300-1400	Thin soils, on rock, with low profile differentiation, with accumulation of organic substance on the surface (Epileptic Phaeozems - Lithic Hapludolls)	QA-A-R	Amphi (OL, zoOF, zoOH, meA or maA)
SD2	Soils on slopes and on narrow ridges developed on marly limestone with medium-high slopes and dense drainage network.	300-1700	Thin soils, on rock, with low profile differentiation, with accumulation of organic substance on the surface, partial decarbonation (Endoleptic Phaeozems - Entic Hapludolls) on very steep eroded slopes and moderately deep soils, on rock, with high profile differentiation, with clay accumulation in depth (Cutanic Luvisols - Typic Hapludalfs), in stable situations	A-AC{AB}-{Bw}/R; A-Bt-BC C	Amphi {OL, zoOF, zoOH, meA or maA} or Mull {OL, zoOF, maA}
SI1	Soils on valley incisions in dolomite with predominantly steep slopes.		Thin soils, on rock, with moderate profile differentiation, with accumulation of organic substance on the surface (Haplic Cambisols - Inceptic Haprendolls)	A-Bw-{BC}-C	Mull (OL, zoOF, maA)
Si2	Suoli his incision vallive and steep in rough limestones, with versatile moderately dirupati the strong pendency	200-2000	Very thin soils, on rock, with low profile differentiation, with accumulation of organic substance on the surface (Rendzic Phaeozems - Entic Hapludolls) on steep slopes, and moderately deep soils, very stony, with moderate profile differentiation, with accumulation of organic substance on the surface (Haplic Cambisols - Inceptic Haprendolls) on scree slopes	A-AB{Bw}-R; A-Bw-{BC}-C	Amphi (OL, zoOF, zoOH, meA or maA) or Mull (OL, zoOF, maA)
 \$I3	Soils on valley indisions, escarpments, small basins in marly limestone (Biancone) and subordinately to marls with regular rounded slopes with strong slope.	300-1300	Thin soils, on rock, with low profile differentiation, with accumulation of organic substance on the surface, partial decarbonation (Epileptic Phaeozems - Lithic Hapludolls) on very steep eroded slopes and moderately deep soils, on rock, with high profile differentiation, with clay accumulation in depth (Cutanic Alisols - Ultic Hapludalfs) in stable situations	A-R; A-EB-Bt	Amphi (OL, zoOF, zoOH, meA or maA) or Mull (OL, zoOF, maA)

Softwood	Quantity (million m ³)	<i>Price</i> (\$/ <i>m</i> ³)		
New Zealand	17.29	141		
Russian	7.95	117		
The United States	5.03	166		
Australia	4.13	126		
Canada	2.53	184		
Japan	0.92	134		
Uruguay	2.09	124		
Others	1.64	-		
Total	41.6	139		

 Table 2S. China imported softwood logs quantity and price in 2018 (Zhu, 2019)

References

- Agenzia Regionale per la Prevenzione e Protezione Ambientale del Veneto, 2015. Legenda della Carta dei Suoli del Veneto in Scala 1: 250,000. Versione 2015. Regione Veneto.
- Akselsson, C., Westling, O., Örlander, G., 2004. Regional mapping of nitrogen leaching from clearcuts in southern Sweden. Forest Ecology and Management 202, 235–243. doi:10.1016/j.foreco.2004.07.025
- Alessio Leck, M., Parker, V.T., Simpson, R.L., 1989. Ecology of soil seed banks. Elsevier. doi:10.1016/B978-0-12-440405-2.X5001-5
- Andersson, E., Keskitalo, E.C.H., Bergstén, S., 2018. In the eye of the storm: adaptation logics of forest owners in management and planning in Swedish areas. Scandinavian Journal of Forest Research 33, 800–808. doi:10.1080/02827581.2018.1494305
- Andreetta, A., Cecchini, G., Marchetto, A., Carnicelli, S., 2019. Soil-atmosphere interface: the impact of depositions on forest soils in Italy. Geophysical Research Abstracts 21.
- Arts, B., Behagel, J., van Bommel, S., de Koning, J., Turnhout, E. (Eds.), 2013. Forest and Nature Governance, Forest and Nature Governance. A Practice Based Approach, World Forests. Springer Netherlands, Dordrecht. doi:10.1007/978-94-007-5113-2
- Asselineau, A., Donenech, G., 2013. De l'arbre au sol, les Bois Raméaux Fragmentés. ROUERGUE edition.
- Attenborough, D., 1995. The Private Life of Plants, 1st editio. ed. Princeton University Press.
- BAFU, 2008. Sturmschaden-Handbuch. Vollzugshilfe für die Bewältigung von Sturmschadenereignissen von nationaler Bedeutung im Wald. Umwelt-Vollzug Nr. 0801., 3a ed. Umwelt-Vollzug Bundesamt für Umwelt BAFU, Bern.
- Balogh-Brunstad, Z., Keller, C.K., Bormann, B.T., O'Brien, R., Wang, D., Hawley, G., 2008. Chemical weathering and chemical denudation dynamics through ecosystem

development and disturbance. Global Biogeochemical Cycles 22, n/a-n/a. doi:10.1029/2007GB002957

- Baran, J., Bodziarczyk, J., Pielech, R., 2018. Effect of forest management on species composition in ravine forests (Poster). doi:10.13140/RG.2.2.24984.70408
- Barančíková, G., Jarzykiewicz, M., Gömöryová, E., Tobiašová, E., Litavec, T., 2018. Changes in forest soil organic matter quality affected by windstorm and wildfire. Journal of Soils and Sediments 18, 2738–2747. doi:10.1007/s11368-018-1942-2
- Barcikowska, M.J., Weaver, S.J., Feser, F., Russo, S., Schenk, F., Stone, D.A., Wehner, M.F., Zahn, M., 2018. Euro-Atlantic winter storminess and precipitation extremes under 1.5 °C vs. 2 °C warming scenarios. Earth System Dynamics 9, 679–699. doi:10.5194/esd-9-679-2018
- Battany, M.C., Grismer, M.E., 2000. Rainfall runoff and erosion in Napa Valley vineyards: effects of slope, cover and surface roughness. Hydrological Processes 14, 1289–1304. doi:10.1002/(SICI)1099-1085(200005)14:7<1289::AID-HYP43>3.0.CO;2-R
- Berg, B., McClaugherty, C., 2014. Plant Litter. Springer Berlin Heidelberg, Berlin, Heidelberg. doi:10.1007/978-3-642-38821-7
- Berger, T.W., Sun, B., Glatzel, G., 2004a. Soil seed banks of pure spruce (Picea abies) and adjacent mixed species stands. Plant and Soil 264, 53–67. doi:10.1023/B:PLSO.0000047753.36424.41
- Berger, T.W., Sun, B., Glatzel, G., 2004b. Soil seed banks of pure spruce (Picea abies) and adjacent mixed species stands. Plant and Soil 264, 53–67. doi:10.1023/B:PLSO.0000047753.36424.41
- Berhongaray, G., Ceulemans, R., 2014. Soil organic carbon balance in a bio-energy plantation (POPFULL), in: Communications in Agricultural and Applied Biological Sciences.
- Bischetti, G.B., Chiaradia, E.A., Epis, T., Morlotti, E., 2009. Root cohesion of forest species in the Italian Alps. Plant and Soil 324, 71–89. doi:10.1007/s11104-009-9941-0

- Bonifacio, E., D'Amico, M., Catoni, M., Stanchi, S., 2018. Humus forms as a synthetic parameter for ecological investigations. Some examples in the Ligurian Alps (North– Western Italy). Applied Soil Ecology 123, 568–571. doi:10.1016/j.apsoil.2017.04.008
- Bonifacio, E., Falsone, G., Catoni, M., 2013. Influence of serpentine abundance on the vertical distribution of available elements in soils. Plant and Soil 368, 493–506. doi:10.1007/s11104-012-1530-y
- Bormann, F.H., Likens, G., 2012. Pattern and Process in a Forested Ecosystem: Disturbance, Development and the Steady State Based on the Hubbard Brook Ecosystem Study. Springer New York.
- Bottalico, F., Nocentini, S., Travaglini, D., 2016. Linee guida per la ricostituzione del potenziale forestale nelle aree danneggiate dal vento: il caso dei boschi della Toscana. L'italia Forestale e Montana 227–238. doi:10.4129/ifm.2016.4.04
- Bütler, R., Patty, L., Le Bayon, R.-C., Guenat, C., Schlaepfer, R., 2007. Log decay of Picea abies in the Swiss Jura Mountains of central Europe. Forest Ecology and Management 242, 791–799. doi:10.1016/j.foreco.2007.02.017
- Cambi, M., Certini, G., Neri, F., Marchi, E., 2015. The impact of heavy traffic on forest soils: A review. Forest Ecology and Management 338, 124–138. doi:10.1016/j.foreco.2014.11.022
- Canadian Instituite of Forestry, 2019. MICHAEL'S BLOG [WWW Document]. The Forestry Chornicle. URL https://www.cififc.org/2018/09/michaels-blog-2/ (accessed 6.11.19).
- Cat Berro, D., Acordon, V., Claudio, C., 2018. 2018. 27-30 ottobre 2018: scirocco eccezionale, mareggiate e alluvioni in Italia con la tempesta "Vaia" [WWW Document]. NimboWeb. URL http://www.nimbus.it/eventi/2018/181031Te mpestaVaia.htm (accessed 1.19.19).
- Čerevková, A., Renčo, M., 2009. Soil nematode community changes associated with windfall and wildfire in forest soil at the High Tatras National Park, Slovak Republic. Helminthologia 46, 123–130.

doi:10.2478/s11687-009-0024-9

- Chirici, G., Bottalico, F., Giannetti, F., Del Perugia, B., Travaglini, D., Nocentini, S., Kutchartt, E., Marchi, E., Foderi, C., Fioravanti, M., Fattorini, L., Bottai, L., McRoberts, R.E., Næsset, E., Corona, P., Gozzini. *B*., 2018. Assessing forest windthrow damage using single-date, postevent airborne laser scanning data. Forestry: An International Journal of Forest Research 91. 27-37. doi:10.1093/forestry/cpx029
- Chirici, G., Giannetti, F., Travaglini, D., Nocentini, S., Francini, S., D'Amico, G., Calvo, E., Fasolini, D., Broll, M., Maistrelli, Tonner, J., Pietrogiovanna, F., М.. Oberlechner, K., Andriolo, A., Comino, R., Faidiga, A., Pasutto, I., Carraro, G., Zen, S., Contarin, F., Alfonsi, L., Wolynski, A., Zanin, M., Gagliano, C., Tonolli, S., Zoanetti, R., Tonetti, R., Cavalli, R., Lingua, E., Pirotti, F., Grigolato, S., Bellingeri, D., Zini, E., Gianelle, D., Dalponte, M., Pompei, E., Stefani, A., Motta, R., Morresi, D., Garbarino, M., Alberti, G., Valdevit, F., Tomelleri, E., Torresani, M., Tonon, G., Marchi, M., Corona, P., Marchetti, M., 2019. Forest damage inventory after the "Vaia" storm in Italy. Forest@ - Rivista Di Selvicoltura Ed Ecologia Forestale 16, 3–9. doi:10.3832/efor3070-016
- Cislaghi, A., Vergani, C., Chiaradia, E.A., Bischetti, G.B., 2019. A Probabilistic 3-D Slope Stability Analysis for Forest Management. pp. 11–21. doi:10.1007/978-3-319-89671-7_2
- Clauser, F., 2018. Per il benessere delle generazioni future? L'Italia Forestale e Montana 73, 215–218.
- Couture, M., Fortin, J.-A., Dapré, Y., 1983. Oidiodendron griseum(Robak): an endophyte of ericoid mycorrhizas in Vaccinium spp. New Physiologist 95, 375– 380.
- Culliney, T., 2013. Role of Arthropods in Maintaining Soil Fertility. Agriculture 3, 629–659. doi:10.3390/agriculture3040629
- Diaci, J., Rozenbergar, D., Fidej, G., Nagel, T.A., 2017. Challenges for Uneven-Aged Silviculture in Restoration of Post-

Disturbance Forests in Central Europe: A Synthesis. Forests 8, 378. doi:10.3390/f8100378

- Directorate-General of the State Forests, 2017. Forest in Poland 2017, The State Forest Information Centre. THE STATE FORESTS INFORMATION CENTRE, Warsaw.
- Ebner, G., 2018. AUSTRIA, ITALY More clarity on the consequences of Vaia Article by Gerd Ebner (translated by Eva Guzely). The removal of damaged trees is already well under way, Southern Tirol and Veneto deliver wood [WWW Document]. Timber-Online.Net. URL https://www.timberonline.net/rundholz/2019/02/more-clarityon-the-consequences-of-vaia.html (accessed 6.10.19).
- EDGI, 2016. EuroGeoSurvey. European Geoscience for Society [WWW Document]. The Geological Survey Organisation of Europe. URL http://www.europegeology.eu/soil/soil-map/soil-regions/ (accessed 7.15.19).
- Faccoli, M., Bernardinelli, I., 2014. Composition and Elevation of Spruce Forests Affect Susceptibility to Bark Beetle Attacks: Implications for Forest Management. Forests 5, 88–102. doi:10.3390/f5010088
- Falsone, G., Celi, L., Caimi, A., Simonov, G., Bonifacio, E., 2012. The effect of clear cutting on podzolisation and soil carbon dynamics in boreal forests (Middle Taiga zone, Russia). Geoderma 177–178, 27–38. doi:10.1016/j.geoderma.2012.01.036
- Fehr, E., Fischbacher, U., 2003. Nature of Human Altruism, The. Nature 425, 785–791. doi:10.1038/nature02043
- Finér, L., Jurgensen, M., Palviainen, M., Piirainen, S., Page-Dumroese, D., 2016. Does clear-cut harvesting accelerate initial wood decomposition? A five-year study with standard wood material. Forest Ecology and Management 372, 10–18. doi:10.1016/j.foreco.2016.03.060
- Fischer, A., Lindner, M., Abs, C., Lasch, P., 2002. Vegetation dynamics in central european forest ecosystems (near-natural as well as managed) after storm events. Folia Geobotanica 37, 17–32. doi:10.1007/BF02803188

- Fukasawa, Y., 2012. Effects of wood decomposer fungi on tree seedling establishment on coarse woody debris. Forest Ecology and Management 266, 232–238. doi:10.1016/j.foreco.2011.11.027
- Gardiner, B., Schuck, A., Schelhaas, M.-J., Orazio, C., Blennow, K., Nicoll, B., 2013. Living with storm damage to forests. What Science Can Tell Us 3, European F. ed. Joensuu, Finland.
- Génot, J.-C., Poirot, J., Vallauri, D., Garrigue, J., Magdalou, J.-A., 2011. Naturalité. La Lettre Des Forêts Sauvages 10.
- Gensac, P., 1989. Régénération de l'épicéa sur les terrassements des pistes de ski. Bulletin de La Société Botanique de France. Lettres Botaniques 136, 327–334. doi:10.1080/01811797.1989.10824857
- Giannini, R., Susmel, L., 2006. Foreste, boschi, arboricoltura da legno. Forest@ 3, 454– 487.
- Gleick, J., 1988. Chaos, Making a New Science. American Journal of Physics. doi:10.1119/1.15345
- Gobat, J.-M., Guenat, C., 2019. Sols et paysages -Types de sols, fonctions et usages en Europe moyenne, 1st editio. ed. PPUR - Collection: Science et ingénierie de l'environnement.
- Gobin, A., Jones, R., Kirkby, M., Campling, P., Govers, G., Kosmas, C., Gentile, A.R., 2004. Indicators for pan-European assessment and monitoring of soil erosion by water. Environmental Science & Policy 7, 25–38. doi:10.1016/j.envsci.2003.09.004
- Gonzalez, P., Neilson, R.P., Lenihan, J.M., Drapek, R.J., 2010. Global patterns in the vulnerability of ecosystems to vegetation shifts due to climate change. Global Ecology and Biogeography 19, 755–768. doi:10.1111/j.1466-8238.2010.00558.x
- Guerra, A.J.T., Fullen, M.A., Jorge, M. do C.O., Bezerra, J.F.R., Shokr, M.S., 2017. Slope Processes, Mass Movement and Soil Erosion: A Review. Pedosphere 27, 27–41. doi:10.1016/S1002-0160(17)60294-7
- Gundersen, P., Schmidt, I.K., Raulund-Rasmussen, K., 2006. Leaching of nitrate from temperate forests – effects of air

pollution and forest management. Environmental Reviews 14, 1–57. doi:10.1139/a05-015

- Guo, X., 2016. Natural regeneration on coarse woody debris. University of British Columbia. Open Collection. UBC Undergraduate Research FRST, 1–22. doi:10.14288/1.0075522
- Heilmann-Clausen, J., 2001. A gradient analysis of communities of macrofungi and slime moulds on decaying beech logs. Mycological Research 105, 575–596. doi:10.1017/S0953756201003665
- Hellsten, S., Stadmark, J., Pihl Karlsson, G., Karlsson, P.E., Akselsson, C., 2015. Increased concentrations of nitrate in forest soil water after windthrow in southern Sweden. Forest Ecology and Management 356, 234–242. doi:10.1016/j.foreco.2015.07.009
- Holvoet, B., Muys, B., 2004. Sustainable forest management worldwide: a comparative assessment of standards. International Forestry Review 6, 99–122. doi:10.1505/ifor.6.2.99.38388
- Ilisson, T., Köster, K., Vodde, F., Jõgiste, K., 2007. Regeneration development 4–5 years after a storm in Norway spruce dominated forests, Estonia. Forest Ecology and Management 250, 17–24. doi:10.1016/j.foreco.2007.03.022
- Indermühle, M., Raetz, P., Volz, R., 2005. LOTHAR - Ursächliche Zusammenhänge und Risikoentwicklung. Synthese des Teilprogramms 6., Umwelt-Materialien. Bern.
- IPCC, 2014. Climate Change 2014: impacts, adaptation and vulnerability. Part A: global and sectoral aspects. Working Group II. Contribution to the Fifth Assessment Report of the Intergovernmental Panel on Climate Change. New York (NY): Cambridge University Press.
- IUSS Working Group WRB, 2015. World Reference Base for Soil Resources 2014, update 2015 International soil classification system for naming soils and creating legends for soil maps., World Soil Resources Reports No. 106. Food and Agriculture Organization of the United Nations, Rome, Italy.

doi:10.1017/S0014479706394902

- Jane, G.T., 1986. Wind damage as an ecological process in mountain beech forests of Canterbury, New Zealand. New Zealand Journal of Ecology 25–39.
- Janssens, I.A., Luyssaert, S., 2009. Nitrogen's carbon bonus. Nature Geoscience 2, 318– 319. doi:10.1038/ngeo505
- Jastrow, J.D., Amonette, J.E., Bailey, V.L., 2007. Mechanisms controlling soil carbon turnover and their potential application for enhancing carbon sequestration. Climatic Change 80, 5–23. doi:10.1007/s10584-006-9178-3
- Jauk, G., 2019. Log wood imports at 60 million sm³ (adapted for holzkurier.com; translated by Eva Guzely) [WWW Document]. Timber-Online.Net. URL https://www.timberonline.net/rundholz/2019/02/log-woodimports-at-60-million-sm-.html (accessed 6.10.19).
- Jobbágy, E.G., Jackson, R.B., 2001. The distribution of soil nutrients with depth: Global patterns and the imprint of plants. Biogeochemistry 53, 51–57. doi:10.1023/A:1010760720215
- Kauppi, P., Hanewinkel, M., Lundmark, T., Nabuurs, G., Peltola, H., Trasobares, A., Hetemäki, L., 2018. Climate Smart Forestry in Europe. European Forest Institute.
- Keenan, R.J., 2015. Climate change impacts and adaptation in forest management: a review. Annals of Forest Science 72, 145–167. doi:10.1007/s13595-014-0446-5
- Kingsland, S., 2015. Alfred J. Lotka and the origins of theoretical population ecology. Proceedings of the National Academy of Sciences 112, 9493–9495. doi:10.1073/pnas.1512317112
- Kreutzweiser, D.P., Hazlett, P.W., Gunn, J.M., 2008. Logging impacts on the biogeochemistry of boreal forest soils and nutrient export to aquatic systems: A review. Environmental Reviews 16, 157–179. doi:10.1139/A08-006
- Kuuluvainen, T., 1994. Gap disturbance, ground microtopography, and the regeneration dynamics of boreal coniferous forests in

Finland: a review. Annales Zoologici Fennici 31, 35–51. doi:Gap disturbance, ground microtopography, and the regeneration dynamics of boreal coniferous forests in Finland: a review

- Lambert, E.-A., Peterle, E., Tisserand, J.-C., 2019. Pretrial Settlement and Coercion: An Experiment. International Review of Law and Economics. doi:10.1016/j.irle.2019.06.002
- Landmann, G., Achat, D., Augusto, L., Bigot, M., Bouget, C., Boulanger, V., Cabral, A.-S., Cacot, E., Deleuze, C., Gibaud, G., Nivet, C., Pousse, N., Richter, C., Saint-André, L., Thivolle Cazat, A., Zeller, B., 2015. Projet RÉSOBIO. Gestion des rémanents forestiers : préservation des sols et de la biodiversité. Synthèse de l'étude RÉSOBIO Angers : ADEME, Paris : Ministère de l'agriculture, de l'agroalimentaire et de la forêt - GIP Ecofor.
- Landmann, G., Augusto, L., Cabral, A.-S., Saint-André, L., 2014. Sylvicultural Itineraries and Sustainability of Soil. Report of the workshop 1. Rev. For. Fr. LXVI – hors série 2014.
- Landmann, G., Gosselin, F., Bonhême, I., 2009. Utilisation de la biomasse forestière, biodiversité et ressources naturelles : synthèse et pistes d'approfondissement: chap 16. Bio2 - Biomasse et Biodiversité Forestière - Augmentation de l'utilisation de la biomasse forestière: implications pour l.
- Legout, A., Nys, C., Picard, J.-F., Turpault, M.-P., Dambrine, E., 2009. Effects of storm Lothar (1999) on the chemical composition of soil solutions and on herbaceous cover, humus and soils (Fougères, France). Forest Ecology and Management 257, 800–811. doi:10.1016/j.foreco.2008.10.012
- Liang, C., Schimel, J.P., Jastrow, J.D., 2017. The importance of anabolism in microbial control over soil carbon storage. Nature Microbiology. doi:10.1038/nmicrobiol.2017.105
- Linser, S., Wolfslehner, B., Bridge, S., Gritten, D., Johnson, S., Payn, T., Prins, K., Raši, R., Robertson, G., 2018. 25 Years of Criteria and Indicators for Sustainable Forest Management: How Intergovernmental

C&I Processes Have Made a Difference. Forests 9, 578. doi:10.3390/f9090578

- Lorenz, E.N., 1963. Deterministic Nonperiodic Flow. Journal of the Atmospheric Sciences 20, 130–141. doi:10.1175/1520-0469(1963)020<0130:DNF>2.0.CO;2
- Lovelock, J.E., Margulis, L., 1974. Atmospheric homeostasis by and for the biosphere: the gaia hypothesis. Tellus 26, 2–10. doi:10.1111/j.2153-3490.1974.tb01946.x
- Machar, I., Simon, J., Rejsek, K., Pechanec, V., Brus, J., Kilianova, H., 2016. Assessment of Forest Management in Protected Areas Based on Multidisciplinary Research. Forests 7, 285. doi:10.3390/f7110285
- Machrafi, Y., Prévost, D., Beauchamp, C.J., 2006. Toxicity of Phenolic Compounds Extracted from Bark Residues of Different Ages. Journal of Chemical Ecology 32, 2595– 2615. doi:10.1007/s10886-006-9157-1
- Magnússon, R.Í., Tietema, A., Cornelissen, J.H.C., Hefting, M.M., Kalbitz, K., 2016. Tamm Review: Sequestration of carbon from coarse woody debris in forest soils. Forest Ecology and Management 377, 1–15. doi:10.1016/j.foreco.2016.06.033
- Mandelbrot, B. B., 1983. The fractal geometry of nature /Revised and enlarged edition/. New York.
- Martiník, A., Dobrovolný, L., Hurt, V., 2014. Comparison of different forest regeneration methods after windthrow. Journal of Forest Science 60, 190–197. doi:10.17221/66/2013-JFS
- McFee, W.W., Stone, E.L., 1966. The Persistence of Decaying Wood in the Humus Layers of Northern Forests1. Soil Science Society of America Journal 30, 513. doi:10.2136/sssaj1966.03615995003000040 032x
- McNulty, S.G., 2002. Hurricane impacts on US forest carbon sequestration. Environmental Pollution 116, S17–S24. doi:10.1016/S0269-7491(01)00242-1
- Merzari, M., Amicarelli, A., Lucchi, S., 2018. Devastazione forestale sulle Alpi – Analisi metereologica e aspetti forestali. Reportage

- 12 Novembre 2018. [WWW Document]. Meteo4. URL http://www.meteo4.com/mt/index.php (accessed 1.19.19).

- Moroni, M.T., Hagemann, U., Beilman, D.W., 2010. Dead Wood is Buried and Preserved in a Labrador Boreal Forest. Ecosystems 13, 452-458. doi:10.1007/s10021-010-9331-8
- Motta, R., 2018. The balance of nature does not exist (and has never existed!). Forest@ -Rivista Di Selvicoltura Ed Ecologia Forestale 15, 56-58. doi:10.3832/efor2839-015
- Motta, R., Ascoli, D., Corona, P., Marchetti, M., Vacchiano, G., 2018. Silviculture and wind damages. The storm "Vaia." Forest@ -Selvicoltura Ed Ecologia Rivista Di Forestale 15, 94-98. doi:10.3832/efor2990-015
- Motta, R., Berretti, R., Lingua, E., Piussi, P., 2006. Coarse woody debris, forest structure and regeneration in the Valbona Forest Reserve, Paneveggio, Italian Alps. Forest Ecology and Management 235, 155-163. doi:10.1016/j.foreco.2006.08.007
- Motta, R., Nola, P., Piussi, P., 2002. Long-term investigations in a strict forest reserve in the eastern Italian Alps: spatio-temporal origin and development in two multi-layered subalpine stands. Journal of Ecology 90, 495–507. doi:10.1046/j.1365-2745.2002.00685.x
- Næsset, E., 1999. Decomposition rate constants of Picea abies logs in southeastern Norway. Canadian Journal of Forest Research 29, 372-381. doi:10.1139/x99-005
- Nicolis, G., Auchmuty, J.F.G., 1974. Dissipative Structures, Catastrophes, and Pattern **Bifurcation** *Formation:* Α Analysis. Proceedings of the National Academy of 2748-2751. Sciences 71. doi:10.1073/pnas.71.7.2748
- Nottale, L., 2003. Scale-relativistic cosmology. Chaos, Solitons & Fractals 16, 539-564. doi:http://dx.doi.org/10.1016/S0960-0779(02)00222-9
- Nottale, L., Schumacher, *G.*, *1998*. Scale relativity, fractal space-time and gravitational structures. Fractals and

Beyond: Complexities in the Sciences. World Scientific, London, UK 0, 149–160.

- Novaes, E., Kirst, M., Chiang, V., Winter-Sederoff, H., Sederoff, R., 2010. Lignin and Biomass: A Negative Correlation for Wood Formation and Lignin Content in Trees. PLANT PHYSIOLOGY 154, 555-561. doi:10.1104/pp.110.161281
- O'Hara, K.L., 2019. Virtual Issue on Uneven-Aged Forestry (Introduction) *[WWW* Document]. Forestry: An International Journal Forest Research. URL of https://academic.oup.com/forestry/pages/une ven aged forestry
- Orman, O., Szewczyk, J., 2015. European beech, silver fir, and Norway spruce differ in establishment, height growth, and mortality rates on coarse woody debris and forest floor—a study from a mixed beech forest in the Western Carpathians. Annals of Forest Science 72, 955-965. doi:10.1007/s13595-015-0492-7
- Ponge, J.-F., 2005. Emergent properties from organisms to ecosystems: towards a realistic approach. Biological Reviews 80, 403-411. doi:10.1017/s146479310500672x
- G., 2019. 'Wood wide web'—the Popkin, underground network of microbes that connects trees—mapped for first time. Science. doi:10.1126/science.aay0516
- Prigogine, I., Nicolis, G., Babloyantz, A., 1974. Nonequilibrium Problems in Biological Phenomena. Annals of the New York Academy of Sciences 231, 99–100. doi:10.1111/j.1749-6632.1974.tb20557.x
- Přívětivý, T., Janík, D., Unar, P., Adam, D., Král, K., Vrška, T., 2016. How do environmental conditions affect the deadwood decomposition of European beech (Fagus svlvatica L.)? Forest Ecology and Management 381. 177–187. doi:10.1016/j.foreco.2016.09.033
- Raiskila, S., 2008. The effect of lignin content and lignin modification on Norway spruce wood properties and decay resistance. Dissertationes Forestales 68. The Finnish Society of Forest Science Finnish Forest Research Institute Faculty of Agriculture and Forestry of the University of Helsinki Faculty of Forestry of the University of

Joensuu.

- Ranger, J., Loyer, S., Gelhaye, D., Pollier, B., Bonnaud, P., 2007. Effects of the clearcutting of a Douglas-fir plantation (Pseudotsuga menziesii F.) on the chemical composition of soil solutions and on the leaching of DOC and ions in drainage waters. Annals of Forest Science 64, 183– 200. doi:10.1051/forest:2006103
- Rees, M., 1994. Delayed Germination of Seeds: A Look at the Effects of Adult Longevity, the Timing of Reproduction, and Population Age/Stage Structure. American Naturalist 144, 43–64. doi:10.1086/285660
- Rogers, R.D., Schumm, S.A., 1991. The effect of sparse vegetative cover on erosion and sediment yield. Journal of Hydrology 123, 19–24. doi:10.1016/0022-1694(91)90065-P
- Rogora, M., Colombo, L., Marchetto, A., Mosello, R., Steingruber, S., 2016. Temporal and spatial patterns in the chemistry of wet deposition in Southern Alps. Atmospheric Environment 146, 44–54. doi:10.1016/j.atmosenv.2016.06.025
- Sadri, A.M., Ukkusuri, S. V., Gladwin, H., 2017. of Social Networks The Role and Information Sources on Hurricane Evacuation Making. Decision Natural 04017005. Hazards Review 18, doi:10.1061/(ASCE)NH.1527-6996.0000244
- Sarkanen, K., Ludwig, C., 1971. Lignins: Occurrence, Formation, Structure and Reactions. John Wiley and Sons, New York.
- Seidl, R., Thom, D., Kautz, M., Martin-Benito, D., Peltoniemi, M., Vacchiano, G., Wild, J., Ascoli, D., Petr, M., Honkaniemi, J., Lexer, M.J., Trotsiuk, V., Mairota, P., Svoboda, M., Fabrika, M., Nagel, T.A., Reyer, C.P.O., 2017. Forest disturbances under climate change. Nature Climate Change 7, 395–402. doi:10.1038/nclimate3303
- Selosse, M.-A., 2017. Jamais Seul Ces microbes qui construisent les plantes, les animaux et les civilisations. Actes Sud.
- Siira-Pietikäinen, A., Pietikäinen, J., Fritze, H., Haimi, J., 2001. Short-term responses of soil decomposer communities to forest management: clear felling versus alternative forest harvesting methods. Canadian

Journal of Forest Research 31, 88–99. doi:10.1139/cjfr-31-1-88

- Smolander, A., Heiskanen, J., 2007. Soil N and C transformations in two forest clear-cuts during three years after mounding and inverting. Canadian Journal of Soil Science 87, 251–258. doi:10.4141/S06-028
- Smolander, A., Levula, T., Kitunen, V., 2008. Response of litter decomposition and soil C and N transformations in a Norway spruce thinning stand to removal of logging residue. Forest Ecology and Management 256, 1080–1086. doi:10.1016/j.foreco.2008.06.008
- Sofo, A., Ciarfaglia, A., Scopa, A., Camele, I., Curci, M., Crecchio, C., Xiloyannis, C., Palese, A.M., 2014. Soil microbial diversity and activity in a Mediterranean olive orchard using sustainable agricultural practices. Soil Use and Management 30, 160–167. doi:10.1111/sum.12097
- Sofo, A., Milella, L., Tataranni, G., 2010. Effects of Trichoderma harzianum strain T-22 on the growth of two Prunus rootstocks during the rooting phase. The Journal of Horticultural Science and Biotechnology 85, 497–502. doi:10.1080/14620316.2010.11512704
- Sofo, A., Nuzzo, V., Tataranni, G., Manfra, M., De Nisco, M., Scopa, A., 2012. Berry morphology and composition in irrigated and non-irrigated grapevine (Vitis vinifera L.). Journal of Plant Physiology 169, 1023– 1031. doi:10.1016/j.jplph.2012.03.007
- Soil Survey Staff, 2015. Illustrated guide to soil taxanomy, version 2. U.S. Department of Agriculture, natural resources Conservation Service, National Soil Survey Center, Luncoln, Nebraska. doi:https://www.nrcs.usda.gov/wps/portal/nr cs/detail/soils/survey/class/taxonomy/?cid=n rcs142p2_053580
- Spears, J.D.H., Lajtha, K., 2005. The imprint of coarse woody debris on soil chemistry in the Western Oregon Cascades. Biogeochemistry 71, 163–175. doi:10.1007/s10533-005-6395-1
- Spurr, S.H., 1956. Natural Restocking of Forests Following the 1938 Hurricane in Central New England. Ecology 37, 443–451.

doi:10.2307/1930166

- Stanchi, S., Freppaz, M., Zanini, E., 2012. The influence of Alpine soil properties on shallow movement hazards, investigated through factor analysis. Natural Hazards and Earth System Sciences 12, 1845–1854. doi:10.5194/nhess-12-1845-2012
- Stanko, V., Anton, I., Borut, P., Janez, V., 2011. Effect of soil management systems on erosion and nutrition loss in vineyards on steep slope. J. Environ. Biol. 32, 289–294.
- Stokland, J.N., Siitonen, J., Jonsson, B.G., 2012. Biodiversity in Dead Wood. Cambridge University Press, Cambridge. doi:10.1017/CB09781139025843
- Strom, P.F., 1985. Effect of temperature on bacterial species diversity in thermophilic solid-waste composting. Applied and Environmental Microbiology 50, 899–905.
- Strukelj, M., Brais, S., Quideau, S.A., Angers, V.A., Kebli, H., Drapeau, P., Oh, S.-W., 2013. Chemical transformations in downed logs and snags of mixed boreal species during decomposition. Canadian Journal of Forest Research 43, 785–798. doi:10.1139/cjfr-2013-0086
- Susmel, L., 1980. Normalizzazione delle foreste Alpine: basi ecosistemiche, equilibrio, modelli colturali, produttività: con applicazione alle foreste del Trentino. Liviana, Padova, Italy.
- Szewczyk, J., Szwagrzyk, J., 1996. Tree regeneration on rotten wood and on soil in old-growth stand. Vegetatio 122, 37–46. doi:10.1007/BF00052814
- Talignani, G., 2019. Alberi venduti ai cinesi e
filiera solidale. Così si recuperano i tronchi
della tempesta di Vaia (17 maggio 2019)
[WWW Document]. URL
https://www.repubblica.it/ambiente/2019/05/
17/news/alberi_venduti_ai_cinesi_e_filiera_
solidale_cosi_si_recuperano_i_tronchi_dell
a_tempesta_di_vaia-226527680/?refresh_ce
(accessed 6.10.19).
- Tang, J.-C., Kanamori, T., Inoue, Y., Yasuta, T., Yoshida, S., Katayama, A., 2004. Changes in the microbial community structure during thermophilic composting of manure as detected by the quinone profile method.

Process Biochemistry 39, 1999–2006. doi:10.1016/j.procbio.2003.09.029

- Tatti, D., Fatton, V., Sartori, L., Gobat, J.-M., Le Bayon, R.-C., 2018. What does 'lignoform' really mean? Applied Soil Ecology 123, 632–645. doi:10.1016/j.apsoil.2017.06.037
- Taylor, B.R., Carmichael, B., 2003. Toxicity and chemistry of aspen wood leachate to aquatic life: field study. Environmental Toxicology and Chemistry 22, 2048–2056.
- Thompson, K., 2000. The Functional Ecology of Soil Seed Banks, in: Fenner, M. (Ed.), Seeds.
 The Ecology of Regeneration in Plant Communities. 2nd Edition. School of Biological Sciences University of Southampton, UK - CABI Publishing International, pp. 218–221.
- Thompson, K., Ceriani, R.M., Bakker, J.P., Bekker, R.M., 2003. RESEARCH OPINION. Are seed dormancy and persistence in soil related? Seed Science Research 97–100. doi:10.1079/SSR2003128
- Törmänen, T., Kitunen, V., Lindroos, A.-J., Heikkinen, J., Smolander, A., 2018. How do logging residues of different tree species affect soil nitrogen cycling after final felling? [WWW Document]. Luke, Natural Resources Institute Finland. URL https://ign.ku.dk/bioenergy-conf-2018/doc/P8_Tiina_Posteri_Copenhagen_2 018.pdf (accessed 6.11.19).
- Tsujino, R., Matsui, K., Yamamoto, K., Koda, R., Yumoto, T., Takada, K.-I., 2013. Degradation of Abies veitchii waveregeneration on Mt. Misen in Ohmine Mountains: effects of sika deer population. Journal of Plant Research 126, 625–634. doi:10.1007/s10265-013-0551-9
- Valinger, E., Kempe, G., Fridman, J., 2019. Impacts on forest management and forest state in southern Sweden 10 years after the storm Gudrun. Forestry: An International Journal of Forest Research. doi:10.1093/forestry/cpz005
- Valinger, E., Kempe, G., Fridman, J., 2014. Forest management and forest state in southern Sweden before and after the impact of storm Gudrun in the winter of 2005. Scandinavian Journal of Forest Research 29, 466–472.

doi:10.1080/02827581.2014.927528

- Vitousek, P.M., Gosz, J.R., Grier, C.C., Melillo, J.M., Reiners, W.A., Todd, R.L., 1979. Nitrate Losses from Disturbed Ecosystems. Science 204, 469–474. doi:10.1126/science.204.4392.469
- Volterra, Vi., 1926. Fluctuations in the Abundance of a Species considered Mathematically1. Nature 118, 558–560.
- Wandeler, H. De, 2018. Earthworm communities in relation to tree communities in European forests.
- Wesołowski, T., Zmihorski, M., 2018. Lasy po huraganach: uczmy się na błędach. WWW.FORESTBIOLOGY.ORG 1.
- Winter, M.-B., Baier, R., Ammer, C., 2015. Regeneration dynamics and resilience of unmanaged mountain forests in the Northern Limestone Alps following bark beetleinduced spruce dieback. European Journal of Forest Research 134, 949–968. doi:10.1007/s10342-015-0901-3
- Wohlleben, P., 2018. The Secret Network of Nature. The Delicate Balance of All Living Things. Penguin Random House UK, London SWIV 2SA.
- Wohlleben, P., 2016. The Hidden Life of Trees: What They Feel, How They Communicate – Discoveries from a Secret World. Greystone Books, Canada.
- Xi, W., Peet, R.K., 2011. The Complexity of Catastrophic Wind Impacts on Temperate Forests, in: Recent Hurricane Research -Climate, Dynamics, and Societal Impacts. InTech. doi:10.5772/16167
- Zanella, A., 2018. Humans, humus, and universe. Applied Soil Ecology 123, 561–567. doi:https://doi.org/10.1016/j.apsoil.2017.07. 009
- Zanella, A., Berg, B., Ponge, J.-F., Kemmers, R.H., 2018a. Humusica 1, article 2: Essential bases - Functional considerations. Applied Soil Ecology 122, 22–41. doi:10.1016/j.apsoil.2017.07.010
- Zanella, A., Katzensteiner, K., Ponge, J.-F., Jabiol, B., Sartori, G., Kolb, E., Le Bayon, R.-C., Aubert, M., Ascher-Jenull, J.,

Englisch, M., Hager, H., 2019. TerrHum: An iOS Application for Classifying Terrestrial Humipedons and Some Considerations about Soil Classification. Soil Science Society of America Journal under revi. doi:10.2136/sssaj2018.07.0279

- Zanella, A., Ponge, J.-F., Fritz, I., Pietrasiak, N., Matteodo, M., Nadporozhskaya, M., Juilleret, J., Tatti, D., Le Bayon, R.-C., Rothschild, L., Mancinelli, R., 2018b. Humusica 2, article 13: Para humus systems and forms. Applied Soil Ecology 122, 181– 199. doi:10.1016/j.apsoil.2017.09.043
- Zanella, A., Ponge, J.-F., Gobat, J.-M., Juilleret, J., Blouin, M., Aubert, M., Chertov, O., Rubio, J.L., 2018c. Humusica 1, article 1: Essential bases – Vocabulary. Applied Soil Ecology 122, 10–21. doi:10.1016/j.apsoil.2017.07.004
- Zanella, A., Ponge, J.-F., Jabiol, B., Sartori, G., Kolb, E., Gobat, J.-M., Bayon, R.-C. Le, Aubert, M., Waal, R. De, Delft, B. Van, Vacca, A., Serra, G., Chersich, *S*.. Andreetta, A., Cools, N., Englisch, M., Hager, H., Katzensteiner, K., Brêthes, A., Nicola, C. De, Testi, A., Bernier, N., Graefe, U., Juilleret, J., Banas, D., Garlato, A., Obber, S., Galvan, P., Zampedri, R., Frizzera, L., Tomasi, M., Menardi, R., Fontanella, F., Filoso, C., Dibona, R., Bolzonella, C., Pizzeghello, D., Carletti, P., Langohr, R., Cattaneo, D., Nardi, S., Nicolini, G., Viola, F., 2018d. Humusica 1, article 4: Terrestrial humus systems and forms — Specific terms and diagnostic horizons. Applied Soil Ecology 122, 56-74. doi:10.1016/j.apsoil.2017.07.005
- Zanella, A., Ponge, J.-F., Jabiol, B., Sartori, G., Kolb, E., Le Bayon, R.-C., Gobat, J.-M., Aubert, M., De Waal, R., Van Delft, B., Vacca, A., Serra, G., Chersich, *S*.. Andreettal, A., Kõlli, R., Brun, J.-J., Cools, N., Englisch, M., Hager, H., Katzensteiner, K., Brêthes, A., De Nicolas, C., Testi, A., Bernier, N., Graefe, U., Wolf, U., Juilleret, J., Garlato, A., Obber, S., Galvan, P., Zampedri, R., Frizzera, L., Tomasi, M., Banas, D., Bureau, F., Tatti, D., Salmon, S., Menardi, R., Fontanella, F., Carraro, V., Pizzeghello, D., Concheri, G., Squartini, A., Cattaneo, D., Scattolin, L., Nardi, S., Nicolini, G., Viola, F., 2018e. Humusica 1, article 5: Terrestrial humus systems and

forms - Keys of classification of humus systems and forms. Applied Soil Ecology 122, 75–86. doi:10.1016/j.apsoil.2017.06.012

- Zeeman, E.C., 1976. Catastrophe Theory. Scientific American 234, 65–83.
- Zhu, G., 2019. Changes and Problems in China's Import and Export Market of Wood and Wood Products in 2018. International Wood Industry 49, 18–22. doi:10.3969/j.issn.1671-4911.2019.01.006
- Zielonka, T., 2006. When does dead wood turn into a substrate for spruce replacement? Journal of Vegetation Science 17, 739–746. doi:10.1111/j.1654-1103.2006.tb02497.x
- Zielonka, T., Piątek, G., 2001. Norway spruce regeneration on decaying logs in subalpine forests in the Tatra National Park. Polish Botanical Journal 46, 251–260.
- Zielonka, T., Piątek, G., 2004. The Herb and Dwarf Shrubs Colonization of Decaying Logs in Subalpine Forest in the Polish Tatra Mountains. Plant Ecology 172, 63–72.