

Feedback on the installation of a borehole broadband seismometer at station BOUF, French permanent broadband network

Mickaël Bonnin, Damien Fligiel, Bertrand Manhaval, Éric Beucler, Jérôme Vergne

▶ To cite this version:

Mickaël Bonnin, Damien Fligiel, Bertrand Manhaval, Éric Beucler, Jérôme Vergne. Feedback on the installation of a borehole broadband seismometer at station BOUF, French permanent broadband network. AGU Fall Meeting 2016, Dec 2016, San Francisco, United States. , 2016. hal-02310152

HAL Id: hal-02310152 https://hal.science/hal-02310152v1

Submitted on 9 Oct 2019

HAL is a multi-disciplinary open access archive for the deposit and dissemination of scientific research documents, whether they are published or not. The documents may come from teaching and research institutions in France or abroad, or from public or private research centers. L'archive ouverte pluridisciplinaire **HAL**, est destinée au dépôt et à la diffusion de documents scientifiques de niveau recherche, publiés ou non, émanant des établissements d'enseignement et de recherche français ou étrangers, des laboratoires publics ou privés.



Feedback on the Installation of a Borehole Broadband Seismometer at Station BOUF French Permanent Broadband Network (RLBP) S11D-2494







¹ LPG, CNRS, université de Nantes, Nantes, France ² EOST, CNRS, université de Strasbourg, Strasbourg, France

Contact: mickael.bonnin@univ-nantes.fr / eric.beucler@univ-nantes.fr

I. Introduction

We present here tests we performed at a new French permanent broadband station in western France, BOUF (Fig. 1). The sensor (T120PH) is installed in a 10 m deep cased borehole and surrounded by sand (Fig. 2).

The aim of our tests is to infer the improvement of a borehole installation with respect to the temporary deployments used to validate a new site. A T120PA sensor has been installed for a month at the surface of the well in a pipe, at first without isolation and, after 4 days, with a Trillium cover and sheep wool (Fig. 2 & 3).

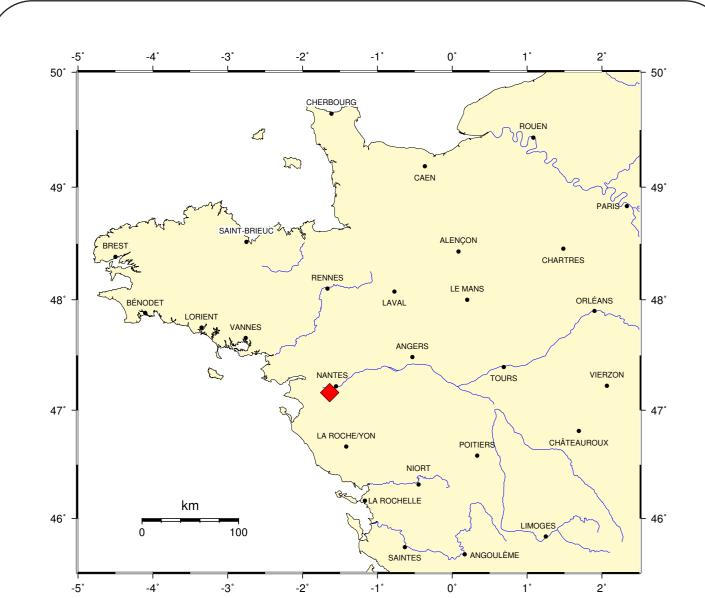
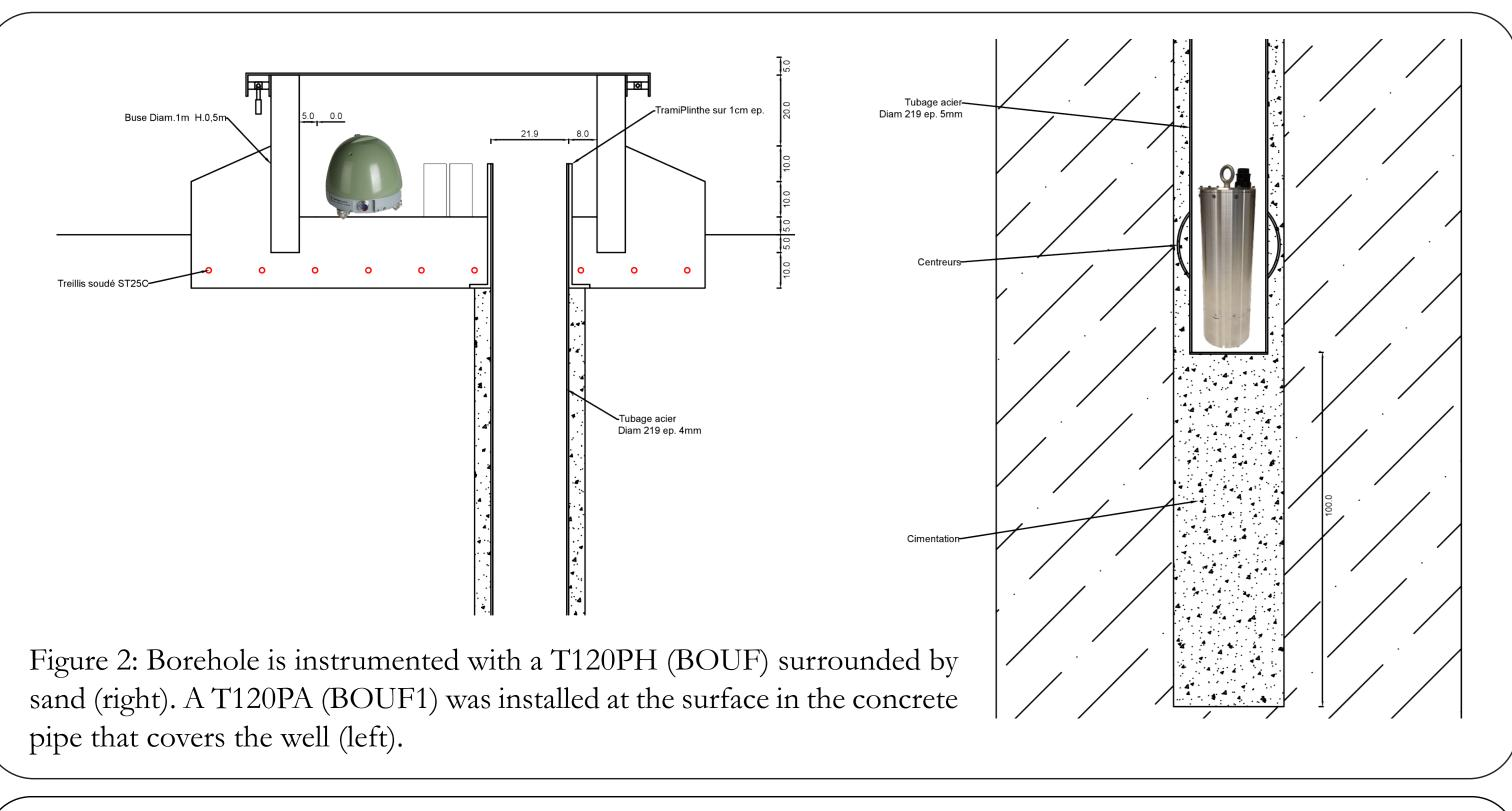


Figure 1: Location of the BOUF station in western France, at less than 10 km of Nantes. It is settled in a 10m deep cased borehole.









head (center) and of BOUF1 installation in the well head with wool (right).

Mickaël Bonnin¹, Damien Fligiel¹, Bertrand Manhaval¹, **Éric Beucler**¹ and Jérôme Vergne²

II. Noise Analysis

We compute probablilities of power spectral densities (PPSD) with a code used by the French community to check the noise level at potential sites of new RLBP stations (author J. Vergne). PPSD give an estimation of the signal quality one could expect at a given site with respect to the noise models from Peterson [USGS, 1993] (black curves on Fig. 4-6).

We show that a well installation dramatically improve the long period signal with respect to light temporary installation generally used to propect new stations. The improvement is particularly dramatic on the horizontal components (Fig. 5, no more dispersion).

The noise level at long period in the well can be as good (even better) as installations in caves or tunnels (e.g. SSB station on Fig. 6).

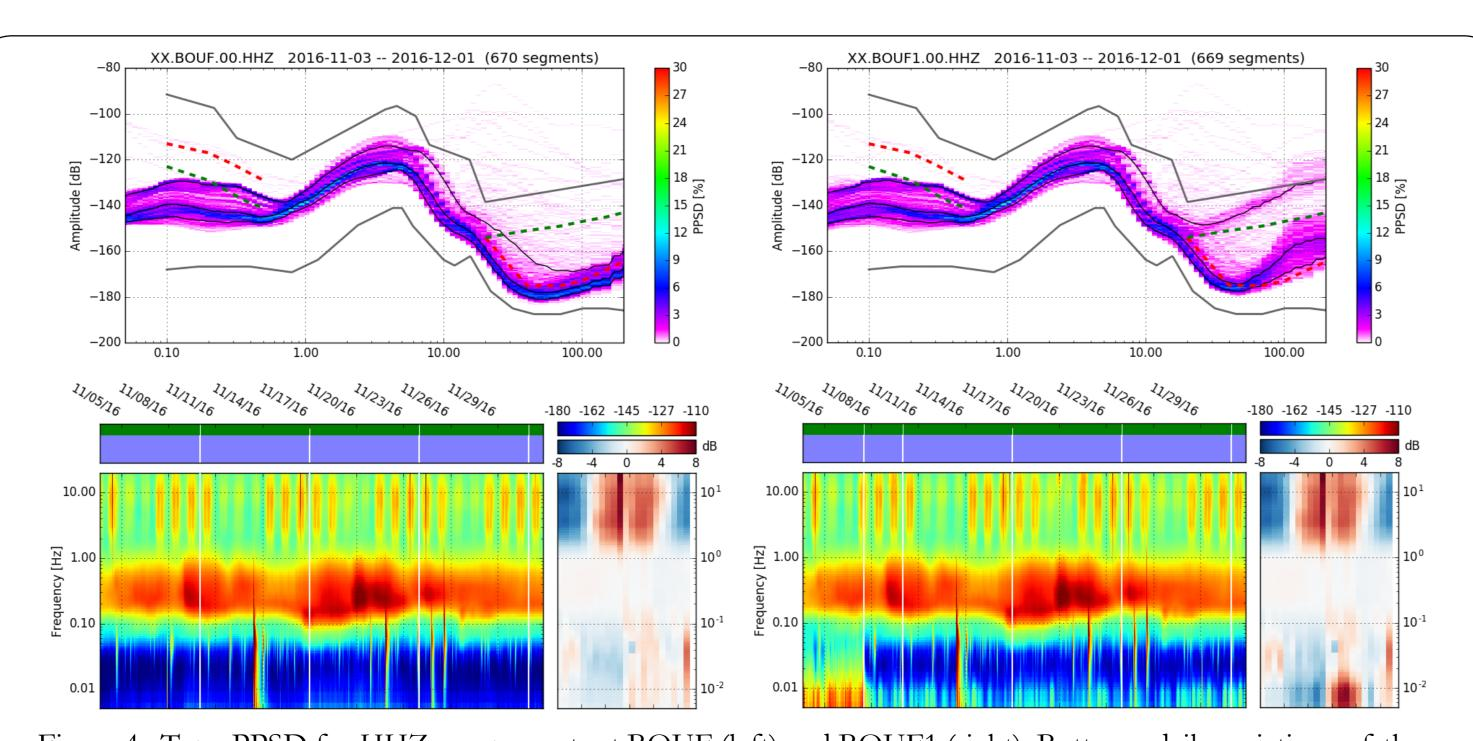


Figure 4: Top: PPSD for HHZ components at BOUF (left) and BOUF1 (right). Bottom: daily variations of the HHZ spectrum (amplitude in dB).

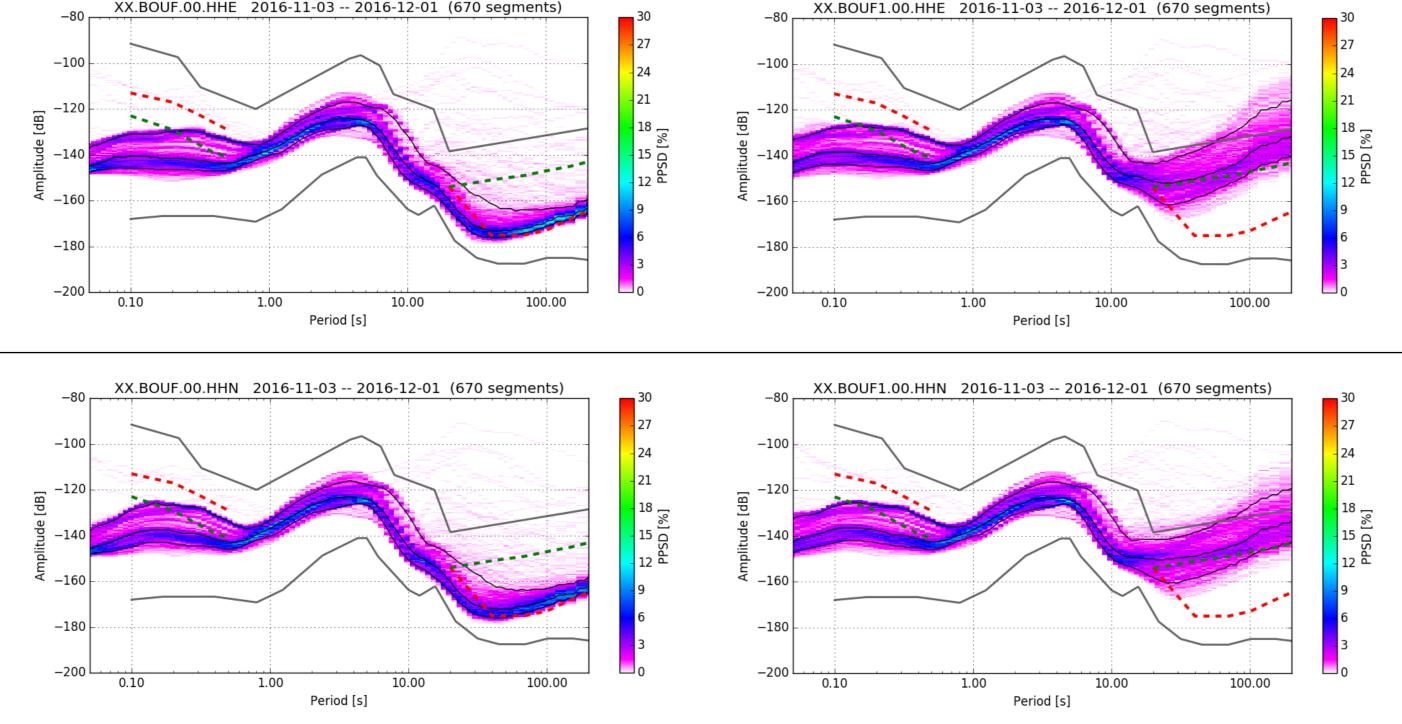
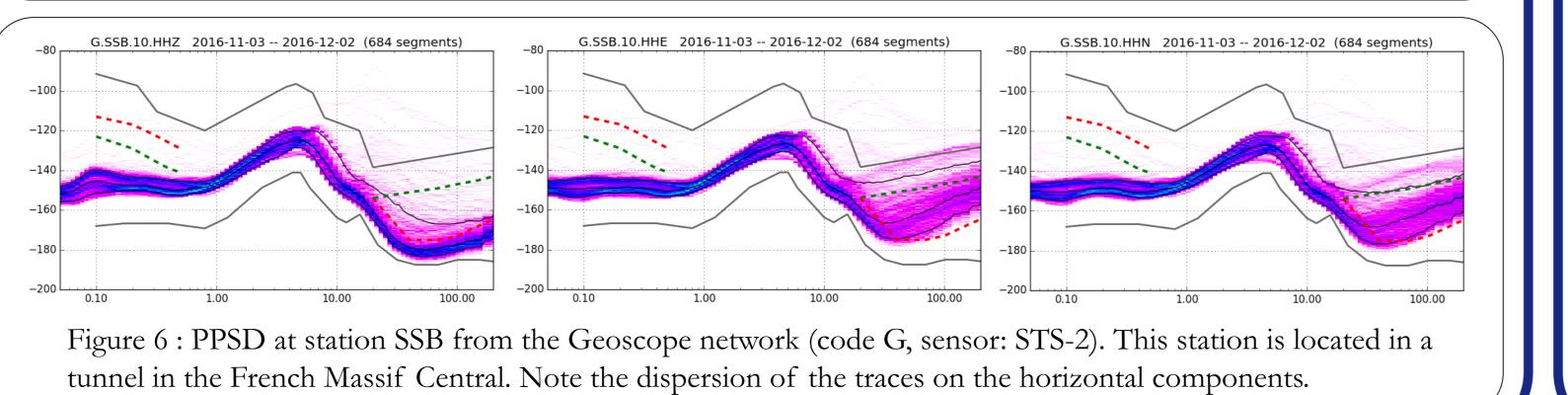


Figure 5: PPSD of the horizontal components (top HHE; bottom HHN) at BOUF (left) and BOUF1 (righ).



III. Signal Comparison

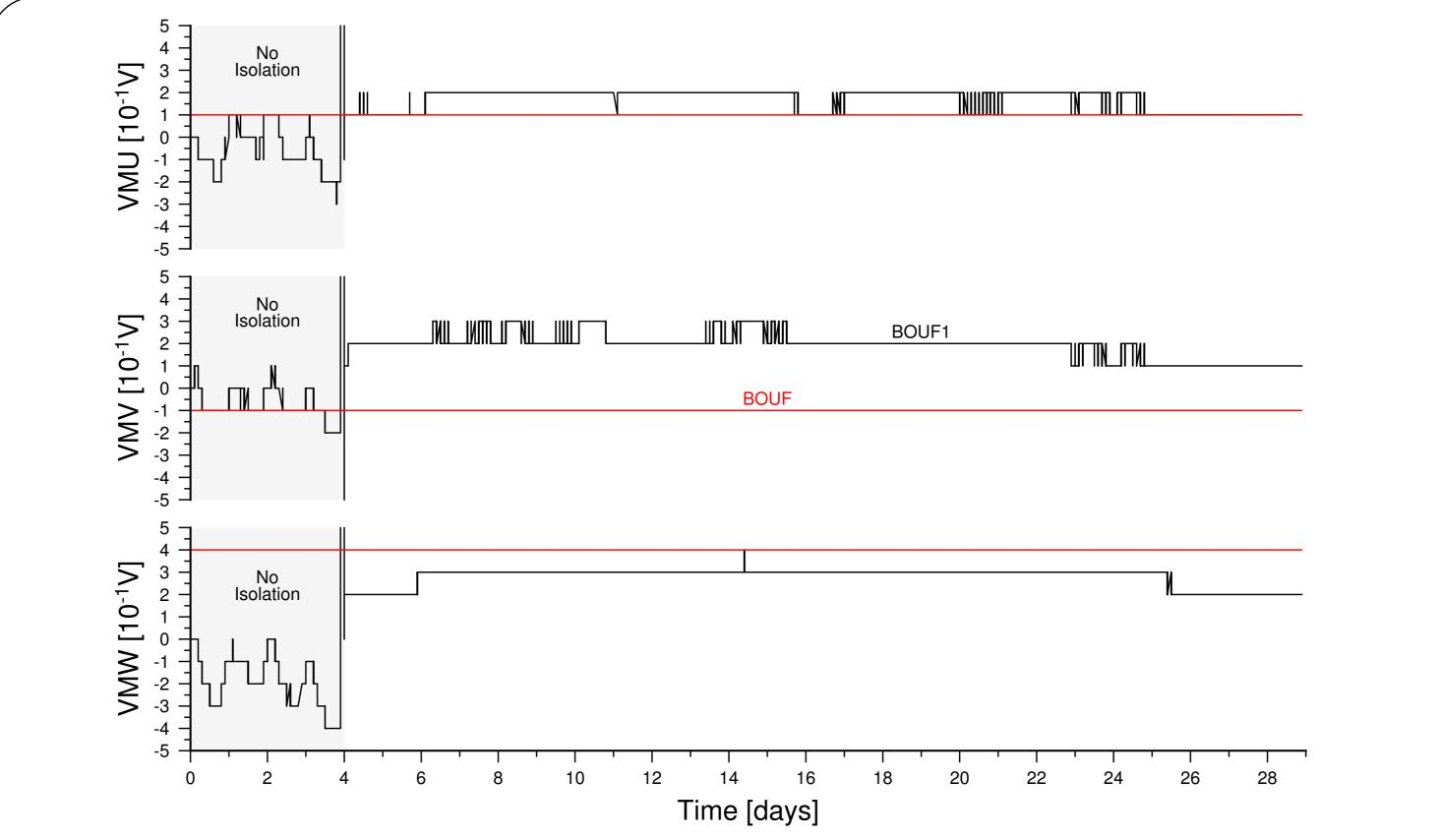
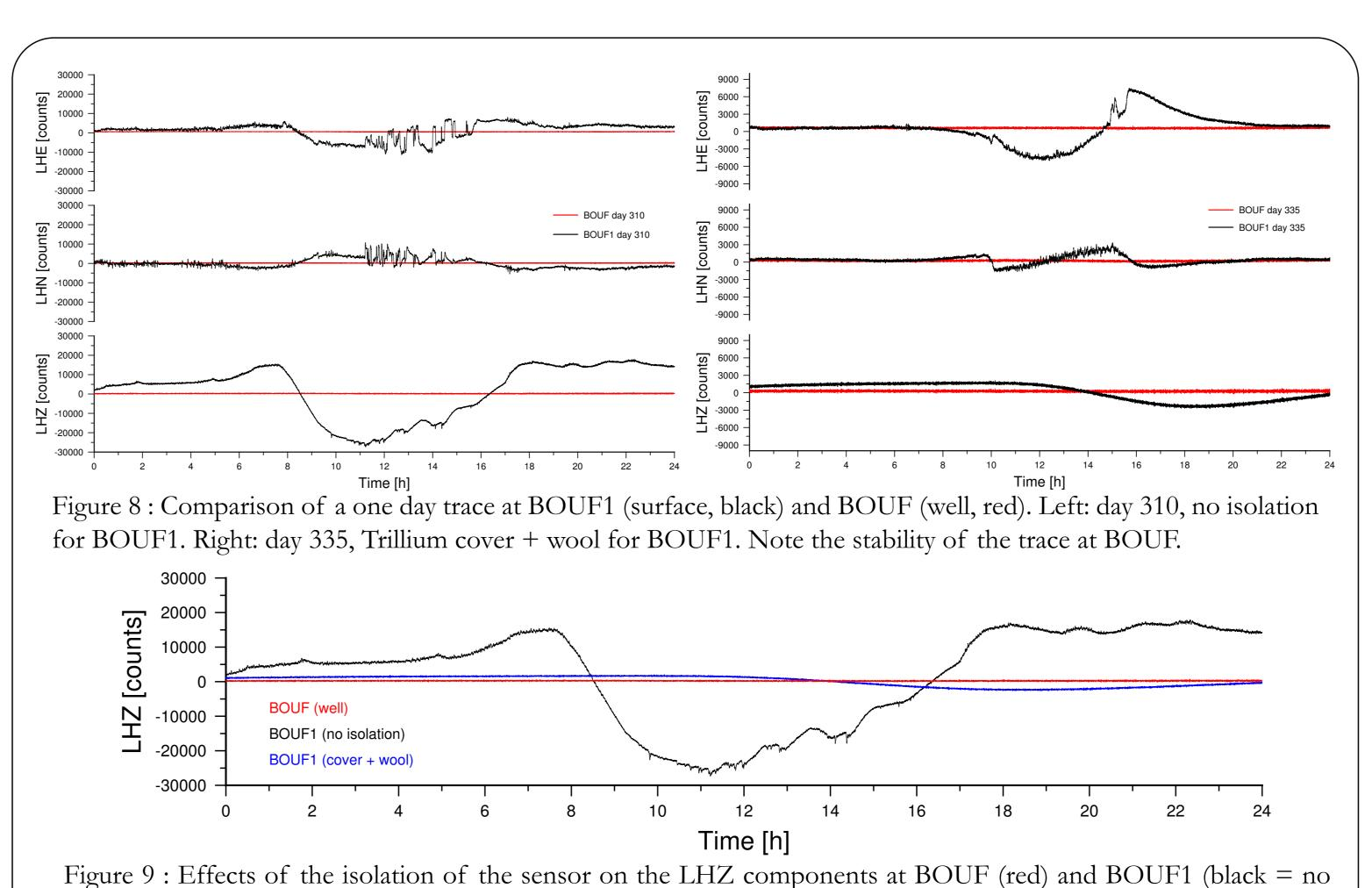


Figure 7: Comparison of the mass position of the T120PA (black) and T120PH (red) sensors on 29 days. Note that T120PA was not isolated for the first 4 days (gray shaded time period).

Comparison of the mass positions between the 2 sensors evidences the stability of the T120PH installed in the well (Fig. 7). On the other side, mass positions dramatically vary when the T120PA is not isolated. The addition of a Trillium cover and sheep wool considerably improve the stability of the T120PA masses (and thus its noise level).

Fig. 8 and 9 show a one day trace for the LH components of BOUF and BOUF1. They clearly demonstrate the impact of the temperature variations on the seismological signal. In the case with no isolation, the signal is strongly altered and glitches appear. With isolation, the difference between BOUF and BOUF1 is reduced and noise can be efficiently removed with a highpass filter.



isloation; blue = isolation).

IV. Orientation and Local Events

The price one has to pay with borehole installations is the difficulty of knowing the exact orientation of the seismometer. An efficient way to obtain the misorientation of the sensor is to use a second apparatus whose orientation is known (Tasic & Runovc, J. Seismol., 2013). The T120PA was oriented at the surface with a gyrocompas.

The traces are filtered between 0.1 and 10Hz to seek for an optimal coherence in the signal between the sensor (microseismic peak) and rotation matrix is returned from least-squares inversion (code written by M. Bès de Berc, EOST).

We find a 33° difference between the sensors. A comparison between BOUF and BOUF1 traces for a local event validates this value (Fig. 10).)

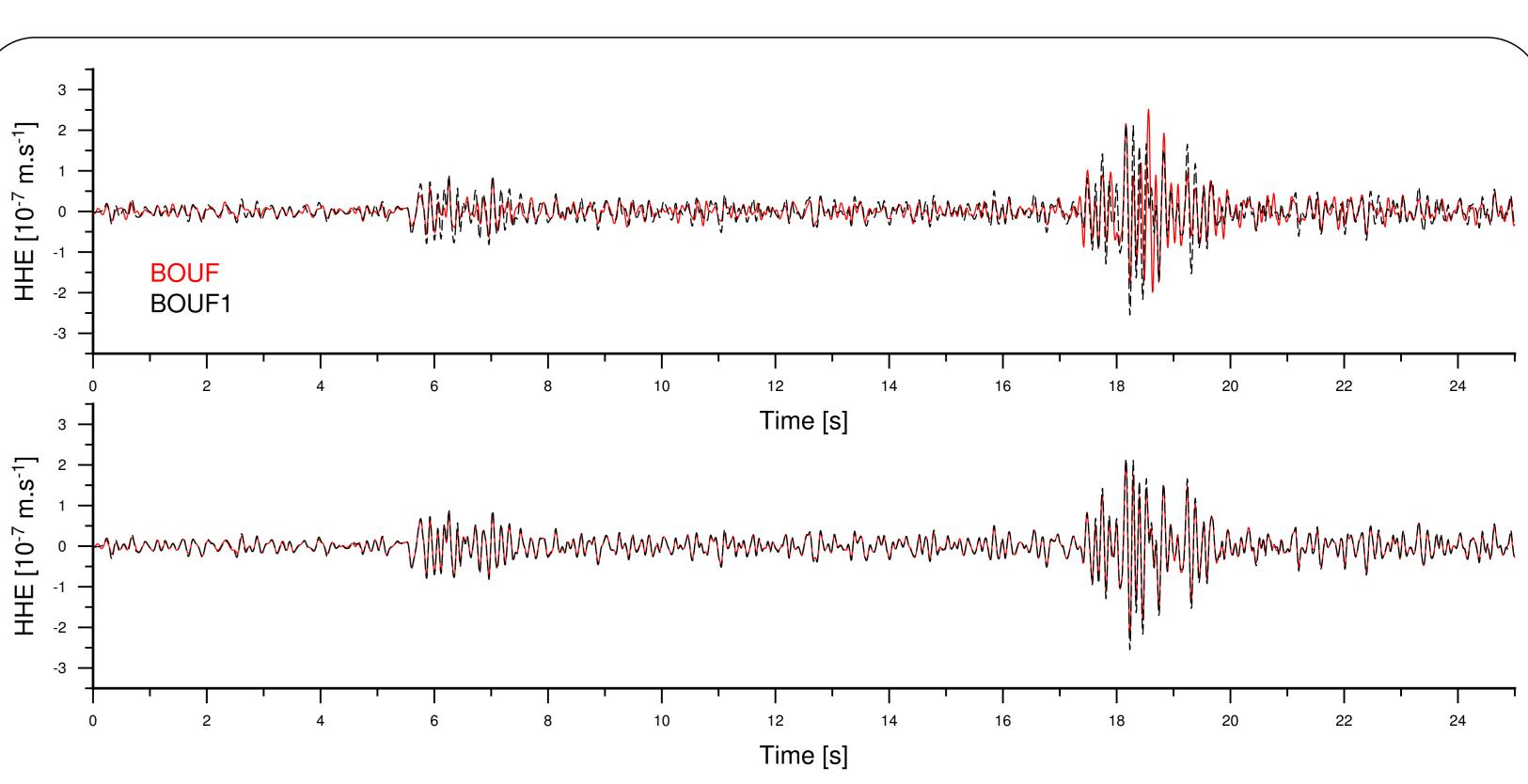


Figure 10: Top: Sismogram of a M₁=2.1 event at 95 km of the stations (source CEA-LDG); BOUF sensor in the well (red) is not oriented with respect to geographical coordinates. Instrument response was remove from the signal (velocity) and a zerophase bandpass filter (2-10Hz, poles=2) was applied. Bottom: same signal but the horizontal components of BOUF were rotated of 33°

V. Conclusion

The tests performed at BOUF demonstrate the efficiency of small depth boreholes to obtain good but affordable long period permanent broadband stations. It is however to note that no improvement of the short periods is to be expected from such installations (Fig. 4 & 5).

Installation of a sensor in a 10m cased borehole is relatively easy. However the sensor should be covered (e.g. sand) and cables should be carefully settled. If not, one could experience disappointing results on the horizontal components caused by glitches and long period noise (Fig. 11).

True orientation of the sensor can be efficiently recovered from an other sensor at the surface (Fig. 10).

Peterson, J., 1993. Observations and modelling of seismic background noise. U. S. Geol. Surv.

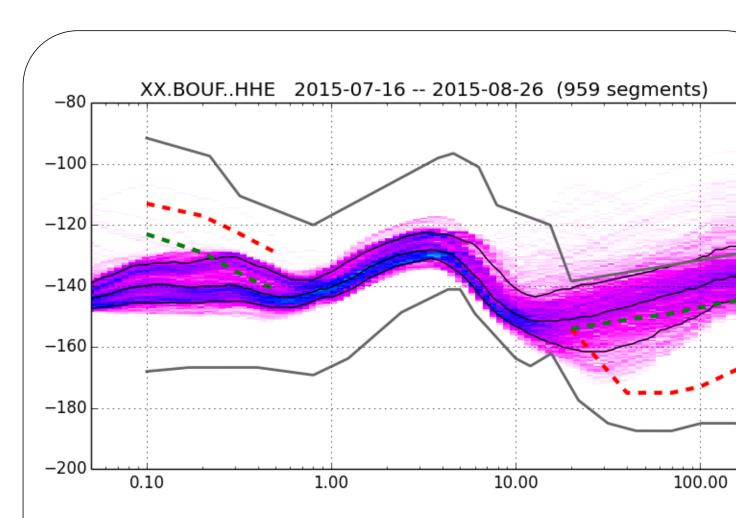


Figure 11: HHE PPSD of BOUF station without sand and without a careful installation of the sensor cables.

and orthogonality in three-dimensional space using a reference seismometer. J. Seismol.,

17(2), 807-817, doi: 10.1007/s10950-012-9355-y.