

A history of deformation within Pietre Cotte rhyolite flow (Vulcano)

Jean-Marie Prival, Andrew J.L. J.L. Harris, Lucia Gurioli, Magdalena Oryaëlle Chevrel, Claudio Robustelli Test, Stuart Kenderes, Elena Zanella, Alan G. Whittington

▶ To cite this version:

Jean-Marie Prival, Andrew J.L. J.L. Harris, Lucia Gurioli, Magdalena Oryaëlle Chevrel, Claudio Robustelli Test, et al.. A history of deformation within Pietre Cotte rhyolite flow (Vulcano). 27th IUGG General Assembly, Jul 2019, Montréal, Canada. hal-02266202

HAL Id: hal-02266202 https://hal.science/hal-02266202

Submitted on 13 Aug 2019

HAL is a multi-disciplinary open access archive for the deposit and dissemination of scientific research documents, whether they are published or not. The documents may come from teaching and research institutions in France or abroad, or from public or private research centers.

L'archive ouverte pluridisciplinaire **HAL**, est destinée au dépôt et à la diffusion de documents scientifiques de niveau recherche, publiés ou non, émanant des établissements d'enseignement et de recherche français ou étrangers, des laboratoires publics ou privés.





Geological setting

Pietre Cotte (literally "cooked stone") is a rhyolite flow located on the NW flank of the Fossa cone (Vulcano, Italy). It was emplaced around 1740.

The unit is ~380 m long, ~170 m wide, and up to ~15 m thick at the flow front. The lower half of the unit is well exposed through two lateral gullies, while the upper half has been buried under products of the 1888–1890 eruption.


Step 1

Rhyolitic magma is extruded from a point at 270 m a.s.l. on the cone's outer flank just below the crater rim, with a **sub-vertical foliation** inherited from shearing along the conduit walls during ascent.

Step 4

The flow front slows down as the lava reaches flat ground and stagnates, while lava behind the flow front on steeper slopes applies stress. This compressive stress generates **pluri-metric**, "stairway-like" folds, with a right angle between a horizontal limb and a vertical limb, as well as **microfolds**. These overprint the step 3 structures all the way back to the vent.

La Fossa



Acknowledgements

This research was carried out as part of the Laboratory of Excellence ClerVolc project.

A history of deformation within Pietre Cotte rhyolite flow (Vulcano)

J.M. Prival¹ (j-marie.prival@uca.fr), A. Harris¹, L. Gurioli¹, M.O. Chevrel¹, C. Robustelli Test², S. Kenderes³, E. Zanella², A. Whittington³

¹Université Clermont Auvergne, Laboratoire Magmas et Volcans, Aubière, France ²Università degli Studi di Torino, Dipartimento di Scienze della Terra, Torino, Italy ³University of Missouri, Department of Geological Sciences, Columbia, USA



Rationale and methods

Rhyolite flows are rarer than basalt flows. The only case observed while active was Cordón Caulle rhyolite flow (Chile) in 2011–2012. To better understand the dynamics of these flows, we thus need to study past, frozen flows. Pietre Cotte is an ideal case study: the flow is young and offers outstanding exposure in 3D.

We carried out structural mapping and facies analysis during two field campaigns. Orientated samples were also used to determine variations in flow direction through the anisotropy of magnetic susceptibility (AMS). The superimposition of structures, along with textural features, allowed us to build a five-step model of the rheological and structural evolution of the Pietre Cotte flow.

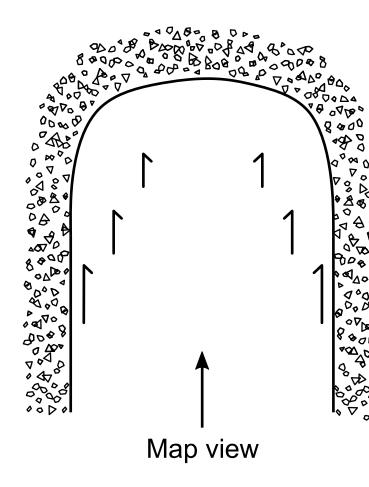


Pietre Cotte


△ <u>1 km</u>

Step 2


The lava starts flowing on the steep ($\sim 34^{\circ}$) upper slope. Brittle deformation occurs on the sides and at the base, where shearing is focused, generating a **basal breccia** and lateral rubble levees. Ductile deformation stretches vesicles parallel to the flow direction.



Step 5



The now **brittle folds break**, with the horizontal limb ramping up on top of the vertical one. At the flow front, the lower half of



Conclusion


The Pietre Cotte flow presents a succession of structures revealing a complex emplacement history in a very high viscosity environment, with ductile and brittle deformation sometimes happening at the same time depending on local variation in stress conditions. Deformation events drive textural changes (e.g. shearing creating flow bands, extension promoting vesiculation), leading to the different facies observed today in the field. We will now complete this study with quantitative data from textural and geochemical analysis in order to properly define the emplacement model.





Flow facies

As in Fink's (1983) model, the Pietre Cotte flow shows three main facies based on their texture: **obsidian**, **lithoidal rhyolite**, and **pumice** (either finely or coarsely vesicular). Obsidian and rhyolite are often intertwined, defining flow bands.









Lava emplacement on a steep slope triggers collapse of lateral levees (to generate block and ash flows whose deposits crop out locally in the basal breccia). By lowering the lateral stress, these events generate local **lateral spreading** of the flow, as shown by AMS data. Cracks develop parallel to the main flow direction, extension cracks open at the surface and tension gashes on the sides. These openings promote outgassing, creating tuffisite veins. Extension leads to decompressiontriggered vesiculation, creating pumice pockets.



