

Modelling the connectivity of the coastal social-ecological networks subject to oceanic hazards

Antoine Collin, Dorothée James, Joachim Claudet

▶ To cite this version:

Antoine Collin, Dorothée James, Joachim Claudet. Modelling the connectivity of the coastal social-ecological networks subject to oceanic hazards. International Association of Landscape Ecology World Congress 2019, Jul 2019, Milan, Italy. hal-02176678

HAL Id: hal-02176678

https://hal.science/hal-02176678

Submitted on 15 Dec 2020

HAL is a multi-disciplinary open access archive for the deposit and dissemination of scientific research documents, whether they are published or not. The documents may come from teaching and research institutions in France or abroad, or from public or private research centers.

L'archive ouverte pluridisciplinaire **HAL**, est destinée au dépôt et à la diffusion de documents scientifiques de niveau recherche, publiés ou non, émanant des établissements d'enseignement et de recherche français ou étrangers, des laboratoires publics ou privés.

A. M. Collin 1.2, *, D. James 4, J. Claudet 5

- ¹ EPHE, PSL Université Paris, 35800 Dinard, France antoine.collin@ephe.psl.eu
- ² LabEx CORAIL, Moorea, French Polynesia
- 3 LabEx CORAIL, Perpignan, France
- ⁴ EPHE, PSL Université Paris, 35800 Dinard, France dorothee.james@ephe.psl.eu
- ⁵ National Center for Scientific Research, PSL Université Paris, CRIOBE, 75005 Paris, France joachim.claudet@gmail.com

ABSTRACT:

Earth observation of complex scenes, such as coastal fringes, is based on a plethora of optical sensors constrained by trade-offs between spatial, spectral, temporal and radiometric resolution. The spaceborne hyperspectral EO-1 Hyperion sensor (decommissioned in 2017) was able to acquire imagery with 10 nm spectral (220 bands) at 30 m spatial resolutions over 1424.5 km² scenes. Conversely, the widespread unmanned airborne vehicle (UAV) hyperspatial DJI Mavic Pro camera can collect only natural-coloured imagery of 100 nm spectral (3 bands) but at 0.1 m spatial resolution over ~10 km² scenes (with a single battery and calm meteo-marine conditions). The spaceborne WorldView-3 (WV3), featured by 60 nm spectral (16 bands) at 0.3 m spatial resolution (when pansharpened) over 1489.6 km² scenes, has the capacity to bridge both sensors. This study aims at testing the spectral and spatial performances of the WV3 to discriminate 10 complex coastal classes, ranging from ocean, reefs and terrestrial vegetation in Moorea Island (French Polynesia). Our findings show that geometrically- and radiometrically-corrected 0.3-m 16-band WV3 bands competed with (30-m) 167-band Hyperion performance for classifying 10 coastal classes with 2-neuron artificial neural network modelling, while being able to segment objects seized by 0.1-m (3-band) UAV. Unifying superspectral and hyperspatial specificities, the WV3 also leverages hypertemporal resolution, that is to say 1-day temporal resolution, rivalling UAV's one.

1. INTRODUCTION

1.1 Space-Spectrum-Time prism

Coastal fringes host complex social-ecological systems facing global changes (sea-level rise and cyclone/storm intensification) and local pressures (unprecedented urbanization and ecosystem services degradation), thus requiring specific imagery sensors to be used. Ad hoc sensors are expected to capture coastal processes at the scale at which they act, that is to say over regional extents (> 1000 km²) but with high spatial resolution (1 m). Furthermore, sensors need to monitor a sufficient number of wavebands (> 10 bands) in order to disentangle spectrally-close coastal features, both within marine and terrestrial realms (Collin et al., 2013). In addition, the revisit or tasking time should be short enough to match the temporal frame in which coastal mechanisms occur, from days to months. However, a sensor delivering daily-tomonthly, hyperspectral images over regional extents at exist, because of the hyperspatial resolution does not hardware-based limitations. Judicious trade-offs temporal, spectral and spatial resolutions have to be considered.

1.2 Airborne and spaceborne hyperspectral platforms

Even if handborne hyperspectral sensors provide very satisfactory results to retrieve inherent optical properties of the * Corresponding author

waters (Keller et al., 2018), the spatial coverage of coastal regional extents cannot be reached in a cost-effective manner, hindering monthly iterative acquisition.

Leveraging higher footprints, airborne hyperspectral sensors revealed great performance to classify coastal areas (Zhou et al., 2005), discriminate seagrasses (Peneva et al., 2008), or macroalgae (Dierssen et al., 2015). The integration of LiDAR data was also strongly validated for species distribution (Jones et al., 2010), agricultural and urban features (Tuia et al., 2016). Hyperspectral sensors mounted on unmanned airborne vehicle (UAV) recently showed suitable results for monitoring trees (Honkavaara et al., 2017). Covering regional extents at high spatial resolution, those surveys are good candidates for coastal issues, but the time-consuming mission planning and the costly aircraft pricing (Collin et al., 2014) make the temporal resolution too coarse to capture coastal processes.

Benefiting from a greater agility, concomitant with affordability, thus temporal resolution, spaceborne sensors have demonstrated their efficiency in estimating water quality (Brando and Dekker, 2003; Van Mol and Ruddick, 2004; Lucke et al., 2011), mapping coastal wetlands (Pengra et al., 2007), coral reefs (Kutser et al., 2006), soil parameters (Anne et al., 2014), and land cover/land use when fused with Sentinel-2 (Weinmann et al., 2018). Conciliating high spectral and temporal resolution with regional extents, the downside of those

sensors (CHRIS, 19 bands at 17 m or 63 bands at 34 m; Hyperion, 220 bands at 30 m; HJ-1, 128 bands at 30 m; HICO installed in the international space station, 128 bands at 90 m) lies in their spatial resolution, mismatching coastal processes. Even PRISMA (220 bands), launched this year, or EnMAP (228 bands, Müller et al., 2010), will provide coastal images, relatively too coarse (30 m).

1.3 Spaceborne superspectral and hyperspatial sensor

In parallel with the newly launched Venµs micro-satellite (12 bands at 5 m), the WorldView-3 (WV3) sensor can capture, at the daily rate, 1 panchromatic band at 0.31 m (hyperspatial), 8 multispectral (5 visible, VIS, and 3 near-infrared, NIR) bands at 1.24 m, surpassing its predecessor, WorldView-2, provided with 0.46 and 1.84 m, respectively (Collin and Planes, 2011). In addition, WV3 has the capabilities for collecting 8 short-wave infrared (SWIR) at 3.7 m. The increase in spatial resolution improved the bathymetry extraction (Collin et al., 2017), and the addition of spectral bands meliorated the classification of minerals (Kruse and Perry, 2013) and salt marshes (Collin et al., 2018a). WV3 VIS, NIR and SWIR showed the potential to be Gram-Schmidt pansharpened (Belfiore et al., 2016), resulting in 16 spectral bands at 0.3 m.

We hypothesize that the superspectral (16 bands), hyperspatial (0.3 m) WV3 can both compete with satellite hyperspectral performance and UAV spatial segmentation, for detecting complex coastal features. Classification of Moorea generic coral reefscape (Figure 1) will be examined to confront WV3 and Hyperion (30 m with 220 bands) spectral data, using artificial neural network (ANN) modelling. A spatial analysis will be tackled to compare WV3 and UAV (0.1 m with 3 bands) fine-scale patterns.

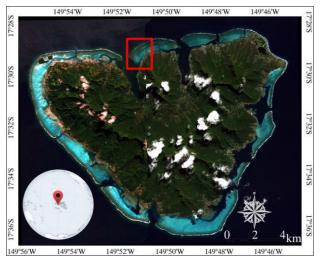


Figure 1. Natural-coloured WorldView-3 imagery of Moorea Island (French Polynesia)

2. MATERIALS AND METHODS

2.1 Study site

The study area is located on Moorea Island (17°32′S, 149°50′W) in South Pacific French Polynesia (Figure 1). Tahiti's sister island, 1.6-million-year-old Moorea tops at 1 207 m and extends over 187 km², composed of 134-km² terrestrial and 53-km² lagoon realms (Collin et al., 2018b). Rich of its

ecological land and marine diversity, as well as exposed to growing urbanization, Moorea embodies a scientific hub addressing global changes in the Anthropocene era, through a nexus of French and USA researchers (Davies et al., 2015). The area of interest stretches over 3.5 km², and encompasses typical features of tropical reefscapes, such as outer, barrier and fringing coral reefs, lagoon with channel, and forests.

2.2 Air truth using Unmanned Aerial Vehicle

The variety of studied habitats has been examined using a consumer-grade UAV, DJI Mavic Pro, provided with 3 natural-coloured bands (red-green-blue, RGB), and 0.1 m pixel size. Fixed at 35 m altitude, the automatic flight covered a 0.08-km² transect (Figure 2).

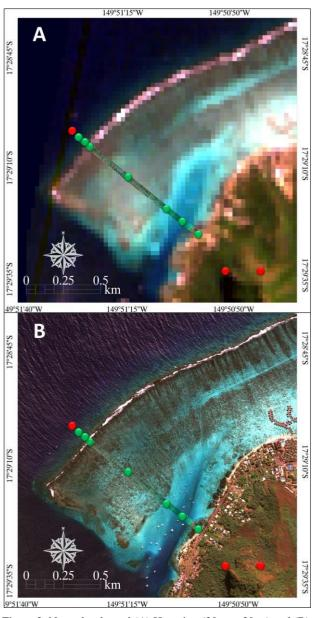


Figure 2. Natural-coloured (A) Hyperion (30 m \times 30 m) and (B) WorldView-3 (0.3 m \times 0.3 m) imageries of the study site in Moorea Island (French Polynesia), over which is draped the unmanned aerial vehicle natural-coloured Mavic Pro imagery (0.1 m \times 0.1 m). Green and red points represent geolocations of the classes investigated, provided with and deprived of UAV

A series of 86 geolocated and overlapped photographs were processed using a photogrammetric approach, resulting in a RGB orthomosaic. Given the centimetre scale, this by-product was fine enough to be considered as air-truth (Collin et al. 2018a) and discriminate 7 classes: deep outer reef, shallow outer reef, barrier reef, pavement with reef, shallow lagoon, deep lagoon and fringing reef (green disks in Figure 2). Deep ocean, wet forest and dry forest were selected directly based on the satellite imageries (red disks in Figure 2).

2.3 Spaceborne hyperspectral Hyperion

Launched in 2000, Hyperion imager, borne on Earth Observing-1, was the first civilian spaceborne sensor, offering 220 calibrated bands. Characterized by a low temporal resolution (200 days), Hyperion acquired imagery fitted a 30 m pixel size, what could be deemed as moderate spatial resolution (Table 1). Hyperion imagery was collected on May 5, 2003 at 19 h 52 min 14 s UTC. The study area (Figure 2A), composed of 65 × 66 pixels, was orthorectified using ground control points and bilinear resampling (datum WGS84, UTM 6 South). The radiometric correction included

three the factor calibration steps: of the digital number to the top-of-atmosphere (TOA) radiance, the TOA radiance to the down-of-atmosphere (DOA) radiance considering atmosphere absorption, and the DOA radiance to the DOA reflectance, accounting for solar irradiance. Out of 220 initial bands, 167 bands were further investigated taking into account both water vapour transmission

windows and overlap regions of both spectrometers.

Specificities	Sensor	
Spectral range (nm) Spectral	Hyperion	WorldView-3
resolution (nm) Number of band	400-2500 1	400-2365
Spatial resolution MS (m)	220 30 N/A	60
Spatial resolution PAN (m)	7.5	16
Swath width (km)	200	1.24
Time revisit (days)		0.31
		13.1
		1

Table 1. Hyperion and WorldView-3 specificities

2.4 Spaceborne superspectral / hyperspatial WorldView-3

The WV3 instrument was orbited in 2014 and is still the finest civilian VIS, NIR and SWIR sensor. The spatial enhancement of 5 VIS, 3 NIR and 8 SWIR wavebands thanks to the 0.3 m panchromatic resolution makes the WV3 very attractive to the scientific community tasked with submeter-, day-scale processes (Table 1). WV3 imagery, obtained on July 12, 2018 at 20 h 35 min 39 s UTC, was subset to the study area in the form of 6243 \times 6379 pixels (Figure 2B). Like Hyperion, WV3 imagery was processed to be geometrically corrected, then radiometrically standardized to DOA reflectance.

2.5 Spectral-based classification

The first assumption of this work pointed out upfront that superspectral WV3 could classify as satisfactorily as hyperspectral Hyperion. This hypothesis has been tested across 10 coral reefscape classes, chosen for their structural, thus spectral, complexity but also their representativeness of tropical coasts. A great challenge to be overcome lay in the highly contrasted spatial resolutions of 30-m Hyperion and 0.3-m WV3, but also 0.1-m UAV data.

Classes investigated: Based on UAV air truth and natural-coloured inspection, 10 spectrally-homogeneous areas were selected over Hyperion imagery (1 pixel per class), corresponding to 10 000 pixels per class over WV3 imagery (Table 2). Benefiting from the correction up to the DOA reflectance level, natural-coloured patterns between WV3 were conspicuously recognizable Hyperion and across the 10 classes, irrespective of their marine or terrestrial



Table 2. Hyperion, WorldView-3 and unmanned aerial vehicle Mavic Pro images of the 10 classes investigated

Artificial neural network modelling: The ANN, a machine learner, builds non-linear models, h, by minimizing least squares using a one-layer perceptron feed-forward technique, approximating the i (here, i=2) training responses with a constant, k, and Hyperion/WV3 combinations of spectral predictors, X, through weighted functions, w_i , adjusting neurons, n_i , that are based on the hyperbolic tangent activation function (Heermann and Khazenie, 1992):

$$h(X) = k \left(\sum_{i} w_{i} n_{i}(X) \right) \tag{1}$$

h = artificial neural network modelwhere

X = spectral predictors

k = constant

 w_i = weighted functions

 n_i = adjusting neurons

Beyond overall accuracies derived from confusion matrices, a generalization of the R^2 was adopted to compare fitting performances (1000-fold validation, keeping the best model) of Hyperion/WV3 spectral combinations to categorize the 10 classes of interest. The statistic uses the 2/n root of the likelihood. It ranges from the value 0, for a model as good as a constant model, to the value 1 for a perfect model.

2.6 Spatial-based segmentation

In addition to its superspectral specificities, WV3 has the potential to provide information at 0.3 m, leading the civilian spaceborne optical imagery. The second assumption of this research relied on WV3 hyperspatial capacity to discriminate complex spatial patterns as suitable as centimetre-scale UAV. This conjecture has been evaluated by segmenting both imageries using the edge algorithm (objects with sharp edges), and the full lambda schedule for merging small objects within larger, textured ones. The selected texture kernel size has been fixed at 3 pixels.

3. RESULTS AND DISCUSSION

Our results, firstly, focused on the bridge between spaceborne hyperspectral Hyperion and superspectral WV3, and secondly dealt with the linkage between hyperspatial WV3 and UAV.

3.1 Hyperion and WV3 spectral classification

Prior to show ANN results of the classification, DOA reflectances of the 8 marine and 2 land classes were plotted for Hyperion and WV3 (Figures 3 and 4).

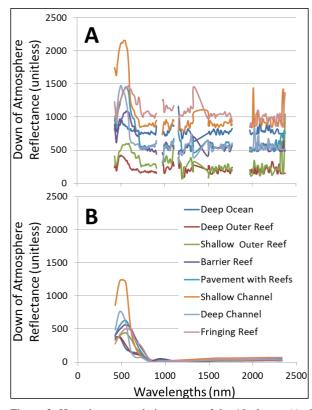


Figure 3. Hyperion spectral signatures of the 10 classes (A: 8 marine, B: 2 terrestrial). 167 bands out of 220 were operable

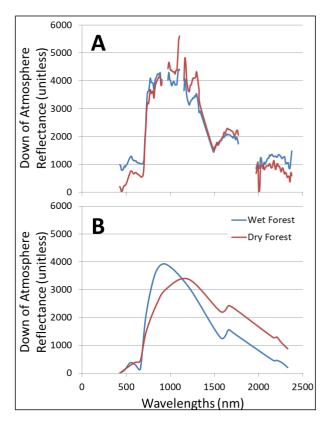


Figure 4. WorldView-3 spectral signatures of the 10 classes (A: 8 marine, B: 2 terrestrial). 16 bands were operable

Overall, Hyperion DOA reflectance was higher than WV3 one, and classes seemed more contrasted for Hyperion NIR and SWIR. Common spectral patterns were constant in the VIS spectrum: highest reflectance for shallow channel, followed by deep channel, pavement with reef, barrier reef, shallow outer reef, deep outer reef. However, Fringing reef, deep ocean and dry forest appeared brighter, relatively to other classes, for Hyperion compared to WV3. Discrepancies between both sensors might be explained by the spatial Hyperion information, based on a single 30-m pixel (Table 2), overreflecting water classes within absorbing NIR and SWIR, due to sun glint integration in the coarse pixel.

Results of the ANN modelling, classifying the 10 classes based on combinations of Hyperion and WV3 spectral wavebands, were significant (Figure 5). RGB (3 bands), RGBNIR (4 bands), RGB-Coastal-yellow (5 bands) and RGBNIRs (8 bands) classifications showed greater performances for Hyperion than WV3 (0.06 difference in R^2). The combination, including 16 WV3 bands, and corresponding 16 Hyperion bands, was still better for Hyperion, but with a reduction in deviation (0.04 difference in R^2), due to the rise trend of WV3 and a slight decrease of Hyperion. The latter sensor's score further declined when all 167 bands were integrated into ANN modelling, making the 16-band WV3 combination a better predictor than Hyperion. Hyperion counter-performance might be justified by the spectro-statistical noise conveyed by too many bands, thus the need for dimensionality reduction (Keller et al.,

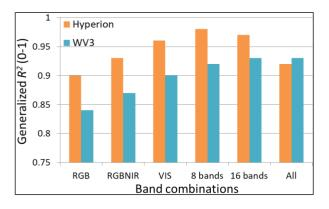


Figure 5. Hyperion and WorldView-3 comparison of the classification performances using one-layered artificial neural networks for the 10 classes investigated

3.2 WV3 and UAV spatial segmentation

Comparisons of segmentation applied to WV3 and UAV subsets were informative (Figure 6).

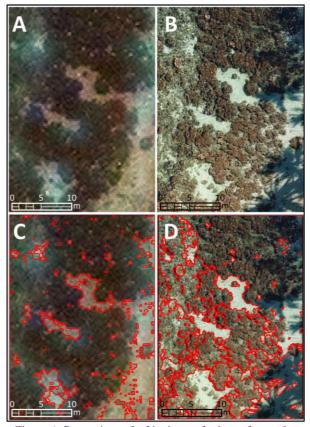


Figure 6. Comparison of a fringing reef subset of natural-coloured (A) WorldView-3 (0.3 m pixel size) and (B) UAV (0.1 m pixel size), as well as segmented (C) WorldView-3 and (D) UAV imageries

Despite a 3-fold separating WV3 UAV factor and spatial resolution, the segmentation relying processing, on edge algorithm and full lambda schedule fusion, produced similar outcomes in a qualitative perspective: pavement/sand patches over WV3 imagery were as successfully delineated as UAV one within the fringing reef matrix. The main difference resided in the refined delimitation of small pavement/sand patches, visible

on UAV, and barely detected on WV3. The segmentation could be enhanced using the intensity algorithm, leveraging 16 WV3 information, compared to 3 UAV one. Beyond the physical limitations of pixel size, WV3 pansharpening procedure, producing halo-like artefacts, might be improved using a dedicated hypersharpening technique (Kwan et al., 2017).

4. CONCLUSIONS

Complex scenes, such as coastal tropical systems, require sensors provided with high spectral, spatial and temporal resolution. We propose here to bridge hyperspectral 30-m spaceborne instruments, such as Hyperion, and hyperspatial 3- band UAV, such as DJI Mavic Pro. The 0.3-m WV3 sensor has

demonstrated that its 16-band combination rivalled 167-band Hyperion for classifying 10 classes using ANN modelling, while competing with 0.1-m UAV for segmenting fringing coral reefs. Conciliating spectral and spatial requirements needed for coasts, the WV3 benefits from an hypertemporal resolution, namely a daily revisit, as good as UAV's one.

ACKNOWLEDGEMENTS

Fieldwork and UAV survey was carried out into the "Reef I Were" project supported by the CNRS PEPS TOHMIS, and spaceborne imagery was delivered by DigitalGlobe Foundation.

REFERENCES

Anne, N.J., Abd-Elrahman, A.H., Lewis, D.B., Hewitt, N.A., 2014. Modeling soil parameters using hyperspectral image reflectance in subtropical coastal wetlands. International Journal of Applied Earth Observation and Geoinformation, 33, 47-56

Belfiore, O.R., Meneghini, C., Parente, C., Santamaria, R., 2016. Application of different Pan-sharpening methods on WorldView-3 images. *ARPN-JEAS*, 11, 490-496.

Brando, V.E., Dekker, A.G, 2003. Satellite hyperspectral remote sensing for estimating estuarine and coastal water quality. *IEEE transactions on geoscience and remote sensing*, 41(6), 1378-1387.

Collin, A., Archambault, P., Planes, S., 2013. Bridging ridge-to-reef patches: Seamless classification of the coast using very high resolution satellite. *Remote Sensing*, 5(7), 3583-3610.

Collin, A., Etienne, S., Feunteun, E., 2017. VHR coastal bathymetry using WorldView-3: colour versus learner. *Remote Sensing Letters*, 8(11), 1072-1081.

Collin, A., Hench, J. L., Pastol, Y., Planes, S., Thiault, L., Schmitt, R. J., ..., Troyer, M., 2018b. High resolution topobathymetry using a Pleiades-1 triplet: Moorea Island in 3D. *Remote sensing of environment*, 208, 109-119.

Collin, A., Lambert, N., Etienne, S., 2018a. Satellite-based salt marsh elevation, vegetation height, and species composition mapping using the superspectral WorldView-3 imagery. *International Journal of Remote Sensing*, 39(17), 5619-5637.

Collin, A., Nadaoka, K., Nakamura, T., 2014. Mapping VHR water depth, seabed and land cover using Google Earth data. *ISPRS International Journal of Geo-Information*, 3(4), 1157-1179.

- Collin, A., Planes, S., 2011. What is the value added of 4 bands within the submetric remote sensing of tropical coastscape? Quickbird-2 vs WorldView-2. In *IEEE International Geoscience and Remote Sensing Symposium*, 2165-2168.
- Davies, N., Field, D., Gavaghan, D., Holbrook, S. J., Planes, S., Troyer, M., ..., Zettler, L.A., 2016. Simulating social-ecological systems: the Island Digital Ecosystem Avatars (IDEA) consortium. *GigaScience*, 5(1), 14.
- Dierssen, H.M., Chlus, A., Russell, B., 2015. Hyperspectral discrimination of floating mats of seagrass wrack and the macroalgae Sargassum in coastal waters of Greater Florida Bay using airborne remote sensing. *Remote Sensing of Environment*, 167, 247-258.
- Heermann, P.D., Khazenie, N., 1992. Classification of multispectral remote sensing data using a back-propagation neural network. *IEEE Transactions on Geoscience and Remote Sensing*, 30(1), 81-88.
- Honkavaara, E., Rosnell, T., Oliveira, R., Tommaselli, A., 2017. Band registration of tuneable frame format hyperspectral UAV imagers in complex scenes. *ISPRS Journal of Photogrammetry and Remote Sensing*, 134, 96-109.
- Jones, T.G., Coops, N.C., Sharma, T., 2010. Assessing the utility of airborne hyperspectral and LiDAR data for species distribution mapping in the coastal Pacific Northwest, Canada. *Remote Sensing of Environment*, 114(12), 2841-2852.
- Keller, S., Braun, A. C., Hinz, S., Weinmann, M., 2016. Investigation of the impact of dimensionality reduction and feature selection on the classification of hyperspectral EnMAP data. In 8th Workshop on Hyperspectral Image and Signal Processing: Evolution in Remote Sensing (WHISPERS), 1-5.
- Keller, S., Maier, P., Riese, F., Norra, S., Holbach, A., Börsig, N., et al., 2018. Hyperspectral Data and Machine Learning for Estimating CDOM, Chlorophyll a, Diatoms, Green Algae and Turbidity. *International journal of environmental research and public health*, 15(9), 1881.
- Kruse, F., Perry, S., 2013. Mineral mapping using simulated Worldview-3 short-wave-infrared imagery. *Remote Sensing*, 5(6), 2688-2703.
- Kutser, T., Miller, I., Jupp, D.L., 2006. Mapping coral reef benthic substrates using hyperspectral space-borne images and spectral libraries. *Estuarine*, *Coastal and Shelf Science*, 70(3), 449-460.
- Kwan, C., Budavari, B., Bovik, A.C., Marchisio, G., 2017. Blind quality assessment of fused worldview-3 images by using the combinations of pansharpening and hypersharpening paradigms. *IEEE Geoscience and Remote Sensing Letters*, 14(10), 1835-1839.
- Lucke, R.L., Corson, M., McGlothlin, N.R., Butcher, S.D., Wood, D.L., Korwan, D.R., ..., Chen, D.T., 2011. Hyperspectral Imager for the Coastal Ocean: instrument description and first images. *Applied optics*, 50(11), 1501-1516.
- Müller, R., Bachmann, M., Makasy, C., De Miguel, A., Müller, A., Neumann, A., ..., Walzel, T., 2010. The processing chain and Cal/Val operations of the future hyperspectral satellite mission EnMAP. In 2010 IEEE Aerospace Conference, 1-9.

- Peneva, E., Griffith, J.A., Carter, G.A., 2008. Seagrass mapping in the northern Gulf of Mexico using airborne hyperspectral imagery: a comparison of classification methods. *Journal of Coastal Research*, 24(4), 850-856.
- Pengra, B.W., Johnston, C.A., Loveland, T. R., 2007. Mapping an invasive plant, Phragmites australis, in coastal wetlands using the EO-1 Hyperion hyperspectral sensor. *Remote Sensing of Environment*, 108(1), 74-81.
- Tuia, D., Flamary, R., Courty, N., 2015. Multiclass feature learning for hyperspectral image classification: Sparse and hierarchical solutions. *ISPRS Journal of Photogrammetry and Remote Sensing*, 105, 272-285.
- Van Mol, B., Ruddick, K., 2004. The Compact High Resolution Imaging Spectrometer (CHRIS): the future of hyperspectral satellite sensors. Imagery of Oostende coastal and inland waters. In *Proceedings of the Airborne Imaging Spectroscopy workshop*, Brugge.
- Weinmann, M., Maier, P. M., Florath, J., Weidner, U., 2018. Investigations on the potential of hyperspectral and Sentinel-2 data for land cover/land use classification. *ISPRS Annals of Photogrammetry, Remote Sensing & Spatial Information Sciences*, 4(1).
- Zhou, H., Mao, Z., Wang, D., 2005. Classification of coastal areas by airborne hyperspectral image. *Optical Technologies for Atmospheric, Ocean, and Environmental Studies*, 5832, 471-477.