

Assessing the increase in wildfire activity with climate change in Southern France

Hélène Fargeon, Thomas Opitz, François Pimont, Nicolas Martin-StPaul, Miquel de Caceres, Julien Ruffault, Jean-Luc Dupuy

► To cite this version:

Hélène Fargeon, Thomas Opitz, François Pimont, Nicolas Martin-StPaul, Miquel de Caceres, et al.. Assessing the increase in wildfire activity with climate change in Southern France. 6. International Fire Behaviour and Fuels Conference, International Association of Wildland Fire. USA., Apr 2019, Marseille, France. hal-02154472

HAL Id: hal-02154472 https://hal.science/hal-02154472v1

Submitted on 5 Jun2020

HAL is a multi-disciplinary open access archive for the deposit and dissemination of scientific research documents, whether they are published or not. The documents may come from teaching and research institutions in France or abroad, or from public or private research centers. L'archive ouverte pluridisciplinaire **HAL**, est destinée au dépôt et à la diffusion de documents scientifiques de niveau recherche, publiés ou non, émanant des établissements d'enseignement et de recherche français ou étrangers, des laboratoires publics ou privés.





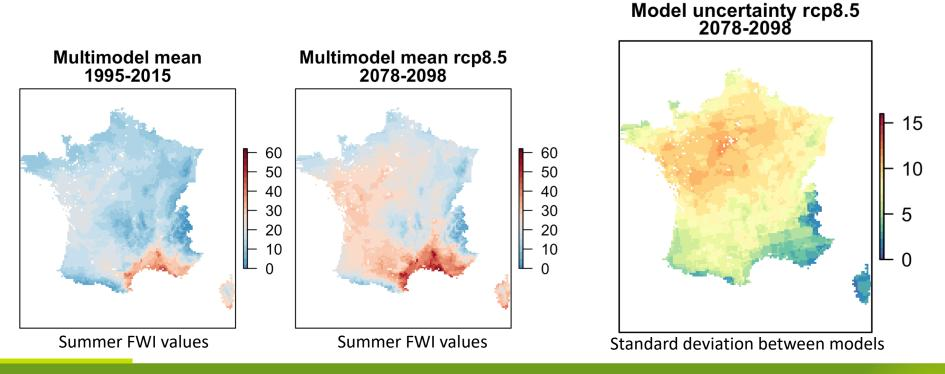
Assessing the increase in wildfire activity with climate change in Southern France

Hélène Fargeon; Thomas Opitz; François Pimont; Nicolas Martin-StPaul; Miquel De Cáceres; Julien Ruffault; Jean-Luc Dupuy



Introduction: an expected increase in fire danger with climate change

- Increasing temperature and drought duration/intensity in the Mediterranean area... Expected increase in fire activity
- Projections of the Fire Weather Index (FWI) on the French territory for 5 different climate models (*paper under review*)



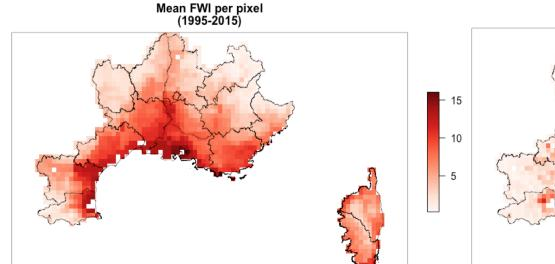


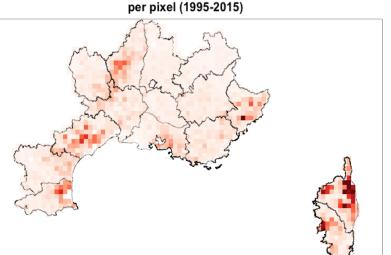
Climate alone does not explain fire records

The projection of fire activity is of higher interest for policy makers and stakeholders than fire danger

Focus on fire activity in the French Mediterranean area







Observed number of fires > 1 ha



120 100

80 60

40 20



1. A model for fire occurrence and burnt area in Southern France

2. Projections under future climate





Developing a fire activity model based on daily FWI

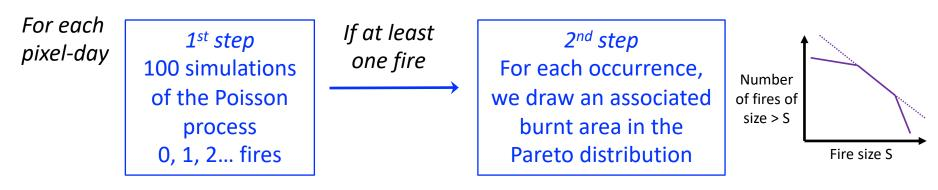


• General idea of the model

1. What is the probability of occurrence?

2. Given ignition, what will be the size of the fire?

• Modelling framework



Fire observations are one single realization of a spatiotemporal process that includes some randomness.

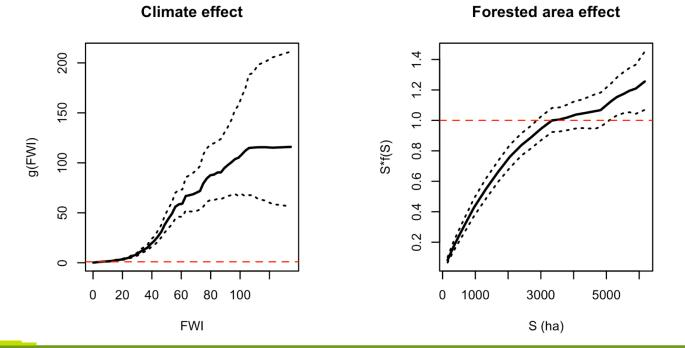


Fire occurrence is correlated with the FWI and forest cover, but response is non-linear



- We model the intensity of the Poisson process. The model is fitted in a Bayesian framework (INLA).
- FWI and forest cover are included as predictors:

Fire number ~ Intercept *S * f(S) * g(FWI)

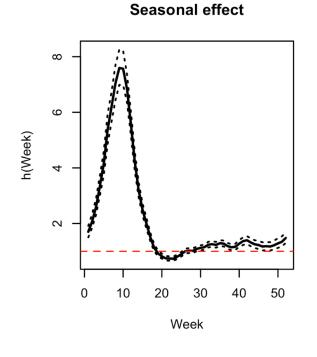


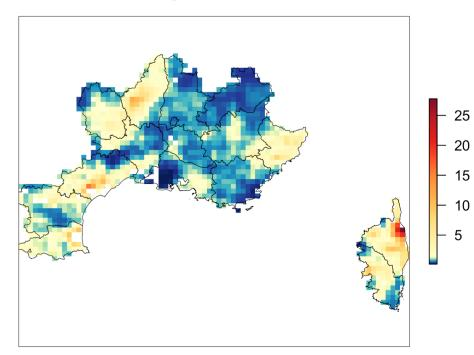


Modelling of spatial and temporal residuals



Fire number ~ Intercept *S * f(S) * g(FWI) * h(Week) * i(Pixel)Spatial effect



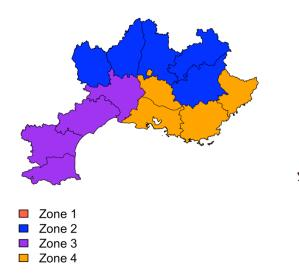


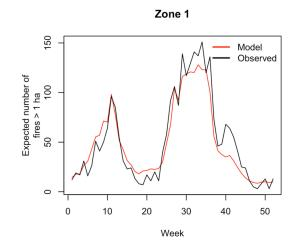
Resulting of : population density, land use, FWI limits, fuel characteristics, firefighting...

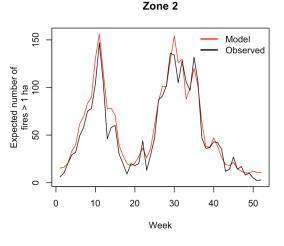


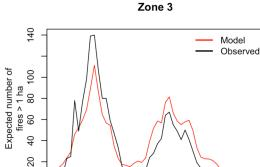
The model reproduces well some characteristics of fire occurrence

- AUC = 0.9
- The seasonal dynamic is correctly reproduced, independently of the region of interest









20

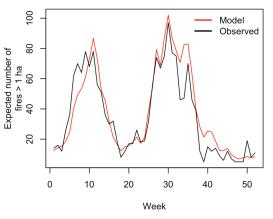
30

Week

40

50

Zone 4





0

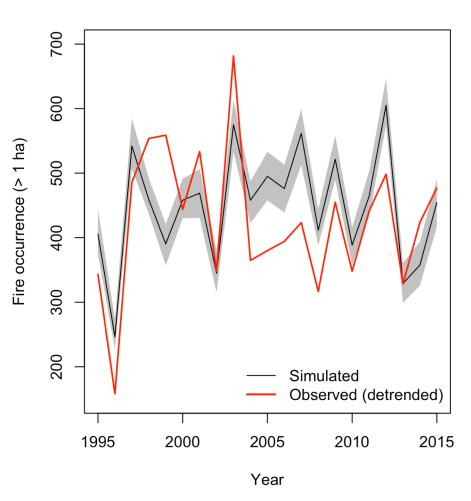
0

10

Interannual variability

100 simulations

- The model captures a part of the interannual variability
- Correlation = 0.67 (***)
- FWI is the only predictor that changes between years



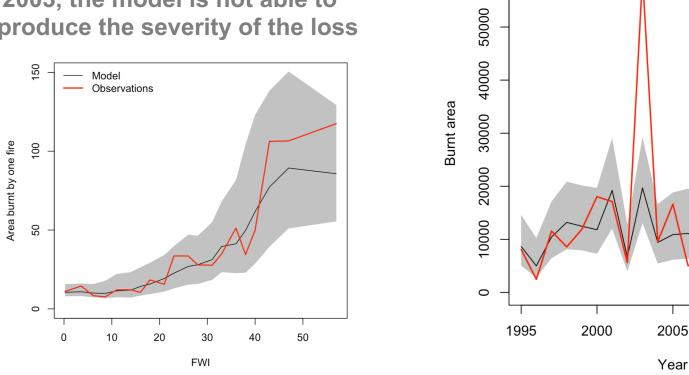


Performance of the burnt area model

The model captures well the increase in burnt area with increasing **FWI**...

60000

- ... And partly the interannual variability (correlation = 0.77 ***)
- In 2003, the model is not able to Ο reproduce the severity of the loss



1000 simulations

Model

2010

Observations

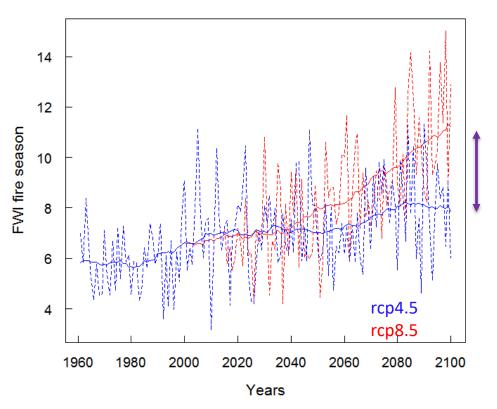


2015

Projections: which fire activity in the future?

 One "intermediate" climate model under 2 emission scenarios

MPI ESM REMO2009/r1i1p1 Scenario rcp4.5 and rcp8.5







Projections: which fire activity in the future?



 The increase is similar around 2050, but changes a lot in 2090 regarding the scenario

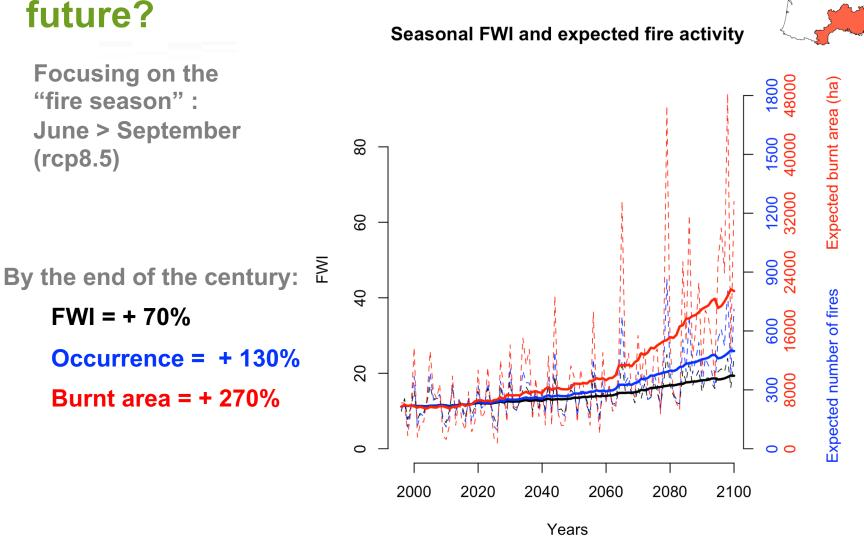
Fire occurrence

Time horizon	1996-2015	2041-2060	2081-2100
rcp4.5	Reference	+ 12%	+ 23%
rcp8.5		+ 18%	+ 75%

Burnt area

Time horizon	1996-2015	2041-2060	2081-2100
rcp4.5	Reference	+ 24%	+ 42%
rcp8.5		+ 31%	+ 169%





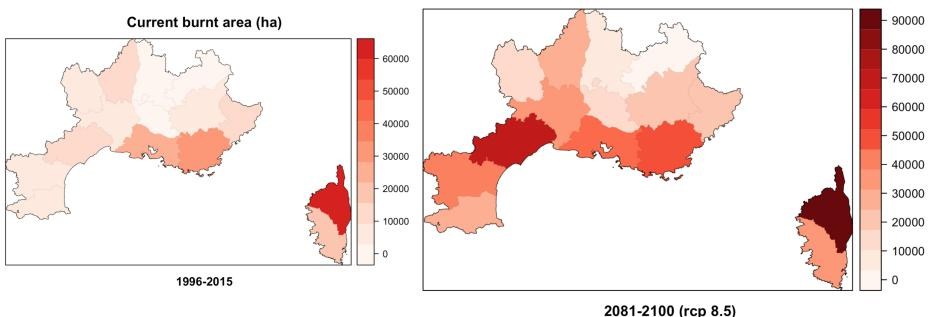
Projections: which fire activity in the future?



.013

Projections: the aggravation is more severe in some areas

- The increase is stronger in some areas (Hérault, Corsica...)
- Importance of the emission pathway to avoid this dramatic increase

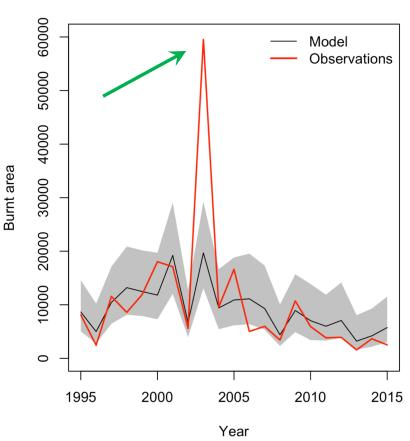






Perspectives and discussion

- Hypotheses about 2003:
 - Limits of the FWI under extreme conditions
 - Fires that (unluckily) began in areas with important and continuous forest cover [under progress...]
 - Intentional fires
 - The model might underestimate variability



1000 simulations





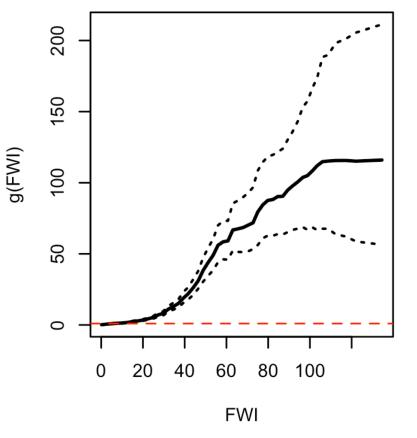
Hélène FARGEON / 6th International Wildland Fire Behavior and Fuels Conference



• An increasing fire danger

Key points

- The isolation of a *non-linear* climate-fire relationship, that is also working under *winter conditions*
- The increase in burnt area and fire occurrence is much bigger than what is expected for fire danger indices



Climate effect



Thank you for your attention









Hélène FARGEON / 6th International Wildland Fire Behavior and Fuels Conference



- Fargeon H, Martin-StPaul NK, Pimont F, De Caceres M, Ruffault J, Opitz T, Allard D, Dupuy J-L. 2018. Assessing the increase in wildfire occurrence with climate change and the uncertainties associated with this projection. In *Advances in forest fire research* (Ed DX Viegas). pp. 23–32. (Imprensa da Universidade de Coimbra).
- Fargeon H, Pimont F, Martin-StPaul NK, De Caceres M, Ruffault J, Barbero R, Dupuy J-L.
 2019. Projections of fire danger under climate change over France: where do the greatest uncertainties lie? Climatic Change, submitted.



