

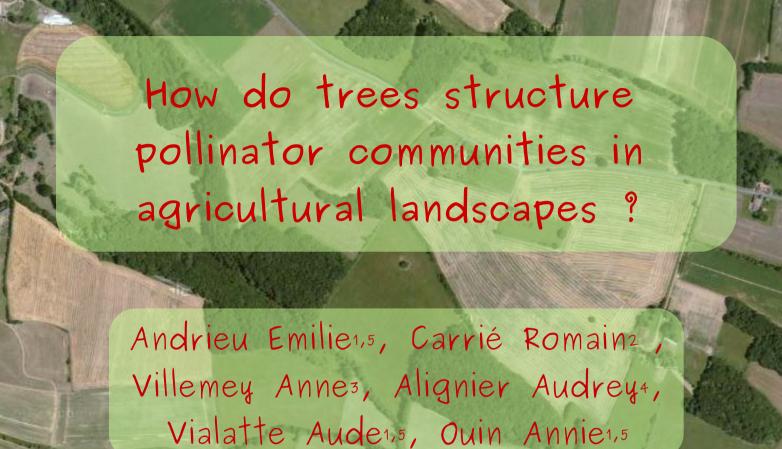
#### **Open Archive Toulouse Archive Ouverte**

OATAO is an open access repository that collects the work of Toulouse researchers and makes it freely available over the web where possible

This is an author's version published in: http://oatao.univ-toulouse.fr/23897

#### To cite this version:

Andrieu, Émilie and Carrié, Romain and Villemey, Anne and Alignier, Audrey and Vialatte, Aude and Ouin, Annie How trees in agricultural landscapes structure pollinator communities ? (2019) In: 4. World Congress on Agroforestry, 20 May 2019 - 22 May 2019 (Montpellier, France). (Unpublished)



1 INRA, INPT, UMR Dynafor, 31326, Castanet-Tolosan, France

- <sup>2</sup> Centre for Environmental and Climate Research, Lund University, Sweden
- <sup>3</sup> Irstea, UR EFNO, 45290, Nogent-sur-Vernisson, France
- 4 INRA, UMR 0980 BAGAP, 35042 Rennes, France
- <sup>5</sup> LTSER Zone Atelier « PYRÉNÉES GARONNE », 31320 Auzeville-Tolosane, France





20–22 May 2019 Le Corum Conference Centre Montpellier, France

# Trees in french rural landscapes

#### A diversity of types:



Forests Small groves Edges Hedgerows Scattered trees ... = rural forests



### Trees in french rural landscapes



Rural forest owners and managers are mainly farmers in SW France (included in farms, traditional self-reliance and autonomie principles).

They are part of cultural landscapes, source of ES including production (less today than before).

### Trees in french rural landscapes



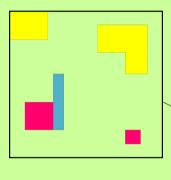
#### Rural forests = Resources for many pollinators :

- feeding: pollen and nectar, host plants
- nesting sites: above-ground (cavities: plant stems or
- holes) / below ground (burrows)
- overwintering

# Trees are part of heterogeneity of rural landscapes

#### Mosaic of semi-natural habitats:

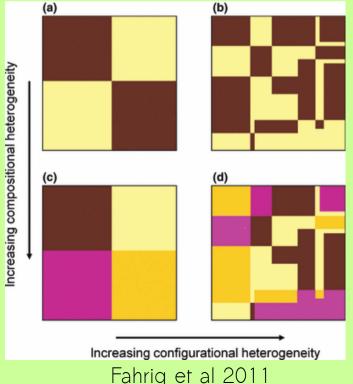
patches with different characteristics: permanent grasslands and other herbaceous habitats, all components of rural forests





Characterised by its

- composition (the number and proportions of different habitat types)
- configuration = the spatial arrangement of different
   habitat types



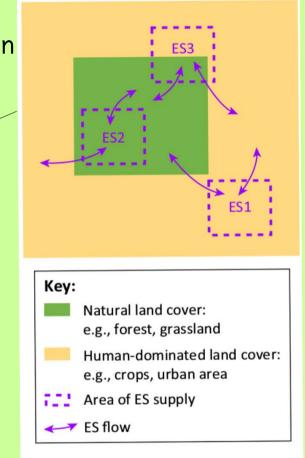
# Trees are part of heterogeneity of rural landscapes

But trees are not alone ! They are embedded in the agricultural matrix

# Semi-natural habitat mosaic between the two mosaics

#### Agricultural mosaic:

- different crops, temporary grasslands
- various farming practices (N input, herbicide/insecticides application, ploughing frequency, mowing)



#### Trends in Ecology & Evolution


Figure 1. Ecosystem Services (ESs) are Provided Both by Human-Dominated Land Covers (ES1) and Natural Land Covers (ES2). Flows can occur between natural and human-dominated land covers but also between distinct natural land covers and between distinct human-dominated land covers. ES3 corresponds to ESs supplied by organisms dependent on landscape heterogeneity (i.e., in the case of landscape complementation).

### Trees are part of heterogeneity of rural landscapes

Since WW2 wide changes in European rural landscapes: intensification agricultural practices.

→ Landscape features such rural forests and natural grasslands were destroyed to develop larger, intensively managed agricultural fields, or converted to nonnative commercial coniferous woodlands.

### How do these landscape changes affect pollinator communities ?







# Spatial and temporal habitat complementarity

Hoverflies (Syrphidae) are beneficial insects

→ Adults are **pollinators** (pollen and nectar)



→ larvae of somme species are
 biological control agents (predation of aphids)



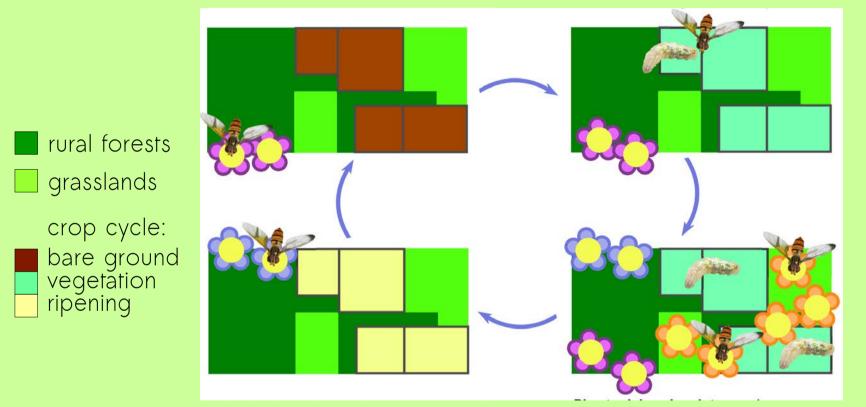
Ex : *Episyrphus balteatus*: pollinator and natural ennemy
 In winter migration in the south
 fertilized females are resident (overwinter)
 → Interesting in biological control: early control of aphid populations

## Spatial and temporal complementarity

Sarthou et al 2005, Alignier et al 2014



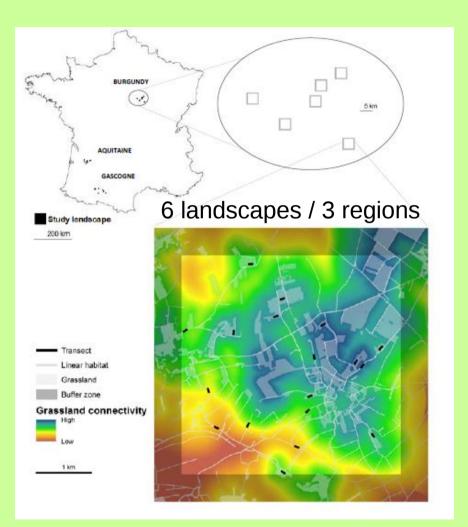
Winter: fertilized females hoverwintering in forests feed on late flowering species occuring in south-facing edges. Early spring: females lay up eggs in crops surrounding forests, their aphidophagous larvae cause an early control of aphids.



Summer: flowering resources are scarcer, adult feed on flowers in north-facing edges.

Late spring: flowers are available in seminatural habitats and in some crops, adults scatter in the landscape and lay up eggs not only in the close proximity of forests.

# Habitat complementarity between grasslands and rural forests



Villemey et al BioCons 2015

Butterfly surveys in grassland patches and grassy linear elements



- herbaceous habitat connectivity
- rural forest connectivity
- habitat quality (flower cover ...)

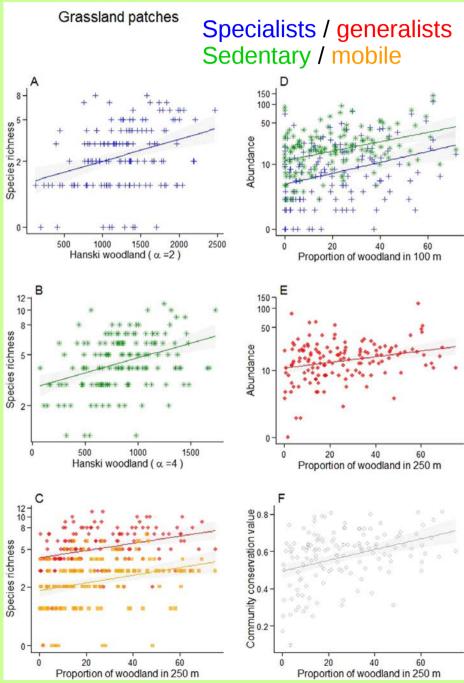
1?

Abundance, diversity and conservation value of butterflies in grasslands

- all species
- grassland specialists / generalists
- sedentary / mobile species

# Habitat complementarity between grasslands and rural forests





Low/no effect of herbaceous habitat
connectivity (Hanski) on diversity and abundance
Positive effect of rural forest % or
connectivity on butterfly communities within
grassland patches, even for grassland
specialists

Rural forests =

#### Ressources

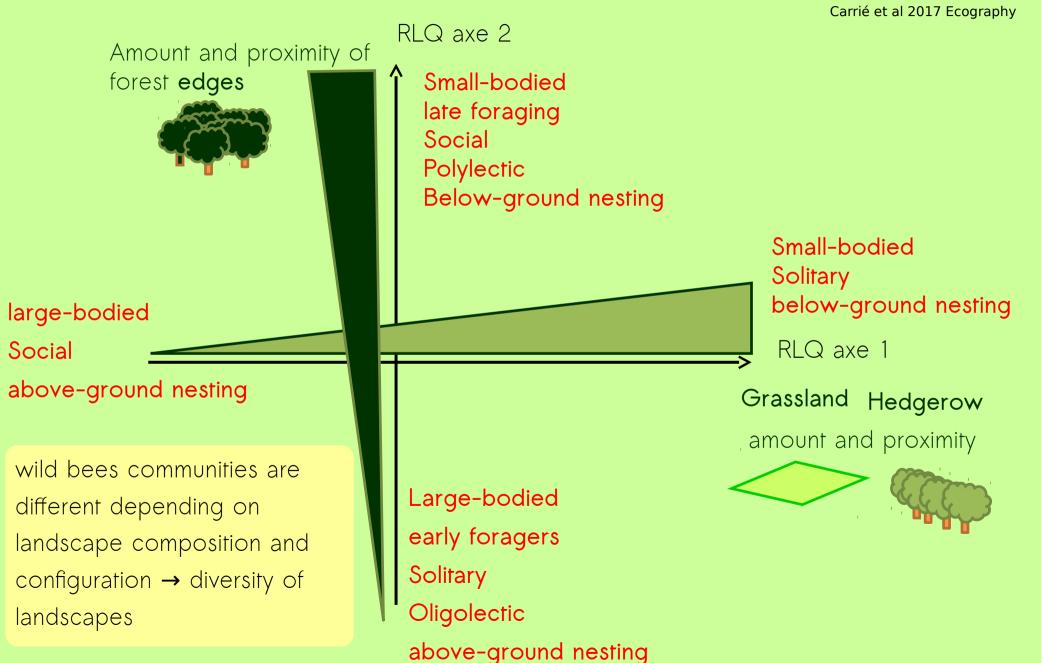
- Supplementation and complementation
- Critical resources after mowing

#### Shelter

- climatic (wind, buffer extreme temperatures)
- during disturbances in agricultural matrix
- buffer zone against pesticide spray

# Amount and proximity of farm forests affect wild bees traits



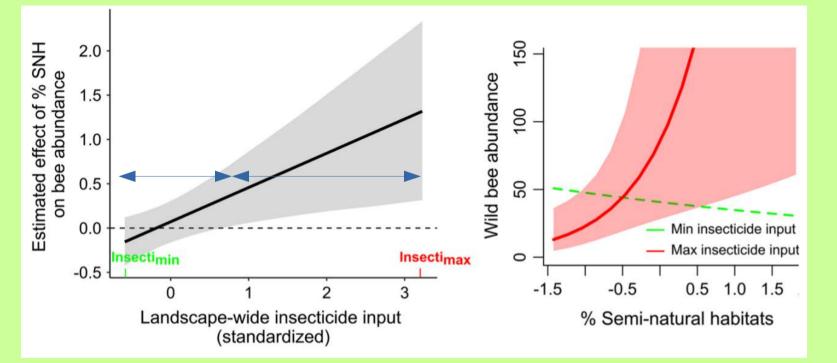


# Amount and proximity of farm forests affect wild bees traits



Carrié et al 2017. Ecography RLQ axe 2 Amount and proximity of forest edges RLQ axe 1 Grassland Hedgerow Species with high dispersal amount and proximity capacities, nesting above ground, early foraging (pesticides / mowing), = selection of species adapted to landscapes dominated by agriculture

Positive effects of semi-natural habitats on wild bees depend on intensity of farmland Carrié et al 2017 Land. Ecol.



On both abundance and species richness

The more the landscapes are intensively managed,

the more increasing %SNH has a strong positive effect


- in crops of extensively managed landscapes : additional ressources
- in intensively managed landscapes, ressources are only in seminatural habitats

# Pollinators and farm forests

Landscape heterogeneity and amount of semi-natural habitats are the key :

- composition : various types of tree elements (forests, hedgerows...)
- configuration : ecotones (edges) and spatial proximity
- complementarity between wooded and herbaceous habitats
- effects depend on farm management intensity at the landscape level

quantity and diversity of resources, permanent habitats for overwintering and nesting



Agricultural mosaic: instability (intra-annual and interannual changes)

Semi-natural mosaic: stability (changes at the decade or century scale) Thank you !

